

THE CITY RECORD

Official Journal of The City of New York

PRICE \$4.00

Printed on paper containing 40% post-consumer material

VOLUME CXL NUMBER 11

Community Boards192

WEDNESDAY, JANUARY 16, 2013

PROCUREMENT

TABLE OF CONTENTS	Landmarks Preservation Commission 193
PUBLIC HEARINGS & MEETINGS	

PROPERTY DISPOSITION

Citywide Administrative Services 19	4
Asset Management	4

Sale by Sealed Bid	 	 	 	.194
Citywide Purchasing	 	 	 	.194

Citywide Administrative Services 194
Citywide Purchasing194
Municipal Supply Services194
Vendor Lists
Design and Construction
Contract195
Environmental Protection195
Agency Chief Contracting Officer195
Financial Information Service Agency 195

Health and Mental Hygiene195				
Agency Chief Contracting Officer195				
Housing Authority				
SPECIAL MATERIALS				
City Planning				

Housing Preservation and Development .196

Health and Hospitals Corporation 195

THE CITY RECORD

MICHAEL R. BLOOMBERG, Mayor

EDNA WELLS HANDY, Commissioner, Department of Citywide Administrative Services. **ELI BLACHMAN,** Editor of The City Record.

Published Monday through Friday, except legal holidays by the Department of Citywide Administrative Services of the City of New York under Authority of Section 1066 of the New York City Charter.

Subscription–\$500 a year; daily, \$4.00 a copy (\$5.00 by mail)

Periodicals Postage Paid at New York, N.Y. POSTMASTER: Send address changes to THE CITY RECORD, 1 Centre Street, 17th Floor, New York, N.Y. 10007 - 1602

Editorial Office 1 Centre Street, 17th Floor New York N.Y. 10007-1602 Telephone (212) 669-8252

MEETINGS

Subscription Changes/Information 1 Centre Street, 17th Floor New York N.Y. 10007-1602 Telephone (212) 669-8252

The City of New York Home Page provides Internet access via the world wide web to THE DAILY CITY RECORD http://www.nyc.gov/cityrecord

PUBLIC HEARINGS AND

See Also: Procurement; Agency Rules

BROOKLYN BOROUGH PRESIDENT

■ PUBLIC HEARINGS

UNIFORM LAND USE REVIEW PROCEDURE

NOTICE IS HEREBY GIVEN that, pursuant to Sections 82 and 197-C of the New York City Charter, the Brooklyn Borough President will hold a public hearing on the following matters in the Borough President's Court Room, Brooklyn Borough Hall, 209 Joralemon Street, Brooklyn, New York 11201, commencing at 5:30 P.M. on Wednesday January 16,

CALENDAR ITEM 1 BAM SOUTH ZONING TEXT AND MAP AMENDMENT; SPECIAL COMMUNITY DISTRICT 2 130116 ZMK; 130117 ZRK; 130118 ZSK

IN THE MATTER OF applications submitted by 22 Lafayette LLC and NYC Economic Development Corporation pursuant to Sections 197-c and 201 of the New York City Charter for the following land use actions: (a) an amendment to the Zoning Map to rezone the development site from a C6-1 District to a C6-2 District; (b) an amendment of the Zoning Resolution to create a new section (Section 101-81) to establish a special permit request; and, (c) a special permit to increase the permitted floor area ratio from 6.5 to 7.0 through providing Cultural Use and to allow for modifications of: height and setback; minimum street wall height; and, signage regulations. These actions will facilitate a proposed 32-story mixed use development on property located at 113 Flatbush Avenue with approximately 402 residential units, 50,000 square feet of cultural space including a 15,000 square foot library, movie theaters, and studio rehearsal space, 21,500 square feet retail space, 225 public parking spaces, 201 bicycle parking spaces and 16,000 square feet of publicly accessible open space along Lafayette Avenue.

CALENDAR ITEM 2 THOMAS DESTEFANO CHILD CARE CENTER PROPERTY ACQUISITION/LEASE RENEWAL COMMUNITY DISTRICT 3 130018 PQK

IN THE MATTER OF applications submitted by the Administration for Children's Services and the Department of Citywide Administrative Services, pursuant to Section 197-c of the New York City Charter for the acquisition of property located at 656 Willoughby Avenue for continued use as a child

Note: To request a sign language interpreter, or to request TTD services, call Mr. Kevin Parris at (718) 802-3856 at least five business days before the day of the hearing.

CITY COUNCIL

■ PUBLIC HEARINGS

NOTICE IS HEREBY GIVEN THAT the Council has scheduled the following public hearing on the matters indicated below:

The Subcommittee on Zoning and Franchises will hold a public hearing on the following matters in the Council Committee Room, 250 Broadway, 16th Floor, New York City, New York 10007, commencing at 11:00 A.M. on Thursday, January 17, 2013:

DURST WEST 57TH STREET C 120396 ZMM

MANHATTAN CB - 4

Application submitted by Durst Development L.L.C. pursuant to Sections 197-c and 201 of the New York City Charter for an amendment of the Zoning Map, Section No. 8c, changing from an M1-5 District to a C6-2 District property bounded by West 58th Street, a line 125 feet westerly of Eleventh Avenue, a line midway between West 58th Street and West 57th Street, and a line 125 feet easterly of Twelfth Avenue, as shown on a diagram (for illustrative purposes only) dated July 11, 2012 and subject to the conditions of CEQR Declaration E-286.

DURST WEST 57TH STREET C 120397 ZSM MANHATTAN CB - 4

Application submitted by Durst Development L.L.C., pursuant to Sections 197-c and 201 of the New York City Charter for the grant of a special permit pursuant to the following Sections of the Zoning Resolution:

- Section 74-743(a)(1) to allow the distribution of 1. total allowable floor area under the applicable district regulations without regard for zoning district lines; and
- Section 74-743(a)(2) to allow the location of buildings without regard for the front wall height and initial setback requirements of Section 33-432, the tower requirements of Section 33-451, and the distance between building requirements of Section

in connection with a proposed mixed-use development, on property bounded by West 58th Street, Eleventh Avenue, West 57th Street, and Twelfth Avenue (Block 1105, Lots 1, 5, 14, 19, 29, 36, and 43), within a Large-Scale General Development, in C4-7 and C6-2 Districts, within the Special Clinton District (Other Areas (Northern Subarea C1)).

DURST WEST 57TH STREET MANHATTAN CB - 4 C 120398 ZSM

Application submitted by Durst Development L.L.C. pursuant to Sections 197-c and 201 of the New York City Charter for

the grant of a special permit pursuant to Section 13-561 of the Zoning Resolution to allow an enclosed attended accessory parking garage with a maximum capacity of 285 spaces on portions of the ground floor and mezzanine level of a proposed mixed-use building on the westerly portion of property bounded by West 58th Street, Eleventh Avenue, West 57th Street, and Twelfth Avenue (Block 1105, Lots 1, 5, 14, 19, 29, 36, and 43), within a Large-Scale General Development, in

C4-7 and C6-2 Districts, within the Special Clinton District (Other Areas (Northern Subarea C1)).

j11-17

CITY PLANNING COMMISSION

■ PUBLIC HEARINGS

NOTICE IS HEREBY GIVEN THAT RESOLUTIONS Have been adopted by the City Planning Commission Scheduling public hearings on the following matters to be held at Spector Hall, 22 Reade Street, New York, NY, on Wednesday, January 23, 2013 at 10:00 A.M.

BOROUGH OF MANHATTAN No. 1

53 GREENE STREET

CD 2 C 120325 ZSM IN THE MATTER OF an application submitted by 53 Greene Associates, LLC pursuant to Sections 197-c and 201 of the New York City Charter for the grant of a special permit pursuant to Section 74-711 of the Zoning Resolution to modify the use regulations of:

- Section 42-00 to allow residential use (Use Group 2 uses) in portions of the ground floor and cellar, and on the 2nd - 6th floor and penthouse; and
- Section 42-14(D)(2)(b) to allow retail use (Use Group 6 uses) on portions of the ground floor and

of an existing 6-story building and proposed penthouse, on property located at 53 Greene Street (Block 475, Lot 48), in an M1-5B District, within the SoHo-Cast Iron Historic

Plans for this proposal are on file with the City Planning Commission and may be seen in Room 3N, 22 Reade Street, New York, NY, 10007.

MANHATTAN CORE PARKING TEXT AMENDMENT N 130105 ZRM

IN THE MATTER OF an application submitted by the Department of City Planning, pursuant to Section 201 of the New York City Charter, for an amendment of the Zoning Resolution of the City of New York, concerning Article I, Chapter 3 (Comprehensive Off-Street Parking Regulations in Community Districts 1, 2, 3, 4, 5, 6, 7 and 8 in the Borough of Manhattan and Portions of Community Districts 1 and 2 in the Borough of Queens), and various other Sections, modifying the regulations governing off-street parking and

Matter in <u>underline</u> is new, to be added; Matter in strikeout is to be deleted; Matter with # # is defined in Section 12-10; *** indicates where unchanged text appears in the Zoning

Article I: General Provisions

loading in Manhattan.

Chapter 3

Comprehensive Off-Street Parking and Loading Regulations in the Manhattan Core

Comprehensive Off Street Parking Regulations in Community Districts 1, 2, 3, 4, 5, 6, 7 and 8 in the Borough of Manhattan and a Portion of Community Districts 1 and 2 in the Borough of Queens

GENERAL PURPOSES

(Sections 13-00 through 13-562 are to be deleted and rewritten as new text, as follows. Long Island City regulations to be moved to Article I, Chapter 6)

The provisions of this Chapter establish special

comprehensive regulations for off-street parking in the #Manhattan Core#, as defined in Section 12-10 (DEFINITIONS). These regulations reflect best practices to address sustainability goals, while accommodating the parking needs of residents and businesses in a more rational manner.

13-01 General Provisions

Except as modified by the express provisions of this Chapter, the regulations of the underlying zoning districts or special purpose districts shall remain in effect.

13-02 Definitions

Access zone

For the purposes of this Chapter, an "access zone" shall refer to the portion of an #accessory# off-street parking facility, #public parking garage# or an automobile rental establishment, occupied by:

- (a) vehicular ramps between parking levels, or between a parking level and a vehicular entrance or exit, provided that such ramps are not used as parking spaces or associated maneuvering space;
- (b) vehicular elevators;
- (c) required reservoir spaces;
- (d) portions of required accessible pedestrian egress routes, including any associated ramps or elevators; or
- (e) bicycle parking spaces.

Automated parking facility

For the purposes of this Chapter, an "automated parking facility" shall refer to an #accessory# off-street parking facility or #public parking garage# where vehicular storage and retrieval within such facility is accomplished entirely through a mechanical conveyance system. A parking facility with parking lift systems that require an attendant to maneuver a vehicle that is to be parked shall not be considered an #automated parking facility#.

Parking zone

For the purposes of this Chapter, a "parking zone" shall refer to the portion of an #accessory# off-street parking facility, #public parking garage# or an automobile rental establishment, occupied by permitted off-street parking spaces and associated maneuvering space, and any other portion of such parking facility not included in the #access zone#. In attended parking facilities with parking lift systems, the #parking zone# shall also include the lifted tray a vehicle is stored upon.

<u>13-03</u> <u>Maps</u>

Maps are located in Appendix A of this Chapter and are hereby incorporated and made an integral part of this Resolution. They are incorporated for the purpose of specifying locations where special regulations and requirements set forth in this Chapter apply.

Map 1 – Locations where #public parking lots# are not permitted in the Midtown #Manhattan Core#

Map 2 – Locations where #public parking lots# are not permitted in the Downtown #Manhattan Core#

13-04 Applicability

.

Applicability of parking regulations within the Manhattan Core

The provisions of this Chapter shall apply to #accessory# offstreet parking facilities, #public parking lots#, #public parking garages# and automobile rental establishments, as listed in Use Group 8, in the #Manhattan Core#, as follows:

- (a) for #accessory# off-street parking facilities, #public parking garages# and #public parking lots# constructed prior to (date of adoption), the number of parking spaces required or permitted shall be as set forth in Section 13-07 (Existing Buildings and Off-Street Parking Facilities in the Manhattan Core).
- (b) for #accessory# off-street parking facilities,
 automobile rental establishments and #public
 parking lots developed# or #enlarged# after (date
 of adoption), the as-of-right number of parking
 spaces permitted in a parking facility shall be as set
 forth in Section 13-10 (PERMITTED OFF-STREET
 PARKING IN THE MANHATTAN CORE).

Special rules shall apply to all such #accessory# offstreet parking spaces, automobile rental establishments and #public parking lots#, as set forth in Section 13-20 (SPECIAL RULES FOR MANHATTAN CORE PARKING FACILITIES).

(c) Any increase in the number of off-street parking spaces in an #accessory# off-street parking facility or #public parking lot# resulting in a capacity not otherwise allowed under the applicable regulations of Section 13-10; or a new #public parking lot# in a location not permitted by Section 13-14 (Permitted Parking for Public Parking Lots), shall only be permitted by the City Planning Commission pursuant to the applicable special permit in Section 13-46 (Special Permits for Additional Parking Spaces).

(d) #Public parking garages developed# or #enlarged#
after (date of adoption) shall not be permitted as-ofright. Any #development# or #enlargement# of such
#public parking garages# shall only be permitted in
C1-5, C1-6, C1-7, C1-8, C1-9, C2, C4, C5, C6, C8,
M1, M2 or M3 Districts by the City Planning
Commission pursuant to the applicable special
permit in Section 13-46. Commercial vehicles may
occupy spaces in permitted #public parking
garages# in accordance with the provisions of
Section 13-16 (Permitted Parking for Car Sharing
Vehicles and Commercial Vehicles).

Applicability of special permits within the Manhattan

The following special permits shall not be applicable within the #Manhattan Core#:

- (a) Section 73-48 (Exceptions to Maximum Size of Accessory Group Parking Facilities);
- (b) Section 74-52 (Parking Garages or Public Parking
 Lots in High Density Central Areas), except as set
 forth in Section 13-06 (Previously Approved Special
 Permits and Authorizations); and
- (c) Section 74-53 (Accessory Group Parking Facilities for Uses in Large-Scale Residential Developments or Large-Scale Community Facility Developments or Large-Scale General Developments).

13-043 Applicability of loading regulations within the Manhattan Core

The provisions of Section 13-30 (OFF-STREET LOADING REGULATIONS IN THE MANHATTAN CORE), inclusive, shall apply to all #accessory# off-street loading berths provided in #developments# and #enlargements# within the #Manhattan Core# after (date of adoption).

13-05 Exceptions

The provisions of this Chapter shall not apply to Roosevelt Island, in Community District 8 in the Borough of Manhattan. In the #Hudson Yards parking regulations applicability area#, as defined in Section 93-81, the provisions of this Chapter shall apply as specified in Section 93-80 (OFF-STREET PARKING REGULATIONS). Additional modifications to the provisions of this Chapter are found in the following Special Purpose Districts:

- (a) the #Special Midtown District#, as set forth in Section 81-30 (OFF-STREET PARKING AND OFF-STREET LOADING REGULATIONS), inclusive, Section 81-44 (Curb Cut Restrictions) and paragraph (c) of Section 81-84 (Mandatory Regulations and Prohibitions);
- (b) the #Special Lincoln Square District#, as set forth in Section 82-50 (OFF-STREET PARKING AND OFF-STREET LOADING REGULATIONS);
- (c) the #Special Battery Park City District#, as set forth in Section 84-14 (Parking Regulations and Curb Cuts), inclusive;
- (d) the #Special United Nations Development District#, as set forth in Section 85-03 (Modifications of Use Regulations);
- (e) the #Special Lower Manhattan District#, as set forth in Section 91-50 (OFF-STREET PARKING, LOADING AND CURB CUT REGULATIONS), inclusive:
- (f) the #Special Park Improvement District#, as set forth in Section 92-05 (Maximum Number of Accessory Off-Street Parking Spaces);
- (g) the #Special Transit Land Use District#, as set forth in Section 95-09 (Special Regulations for Accessory Off-Street Parking and Curb Cuts);
- (h) the #Special Clinton District#, as set forth in Section 96-111 (Off-Street Parking Regulations);
- (i) the #Special Madison Avenue Preservation
 District#, as set forth in Section 99-06 (Off-Street
 Parking Regulations); and
- the #Special Little Italy District#, as set forth in Sections 109-16 (Parking Regulations); 109-351 (Parking regulations), 109-352 (Curb cut regulations) and 109-521 (Modification of accessory off-street parking facilities).

Previously Filed or Approved Special Permits or Authorizations

If, before (date of adoption), an application for an authorization or special permit relating to parking regulations in the #Manhattan Core# has been certified or referred by the City Planning Commission or has been filed with the Board of Standards and Appeals, such application may continue pursuant to the regulations in effect at the time such authorization or special permit was certified or referred by the Commission or filed with the Board. Such authorizations or special permits, if granted by the Commission or Board, may be started or continued, in accordance with the terms thereof, or as such terms may be subsequently modified, pursuant to the regulations in effect at the time such authorization or special permits were certified or referred by the Commission or filed with the Board.

Any authorization or special permit relating to parking regulations in the #Manhattan Core# granted by the City Planning Commission or Board of Standards and Appeals prior to (date of adoption) may be started or continued, in accordance with the terms thereof, or as such terms may be subsequently modified, pursuant to the regulations in effect at the time such authorization or special permit was granted.

All such authorizations or special permits shall be subject to the provisions of Sections 11-42 (Lapse of Authorization of Special Permit Granted by the City Planning Commission) and 11-43 (Renewal of Authorization or Special Permit).

Notwithstanding the foregoing, any subsequent modifications to such authorizations or special permits that involve an increase in the number of off-street parking spaces provided shall only be as permitted by the applicable special permit provisions of Section 13-46 (Special Permits for Additional Parking Spaces).

13-07 Existing Buildings and Off-Street Parking Facilities

The provisions of this Section shall apply to existing required or permitted #accessory# off-street parking spaces, #public parking lots# and #public parking garages# established prior to (date of adoption) in the #Manhattan Core#, as applicable, and to existing #buildings developed# without the provision of parking.

Existing required or permitted #accessory# off-street parking spaces, #public parking lots# and #public parking garages# established prior to (date of adoption) shall continue to be subject to the applicable zoning district regulations in effect prior to (date of adoption), except that:

- (a) any reduction or elimination of existing #accessory#
 off-street parking spaces that were required under
 the applicable provisions in effect prior to April 29,
 1982, or for public or publicly-assisted housing
 under the applicable provisions in effect prior to
 (date of adoption), shall be allowed only by
 authorization of the City Planning Commission
 pursuant to Section 13-443 (Reduction of the
 number of required existing parking spaces);
- (b) #enlargements#, #extensions# or any increase in the number of off-street parking spaces within such off-street parking facilities shall be allowed by the City Planning Commission as follows:
 - (1) where the proposed increase in off-street parking spaces occurs in a #building developed# without the provision of parking, the Commission may authorize up to 15 off-street parking spaces pursuant to the provisions of Section 13-442 (Limited increase in parking spaces for existing buildings without parking);
 - (2) where the proposed increase occurs in an existing off-street parking facility, and such proposed increase:
 - <u>(i)</u> $\underline{does}\; \underline{not}\; \underline{exceed}\; \underline{the}\; \underline{number}\; \underline{of}$ parking spaces that would be permitted on the #zoning lot# if such #zoning lot# were vacant and #developed# with a new #building# pursuant to the applicable regulations of Section 13-10 (PERMITTED OFF-STREET PARKING IN THE MANHATTAN CORE), the Commission may permit such an increase pursuant to the provisions of Section 13-45 (Special Permit for Limited Increase of Parking Spaces in **Existing Buildings or Parking** Facilities); or
 - (ii) results in a capacity not otherwise allowed under the applicable regulations of Section 13-10, the Commission may permit such an increase, pursuant to the applicable provisions of Section 13-46 (Special Permits for Additional Parking Spaces);
- (c) #conversions# shall be permitted to retain all spaces in existing parking facilities. Additional #accessory# off-street parking spaces shall be permitted by the City Planning Commission pursuant to the applicable special permit provisions of Section 13-46.
- (d) an #accessory# off-street parking facility in possession of a license issued by the Department of Consumer Affairs pursuant to Section 20-321 of the New York City Administrative Code to maintain, operate or conduct a garage or parking lot (as defined therein) prior to January 1, 2012 may make #accessory# parking spaces available for public use in accordance with the provisions of Section 13-21 (Public Use and Off-Site Parking), provided that a copy of such license is filed with the Department of Buildings. However, any increase in the number of spaces in such a facility shall only be permitted in accordance with the applicable provisions of paragraph (b) of this Section.

13-10 PERMITTED OFF-STREET PARKING IN THE MANHATTAN CORE

As-of-right off-street parking spaces located within #accessory# off-street parking facilities, automobile rental establishments and #public parking lots# in the #Manhattan Core# shall be permitted as set forth in this Section, inclusive.

Calculating parking spaces in automated parking facilities

For the purpose of calculating parking spaces in #automated parking facilities#, each tray upon which a vehicle is stored shall constitute one off-street parking space. However, auxiliary parking trays may be exempted from constituting a parking space where the Commissioner of Buildings determines that such auxiliary parking trays are necessary to store and retrieve vehicles for the efficient operation of such #automated parking facility#.

Permitted Parking for Residences

#Accessory# off-street parking spaces are permitted for #residences# in #developments# or #enlargements#, as

- for Community Districts 1, 2, 3, 4, 5, and 6, <u>(a)</u> #accessory# off-street parking spaces may be provided for not more than 20 percent of the total number of new #dwelling units# contained in the #development# or #enlargement#, or 200 spaces, whichever is less.
- for Community Districts 7 and 8, #accessory# off-<u>(b)</u> street parking spaces may be provided for not more $\underline{than\ 35\ percent\ of\ the\ total\ number\ of\ new}$ #dwelling units# contained in the #development# or #enlargement#, or 200 spaces, whichever is less.

Permitted Parking for Non-Residential Uses

#Accessory# off-street parking spaces are permitted for non-#residential uses# in #developments# or #enlargements#, as follows:

(a) #Transient hotels#

> For #transient hotel developments# or #enlargements#, a maximum of 225 #accessory# offstreet parking spaces shall be permitted. In no event may the number of parking spaces exceed 15 percent of the number of new #transient hotel# rooms.

<u>(b)</u> **Hospitals**

> For hospital #developments# or #enlargements#, a maximum of 100 #accessory# off-street parking spaces are permitted.

<u>(c)</u> Retail #uses#

> For #developments# or #enlargements# comprising #commercial uses# listed in Use Groups 6A, 6C, or 10A, the maximum number of #accessory# off-street parking spaces permitted shall not exceed one space per 4,000 square feet of #floor area#, or 10 spaces, whichever is less.

(<u>d</u>) Other #commercial#, #community facility# and #manufacturing uses#

> For #developments# or #enlargements# comprising #community facility uses# other than hospitals, #commercial uses# other than those listed in paragraphs (a) and (c) of this Section, and #manufacturing uses#, the maximum number of #accessory# off-street parking spaces permitted shall not exceed one space per 4,000 square feet of such #community facility#, #commercial# or #manufacturing floor area#, or 100 spaces, whichever is less.

Permitted Parking for Zoning Lots with Multiple Uses

Where a #development# or #enlargement# contains a combination of #uses# for which parking regulations are set forth in Sections 13-11 (Permitted Parking for Residences), and 13-12 (Permitted Parking for Non-Residential Uses), the number of #accessory# off-street parking spaces for all such #uses# shall not exceed the number of spaces permitted for each #use# in accordance with the provisions of such Sections. However, in no event shall the maximum number exceed 225 #accessory# off-street parking spaces.

Permitted Parking in Public Parking Lots

#Public parking lots#, with a maximum capacity of 150 spaces, are permitted in C2, C4, C6, C8, M1-5, M1-6, M2 and M3 Districts, except that:

- no #public parking lots# shall be permitted: (a)
 - within the area designated on Map 1 (Locations where #public parking lots# are not permitted in the Midtown ${\tt \#Manhattan\ Core\#)\ in\ Appendix\ A\ of\ this}$
 - (2)within the area designated on Map 2 (Locations where #public parking lots# are not permitted in the Downtown #Manhattan Core#) in Appendix A of this Chapter: and
 - within the Preservation Area of the <u>(3)</u> #Special Clinton District, as shown on the

map in Appendix A of Article IX, Chapter 6; and

- (b) for M1-5 Districts and M1-6 Districts, #public parking lots# shall only be permitted in the following locations:
 - <u>(1)</u> in M1-5 and M1-6 Districts north of 42nd Street and west of 10th Avenue;
 - $\underline{\text{in the M1-5 Districts west of Ninth}}$ (2)Avenue between 17th Street and 30th
 - <u>(3)</u> in the M1-5 District south of Canal Street.

In such districts, the City Planning Commission may permit a #public parking lot# in a location not allowed by this Section pursuant to the applicable special permit in Section 13-46 (Special Permits for Additional Parking Spaces). Any such proposed #public parking lots# located in the Preservation Area of the #Special Clinton District# shall also $\underline{\text{be subject to the additional findings set forth in Section}}$ 96-111 (Off-street parking regulations).

Permitted Parking for Automobile Rental Establishments

Automobile rental establishments, as listed in Use Group 8, are permitted, provided that:

- in C2 Districts, the number of automobiles that (a) may be stored in such establishments shall not exceed 150 spaces;
- in C4, C6, and C8, the number of automobiles that <u>(b)</u> may be stored in such establishments shall not exceed 225 spaces; and
- in M1, M2, and M3 Districts, the number of <u>(c)</u> automobiles that may be stored in such establishments shall not exceed 300 spaces.

<u>13-16</u> Permitted Parking for Car Sharing Vehicles and **Commercial Vehicles**

#Car sharing vehicles# and commercial vehicle parking for motor vehicles not exceeding a length of 20 feet shall be permitted within #accessory# off-street parking facilities, #public parking garages# and #public parking lots#, as follows:

#Accessory# off-street parking facilities (a)

> #Car sharing vehicles# may occupy parking spaces in an #accessory# off-street parking facility, provided that such #car sharing vehicles# shall not exceed 20 percent of all parking spaces in such facility, or five spaces, whichever is greater.

- <u>(b)</u> #Public parking garages# and #public parking lots#
 - **(1)** In C1-5, C1-6, C1-7, C1-8, C1-9, C2 and C4 Districts, vehicles stored by automobile rental establishments and #car sharing vehicles# shall be permitted, provided such vehicles do not exceed, in total, 40 percent of the total number of parking spaces permitted within the #public parking garage# or #public parking lot#.
 - In C5, C6, C8, M1, M2 and M3 Districts, (2)vehicles stored by automobile rental establishments and #car sharing vehicles# shall be permitted, provided such vehicles do not exceed, in total, 40 percent of the total number of parking spaces permitted within the #public parking garage# or #public parking lot#. In addition, commercial vehicle parking for motor vehicles not exceeding a length of 20 feet shall be permitted, provided that the total amount of parking spaces occupied by commercial vehicles, including any #car sharing vehicles# and automobile rental establishment vehicles, shall not exceed, in total, 50 percent of the total number of parking spaces permitted within the #public parking garage# or #public parking lot#.

13-20 SPECIAL RULES FOR MANHATTAN CORE PARKING **FACILITIES**

All #accessory# off-street parking facilities, automobile rental establishments, and #public parking lots developed#, #enlarged# or #extended# in the #Manhattan Core# after (date of adoption) shall comply with the applicable provisions of this Section, inclusive.

Public Use and Off-Site Parking

All #accessory# off-street parking spaces may be made available for public use. However, any such space shall be made available to the occupant of a #residence# to which it is #accessory# within 30 days after written request therefor is made to the landlord.

No #accessory# off-street parking spaces shall be located on a #zoning lot# other than the same #zoning lot# as the #use# to which they are #accessory#.

Enclosure and Screening Requirements

#Accessory# off-street parking facilities

All #accessory# off-street parking spaces shall be located within a #completely enclosed building#, with the exception of parking spaces #accessory# to a hospital, as listed in Use Group 4, and as provided in Section 13-46 (Special Permits for Additional Parking Spaces). In addition, such parking facilities shall comply with the following provisions:

<u>(1)</u> Screening

Any portion of an #accessory# off-street parking facility, except for entrances and exits, that is located above #curb level# shall be located behind permitted #commercial#, #community facility# or #residential floor area# so that no portion of such facility is visible from adjacent public sidewalks or #publicly accessible open areas#. Such #floor area# shall have a minimum dimension of 30 feet, as measured perpendicular to the #street wall# of the #building#.

Alternatively, for parking facilities or portions thereof, fronting upon a #narrow street# within a #Residence District#, offstreet parking facilities may be screened by a densely-planted buffer strip, with a depth of at least 10 feet.

(2) <u>Transparency</u>

Portions of ground floor #commercial# and #community facility uses# screening the parking facility shall comply with the transparency provisions of Section 132-32 (Ground Floor Level Transparency Requirements). However, where the #base flood elevation# is higher than the level of the #building's# adjoining sidewalk, such transparency requirement shall be measured from a height of one foot above the height of the #base flood elevation#, instead of the level of the adjoining sidewalk.

<u>(b)</u> Automobile rental establishments

> All off-street parking within an automobile rental establishment shall be located within a #completely enclosed building# and shall comply with the screening provisions of paragraph (a) of this Section. #Accessory# office space and customer waiting areas associated with such establishments shall constitute #commercial floor area# for the purposes of such screening requirement.

<u>(c)</u> #Public parking lots# and certain permitted #accessory# parking lots

> #Public parking lots# and open parking spaces #accessory# to a hospital shall provide screening in accordance with the provisions of 37-921 (Perimeter landscaping).

13-23Floor Area

The definition of #floor area# in Section 12-10 shall be modified as follows for purposes of this Chapter:

Attended parking facilities with parking lift systems

For portions of an attended parking facility with parking lift systems, individual lifted trays upon which a vehicle is stored which, in operation, rise to a height in excess of 23 feet, as measured above #curb level#, shall be considered #floor area# in an amount of 153 square feet, or the size of such lifted tray, whichever is greater.

<u>(b)</u> #Automated parking facilities#

> Floor space used for off-street parking spaces in an #accessory automated parking facility# up to a height of 40 feet above #curb level# shall be exempt m the definition of #floor area# upon certification of the Chairperson of the City Planning Commission, pursuant to the provisions of Section 13-432 (Floor area exemption for automated parking facilities).

> For portions of an #automated parking facility#, each tray upon which a vehicle is stored at a height in excess of 40 feet in parking facilities certified pursuant to 13-432, or 23 feet in all other #automated parking facilities#, shall be considered #floor area# in an amount of 153 square feet, or the size of such lifted tray, whichever is greater.

13-24 Curb Cut Restrictions

In addition to the provisions of this Section, inclusive, additional restrictions on curb cuts in the #Manhattan Core# are found in the following Special Purpose Districts:

- the #Special Midtown District#, as set forth in Section 81-44 (Curb Cut Restrictions);
- the #Special Lincoln Square District#, as set forth <u>(b)</u> in paragraph (b) of Section 82-50 (OFF-STREET PARKING AND OFF-STREET LOADING REGULATIONS);
- the #Special Battery Park City District#, as set <u>(c)</u> forth in Section 84-144 (Location of curb cuts);

- (d) the #Special Lower Manhattan District#, as set forth in Section 91-52 (Curb Cut Regulations);
- (e) the #Special Park Improvement District#, as set forth in Section 92-05 (Maximum Number of Accessory Off-Street Parking Spaces);
- (f) the #Special Transit Land Use District#, as set forth in Section 95-09 (Special Regulations for Accessory Off-Street Parking and Curb Cuts);
- (g) the #Special Clinton District#, as set forth in paragraph (f) of Section 96-21 (Special Regulations for 42nd Street Perimeter Area);
- (h) the #Special Madison Avenue Preservation
 District#, as set forth in Section 99-06 (Off-street
 Parking Regulations); and
- (i) the #Special Little Italy District#, as set forth in Section 109-352 (Curb cut regulations).

13-241 Location of curb cuts

For #accessory# off-street parking facilities, automobile rental establishments and #public parking lots#, curb cuts are required for entry and exit to such parking facilities. Such curb cuts:

- (a) shall not be permitted within 50 feet of the intersection of any two #street lines#, except where the Commissioner of Buildings certifies that such location is not hazardous to traffic safety, is not likely to create traffic congestion and will not unduly inhibit surface traffic or pedestrian flow. The Commissioner of Buildings may refer such matter to the Department of Transportation, or its successor, for a report;
- (b) shall not be located within two and one-half feet of any #side lot line# of the #zoning lot#, or prolongation thereof;
- (c) for #accessory# off-street parking facilities and automobile rental establishments, shall not be located on a #wide street#, except where authorized pursuant to Section 13-441 (Curb cuts); and
- (d) for #public parking lots#, shall not be permitted on the following #wide streets#, except where authorized pursuant to Section 13-441 (Curb cuts):
 - (1) Fifth Avenue;
 - (2) Avenue of the Americas, from 23rd Street to 32nd Street;
 - (3) Seventh Avenue, from 23rd Street to 32nd Street;
 - (4) 14th Street, from Seventh Avenue to Fourth Avenue;
 - (5) Delancey Street, from Clinton Street to the west side of Orchard Street;
 - (6) Church Street, from Park Place to Worth Street;

 - (8) Canal Street, from the Bowery to West Broadway.

13-242 Maximum width of curb cuts

(a) #Accessory# off-street parking facilities

For curb cuts accessing off-street parking spaces #accessory# to #residences# in the #Manhattan Core#, the provisions of Sections 25-631 (Location of curb cuts in certain districts), and 36-532 (Location and width of curb cuts accessing residential parking spaces in certain districts) shall apply, as applicable. <u>In addition, the maximum width of a curb cut shall</u> be 22 feet for curb cuts accessing off-street parking spaces #accessory# to #residences# in R9 or R10 Districts, C1 and C2 Districts mapped within R9 and R10 Districts, and in all other #Commercial Districts# where, as set forth in the tables in Section 34-112 or 35-23, as applicable, the equivalent #Residential District# is R9 or R10. This maximum curb cut width of 22 feet shall also apply to curb cuts $\underline{accessing\ off\text{-}street\ parking\ spaces\ \#accessory\#\ to}$ #commercial# or #community facility uses#, and to curb cuts accessing off-street parking facilities with parking spaces #accessory# to a mix of #uses#.

(b) Automobile rental establishments

For curb cuts accessing automobile rental establishments, the maximum width of a curb cut shall be 22 feet.

(c) #Public parking lots#

For curb cuts accessing #public parking lots#, the curb cut provisions of paragraph (c) of Section 36-58 (Parking Lot Maneuverability and Curb Cut Regulations) shall apply.

13-25 Pagarrain

Reservoir Spaces

For the purpose of determining required reservoir spaces,

fractions equal to or greater than one-half resulting from the calculations in this Section shall be considered to be one reservoir space.

(a) Attended parking facilities

For attended #accessory# off-street parking facilities or #public parking lots# with more than 25 off-street parking spaces, off-street reservoir space at the vehicular entrance shall be provided to accommodate:

- (1) five percent of the total number of parking spaces provided in parking facilities with more than 25 parking spaces and up to 50 parking spaces;
- (2) ten percent of the total number of parking spaces provided in parking facilities with more than 50 parking spaces and up to 100 parking spaces;
- (3) ten parking spaces in parking facilities with more than 100 off-street parking spaces and up to 200 parking spaces; and
- (4) five percent of the total number of parking spaces provided in parking facilities with more than 200 off-street parking spaces.

 However such number of reservoir spaces need not exceed 50.

(b) #Automated parking facilities#

For #automated parking facilities#, off-street reservoir space at the vehicle entrance shall be provided at the rate set forth in paragraph (a) of this Section.

Each individual parking location where a driver is permitted to leave a vehicle for transfer to a mechanized automobile storage and retrieval unit shall constitute one reservoir space. Additional reservoir spaces may be located where drivers queue to access such locations for vehicle transfer. In addition, the number of reservoir spaces required pursuant to this Section may be reduced where the Commissioner of Buildings determines that the operational characteristics of such #automated parking facility# warrant such a reduction.

(c) Automobile rental establishments

For automobile rental establishments, off-street reservoir space at the vehicle entrance shall be provided at the rate set forth in paragraph (a) of this Section.

(d) Self-parking facilities

For self-parking #accessory# off-street parking facilities and #public parking lots# where entering vehicles are required to stop before a mechanically-operated barrier before entering such parking facility, such barrier shall be placed a minimum of 20 feet beyond the #street line#.

13-26 Pedestrian Safety and Access

For all #accessory# off-street parking facilities, the following safety features shall be provided at all vehicular exit points:

- (a) a 'stop' sign which shall be clearly visible to drivers.
 Such signage shall comply with the standards set
 forth in the Manual of Uniform Traffic Control
 Devices (MUTCD) issued by the Federal Highway
 Administration (FHWA) for a conventional single
 lane road; and
- (b) a speed bump, which shall be located within the exit lane of the parking facility. Such speed bump shall:
 - (1) span the width of the vehicular travel lane;
 - (2) have a minimum height of two inches, as measured from the adjoining grade of the exit lane, and shall have a maximum depth of twelve inches; and
 - (3) shall be located a minimum of four feet beyond the #street line#, as measured perpendicular to the #street line#.

13-27 Minimum and Maximum Size of Parking Facilities

For all #accessory# off-street parking facilities and automobile rental establishments, the minimum and maximum size requirements for the #parking zone# for such parking facilities shall be set forth in this Section. The #access zone# of such parking facilities shall not have a minimum or maximum gross surface area.

For the purpose of calculating surface area in attended parking facilities with parking lift systems, the lifted tray upon which a vehicle is stored shall constitute surface area.

(a) Attended parking facilities

The minimum gross surface area, in square feet, of the #parking zone# of an attended #accessory# offstreet parking facility shall be 180 times the number of off-street parking spaces provided. However, for portions of an attended parking facility with parking lift systems, such minimum surface area requirement for any elevated spaces may be reduced to 153 times the number of elevated spaces able to be provided on lifted trays.

The maximum gross surface area, in square feet, of such parking facility shall not exceed 200 times the number of off-street parking spaces provided.

(b) #Automated parking facilities#

No minimum or maximum surface area requirement shall be required in off-street parking facilities that the Commissioner of Buildings determines to be #automated parking facilities#.

(c) Automobile rental establishments

The maximum gross surface area, in square feet, of the #parking zone# of an automobile rental establishment, shall be established at the rate set forth in paragraph (a) of this Section.

(d) Self-park facilities

The gross surface area, in square feet, of the #parking zone# of a self-parking #accessory# offstreet parking facility shall be a minimum of 300 times the number of off-street parking spaces provided, and a maximum of 350 times the number of off-street parking spaces provided. However, an area of less than 300 square feet, but in no event less than 200 square feet, may be considered as one space, where the layout and design of the parking area are adequate to permit convenient access and maneuvering in accordance with regulations promulgated by the Commissioner of Buildings. Such minimum and maximum #parking zone# requirements of this Section may be modified by the Chairperson of the City Planning Commission pursuant to the certification set forth in Section 13-431 (Reduction of minimum facility size).

13-30 OFF-STREET LOADING REGULATIONS IN THE MANHATTAN CORE

All #accessory# off-street loading facilities #developed# or #enlarged# in the #Manhattan Core# after (date of adoption) shall comply with the applicable provisions of this Section, inclusive

In addition to the provisions of this Section, additional restrictions on loading berths in the #Manhattan Core# are found in the following Special Purpose Districts:

- (a) the #Special Midtown District#, as set forth in Sections 81-312 (Prohibitions of off-street parking or off-street loading facilities, 81-44 (Curb Cut Restrictions) and 81-84 (Mandatory Regulations and Prohibitions);
- (b) the #Special Lincoln Square District#, as set forth in Section 82-50 (OFF-STREET PARKING AND OFF-STREET LOADING REGULATIONS);
- (c) the #Special Battery Park City District#, as set forth in Sections 84-143 and 84-342 (Off-street loading); and
- (d) the #Special Lower Manhattan District#, as set forth in Section 91-52 (Curb Cut Regulations) and 91-53 (Waiver of Requirements for Accessory Off-Street Loading Berths)

Modification of Minimum Size of Loading Berth

For all permitted or required #accessory# loading berths, the minimum length requirements for hospitals and related facilities or prisons; hotels, offices or court houses; #commercial uses#; and wholesale, #manufacturing# or storage #uses#, set forth in Sections 36-681 (Size of required berths) and 44-581 (Size of required loading berths), shall be 37 feet.

13-32 Floor Area Exemption

In addition to the #floor area# exemption for #accessory# off-street loading berths set forth in Section 12-10 (DEFINITIONS), for #buildings# with a total #floor area# in excess of 100,000 square feet, up to 300 square feet of floor space may be exempted from the definition of #floor area# where such #buildings# allocate a permanent space for dumpster storage, and such storage space has a minimum dimension of 12 feet by 25 feet. Such dumpster storage space shall be adjacent to a #building's# loading berth.

13-33 Modification of Provisions for a Zoning Lot with Uses Subject to Different Loading Requirements

The provisions of Sections 36-63 and 44-53 (Special Provisions for a Single Zoning Lot with Uses Subject to Different Loading Requirements) shall not apply.

13-34 Location of Access to the Street

In addition to the provisions of Sections 25-75, 36-682 and 44-582 (Location of Access to the Street), no entrance or exit to an #accessory# off-street loading berth shall be located on a #street# with a roadbed width of less than 20 feet, as measured curb to curb.

13-35 Modification of Loading Berth Requirements

The provisions of Sections 25-75 (Location of Access to the Street), 36-65 and 44-55 (Waiver of Requirements for All Zoning Lots Where Access Would Be Forbidden) shall be modified to allow the Commissioner of Buildings to reduce or

waive the applicable loading berth requirements, provided that:

- (a) the #zoning lot# only has frontage upon a #street#, or portion thereof, where curb cuts or entrances and exits to #accessory# off-street loading berths are not permitted;
- (b) the #zoning lot# has frontage along a #street#
 where curb cuts accessing a loading berth are
 otherwise permitted, but there is no access to such
 #zoning lot# from the #street# due to the presence of:
 - (1) a #building# existing on (date of adoption) containing #residences#;
 - (2) a #non-residential building# existing on (date of adoption) that is three or more #stories# in height; or
 - (3) a #building# designated as a landmark or considered a contributing #building# in an Historic District designated by the Landmarks Preservation Commission; or
- (c) there are subsurface conditions, ventilation requirements from below-grade infrastructure or other site planning constraints that would make accommodating such loading berths infeasible.

In the case of paragraph (c), as set forth in this Section, the Commissioner shall require a loading berth of not less than 33 feet in depth, if such a berth can be accommodated in consideration of the relevant site restraints. The Commissioner of Buildings may request reports from licensed engineers or registered architects in considering such reduction or waiver.

13-40 CERTIFICATIONS, AUTHORIZATIONS AND SPECIAL PERMITS IN THE MANHATTAN CORE

13-41 General Provisions

The City Planning Commission may grant certifications, authorizations and special permits in accordance with Section 13-40 (CERTIFICATIONS, AUTHORIZATIONS AND SPECIAL PERMITS IN THE MANHATTAN CORE), inclusive. All such special permits and authorizations, in addition to meeting the requirements, conditions and safeguards prescribed by the Commission as specified in this Section, shall conform to and comply with all of the applicable regulations, except as otherwise specified herein.

13-42 Requirements for Applications

An application to the City Planning Commission for the grant of a certification, authorization or special permit under the provisions of Section 13-40 (CERTIFICATIONS, AUTHORIZATIONS AND SPECIAL PERMITS IN THE MANHATTAN CORE) shall include a site plan showing the location of all existing and proposed #buildings or other structures# on the #zoning lot#, the location of all vehicular entrances and exits and off-street parking spaces, and such other information as may be required by the Commission.

13-43 Certifications in the Manhattan Core

13-431 Reduction of minimum facility size

An off-street parking facility in the #Manhattan Core# may provide a gross unobstructed surface area less than the minimum size required by Section 13-27 (Minimum and maximum size of parking facilities) upon certification by the Chairperson of the City Planning Commission to the Commissioner of Buildings that the proposed layout of such parking facility, including, but not limited to, the arrangement of parking spaces, travel aisles and reservoir spaces, where applicable, is sufficient to accommodate the requisite vehicular navigation and turning movements associated with such a facility. In order to make such a determination, the applicant shall provide the Chairperson with dimensioned plan drawings which depict the proposed vehicular movement through the facility, including any relevant maneuverability or turning radius information.

Where the Chairperson certifies that an #accessory# offstreet parking facility may be reduced in size because vehicles will be limited in length, such restriction shall be noted on the certificate of occupancy.

13-432 Floor area exemption for automated parking facilities

Floor space used for off-street parking spaces in an #accessory automated parking facility#, up to a height of 40 feet above #curb level#, shall be exempt from the definition of #floor area# upon certification of the Chairperson of the City Planning Commission to the Commissioner of Buildings that:

- (a) the entire #automated parking facility# will be contained within a #completely enclosed building#;
- (b) the portion of the #street wall# of such #automated parking facility# below a height of 14 feet, as measured above #curb level#, complies with the screening provisions of Section 13-222 (Screening requirements for accessory off-street parking facilities), and the portion of the #street wall# above a height of 14 feet, will be similar in composition to the portion of the #building's street wall# immediately above such #automated parking facility#, including but not limited to, the choice of building materials and arrangement and amount thereof; and

(c) such #automated parking facility# is within a #building# with a #floor area ratio# of at least 2.0.

Any application for such certification shall include relevant plan, elevation and section drawings demonstrating compliance with the provisions of this Section.

13-44 Authorizations in the Manhattan Core

<u>13-441</u> <u>Curb cuts</u>

The City Planning Commission may authorize, subject to the applicable zoning district regulations, curb cuts located on a #wide street#, provided the Commission finds that a curb cut at such a location:

- (a) is not hazardous to traffic safety;
- (b) will not create or contribute to serious traffic congestion, or unduly inhibit vehicular movement;
- (c) will not adversely affect pedestrian movement;
- (d) will not interfere with the efficient functioning of bus lanes, specially designated #streets# and public transit facilities; and
- (e) will not be inconsistent with the character of the existing streetscape.

The Commission may prescribe appropriate conditions and safeguards to minimize adverse effects on the character of the surrounding area.

13-442

Limited increase in parking spaces for existing buildings without parking

The City Planning Commission may, by authorization, allow an off-street parking facility in the #Manhattan Core# with a maximum capacity of 15 spaces in an existing #building developed# without the provision of parking, provided that the conditions of paragraph (a) and the findings of paragraph (b) are met.

(a) Conditions

As a condition for approval, the parking facility shall comply with the applicable provisions of Section 13-20 (SPECIAL RULES FOR MANHATTAN CORE PARKING FACILITIES), except that such parking facility need not comply with the provisions of Section 13-222 (Screening requirements for accessory off-street parking facilities).

(b) Findings

The Commission shall find that:

- (1) the location of the vehicular entrances and exits to the parking facility will not unduly interrupt the flow of pedestrian traffic associated with #uses# or public facilities in close proximity thereto or result in any undue conflict between pedestrian and vehicular movements, due to the entering and leaving movement of vehicles;
- (2) the location of the vehicular entrances and exits to such parking facility will not interfere with the efficient functioning of #streets#, including any lanes designated for specific types of users or vehicles, due to the entering and leaving movement of vehicles; and
- (3) such parking facility will not be inconsistent with the character of the existing streetscape.

The Commission may prescribe appropriate conditions and safeguards to minimize adverse effects on the character of the surrounding area.

Reduction of the number of required existing parking spaces

For off-street parking facilities built prior to (date of adoption), the City Planning Commission may authorize a reduction of the number of required #accessory# off-street parking spaces where the Commission finds that such reduction will not have undue adverse effects on residents, businesses or community facilities in the surrounding area, as applicable.

The Commission may prescribe appropriate conditions and safeguards to minimize adverse effects on the character of the surrounding area.

<u>13-45</u>

Special Permit for Limited Increase of Parking Spaces in Existing Buildings or Parking Facilities

The City Planning Commission may permit an increase in the number of parking spaces within an existing off-street parking facility, where such increase does not exceed the number of parking spaces that would be permitted on the #zoning lot# if such #zoning lot# were vacant and #developed# with a new #building# pursuant to Section 13-10 (PERMITTED OFF-STREET PARKING IN THE MANHATTAN CORE), provided that the conditions of paragraph (a) and the findings of paragraph (b) of this Section are met. Such increase in the number of parking

spaces shall be determined in relation to a new #building# that is comparable to the #building# containing the parking facility in terms of its #floor area#, #use#, proportion of #uses# if different #uses# exist, and #dwelling units#, if any. Any #non-complying floor area# or #dwelling units# shall be excluded from such calculation

(a) Conditions

The proposed parking facility shall comply with the applicable provisions of Section 13-20 (SPECIAL RULES FOR MANHATTAN CORE PARKING FACILITIES), except that such parking facility need not comply with the provisions of Section 13-22 (Enclosure and Screening Requirements).

(b) Findings

The Commission shall find, with such increase in the number of parking spaces, that:

- (1) the location of the vehicular entrances and exits to such parking facility will not unduly interrupt the flow of pedestrian traffic associated with #uses# or public facilities in close proximity thereto or result in any undue conflict between pedestrian and vehicular movements, due to the entering and leaving movement of vehicles;
- (2) the location of the vehicular entrances and exits to such parking facility will not interfere with the efficient functioning of #streets#, including any lanes designated for specific types of users or vehicles, due to the entering and leaving movement of vehicles; and
- (3) such parking facility will not be inconsistent with the character of the existing streetscape.

The Commission may prescribe appropriate conditions and safeguards to minimize adverse effects on the character of the surrounding area.

13-46 Special Permits for Additional Parking Spaces

In accordance with the special permit provisions of Sections 13-461 through 13-464, the City Planning Commission may permit the off-street parking facilities listed in paragraph (a) of this Section, provided that such parking facilities comply with the conditions of paragraph (b) and the findings of paragraphs (c) and (d) of this Section.

(a) Eligible parking facilities

The City Planning Commission may permit, the following:

- (1) on-site or off-site, open or enclosed
 #accessory# off-street parking facilities
 with any capacity not otherwise allowed
 under the applicable regulations of
 Section 13-10 (PERMITTED OFF-STREET
 PARKING IN THE MANHATTAN CORE);
- (2) #public parking lots# with any capacity
 not otherwise allowed under the
 applicable regulations of Section 13-10, or
 #public parking lots# in locations not
 permitted by Section 13-14 (Permitted
 Parking for Public Parking Lots); or
- (3) #public parking garages#, in the zoning districts permitted pursuant paragraph (d) of Section 13-041 (Applicability of parking regulations within the Manhattan Core). The Commission may also permit floor space in such #public parking garages# used for off-street parking spaces in any #story# located not more than 23 feet above #curb level# to be exempt from the definition of #floor area# as set forth in Section 12-10.

(b) Conditions

The proposed parking facility shall comply with the applicable provisions of Section 13-20 (SPECIAL RULES FOR MANHATTAN CORE PARKING FACILITIES). Proposed #public parking garages# shall utilize the applicable regulations for #accessory# off-street parking facilities.

(c) Findings

The Commission shall find that:

- (1) the location of the vehicular entrances and exits to such parking facility will not unduly interrupt the flow of pedestrian traffic associated with #uses# or public facilities in close proximity thereto or result in any undue conflict between pedestrian and vehicular movements, due to the entering and leaving movement of vehicles;
- (2) the location of the vehicular entrances and exits to such parking facility will not interfere with the efficient functioning of #streets#, including any lanes designated for specific types of users or vehicles, due to the entering and leaving movement of vehicles;

- (3) for #public parking garages#, that where any floor space is exempted from the definition of #floor area#, such additional floor space is needed in order to prevent excessive on-street parking demand and relieve traffic congestion; and
- (4) such parking facility will not be inconsistent with the character of the existing streetscape.

(d) Additional findings

The Commission shall also find that each proposed off-street parking facility complies with the additional findings set forth in one of the following Sections, as applicable:

- (1) Section 13-461 (Additional parking spaces for residential growth) shall apply to any such parking facility serving the parking needs of a predominantly #residential development# or #enlargement# that has or will have an area of less than 1.5 acres;
- (2) Section 13-462 (Additional parking spaces for health care, arts or public assembly uses) shall apply to any such parking facility serving the parking needs of a any #use# listed in paragraph (a) of Section 13-462 that has or will have an area of less than 1.5 acres;
- (3) Section 13-463 (Additional parking spaces for economic development uses) shall apply to any such parking facility serving the parking needs of a non-#residential use# not otherwise listed in paragraph (a) of Section 13-462 that has or will have an area of less than 1.5 acres, or
- (4) Section 13-464 (Additional parking spaces for large-scale developments) shall apply to any such parking facility serving the parking needs of a #development# or #enlargement# that has or will have an area of at least 1.5 acres.

<u>13-461</u> Additional parking spaces for residential growth

The City Planning Commission may permit a parking facility listed in paragraph (a) of Section 13-46 (Special Permits for Additional Parking Spaces), where such parking facility serves the parking needs of a predominantly #residential development# or #enlargement#, provided that, in addition to the conditions and findings set forth in Section 13-46, the Commission shall find that either:

- (a) the number of off-street parking spaces in such proposed parking facility is reasonable and not excessive in relation to recent trends in close proximity to the proposed facility with regard to:
 - (1) the increase in the number of #dwelling units#; and
 - (2) the number of both public and #accessory# off-street parking spaces, taking into account both the construction, if any, of new off-street parking facilities and the reduction, if any, in the number of such spaces in existing parking facilities. In making this determination, the Commission may take into account off-street parking facilities for which building permits have been granted, or which have obtained City Planning Commission special permits pursuant to this Section; or
- (b) the proposed ratio of parking spaces to #dwelling units# in the proposed #development# does not exceed that for an as-of-right #building developed# under the provisions of Section 13-10 (PERMITTED OFF-STREET PARKING IN THE MANHATTAN CORE). In making this determination, the Commission may disregard the applicable limits on the total number of permitted parking spaces established for such as-of-right #buildings#.

The Commission may prescribe appropriate conditions and safeguards to minimize adverse effects on the character of the surrounding area.

Additional parking spaces for health care, arts or public assembly uses

The City Planning Commission may permit a parking facility listed in paragraph (a) of Section 13-46 (Special Permits for Additional Parking Spaces), where such parking facility would serve the parking needs of a health care, arts or public assembly #use#, provided that, in addition to the conditions and findings set forth in Section 13-46, the Commission shall find that:

- (a) the proposed parking facility is either in close proximity to or on the same #zoning lot# as one or more of the following #uses# being #developed#, #enlarged# or created within existing #buildings#:
 - (1) a hospital or related facility, as listed in Use Group 4;
 - (2) a museum, as listed in Use Group 3;
 - (3) a theater, as listed in Use Group 8, or

other performing arts venue; or

- (4) an arena, auditorium, trade exposition or stadium, as listed in Use Group 12 or, where permitted by special permit, pursuant to Section 74-41 or other government agency approvals.
- (b) an increased number of permitted off-street parking spaces in such proposed parking facility is essential to the operation of such health care, arts or public assembly #use#; and
- cc reasonable measures to minimize parking demand have been identified. For existing or #enlarged# health care, arts or public assembly #uses#, such measures shall have been implemented, where feasible, prior to application, and a commitment by the applicant shall be made, in a form acceptable to the Commission, to continue, and where necessary, improve upon and supplement such measures. For new health care, arts or public assembly #uses#, such measures shall be committed to in a form acceptable to the Commission.

The Commission may prescribe appropriate conditions and safeguards to minimize adverse effects on the character of the surrounding area.

13-463 Additional parking spaces for economic development

The City Planning Commission may permit a parking facility listed in paragraph (a) of Section 13-46 (Special Permits for Additional Parking Spaces), where such parking facility serves the parking needs of a non-#residential use# not otherwise listed in paragraph (a) of Section 13-462, provided that, in addition to the conditions and findings set forth in Section 13-46, the Commission shall find that:

- (a) the proposed parking facility is in close proximity to or on the same #zoning lot# as a #commercial use#, #community facility use# or #manufacturing use# which is being #developed#, #enlarged# or created within an existing #building or other structures#, and such #use# is of significant importance to the economic well-being of the City of New York;
- (b) an increased number of permitted off-street parking spaces in such proposed parking facility is essential to the operation of such #use#; and
- (c) reasonable measures to minimize parking demand have been identified. For existing or #enlarged uses#, such measures shall have been implemented, where feasible, prior to application, and a commitment by the applicant shall be made, in a form acceptable to the Commission, to continue, and where necessary, improve upon and supplement such measures. For new #uses#, such measures shall be committed to in a form acceptable to the Commission.

The Commission may prescribe appropriate conditions and safeguards to minimize adverse effects on the character of the surrounding area.

13-464 Additional parking spaces for large-scale developments

The City Planning Commission may permit a parking facility listed in paragraph (a) of Section 13-46 (Special Permits for Additional Parking Spaces), where such parking facility serves the parking needs of a #development# or #enlargement# on a tract of land exceeding one and one-half acres, provided that, in addition to the conditions and findings set forth in Section 13-46, the Commission shall find that:

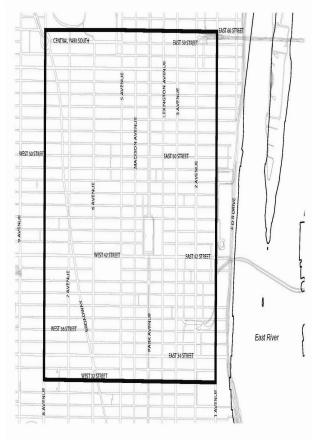
- (a) where an increased number of permitted off-street parking spaces in such proposed parking facility would serve the parking needs of a predominantly #residential# large-scale #development# or #enlargement#, either finding (a) or finding (b) of Section 13-461 (Additional parking spaces for residential growth) is met;
- where such proposed parking facility would serve
 the parking needs of a predominantly non#residential# large-scale #development# or
 #enlargement#, an increased number of permitted
 off-street parking spaces in such proposed parking
 facility is essential to the operation of the non#residential uses# in such #development# or
 #enlargement#;
- (c) where a parking deficit is created by the relocation of parking users from off-street parking spaces that will be eliminated through the proposed #development# or #enlargement#, the availability of off-street parking in the vicinity of such proposed #development# or #enlargement# will be of insufficient capacity to accommodate such potential parking users;
 - reasonable measures to minimize parking demand have been identified. For existing or #enlarged uses#, such measures shall have been implemented, where feasible, prior to application, and a commitment by the applicant shall be made, in a form acceptable to the Commission, to continue, and where necessary, improve upon and supplement such measures. For new #uses#, such measures shall be committed to in a form acceptable to the Commission; and
- (e) where phased construction will occur in the largescale #development#, a phased parking plan has

been provided which demonstrates that a reasonable and not excessive amount of additional parking spaces is provided in the proposed parking facility in relation to the amount of completed construction in such large-scale #development#.

The Commission may prescribe appropriate conditions and safeguards to minimize adverse effects on the character of the surrounding area.

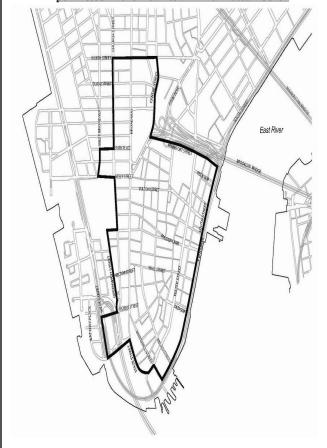
Appendix A Manhattan Core Parking Maps

Map 1 – Locations where #public parking lots# are not permitted in the Midtown #Manhattan Core#



Boundary where #public parking lots# are not permitted in the Midtown #Manhattan Core#, except where permitted by Section 13-46 (Special Permits for Additional Parking Spaces)

Map 2 – Locations where #public parking lots# are not permitted in the Downtown #Manhattan Core#



Boundary where #public parking lots# are not permitted in the Downtown #Manhattan Core#, except where permitted by Section 13-46 (Special Permits for Additional Parking Spaces)

GENERAL PURPOSES

The provisions of this Chapter establish special comprehensive regulations for off street parking in Manhattan Community Districts 1, 2, 3, 4, 5, 6, 7 and 8 (with the exception of Roosevelt Island) and portions of Queens Community Districts 1 and 2. These regulations are a significant step forward towards bringing the Zoning Resolution into conformity with current environmental programs and safety standards concerning air pollution in the Borough of Manhattan, south of 110th Street. In Long Island City, Borough of Queens, these regulations will allow the city to plan for the parking needs of residents and businesses in a more rational manner and help facilitate a mass transit, pedestrian oriented Central Business District.

13-01 Applicability

In Manhattan Community Districts 1, 2, 3, 4, 5, 6, 7 and 8, and the portions of Queens Community Districts 1 and 2 bounded by Queens Plaza North, 21st Street, 41st Avenue, 29th Street, 40th Road, Northern Boulevard, 43rd Street,

Skillman Avenue, 39th Street, 48th Avenue, 30th Street, 49th Avenue, Dutch Kills Canal, Newtown Creek, the East River. westerly prolongation of 50th Avenue, Center Boulevard, 49th Avenue, Fifth Street, Anable Basin, the East River, and the prolongation of Queens Plaza North, as depicted by Areas A, B and C in the map in this Section, #accessory# off street parking spaces, #public parking lots# and #public parking garages# shall be #used#, #developed# or #enlarged# in rdance with the provisions of this Chapter otherwise provided in Section 13 011 (Exceptions).

The provisions of the underlying district shall apply, except where modified by the provisions of this Chapter. In the event of a conflict between the provisions of this Chapter and any other Chapter of this Resolution, the more restrictive ions shall apply. For the purpose herein, the more restrictive provisions shall be considered those which permit

-fewest number of parking spaces;

most exclusive use of parking spaces; and

most limited location of eurb cuts.

Portions of Queens Community Districts 1 and 2 Areas A, B, and C

13-011 Exceptions

The provisions of this Chapter shall not apply to Sections 78 41 (Location of Accessory Parking Spaces) and 78 42 (Parking Regulations for Commercial and Community Facility Uses) erning #large scale residential developments# and the #Special Battery Park City District#.

Existing off-street parking facilities

parking spaces, #public parking lots# and #public parking garages# established prior to April 29, 1982, in Manhattan, and October 25, 1995, in Queens, shall continue to be subject to the applicable zoning district regulations in effect prior to April 29, 1982, in Manhattan, and October 25, 1995, in Queens However, #enlargements#, #extension increase in the number of off street parking spaces within such off street parking facilities shall be subject to the provisions of this Chapter.

Nothing herein contained shall be deemed to permit a reduction or elimination of existing #acce street parking spaces that were required under the applicable provisions of the zoning district regulations in effect prior to April 29, 1982, in Manhattan, and October 25, 1995, in Queens.

#Car sharing vehicles# may occupy exi or permitted #accessory# off-street parking space established prior to April 29, 1982, in Manhattan, and October 25, 1995, in Queens; however, the ${\color{red} \mathbf{number\ of\ spaces\ so\ occupied\ shall\ not\ exceed\ five}}$ spaces or 20 percent of all such #accessory# off street parking spaces, whichever is greater.

ssory residential# off-street parking spaces shall be made available to the occupants of the #residences# to which they are #accessory# within 30 days after written request is made to the landlord.

#Car sharing vehicles# may occupy parking space in #public parking lots# and #public parking garages# established prior to April 29, 1982, in Manhattan, and October 25, 1995, in Queens; however, the number of spaces so occupied shall not exceed 40 percent of all parking spaces in such parking facilities.

13-013

Previously approved special permits or authorizations

r, under the applicable pr solution in effect prior to April 29, 1982, in Manhattan, and October 25, 1995, in Queens, the City Planning Commission or the Board of Standards and Appeals has granted any special permit or authorization, the status of such appr on shall not be alte sions of this Chapter. However, the provisions of this Chapter shall apply to the renewal of any special permit or authorization for a #public parking lot#.

Commercial vehicle parking in public parking facilities Notwithstanding the definition of #public parking garages# and #public parking lots# in Section 12-10 (DEFINITIONS). commercial and public utility motor vehicle parking shall be permitted within such facilities when located in C52, C52.5, C53, C55, C5P, C64, C64.4, C65, C65.5, C66, C66.5, C67, C 9 and M16 Districts, provided that:

such vehicles do not exceed 20 feet in length; and

the number of spaces provided for such vehicles is limited to not more than 10 spaces or 10 percent of the total number of spaces permitted within the #public parking garages# or #public parking lots#, whichever is less.

13-10 PERMITTED ACCESSORY OFF-STREET PARKING

13-11 General Provision

#Accessory# off-street parking spaces are not permitted in Manhattan Community Districts 1, 2, 3, 4, 5, 6, 7 and 8 or in Areas A, B and C in Queens Community Districts 1 and 2, as shown on the map in Section 13-01 (Applicability), except as set forth in this Chapter.

Residential Development

#Accessory# off-street parking spaces are permitted only for #developments# or #enlargements# containing #residential use#, as follows:

For the area south of 60th Street and its (a) prolongations, the number of #accessory# off street parking spaces shall not exceed 20 percent of the number of new #dwelling units# contained in the #development# or #enlargement# or 200 spaces, whichever is less

For the area north of 60th Street and its prolongations in Community Districts 7 and 8, the number of #accessory# off street parking spaces shall not exceed 35 percent of the number of new #dwelling units# contained in the #development# or #enlargement# or 200 spaces, whichever is less.

Within Area A in Queens Community Districts 1 and 2, as shown on the map in Section 13 01 (Applicability), the number of #accessory# off street parking spaces shall not exceed 50 percent of the #dwelling units# contained in the #development# or #enlargement#, or 200 spaces, whichever is less.

> Within Areas B and C, as shown on the map in Section 13-01, the number of #accessory# off street parking spaces shall not exceed 100 percent of the #dwelling units# contained in the #development# or #enlargement#.

ssory# off street parking spaces shall be located within a #completely enclosed building# and shall be used exclusively by the occupants of the #residential development# or #enlargement#.

Non-Residential Development

Transient hotels

For #transient hotel developments# or #enlargements#, a maximum of 150 #accessory# off street parking spaces are permitted if there is only one entrance to the #a parking facility# and 225 #accessory# off-street parking spaces are permitted if there are two or more entrances. In no event may the number of parking spaces exceed 15 percent of the number of #transient hotel# rooms in Manhattan Community Districts 1, 2, 3, 4, 5, 6, 7 and 8 or 50 percentage the number of #transient hotel# rooms in Areas A, B and C in Queens Community Districts 1 and 2, as shown on the map in ection 13-01 (Applicability). All such parking spaces shall be located within a #completely enclosed building# and shall be used primarily for the personnel, guests and occupants of the

13-132 **Hospitals**

For hospital #developments# or #enlargements# in Manhattan Community Districts 1, 2, 3, 4, 5, 6, 7 and 8, a maximum of 100 #accessory# off street parking spaces, open or enclosed, are permitted.

For hospital #developments# or #enlargements# in Area A in Queens Community Districts 1 and 2, as shown on the map in Section 13-01 (Applicability), a maximum of 150 #acc off street parking spaces, open or enclosed, are permitted if there is only one entrance to the #accessory# group parking facility and 225 #accessory# off street parking spaces, open or enclosed, are permitted if there are two or more entrances.

Within Areas B and C, as shown on the map in Section 13 01, sory# off street parking may be provided in accords with the underlying district regulations.

Such parking spaces are to be used exclusively by the hospital staff, patients and visitors.

13 - 133

Community facility, commercial or manufacturing developments

For #community facility#, #commercial# or #manufacturing developments# or #enlargements#, in Manhattan Community Districts 1, 2, 3, 4, 5, 6, 7 and 8, and Area A in Queens Community Districts 1 and 2, as shown on the map in Section 13 01 (Applicability), the maximum number of #accessory# off street parking spaces permitted for each #development# or #enlargement# shall not exceed one space per 4,000 square feet of #floor area# or 100 spaces, whichever is less. All such parking spaces shall be located within a #completely enclosed building# and shall be used exclusively by the tenants or employees of the #development# or #enlargement# and shall not be available to the public-

Within Areas B and C, as shown on the map in Section 13 01, the maximum number of #accessory# off street parking spaces permitted for each #development#, #enlargement#, or alteration shall not exceed one space per 4,000 square feet of #floor area# or 100 spaces, whichever is less. In the event that the permitted number of #accessory# off street spaces would be less than 15, an #accessory# parking facility of up to 15 spaces may be provided. All spaces shall be located within a #completely enclosed building#, except a maximum of 15 spaces which may be open, and shall be used exclusively by the tenants or employees of the #development# or #enlargement# and shall not be available to the public.

13-134 **Multiple use development**

Where a #development# or #enlargement# contains a combination of #uses# for which #accessory# parking space regulations are set forth in Sections 13-12 (Residential Developments), 13-131 (Transient hotels), 13-132 (Hospitals) and 13-133 (Community facility, commercial or manufacturing developments), the number of #accessory# offstreet parking spaces shall not exceed the number of spaces permitted for each #use# in accordance with the provisions of ush Sections how ver. in no event may the maximum number of #accessory# off street parking spaces exceed 225 spaces. All #accessory# off-street parking spaces shall be located within a #completely enclosed building#. The or primary #use# provisions of Sections 13 12, 13 131, 13 132, and 13-133 shall be applicable to the number of spaces ovided for each #use#.

183

Additional Regulations for Permitted Accessory Off-Street Parking Spaces

Location of accessory off-street parking spaces

ory# off street parking spaces shall be located on a #zoning lot# other than the same #zoning lot# as the #use# to which they are #accessory#.

13-142

(a)

Location of access to the street

The entrances and exits to all permitted #accessory# off-street parking spaces shall not be located within 50 feet of the inter etion of any two #street line However, curb cuts located within 50 feet of the intersection of two #street lines# may be permitted if the Commissioner of Buildings certifies that such

is not hazardous to traffic safety;

not likely to create traffic congestion; and

will not unduly inhibit surface traffic or pedestrian flow.

The Commissioner may refer such matter to the Department of Transportation, or its successor, report and may base the determination on such report.

In Manhattan Community Districts 1, 2, 3, 4, 5, 6, 7 and 8, the entrances and exits to all permitted #accessory# off-street parking spaces shall not be located on a #wide street# except by authorization of the City Planning Commission, pursuant to Sections 13-53 (Departmental Reports) and 13-553 (Curb

In Areas A, B and C, in Queens Community Districts 1 and 2, as shown on the map in Se 13 01 (Applicability), the entrances and exits to all permitted #accessory# off street parking spaces shall not be located on the following #wide stre except by authorization of the City Planning Commission pursuant to Sections 13-53 and 13-553:

Queens Boulevard;

Queens Plaza;

21st Street:

Skillman Avenue;

(5) 44th Drive:

Thomson Avenue; and

Jackson Avenue.

13-143

ım size of permitted accessory group parking

The gross unobstructed surface area, in square feet, of a permitted #accessory group parking facility# including stalls, aisles, driveways and maneuvering areas shall not exceed 200 times the number of #accessory# off street parking space provided. This size limitation shall not be applicable to offstreet parking spaces permitted under the provisions of ction 13 133 (Community facility, commercial or manufacturing developments) where such spaces are exclusively #accessory#, no-charge, self-parking spaces in enclosed facilities with a capacity limited to 100 automobiles. In such facilities, the gross unobstructed surface area, in square feet, shall not exceed 300 times the number of sory# off street parking spaces provided.

13-144 **Car sharing vehicles**

Notwithstanding the provisions of Sections 13-12 and 13-13, inclusive, #ear sharing vehicles# may occupy parking space in #accessory# off street parking facilities; however, the number of spaces so occupied shall not exceed five spaces or 20 percent of all parking spaces in such facilities, whichever is greater. #Accessory residential# off street parking spaces shall be made available to the occupants of the #residences# to which they are #accessory# within 30 days after written request is made to the landlord.

PERMITTED PUBLIC PARKING LOTS

General Provisions

Except in the areas listed in Section 13 22, #public parking

lots# with a maximum capacity of 150 spaces are permit in C2, C4, C6, C8, M2 and M3 Districts subject to the et forth in Section 13-23 (Additional Regulations for Permitted Public Parking Lots).

Areas Where Public Parking Lots Are Not Permitted

13-221

Midtown Manhattan core

No #public parking lots# are permitted in the area bounded by 60th Street and its prolongations, First Avenue, 32nd Street and Eighth Avenue, except as provided in Section 13-552 (Public parking lots).

13-222

Downtown Manhattan core

No #public parking lots# are permitted within the area bounded by Worth Street, Centre Street, Frankfort Street, South Street, Whitehall Street, State Street, Battery Place, West Street, Morris Street, Greenwich Street, Liberty Street, Church Street, Vesey Street, West Broadway, Park Place and Church Street, except as provided in Section 13 552 (Public parking lots).

13-223

Special Clinton District

No #public parking lots# are permitted in the area bounded by 42nd Street, Tenth Avenue, 59th Street and Eighth Avenue, except as provided in Section 96 111 (Off street parking regulations).

13-224 **Manufacturing Districts**

#Public parking lots# are not permitted in M1 5 and M1 6 Districts, except as provided in Section 13 552. However, within these districts, #public parking lots# are permitted on the frontage of the Avenue of the Americas, from 23rd Street to 32nd Street, to a depth of 100 feet; the M1 5 and M1 6 Districts north of 42nd Street and west of Tenth Avenue; the M1 5 District east of First Avenue between 34th Street and 41st Street; the M1 5 District west of Ninth Avenue between 17th Street and 30th Street, and the M1 5 District south of Canal Street.

13-225

In portions of Queens Community Districts 1 and 2

Within Areas A, B and C in Queens Community Districts 1 and 2, as shown on the map in Section 13 01 (Applicability), no #public parking lots# are permitted, except as provided in Section 13 552.

Additional Regulations for Permitted Public Parking Lots

13-231

Location of access to the street

The entrances and exits to all permitted #public parking lots# shall not be located within 50 feet of the intersection of any two #street lines#. Howe curb cuts located within 50 feet of the intersection of two #street lines# may be permitted if the Commissioner of Buildings certifies that such location is not hazardous to traffic safety, not likely to create traffic congestion and will not unduly inhibit surface traffic or pedestrian flow. The Commissioner may refer such matter to the Department of Transportation or its successor for a report and may base the determination on such report.

The entrances and exits to a permitted #public parking lot# shall not be located on the following #wide streets# except by authorization of the City Planning Commission pursuant to Section 13 53 (Departmental Reports) and 13-553 (Curb cuts).

Fifth Avenue;

Avenue of the Americas, from 23rd Street to 32nd Street;

Seventh Avenue, from 23rd Street to

32nd Street:

14th Street, from Seventh Avenue to

Delancey Street, from Clinton Street to

the west side of Orchard Street: Church Street, from Park Place to Worth

Worth Street, from Centre Street to Church Street; and

Canal Street, from the Bowery to West Broadway.

$\frac{13-232}{}$

Surfacing and screening

The applicable regulations set forth in Sections 36-55 or 44 (Surfacing) and Sections 36-56 or 44-45 (Screening) shall

PERMITTED PUBLIC PARKING GARAGES WITHIN PORTIONS OF QUEENS COMMUNITY DISTRICTS 1

13-31

General Provisions

Within Area C in Queens Community Districts 1 and 2, as shown on the map in Section 13-01 (Availability), notwithstanding any underlying district regulations, #public

ing garages# with a maximum capacity of 150 spaces are permitted as of right within any zoning district subject to the regulations set forth in Section 13-32 (Additional Regulations for Permitted Public Parking Garages).

Additional Regulations for Permitted Public Parking Garages

13-321

Location of access to the street

entrances and exits to all permitted #public parking garages# shall not be located within 50 feet of the intersection of any two #street lines# However, curb cuts located within 50 feet of the intersection of two #street lines# may be normitted if the Commissioner of Buildings certifies that s location is not hazardous to traffic safety, ne to create traffic congestion and will not unduly inhibit surface traffic or pedestrian flow. The Commissioner may refer such matter to the Department of Transportation, or its successor, for ort and may base a determination on

The entrances and exits to a permitted #public parking garage# shall not be located on the following #wide streets# except by authorization of the City Planning Commission pursuant to Section 13 553 (Curb cuts):

Vernon Boulevard;

44th Drive;

Jackson Avenue:

21st Street;

Queens Plaza; and

Oucens Boulevard.

REQUIRED ACCESSORY OFF-STREET PARKING **SPACES**

12-41

General Provisions

Except as otherwise set forth in this Section and Section 13-42 or by the provisions of Section 13-012 (Existing off-street parking facilities), no #accessory# off-street parking space required for any #development# or #enlargement# in Manhattan Community Districts 1, 2, 3, 4, 5, 6, 7 and 8 or Areas A, B and C in Queens Community Districts 1 and 2, as shown on the map in Section 13-01 (Availability).

Residential Development

ry# off street parking spac public or publicly assisted housing #developments# or #enlargements# in Manhattan Community Districts 1, 2, 3, 4, 5, 6, 7 and 8, only as set forth below

For public or publicly assisted housing, as such eategories are defined in Section 25-25 (Modification of Requirements for Public or Publicly Assisted Housing or Non-Profit Housing for the Elderly), the minimum number of #acc street parking spaces required for new #dwelling units# provided in the #development# or #enlargement# as a percentage of such #dwelling units# are as follows:

South of 60th	North of 60t
Street and its	Street and i
Prolongations	Prolongation
(in percent)	(in percent)

requirements of this Section shall not apply to #developments# or #enlargements# on #zoning lots# having a #lot area# of 10,000 square feet or

Required parking shall be waived for #developments# or #enlargements# if the required number of #accessory# off street parking spaces resulting from the application of the table in paragraph (a) results in 15 spaces or less.

All required #accessory# off street parking spaces may be located either on the same #zoning lot# as the #development# or #enlargement# or on another #zoning lot# in accordance with the applicable zoning district regulations and shall be subject to the restrictions on location and #use# of #accessory# off street parking spaces in Scientific Sci 25 51 through 25 55, inclusive, and the additional regulations for permitted or required #accessory# off street parking spaces set forth in Sections 25 61 through 25-66, inclusive, or Sections 36-51 through 36 57, inclusive. The waiver provisions of Sections 25 27 (Waiver of Requirements for All Zoning Lots Where Access Would Be Forbidden) or 26-24 (Waiver of Requirements) shall also be applicable.

If a public or publicly assisted housing

#development# or #enlargement#, as such sories are defined in Section 25-25 (Modification of Requirements for Public, Publiclysted and Government Assisted Housing or Non-profit Residences for the Elderly), provides additional #accessory# off street parking spaces within the #group parking facility# that satisfies the minimum number of spaces required by this Section, then the permitted #accessory# spaces are not subject to the regulations set forth in paragraph (c) of Section 13 12 (Residential Development), 13-141 (Location of accessory off street parking spaces) and 13 143 (Maximum size of permitted acc group parking facilities).

All such parking spaces shall be used exclusively by the occupants of the #residential development# or #enlargement# and occupants of nearby public or publicly assisted housing projects, except that #ear sharing vehicles# may occupy #accessory# off street parking spaces; however, the number of spaces so occupied shall not exceed five spaces or 20 percent of all such parking spaces, whichever is greater. ory residential# off street parking spaces shall be made available to the occupants of the #residences# to which they are #acco 30 days after written request is made to the landlord.

Parking is not required for #non profit residence for the elderly# or #dwelling units# for the elderly as defined in paragraph (c) of Section 25-25 (Modification of Requirements for Public, Publiclyisted and Government Assisted Housing or for Non profit Residences for the Elderly).

SPECIAL PERMITS AND AUTHORIZATIONS

13-51

General Provisions

The City Planning Commission may grant special perm and authorizations, pursuant to Sections 13 55, inclusive, and 13 56, inclusive.

All such special permits and authorizations, in addition to meeting the requirements, conditions and safeguards scribed by the Commission, shall conform to and comply with all of the applicable zoning district regulations of the Zoning Resolution, except as otherwise specified herein.

Requirements for Applications

An application to the City Planning Commission for the grant of a special permit or authorization under the provisions of this Section shall include a site plan showing the location of all #buildings or other structures# on the site, the location of all vehicular entrances and exits and off street parking spaces, and such other information as may be required by the Commission.

13-53**Departmental Reports**

In Manhattan Community Districts 1, 2, 3, 4, 5, 6, 7 and 8, all applications for the grant of a special permit or authorization pursuant to this Section shall be referred to the Department of Transportation, or its succ respect to the anticipated traffic impact resulting from such #use# at the proposed location and to the Department of Environmental Protection or its successor for its report on air quality at the proposed location. If such agencies shall report thereon within one month from the date of referral, the City Planning Commission shall, in its determination, give due consideration to such report and, further, shall ha ower to substantiate the appropriate findings solely on the basis of the reports by such agencies with respect to the referred. If such agencies do not report within one month, the Commission may make a final determination without reference thereto. In no case shall a special permit or authorization be granted if the proposed #use# would cause a violation of ambient air quality standards or exacerbate an existing violation of such standards.

13-54

Relationship to Public Improvement Projects ses, the City Planning Commission shall deny a special permit application or authorization whenever the #use# will interfere with a public improvement project (including housing, highways, public #buildings# or facilities, redevelopment or renewal projects, or rights of way for ers, transit, or other public facilities) which is approved by or pending before the City Council or the Commis determined from the Calendar of each agency issued prior to the date of the public meeting on the application for a special

13 - 55**Authorizations**

13-551

Accessory off-street parking spaces

The City Planning Commission may, by authorization, subject to the otherwise applicable zoning district regulations, allow on site enclosed #accessory# off street parking facilities with a maximum capacity of 15 spaces in existing #buildings#, provided that the Commission finds

the #building# does not have #accessory# off street (a) parking spaces;

uch parking spaces are needed for and will be exclusively by the occupants of the #use# to which they are #accessory#, except that #car sharing vehicles# may occupy #accessory# off street parking spaces; however, the number of spaces so occupied shall not exceed five spaces or 20 percent of all such parking spaces, whichever is greater. For the purposes of this paragraph, (b), such need shall xist where there are special circumstances and there are no reasonably viable alternatives to onsite enclosed parking spaces;

the parking spaces will not create or contribute to serious traffic congestion and will not unduly inhibit surface traffic:

- the parking spaces will not adversely affect pedestrian movement;
- (e) the parking spaces will not be incompatible with, or adversely affect, adjacent #uses# including #uses# within the #building#; and
- (f) the curb cut accessing such parking spaces will not be inconsistent with the character of the existing streetscape.

13-552 Public parking lots

The City Planning Commission may authorize #public parking lots# with a capacity of not more than 150 spaces in C2, C4, C6, C8 and M1 Districts or in Areas A, B or C in Queens Community Districts 1 and 2, as shown on the map in Section 13 01 (Availability), provided that the otherwise applicable regulations set forth in Sections 36 55 or 44 44 (Surfacing), and Sections 36 56 or 44 45 (Sereening) are met.

As a condition for authorizing any such #public parking lots#, the Commission shall make the following findings:

- (a) such #use# will not be incompatible with, or adversely affect, the growth and development of #uses# comprising vital and essential functions in the general area within which such #use# is to be located:
- (b) such #use# will not create or contribute to serious traffic congestion and will not unduly inhibit vehicular and pedestrian movement;
- (e) such #use# is so located as to draw a minimum of vehicular traffic to and through local #residential streets#; and
- (d) the #streets# providing access to such #use# will be adequate to handle the traffic generated thereby.

The City Planning Commission may prescribe appropriate conditions and safeguards to minimize adverse effects on the character of the surrounding area, including limitations on #signs#, or requirements for shielding of floodlights and for locations of entrances and exits.

13-553 Curb cuts

The City Planning Commission may authorize, subject to the applicable zoning district regulations, curb cuts located on a "wide street" provided the Commission finds that a curb cut at such a location:

- (a) is not hazardous to traffic safety;
- (b) will not create or contribute to serious traffic congestion, or unduly inhibit vehicular movement
- e) will not adversely affect pedestrian movement;
- (d) will not interfere with the efficient functioning of bus lanes, specially designated #streets# and public transit facilities; and
- (e) will not be inconsistent with the character of the existing streetscape.

13-56 Special Permits

13-561 Accessory off-street parking spaces

The City Planning Commission may, by special permit, subject to the otherwise applicable zoning district regulations, allow on site or off site, open or enclosed, #accessory# off street parking facilities with any capacity not otherwise allowed under Section 13 10 (PERMITTED ACCESSORY OFF STREET PARKING SPACES), provided the Commission finds that

- (a) such parking spaces are needed for, and will be used by, the occupants, visitors, customers or employees of the #use# to which they are #accessory#, except that #car sharing vehicles# may occupy #accessory# off street parking spaces; however, the number of spaces so occupied shall not exceed five spaces or 20 percent of all such parking spaces, whichever is greater;
- (b) within the vicinity of the site, there are insufficient parking spaces available;
- (e) the facility will not create or contribute to serious traffic congestion nor will unduly inhibit vehicular and pedestrian movement;
- (d) the facility is so located as to draw a minimum of vehicular traffic to and through local #residential atrects#- and
- (e) adequate reservoir space is provided at the vehicular entrance to accommodate vehicles equivalent in number to 20 percent of the total number of parking spaces, up to 50 parking spaces, and five percent of any spaces in excess of 200 parking spaces, but in no event shall such reservoir spaces be required for more than 50 vehicles. However, in the case of a facility with a capacity of 10 vehicles or less, the Commission may waive this finding.

The City Planning Commission may prescribe appropriate conditions and safeguards to minimize adverse effects on the character of the surrounding area, including traffic improvements, if necessary, and limitations on #signs# or requirements for shielding or floodlights or for locations of outcomes and exits.

13-562 Public parking garages and public parking lots

The City Planning Commission may, by special permit, allow #public parking garages# and #public parking lots# not otherwise permitted, pursuant to the applicable provisions of Section 74 52 (Parking Garages or Public Parking Lots in High Density Central Areas).

<u>Chapter 6</u> <u>Comprehensive Off-Street Parking Regulations in Long Island City</u>

The provisions of this Chapter establish special comprehensive regulations for off-street parking in #Long Island City#, as defined in Section 16-02 (Definitions). These regulations will allow the city to plan for the parking needs of residents and businesses in a more rational manner and help facilitate a mass transit, pedestrian-oriented Central Business District.

16-01 General Provisions

Except as modified by the express provisions of this Chapter, the regulations of the underlying zoning districts or special purpose districts shall remain in effect.

16-02 Definitions

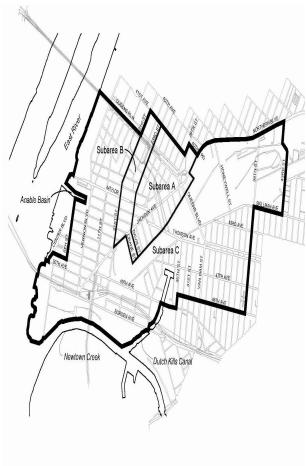
Long Island City

For the purpose of this Chapter, "Long Island City" shall refer to the portion of Queens Community Districts 1 and 2 within the boundaries shown on Map 1 (#Long Island City# and Subareas) in Appendix A of this Chapter.

16-03 Maps

Maps are located in Appendix A of this Chapter and are hereby incorporated and made an integral part of this Resolution. They are incorporated for the purpose of specifying locations where special regulations and requirements set forth in this Chapter apply.

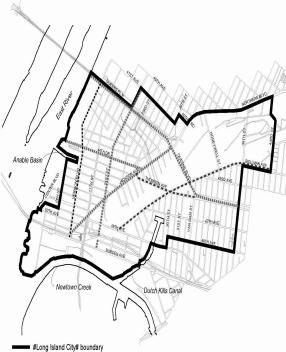
Map 1 - #Long Island City# and Subareas



Map 2 – Locations where curb cuts are prohibited

Subarea A, B and C boundaries

#Long Island City# boundary



#Wide streets# where curb cuts are not permitted for both #accessory# off-street parking facilities and #public parking garages# (Queens Blvd., Queens Plaza, 21st St., 44th Dr. and Jackson Ave.)

 Additional #wide streets# where curb cuts are not permitted for #accessory# off-street parking facilities (Skillman Ave., and Thompson Ave.)

------ Additional #wide streets# where curb cuts are not permitted for #public parking garages# (Vernon Blvd.)

16-04 Subareas

In order to carry out the purposes and provisions of this Chapter, three subareas, Subareas A, B and C, are established within #Long Island City#, the boundaries of which are shown on Map 1 (#Long Island City# and Subareas) in Appendix A of this Chapter.

16-05 Applicability

16-051

Applicability of parking regulations within Long Island City

The provisions of this Chapter shall apply to #accessory# offstreet parking facilities, #public parking lots# and #public parking garages# in #Long Island City#, as follows:

- (b) for #accessory# off-street parking facilities, #public parking garages# and #public parking lots# constructed prior to October 25, 1995, the number of parking spaces required or permitted shall be set forth in Section 16-07 (Existing Buildings and Off-Street Parking Facilities in Long Island City).
- (c) for #accessory# off-street parking facilities, #public parking lots# and #public parking garages developed# or #enlarged# after October 25, 1995, the number of parking spaces permitted in a parking facility shall be as set forth in Section 16-10 (PERMITTED OFF-STREET PARKING IN LONG ISLAND CITY). Special rules shall apply to all such #accessory# off-street parking spaces, #public parking lots# and #public parking garages#, as set forth in Section 16-20 (SPECIAL RULES FOR LONG ISLAND CITY PARKING FACIL ITTES)
- (d) any increase in the number of off-street parking spaces in an #accessory# off-street parking facility, #public parking lot# or #public parking garage# resulting in a capacity not otherwise allowed under the applicable regulations of Section 16-10, shall only be permitted by the City Planning Commission pursuant to the applicable special permit in Section 16-35 (Special Permits), inclusive.

16-052

Applicability of parking regulations for large-scale residential developments within Long Island City

The provisions of this Chapter shall not apply to #large-scale residential developments# utilizing the provisions of Sections 78-41 (Location of Accessory Parking Spaces) or 78-42 (Parking Regulations for Commercial and Community Facility Uses).

16-053

${\bf Applicability\ of\ Special\ Purpose\ Districts\ within\ Long\ } {\bf \underline{Island\ City}}$

Additional modifications to the provisions of this Chapter are found in the following Special Purpose Districts:

- (a) the #Special Long Island City Mixed Use District#, as set forth in Section 117-54 (Off-Street Parking and Loading Regulations); and
- (b) the #Special Southern Hunters Point District#, as set forth in Section 125-50 (PARKING REGULATIONS), inclusive.

<u>16-06</u> Previously Approved Special Permits or Authorizations

Any authorization or special permit relating to parking regulations in #Long Island City# granted by the City Planning Commission or Board of Standards and Appeals prior to October 25, 1995, may be started or continued, in accordance with the terms thereof, or as such terms may be subsequently modified, pursuant to the regulations in effect at the time such authorization or special permit was granted. Such authorizations or special permits shall be subject to the provisions of Sections 11-42 (Lapse of Authorization of Special Permit Granted by the City Planning Commission) and 11-43 (Renewal of Authorization or Special Permit). However, the provisions of this Chapter shall apply to the renewal of any special permit or authorization for a #public parking lot#.

Any subsequent modifications to such authorizations or special permits that involve an increase in the number of off-street parking spaces provided shall only be permitted by the applicable special permit provisions of Section 16-35 (Special Permits)

16-07 Existing Buildings and Off-Street Parking Facilities

Existing #buildings developed# without the provision of parking, and existing required or permitted #accessory# offstreet parking spaces, #public parking lots# and #public parking garages# established prior to October 25, 1995 shall be subject to the applicable zoning district regulations in effect prior to October 25, 1995, except that:

- (a) any reduction or elimination of existing #accessory# off-street parking spaces that were required under the applicable provisions in effect prior to October 25, 1995 shall not be permitted;
- (b) #enlargements#, #extensions# or any increase in the number of off-street parking spaces within such off-street parking facilities shall be permitted by the City Planning Commission:

(1) where the proposed increase in off-street parking spaces occurs in a #building developed# without the provision of parking, the Commission may authorize up to 15 off-street parking spaces pursuant to the provisions of Section 16-341 (Limited increase in parking spaces for existing buildings without parking);

(2) where the proposed increase occurs in an existing off-street parking facility, and such proposed increase results in a capacity not otherwise allowed under the applicable regulations of Section 16-10 (PERMITTED OFF-STREET PARKING IN LONG ISLAND CITY), the Commission may permit such an increase, pursuant to the applicable provisions of Section 16-35 (Special Permits), inclusive;

16-10 PERMITTED OFF-STREET PARKING IN LONG ISLAND CITY

Off-street parking spaces located within #accessory# offstreet parking facilities, #public parking lots# and #public parking garages# in #Long Island City# shall be allowed as set forth in this Section, inclusive.

16-11 Permitted Parking for Residences

#Accessory# off-street parking spaces are permitted for #residences# in #developments# or #enlargements#, as follows:

- (a) within Subarea A, #accessory# off-street parking spaces may be provided for not more than 50 percent of the total number of new #dwelling units# contained in the #development# or #enlargement#, or 200 spaces, whichever is less.
- (b) within Subareas B and C, #accessory# off-street
 parking spaces may be provided for not more than
 100 percent of the total number of new #dwelling
 units# contained in the #development# or
 #enlargement#.

All such #accessory# off-street parking spaces shall be used exclusively by the occupants of the #residential development# or #enlargement#.

Permitted Parking for Non-Residential Uses

#Accessory# off-street parking spaces are permitted for non-#residential uses# in #developments# or #enlargements#, as follows:

(a) #Transient hotels#

For #transient hotel developments# or #enlargements#, a maximum of 150 #accessory# offstreet parking spaces are permitted if there is only one entrance to the #accessory group parking facility# and a maximum of 225 #accessory# offstreet parking spaces are permitted if there are two or more entrances. In no event may the number of parking spaces exceed 50 percent of the number of new #transient hotel# rooms. All such parking spaces shall be used primarily for the personnel, guests and occupants of the #transient hotel#.

(b) <u>Hospitals</u>

For hospital #developments# or #enlargements# in Subarea A, a maximum of 150 #accessory# offstreet parking spaces, open or enclosed, are permitted if there is only one entrance to the #accessory# group parking facility and a maximum of 225 #accessory# off-street parking spaces, open or enclosed, are permitted if there are two or more entrances.

For hospital #developments# or #enlargements# within Subareas B and C, #accessory# off-street parking may be provided in accordance with the underlying district regulations.

All such parking spaces are to be used exclusively by the hospital staff, patients and visitors.

(c) Other #commercial#, #community facility# and #manufacturing uses#

For #developments# or #enlargements# in Subarea A comprising #community facility uses# other than hospitals, #commercial uses# other than #transient hotels#, and #manufacturing uses#, the maximum number of #accessory# off-street parking spaces permitted shall not exceed one space per 4,000 square feet of such #community facility#, #commercial# or #manufacturing floor area#, or 100 spaces, whichever is less. All such parking spaces shall be used exclusively by the tenants or employees of the #development# or #enlargement# and shall not be available to the public.

Within Subareas B and C, the maximum number of #accessory# off-street parking spaces permitted for each #development#, #enlargement#, or alteration shall not exceed one space per 4,000 square feet of #floor area# or 100 spaces, whichever is less. In the event that the permitted number of #accessory# off-street spaces would be less than 15, an #accessory# parking facility of up to 15 spaces may be provided. All spaces shall be used exclusively by the tenants

or employees of the #development# or #enlargement# and shall not be available to the public.

16-13 Permitted Parking for Zoning Lots with Multiple Uses

Where a #development# or #enlargement# contains a combination of #uses# for which parking regulations are set forth in Sections 16-11 (Permitted Parking for Residences), and 16-12 (Permitted Parking for Non-Residential Uses), the number of #accessory# off-street parking spaces for all such #uses# shall not exceed the number of spaces permitted for each #use# in accordance with the provisions of such Sections. However, in no event shall the maximum number exceed 225 #accessory# off-street parking spaces. The exclusive or primary #use# provisions of Sections 16-11 and 16-12 shall be applicable to the number of spaces provided for each #use#.

16-14 Permitted Parking in Public Parking Lots

No #public parking lots# shall not be permitted within #Long Island City#, except where authorized by the City Planning Commission in accordance with the provisions of Section 16-342 (Public parking lots).

16-15 Permitted Parking for Public Parking Garages

#Public parking garages# may be #developed# or #enlarged# with #Long Island City# in accordance with the underlying district regulations. However, within Subarea C, notwithstanding any underlying district regulations, #public parking garages# with a maximum capacity of 150 spaces are permitted as-of-right within any zoning district.

16-16 Permitted Parking for Car Sharing Vehicles and Commercial Vehicles

#Car sharing vehicles# and commercial vehicle parking for motor vehicles not exceeding a length of 20 feet shall be permitted as follows:

(a) #Accessory# off-street parking facilities

#Car sharing vehicles# may occupy parking spaces in an #accessory# off-street parking facility, provided that such #car sharing vehicles# shall not exceed 20 percent of all parking spaces in such facility, or five spaces, whichever is greater. #Accessory residential# off-street parking spaces shall be made available to the occupant of a #residence# to which it is #accessory# within 30 days after written request therefore is made to the landlord.

(b) #Public parking garages# and #public parking lots#

- (1) #Car sharing vehicles# shall be permitted within #public parking garages# and, where authorized pursuant to Section 16-342, #public parking lots#, provided such vehicles do not exceed, in total, 40 percent of the total number of parking spaces permitted.
- (2) Commercial vehicle parking for motor vehicles not exceeding a length of 20 feet shall be permitted within #public parking garages# and, where authorized pursuant to Section 16-342 #public parking lots#, provided that the total amount of parking spaces occupied by commercial vehicles, shall not exceed 10 percent of the total number of parking spaces permitted, or 10 spaces, whichever is less.

16-20 SPECIAL RULES FOR LONG ISLAND CITY PARKING FACILITIES

All #accessory# off-street parking facilities, #public parking lots# and #public parking garages developed# or #enlarged# after October 25, 1995 in #Long Island City# shall comply with the applicable provisions of this Section, inclusive.

16-21 Off-Site Parking

No #accessory# off-street parking spaces shall be located on a #zoning lot# other than the same #zoning lot# as the #use# to which they are #accessory#.

16-22 Enclosure, Surfacing and Screening Requirements

All #accessory# off-street parking spaces shall be located within a #completely enclosed building#, with the exception of:

- (a) parking spaces #accessory# to a hospital, as listed in Use Group 4; and
- (b) up to 15 off-street parking spaces #accessory# to #commercial uses# other than a #transient hotel#, as listed in Use Group 5, #community facility uses# other than hospitals, or #manufacturing use#.

16-23 Curb Cut Restrictions

In addition to the provisions of this Section, inclusive, additional restrictions on curb cuts in #Long Island City# are found in the following Special Purpose Districts:

(a) the #Special Long Island City Mixed Use District#, as set forth in paragraph (b) of Section 117-54 (Off-Street Parking and Loading Regulations); and (b) the #Special Southern Hunters Point District#, as set forth in Section 125-55 (Location of Curb Cuts).

16-231 Location of curb cuts

For #accessory# off-street parking facilities, #public parking lots# and #public parking garages#, curb cuts accessing entrances and exits to such parking facilities:

- (a) shall not be permitted within 50 feet of the intersection of any two #street lines#, except where the Commissioner of Buildings certifies that such location is not hazardous to traffic safety, is not likely to create traffic congestion and will not unduly inhibit surface traffic or pedestrian flow. The Commissioner of Buildings may refer such matter to the Department of Transportation, or its successor, for a report; and
- (b) for #accessory# off-street parking facilities and
 #parking garages#, such curb cuts shall not be
 located on a #wide streets# designated on Map 2
 (Locations where curb cuts are prohibited) in
 Appendix A of this Chapter, except where
 authorized pursuant to Section 16-343 (Curb cuts).

16-24 Minimum and Maximum Size of Parking Facilities

The gross unobstructed surface area, in square feet, of a permitted #accessory group parking facility# including stalls, aisles, driveways and maneuvering areas shall not exceed 200 times the number of #accessory# off-street parking spaces provided. This size limitation shall not be applicable to off-street parking spaces permitted under the provisions of paragraph (c) of Section 16-12 (Permitted Parking for Non-Residential Uses) where such spaces are exclusively #accessory#, no-charge, self-parking spaces in enclosed facilities with a capacity limited to 100 automobiles. In such facilities, the gross unobstructed surface area, in square feet, shall not exceed 300 times the number of #accessory# off-street parking spaces provided.

16-30 AUTHORIZATIONS AND SPECIAL PERMITS

16-31 General Provisions

The City Planning Commission may grant authorizations and special permits, pursuant to Sections 16-34, inclusive, and 16-35, inclusive.

All such special permits and authorizations, in addition to meeting the requirements, conditions and safeguards prescribed by the Commission, shall conform to and comply with all of the applicable zoning district regulations of the Zoning Resolution, except as otherwise specified herein.

16-32 Requirements for Applications

An application to the City Planning Commission for the grant of a special permit or authorization under the provisions of this Section shall include a site plan showing the location of all #buildings or other structures# on the site, the location of all vehicular entrances and exits and off-street parking spaces, and such other information as may be required by the Commission.

16-33 Relationship to Public Improvement Projects

In all cases, the City Planning Commission shall deny a special permit application or authorization whenever the #use# will interfere with a public improvement project (including housing, highways, public #buildings# or facilities, redevelopment or renewal projects, or rights-of-way for sewers, transit, or other public facilities) which is approved by or pending before the City Council or the Commission, as determined from the Calendar of each agency issued prior to the date of the public meeting on the application for a special permit or authorization.

$\frac{16\text{-}34}{Authorizations}$

<u>16-341</u>

Limited increase in parking spaces for existing buildings without parking

The City Planning Commission may, by authorization, subject to the otherwise applicable zoning district regulations, allow onsite enclosed #accessory# off-street parking facilities with a maximum capacity of 15 spaces in existing #buildings#, provided that the Commission finds that:

- (a) the #building# does not have #accessory# off-street parking spaces;
- (b) such parking spaces are needed for and will be used exclusively by the occupants of the #use# to which they are #accessory#, except that #car sharing vehicles# may occupy #accessory# off-street parking spaces; however, the number of spaces so occupied shall not exceed five spaces or 20 percent of all such parking spaces, whichever is greater. For the purposes of this paragraph, (b), such need shall exist where there are special circumstances and there are no reasonably viable alternatives to onsite enclosed parking spaces;
- (c) the parking spaces will not create or contribute to serious traffic congestion and will not unduly inhibit surface traffic;
- (d) the parking spaces will not adversely affect pedestrian movement;

- the parking spaces will not be incompatible with, or adversely affect, adjacent #uses# including #uses# within the #building#; and
- <u>(f)</u> the curb cut accessing such parking spaces will not be inconsistent with the character of the existing

16-342 Public parking lots

The City Planning Commission may authorize #public parking lots# with a capacity of not more than 150 spaces in #Long Island City#, provided that the otherwise applicable regulations set forth in Sections 36-55 or 44-44 (Surfacing), and Sections 36-56 or 44-45 (Screening) are met.

As a condition for authorizing any such #public parking lots#, the Commission shall make the following findings:

- (a) such #use# will not be incompatible with, or adversely affect, the growth and development of #uses# comprising vital and essential functions in the general area within which such #use# is to be
- <u>(b)</u> such #use# will not create or contribute to serious traffic congestion and will not unduly inhibit vehicular and pedestrian movement;
- such #use# is so located as to draw a minimum of <u>(c)</u> vehicular traffic to and through local #residential streets#; and
- the #streets# providing access to such #use# will be (<u>d</u>) adequate to handle the traffic generated thereby.

The City Planning Commission may prescribe appropriate conditions and safeguards to minimize adverse effects on the character of the surrounding area, including limitations on #signs#, or requirements for shielding of floodlights and for locations of entrances and exits.

16-343 <u>Curb cuts</u>

The City Planning Commission may authorize, subject to the applicable zoning district regulations, curb cuts located on a #wide street# provided the Commission finds that a curb cut at such a location:

- <u>(a)</u> is not hazardous to traffic safety;
- <u>(b)</u> will not create or contribute to serious traffic congestion, or unduly inhibit vehicular movement;
- <u>(c)</u> will not adversely affect pedestrian movement;
- will not interfere with the efficient functioning of (<u>d</u>) bus lanes, specially designated #streets# and public transit facilities; and
- will not be inconsistent with the character of the <u>(e)</u> existing streetscape.

16-35 Special Permits

Accessory off-street parking spaces

The City Planning Commission may, by special permit, subject to the otherwise applicable zoning district regulations, allow onsite or off-site, open or enclosed, #accessory# off-street parking facilities with any capacity not otherwise allowed under Section 16-10 (PERMITTED OFF-STREET PARKING IN LONG ISLAND CITY), provided the Commission finds that:

- <u>(a)</u> such parking spaces are needed for, and will be used by, the occupants, visitors, customers or employees of the #use# to which they are #accessory#, except that #car sharing vehicles# may occupy #accessory# off-street parking spaces; $\underline{\text{however, the number of spaces so occupied shall not}}$ exceed five spaces or 20 percent of all such parking spaces, whichever is greater;
- <u>(b</u> within the vicinity of the site, there are insufficient parking spaces available;
- the facility will not create or contribute to serious (c) traffic congestion nor will unduly inhibit vehicular and pedestrian movement;
- (<u>d</u>) the facility is so located as to draw a minimum of vehicular traffic to and through local #residential streets#: and
- adequate reservoir space is provided at the <u>(e)</u> vehicular entrance to accommodate vehicles equivalent in number to 20 percent of the total number of parking spaces, up to 50 parking spaces, and five percent of any spaces in excess of 200 parking spaces, but in no event shall such reservoir spaces be required for more than 50 vehicles. However, in the case of a facility with a capacity of 10 vehicles or less, the Commission may waive this finding.

The City Planning Commission may prescribe appropriate conditions and safeguards to minimize adverse effects on the character of the surrounding area, including traffic improvements, if necessary, and limitations on #signs# or requirements for shielding or floodlights or for locations of entrances and exits.

16-352Public parking garages and public parking lots

The City Planning Commission may, by special permit, allow #public parking garages# and #public parking lots# not otherwise permitted, pursuant to the applicable provisions of Section 74-52 (Parking Garages or Public Parking Lots in High Density Central Areas).

Appendix A **Long Island City Parking Maps**

Map 1 - #Long Island City# and Subareas $\underline{Map\ 2-Locations\ where\ curb\ cuts\ are\ prohibited}$

Article II: Residence District Regulations

Chapter 3

Residential Bulk Regulations in Residence Districts

* * *

23-635

Special bulk regulations for certain sites in Community District 4, Borough of Manhattan

Within the boundaries of Community District 4 in the Borough of Manhattan, excluding the #Special Clinton District#, for #developments# or #enlargements# in R8 Districts without a letter suffix, on #zoning lots# larger than 1.5 acres that include #residences# for which #public funding#, as defined in Section 23-911 (General definitions) is committed to be provided, the City Planning Commission may authorize modifications of height and setback regulations and in conjunction therewith red of required off street parking, provided the Commission finds that such modifications will facilitate the provision of such #residences#, and such modifications will not unduly obstruct access of light and air to the detriment of the occupants or users of #buildings# on the #zoning lot# or nearby properties, #open space# or #streets# and that the redu ensistent with the needs of the residents. Prior to issuing a building permit for any #development# or #enlargement# utilizing modifications granted by this authorization, the Department of Buildings shall be furnished with written notice of a commitment from the appropriate funding agency for the provision of such #public funding#.

The Commission may prescribe appropriate conditions and safeguards to minimize adverse effects on the character of the surrounding area.

Chapter 5

Accessory Off-Street Parking and Loading Regulations

* * 25-023

Applicability of regulations in the Manhattan Core and Long Island City Community Districts 1, 2, 3, 4, 5, 6, 7 and 8 in the Borough of Manhattan and a Portion of Community Districts 1 and 2 in the Borough of Queens

Special regulations governing permitted or required #accessory# off-street parking and loading in the #Manhattan Core# are set forth in Article 1, Chapter 3-, and special regulations governing #accessory# off-street parking in #Long Island City#, as defined in Section 16-02 (Definitions), are set forth in Article 1, Chapter 6.

Article III: Commercial District Regulations

Chapter 2

Use Regulations

32-17

Use Group 8

C2 C4 C6 C8

C. Automotive Service Establishments

Automobile rental establishments, except that in Community Districts 1, 2, 3, 4, 5, 6, 7 and 8 in the Borough of Manhattan and a portion of Community Districts 1 and 2 in the Borough of Queens, in #Long Island City#, as defined in Section 16-02 (Definitions), -the number of automobiles that may be stored in such establishments in C2, C4 or C6 Districts shall not exceed 100 spaces and the maximum size in square feet of such storage area shall not exceed 200 times the number of parking spaces provided, exclusive of entrance/exit ramps #Public parking garages# or #public parking lots# with capacity of 150 spaces or less, subject to the provisions set forth for #accessory# off-street parking spaces in Sections 36-53 (Width of Curb Cuts and Location of Access to the Street), 36-55 (Surfacing) and 36-56 (Screening), and provided that such #public parking lots# are not permitted as of right in C6-1A Districts and such #public parking garages# are not permitted as of right in C2-5, C2-6, C2-7, C2-8, C4-5, C4-5A, C4-5X, C4-6, C4-7, C6, C8-4, M1-4, M1-5, M1-6, M2-3, M2-4 or M3-2 Districts. #Public parking garages# may be open or enclosed, provided that no portion of such #use# shall be located on a roof other than a roof which is immediately above a #cellar# or #basement#.

In the #Manhattan Core# Community Districts 1, 2, 3, 4, 5, 6, 7 and 8 in the Borough of Manhattan and a portion of Community Districts 1 and 2 in the Borough of Queens, these #uses# are subject to the provisions of Article I, Chapter 3-, and in #Long Island City#, as defined in Section 16-02 (Definitions), such #uses# are subject to the provisions of Article 1, Chapter 6.

32-21 **Use Group 12**

C4~C6~C7~C8

D. Automotive Service Establishments

#Public parking garages# or #public parking lots# with capacity of 150 spaces or less, subject to the provisions set forth for #accessory# off-street parking spaces in Sections 36-53 (Width of Curb Cuts and Location of Access to the Street), 36-55 (Surfacing) and 36-56 (Screening), and provided that such #public parking lots# are not permitted as-of-right in C7 Districts and such #public parking garages# are not permitted as-of-right in C4-5, C4-6, C4-7, C6, C8-4, M1-4, M1-5, M1- $\bar{6}$, M2-3, M2-4 or M3-2 Districts. #Public parking garages# may be open or enclosed, provided that no portion of such #use# shall be located on a roof other than a roof which is immediately above a #cellar# or #basement#.

In the #Manhattan Core#, Community Districts 1, 2, 3, 4, 5, 6, 7 and 8 in the Borough of Manhattan and a portion of Community Districts 1 and 2 in the Borough of Queens, these #uses# are subject to the provisions of Article I, Chapter 3-, and in #Long <u>Island City#, as defined in Section 16-02</u> (Definitions), such #uses# are subject to the provisions of Article 1, Chapter 6.

32-32

By the City Planning Commission

#Public parking garages#*:

Limited in capacity to 100 spaces

C2-1 C2-2 C2-3 C2-4 C4-1 C4-2 C4-3 C4-4 C7 C8-1 C8-2 C8-3

With capacity of more than 150 spaces

 $C2\text{-}5\ C2\text{-}6\ C2\text{-}7\ C2\text{-}8\ C4\text{-}5\ C4\text{-}6\ C4\text{-}7\ C5\ C6\ C7\ C8\text{-}4$ With any capacity

#Public parking lots#*:

Limited in capacity to 100 spaces

 $\mathrm{C2}\;\mathrm{C4}\;\mathrm{C6}\;\mathrm{C7}\;\mathrm{C8}$

With capacity of more than 150 spaces

C5 C7

Article 1, Chapter 6.

With any capacity

* In the #Manhattan Core#, Community Districts 1, 2, 3, 4, 5, 6, 7 and 8 in the Borough of Manhattan and a portion of Community Districts 1 and 2 in the Borough of Queens, these #uses# are subject to the provisions of Article I, Chapter 3-, and in #Long Island City#, as defined in Section 16-02 (Definitions), such #uses# are subject to the provisions of

Article III: Commercial District Regulations

Chapter 6

Accessory Off-Street Parking and Loading Regulations

36-024

Applicability of regulations in the Manhattan Core and Long Island City Community Districts 1, 2, 3, 4, 5, 6, 7 and 8 in the Borough of Manhattan and a portion of Community Districts 1 and 2 in the Borough of Queens

Special regulations governing permitted or required #accessory# off-street parking and loading in the #Manhattan Core# are set forth in Article I, Chapter 3-, and special regulations governing #accessory# off-street parking in #I Island City#, as defined in Section 16-02 (Definitions), are set forth in Article 1, Chapter 6.

Article IV: Manufacturing District Regulations

Chapter 2

Use Regulations

* * * 42-12

Use Groups 3A, 6A, 6B, 6D, 6F, 7B, 7C, 7D, 7E, 8, 9B, 9C, 10A, 10B, 10C, 11, 12A, 12C, 12D, 12E, 13, 14 and 16

Use Group 3A shall be limited to Museums that are ancillary to existing Motion Picture Production Studios or Radio or Television Studios, provided they are located within 500 feet of such studios and do not exceed 75,000 square feet of #floor

Use Groups 6A except that foodstores, including supermarkets, grocery stores or delicatessen stores, shall be limited to 10,000 square feet of #floor area# per establishment, 6B, 6D, 6F, 7B, 7C, 7D, 7E, 8, 9B, 9C, 10A, 10B, 10C, 11, 12A, 12C, 12D, 12E, 13, 14 and 16 as set forth in Sections 32-15 to 32-23, inclusive, and Section 32-25. However, in Community District 1, in the Borough of the Bronx, in M1-4 Districts, foodstores, including supermarkets, grocery stores or delicatessen stores, shall be limited to 30,000 square feet of #floor area# per establishment.

Use Group 10A shall be limited to depositories for storage of office records, microfilm or computer tapes, or for data processing; docks for ferries; office or business machine stores, sales or rental; photographic or motion picture production studios; and radio or television studios.

In the #Manhattan Core# Community Districts 1, 2, 3, 4, 5, 6, 7 and 8 in the Borough of Manhattan and a portion of Community Districts 1 and 2 in the Borough of Que automobile rental establishments, #public parking garages# and #public parking lots# in Use Group 8C and 12D are subject to the provisions of Article I, Chapter 3-, and in #Long Island City#, as defined in Section 16-02 (Definitions), #public parking garages# and #public parking lots# in Use Group 8C and 12D are subject to the provisions of Article I, Chapter 6.

42-32

By the City Planning Commission

In the districts indicated, the following #uses# are permitted by special permit of the City Planning Commission, in accordance with standards set forth in Article VII, Chapter 4.

M1-1 M1-2 M1-3 M2-1 M2-2 M3-1

#Public parking garages#** with capacity of more than 150

M1-4 M1-5 M1-6 M2-3 M2-4 M3-2 #Public parking garages#** with any capacity

#Public parking lots# with capacity of more than 150 spaces*

** In the #Manhattan Core#, Community Districts 1, 2, 3, 4, 5, 6, 7 and 8 in the Borough of Manhattan and a portion of Community Districts 1 and 2 in the Borough of Queens, these #uses# are subject to the provisions of Article 1, Chapter 3. and in #Long Island City#, as defined in Section 16-02 (Definitions), such #uses# are subject to the provisions of Article 1, Chapter 6.

* * * Chapter 4

Accessory Off-Street Parking and Loading Regulations

44-022

Applicability of regulations in the Manhattan Core and Long Island City Community Districts 1, 2, 3, 4, 5, 6, 7 and 8 in the Borough of Manhattan and a portion of Community Districts 1 and 2 in the Borough of

Special regulations governing permitted or requir #accessory# off-street parking <u>and loading in the #Manhattan</u> Core# are set forth in Article I, Chapter 3-, and special regulations governing #accessory# off-street parking in #Long Island City#, as defined in Section 16-02 (Definitions), are set forth in Article I, Chapter 6.

Article V: Non-Conforming Uses and Non-Complying Buildings

Chapter 2 - Non-Conforming Uses

General Provisions

For the purposes of this Chapter, a change of #use# is a change to another #use# listed in the same or any other Use Group. However, a change in ownership or occupancy shall not, by itself, constitute a change of #use#.

A #non-conforming use# may be changed to any conforming #use#, and the applicable district #bulk# regulations and #accessory# off-street parking requirements shall not apply to such change of #use# or to alterations made in order to accommodate such conforming #use#, but shall apply to any #enlargement#.

In all zoning districts which mandate compliance with the Quality Housing Program, the provisions of Article II, Chapter 8, shall apply to such change of #use#

However, notwithstanding the provisions above, in Manhattan Community Districts 1, 2, 3, 4, 5 and 6, Brooklyn Community Districts 1, 2, 6 and 8, and Queens Community Districts 1 and 2, the #conversion# of non-#residential floor area# to #residences# shall be subject to the provisions of Article I, Chapter 5 (Residential Conversion within Existing Buildings), unless such #conversions# meet the requirements for #residences# of Article II (Residence District Regulations).

A #non-conforming use# may be changed to another #nonconforming use# only in accordance with the provisions of this Chapter.

Any such change of #use# permitted by this Chapter shall conform to the applicable district regulations on #accessory# off-street loading berths as set forth in Section 52-41 (General Provisions) and on #accessory signs#, except that in #Residence Districts# such change shall conform to the regulations on #accessory signs# applicable in a C1 District.

In the #Manhattan Core#, Community Districts 1, 2, 3, 4, 5, 6, 7 and 8 in the Borough of Manhattan and a portion of Community Districts 1 and 2 in the Borough of Queens, a #non-conforming use# may be changed to an automobile rental establishment, #public parking garage# or #public

parking lot# in Use Groups 8 and 12D only pursuant to the provisions of Article I, Chapter 3-, and in #Long Island City#, as defined in Section 16-02 (Definitions), a #non-conforming use# may be changed to a #public parking garage# or #public parking lot# in Use Groups 8 and 12D only pursuant to the provisions of Article I, Chapter 6.

In the case of a conflict between these provisions and retail continuity provisions that apply to the ground floor of #buildings#, a #non-conforming use# on the ground floor in such #building# may be changed only to a #conforming use#.

General Provisions

For #non-conforming use# in #Residence Districts#, #accessory# off-street parking spaces or loading berths shall be subject to the provisions of Sections 25-66 or 25-77 (Screening).

In the #Manhattan Core# Community Districts 1, 2, 3. 7 and 8 in the Borough of Manhattan and a portion of Community Districts 1 and 2 in the Borough of Queens, #enlargements# or #extensions# of #nonconforming uses# which involve the provision of off-street parking are subject to the regulations set forth in Article I, Chapter 3-, and in #Long Island City#, as defined in Section 16-02 (Definitions), such #enlargements# or #extensions# are subject to the regulations set forth in Article I, Chapter 6.

In the case of a conflict between these provisions and retail continuity provisions that apply to the ground floor of #buildings#, a #non-conforming use# on the ground floor in such #building# may be changed only to a #conforming use#.

Article VII: Administration

Chapter 3

Special Permits by the Board of Standards and Appeals

73-45 **Modification of Off-Site Parking Provisions**

In all districts, the Board of Standards and Appeals may modify the provisions regulating the location of #accessory# off-street parking spaces provided off the site, in accordance with the provisions of this Section which are applicable in the specified district. However, in no event shall #accessory# offstreet parking spaces be permitted off-site in a #public parking garage#.

This Section shall not apply to the #Manhattan Core# Manhattan where the regulations set forth in Article I, Chapter 3, shall apply.

In all cases, the Board may impose appropriate conditions and safeguards to minimize adverse effects on the character of the surrounding area.

73-47

Rental of Accessory Off-Street Parking Spaces to Non-Residents

In C1 or C5 Districts, for a term not to exceed five years, the Board of Standards and Appeals may permit off-street parking spaces #accessory# to #residences# or #non-profit hospital staff dwellings# to be rented for periods of less than one week, to persons who are not occupants of such #residences# or #non-profit hospital staff dwellings#, provided that such rental of spaces conforms to the provisions set forth in Section 36-46 (Restrictions on Use of Accessory Off-Street Parking Spaces) and that the following special findings are made:

- that the number of spaces to be rented or the location of access, thereto, is such as to draw a minimum of vehicular traffic to and through #streets# having predominantly #residential# frontages;
- (b) that the total number of spaces to be rented to nonresidents does not exceed 100; and
- that where the total number of spaces to be rented (c) to nonresidents exceeds 20, reservoir space is provided at the vehicular entrance to accommodate 10 automobiles or 20 percent of the spaces so rented, whichever amount is less.

The Board may impose appropriate conditions and safeguards to minimize adverse effects on the character of the surrounding area, including limitations on #signs# or requirements for the shielding of floodlights. This Section shall not apply to the #Manhattan Core# Community Districts 1, 2, 3, 4, 5, 6, 7 and 8 in the Bore Manhattan where the regulations set forth in Article I, Chapter 3, shall apply.

* * * 73-48

Exceptions to Maximum Size of Accessory Group Parking Facilities

The Board of Standards and Appeals may permit #accessory group parking facilities# with more than 150 spaces in #Commercial# or #Manufacturing Districts# or for hospital and related facilities in #Residence Districts# in accordance with the provisions of this Section provided that such provisions shall not apply to #accessory# off-street parking spaces provided in #public parking garages# in accordance with the provisions of Section 36-57 or 44-46 (Accessory Off-Street Parking Spaces in Public Parking Garages).

This Section shall not apply to $\underline{\text{the }\#\text{Manhattan Core}\#}$ Community Districts 1, 2, 3, 4, 5, 6, 7 and 8 in the Borough of Manhattan where the regulations set forth in Article I, Chapter 3, shall apply.

74-52

Parking Garages or Public Parking Lots in High **Density Central Areas**

In C1-5, C1-6, C1-7, C1-8 or C1-9 Districts, the City Planning Commission may permit #public parking garages# or #public parking lots# with a capacity of not more than 100 spaces, and in C2-5, C2-6, C2-7, C2-8, C4-5, C4-5A, C4-5X, C4-6, C4-7, C6, C8-4, M1-4, M1-5, M1-6, M2-3, M2-4 or M3-2 Districts, the Commission may permit #public parking garages# with any capacity or #public parking lots# with more than 150 spaces, and in C5 and C6-1A Districts, the Commission may permit #public parking garages# or #public parking lots# with any capacity, provided that the applicable regulations set forth in Sections 36-53 (Width of Curb Cuts and Location of Access to the Street) or 44-43 (Location of Access to the Street), Sections 36-55 or 44-44 (Surfacing) and Sections 36-56 or 44-45 (Screening) are met.

The City Planning Commission may prescribe appropriate conditions and safeguards to minimize adverse effects on the character of the surrounding area including limitations on #signs#, or requirements for shielding of floodlights, for locations of entrances and exits, or for setback of any roof parking areas from #lot lines#.

This Section shall not apply to the #Manhattan Core# where the regulations set forth in Article I, Chapter 3, shall apply, except as provided in Section 13-06 (Previously Approved Special Permits or Authorizations).

74-53

Accessory Group Parking Facilities for Uses in Large-Scale Residential Developments or Large-Scale Community Facility Developments or Large-Scale **General Developments**

The City Planning Commission may permit #group parking facilities accessory# to #uses# in #large-scale residential developments# or #large-scale community facility developments# or #large-scale general developments# with more than the prescribed maximum number of parking spaces set forth in Sections 25-12, 36-12 and 44-12 (Maximum Size of Accessory Group Parking Facilities) or may permit modifications of the applicable provisions of Sections 25-11, 36-11 and 44-11 (General Provisions) so as to permit off-street parking spaces #accessory# to such #uses# to be located on the roof of a #building#.

As a condition of permitting such exceptions or modifications, the Commission shall make the following findings:

- that such #use# is so located as to draw a minimum (a) of vehicular traffic to and through local #streets# in residential areas;
- that such #use# has adequate reservoir space at the vehicular entrance to accommodate either 10 automobiles or five percent of the total parking spaces provided by the #use#, whichever amount is greater, but in no event shall such reservoir space be required for more than 50 automobiles;
- (c) that the #streets# providing access to such #use# will be adequate to handle the traffic generated thereby; and
- (d) that where roof parking is permitted, such roof parking is so located as not to impair the essential character or future use or development.

The City Planning Commission may prescribe appropriate conditions and safeguards to minimize adverse effects on the character of the surrounding area including requirements for shielding of floodlights, for locations of entrances and exits, or for setback of any roof parking areas from #lot lines#.

This Section shall not apply to the #Manhattan Core# Community Districts 1, 2, 3, 4, 5, 6, 7 and 8 in the Borough of Manhattan and a portion of Community Districts 1 and 2 in the Borough of Queens, where the regulations set forth in Article I, Chapter 3, shall apply, or to the #Long Island City#, as defined in Section 16-02 (Definitions), where the regulations set forth in Article I, Chapter 6 shall apply.

* * * **Article VIII: Special Purpose Districts**

* * *

Chapter 1 **Special Midtown District**

81-30

OFF-STREET PARKING AND OFF-STREET LOADING REGULATIONS

81-31 **General Provisions**

The regulations of Article I, Chapter 3 (Comprehensive Off-Street Parking and Loading Regulations in the Manhattan Core Comprehensive Off Street Parking Regulations in Community Districts 1. 2. 3. 4. 5. 6. 7 and 8 in the Borough of Manhattan and a portion of Community Districts 1 and 2 in the Borough of Queens) and the applicable underlying district regulations of Article III, Chapter 6, or Article IV, Chapter 4, relating to Off-Street Loading Regulations, shall apply throughout the #Special Midtown District#, except as otherwise provided in this Section.

Applicability of more restrictive provisions

In the event of a conflict between the provisions in this Chapter and those contained in Article I, Chapter 3, the n

trictive provisions shall apply. For the purpose herein, the more restrictive provisions shall be considered those which

fewer number of parking spaces;

- more exclusive use of parking spaces; and

more limited location of curb cuts

81-311

Prohibitions of off-street parking or off-street loading

Notwithstanding the provisions of Article I, Chapter 3, prohibitions of off-street parking facilities or #accessory# offstreet loading berths or restrictions as to their location or access, as provided in Sections 81-44 (Curb Cut Restrictions) or 81-84 (Mandatory Regulations and Prohibitions), may be waived only in accordance with the applicable provisions of Sections 81-44 or 81-84.

81-40

MANDATORY DISTRICT PLAN ELEMENTS

81-44

Curb Cut Restrictions

Along all avenues in Midtown and along 57th, 53rd, 42nd and 34th Streets, no driveway curb cuts for parking facilities or loading berths shall be permitted except for the following:

- the Commissioner of Buildings may approve a curb (a) cut where there are no alternative means of access to off-street loading berths from other #streets# bounding the #zoning lot#; or
- the City Planning Commission may authorize curb (b) cuts where such curb cuts are needed for required loading berths. Such loading berths must be adjacent to a fully enclosed maneuvering area on the #zoning lot# at least equal in area to the area of the required loading berth and arranged so as to permit head-in and head-out truck movements to and from the #zoning lot#. The City Planning Commission will refer such applications to the Department of Transportation for their comment.

In addition, for #zoning lots# with frontage along such avenues and #streets# in Midtown where curb cuts are prohibited, the Commissioner of Buildings may waive required off-street loading berths pursuant to the provisions set forth in Section 13-35 (Modification of Loading Berth Requirements).

Where a curb cut is permitted as indicated in this Section, the maximum width of such curb cut shall be 15 feet for oneway traffic and 25 feet for two-way traffic. These curb cut requirements shall be in addition to any other applicable City rules or regulations concerning driveway curb cuts.

The above exceptions do not apply to Fifth Avenue, or between 43rd and 50th Streets, to Seventh Avenue or Broadway and no curb cuts shall be permitted in these cases. Between 43rd and 50th Streets, access to #accessory# offstreet loading berths or off-street parking facilities shall not be permitted on Seventh Avenue or Broadway or, except where the length of a #narrow street block# frontage between the #street lines# of Seventh Avenue and Broadway exceeds 75 feet but is less than 125 feet, within 50 feet of the Seventh Avenue or Broadway #street line#. #Interior lots# between 43rd and 50th Streets with a #street# frontage only on Seventh Avenue or Broadway shall not contain loading berths.

81-70

SPECIAL REGULATIONS FOR THEATER SUBDISTRICT

81-73

Special Sign and Frontage Regulations

Special regulations for signs, transparency, banners and cano

Within that area of the Theater Subdistrict whose boundaries are described in Section 81-72 (Use Regulations Modified), the following provisions apply along #wide street# frontages. Within the Theater Subdistrict Core, the following provisions also apply along #narrow street# frontages.

At least 50 percent of the #street wall# of a (a) #development# or ground floor #enlargement# shall be glazed at the ground floor level with clear, untinted, transparent material and not more than 50 percent of such transparent surface shall be painted or obstructed with #signs#.

> For the purpose of the glazing requirements, the #street wall# surface at the ground floor level shall be measured from the floor to the height of the ceiling or 14 feet above grade, whichever is less, and shall exclude any area of #street wall# occupied by #accessory# off-street loading berths or entrances and exits to #accessory# off-street parking provided pursuant to the required under provisions of Section 81-30 (OFF-STREET PARKING AND OFFSTREET LOADING REGULATIONS). For the purposes of this Section, clear, unobstructed openings in the surface of a #street wall# provided for a stairway entrance into a subway relocated onto a #zoning lot# in accordance with the requirements of Section 81-46 (Off-Street Relocation or Renovation of a Subway Stair) or a through #block# connection

provided in accordance with the requirements of paragraph (h) of Section 37-53 (Design Standards for Pedestrian Circulation Spaces) shall be treated as transparent glazed surfaces.

Canopies (as defined in the Building Code) and (b) awnings shall not be permitted on the exterior of any #building#.

For the purposes of this Section, any #signs# which do not comply with the regulations of this Section may be continued for one year after May 13, 1982, provided that after the expiration of that period such #non-conforming sign# shall terminate; a #sign# which the Chairperson of the City Planning Commission certifies as an integral part of the #building# shall not be required to terminate.

Chapter 2

Special Lincoln Square District

OFF-STREET PARKING AND OFF-STREET LOADING REGULATIONS

The regulations of Article I, Chapter 3 (Comprehensive Off-Street Parking and Loading Regulations in the Manhattan Core Comprehensive Off Street Parking Regulations in Community Districts 1, 2, 3, 4, 5, 6, 7 and 8 in the Borough of Manhattan and a portion of Community Districts 1 and 2 in the Borough of Queens) and the applicable underlying district regulations of Article III, Chapter 6, relating to Off-Street Loading Regulations, shall apply in the #Special Lincoln Square District# except as otherwise provided in this Section. In addition, the entrances and exits to all off-street loading berths shall not be located on a #wide street# except by authorization as set forth in this Section.

#Accessory# off-street parking spaces

#Accessory# off-street parking spaces are permitted only by the applicable special permit of the City Planning Commission pursuant to Section <u>13-46</u> (Special Permits for Additional Parking Spaces), inclusive 13 561 (Accessory off street parking sp

(b) Curb cuts

> The City Planning Commission may authorize curb cuts within 50 feet of the intersection of any two #street lines#, or on #wide streets# where such curb cuts are needed for off-street loading berths, provided the location of such curb cuts meets the findings in Section 13 553 <u>13-441</u>.

Waiver of loading berth requirements

The City Planning Commission may authorize a waiver of the required off-street loading berths where the location of the required curb cuts would:

be hazardous to traffic safety; (1)

(2)create or contribute to serious traffic congestion or unduly inhibit vehicular and pedestrian movement; or

(3) interfere with the efficient functioning of bus lanes, specially designated streets or public transit facilities.

The Commission shall refer these applications to the Department of Transportation for its comments.

PUBLIC PARKING GARAGES

In that portion of the #Special Lincoln Square District# located within a C4 7 District, the City Planning Comm may permit #public parking garages# with any capacity pursuant to Section 74-52 (Parking Garages or Public Parking Lots in High Density Central Areas).

EXISTING PUBLICLY ACCESSIBLE OPEN AREAS OR OTHER PUBLIC AMENITIES

Chapter 4

Special Battery Park City District

GENERAL PURPOSES

* *

84-031 Special permit uses

The following #uses# are permitted only by special permit of the City Planning Commission:

In Zone A, #public parking garages# as provided for in C5

Districts, pursuant to Section 74 52.

As a condition precedent to the granting of such special permit, the Commission shall make a finding that such #use# is located so as to minimize adverse effects on existing or future development in nearby areas or on the use or enjoyment of the #Esplanade# or other public facilities.

* * * 84-10

ZONE A GENERAL DISTRICT REGULATIONS

84-14

Parking Regulations and Curb Cuts

84-141 Accessory off-street parking spaces

Except as provided in Section 84-142 (Accessory off-street parking spaces for buildings containing hotel uses), #accessory# off-street parking spaces may be provided only for #residential uses# subject to the provisions of this Section. The ownership requirement for #accessory# off-street parking is satisfied by an interest commensurate with the interest of the principal #use#. Such #accessory# parking spaces shall be #completely enclosed#. No portion of any #accessory# parking facility may be constructed at a height of more than 23 feet above #curb level#. Except as otherwise provided in this Section, no #accessory# off-site parking shall be permitted. ry# to #re #zoning lot# shall contain no more than 200 off street parking spaces or a number of spaces equal to 20 percent of the number of #dwelling units# on such #zoning lot#, whichever is less. The size in square feet of an #ac off-street parking facility, exclusive of entrance and exit ramps, shall not exceed 200 times the number of parking spaces provided.

#Accessory# parking facilities shall be constructed so that no exhaust vents open onto any #street# or park or onto the #Esplanade# and so that no portion of the facility, other than entrances and exits, is visible from adjoining #zoning lots#, #streets# or parks or the #Esplanade#.

The City Planning Commission may, upon application, authorize permitted #accessory# off-street parking spaces to be located anywhere within Zone A without regard for #zoning lot lines#, provided that the Commission shall find

- (a) the #accessory# off-street parking spaces and required curb cuts are located within subzones A-1, A-2 or A-3 for #zoning lots# within subzones A-1, A-2 or A-3, or within subzones A-5 or A-6 for #zoning lots# in subzones A-5 or A-6, as indicated in Appendices 2 and 3; parking setbacks in Appendices 2.5 and 3.4; and curb cut locations in Appendices 2.6 and 3.5;
- (b) such #accessory# off-street parking spaces will be conveniently located in relation to the #buildings# containing #residences# to which such off-street spaces are #accessory#, and provided that all such spaces shall not be further than 600 feet from the nearest boundary of the #zoning lot# occupied by the #residences# to which they are #accessory#;
- such location of #accessory# off-street parking (c) spaces will permit better site planning;
- the #accessory# off-street parking facility will not $\left(\mathbf{d}\right)$ ereate or contribute to traffic congestion or unduly inhibit vehicular and pedestrian movement;
- ory# off street parking facility is located se as to draw a minimum of additional vehicular traffic to and through local residential #streets#; and
- such #accessory# off-street parking facility shall <u>(d)</u> contain parking spaces #accessory# to #residential uses# only-; and
- <u>(e)</u> such parking facility complies with the findings in paragraphs (c)(1), (c)(2) and (c)(4) of Section 13-46 (Special Permits for Additional Parking Spaces).

Whenever off-street parking spaces are authorized to be located without regard to #zoning lot lines# in accordance with the provisions of this Section, the number of spaces generated by each #building# shall be recorded in that building's certificate of occupancy (temporary and permanent). In addition, any certificate of occupancy for the #accessory# offstreet parking facility shall state the number of parking spaces authorized to be relocated from each #zoning lot#.

Accessory off-street parking spaces for buildings containing hotel uses

For the #zoning lot# south of First Place and east of Battery Place, #accessory# off-street parking spaces for hotel #uses# may be provided at the rate established for #transient hotels# in Section 13-12 (Permitted Parking for Non-Residential <u>Uses</u>) or 13-13 (Permitted Parking for Zoning Lots with Multiple Uses), as applicable. only in accordance with this Section. Such #accessory# parking facilities shall contain no more than 15 percent of the number of #transient hotel# ns or 225 spaces, whichever is less.

In the case of a #building# containing both #residential# and hotel #uses#, the number of #accessory# off-street parking spaces shall not exceed the number of spaces permitted for each #use# in accordance with this Section and Section 84- ${\bf 141} \ (Accessory \ of f-street \ parking \ spaces); \ however, \ in \ no$ event may the maximum number of #accessory# off street parking spaces exceed 225 spaces.

84-143 Off-street loading

Enclosed #accessory# off-street loading berths shall be provided $\,$ in conformity with the requirements set forth in the following table and under rules and regulations promulgated by the Commissioner of Buildings for the #uses# listed in the table.

REQUIRED OFF-STREET LOADING BERTHS

Type of #Use#	For #Floor Area# (in square feet)	Required Berths
Supermarkets	First 8,000	None
	Next 17,000	1
	Next 15.000	1

Each additional 15,000 or fraction thereof 1 Hotels First 100,000 None Next 200,000 1 Each additional 300,000 or fraction thereof 1

All required off street loading berths shall have a minimum length of 33 feet, a minimum width of 12 feet and a minimum vertical elearance of 14 feet, except that required off-street loading berths for hotels, as permitted by Section 84-12 (Use Regulations), shall be allowed to have a minimum vertical clearance of 12 feet.

Article IX - Special Purpose Districts

Chapter 1

Special Lower Manhattan District

OFF-STREET PARKING, LOADING AND CURB CUT REGULATIONS

The off-street parking regulations of Article 1, Chapter 3 (Comprehensive Off-Street Parking and Loading Regulations in the Manhattan Core Comprehensive Off Street Parking Regulations in Community Districts 1, 2, 3, 4, 5, 6, 7 and 8 in the Borough of Manhattan and a Portion of Community Districts 1 and 2 in the Borough of Queens) and the loading regulations of the underlying districts apply to the #Special Lower Manhattan District#, except as supplemented or modified by the provisions of this Section.

91-511

Authorization for off-site parking facilities for converted buildings

The City Planning Commission may authorize #accessory# residential off-site parking spaces for #non-residential buildings# erected prior to January 1, 1977, or portions thereof, that are #converted# to #residential use#, to be provided in a fully-enclosed #building# on a #zoning lot# within the #Special Lower Manhattan District# other than the #zoning lot# that contains the #residential use#, provided the Commission finds that:

- such #accessory# off-site parking spaces are (a) conveniently located in relation to the # residentialuse#, and in no case further than 600 feet from the #zoning lot# containing the #residential use#;
- (b) such location of the #accessory# off-site parking facility will permit better site planning for the #building converted# to #residential use#;
- the #accessory# off-site parking facility will not create or contribute to traffic congestion or unduly inhibit vehicular and pedestrian movement;
- that the #accessory# off site parking facility is located so as to draw a minimum of additional vehicular traffic to and through local residential
- <u>(c)</u> that such #accessory# off-site parking facility shall contain parking spaces #accessory# only to #residential uses#<u>-; and</u>
- <u>(d)</u> such parking facility complies with findings in $\underline{paragraphs}\;(c)(1),\,(c)(2)\;and\;\;(c)(4)of\;Section\;13\text{-}46$ (Special Permits for Additional Parking Spaces).

The number of #accessory# off-site parking spaces authorized in accordance with the provisions of this Section shall be recorded on the certificates of occupancy, temporary and permanent, for both the #residential use# and the #accessory# off-site parking facility.

Curb Cut Regulations

All curb cuts shall be prohibited on #streets# indicated on Map 5 in Appendix A, except that:

- The Commissioner of Buildings may approve a curb cut where there are no alternative means of access to required off-street loading berths from other #streets# bounding the #zoning lot#.
- (b) The City Planning Commission may authorize curb cuts for loading berths, provided:
 - such loading berths are adjacent to a fully enclosed maneuvering area on the #zoning lot#:
 - (2)such maneuvering area is at least equal in size to the area of the loading berth; and
 - (3) there is adequate space to permit head-in and head-out truck movements to and from the #zoning lot#.

The City Planning Commission may refer such applications to the Department of Transportation for comment.

- The City Planning Commission may authorize curb (c) cuts for #accessory# parking for #residences#, provided such curb cuts:
 - (1) will not create or contribute to serious traffic congestion or unduly inhibit vehicular and pedestrian movement; and
 - (2)will not interfere with the efficient

functioning of required pedestrian circulation spaces, or public transit facilities.

The City Planning Commission may refer such applications to the Department of Transportation for comment.

No curb cuts may be approved or authorized on Battery Place, Broad Street, Broadway, Liberty Street west of Broadway, Park Row South or Wall Street.

 $\underline{In\ addition,\ for\ \#zoning\ lots\#\ with\ frontage\ on\ \#streets\#}$ where curb cuts are prohibited, the Commissioner of Buildings may waive required off-street loading berths pursuant to the provisions set forth in Section 13-35 (Modification of Loading Berth Requirements).

Where a curb cut is approved or authorized pursuant to this Section, the maximum width of a curb cut, including splays, shall be 15 feet for a #street# with one-way traffic and 25 feet for a #street# with two-way traffic.

Chapter 2 Special Park Improvement District

GENERAL PURPOSES

92-05

Maximum Number of Accessory Off-Street Parking

Within the portion of the #Special Park Improvement District# located within the #Manhattan Core#, the $\underline{provisions\ of\ Article\ I,\ Chapter\ 3\ (Comprehensive\ Off-Street}$ Parking and Loading Regulations in the Manhattan Core) shall apply, inclusive. For all other portions of the #Special Park Improvement District#, the provisions of this Section shall apply.

In no case shall the number of #accessory# off-street parking spaces for a #residential use# exceed 40 percent of the number of #dwelling units#. In no case shall curb cuts for vehicular access be located on Fifth Avenue or Park Avenue or on a #street# within 50 feet of its intersection with the #street line# of Fifth Avenue or Park Avenue. No off-site #accessory# off-street parking facilities for any #use# shall be permitted within the Special District. All parking spaces #accessory# to #residences# shall be designed and operated exclusively for the long term storage of the private passenger motor vehicles used by the occupants of such #residences#.

The parking requirements set forth in Sections 25-21, 25-31, 36-21~or~36-31~shall not apply to any #development# for which the Commissioner of Buildings has certified that there is no way to provide the required parking spaces with access to a #street# in conformity with the provisions of this Section.

The maximum number of permitted, and the minimum number of required #accessory# off street parking space #zoning lots# in the area of the Special District located within Manhattan Community District 8, are Article I, Chapter 3.

Chapter 3

Special Hudson Yards District

GENERAL PURPOSES

Applicability of District Regulations

93-052

Applicability of Article I, Chapter 3

#Public parking lots# authorized pursuant to Section 13 552 prior to January 19, 2005, and #accessory# off-street parking facilities for which a special permit has been granted pursuant to 13 561 prior to January 19, 2005, may be renewed subject to the terms of such authorization or special permit.

The provisions of Article I, Chapter 3, in their entirety shall be applied to Subdistrict F. The following provisions of Article I, Chapter 3 governing #automated parking facilities#, as defined in Section 13-02 (Definitions), automobile rental establishments, commercial vehicle parking, and off-street loading berths shall apply to Subdistricts A, B, C, D and E, as applicable:

- for #automated parking facilities#, the provisions of (a) Section 13-101 (Calculating parking spaces in automated parking facilities), paragraph (b) of Section 13-25 (Reservoir Spaces), and paragraph (b) of Section 13-27 (Minimum and Maximum Size of Parking Facilities);
- (b) for automobile rental establishments, the provisions of Section 13-15 (Permitted Parking for Automobile Rental Establishments, paragraph (b) of Section 13-22 (Enclosure and Screening Requirements), Section 13-241 (Location of curb cuts), paragraph (b) of Section 13-242 (Maximum width of curb cuts), paragraph (c) Section 13-25, and paragraph (c) of Section 13-27;
- (c) for commercial vehicle parking, the provisions of Section 13-16 (Permitted Parking for Car Sharing Vehicles and Commercial Vehicles); and
- (d) for off-street loading berths, the provisions of Section 13-30 (OFF-STREET LOADING REGULATIONS IN THE MANHATTAN CORE), inclusive.

Additional provisions of Article I, Chapter 3, shall be applicable as specified in Section 93-80, inclusive.

93-80

OFF-STREET PARKING REGULATIONS

In Subdistricts A, B, C, D and E, the regulations governing permitted and required-#accessory# off-street parking spaces of Article I, Chapter 3 (Comprehensive Off-Street Parking and Loading Regulations in the Manhattan Core

Comprehensive Off Street Parking Regulations in Community Districts 1, 2, 3, 4, 5, 6, 7 and 8 in the Borough of Manhattan and a Portion of Community Districts 1 and 2 in the Borough of Queens) and Article II, Chapter 5; Article III, Chapter 6; and Article IV, Chapter 4 (Accessory Off-Street Parking and Loading Regulations) shall not apply except as set forth in this Section. In lieu thereof, the provisions of this Section, inclusive, shall apply.

In Subdistrict F, the regulations of Article I, Chapter 3, shall apply.

93-821

Permitted parking when the reservoir surplus is greater than or equal to zero

When the #reservoir surplus# is greater than or equal to zero, off-street parking spaces may be provided only in accordance with the provisions of this Section.

- For #residences#, #accessory# off-street parking spaces may be provided for not more than 30 percent of the total number of #dwelling units#, except that where such #dwelling units# are comprised of #low income floor area#, #moderate income floor area# or #middle income floor area#, as defined in Section 23-911, #accessory# off-street parking spaces may be provided for not more than eight percent of the total number of such #dwelling units#.
- For Use Group 5 #transient hotels#, the $\underline{applicable}$ (b) provisions of Section 13-12 (Permitted Parking for Non-Residential Uses) 13-131 shall apply with respect to the number of permitted #accessory# offstreet parking spaces, provided that the number of such spaces does not exceed 0.16 for every 1,000square feet of #floor area#.
- For Use Group 6B offices, not more than 0.16 (c) #accessory# off-street parking spaces may be provided for every 1,000 square feet of #floor area#.

93-822

Permitted parking when a reservoir deficit exists

When a #reservoir deficit# exists, additional off-street parking spaces may be provided in accordance with the provisions of this Section. However, this Section shall not apply in the Eastern Rail Yard Subarea A1.

- (a) The number of permitted #accessory# off-street parking spaces for Use Group 5 hotels may exceed 0.16 for every 1,000 square feet of #floor area#, up to the number permitted by the applicable provisions of Section 13-12 (Permitted Parking for Non-Residential Uses) Section 13 131.
- (b) The number of permitted #accessory# off-street parking spaces for Use Group 6B offices may be increased by up to 33 percent of the number permitted pursuant to Section 93-821, paragraph (b).

93-823

Parking permitted by special permit

When a #reservoir deficit# exists, the City Planning Commission may allow, by special permit, Use Group 6B offices to exceed the number of #accessory# off-street parking spaces permitted by Section 93-822, provided that: in ordance with the provisions of Section 13-561, except that finding (a) of Section 13-561 shall not apply.

- within the vicinity of the site, there are insufficient parking spaces available;
- the facility will not create or contribute to serious traffic congestion nor unduly inhibit vehicular and pedestrian movement;
- the facility is so located as to draw a minimum of vehicular traffic to and through local #residential streets#; and
- (d) adequate reservoir space is provided at the vehicular entrance to accommodate vehicles equivalent in number to 20 percent of the total number of parking spaces, up to 50 parking spaces, and five percent of any spaces in excess of 200 parking spaces, but in no event shall such reservoir spaces be required for more than 50 vehicles. However, in the case of a facility with a capacity of 10 vehicles or less, the Commission may waive this

In addition, the Commission shall find that the number of #accessory# off-street parking spaces in excess of the number permitted by Section 93-821, proposed to be added by the #development# or #enlargement# that is the subject of the application under review, does not exceed the #reservoir deficit#; and that such additional #accessory# off-street parking spaces, when added to the sum of the parking spaces specified in paragraphs (e)(2)(i), (e)(2)(ii) and (e)(2)(iii) of Section 93-821 does not exceed 5,905 spaces, except insofar as the limit of 5,905 spaces set forth in paragraph (e)(2) has been adjusted pursuant to the provisions of paragraph (e)(3) of Section 93-821. In making such finding, the Commission

shall not consider any prior certification or any special permit that has lapsed in accordance with the provisions of this Resolution.

* 93-83

Use and Location of Parking Facilities

The provisions of this Section shall apply to all off-street parking spaces within the #Special Hudson Yards District#.

- All off-street parking spaces #accessory# to #residences# shall be used exclusively by the occupants of such #residences#. Except in the Eastern Rail Yard Subarea A1, all off-street parking spaces #accessory# to Use Group 5 #transient hotels# and Use Group 6B offices may be made available for public use. No #accessory# offstreet parking spaces shall be located on a #zoning lot# other than the same #zoning lot# as the #use# to which they are #accessory#. The provisions of Section 13 141 (Location of accessory off street parking spaces), inclusive, shall apply.
- (b) All off-street parking spaces shall be located within facilities that, except for entrances and exits, are:
 - (1) entirely below the level of any #street# or publicly accessible open area upon which such facility, or portion thereof, fronts; or
 - (2) located, at every level above-grade, behind #commercial#, #community facility# or #residential floor area#, so that no portion of such parking facility is visible from adjoining #streets# or publicly accessible open areas.

Chapter 5 **Special Transit Land Use District**

95-00 GENERAL PURPOSES

* *

Special Regulations for Accessory Off-Street Parking and Curb Cuts

Within the portion of the #Special Transit Land Use District# located within the #Manhattan Core#, the provisions of Article I, Chapter 3 (Comprehensive Off-Street Parking and Loading Regulations in the Manhattan Core) shall apply, inclusive. For all other portions of the #Special Transit Land Use District#, the provisions of this Section shall apply.

On any #zoning lot# on which a transit easement volume is provided, the required #accessory# off-street parking requirements for #residential uses# of the applicable underlying districts shall be reduced to a maximum of 20

In no case within the Special District shall curb cuts for vehicular access be located on a #street# containing transit lines or on a #street# within 50 feet of its intersection with the #street lines# of such a #street#.

The #accessory# parking requirements shall not apply to any #development# or #enlargement# for which the Commissioner of Buildings has certified that there is no way to provide the required parking spaces with access to a #street# in conformity with the provisions of this Section.

Chapter 6

Special Clinton District

96-10

PRESERVATION AREA

96-111

Off-street parking regulations

#Accessory# off-street parking spaces, #public parking lots# or #public parking garages# are not permitted within the Preservation Area except by the applicable special permit as set forth in Section 13-46 (Special Permits for Additional Parking Spaces), inclusive Sections 13-561 (Accessory offstreet parking spaces) and 13-562 (Public parking garages and public parking lots)

In addition, the Commission shall find that:

- (a) the property has been or will be vacated pursuant to the provisions of Section 96-108; and
- the applicant has followed the relocation procedures (b) set forth in Section 96-23.

96-21

Special Regulations for 42nd Street Perimeter Area

The provisions of this Section shall apply in all #Commercial Districts# within the area bounded by the following:

(f) Special curb cut and parking provisions requires

> No curb cuts shall be permitted on 42nd Street. The parking provisions requirements of the #Special Hudson Yards District# shall apply within the 42nd Street Perimeter Area, as set forth in Section 93-80 (OFF-STREET PARKING REGULATIONS), except that such parking provisions requirements shall not apply to any #development# or #enlargement# for which a special permit was granted prior to January 19, 2005.

Any #development# or #enlargement# for which a building permit has been lawfully issued prior to December 31, 2004 shall comply with either the parking regulations in effect at the time the permit was issued, or the provisions requirements of this paragraph, (f).

Chapter 9

Special Madison Avenue Preservation District

99-00

GENERAL PURPOSES

99-06 **Off-Street Parking Regulations**

Within the portion of the #Special Madison Avenue District# located within the #Manhattan Core#, the provisions of Article I, Chapter 3 (Comprehensive Off-Street Parking and Loading Regulations in the Manhattan Core) shall apply, inclusive. For all other portions of the #Special Madison Avenue District#, the provisions of this Section shall apply.

Where #accessory# off-street parking is provided, in no case shall curb cuts for vehicular access be located on Madison Avenue or on a #street# within 50 feet of its intersection with the #street line# of Madison Avenue. No off-site #accessory# off-street parking facilities for any #use# shall be permitted within the Special District.

The maximum number of permitted, and the minimum number of required, #accessory# off-street parking spaces for #developments# or #enlargements# in the area of the Special District located within Community District 8 are set forth in Article I, Chapter 3.

Article X - Special Purpose Districts

Chapter 9 - Special Little Italy District

109-10

PRESERVATION AREA (Area A)

109-16

Parking Regulations

No #accessory# off-street parking is permitted or required for any #development# or #enlargement# in Area A, except as set

The City Planning Commission, by special permit, may allow #accessory# off-street parking facilities for any #development# or #enlargement# on a #zoning lot# <u>pursuant to the</u> applicable authorization or special permit in Article I, Chapter 3 (Comprehensive Off-Street Parking and Loading Regulations in the Manhattan Core). provided t

that such off street parking spaces be used solely as #accessory# parking facilities for #residential use# and that the number of such spaces shall not exc 20 percent of the total number of new #dwelling

that within the vicinity of the site there is insufficient parking space available; and

such parking facilities will not create or contribute to serious traffic congestion and will not unduly inhibit vehicular traffic or pedestrian flov

The Commission may prescribe appropriate conditions and safeguards to minimize adverse effects on the characte the surrounding area, including requirements for shielding color and intensity of lighting, location of entrances and exits.

HOUSTON STREET CORRIDOR (Area B)

109-35

Parking and Curb Cuts

Parking regulations

The parking regulations of the underlying district shall apply except that the City Planning Commission may permit additional #accessory# off street parking facilities, or a reduction in the required amount of such facilities, provided the following findings are made:

that in the ease of a reduction of such required facilities, there is sufficient parking available or, in the case of additional parking facilities, there is insufficient parking available within the vicinity of

hat such parking facilities will not create or contribute to serious traffic congestion and will not unduly inhibit vehicular traffic or nedestrian flow

on may prescribe appropriat safeguards to minimize adverse effects on the character of the surrounding area, including requirements for shielding color and intensity of lighting, screening and signage or for ention of entrane

<u>109-351</u>

Curb cut regulations

There shall be not more than one curb cut on each #street line# frontage of a #zoning lot#.

Article XI - Special Purpose Districts

Chapter 7

Special Long Island City Mixed Use District

117-02

General Provisions

In harmony with the general purposes and content of this Resolution and the general purposes of the #Special Long Island City Mixed Use District#, the regulations of this Chapter shall apply within the #Special Long Island City Mixed Use District#. The regulations of all other Chapters of this Resolution are applicable, except as modified, supplemented or superseded by the provisions of this Chapter. In the event of a conflict between the provisions of

this Chapter and other regulations of this Resolution, the provisions of this Chapter shall control.

191

Regulations relating to #accessory# parking (c) facilities, #public parking lots# and #public parking garages# within the Hunters Point Subdistrict, the Court Square Subdistrict and the Queens Plaza Subdistrict are set forth in Article I, Chapter 6 (Comprehensive Off-Street Parking Regulations in Long Island City) Chapter 3 (Comprehensive Off-Street Parking Regulations in Community Districts 1, 2, 3, 4, 5, 6, 7 and 8 in the Borough of Manhattan and in Portions of Community Districts 1 and 2 in the Borough of Queens), and such provisions are further modified by Section 117-54 (Off-street Parking and Loading Regulations).

117-54

Off-street Parking and Loading Regulations

- The off-street parking provisions of Article I, Chapter 6 Chapter 3, shall apply, except that:
 - the prohibition of curb cuts accessing entrances and exits to #accessory# offstreet parking facilities on certain #wide streets#, as set forth in paragraph (b) of Section 16-231 (Location of curb cuts), provisions of paragraph (b) of Section 13 142 (Additional regulations for permitted accessory off-street parking spaces)-shall also apply to Northern Boulevard, Crescent Street and 23rd Street; and
 - (2)the provisions of paragraph (c) of Section 16-12 (Permitted Parking for Non-Residential Uses) Section 13-133 (Community facility, commercial or manufacturing developments) shall be modified as follows: the maximum number of #accessory# off-street parking spaces permitted for a #development# or #enlargement# shall not exceed one space per 2,000 square feet of #floor area# or 250 spaces, whichever is less.
- (b) Curb cuts shall not be permitted within 40 feet of a #zoning lot line# that abuts the Sunnyside Yard.

Article XII - Special Purpose Districts

Chapter 1

Special Garment Center District

PRESERVATION AREA

121-11

Special Use Regulations

121-111 Use Group A

Changes of #use# to Use Group A #uses# are exempt from the #floor area# preservation requirements of Section 121-113. In Preservation Area P-1, in the case of a change of #use# of #floor area# to a Use Group 6B #use#, Use Group A #uses# may not be used to satisfy the preservation requirement. In Preservation Area P-2, in the case of a change of #use# of #floor area# to any #use# permitted by the underlying #use# regulations, Use Group A #uses# may not be used to satisfy the preservation requirement.

In Use Group 6A:

All #uses#

In Use Group 6C:

All #uses# except loan offices, telegraph offices and travel bureaus

In Use Group 6D:

All #uses#

In Use Group 9A:

Blueprinting or photostatting establishments

Musical instrument repair shops Printing establishments, limited to 2,500 square feet of #floor area# per establishment for production

Typewriter or other small business machine sales, rentals or repairs

In Use Group 12B:

All #uses#

Additional #uses#:

#Accessory uses#

Automobile rental establishments

#Public parking lots# and #public parking Gomprehensive Off Street Parking Regulations in Community Districts 1, 2,3, 4, 5, 6, 7 and 8 in the Borough of Manhattan)

Wholesale establishments, with a minimum of 15 percent of #accessory# storage

Wholesale showrooms

121-40

PARKING PROVISIONS FOR REQUIREMENTS IN

PRESERVATION AREA P-2

Within Preservation Area P-2, as shown in Appendix A of this Chapter, the underlying parking requirements shall not apply. In lieu thereof, the parking provisions regulations of the Special Hudson Yards District, as set forth in Section 93-80 (OFF-STREET PARKING) shall apply.

Chapter 3 **Special Mixed Use District**

123-70

PARKING AND LOADING

For #Special Mixed Use Districts# located within the #Manhattan Core#, the provisions of Article I, Chapter 3 (Comprehensive Off-Street Parking and Loading Regulations in the Manhattan Core) shall apply, inclusive, and for #Special Mixed Use Districts# located within #Long Island City#, as defined in Section 16-02 (Definitions), the provisions of Article I, Chapter 6 (Comprehensive Off-Street Parking Regulations in Long Island City) shall apply, inclusive. For all other #Special Mixed Use Districts#, the provisions of this Section, inclusive, shall apply.

Chapter 5

Special Southern Hunters Point District

125-50

PARKING REGULATIONS

The regulations governing permitted and required #accessory# off-street parking spaces of Article I, $\underline{\text{Chapter } 6}$ (Comprehensive Off-Street Parking Regulations in Long <u>Island City</u>) Chapter 3 (Comprehensive Off Street Parking Regulations in Community Districts 1, 2, 3, 4, 5, 6, 7 and 8 in the Borough of Manhattan and a Portion of Community Districts 1 and 2 in the Borough of Queens) and Article II, Chapter 5; Article III, Chapter 6; and Article IV, Chapter 4 (Accessory Off-Street Parking and Loading Regulations) shall apply, except as set forth in this Section.

125-53

Maximum Size of Permitted Accessory Group Parking

In the East River Subdistrict, Section <u>16-13 (Permitted Parking for Zoning Lots with Multiple Uses)</u> 13-134 (M use development) shall apply except that the maximum number of spaces shall be 780. Section 16-21 (Off-Site Parking) 13-141 (Location of accessory off street parking es) shall not apply.

In the Newtown Creek Subdistrict, Section 16-13 13-134 shall apply except that the maximum number of spaces shall not exceed 40 percent of the number of #dwelling units# within the #development# or #enlargement#.

Nos. 3, 4, 5 & 6 PIER 57

CD 4 C 130100 ZMM

IN THE MATTER OF an application submitted by submitted by Hudson River Park Trust and Hudson Eagle LLC pursuant to Sections 197-c and 201 of the New York City Charter for the amendment of the Zoning Map, Section No. 8b, changing from an M2-3 District to an M1-5 District property bounded by:

- 1. a line perpendicular to the U.S. Bulkhead Line and passing through a point along such line at a distance of 80 feet southerly (as measured along the U.S. Bulkhead Line) from the point of intersection of the westerly prolongation of the southerly street $\,$ line of West 16th Street and the U.S. Bulkhead
- 2. a line midway between 11th Avenue and the U.S. Bulkhead Line;
- 3. a line 375 feet southerly of Course No. 1; and
- the U.S. Pierhead Line; 4.

as shown on a diagram (for illustrative purposes only) dated November 5, 2012.

C 130101 ZSM IN THE MATTER OF an application submitted by Hudson River Park Trust and Hudson Eagle LLC pursuant to Sections 197-c and 201 of the New York City Charter, for the grant of a special permit pursuant to Section 62-834 of the Zoning Resolution to modify the use regulations of Section 62-241 (Uses on existing piers and platforms), the waterfront yard requirements of Section 62-332 (Rear yards and waterfront yards), the height and setback requirements of Section 62-342 (Developments on piers), the waterfront public access requirements of Section 62-57 (Requirements for Supplemental Public Access Areas), and the visual corridor requirements of Section 62-513 (Permitted obstructions in visual corridors), in connection with a proposed commercial development on property located at Pier 57, on the westerly side of 11th Avenue side between West 14th Street and West 16th Street (Block 662, Lot 3, and p/o Marginal Street, Wharf or Place), in an M1-5 District*.

*Note: The site is proposed to be rezoned by changing a M2-3 District to a M1-5 District under a concurrent related application C 130100 ZMM.

Plans for this proposal are on file with the City Planning Commission and may be seen at 22 Reade Street, Room 3N, New York, NY 10007.

CD 4

No. 5

C 130102 ZSM IN THE MATTER OF an application submitted by Hudson

River Park Trust and Hudson Eagle LLC pursuant to Sections 197-c and 201 of the New York City Charter for the grant of a special permit pursuant to Section 74-922 of the Zoning Resolution to allow large retail establishments (Use Group 6 and 10A uses) with no limitation on floor area, in

connection with a proposed commercial development on property located at Pier 57, on the westerly side of 11th Avenue between West 14th Street and West 16th Street (Block 662, Lot 3, and p/o Marginal Street, Wharf or Place), in an M1-5 District*

*Note: The site is proposed to be rezoned by changing an M2-3 District to an M1-5 District under a concurrent related application C 130100 ZMM.

Plans for this proposal are on file with the City Planning Commission and may be seen at 22 Reade Street, Room 3N, New York, NY 10007.

No. 6

C 130103 ZSM **CD 4**

IN THE MATTER OF an application submitted by Hudson River Park Trust and Hudson Eagle LLC pursuant to Sections 197-c and 201 of the New York City Charter for the grant of a special permit pursuant to Section 13-561 of the Zoning Resolution to allow an enclosed attended accessory parking garage with a maximum capacity of 74 spaces on portions of the ground floor and caisson level of a proposed commercial development on property located at Pier 57, on the westerly side of 11th Avenue between West 14th Street and West 16th Street (Block 662, Lot 3, and p/o Marginal Street, Wharf or Place), in an M1-5 District*

*Note: The site is proposed to be rezoned by changing an M2-3 District to an M1-5 District under a concurrent related application C 130100 ZMM.

Plans for this proposal are on file with the City Planning Commission and may be seen at 22 Reade Street, Room 3N, New York, NY 10007.

NOTICE

In accordance with Section 7.6 of the Hudson River Park Act and Article 8 of the New York State **Environmental Conservation Law (the State** Environmental Quality Review Act (SEQRA)) and the regulations promulgated pursuant thereto, public notice is hereby given that a public hearing will be held on Wednesday January 23, 2013, at 10:00 A.M., in Spector Hall at the City of New York Department of City Planning, 22 Reade Street, in Lower Manhattan, to hear comments on the Draft Environmental Impact Statement (DEIS) regarding the proposed redevelopment of Pier 57 in Hudson River Park (the "Project"). Such public hearing will be held jointly with the City Planning Commission's Uniform Land Use Review Procedure (ULURP) public hearing concerning the Project. The proposed Project is located on the west side of the Miller Highway (Route 9A) between West 14th Street and West 16th Street (Block 662, Lot 3 and p/o Marginal Street Wharf or Place). It involves the redevelopment, reuse and enlargement of the historic Pier 57 structure including the headhouse as a world-class commercial, cultural, educational and public space destination with approximately 428,000 gross square feet of retail, restaurant, other commercial, and educational and cultural uses; 110,000 gross square feet of public open space; a 141 slip marina; and an approximately 75space accessory parking garage. The Project would also modify the existing access routes to the pier to improve pedestrian access and allow for proper vehicular access and servicing. The Project is expected to be completed in 2015.

The Notice of Completion and the DEIS for the Project were issued in accordance with Article 8 of the State Environmental Quality Review Act by the lead agency, Hudson River Park Trust ("HRPT"), on October 25, 2012 and both are available on

http://www.hudsonriverpark.org or for public review at HRPT's offices at Pier 40, Suite 201, 353 West Street, New York, New York between the hours of 9:00 A.M. and 5:30 P.M., Monday through Friday, public holidays excepted. A CD of the entire DEIS and/or a paper copy of the executive summary of the DEIS are available at no charge upon request. A paper copy of the entire DEIS is available for purchase. Additionally, copies of the DEIS have been provided to federal, state, and local elected representatives, involved and interested agencies, Manhattan Community Boards #1, 2, and 4, and others. A full copy of the DEIS will be available for inspection at the public hearing. To inspect and/or obtain copies of the DEIS, please contact Noreen Doyle at the address above or by telephone at (212) 627-2020. Written comments may be submitted by e-mail to Pier57comments@hrpt.nv.gov or by mail to the attention of Noreen Doyle, Hudson River Park Trust, 353 West Street, Pier 40, 2nd floor, New York, NY 10014. Written comments, whether received at the Public Hearing or submitted directly to HRPT, will be afforded the same weight as oral testimony, and those wishing to submit lengthy or complex testimony are urged to do so in writing. Written comments on the DEIS following the hearing will be accepted until 5:00 P.M. on February 4, 2013.

As more particularly described in the DEIS and Land Use Review Application, the project would require discretionary approvals from HRPT, the City Planning Commission, the New York State Department of Environmental Conservation, and possibly other agencies, including the New York State Department of Transportation. With regard to City Planning Commission approvals, the following actions are required for the project: (1) Zoning Map Amendment to change the zoning of the project site from an M2-3 District to an M1-5 District; (2) Special Permit pursuant to (a) Section 62-834(b) - to modify the use regulations of Sections 62-241 (Uses on existing piers and platforms), the waterfront yard regulations of Section 62-332 (Rear yards and waterfront yards) and the height and setback requirements of Section 62-342 (Developments on piers); and (b) Section 62-834(c) - to modify the waterfront public access requirements of Section 62-57 (Requirements for Supplemental Public Access Areas) and the visual corridor requirements of Section 62-513 (Permitted obstructions in visual

corridors); (3) Special Permit pursuant to Section 74-922 – to modify the use regulations of Section 32-10 (Uses Permitted As-of-Right) to allow large retail establishments with no limitation on floor area per establishment; (4) Special Permit pursuant to Section 13-561 - to allow an enclosed accessory parking garage with a maximum capacity of 74 spaces in a portion of the cellar level; and (5) Certification by the Chairperson of the City Planning Commission to the Department of Buildings or Department of Business Services, as applicable, pursuant to Section 62-811 that a site plan has been submitted showing compliance, as modified by the special permits, with the provisions of Section 62-50 (General Requirements for Visual Corridors and Waterfront Public Access Areas) and 62-60 (Design Requirements for Waterfront Public Access Areas).

Hudson River Park Trust, as lead agency, has classified the project as a SEQRA Type I action. The DEIS, which has been prepared in accordance with both City and State environmental review regulations and guidelines for the actions described above discloses the range of potential environmental impacts that could result from the proposed project.

Potential significant adverse impacts have been identified in the areas of transportation (traffic and pedestrians) and noise. The DEIS includes discussions of potential mitigation measures to address the project's significant adverse impacts and of project alternatives.

BOROUGH OF BROOKLYN No. 7 DCAS OFFICE SPACE

CD 5

N 130163 PXK

IN THE MATTER OF a Notice of Intent to acquire office space submitted by the Department of Citywide Administrative Services, pursuant to Section 195 of the New York City Charter for use of property located at 400 Liberty Avenue (Block 3705, Lot 16) (Department of Probation office).

YVETTE V. GRUEL, Calendar Officer City Planning Commission 22 Reade Street, Room 2E New York, New York 10007 Telephone (212) 720-3370

j8-23

COMMUNITY BOARDS

■ PUBLIC HEARINGS

PUBLIC NOTICE IS HEREBY GIVEN THAT the following matters have been scheduled for public hearing by Community Boards:

BOROUGH OF BROOKLYN

COMMUNITY BOARD NO. 02 - Wednesday, January 16, 2013 at 6:00 P.M., Polytechnic Institute, Rm. LC 400, Dibner Library, 5 Metrotech Center (off of the Commons), Brooklyn,

BSA# 294-12-BZ

130 Clinton Street IN THE MATTER OF an application filed at the Board of Standards and Appeals for a special permit to allow the operation of a physical culture establishment (fitness center) on the first floor of the building.

i10-16

PUBLIC NOTICE IS HEREBY GIVEN THAT the following matters have been scheduled for public hearing by Community Boards:

BOROUGH OF THE BRONX

COMMUNITY BOARD NO. 04 - Tuesday, January 22, 2013 at 6:00 P.M., Bronx Museum of the Arts, 1040 Grand Concourse, Bronx, NY

#C 130064ZMX

580 Gerard Avenue Rezoning Public Hearing: zoning map amendment

☞ j16-22

DESIGN AND CONSTRUCTION

NOTICE

PLEASE TAKE NOTICE, that in accordance with Section 201-204 (inclusive) of the New York State Eminent Domain Procedure Law ("EDPL"), a public hearing will be held by the New York City Department of Design and Construction, on behalf of the City of New York in connection with the acquisition of certain properties for the construction of sanitary and storm sewers, water mains and appurtenances in Alverson Avenue between Mason Boulevard and McBaine Avenue - Borough of Staten Island.

The time and place of the hearing is as follows:

Date: January 29, 2013 10:00 A.M. Time: **Location:** Community Board No. 3 Woodrow Plaza 655 Rossville Avenue

The purpose of this hearing is to inform the public of the proposed acquisition of certain street beds and to review the public use to be served by the project and the impact on the environment and residents. The scope of this Capital Project includes construction of sanitary and storm sewers, water mains and appurtenances in the Alverson Avenue area.

Staten Island, NY 10309

The properties proposed to be acquired are located in the Borough of Staten Island as follows:

Alverson Avenue from Mason Boulevard to McBaine Avenue as shown on Damage and Acquisition Map No. 4206.

The properties affected include the following areas as shown on the Tax Map of the City of New York for the Borough of Staten Island:

- Bed of Alverson Avenue, Adjacent to Block 6110, Adjacent to Lot 32;
- Bed of Alverson Avenue, Adjacent to Block 6142, Adjacent to Lot 37;
- Bed of Alverson Avenue, Adjacent to Block 6143, Adjacent to Lot 25.

There are no proposed alternate locations.

Any person in attendance at this meeting shall be given a reasonable opportunity to present oral or written statements and to submit other documents concerning the proposed acquisition. Each speaker shall be allotted a maximum of five (5) minutes. In addition, written statements may be submitted to the General Counsel at the address stated below, provided the comments are received by 5:00 P.M. on February 2, 2013 (5 working days from public hearing date).

NYC Department of Design and Construction Office of General Counsel, 4th Floor 30 - 30 Thomson Avenue Long Island City, NY 11101

Please note: Those property owners who may subsequently wish to challenge condemnation of their property via judicial review may do so only on the basis of issues, facts and objections raised at the public hearing.

j14-18

DISTRICTING COMMISSION

■ PUBLIC MEETING

NOTICE IS HEREBY GIVEN THAT, in accordance with Section 51 of the New York City Charter, the City of New York 2012-2013 Districting Commission will hold a public meeting on January 23, 2013 at 6:00 P.M. at John Jay College of Criminal Justice, Faculty Dining Room, 3rd Floor, 860 11th Avenue (between W. 58th and W. 59th Streets), New York, NY 10019. This meeting will be open to the public, but will not provide an opportunity for public testimony. The meeting location is fully accessible to those with physical

☞ j16-23

EMPLOYEES RETIREMENT SYSTEM

INVESTMENT MEETING

Please be advised that the next Investment Meeting of the Board of Trustees of the New York City Employee's Retirement System has been scheduled for Tuesday, January 22, 2013 at 9:30 A.M. to be held at the New York City Employee's Retirement System, 335 Adams Street, 22nd Floor Boardroom, Brooklyn, NY 11201-3751.

j15-21

LANDMARKS PRESERVATION COMMISSION

■ PUBLIC HEARINGS

NOTICE IS HEREBY GIVEN that pursuant to the provisions of Title 25, chapter 3 of the Administrative Code of the City of New York (Sections 25-307, 25-308, 25,309, 25-313, 25-318, 25-320) (formerly Chapter 8-A, Sections 207-6.0, 207-7.0, 207-12.0, 207-17.0, and 207-19.0), on Tuesday, January 22, 2013 at 9:30 A.M. in the morning of that day, a public hearing will be held in the Conference Room at 1 Centre Street, 9th Floor, Borough of Manhattan with respect to the following properties and then followed by a public meeting. Any person requiring reasonable accommodation in order to participate in the hearing or attend the meeting should call or write the Landmarks Commission no later than five (5) business days before the hearing or meeting.

CERTIFICATE OF APPROPRIATENESS BOROUGH OF QUEENS 13-5380 - Block 1280, lot 12-35-30 81st Street - Jackson Heights Historic District A neo-Georgian style apartment building designed by M.W. Weinstein and built in 1940. Application is to alter areaway and to install barrier-free access ramps, a new stairway, railings, and doors and windows. Community District 3

CERTIFICATE OF APPROPRIATENESS BOROUGH OF QUEENS 13-8666 - Block 8031, lot 1-600 West Drive - Douglaston Historic District An altered Greek Revival style house, built in 1819 and converted to a clubhouse, with additions built in 1917 and 1921. Application to modify a railing and install a barrier free access lift. Community District 11.

CERTIFICATE OF APPROPRIATENESS BOROUGH OF BROOKLYN 13-8277 - Block 154, lot 17-372 Fulton Street - (Former) Gage & Tollner Restaurant -Individual Landmark - Interior Landmark A late Italianate style townhouse built c. 1875, with a neo-Grec style storefront and ground floor restaurant interior installed in 1889-92. Application is to legalize exterior and interior alterations performed without Landmarks Preservation Commission permits. Community District 2.

CERTIFICATE OF APPROPRIATENESS BOROUGH OF BROOKLYN 13-4753 - Block 1171, lot 57-188 Underhill Avenue - Prospect Heights Historic District A Renaissance Revival style store and flats building built c. 1915. Application is to construct a rear yard addition. Zoned R8X. Community District 8.

CERTIFICATE OF APPROPRIATENESS BOROUGH OF MANHATTAN 13-6444 - Block 143, lot 25-

14 Jay Street - Tribeca West Historic District A neo-Grec style store and loft building designed by Berger & Baylies and built in 1882. Application is to reconstruct a stair bulkhead and install a mechanical enclosure, fence, and railing. Community District 1.

CERTIFICATE OF APPROPRIATENESS BOROUGH OF MANHATTAN 13-7939 - Block 172, lot 5-372 Broadway - Tribeca East Historic District An Italianate style store and loft building built in 1852-54. Application is to construct a rooftop addition, alter the lot-

line facade and fire-escapes, and install storefront infill. Zoned C6-4A. Community District 1.

BOROUGH OF MANHATTAN 13-8032 - Block 174, lot 16-257 Church Street - Tribeca East Historic District

CERTIFICATE OF APPROPRIATENESS

Community District 2.

An Italianate style store and loft building built in 1865-67. Application is to install storefront infill and a barrier-free access ramp. Community District 2.

CERTIFICATE OF APPROPRIATENESS BOROUGH OF MANHATTAN 13-8533 - Block 501, lot 15-130 Prince Street, aka 130-136 Prince Street - SoHo-Cast

Iron Historic District A garage building built in 1925. A garage building built in 1925. Application is to alter the ground floor and to install

storefront infill, and a decorative sidewalk. Zoned M1-5A.

MODIFICATION OF USE AND BULK BOROUGH OF MANHATTAN 13-9203 - Block 501, lot 15-

130 Prince Street, aka 130-136 Prince Street - SoHo-Cast Iron Historic District

A garage building built in 1925. Application is to request that the Landmarks Preservation Commission issue a report to the City Planning Commission relating to an application for a Modification of Use Pursuant to Section 74-711 of the Zoning Resolution. Zoned M1-5A. Community District 2.

CERTIFICATE OF APPROPRIATENESS BOROUGH OF MANHATTAN 13-5673 - Block 615, lot 79-107 Greenwich Avenue - Greenwich Village Historic District A Greek Revival style house built in 1842 and altered in the early 20th Century. Application is to alter the rear facade, excavate the cellar, construct a rear yard addition, and construct a rooftop bulkhead. Zoned C1-6. Community District 2.

CERTIFICATE OF APPROPRIATENESS BOROUGH OF MANHATTAN 13-8569 - Block 590, lot 53-289 Bleecker Street - Greenwich Village Historic District A vernacular building built c.1870-80. Application is to replace storefront infill. Community District 2.

CERTIFICATE OF APPROPRIATENESS BOROUGH OF MANHATTAN 13-8203 - Block 617, lot 36-234 West 13th Street, aka 110-118 Greenwich Avenue Greenwich Village Historic District

A neo-Grec style apartment house designed by George F. Pelham and built in 1882. Application is to alter the ground floor and replace storefront infill. Community District 2.

CERTIFICATE OF APPROPRIATENESS BOROUGH OF MANHATTAN 13-8328 - Block 576, lot 56-31-33 West 12th Street - Greenwich Village Historic District A Romanesque Revival style apartment building built in 1893-94, and altered in 1900-01 by J. B. Snook and Sons. Application is to enlarge windows at the penthouse. Community District 2.

CERTIFICATE OF APPROPRIATENESS BOROUGH OF MANHATTAN 13-7960 - Block 527, lot 27-10 Downing Street - Greenwich Village Historic District Extension II

A Moderne style multiple dwelling designed by Stephen L. Heidrich and built in 1940. Application is to install an awning. Community District 2

CERTIFICATE OF APPROPRIATENESS BOROUGH OF MANHATTAN 13-7089 - Block 462, lot 30-103 2nd Avenue - East Village/Lower East Side Historic

An altered neo-Grec style apartment building designed by Julius Boekell and constructed in 1868 and altered in 1922 by F.W. Klemt. Application is to install a flue. Community District 3

CERTIFICATE OF APPROPRIATENESS BOROUGH OF MANHATTAN 13-8347 - Block 718, lot 1-440 West 21st Street - Chelsea Historic District An ensemble of English Collegiate Gothic style building built largely between 1883-1902, designed primarily by Charles Coolidge Haight. Application is to replace a barrier-free access lift with a ramp. Community District 4.

BOROUGH OF MANHATTAN 13-8879 - Block 1257, lot 1-476 Fifth Avenue - The New York Public Library - Individual Landmark

A Beaux-Arts style library building designed by Carrere & Hastings and built in 1898-1911. Application is to install rooftop mechanical equipment, replace windows, modify a window opening and modify the loading dock gate. Community District 5.

CERTIFICATE OF APPROPRIATENESS BOROUGH OF MANHATTAN 13-8833 - Block 1197, lot 39-10 West 84th Street - Upper West Side/Central Park West Historic District

Four rowhouses erected c. 1885-90, and altered in 1974-77 as a Modern style school by William Roper. Application is to alter the facades and modify window openings. Community District 7.

CERTIFICATE OF APPROPRIATENESS BOROUGH OF MANHATTAN 13-7900 - Block 1212, lot 7501-446 Columbus Avenue - Upper West Side/Central Park West

Historic District A Romanesque Revival style apartment hotel designed by Edward L. Angell and built in 1889-91. Application is to replace storefront infill. Community District 7.

CERTIFICATE OF APPROPRIATENESS BOROUGH OF MANHATTAN 13-8114 - Block 1386, lot 33-740 Park Avenue - Upper East Side Historic District An Art Deco style apartment building designed by Rosario Candela and built in 1929-30. Application is to install through-the-wall air conditioning units. Community District 8.

CERTIFICATE OF APPROPRIATENESS

BOROUGH OF MANHATTAN 13-8463 - Block 1413, lot 11-119 East 78th Street - Upper East Side Historic District A residence built in 1871, later altered in 1936 by Harvey Stevenson & Eastman Studds in the neo-Classical style Application is to alter the areaway and enlarge a door. Community District 8.

CERTIFICATE OF APPROPRIATENESS BOROUGH OF MANHATTAN 12-8433 - Block 1522, lot 58-1440 Lexington Avenue - Carnegie Hill Historic District A flats building designed by Frederick T. Camp and built in 1882-83. Application is to construct a rear addition and excavate the cellar. Zoned C1-8X. Community District 8.

CERTIFICATE OF APPROPRIATENESS BOROUGH OF THE BRONX 13-7779 - Block 5822, lot 2692-430 West 250th Street - Fieldston Historic District A free-standing Mediterranean Revival style house designed by W. Stanwood Phillips and built in 1928-29. Application is to alter the facade; enlarge window openings; and alter the gutter system and eaves. Community District 8.

CERTIFICATE OF APPROPRIATENESS BOROUGH OF THE BRONX 12-7982 - Block 5937, lot 498-5255 Sycamore Avenue - Riverdale Historic District A Colonial Revival style carriage house designed by Brite and Bacon and built in 1901. Application is to construct dormer windows. Community District 8.

BINDING REPORT

BOROUGH OF THE BRONX 13-9137 - Block 2941, lot 1-1700 Fulton Avenue - Crotona Park Center - Individual Landmark

An Art Moderne style pool complex designed by Henry Magoon and Aymar Embury II, landscape architects Gilmore D. Clarke and Allyn R. Jennings, and civil enginners W. Earle Andrews and William H. Latham. Application is to install paving, fencing, spray showers, and shade structures. Community District 3.

j8-22

TRANSPORTATION

■ PUBLIC HEARINGS

COMMUTER VAN SERVICE AUTHORITY 6 Year Renewal

NOTICE IS HEREBY GIVEN THAT the Department of Transportation is conducting a public hearing on the six year renewal of a New York City Commuter Van Authority in the Borough of Brooklyn. The van company requesting the renewal is Ogo Van Service Corporation. The address is 115-45 148th Street, South Ozone Park, NY 11436. The applicant currently utilizes 3 vans daily to provide service 18 hours a day.

There will be a public hearing held on Friday, February 15, 2013 at the Brooklyn Borough Hall, Community Room, 209 Joralemon Street, Brooklyn, New York 11201, from 2:00 P.M. - 4:00 P.M. so that you may have an opportunity to voice your position on this application. In addition, written comments in support or in opposition to this application may be sent to Ms. Dorothy Szorc at the New York City Department of Transportation, Division of Planning and Sustainability, 55 Water Street, 9th Floor, NY 10041, no later than February 15, 2013. Any written comments received after this date may not be considered. Those opposing the application must clearly specify why the proposed service will not meet present and/or future public convenience and necessity.

NOTICE IS HEREBY GIVEN, pursuant to law, that the following proposed revocable consents, have been scheduled for a public hearing by the New York City Department of Transportation. The hearing will be held at 55 Water Street, 9th Floor, Room 945 commencing at 2:00 p.m. on Wednesday, January 16, 2013. Interested parties can obtain copies of proposed agreements or request sign-language interpreters (with at least seven days prior notice) at 55 Water Street, 9th Floor SW, New York, NY 10041, or by calling (212) 839-6550.

#1 In the matter of a proposed revocable consent authorizing Dorothy Lichtenstein to continue to maintain and use a fenced-in area on the east sidewalk of Washington Street between Bethune Street and Bank Street, in the Borough of Manhattan. The proposed revocable consent is for a term of ten years from July1, 2012 to June 30, 2022 and provides among other terms and conditions for compensation payable to the city according to the following schedule:

For the period July 1, 2012 to June 30, 2013 - \$1,503For the period July 1, 2013 to June 30, 2014 - \$1,545 For the period July 1, 2014 to June 30, 2015 - \$1,587 For the period July 1, 2015 to June 30, 2016 - \$1,629 For the period July 1, 2016 to June 30, 2017 - \$1,671 For the period July 1, 2017 to June 30, 2018 - \$1,713 For the period July 1, 2018 to June 30, 2019 - \$1,755 For the period July 1, 2019 to June 30, 2020 - \$1,797 For the period July 1, 2020 to June 30, 2021 - \$1,839 For the period July 1, 2021 to June 30, 2022 - \$1,881

the maintenance of a security deposit in the sum of \$2,800 and the insurance shall be in the amount of One Million Dollars (\$1,000,000) per occurrence, and Two Million Dollars (\$2,000,000) aggregate.

#2 In the matter of a proposed revocable consent authorizing Douglas Kepple to continue to maintain and use a stoop and a fenced-in area on the west sidewalk of Bedford Street, north of Morton Street, in the Borough of Manhattan. The proposed revocable consent is for a term of ten years from July 1, 2012 to June 30, 2022 and provides among other terms and conditions for compensation payable to the city according to the following schedule:

For the period from July 1, 2012 to June 30, 2022 - \$25/annum

the maintenance of a security deposit in the sum of \$5,010 and the insurance shall be in the amount of One Million Dollars (\$1,000,000) per occurrence, and Two Million Dollars (\$2,000,000) aggregate.

#3 In the matter of a proposed revocable consent authorizing Kenneth Cole Consumer Direct, LLC to continue to maintain and use a stair on the east sidewalk of Mercer Street, south of Hudson Street, in the Borough of Manhattan. The proposed revocable consent is for a term of ten years from July 1, 2012 to June 30, 2022 and provides among other terms and conditions for compensation payable to the City according to the following schedule:

For the period July 1, 2012 to June 30, 2013 - \$ 973 For the period July 1, 2013 to June 30, 2014 - \$1,000 For the period July 1, 2014 to June 30, 2015 - \$1,027 For the period July 1, 2015 to June 30, 2016 - \$1,054 For the period July 1, 2016 to June 30, 2017 - \$1,081 For the period July 1, 2017 to June 30, 2018 - \$1,108 For the period July 1, 2018 to June 30, 2019 - \$1,135 For the period July 1, 2019 to June 30, 2020 - \$1,162 For the period July 1, 2020 to June 30, 2021 - \$1,189 For the period July 1, 2021 to June 30, 2022 - \$1,216

the maintenance of a security deposit in the sum of \$4,000 and the insurance shall be the amount of One Million Dollars (1,000,000) per occurrence, and Two Million Dollars (\$2,000,000) aggregate.

#4 In the matter of a proposed revocable consent authorizing NYC Serenade, LLC to continue to maintain and use nine bollards on the south sidewalk of Platt Street, west of Gold Street, in the Borough of Manhattan. The proposed revocable consent is for a term of ten years from July 1, 2012 to June 30,2022 and provides among others terms and condition for compensation payable to the city according to the following

For the period from July 1, 2012 to June 30, 2022 - \$1,125/

the maintenance of a security deposit in the sum of \$20,000 and the insurance shall be in the amount of One Million Dollars (\$1,000,000) per occurrence, and Two Million Dollars (\$2,000,000) aggregate.

#5 In the matter of a proposed revocable consent authorizing TC Ravenswood, LLC to continue to maintain and use a tunnel under and across 36th Avenue, west of Vernon Boulevard, in the Borough of Queens. The proposed revocable consent is for a term of ten years from July 1, 2005 to June 30, 2015 and provides among others terms and conditions for compensation payable to the city according to the following schedule:

For the period July 1, 2005 to June 30, 2006 - \$20,296 For the period July 1, 2006 to June 30, 2007 - \$21,441 For the period July 1, 2007 to June 30, 2008 - \$22,123 For the period July 1, 2008 to June 30, 2009 - \$23,249 For the period July 1, 2009 to June 30, 2010 - \$23,263 For the period July 1, 2010 to June 30, 2011 - \$23,756 For the period July 1, 2011 to June 30, 2012 - \$24,660 For the period July 1, 2012 to June 30, 2013 - \$25,044 For the period July 1, 2013 to June 30, 2014 - \$25,743 For the period July 1, 2014 to June 30, 2015 - \$26,442

The maintenance of a security deposit in the sum of \$26,500 and the insurance shall be in the amount of One Million Two Hundred Fifty Thousand Dollars (\$1,250,000) per occurrence, and Five Million Dollars (5,000,000) aggregate.

#6 In the matter of a proposed revocable consent authorizing TC Ravenswood, LLC to continue to maintain and use conduits under and across 36th Avenue, west of Vernon Boulevard, in the Borough of Queens. The proposed revocable consent is for a term of ten years from July 1, 2010 to June 30, 2020 and provides among others terms and conditions for compensation payable to the city according to the following schedule:

For the period July 1, 2010 to June 30, 2011 - \$14,649 For the period July 1, 2011 to June 30, 2012 - \$15,132 For the period July 1, 2012 to June 30, 2013 - \$15,372 For the period July 1, 2013 to June 30, 2014 - \$15,801 For the period July 1, 2014 to June 30, 2015 - \$16,230 For the period July 1, 2015 to June 30, 2016 - \$16,659 For the period July 1, 2016 to June 30, 2017 - \$17,088 For the period July 1, 2017 to June 30, 2018 - \$17,517 For the period July 1, 2018 to June 30, 2019 - \$17,946 For the period July 1, 2019 to June 30, 2020 - \$18,375

The maintenance of a security deposit in the sum of \$18,400 and the insurance shall be in the amount of One Million Dollars (\$1,000,000) per occurrence, and Two Million Dollars (2,000,000) aggregate.

d24-j16

PROPERTY DISPOSITION

CITYWIDE ADMINISTRATIVE **SERVICES**

ASSET MANAGEMENT

■ SALE BY SEALED BID

PROPOSED LEASES OF CERTAIN NEW YORK CITY REAL PROPERTY SEALED BID PUBLIC LEASE AUCTION

PUBLIC NOTICE IS HEREBY GIVEN THAT The Department of Citywide Administrative Services, Asset Management will conduct a Sealed Bid Public Lease Auction pertaining to Long-Term Leases, Short-Term Leases and Licenses on January 23, 2013, at 1 Centre Street, 18th floor Bid Room, New York, New York 10007. Sealed bids will be

accepted from 10:00 A.M. to 11:00 A.M. and opened at 11:00

The offerings, including Terms and Conditions and Special Terms and Conditions, are set forth in a brochure which will be available on December 14, 2012. For further information, including a brochure and a bid packet, please visit the DCAS website after December 14, 2012 at nyc.gov/dcas, or contact us at (212) 386-0335.

In accordance with Section 384 of the City Charter, long term leases will be offered for the first two properties listed below at Sealed Bid Public Lease Auction. A Public Hearing was held on August 15, 2012 at 22 Reade Street, in the Borough of Manhattan in the matter of the two properties listed below.

Brooklyn, Block 6036, Part of Lot 1

Property Address: 8501 Fifth Avenue

Property Type: Ground floor retail store and basement space

Minimum Annual Bid: \$99,960

Inspection Dates: Monday, January 7, 2013, 11:00 A.M. to 12:00 P.M. Tuesday, January 15, 2013, 10:00 A.M. to 11:00 A.M.

Brooklyn, Block 6036, Part of Lot 1

8509 Fifth Avenue Property Address:

Property Type: Ground floor retail store and basement space

Minimum Annual Bid: \$85,680

Inspection Dates: Monday, January 7, 2013, 10:00 A.M. to 11:00 A.M. Tuesday, January 15, 2013, 11:00 A.M. to 12:00 P.M.

In accordance with New York Administrative Code Section 4-203, the properties listed below will be offered at Sealed Bid Public Lease Auction:

Queens, Block 3880, Lot 91

Property Description: Unimproved land located approximately 167 feet from the north west corner of Margaret

Place and Trotting Course Lane

Minimum Monthly Bid: \$9,000

Inspection Dates:

Tuesday, January 8, 2013, 11:00 A.M. to 12:00 P.M. Monday, January 14, 2013, 11:00 A.M. to 12:00 P.M.

Brooklyn, Block 2896, Lot 999

Property Description: Unimproved land (bed-of-street) located at the bed of Skillman Avenue between Morgan

Avenue and Vandervoort Avenue

Minimum Monthly Bid: \$6,200

Inspection Dates:

Friday, January 4, 2013, 11:00 A.M. to 12:00 P.M. Wednesday, January 9, 2013, 1:00 P.M. to 2:00 P.M.

Queens, Block 13420, Lots: 8 and 999

Property Description: Unimproved land located on the west side of

183rd Street, 200 feet south of the southwest corner of 150th Drive and 183rd Street

Minimum Monthly Bid: \$6,500

Thursday, January 3, 2013, 12:00 P.M. to 1:00 P.M. Inspection Dates:

Friday, January 11, 2013, 11:00 A.M. to 12:00 P.M.

Queens, Block 13432, Lots: Part of Lot 6, Part of Lot 20, Part of Lot 21, Part of Lot 40, Part of Lot 46, Part of Lot 49, Part of Lot 53;

Block 13433, Lots: Part of Lot 2, 5, 10, Part of Lot 15, Part of Lot 20, Part of Lot 23, Part of Lot 29, Part of Lot 34, Part of Lot 36, Part of Lot 53, Part of Lot 55, Part of Lot 57, 59, 69, Part of Lot 999 (formerly known as 150th Road)

Property Description: Unimproved land located on the east side of $183\mathrm{rd}$ Street, 80 feet north of Rockaway Boulevard

Minimum Monthly Bid: \$23,460

Inspection Dates: Thursday, January 3, 2013, 1:00 P.M. to 2:00 P.M. Friday, January 11, 2013, 12:00 P.M. to 1:00 P.M.

NOTE: Individuals requesting Sign Language Interpreters should contact the Mayor's Office of Contract Services, Public Hearings Unit, 253 Broadway, Room 915, New York, NY 10007, (212) 788-7490, no later than fourteen (14) days prior to the auction.

TDD users should call VERIZON relay services.

d12-j23

CITYWIDE PURCHASING

The Department of Citywide Administrative Services, Office of Citywide Purchasing is currently selling surplus assets on the internet Visit

 $\underline{http://www.publicsurplus.com/sms/nycdcas.ny/browse/home.}$ To begin bidding, simply click on 'Register' on the home page. There are no fees to register. Offerings may include but are not limited to: office supplies/equipment, furniture, building supplies, machine tools, HVAC/plumbing/electrical equipment, lab equipment, marine equipment, and more. Public access to computer workstations and assistance with placing bids is available at the following locations: • DCAS Central Storehouse, 66-26 Metropolitan Avenue,

- Middle Village, NY 11379
- DCAS, Office of Citywide Purchasing, 1 Centre Street,

18th Floor, New York, NY 10007.

jy24-d1

POLICE

OWNERS ARE WANTED BY THE PROPERTY CLERK DIVISION OF THE NEW YORK CITY POLICE DEPARTMENT.

The following listed property is in the custody, of the Property Clerk Division without claimants.

Recovered, lost, abandoned property, property obtained from prisoners, emotionally disturbed, intoxicated and deceased persons; and property obtained from persons incapable of caring for themselves.

Motor vehicles, boats, bicycles, business machines cameras, calculating machines, electrical and optical property, furniture, furs, handbags, hardware, jewelry, photographic equipment, radios, robes, sound systems, surgical and musical instruments, tools, wearing apparel, communications equipment, computers, and other miscellaneous articles.

Inquiries relating to such property should be made in the Borough concerned, at the following office of the Property Clerk.

FOR MOTOR VEHICLES

(All Boroughs):

- College Auto Pound, 129-01 31 Avenue, College Point, NY 11354, (718) 445-0100
- Gowanus Auto Pound, 29th Street and 2nd
- Avenue, Brooklyn, NY 11212, (718) 832-3852 Erie Basin Auto Pound, 700 Columbia Street, Brooklyn, NY 11231, (718) 246-2029

FOR ALL OTHER PROPERTY

- Manhattan 1 Police Plaza, New York, NY 10038, (212) 374-4925.
- Brooklyn 84th Precinct, 301 Gold Street,
- Brooklyn, NY 11201, (718) 875-6675. Bronx Property Clerk - 215 East 161 Street,
- Bronx, NY 10451, (718) 590-2806.
- Queens Property Clerk 47-07 Pearson Place, Long Island City, NY 11101, (718) 433-2678.
- Staten Island Property Clerk 1 Edgewater Plaza, Staten Island, NY 10301, (718) 876-8484.

j1-d31

PROCUREMENT

"Compete To Win" More Contracts! Thanks to a new City initiative - "Compete to Win" - the NYC Department of Small Business Services offers a new set of FREE services to help create more opportunities for minority and women-owned opportunities for minority and women-owned businesses to compete, connect and grow their business with the City. With NYC Construction Loan, Technical Assistance, NYC Construction Mentorship, Bond Readiness, and NYC Teaming services, the City will be able to help even more small businesses than before.

● Win More Contracts at nyc.gov/competetowin

"The City of New York is committed to achieving excellence in the design and construction of its capital program, and building on the tradition of innovation in architecture and engineering that has contributed to the City's prestige as a global destination. The contracting opportunities for construction/construction services and construction-related services that appear in the individual agency listings below reflect that in the individual agency listings below reflect that commitment to excellence."

CITYWIDE ADMINISTRATIVE **SERVICES**

CITYWIDE PURCHASING

■ SOLICITATIONS

Services (Other Than Human Services)

PUBLIC SURPLUS ONLINE AUCTION - Other -PIN# 0000000000 - DUE 12-31-14.

Use the following address unless otherwise specified in notice, to secure, examine or submit bid/proposal documents, vendor pre-qualification and other forms; specifications/blueprints; other information; and for opening and reading of bids at date and time specified above.

Department of Citywide Administrative Services,
66-26 Metropolitan Avenue, Queens Village, NY 11379.

Donald Lepore (718) 417-2152; Fax: (212) 313-3135;

s6-f25

MUNICIPAL SUPPLY SERVICES

■ SOLICITATIONS

dlepore@dcas.nyc.gov

TIRES, MEDIUM AND HEAVY DUTY TRUCKS -Competitive Sealed Bids - PIN# 8571300207 - DUE 02-07-13

AT $\hat{10}:30$ A.M. – A copy of the bid can be downloaded from the City Record Online site at http://a856-internet.nyc.gov/ nycvendoronline/home.asp. Enrollment is free. Vendors may also request the bid by contacting Vendor Relations via email at dcasdmssbids@dcas.nyc.gov by telephone at (212) 669-8610 or by fax at (212) 669-7603.

Use the following address unless otherwise specified in notice, to secure, examine or submit bid/proposal documents, vendor pre-qualification and other forms; specifications/ blueprints; other information; and for opening and reading of bids at date and time specified above. Department of Citywide Administrative Services,

1 Centre Street, 18th Floor, New York, NY 10007. Edward Andersen (212) 669-8509; eanderso@dcas.nyc.gov

AWARDS

Goods

TELECOMMUNICATIONS EQUIPMENT - DOITT -Intergovernmental Purchase - PIN# 8571300214 -AMT: \$110,500.00 - TO: Washington Computer Services Inc., 32 West 39th Street, NY, NY 10018. OGS PT64308.

Suppliers wishing to be considered for a contract with the Office of General Services of New York State are advised to contact the Procurement Services Group, Corning Tower, Room 3711, Empire State Plaza, Albany, NY 12242 or by phone: 518-474-6717.

 $\begin{array}{l} \textbf{LINERS, TRASH, GREEN} - \text{Competitive Sealed Bids} - \\ \text{PIN\#} 8571200089 - \text{AMT: }\$733,950.00 - \text{TO: Alpha Bags and Supplies, Inc., }42-38 \ 11\text{th Street, Long Island City, NY} \end{array}$

■ VENDOR LISTS

Goods

EQUIPMENT FOR DEPARTMENT OF SANITATION -In accordance with PPB Rules, Section 2.05(c)(3), an acceptable brands list will be established for the following equipment for the Department of Sanitation:

A. Collection Truck Bodies

B. Collection Truck Cab Chassis

C. Major Component Parts (Engine, Transmission, etc.)

Applications for consideration of equipment products for inclusion on the acceptable brands list are available from: Mr. Edward Andersen, Procurement Analyst, Department of Citywide Administrative Services, Office of Citywide Procurement, 1 Centre Street, 18th Floor, New York, NY 10007. (212) 669-8509.

j2-d31

DESIGN & CONSTRUCTION

CONTRACTS

SOLICITATIONS

Construction / Construction Services

SAFE ROUTES TO TRANSIT, PHASE II IN THE VICINITY OF VARIOUS LOCATIONS, THE BRONX – Competitive Sealed Bids – PIN# 85013B0039 DUE 02-14-13 AT 11:00 A.M. – Sealed bids should be submitted to the address above. Project No.: HWSRT200B E-PIN: 85013B0039 DDC PIN: 8502012HW0057C NYSDOT PIN: X501.85

A deposit of \$35.00 made payable to New York City Dept. of Design and Construction is required to obtain contract plans and documents. The deposit must be made in the form of a company check, certified check or money order, no cash accepted. Refunds will be made only for contract documents that are returned with a receipt and in the original condition.

Each bid submitted must be accompanied by a certified check for not less than 5 percent of the amount of the bid or a bid bond for not less than 10 percent of the amount of the bid.

This Project is Federally aided and is subject to the provision of Title 23, U.S. code, as amended, and applicable New York State Statutes. In compliance with these provisions, the minimum wages to be paid laborers and mechanics are included in wage schedules that are set in the bid documents. Please refer to Attachments "A thru Q" for complete required provisions for Federal-Aid construction contracts.

Disadvantaged Business Enterprises (DBE) will be afforded full opportunity to submit bids and the City of New York hereby notifies all bidders that it will affirmatively insure that any contract entered into pursuant to this advertisement will be awarded to the lowest responsible bidder without discrimination on the basis of race, color, sex, sexual orientation, national origin, age or place of residence. Prospective bidder's attention is also directed to the requirements of Attachment "H" in Volume 3 of the contract (pages A2-H1 and A2-H2) concerning DBE participation in the contract. The schedule of proposed DBE participation is to be submitted by the apparent low bidder within 7 business days after the date of the opening of bids.

Non-compliance with the 7 day submittal requirement, the stipulations of Schedule "H" or submittal of bids in which any of the prices for lump sum or unit items are significantly unbalanced to the potential detriment of the Department may be cause for a determination of non-responsiveness and the rejection of the bid. The award of this contract is subject to the approval of the New York City Department of Design and Construction and the New York State Department of Transportation.

DBE Goals: 5 percent

Contract documents are available from the Dept. of Design and Construction, Contracts Section at the above address, Monday to Friday, between the hours of 8:30 A.M. and 4:00 P.M. Agency Contact Person - Lorraine Holley (718) 391-2601.

NOTE: Bid Documents are available for downloading at: http://www.nyc.gov/buildnyc.

Vendor Source ID#: 82993. M/WBE exempt; DBE goals apply.

Use the following address unless otherwise specified in notice, to secure, examine or submit bid/proposal documents, vendor pre-qualification and other forms; specifications/blueprints; other information; and for opening and reading of bids at date and time specified above.

Department of Design and Construction, 30-30 Thomson Avenue, 1st Floor, Long Island City, NY 11101. Ben Perrone (718) 391-2200; Fax: (718) 391-2615.

☞ i16

ENVIRONMENTAL PROTECTION

AGENCY CHIEF CONTRACTING OFFICER

SOLICITATIONS

Construction / Construction Services

CORRECTION: NYC CONSTRUCTION MENTORSHIP PROGRAM - PRE-QUALIFICATION FOR GREEN INFRASTRUCTURE IMPROVEMENTS AT EDENWALD HOUSES - Request for Qualifications PIN# 826MPQL01 – DUE 02-01-13 AT 4:00 P.M. CORRECTION: As part of the NYC Construction Mentorship Program, DEP is seeking qualifications from General Construction Contractors to establish a pre-qualified list of firms to implement Green Infrastructure Improvements at Edenwald Houses.

Use the following address unless otherwise specified in notice, to secure, examine or submit bid/proposal documents, vendor pre-qualification and other forms; specifications/ blueprints; other information; and for opening and reading of bids at date and time specified above.

 $Department\ of\ Environmental\ Protection,$ $59\text{-}17\ Junction\ Blvd.,\ 17th\ Floor,\ Flushing,\ NY\ 11373.$ Glorivee Roman (718) 595-3226; Fax: (718) 595-3208; glroman@dep.nyc.gov.

j15-22

■ INTENT TO AWARD

Services (Other Than Human Services)

DEL-400 - Government to Government -PIN# 82614WS00005 - DUE 02-06-13 AT 4:00 P.M. - DEP, Bureau of Water Supply intends to enter into a Governmentto-Government procurement Agreement with the Town of Wawarsing for DEL-400: Town of Wawarsing Enhanced Program. The Town of Wawarsing is experiencing poor water quality and flooded basements in residential areas and NYC DEP wishes to assist them in paying for personnel costs, site visits, estimates, surveys, environmental assessments, project management, materials, taxes and construction costs of a new public water system in the area affected by these problems. Any firm which believes it can also provide the required service in the future is invited to do so, indicated by letter which must be received no later than February 6, 2013, 4:00 P.M. at: Department of Environmental Protection, Agency Chief Contracting Officer, 59-17 Junction Blvd. 17th Floor, Flushing, NY 11373. Attn: Ms. Debra Butlien, dbutlien@dep.nyc.gov, (718) 595-3423.

Use the following address unless otherwise specified in notice, to secure, examine or submit bid/proposal documents, vendor pre-qualification and other forms; specifications/ blueprints; other information; and for opening and reading of bids at date and time specified above.

 $Department\ of\ Environmental\ Protection,$ 59-17 Junction Blvd., 17th Floor, Flushing, NY 11373. Glorivee Roman (718) 595-3226; Fax: (718) 595-3208; glroman@dep.nyc.gov

☞ j16-23

FINANCIAL INFORMATION SERVICES AGENCY

■ INTENT TO AWARD

 $Services\ (Other\ Than\ Human\ Services)$

INDEPENDENT CONSULTANTS COOPERATIVE, INC. INDEPENDENT CONSULTANTS COOPERATIVE, INC. (ICC) – Sole Source – PIN# 127FY1300060 – DUE 01-17-13 AT 10:00 A.M. – Pursuant to Section 4-04 of the Procurement Policy Board Rules (PPB) the Financial Information Services Agency (FISA) intends to exercise its option to renew its current contract with Independent Consultants Cooperative (ICC), Inc. for consultant services. FISA shall continue to utilize ICC's consultant services to resolve new and ongoing issues related but not limited to the critical migration of data. issues related but not limited to the critical migration of data between our major systems and large scale projects currently underway. The original contract contains two, one year options to renew. FISA is exercising its second and last renewal. The term of this renewal shall be from 3/1/13 -

Use the following address unless otherwise specified in notice, to secure, examine or submit bid/proposal documents, vendor pre-qualification and other forms; specifications/ blueprints; other information; and for opening and reading of bids at date and time specified above.

Financial Information Services Agency, 450 West 33rd Street, 4th Floor, New York, NY 10001.

Marisol Cintron (212) 857-1540; Fax: (212) 857-1004; mcintron@fisa.nyc.gov

☞ j16

FIRE

SOLICITATIONS

Services (Other Than Human Services)

REUPHOLSTERING OF FIRE DEPARTMENT **VEHICLE SEATS** – Competitive Sealed Bids – PIN# 057130001172 – DUE 02-14-13 AT 4:00 P.M. – E-PIN# 05713B0004.

Use the following address unless otherwise specified in notice, to secure, examine or submit bid/proposal documents, vendor pre-qualification and other forms; specifications/ blueprints; other information; and for opening and reading of bids at date and time specified above.

Fire Department, 9 MetroTech Center, 5th Floor, Brooklyn, NY 11201. Kristina LeGrand (718) 999-1231; Fax: (718) 999-0177; legrankm@fdny.nyc.gov

HEALTH AND HOSPITALS CORPORATION

The New York City Health and Hospitals Corporation is regularly soliciting bids for supplies and equipment at its Central Purchasing Offices, 346 Broadway, New York City, Room 516, for its Hospitals and Diagnostic and Treatment Centers. All interested parties are welcome to review the bids that are posted in Room 516 weekdays between 9:00 a.m. and 4:30 p.m. For information regarding bids and the bidding process, please call (212) 442-4018.

j1-d31

HEALTH AND MENTAL HYGIENE

AGENCY CHIEF CONTRACTING OFFICER

■ AWARDS

Human/Client Services

SUPPORTIVE HOUSING PROGRAM - Competitive Sealed Proposals – Judgment required in evaluating proposals - PIN# 05MH007026R0X00 – AMT: \$1,788,426.00 – TO: Lantern Community Services, Inc., 49 West 37th Street, 12th Floor, New York, NY 10018.

195

HOUSING AUTHORITY

■ SOLICITATIONS

Goods

SCO_FURNISH PIPE/SEWER CLEANING TOOLS -Competitive Sealed Bids - RFQ# 59117 SS - DUE 01-31-13 AT 10:35 A.M.

Use the following address unless otherwise specified in notice, to secure, examine or submit bid/proposal documents, vendor pre-qualification and other forms; specifications/ blueprints; other information; and for opening and reading of bids at date and time specified above. Housing Authority, 23-02 49th Avenue, 5th Floor, L.I.C., NY

11101. Surinderpal Sabharwal (718) 707-5480; Fax: (718) 707-5215; sabharws@nycha.nyc.gov

☞ j16

 $Goods \ \& \ Services$

GSD_INSTALLATION OF V/C FLOOR TILE IN APTS. -

Competitive Sealed Bids – DUE 02-06-13 -PIN# 59079 - Ravenswood Houses-Queens Due at 10:00 A.M.

PIN# 59080 - Marble Hill Houses-Bronx Due at 10:05 A.M. PIN# 59081 - Surfside Gardens and Coney Island I (Site 4

and 5) Due at 10:10 A.M. PIN#59082 - Albany I and II Houses-Brooklyn Due at $10{:}15$

PIN# 59161 - Grant Houses- Manhattan Due at 10:20 A.M. PIN# 59162 - Harlem River I and II Due at 10:25 A.M. PIN# 59163 - La Guardia, La Guardia Addition and Two

Bridges-Manhattan Due at 10:30 A.M. PIN# 59164 - Amsterdam, Amsterdam Addition and Harborview Terrace Due at 10:35 A.M.

Term One (1) Year. Please ensure that bid response includes documentation as required and attached/included in electronic bid proposal submittal. Failure to comply will result in your bid being deemed non-responsive.

Bids in excess of \$250K- Bid Security in the amount of five percent (5 percent) is required at time of bid; and Performance and Payment Bonds in the amount equal to one hundred percent (100 percent) of the contract price are required at time of award.

Interested firms may obtain a copy and submit it on NYCHA's website:

Http://www.nyc.gov/html/nycha/html/business/business.shtml Vendors are instructed to access "Doing Business With NYCHA"; then click "Selling Goods and Services to NYCHA" link; then click on "Getting Started" to create a log-in utilizing log-in credentials: "New User, Request Log-In ID or Returning iSupplier User. Upon access, reference applicable RFQ/Pin number per solicitation.

Vendors electing to submit a non-electronic bid (paper document) will be subject to a \$25.00 non-refundable fee; payable to NYCHA by USPS-Money Order/Certified Check or Cash only for each set of RFQ documents requested. Remit payment to NYCHA Finance Department at 90 Church Street, 6th Floor; obtain receipt and present it to 12th Floor, General Services Procurement Group. A bid package will be generated at time of request.

Use the following address unless otherwise specified in notice, to secure, examine or submit bid/proposal documents, vendor pre-qualification and other forms; specifications/ blueprints; other information; and for opening and reading of bids at date and time specified above. Housing Authority, 90 Church Street, 12th Floor, New York, NY 10007. Sabrina Steverson (212) 306-6771;

sabrina. steverson@nycha.nyc.gov

GSD_EXTERMINATING SERVICES FOR BED BUGS IN APARTMENTS – Small Purchase – DUE 01-30-13 PIN# 59167. - Various Bronx Developments Due at 10:00

A.M. PIN# 59168. - Various Brooklyn Developments Due at 10:05

The work to be performed under this contract consists of exterminating services; identifying, treating and eliminating bedbugs in affected NYCHA Apartments. At the discretion of the Authority's Administering Department, the contractor may be required to perform work at any Development located in the five (5) Boroughs of New York City. The contractor must be properly licensed by NYSDEC; registered pest control contractor in the State of New York; possess General Liability Insurance for Pest Control work and pesticide applicators must be certified by NYSDEC in category 7A. Please ensure that bid response includes documentation as submittal. Failure to comply will result in your bid being deemed non-responsive.

Interested firms may obtain a copy and submit it on NYCHA's website: Doing Business With NYCHA. Http://www.nyc.gov/html/nycha/html/business/business.shtml Vendors are instructed to access the "Register Here" link for "New Vendors"; if you have supplied goods or services to NYCHA in the past and you have your log-in credentials, click the "Log into iSupplier" link under "Existing Vendor". If you do not have your log-in credentials, click the "Request a Log-in ID" using the link under "Existing Vendor". Upon access, reference applicable RFQ number per solicitation.

Vendors electing to submit a non-electronic bid (paper document) will be subject to a \$25.00 non-refundable fee; payable to NYCHA by USPS-Money Order/ Certified Check only for each set of RFQ documents requested. Remit payment to NYCHA Finance Department at 90 Church Street, 6th Floor; obtain receipt and present it to 12th Floor/ General Services Procurement Group. A bid package will be generated at time of request.

Use the following address unless otherwise specified in notice, to secure, examine or submit bid/proposal documents, vendor pre-qualification and other forms; specifications/ blueprints; other information; and for opening and reading of bids at date and time specified above.

Housing Authority, 90 Church Street, 12th Floor, New York, NY 10007. Sabrina Steverson(212) 306-6771; sabrina.steverson@nycha.nyc.gov

☞ j16

SPECIAL MATERIALS

CITY PLANNING

NOTICE

NOTICE OF COMPLETION OF THE FINAL ENVIRONMENTAL IMPACT STATEMENT

Hudson Square Rezoning

Project Identification CEQR No. 12DCP045M ULURP Nos. N120380ZMM, N120381ZRM,120381ZRM(A) SEQRA Classification: Type I

Lead Agency City Planning Commission 22 Reade Street, Room 1W New York, New York 10007

Contact Person Robert Dobruskin, AICP, Director (212) 720-3423 Environmental Assessment and Review Division New York City Department of City Planning

Pursuant to City Environmental Quality Review (CEQR), Mayoral Executive Order No. 91 of 1977, CEQR Rules of Procedure of 1991 and the regulations of Article 8 of the State Environmental Conservation Law, State Environmental Quality Review Act (SEQRA) as found in 6 NYCRR Part 617, a Final Environmental Impact Statement (FEIS) has been prepared for the action described below. Copies of the FEIS are available for public inspection at the office of the undersigned. The proposal involves actions by the City Planning Commission and Council of the City of New York pursuant to Uniform Land Use Review Procedures (ULURP). A public hearing on the Draft Environmental Impact Statement (DEIS) was held at 10:00AM on Wednesday, November 28, 2012, in Spector Hall, at the Department of City Planning, 22 Reade Street, in Lower Manhattan, in conjunction with the City Planning Commission's citywide public hearing pursuant to ULURP. The public hearing also considered a modification to the Proposed Action (ULURP No. 120381(A)ZRM). Comments were requested on the DEIS and were accepted until Monday, December 10, 2012. The FEIS incorporates responses to the public comments received on the DEIS and additional analysis conducted subsequent to the completion of the DEIS.

The Applicant, the Rector, Church-Wardens and Vestrymen of Trinity Church in the City of New York, is seeking approval of a zoning text amendment to create a new Special Hudson Square District and a zoning map amendment to map the proposed Special District across approximately 18 blocks within Manhattan Community District 2 (collectively, the "Proposed Action"). Through the Proposed Action, the Applicant seeks to activate and enhance the area known as Hudson Square by permitting mixed-use development while preserving the area's commercial base and existing built character.

The Proposed Action would allow new residential development to occur in the Rezoning Area with incentives to provide affordable housing, while instituting provisions to limit conversions of non-residential buildings to residential use and retain certain commercial uses. A reasonable worst-case development scenario (RWCDS) was developed to reflect a range of possible development under the Proposed Action. A total of 22 projected development sites (including 5 sites owned or controlled by the Applicant) and 17 potential development sites were identified on which new buildings could be constructed or existing buildings converted to residential use and/or enlarged. (The 22 projected development sites include three projected enlargement sites; the 17 potential development sites include 12 potential enlargement sites.) In the Future With the Proposed Action (the With-Action condition), it is expected that the Applicant's projected development sites would contain a total of approximately 1.29 million gross square feet (gsf) of residential use (approximately 1,517 housing units, of which 274 are anticipated to be affordable pursuant to the Inclusionary Housing Program); 81,000 gsf of retail use; 440,000 gsf of office use; and a 75,000 gsf (444-seat) public school. Projected development sites not controlled by the Applicant are expected to contain a total of approximately 58 million gsf of residential use (approximately 1,835 housing units, of which 405 are anticipated to be affordable pursuant to the Inclusionary Housing Program); 143,000 gsf of retail use; and 237,000 gsf of office use. For environmental assessment purposes, a second RWCDS was also developed, which considers the potential development of community facility uses with sleeping accommodations (i.e., dormitories), rather than residential buildings, on certain development sites in the Rezoning Area.

Under RWCDS 1, on the projected development and projected enlargement sites, the Proposed Action could result in a net increase of 3,323 residential units (of which approximately 679 units, or 20 percent of the residential floor area, would be affordable pursuant to the Inclusionary Housing Program), approximately 139,583 gsf of retail use, 139,583 gsf of office approximately 139,363 gsf of fetalt use, 139,363 gsf of office use, 75,000 gsf of community facility (school) use, and 526 accessory parking spaces; as well as a net decrease of approximately 739,170 gsf of hotel use (approximately 1,126 hotel rooms), 382,010 gsf of other commercial space (including loft and storage space), and 63 public parking spaces. Assuming an average household size of 1.84 persons (the average household size in Manhattan Community District 2), the additional 3,323 dwelling units are projected to add an estimated 6,113 residents to the Rezoning Area.

Under RWCDS 2, on the projected development and projected enlargement sites, the Proposed Action could result in a net increase of 2,977 residential units (of which approximately 598 units, or 20 percent of the residential floor area, would be affordable pursuant to the Inclusionary Housing Program), approximately 99,086 gsf of retail use, 139,583 gsf of office use, 329,896 gsf of community facility use (comprising approximately 75,000 gsf of school use and 254,896 gsf of dormitory use [approximately 773 dormitory beds]), and 456 accessory parking spaces; as well as a net decrease of approximately 739,170 gsf of hotel use (approximately 1,126 hotel rooms), 382,010 gsf of other commercial space (including loft and storage space), and 63 public parking spaces. Assuming an average household size of 1.84 persons (the average household size in Manhattan Community District 2) and 1 student per dormitory bed, the additional 2,977 dwelling units and 773 dormitory beds are projected to add an estimated 6,249 residents to the Rezoning Area.

In addition, 17 potential development sites, considered less

likely to be developed in the foreseeable future, have been identified and assessed. On these sites, new buildings could be constructed or existing buildings could be converted to residential use and/or enlarged.

The Proposed Action would require a special permit from the Board of Standards and Appeals (BSA) for the development of eating and drinking establishments with a capacity of more than 200 persons, or establishments of any capacity with dancing (e.g., nightclubs). The Proposed Action would also require a special permit for hotels with more than 100 sleeping units (whether created through new construction or change of use in existing "qualifying buildings"). New hotel construction with more than 100 sleeping units would be permitted as-of-right only upon certification by the Chairperson of the CPC to the Commissioner of Buildings that the "residential development goal" (defined in the proposed zoning text as when certificates of occupancy have been issued for 2 255 new residential units) has been part for been issued for 2,255 new residential units) has been met for the Special Hudson Square District. Therefore, the Final Environmental Impact Statement (FEIS) includes conceptual analyses to generically assess the potential environmental impacts that could result from the development of hotel uses and nightclubs within the Rezoning Area.

As a 10-year period is typically the length of time over which developers would act on areawide rezonings such as that proposed, 2022 was selected as the analysis year for the environmental impact analyses.

The Proposed Action would result in significant adverse impacts with respect to community facilities, open space; shadows; historic and cultural resources; transportation (traffic and pedestrians); and construction impacts related to transportation (traffic and pedestrians). Mitigation measures that could wholly or partially address the significant adverse impacts related to community facilities; open space; transportation; and construction related transportation were identified in the FEIS. The Proposed Action would result in unmitigated significant adverse shadows impacts. Regarding significant adverse impacts related to historic and cultural resources, as-of-right development that is anticipated to occur as a result of the Proposed Action on properties not controlled by the Applicant could result in unmitigated significant adverse on architectural and archaeological resources.

In addition, since the issuance of the Draft EIS, the Applicant has filed a modification to the proposed zoning text amendment. The modified text would eliminate the Subdistrict B regulations from the proposed Special District zoning text and in their place the general Special District bulk regulations would apply. This modification to the Proposed Action (ULURP No. 120381(A)ZRM), had already been considered in the DEIS. Further, at the time of preparation of the FEIS, the City Planning Commission was considering potential modifications to the Proposed Action. The Potential CPC Modifications include the adoption of the Applicant's modification to the proposed zoning text amendment, filed under Application N 120381 ZRM (A) and other modifications to the Proposed Action, which are described and analyzed in the FEIS.

Copies of the Final Environmental Impact Statement for the proposed Hudson Square Rezoning may be obtained from the Environmental Assessment and Review Division, New York City Department of City Planning, 22 Reade Street, 4E, New York, New York 10007, Robert Dobruskin, Director (212) 720-3423; or from the Mayor's Office of Environmental Coordination, 253 Broadway, 14th floor, New York, New York 10007, Robert Kulikowski, Director (212) 788-2937; and on the New York City Department of City Planning's website at <u>http://www.nyc.gov/html/dcp/html/env_review/eis.shtml</u>.

☞ j16

HOUSING PRESERVATION & DEVELOPMENT

■ NOTICE

REQUEST FOR COMMENT REGARDING AN APPLICATION FOR A CERTIFICATION OF NO HARASSMENT

Notice Date: January 11, 2013

...... 4

133 Ft. Greene Place, Brooklyn

To: Occupants, Former Occupants, and Other **Interested Parties**

Property: Address Ap	piication	# inqu	iry Perioa	
52 Hamilton Terrace, Manhattan	138/12	December	3, 2009 to 1	Present
578 9th Avenue, Manhattan	139/12	December	5, 2009 to l	Present
145 West 118th Street, Manhattan	140/12	December	7, 2009 to l	Present
243 West 122nd Street, Manhattan	141/12	December	7, 2009 to l	Present
68 West 126th Street, Manhattan	142/12	December	7, 2009 to l	Present
152 West 128th Street, Manhattan	143/12	December	7, 2009 to l	Present
518 West 150th Street, Manhattan	144/12	December	7, 2009 to l	Present
183 Lenox Avenue, Manhattan	146/12	December	14, 2009 to l	Present
17 West 120th Street, Manhattan	149/12	December	19, 2009 to l	Present
43 West 131st Street, Manhattan	150/12	December	24, 2009 to l	Present
18 Brevoort Place, Brooklyn	145/12	December	7, 2009 to P	resent

Annliantian # Insuring Davis d

147/12 December 14, 2009 to Present

Authority: SRO, Administrative Code §27-2093

Before the Department of Buildings can issue a permit for the alteration or demolition of a single room occupancy multiple dwelling, the owner must obtain a "Certification of No Harassment" from the Department of Housing Preservation and Development ("HPD") stating that there has not been harassment of the building's lawful occupants during a specified time period. Harassment is conduct by an owner that is intended to cause, or does cause, residents to leave or otherwise surrender any of their legal occupancy rights. It can include, but is not limited to, failure to provide essential services (such as heat, water, gas, or electricity), illegally locking out building residents, starting frivolous lawsuits, and using threats or physical force.

The owner of the building identified above has applied for a Certification of No Harassment. If you have any comments or evidence of harassment at this building, please notify HPD at CONH Unit, 100 Gold Street, 3rd Floor, New York, NY 10038 by letter postmarked not later than 30 days from the date of this notice or by an in-person statement made within the same period. To schedule an appointment for an in-person statement, please call (212) 863-5277, (212) 863-8211 or (212) 863-8298.

REQUEST FOR COMMENT REGARDING AN APPLICATION FOR A CERTIFICATION OF NO HARASSMENT

Notice Date: January 11, 2013

Property: Address

To: Occupants, Former Occupants, and Other **Interested Parties**

Application # 139/12 December 5, 1997 to Present 578 9th Avenue, Manhattan 826 10th Avenue, Manhattan 148/12 December 19, 1997 to Present

Inquiry Period

Authority: Special Clinton District, Zoning Resolution $\S 96\text{-}110$

Before the Department of Buildings can issue a permit for the alteration or demolition of a multiple dwelling in certain areas designated in the Zoning Resolution, the owner must obtain a "Certification of No Harassment" from the Department of Housing Preservation and Development ("HPD") stating that there has not been harassment of the building's lawful occupants during a specified time period. Harassment is conduct by an owner that is intended to cause, or does cause, residents to leave or otherwise surrender any of their legal occupancy rights. It can include, but is not limited to, failure to provide essential services (such as heat, water, gas, or electricity), illegally locking out building residents, starting frivolous lawsuits, and using threats or physical force.

The owner of the building identified above has applied for a Certification of No Harassment. If you have any comments or evidence of harassment at this building, please notify HPD at CONH Unit, 100 Gold Street, 3rd Floor, New York, NY 10038 by letter postmarked not later than 30 days from the date of this notice or by an in-person statement made within the same period. To schedule an appointment for an in-person statement, please call (212) 863-5277, (212) 863-8211 or (212) 863-8298.

j11-18

OFFICE OF THE MAYOR

NOTICE

PROCLAMATION OF ELECTION

As a result of James Sanders, Jr. accepting a seat in the New York State Senate, effective January 1, 2013, and his resignation from the City Council, a vacancy has been created in the seat he has held as a Council Member for the thirty-first Council district. Accordingly, pursuant to the authority vested in me by Section 25(b)(1) and 25(b)(6) of the New York City Charter, I hereby proclaim that a special election shall be held in the thirty-first district on February 19, 2013 to elect a council member to serve until December 31, 2013. Pursuant to Section 25(b)(7) of the Charter, nomination of candidates in this election shall be by independent nominating petition.

DATED: January 3, 2013

s/s Michael R. Bloomberg Mayor

j7-f19

TRANSPORTATION

NOTICE

PUBLIC NOTICE OF A CONCESSION OPPORTUNITY FOR THE OPERATION, MANAGEMENT AND MAINTENANCE OF AN EXPANSION TO THE PEDESTRIAN PLAZAS LOCATED ON BROADWAY AND 7TH AVENUE BETWEEN WEST 41ST AND WEST 53RD STREETS, BOROUGH OF MANHATTAN

The Department of Transportation ("DOT") intends to seek approval from the Franchise and Concession Review Committee to utilize a different procedure to negotiate an amendment to the Sole Source Concession Agreement dated September 9, 2009 as amended on January 7, 2011 with the not-for-profit organization, Times Square District Management Association, Inc. ("TSA") for the operation, management, and maintenance of pedestrian plazas located on Broadway and 7th Avenue between West 41st and West 53rd Streets, Borough of Manhattan ("Licensed Plaza"), including through DOT-approved events, sponsorships, and subconcessions including but not limited to providing for the sale of any of the following: prepared food, flowers, locally grown produce or locally manufactured products, merchandise (such as souvenirs or T-shirts) that helps brand or promote the neighborhood or the concessionaire, and other similar merchandise. The amendment would expand the Licensed Plaza to include additional concession areas along Broadway and 7th Avenue estimated to be approximately 150,000 square feet. This amendment will cause the existing concession to now be considered a major concession as defined in Title 62, Chapter 7 of the Rules of the City of New

However, DOT will consider additional expressions of interest from other potential not-for-profit concessionaires for the operation, management, and maintenance of the portion of the Licensed Plaza that DOT intends to expand. In order to qualify, interested organizations should be active in the neighborhood of the Licensed Plaza and have demonstrated experience in the management, operation and maintenance of publicly accessible facilities, including but not limited to programming/events management and concession or retail operation/management.

Not for profit organizations may express interest in the proposed concession by contacting Andrew Wiley-Schwartz, Assistant Commissioner for Public Spaces, by email at awileyschwartz@dot.nyc.gov or in writing at 55 Water Street, 9th Floor, New York, NY 10041 by February 1, 2013. Mr. Wiley-Schwartz may also be contacted with any questions relating to the proposed concession by email or by telephone at (212) 839-6678.

Please note that the New York City Comptroller is charged with the audit of concession agreements in New York City. Any person or entity that believes that there has been unfairness, favoritism or impropriety in the concession process should inform the Comptroller, Office of Contract Administration, 1 Centre Street, New York, New York 10007, telephone number (212) 669-2323.

i14-28