

# THE CITY RECORD

Official Journal of The City of New York

**PRICE \$4.00** 

# Printed on paper containing 40% post-consumer material

#### **VOLUME CXXXVIV NUMBER 225**

**PUBLIC HEARINGS & MEETINGS** 

Queens Borough President ......3057

City Planning Commission ...........3059

Community Boards ......3066

Board of Correction ......3066

Landmarks Preservation Commission ..3066

Board of Standards and Appeals . . . . . . . 3067

TABLE OF CONTENTS

#### FRIDAY, NOVEMBER 23, 2012

PROPERTY DISPOSITION	Comptroller
PROPERTY DISPOSITION	Comptroller

Citywide Administrative Services .....3068 Citywide Purchasing ......3068

Police ......3068

PROCUREMENT Citywide Administrative Services .....3069

Municipal Supply Services ......3069 

Citywide Purchasing ......3069

Health and Hospitals Corporation . . . . . 3069 Materials Management ......3069 Health and Mental Hygiene ......3070

Correction 3069

Central Office of Procurement . . . . . . . 3069

Design and Construction ............3069

Contract ......3069

Contracts and Purchasing . . . . . . . . . 3069

Agency Chief Contracting Officer ....3070

SPECIAL MATERIALS Citywide Administrative Services . . . . . 3070 Environmental Protection ..........3071 Mayor's Office of Environmental 

**READER'S GUIDE** ......3072

Parks and Recreation ......3070

## THE CITY RECORD

## MICHAEL R. BLOOMBERG, Mayor

EDNA WELLS HANDY, Commissioner, Department of Citywide Administrative Services. **ELI BLACHMAN,** Editor of The City Record.

Published Monday through Friday, except legal holidays by the Department of Citywide Administrative Services of the City of New York under Authority of Section 1066 of the New York City Charter.

Subscription–\$500 a year; daily, \$4.00 a copy (\$5.00 by mail) POSTMASTER: Send address changes to THE CITY RECORD, 1 Centre Street, 17th Floor, New York, N.Y. 10007 - 1602

Periodicals Postage Paid at New York, N.Y.

**Editorial Office** 1 Centre Street, 17th Floor New York N.Y. 10007-1602 Telephone (212) 669-8252

Subscription Changes/Information 1 Centre Street, 17th Floor New York N.Y. 10007-1602 Telephone (212) 669-8252

The City of New York Home Page provides Internet access via the world wide web to THE DAILY CITY RECORD http://www.nyc.gov/cityrecord

# PUBLIC HEARINGS AND MEETINGS

See Also: Procurement; Agency Rules

# QUEENS BOROUGH PRESIDENT

PUBLIC HEARINGS

NOTICE IS HEREBY GIVEN that a Public Hearing will be held by the Borough President of Queens, Helen Marshall, on Thursday, November 29, 2012 at 10:30 A.M., in the Borough President's Conference Room located at 120-55 Queens Boulevard, Kew Gardens, New York 11424, on the

NOTE: Individuals requesting Sign Language Interpreters should contact the Borough President's Office, (718) 286-2860, TDD users should call (718) 286-2656, no later than FIVE BUSINESS DAYS PRIOR TO THE PUBLIC HEARING.

CD11 - BSA #85-91 BZ — IN THE MATTER of an application submitted by Carl A. Sulfaro, Esq. and Lada Liability Company, pursuant to Section 11-411 of the NYC Zoning Resolution to reopen and amend a previously granted variance to extend the term and amend the previously approved resolution to permit a change in the hours of operation and accessory signage for an existing veterinary office (UG 6) with accessory kennels and a caretaker's partment in an R3-1 district located at 204-18 46th Avenue, Block 73-04, Lot 17, Zoning Map 11b, Bayside, Borough of Queens.

CD12 - BSA #167-95 BZ — IN THE MATTER of an application submitted by Walter T. Gorman, P.E. on behalf of Springfield LI Cemetery Society, pursuant to Section 72-01 of the NYC Zoning Resolution, to waive the rules of practice and procedure, extend the term of variance for a term of ten (10) years and to amend the resolution by reducing the area covered by the previously granted variance allowing vehicle and equipment maintenance, repair and storage in an R3A district, located on the west side of Springfield Boulevard 166.16' south of 121st Avenue, Block 12695, Lot 1, Zoning Map 19a, Jamaica, Queens.

CD07 - BSA #30-12 BZ — IN THE MATTER of an application submitted by Eric Palatnik, PC on behalf of Don Ricks Associates, pursuant to Section 73-49 of the New York City Zoning Resolution, to permit accessory parking on the roof of an existing one-story supermarket located in an R6/C2-2 district located at 142-41 Roosevelt Avenue, Block 5020, Lot 34, zoning map 10a, Flushing, Borough of Queens.

CD06 - BSA #81-12 BZ - IN THE MATTER of an application submitted by Eric Palatnik, PC on behalf of McDonald's Real Estate, Co, pursuant to Section 73-243 of the New York City Zoning Resolution to request a special permit to allow an eating and drinking establishment with an accessory drive-through located in a split zoning lot C1-3/R3-2 and R3A districts at **98-01/05 Metropolitan Avenue**, Block

3207, Lots 26 and 33, zoning map 14b, Forest Hills, Borough

CD07 - BSA #113-12 BZ — IN THE MATTER of an application submitted by Mitchell S. Ross, Esq. on behalf of St. Paul ChongHa-Sang R.C. Church., pursuant to Section 72-21 of the New York City Zoning Resolution for a variance to permit parapet wall to exceed front wall height restrictions and beyond the sky exposure plane located at 32-05 Parsons Boulevard, Block 4789, Lot 14, zoning map 10a, Flushing, Borough of Queens.

CD13 - BSA #233-12 BZ — IN THE MATTER of an application submitted by Fried, Frank, Harris Shriver & Jacobson LLP on behalf of Porsche Realty, LLC, pursuant to Section 72-21 of the New York City Zoning Resolution, for a variance to allow the continued use of an existing 672sf indirectly-illuminated advertising sign located in an R3X district located at 246-12 South Conduit Avenue, Block 13622, Lot 7, zoning map 19d, Rosedale, Borough of Queens.

CD11 - BSA #252-12 BZ — IN THE MATTER of an application submitted by Akerman Senterfit LLP, on behalf of Costa Design, pursuant to Sections 72-21 of the NYC Zoning Resolution and Section 666 of the New York City Charter, for a variance from rear-yard requirements for an existing singlefamily home constructed in an R1-2 district located at 223rd Street and Mia Drive, Block 6343, Lots 154-157, Zoning Map 11a, Bayside, Borough of Queens.

CD 12 - BSA #260-12BZ — IN THE MATTER of an application submitted by K&L Gates LLP on behalf of the McDonald's Corporation, pursuant to Sections 73-243 & 73-52 of the NYC Zoning Resolution, for Special Permits to allow an eating and drinking establishment with a drive through and to allow the extension of a commercial use into a residential district in a split C1-3/5D & R3A district located at 114-01 Sutphin Boulevard, Block 12184, Lot 7, Zoning Map 18c, Jamaica, Queens.

**☞** n23-29

# CITY COUNCIL

■ PUBLIC HEARINGS

NOTICE IS HEREBY GIVEN THAT the Council has scheduled the following public hearings on the matters indicated below:

The Subcommittee on Zoning and Franchises will hold a public hearing on the following matters in the Council Committee Room, 250 Broadway, 16th Floor, New York City, New York 10007, commencing at 9:30 A.M. on Monday, November 26, 2012:

# MERCEDES HOUSE

#### MANHATTAN CB - 4 N 120305 ZRM

Application submitted by Clinton Park Holdings pursuant to Section 201of the New York City Charter for an amendment of the Zoning Resolution of the City of New York, relating to Article IX, Chapter 6 (Special Clinton District).

Matter in underline is new, to be added; Matter in strikeout is old, to be deleted; Matter within # # is defined in Section 12-10; \* \* \* indicate where unchanged text appears in the Zoning

Article IX, Chapter 6 - Special Clinton District.

### EXCLUDED AREAS

Except as provided in this Section, the regulations set forth in this Chapter shall not apply to the following areas:

parcels within the blocks bounded by West 50th Street, Tenth Avenue, West 56th Street and Eleventh Avenue, provided that in this area the provisions of Sections 96-40 (MODIFICATION OF GENERAL LARGE-SCALE DEVELOPMENT PROVISIONS), 96-51 (Mandatory Tree Planting Provisions) and 96-82 (C6-3X Districts) shall apply.

> In addition, for parcels in C6-3X Districts, bounded by West 53rd Street, Tenth Avenue, West 54th Street and Eleventh Avenue, the following shall be permitted #uses# below the level of any floor occupied by #dwelling units#:

- (1) automobile showrooms with automobile sales and preparation of automobiles for delivery;
- (2) automobile repairs; and
- (3)New York City Police Department stables for horses, with #accessory# automobile parking.

Should the floor to eeiling height of such Police Department stable, as measured from the #b plane#, exceed 23 feet, then any floor space occupied by #accessory# parking located on the floor immediately above the floor occupied by such Police Department stable and immediately below the level of any floor occupied by #dwelling units# shall be exempted from the definition of #floor

For a #building#, that at the time of approval by the Department of Buildings, included space designed for stable use for New York City Police Department horses, and the ceiling height of such stable space, as measured from the #base plane#, exceeds 23 feet, then any floor space occupied by #accessory# parking located on the floor immediately above such stable space and immediately below the level of any floor occupied by #dwelling units# shall be exempted from the definition of #floor area#.

#### DOWNTOWN BROOKLYN PARKING TEXT N 120384 (A) ZRK **BROOKLYN CB - 2**

Application submitted by the Department of City Planning pursuant to Section 201 of the New York City Charter, for an amendment of the Zoning Resolution of the City of New York, relating to Article X, Chapter I (Special Downtown Brooklyn District) to modify the parking regulations of the Special Downtown Brooklyn District.

Article X **Special Purpose Districts** 

Special Downtown Brooklyn District

# 101-01

# Definitions

For purposes of this Chapter, matter in italics is defined in Section 12-10 (DEFINITIONS), Section 101-302 (Definitions Specific to the Atlantic Avenue Subdistrict) or in this Section.

Automated parking facility

An "automated parking facility" shall refer to an #accessory# off-street parking facility or #public parking garage# where

vehicular storage and retrieval within such facility is accomplished entirely through a mechanical conveyance system, and shall not refer to a parking facility with parking lift systems that require an attendant to operate the vehicle that is to be parked.

Development or to develop

For purposes of this Chapter, "development" includes a #development#, an #enlargement# or an #extension#.

To "develop" is to create a #development#.

#### 101-50

# OFF-STREET PARKING AND OFF-STREET LOADING REGULATIONS

The provisions of Article II, Chapter 5 (ACCESSORY OFF-STREET PARKING AND LOADING REGULATIONS), and Article III, Chapter 6 (ACCESSORY OFF-STREET PARKING AND LOADING REGULATIONS), shall apply, except as modified in this Section 101-50, inclusive.

# 101-51 <u>Minimum</u> Parking Requirements in R7-1 Districts

In R7-1 Districts, the provisions of Article II, Chapter 5 (ACCESSORY OFF STREET PARKING AND LOADING REGULATIONS), shall apply, except that

The provisions of this Section shall apply to all districts within the #Special Downtown Brooklyn District#, except R6B Districts:

- (a) The #accessory# parking requirements of Section 25-23 (Requirements Where Group Parking Facilities Are Provided) shall be modified to require #accessory# off-street parking spaces for at least 50-20 percent of the total number of new #dwelling units#.
- (b) There shall be no minimum parking requirement for #affordable housing units# as defined in Section 23-90 (INCLUSIONARY HOUSING), inclusive, or for #dwelling units# eligible for reduced parking pursuant to Section 25-25 (Modification of Requirements for Public, Publicly-Assisted and Government-Assisted Housing or for Non-profit Residences for the Elderly).

#### 101-52 Curb Cut Restrictions

Along the #streets# specified on Map 5 (Curb Cut Restrictions) in Appendix E of this Chapter, no curb cuts for parking facilities or loading berths shall be permitted.

However, the City Planning Commission may, by authorization, permit a curb cut, on a #street# specified on Map 5, for parking facilities and loading berths on a #zoning lot# that does not have access or egress on another #street#, provided that such curb cut will not unduly inhibit surface traffic or result in conflict between pedestrian and vehicular circulation, and will result in a good overall site plan.

#### 101-53 Reservoir Spaces

The provisions of this Section shall apply to parking facilities created after (date of adoption) or for parking facilities enlarged by 50 or more spaces after (date of adoption). For the purpose of determining required reservoir spaces, fractions equal to or greater than one-half resulting from the calculations in this Section shall be considered one reservoir space.

# (a) Attended parking facilities

Attended #accessory# off-street parking facilities, #public parking garages# or #public parking lots# with more than 25 off-street parking spaces shall provide the following amount of off-street reservoir space at the vehicular entrance:

- (1) for parking facilities with more than 25 parking spaces and up to 50 parking spaces; five percent of the total number of parking spaces:
- (2) for parking facilities with more than 50 parking spaces and up to 100 parking spaces: ten percent of the total number of parking spaces;
- (3) for parking facilities with more than 100 parking spaces and up to 200 parking spaces; ten parking spaces; and
- (4) for parking facilities with more than 200 off-street parking spaces: five percent of the total number of parking spaces.

  However such number of reservoir spaces need not exceed 50.

# (b) #Automated parking facilities#

For #automated parking facilities#, off-street reservoir space at the vehicle entrance shall be provided as set forth in paragraph (a) of this Section.

Each individual parking location where a driver is permitted to leave a vehicle for transfer to a mechanized automobile storage and retrieval unit shall constitute one reservoir space. Additional reservoir spaces may be located where drivers queue to access such locations for vehicle transfer.

In addition, the number of reservoir spaces required pursuant to paragraph (a) of this Section may be reduced where the Commissioner of Buildings determines that the operational characteristics of such #automated parking facility# warrant such a reduction.

# (c) <u>Self-parking facilities</u>

For self-parking #accessory# off-street parking facilities,

#public parking garages# and #public parking lots#, where entering vehicles are required to stop before a mechanically operated barrier before entering the parking facility, such barrier shall be placed a minimum of 20 feet beyond the #street line#.

#### <u>101-54</u> <u>Garages</u>

#### 101-541 Public parking garages

#Public parking garages# with 225 or fewer spaces shall be permitted as of right, provided that such garages are, except for entrances and exits, entirely below the level of any #street# or #publicly accessible open area# upon which such facility, or portion thereof, fronts. In addition to a maximum number of 225 public parking spaces, such garages may include required #accessory# parking spaces, which may be provided at any level. Any #accessory# parking spaces that are not required shall be included with all other public parking spaces in such #public parking garage# for the purpose of applying any regulations in this Resolution relating to the number or location of parking spaces in such #public parking garage#.

#### 101-542 Off-site accessory parking spaces in public garages

Section 36-57 (Accessory Off-Street Parking Spaces in Public Garages) shall be modified to allow #accessory# off-street parking spaces in any #public parking garage developed# after (date of adoption) provided such off-site spaces comply with the provisions of Section 101-56 (Location of Off-Site Parking Spaces).

#### 101-543 Pedestrian safety

The provisions of this Section shall apply to parking facilities created after (date of adoption) or for parking facilities enlarged by 50 or more spaces after (date of adoption). For all #accessory# parking garages and #public parking garages#, the following safety features shall be provided at all vehicular exit points:

- (a) a 'stop' sign which shall be clearly visible to drivers.
  Such signage shall comply with the standards set
  forth in the Manual of Uniform Traffic Control
  Devices (MUTCD) issued by the Federal Highway
  Administration (FHWA) for a conventional single
  lane road; and
- (b) a speed bump, which shall be located within the exit lane of the parking facility. Such speed bump shall:
  - (1) span the entire width of such exit lane;
  - (2) have a minimum of two inches in height, as measured from the adjoining grade of the exit lane and shall have a maximum depth of 12 inches; and
  - (3) be located a minimum of four feet beyond the #street line#, as measured perpendicular to the #street line#.

#### 101-544 Stackers in garages

Within an enclosed attended parking facility with parking lift systems, for individual lifted trays upon which a vehicle is stored, each tray upon which a vehicle is stored shall be considered 153 square feet of #floor area#, except for portions exempt from the definition of #floor area# pursuant to Section 12-10 (DEFINITIONS).

#### 101-545 Automated parking facilities

For an #automated parking facility#, the minimum size of spaces regulated in Sections 25-62 (Size and Location of Spaces) and 36-351 (Size of spaces) shall not apply. For the purpose of calculating parking spaces in #automated parking facilities#, each tray upon which a vehicle is stored shall constitute one off-street parking space. However, auxiliary parking trays may be exempted from constituting a parking space where the Commissioner of Buildings determines that such auxiliary parking trays are needed to routinely store and retrieve vehicles for the efficient operation of such #automated parking facility#.

Within an #automated parking facility#, each tray upon which a vehicle is stored shall be considered 153 square feet of #floor area#, except for portions exempt from the definition of #floor area# pursuant to Section 12-10 (DEFINITIONS).

# 101-546 Special permit for public parking garages

Section 74-52 (Parking Garages or Public Parking Lots in High Density Central Areas) shall not apply to #public parking garages#. In lieu thereof, the following provisions shall apply.

The City Planning Commission may permit:

- (a) a #public parking garage# that does not comply with the provisions of Section 101-541 (Public parking garages) provided that such garage complies with all other applicable regulations set forth in Section 101-50 (OFF-STREET PARKING AND OFF-STREET LOADING REGULATIONS); and
- (b) floor space on one or more #stories#, up to a height of 23 feet above #curb level#, to be exempted from the definition of #floor area# as set forth in Section 12-10 (DEFINITIONS)

In order to grant a special permit for such #use# or #floor area# exemption, the Commission shall find:

- (1) that such #use# will be compatible with the surrounding area, and will not adversely affect the growth and development of #uses# comprising vital and essential functions in the general area within which such #use# is to be located;
- (2) the proposed materials and articulation of the #street wall# of the parking facility are compatible with #buildings# in the surrounding area;
- the ground floor level of such parking facilities that front upon #streets# with a width of 60 feet or more, or that front upon public access areas, is occupied by #commercial#, #community facility# or #residential uses# that generate activity on all such adjoining #streets# or public areas, except at the entrances and exits to the parking facility. Where site planning constraints make such #uses# infeasible, the parking facility shall be screened from such adjoining #streets# or public access areas with a strip at least five feet deep, densely planted with shrubs or trees that are at least four feet high at the time of planting and that are of a type which may be expected to form a year-round dense screen at least six feet high within three years. Where such screening is not desirable, a total of at least 50 percent of the exterior building wall with adjacent parking spaces shall consist of opaque materials that include graphic or sculptural art, or living plant material;
- (4) any floor space above the ground floor level utilized for parking is located, to the greatest extent feasible, behind #commercial#, #community facility# or #residential floor area#, so as to minimize the visibility of the parking facility from adjoining #streets# with a width of 60 feet or more, or public access areas. Any exterior wall of the parking facility visible from an adjoining #street# or public access area shall be articulated in a manner that is compatible with #buildings# in the surrounding area;
- (5) that such #use# will not create or contribute to serious traffic congestion and will not unduly inhibit surface traffic and pedestrian flow and that the #streets# providing access to such #use# will be adequate to handle the traffic generated thereby;
- (6) that such #use# and its vehicular entrances and exits are so located as to draw a minimum of vehicular traffic to and through residential #streets# in nearby areas; and
- (7) that, if any floor space is exempted from the definition of #floor area#, such additional floor space is necessary to prevent excessive on-street parking demand and relieve traffic congestion.

The City Planning Commission may prescribe appropriate conditions and safeguards to minimize adverse effects on the character of the surrounding area including limitations on #signs#, or requirements for shielding of floodlights, or locations of entrances and exits.

#### 101-55 Restrictions on Use of Accessory Off-Street Parking Spaces

The provisions of Section 36-46 (Restrictions on Use of Accessory Off-Street Parking Spaces) shall apply, provided that all #Commercial Districts# within the #Special Downtown Brooklyn District# shall be considered a C6 District for the purposes of such Section, inclusive. However, the provisions of this Section shall not apply within the Atlantic Avenue Subdistrict.

#### 101-56 Location of Off-Site Parking Spaces

Sections 25-50 and 36-40 (RESTRICTIONS ON LOCATION AND USE OF ACCESSORY OFF-STREET PARKING SPACES) shall apply, except that where the #use# generating the parking requirement and the #zoning lot# providing the parking spaces are both within the #Special Downtown Brooklyn District#, Sections 25-521 and 36-421 (Maximum distance from zoning lot) shall be modified to permit #accessory# parking spaces to be located up to 2,500 feet from the #zoning lot# occupied by the #residences# to which they are accessory.

# 101-60

# FULTON MALL SUBDISTRICT

# 101-63

### Modification of Accessory Off-Street Parking and Loading Requirements

The parking regulations of Section 101-50 (OFF-STREET PARKING AND OFF-STREET LOADING REGULATIONS) shall apply except as set forth in this Section, inclusive.

# 101-70

# ATLANTIC AVENUE SUBDISTRICT

# \* \* \* \* **101-74**

#### Modification of Accessory Off-Street Parking and Loading Requirements

The provisions of Section 101-50 (OFF-STREET PARKING AND OFF-STREET LOADING REGULATIONS), inclusive, shall not apply within the Atlantic Avenue Subdistrict.

The Subcommittee on Landmarks, Public Siting and Maritime Uses will hold a public hearing on the following matters in the Council Committee Room, 250 Broadway, 16th Floor, New York City, New York 10007, commencing at 11:00 A.M. on Monday, November 26,

#### 800-SEAT PRIMARY SCHOOL **QUEENS CB - 4** 20105658 SCQ

Application pursuant to Section 1732 of the New York School Construction Authority Act, concerning the proposed site selection for a new, approximately 800-Seat Primary School facility located on the east side of 98th Street between 50th and Christie Avenues (Block 1891, Lots 1, 12, 15, 20 and 22), Borough of Queens, Community School District No. 24.

#### 444-SEAT PRIMARY SCHOOL 20125527 SCQ **QUEENS CB - 5**

Application pursuant to Section 1732 of the New York School Construction Authority Act, concerning the proposed site selection for a new, approximately 444-Seat Primary School facility located at 360 Seneca Avenue (Block 3425, Lot 7), Borough of Queens, Community School District No. 24.

The Subcommittee on Planning, Dispositions and Concessions will hold a public hearing in the Council Committee Room, 250 Broadway, 16th Floor, New York City, New York 10007, commencing at 1:00 P.M. on Monday, November 26, 2012.

n19-26

**■ HEARING** 

#### HEARING BY THE COMMITTEE ON RULES, PRIVILEGES AND ELECTIONS

THE COMMITTEE ON RULES, PRIVILEGES AND ELECTIONS WILL HOLD A HEARING ON TUESDAY, NOVEMBER 27, 2012 AT 10:30 A.M. IN THE COMMITTEE ROOM AT CITY HALL, NEW YORK, NEW YORK 10007 ON THE FOLLOWING MATTERS:

Advice and Consent

Preconsidered-M, Communication from the Mayor submitting the name of Nicholas Scoppetta, a resident of Manhattan, for appointment to the New York City Conflicts of Interest Board pursuant to §§ 31 and 2602 of the New York City Charter. Should Mr. Scoppetta receive the advice and consent of the Council, he will replace Steven Rosenfeld and serve the remainder of a six-year term that will expire on March 31, 2014.

### AND SUCH OTHER BUSINESS AS MAY BE NECESSARY

A Calendar of speakers will be established in advance. Persons interested in being heard should write to the Honorable Christine C. Quinn, Speaker of the City Council, City Hall, New York, New York 10007, setting forth their name, representation and viewpoints.

> Michael M. McSweeney City Clerk, Clerk of the Council

> > n20-27

# CITY PLANNING COMMISSION

■ PUBLIC HEARINGS

CD 2

NOTICE IS HEREBY GIVEN THAT RESOLUTIONS Have been adopted by the City Planning Commission Scheduling public hearings on the following matters to be held at Spector Hall, 22 Reade Street, New York, NY, on Wednesday, November 28, 2012 at 10:00 A.M.

# BOROUGH OF THE BRONX

# No. 1 CROTONA PARK CHILD CARE CENTER C 120259 PQX

IN THE MATTER OF an application submitted by the Administration for Children's Services and the Department of Citywide Administrative Services, pursuant to Section 197-c of the New York City Charter for the acquisition of property located at 1600 Crotona Park East (Block 2939, Lot 90), for continued use as a child care center.

#### BOROUGH OF MANHATTAN Nos. 2, 3 & 4 SPECIAL HUDSON SQUARE REZONING & TEXT **AMENDMENT**

No. 2

C 120380 ZMM

IN THE MATTER OF an application submitted by The Rector, Church-Wardens and Vestrymen of Trinity Church in the City of New York pursuant to Sections 197-c and 201 of the New York City Charter for the amendment of the Zoning Map, Section No. 12a:

- changing from an M1-5B District to an M1-6 District property bounded by the former centerline of the Avenue of the Americas and its southerly prolongation, Canal Street, and the Avenue of the Americas and its southerly centerline prolongation; and
- establishing a Special Hudson Square District 2. bounded by West Houston Street, a line 100 feet easterly of Varick Street, Vandam Street, Avenue of the Americas, Spring Street, Avenue of the Americas and its southerly centerline prolongation, Canal Street, Hudson Street, Spring Street, and Greenwich Street:

as shown on a diagram (for illustrative purposes only) dated August 20, 2012, and subject to the conditions of CEQR Declaration E-288.

No. 3

N 120381 ZRM CD 2 IN THE MATTER OF an application submitted by The

Rector, Church-Wardens and Vestrymen of Trinity Church in the City of New York pursuant to Section 201 of the New York City Charter for an amendment of the Zoning Resolution of the City of New York, to add Article VIII Chapter 8, establishing the Special Hudson Square District in Community District 2, Borough of Manhattan and to modify related Sections.

Matter in underline is new, to be added; Matter in strikeout is to be deleted; Matter with # # is defined in Section 12-10; \* indicates where unchanged text appears in the Zoning Resolution

Article 1 **General Provisions** Chapter 1

Title, Establishment of Controls and Interpretation of Regulations

11-12

### **Establishment of Districts**

Establishment of the Special Hillsides Preservation District

In order to carry out the special purposes of this Resolution as set forth in Article XI, Chapter 9, the #Special Hillsides Preservation District# is hereby established.

Establishment of the Special Hudson Square District

In order to carry out the special purposes of this Resolution as set forth in Article VIII, Chapter 8, the #Special Hudson Square District# is hereby established.

Establishment of the Special Hudson Yards District

In order to carry out the special purposes of this Resolution as set forth in Article IX, Chapter 3, the #Special Hudson Yards District# is hereby established.

Chapter 2

# **Construction of Language and Definitions**

12-10

## **Definitions**

Special Hillsides Preservation District (2/2/11)

The "Special Hillsides Preservation District" is a Special Purpose District mapped in Staten Island designated by the letters "HS" in which special regulations set forth in Article XI, Chapter 9, apply.

Special Hudson Square District

The #Special Hudson Square District# is a Special Purpose District designated by the letters "HSQ", in which special regulations set forth in Article VIII, Chapter 8, apply.

Special Hudson Yards District (2/2/11)

The "Special Hudson Yards District" is a Special Purpose District designated by the letters "HY" in which special regulations set forth in Article IX, Chapter 3, apply.

# **Article VII - Administration**

Chapter 3 - Special Permits by the Board of Standards and Appeals

\*

(e)

In C2, C3, C4\*, C6-4\*\*, M1-5A, M1-5B, M1-5M and M1-6M Districts, the Special Hudson Square District and the Special Tribeca Mixed Use District

In C2, C3, C4\*, C6-4\*\*, M1-5A, M1-5B, M1-5M and M1-6M Districts, the Special Hudson Square District and the #Special Tribeca Mixed Use District#, the Board of Standards and Appeals may permit eating or drinking establishments with entertainment and a capacity of more than 200 persons or establishments of any capacity with dancing, for a term not to exceed three years, provided that the following findings are made:

- that a minimum of four square feet of waiting area within the #zoning lot# shall be provided for each person permitted under the occupant capacity as determined by the New York City Building Code. The required waiting area shall be in an enclosed lobby and shall not include space occupied by stairs, corridors or restrooms. A plan shall be provided to the Board to ensure that the operation of the establishment will not result in the gathering of crowds or the formation of lines on the #street#;
- (b) that the entrance to such #use# shall be a minimum of 100 feet from the nearest #Residence District# boundary;
- that such #use# will not cause undue vehicular or (c) pedestrian congestion in local #streets#;
- (d) that such #use# will not impair the character or the future use or development of the surrounding residential or mixed use neighborhoods;
  - that such #use# will not cause the sound level in any affected conforming #residential use#, #joint

living-work quarters for artists# or #loft dwelling# to exceed the limits set forth in any applicable provision of the New York City Noise Control Code; and

(f) that the application is made jointly by the owner of the #building# and the operators of such eating or drinking establishment.

The Board shall prescribe appropriate controls to minimize adverse effects on the character of the surrounding area. including, but not limited to, location of entrances and operable windows, provision of sound-lock vestibules, specification of acoustical insulation, maximum size of establishment, kinds of amplification of musical instruments or voices, shielding of flood lights, adequate screening, curb cuts or parking.

Any violation of the terms of a special permit may be grounds

- In C4 Districts where such #use# is within 100 feet from a #Residence District# boundary
- In C6-4 Districts mapped within that portion of Community District 5, Manhattan, bounded by West 22nd Street, a line 100 feet west of Fifth Avenue, a line midway between West 16th Street and West 17th Street, and a line 100 feet east of Sixth Avenue

**Article VIII - Special Purpose Districts** 

\* \* Chapter 8

# **Special Hudson Square District**

#### 88-00 **GENERAL PURPOSES**

The Special Hudson Square District established in this Resolution is designed to promote and protect public health, safety and general welfare. These general goals include, among others, the following specific purposes:

- <u>(a)</u> support the growth of a mixed residential, commercial and industrial neighborhood by permitting expansion and new development of residential, commercial and community facility uses while promoting the retention of commercial uses and light manufacturing uses;
- <u>(b)</u> recognize and enhance the vitality and character of the neighborhood for workers and residents;
- <u>(c)</u> encourage the development of buildings compatible with existing development;
- regulate conversion of buildings while preserving <u>(d)</u> continued manufacturing or commercial use;
- <u>(e)</u> encourage the development of affordable housing;
- <u>(f)</u> promote the opportunity for workers to live in the vicinity of their work;
- (g) retain jobs within New York City; and
- <u>(h)</u> promote the most desirable use of land in accordance with a well-considered plan and thus conserve the value of land and buildings, and thereby protect City tax revenues.

#### **88-01 Definitions**

Definitions specifically applicable to this Chapter are set forth in this Section. The definitions of other defined terms are set forth in Section 12-10 (DEFINITIONS). Qualifying building

For the purposes of this Chapter, a "qualifying #building#" shall be any #building# that contained at least 70,000 square feet of #floor area# on (date of referral).

#### 88-02 **General Provisions**

In harmony with the general purposes and intent of this Resolution and the general purposes of the #Special Hudson Square District#, the provisions of this Chapter shall apply within the #Special Hudson Square District#. The regulations of all other Chapters of this Resolution are applicable, except as superseded, supplemented or modified by the provisions of this Chapter. In the event of a conflict between the provisions of this Chapter and other regulations of this Resolution, the provisions of this Chapter shall

#### <u>88-03</u> **District Plan and Maps**

The regulations of this Chapter are designed to implement the #Special Hudson Square District# Plan.

The District Plan includes the following map in the Appendix to this Chapter:

Map 1 Special Hudson Square District and Subdistricts

This map is hereby incorporated and made part of this Resolution for the purpose of specifying locations where the special regulations and requirements set forth in this Chapter apply.

#### 88-04 Subdistricts

In order to carry out the purposes and provisions of this Chapter, two subdistricts are established as follows:

Subdistrict A

Subdistrict B.

The Subdistricts are specified on Map 1 (Special Hudson Square District and Subdistricts) in the Appendix to this Chapter.

#### 88-05 Applicability of District Regulations

#### 88-051 Applicability of Article I, Chapter 5

The conversion to #dwelling units# of non-#residential buildings# erected prior to January 1, 1977, or portions thereof, shall be permitted subject to Sections 15-11 (Bulk Regulations), 15-12 (Open Space Equivalent) and 15-30 (Minor Modifications), paragraph (b), except as superseded or modified by the provisions of this Chapter.

#### 88-10 SUPPLEMENTAL USE REGULATIONS

All permitted #uses# in the underlying districts, as set forth in Section 42-10 (USES PERMITTED AS-OF-RIGHT), shall comply with the provisions set forth in this Section, inclusive.

#### 88-11 Residential Use

#Residential use# shall be permitted in accordance with the provisions of this Section.

(a) Residential use as-of-right

#Residential use# shall be permitted as-of-right on any #zoning lot# that, on (date of referral), was not occupied by a qualifying #building#. As a condition to receiving a building permit, such absence of a qualifying #building# on the #zoning lot# must be demonstrated to the satisfaction of the Department of Buildings.

(b) Residential use by certification

#Residential use# shall be permitted on a #zoning lot# that, on (date of referral), was occupied by one or more qualifying #buildings#, only upon certification by the Chairperson of the City Planning Commission that the #zoning lot#, as it existed on (date of referral), will contain at least the amount of non-#residential floor area# that existed within such qualifying #buildings# on the zoning lot on (date of referral), subject to the following:

- (1) non-#residential floor area# that is preserved within existing non-qualifying #buildings# on the #zoning lot# through restrictive declaration may count toward meeting the requirements of this certification; and
- (2) #floor area# from #community facility
  uses# with sleeping accommodations shall
  not count toward meeting the
  requirements of this certification.

However, non-#residential floor area# converted to #residential# vertical circulation space and lobby space need not be replaced as non-#residential floor area#.

A restrictive declaration acceptable to the Department of City Planning shall be executed and recorded, binding the owners, successors and assigns to maintain the amount of non-#residential floor area# that existed within such qualifying #buildings# on (date of referral) on the #zoning lot#. Such restrictive declaration shall be recorded in the Office of the City Register. A copy of such declaration shall be provided to the Department of Buildings upon application for any building permit related to a change in #use# from non-#residential# to #residential#, or for any #development# containing #residences#.

#### 88-12 Community Facility Use

The #community facility use# regulations applicable in M1 Districts shall not apply in the #Special Hudson Square District#. In lieu thereof, all #community facility uses# listed in Use Groups 3 and 4 shall be permitted, except that #community facilities# with sleeping accommodations shall only be permitted in accordance with paragraphs (a) or (b) of this Section, as applicable.

- (a) #Community facilities# with sleeping accommodations shall be permitted as-of-right on any #zoning lot# that, on (date of referral), was not occupied by a qualifying #building#. As a condition to receiving a building permit, such absence of a qualifying #building# on the #zoning lot# shall be demonstrated to the satisfaction of the Department of Buildings.
- (b) #Community facilities# with sleeping accommodations shall be permitted on a #zoning lot# that, on (date of referral), was occupied by one or more qualifying #buildings#, only upon certification by the Chairperson of the City Planning Commission that the #zoning lot# will contain at least the amount of

non-#residential floor area# that existed within qualifying #buildings# on the zoning lot on (date of referral), subject to the following:

- (1) non-#residential floor area# that is preserved within existing non-qualifying #buildings# on the #zoning lot# through restrictive declaration may count toward meeting the requirements of this certification; and
- (2) #floor area# from #community facility
  uses# with sleeping accommodations shall
  not count toward meeting the
  requirements of this certification.

However, non-#residential floor area# converted to vertical circulation and lobby space associated with a #community facility# with sleeping accommodations need not be replaced as non-#residential floor area#.

A restrictive declaration acceptable to the Department of City Planning shall be executed and recorded, binding the owners, successors and assigns to maintain the amount of non-#residential floor area# that existed within such qualifying #buildings# on (date of referral) on the #zoning lot#. Such restrictive declaration shall be recorded in the Office of the City Register. A copy of such declaration shall be provided to the Department of Buildings upon application for any building permit related to a change in #use# from non-#residential# to #community facility uses# with sleeping accommodations, or for any #development# containing #community facility uses# with sleeping accommodations.

(c) Ground floor #community facility uses# shall be subject to the streetscape provisions set forth in Section 88-131 (Streetscape Provisions).

#### 88-13 Commercial Use

The #commercial use# regulations applicable in M1 Districts shall apply in the #Special Hudson Square District#, except that:

- (a) food stores, including supermarkets, grocery stores, or delicatessen stores, shall not be limited as to the size of the establishment;
- (b) #uses# listed in Use Group 6A, other than food stores, Use Groups 6C, pursuant to Section 42-13, 6E, 10 and 12B, shall be limited to 10,000 square feet of #floor area# at the ground floor level, per establishment. Portions of such establishments located above or below ground floor level shall not be limited in size;
- (c) ground floor #commercial uses# shall be subject to special streetscape provisions set forth in Section 88-131 (Streetscape provisions);
- (d) #commercial uses# permitted in M1 Districts shall be subject to the modifications set forth in Section 123-22 (Modification of Use Groups 16, 17 and 18), inclusive;
- (e) #transient hotels# shall be allowed, except that:
  - (1) #development# or #enlargement# of
    #transient hotels# with greater than 100
    sleeping units on #zoning lots# where
    #residential use# is permitted as-of-right,
    in accordance with paragraph (a) of
    Section 88-11, shall only be allowed upon
    certification by the Chairperson of the
    City Planning Commission to the
    Commissioner of Buildings that the
    "residential development goal" has been
    met for the #Special Hudson Square
    District# as set forth in this paragraph,
    (e)(1) or
  - (2) where such "residential development goal" has not been met, by special permit pursuant to Section 88-132 (Special permit for large transient hotels):

Residential Development Goal

The residential development goal shall be met when at least 2,255 #dwelling units#, permitted pursuant to the provisions of Section 88-11 (Residential Use), within the #Special Hudson Square District# have received temporary or final certificates of occupancy subsequent to [date of enactment].

- (3) A change of #use# within a qualifying #building# to a #transient hotel# with greater than 100 sleeping units shall only be allowed by special permit, pursuant to Section 88-132;
- (f) eating or drinking establishments with entertainment and a capacity of more than 200 persons, or establishments of any capacity with dancing, are permitted only by special permit of the Board of Standards and Appeals, pursuant to Section 73-244.

#### 88-131 Streetscape provisions

For #zoning lots# with #street# frontage of 50 feet or more, the location of certain #uses# shall be subject to the following

#use# requirements:

- (a) For #uses# located on the ground floor or within five feet of #curb level#, limited to Use Groups 6A, 6C, 7B, 8A, 8B, 9A, 10A, 12A and 12B, shall have a depth of at least 30 feet from the #building wall# facing the #street# and shall extend along a minimum of 50 percent of the width of the #street# frontage of the #zoning lot#.
- (b) The remainder of the #street# frontage of the #zoning lot# may be occupied by any permitted #uses#, lobbies or entrances to parking spaces, except that lobbies shall be limited to a total width of 40 feet per #street# frontage. The 30 foot minimum depth requirement shall not apply where a reduction in such depth is necessary in order to accommodate a #residential lobby# or vertical circulation core.
- (c) In Subdistrict A, for portions of a #building#
  bounding a #public park#, the ground floor #use#
  requirements of paragraph (a) of this Section shall
  apply to 100 percent of the width of the #street#
  frontage of the #zoning lot#, and #residential#
  lobbies and #schools# shall be permitted #uses# on
  the ground floor for purposes of compliance with
  paragraph (a) of this Section.

For #zoning lots# with #street frontage# of less than 50 feet, no special ground floor #use# requirements shall apply.

Enclosed parking spaces, or parking spaces covered by a #building#, including such spaces #accessory# to #residences#, shall be permitted to occupy the ground floor provided they are located beyond 30 feet from the #building wall# facing the #street#.

Any ground floor #street wall# of a #development# or #enlargement# that contains #uses# listed in Use Groups 1 through 15, not including #dwelling units#, shall be glazed with transparent materials which may include #show windows#, transom windows or glazed portions of doors, provided such transparent materials have a minimum width of two feet. Such transparency shall occupy at least 50 percent of the surface area of each such ground floor #street wall# between a height of two feet, and 12 feet or the height of the ground floor ceiling, whichever is higher, as measured from the adjoining sidewalk. The lowest level of any transparency that is provided to satisfy the requirements of this Section shall not be higher than four feet above the #curb level#, with the exception of transom windows. In addition, the maximum width of a portion of the ground floor level #street wall# without transparency shall not exceed ten feet. However, where an entrance to a parking facility is provided, the requirements of this Section shall not apply to that portion of the ground floor #street wall# occupied by such an entrance.

#### 88-132 Special permit for large transient hotels

(a) <u>Developments or enlargements</u>

In the #Special Hudson Square District#, prior to the "residential development goal" set forth in paragraph (f) of Section 88-13 (Commercial Use) having been achieved, the City Planning Commission may permit #developments# or #enlargements# of #transient hotels# with greater than 100 sleeping units on #zoning lots# where #residential use# is permitted as-of-right, in accordance with paragraph (a) of Section 88-11 (Residential Use), provided the Commission finds that:

- (1) sufficient development sites are available in the area to meet the "residential development goal"; or
- (2) a harmonious mix of #residential# and non-#residential uses# has been established in the surrounding area, and such #transient hotel# resulting from a #development# or #enlargement# is consistent with the character of such surrounding area.
- (b) Changes of use

In the #Special Hudson Square District#, the City Planning Commission may permit the change of #use# of #floor area# within qualifying #buildings# to a Use Group 5 #transient hotel# with greater than 100 sleeping units provided that, at minimum, the amount of #floor area# changed to such #transient hotel# is:

- (1) preserved for Use Group 6B office #use#
  within a qualifying #building# located
  within the #Special Hudson Square
  District# or
- created for Use Group 6B office #use#
  within a #building developed# after (date
  of referral), or within the #enlarged#
  portion of a #building#, where such
  #enlargement# was constructed within
  one year of the date an application
  pursuant to this Section is filed with the
  Department of City Planning (DCP). Such
  #developed# or #enlarged buildings# may
  be located anywhere within the #Special
  Hudson Square District#, and shall have
  either temporary or final certificates of
  occupancy for Use Group 6B office #use#.

In order to permit such change of #use#, the

Commission shall find that the proposed #transient hotel# is so located as not to impair the essential character, or the future use or development, of the surrounding area.

A restrictive declaration acceptable to the DCP shall be executed and recorded, binding the owners, successors and assigns to preserve an amount of Use Group 6B office #use# within a qualifying #building#, or created within a #development# or #enlargement#, as applicable. Such restrictive declaration shall be recorded in the Office of the City Register. A copy of such declaration shall be provided to the Department of Buildings upon application for any building permit related to a change in #use# from Use Group 6B office #use# to any other #use#.

The Commission may prescribe additional conditions and safeguards to minimize adverse effects on the character of the surrounding area.

#### 88-14 Manufacturing Use

In the #Special Hudson Square District#, #manufacturing uses# permitted in M1 Districts shall be subject to the modifications set forth in Section 123-22 (Modification of Use Groups 16, 17 and 18), inclusive.

#### 88-20 SIGN REGULATIONS

In the #Special Hudson Square District#, #signs# are subject to the regulations applicable in C6-4 Districts, as set forth in Section 32-60, inclusive.

#### 88-30 SPECIAL BULK REGULATIONS

Except as modified in this Chapter, the following bulk regulations shall apply:

- (a) For #developments#, #enlargements#, or changes of
  #use# containing #residences#, the #bulk#
  regulations of an R10 District, as set forth in
  Article II, Chapter 3 (Bulk Regulations for
  Residential Buildings in Residence Districts) shall
  apply;
- (b) For #developments#, #enlargements#, or changes of #use# containing #manufacturing#, #commercial# or #community facility uses#, the #bulk# regulations set forth in Article IV, Chapter 3 (Bulk Regulations), shall apply.

For the purposes of applying the regulations of this Section, Greenwich Street shall be a #wide street#.

#### 88-31 Floor Area Regulations

Except in Subdistricts A and B, the maximum #floor area# ratio for #zoning lots# that do not contain #residences# shall be 10.0; no #floor area# bonuses shall apply.

The maximum base #floor area ratio# for #zoning lots# that contain #residences# shall be 9.0 plus an amount equal to 0.25 times the non-#residential floor area ratio# provided on the #zoning lot#, provided that such base #floor area ratio# does not exceed 10.0. Such #floor area ratio# may be increased to a maximum of 12.0 only as set forth in Section 88-32 (Inclusionary Housing).

#### 88-311 Special floor area regulations in Subdistrict A

For #zoning lots# in Subdistrict A that do not contain #residences#, the maximum #floor area# ratio shall be 10.0; no #floor area# bonuses shall apply.

For #zoning lots# in Subdistrict A containing #residences#, the maximum #floor area ratio# shall be 9.0 plus an amount equal to 0.25 times the non-#residential floor area ratio# provided on the #zoning lot#, provided that such base #floor area ratio# does not exceed 10.0.

Any floor space designated for #use# as a #school# shall be exempted from the definition of #floor area# for the purposes of calculating the permitted #floor area ratio# for #community facility uses# and the total maximum #floor area ratio# of the #zoning lot#, provided that such school is either:

- (a) a public school, subject to the jurisdiction of the
  New York City Department of Education, pursuant
  to an agreement accepted by the School
  Construction Authority; or
- (b) a charter school, subject to the New York State
  Education Law, pursuant to an agreement with a
  charter school organization.

# 88-312 Special floor area regulations in Subdistrict B

The maximum #floor area ratios# in Subdistrict B shall be as set forth in the following table:

	Maximum #Floor Area Ratio#
#Residential Use#	$5.4^{1}$
#Community Facility Use#	<u>6.5</u>
#Commercial Use#	<u>6.0</u>
#Manufacturing Use#	<u>6.0</u>

1 May be increased to a maximum of 7.2 only as set forth in

Section 88-32 (Inclusionary Housing)

#### 88-32 Inclusionary Housing

The #Special Hudson Square District#, except Subdistrict A, shall be an #Inclusionary Housing designated area#, and the provisions of Section 23-90 (INCLUSIONARY HOUSING) applicable to R10 Districts shall apply, except that within Subdistrict B, the provisions of Section 23-90 applicable to R8 Districts shall apply.

#### 88-33 Height and Setback

In the #Special Hudson Square District#, the height and setback regulations of the underlying districts shall not apply. In lieu thereof, the provisions of this Section shall apply to all #buildings#.

#### (a) Rooftop regulations

### (1) Permitted obstructions

The provisions of Section 33-42 shall apply to all #buildings#, except that elevator or stair bulkheads, roof water tanks, cooling towers or other mechanical equipment (including enclosures), may penetrate a maximum height limit, provided that either the product, in square feet, of the #aggregate width of street walls# of such obstructions facing each #street# frontage, times their average height, in feet, shall not exceed a figure equal to eight times the width, in feet, of the #street wall# of the #building# facing such frontage; or that the #lot coverage# of all such obstructions does not exceed 20 percent of the #lot coverage# of the #building#, and the height of all such obstructions does not exceed 40 feet.

In addition, dormers may penetrate a maximum base height provided that on any #street# frontage, the aggregate width of all dormers at the maximum base height does not exceed 60 percent of the length of the #street wall# of the highest #story# entirely below the maximum base height. For each foot of height above the maximum base height, the aggregate width of all such dormers shall be decreased by one percent of the #street wall# width of the highest #story# entirely below the maximum base height.

(2) Screening requirements for mechanical equipment

For all #developments#, #enlargements# and #conversions# of non-#residential floor area# to #residences#, all mechanical equipment located on any roof of a #building or other structure# shall be fully screened on all sides. However, no such screening requirements shall apply to water tanks.

# (b) <u>Height and setback</u>

# (1) #Street wall# location

On #wide streets#, and on #narrow streets# within 50 feet of their intersection with a #wide street#, the #street wall# shall be located on the #street line# and extend along the entire #street# frontage of the #zoning lot# up to the minimum base height or the height of the #building#, whichever is less. On #narrow streets# beyond 50 feet of their intersection with a #wide street#, the #street wall# shall be located on the #street line#. For the purposes of this paragraph, (b), portions of #street walls# located up to 18 inches from a #street line# shall be considered to be located on the #street line# where a vertical element of such #street wall# is located on the #street line# and rises without setback from ground level to the top of the second #story# at intervals of at least once every 15 feet in plan and, above the level of the second #story#, where a vertical element rises without setback to the applicable minimum base height at an interval of at least once every 30 feet in plan.

On the ground floor, recesses shall be permitted where required to provide access to the #building#, provided such recesses do not exceed three feet in depth as measured from the #street line#.

Above the level of the ground floor, recesses shall be permitted beyond 20 feet of an adjacent #building# and beyond 30 feet of the intersection of two #street lines#, as follows:

# (i) Along #wide streets#

Recesses shall be provided at the level of each #story# entirely above a height of 60 feet, up to the maximum base height of the #building#. Such recesses shall have a minimum depth of five feet and a width between 10 and 40 percent of the #aggregate

width of street wall# of the #building# at the level of any #story#.

(ii) Along #narrow streets#

Above the level of the second #story#, recesses in #street walls# deeper than 18 inches shall be permitted. Such recesses may not exceed 30 percent of the #aggregate width of street wall# of the #building# at the level of any #story.

#### (2) Base height

On #wide streets#, and on #narrow streets# within 50 feet of their intersection with a #wide street#, the #street wall# of a #building# shall rise without setback to a minimum base height of 125 feet and a maximum base height of 150 feet.

On #narrow streets#, beyond 50 feet of their intersection with a #wide street#, the #street wall# of a #building# shall rise without setback to a minimum base height of 60 feet, or the height of the #building#, whichever is less, up to a maximum base height of 125 feet.

As an alternative, the minimum and maximum base heights applicable to a #wide street# may apply along a #narrow street# to a distance of 100 feet from its intersection with a #wide street#.

# (3) Required setbacks and maximum #building# heights

#### (i) Along #wide streets#

The provisions of this paragraph, (b)(3)(i), shall apply to #buildings#, or portions thereof, located on #wide streets#, and on #narrow streets# within 100 feet from their intersection with a #wide street#. The portion of such #building# above a height of 150 feet shall be set back from the #street wall# of the #building# at least 10 feet along a #wide street# and at least 15 feet along a #narrow street#, except such dimensions may include the depth of any permitted recesses in the #street wall#. The maximum height of such #buildings# shall be 320 feet. In addition, the gross area of each of either the highest two or three #stories# of such  ${\tt\#building\#\ located\ entirely}$ above a height of 230 feet, shall not exceed 80 percent of the gross area of the #story# directly below such highest two or three #stories#.

# (ii) Along #narrow streets#

The provisions of this paragraph, (b)(3)(ii), shall apply to #buildings#, or portions thereof, located on #narrow streets# beyond 100 feet from their intersection with a #wide street#.

The portion of such #building# above a height of 125 feet shall be set back from the #street wall# of the #building# at least 15 feet, except such dimensions may include the depth of any permitted recesses in the #street wall#.

The maximum height of such #buildings# shall be 185 feet. For #buildings# containing #residences#, no portion of such #building# exceeding a height of 125 feet shall be nearer to a #rear yard line# than ten feet.

(4) Maximum length of #building wall#

The maximum length of any #story# located entirely above a height of 150 feet shall not exceed 150 feet. Such length shall be measured in plan view by inscribing within a rectangle the outermost walls at the level of each #story# entirely above a level of 150 feet.

# (5) Vertical #enlargements#

- (i) Existing #buildings# may be vertically #enlarged# by up to one #story# or 15 feet without regard to the #street wall# location requirements of paragraphs (b)(1) and (b)(2) of this Section.
- (ii) Existing #buildings# with
  #street walls# that rise without
  setback to a height of at least 80
  feet may be vertically #enlarged#
  in excess of one #story# or 15
  feet without regard to the
  #street wall# location

requirements of paragraphs (b)(1) and (b)(2) of this Section, provided such #enlarged# portion is located at least 10 feet from a #wide street# and at <u>least 15 feet from a #narrow</u> street#.

#### **88-331** Special height and setback regulations in Subdistrict A

For #zoning lots# in Subdistrict A, the regulations in paragraph (b) of Section 88-33 applicable to #wide streets# shall apply, except where modified or superseded by the regulations of this Section.

#### Maximum #building# height

The maximum height of #buildings# shall be 430 feet. <u>(b)</u> Lot coverage

> Below a height of 290 feet, #buildings# shall have a minimum #floor area# coverage of at least 30 percent of the #lot area# of the #zoning lot#. Above a height of 290 feet, #buildings# shall have a minimum #floor area# coverage of at least 20 percent of the #lot area# of the #zoning lot#.

<u>(c)</u> Modification of #bulk# regulations for #zoning lots# bounding a #public park#

> In the case of a #zoning lot line# #abutting# the boundary of a #public park#, such #zoning lot line# shall be considered to be a #wide street line# for the purposes of applying all #bulk# regulations of this Resolution except for #street wall# regulations. For the purposes of applying #street wall# regulations in the case of a #zoning lot line# #abutting# the boundary of a #public park#, a line no more than 45 feet west of and parallel to the nearest boundary line of the #public park# shall be considered a #wide street line#.

#### (<u>d</u>) #Street wall# location

The #street wall# provisions of this Chapter shall apply, except that, for the portion of a #building# bounding a #public park#, the #street wall# shall be located at the #street line# for at least 50 percent of the frontage bounding the #public park# and shall rise to the minimum base height, but not higher than the maximum base height.

#### **88-332** Special height and setback regulations in Subdistrict B

For #zoning lots# in Subdistrict B, the regulations in paragraph (b) of Section 88-33 shall not apply. In lieu thereof, the height and setback regulations applicable in a C6-2A District shall apply.

# <u>88-333</u>

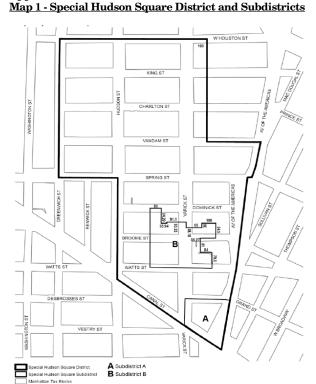
Those portions of #buildings# that contain #residences# shall be subject to the court provisions applicable in R10 Districts as set forth in Section 23-80 (Court Regulations, Minimum Distance between Windows and Walls or Lot Lines and Open Area Requirements), inclusive.

# YARD REGULATIONS

In the #Special Hudson Square District#, the yard provisions applicable in C6 Districts shall apply.

# PARKING AND LOADING REGULATIONS AND CURB **CUT LOCATIONS**

In the #Special Hudson Square District#, the parking regulations applicable in C6-4 Districts, as set forth in Article III, Chapter 6, and as modified, pursuant to Article I, Chapter 3 (Comprehensive Off-Street Parking Regulations in Community Districts 1,2,3,4,5,6,7 and 8 in the Borough of Manhattan and a Portion of Community Districts 1 and 2 in the Borough of Queens) shall apply.



APPENDIX F **Inclusionary Housing Designated Areas**  The boundaries of #Inclusionary Housing designated areas# are shown on the maps listed in this Appendix F. The #Residence Districts# listed for such areas shall include #Commercial Districts# where #residential buildings# or the #residential# portion of #mixed buildings# are governed by the #bulk# regulations of such #Residence Districts#. Where #Inclusionary Housing designated areas# are mapped in  $\# Commercial \ Districts \#, \ the \ residential \ district \ equivalent$ has instead been specified for each map.

**Inclusionary Housing Designated Areas** 

# by Zoning Map

Zoning Map	Community Distr	ict Maps of Inclusionary Housing Designated Areas
* * *	* * *	* * *
9b	Queens CD 2	Map 1
9d	Queens CD 2	Map 1, Map 2
12a	Manhattan CD 1	Мар 1
<u>12a</u>	Manhattan CD 2	<u>Map 1</u>
12c	Manhattan CD 3	Мар 1
12c	Brooklyn CD 1	Man 1 Man 2

#### Manhattan

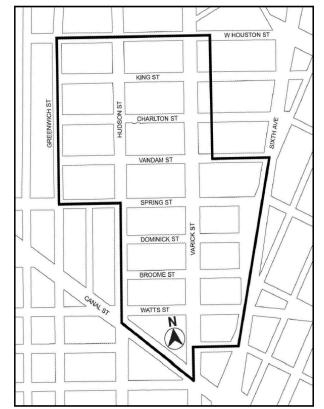
Manhattan Community District 1

Manhattan Community District 2

In the M1-6 Districts within the areas shown on the following <u>Map 1:</u>

<u>Map 1</u>

#### #Special Hudson Square District# - see Section 88-32 Portion of Community District 2, Manhattan



No. 4

# N 120381 (A) ZRM

IN THE MATTER OF an application submitted by The Rector, Church-Wardens and Vestrymen of Trinity Church in the City of New York pursuant to Section 201 of the New York City Charter for an amendment of the Zoning Resolution of the City of New York, to add Article VIII Chapter 8, establishing the Special Hudson Square District in Community District 2, Borough of Manhattan and to modify related Sections.

Matter in <u>underline</u> is new, to be added; Matter in strikeout is to be deleted; Matter with # # is defined in Section 12-10; \* indicates where unchanged text appears in the Zoning Resolution

#### Article 1 **General Provisions**

# Chapter 1

Title, Establishment of Controls and Interpretation of Regulations

#### 11-12 **Establishment of Districts**

Establishment of the Special Hillsides Preservation District

In order to carry out the special purposes of this Resolution as set forth in Article XI, Chapter 9, the #Special Hillsides Preservation District# is hereby established.

Establishment of the Special Hudson Square District

In order to carry out the special purposes of this Resolution as set forth in Article VIII, Chapter 8, the #Special Hudson Square District# is hereby established. Establishment of the Special Hudson Yards District

In order to carry out the special purposes of this Resolution as set forth in Article IX, Chapter 3, the #Special Hudson Yards District# is hereby established.

Chapter 2

# **Construction of Language and Definitions**

12-10 **Definitions** 

Special Hillsides Preservation District (2/2/11)

The "Special Hillsides Preservation District" is a Special Purpose District mapped in Staten Island designated by the letters "HS" in which special regulations set forth in Article XI, Chapter 9, apply.

Special Hudson Square District

The #Special Hudson Square District# is a Special Purpose District designated by the letters "HSQ", in which special regulations set forth in Article VIII, Chapter 8, apply.

Special Hudson Yards District (2/2/11)

The "Special Hudson Yards District" is a Special Purpose District designated by the letters "HY" in which special regulations set forth in Article IX, Chapter 3, apply.

Article VII - Administration

#### Chapter 3 - Special Permits by the Board of Standards and Appeals

73-244

In C2, C3, C4\*, C6-4\*\*, M1-5A, M1-5B, M1-5M and M1-6M Districts, the Special Hudson Square District and the **Special Tribeca Mixed Use District** 

In C2, C3, C4\*, C6-4\*\*, M1-5A, M1-5B, M1-5M and M1-6M Districts, the Special Hudson Square District and the #Special Tribeca Mixed Use District#, the Board of Standards and Appeals may permit eating or drinking establishments with entertainment and a capacity of more than 200 persons or establishments of any capacity with dancing, for a term not to exceed three years, provided that the following findings are made:

- that a minimum of four square feet of waiting area within the #zoning lot# shall be provided for each person permitted under the occupant capacity as determined by the New York City Building Code. The required waiting area shall be in an enclosed lobby and shall not include space occupied by stairs, corridors or restrooms. A plan shall be provided to the Board to ensure that the operation of the establishment will not result in the gathering of crowds or the formation of lines on the #street#;
- (b) that the entrance to such #use# shall be a minimum of 100 feet from the nearest #Residence District# boundary;
- (c) that such #use# will not cause undue vehicular or pedestrian congestion in local #streets#;
- (d) that such #use# will not impair the character or the future use or development of the surrounding residential or mixed use neighborhoods;
- (e) that such #use# will not cause the sound level in any affected conforming #residential use#, #joint living-work quarters for artists# or #loft dwelling# to exceed the limits set forth in any applicable provision of the New York City Noise Control Code; and
- that the application is made jointly by the owner of (f) the #building# and the operators of such eating or drinking establishment.

The Board shall prescribe appropriate controls to minimize adverse effects on the character of the surrounding area, including, but not limited to, location of entrances and operable windows, provision of sound-lock vestibules, specification of acoustical insulation, maximum size of establishment, kinds of amplification of musical instruments or voices, shielding of flood lights, adequate screening,  $\operatorname{curb}$ cuts or parking.

Any violation of the terms of a special permit may be grounds for its revocation.

- In C4 Districts where such #use# is within 100 feet from a #Residence District# boundary
- In C6-4 Districts mapped within that portion of Community District 5, Manhattan, bounded by West 22nd Street, a line 100 feet west of Fifth Avenue, a line midway between West 16th Street and West 17th Street, and a line 100 feet east of Sixth Avenue

**Article VIII - Special Purpose Districts** 

# Chapter 8

Special Hudson Square District

# GENERAL PURPOSES

The Special Hudson Square District established in this Resolution is designed to promote and protect public health, safety and general welfare. These general goals include, among others, the following specific purposes:

- (a) support the growth of a mixed residential, commercial and industrial neighborhood by permitting expansion and new development of residential, commercial and community facility uses while promoting the retention of commercial uses and light manufacturing uses;
- (b) recognize and enhance the vitality and character of the neighborhood for workers and residents;
- (c) encourage the development of buildings compatible with existing development;
- (d) regulate conversion of buildings while preserving continued manufacturing or commercial use;
- (e) encourage the development of affordable housing;
- (f) promote the opportunity for workers to live in the vicinity of their work;
- (g) retain jobs within New York City; and
- (h) promote the most desirable use of land in accordance with a well-considered plan and thus conserve the value of land and buildings, and thereby protect City tax revenues.

#### 88-01 Definitions

Definitions specifically applicable to this Chapter are set forth in this Section. The definitions of other defined terms are set forth in Section 12-10 (DEFINITIONS).

Qualifying building

For the purposes of this Chapter, a "qualifying #building#" shall be any #building# that contained at least 70,000 square feet of #floor area# on (date of referral).

#### 88-02 General Provisions

In harmony with the general purposes and intent of this Resolution and the general purposes of the #Special Hudson Square District#, the provisions of this Chapter shall apply within the #Special Hudson Square District#. The regulations of all other Chapters of this Resolution are applicable, except as superseded, supplemented or modified by the provisions of this Chapter. In the event of a conflict between the provisions of this Chapter and other regulations of this Resolution, the provisions of this Chapter shall control.

#### 88-03 District Plan and Maps

The regulations of this Chapter are designed to implement the #Special Hudson Square District# Plan.

The District Plan includes the following map in the Appendix to this Chapter:

Map 1 Special Hudson Square District and Subdistrict

This map is hereby incorporated and made part of this Resolution for the purpose of specifying locations where the special regulations and requirements set forth in this Chapter apply.

#### 88-04 Subdistricts

In order to carry out the purposes and provisions of this Chapter, the following subdistrict is established:

# Subdistrict A

The Subdistrict is specified on Map 1 (Special Hudson Square District and Subdistrict) in the Appendix to this Chapter.

# 88-05 Applicability of District Regulations

# <u>88-051</u>

# Applicability of Article I, Chapter 5

The conversion to #dwelling units# of non-#residential buildings# erected prior to January 1, 1977, or portions thereof, shall be permitted subject to Sections 15-11 (Bulk Regulations), 15-12 (Open Space Equivalent) and 15-30 (Minor Modifications), paragraph (b), except as superseded or modified by the provisions of this Chapter.

#### 88-10 SUPPLEMENTAL USE REGULATIONS

All permitted #uses# in the underlying districts, as set forth in Section 42-10 (USES PERMITTED AS-OF-RIGHT), shall comply with the provisions set forth in this Section, inclusive.

#### 88-11 Residential Use

#Residential use# shall be permitted in accordance with the provisions of this Section.

(a) Residential use as-of-right

#Residential use# shall be permitted as-of-right on any #zoning lot# that, on (date of referral), was not occupied by a qualifying #building#. As a condition to receiving a building permit, such absence of a qualifying #building# on the #zoning lot# must be demonstrated to the satisfaction of the Department of Buildings.

(b) Residential use by certification

#Residential use# shall be permitted on a #zoning lot# that, on (date of referral), was occupied by one or more qualifying #buildings#, only upon certification by the Chairperson of the City Planning Commission that the #zoning lot#, as it existed on (date of referral), will contain at least the amount of non-#residential floor area# that existed within such qualifying #buildings# on the zoning lot on (date of referral), subject to the following:

- (1) non-#residential floor area# that is preserved within existing non-qualifying #buildings# on the #zoning lot# through restrictive declaration may count toward meeting the requirements of this certification; and
- (2) #floor area# from #community facility
  uses# with sleeping accommodations shall
  not count toward meeting the
  requirements of this certification.

However, non-#residential floor area# converted to #residential# vertical circulation space and lobby space need not be replaced as non-#residential floor area#.

A restrictive declaration acceptable to the Department of City Planning shall be executed and recorded, binding the owners, successors and assigns to maintain the amount of non-#residential floor area# that existed within such qualifying #buildings# on (date of referral) on the #zoning lot#. Such restrictive declaration shall be recorded in the Office of the City Register. A copy of such declaration shall be provided to the Department of Buildings upon application for any building permit related to a change in #use# from non-#residential# to #residential#, or for any #development# containing #residences#.

#### 88-12 Community Facility Use

The #community facility use# regulations applicable in M1 Districts shall not apply in the #Special Hudson Square District#. In lieu thereof, all #community facility uses# listed in Use Groups 3 and 4 shall be permitted, except that #community facilities# with sleeping accommodations shall only be permitted in accordance with paragraphs (a) or (b) of this Section, as applicable.

- (a) #Community facilities# with sleeping
  accommodations shall be permitted as-of-right on
  any #zoning lot# that, on (date of referral), was not
  occupied by a qualifying #building#. As a condition
  to receiving a building permit, such absence of a
  qualifying #building# on the #zoning lot# shall be
  demonstrated to the satisfaction of the Department
  of Buildings.
- (b) #Community facilities# with sleeping
  accommodations shall be permitted on a #zoning
  lot# that, on (date of referral), was occupied by one
  or more qualifying #buildings#, only upon
  certification by the Chairperson of the City
  Planning Commission that the #zoning lot# will
  contain at least the amount of non-#residential
  floor area# that existed within qualifying
  #buildings# on the zoning lot on (date of referral),
  subject to the following:
  - (1) non-#residential floor area# that is preserved within existing non-qualifying #buildings# on the #zoning lot# through restrictive declaration may count toward meeting the requirements of this certification; and
  - (2) #floor area# from #community facility
    uses# with sleeping accommodations shall
    not count toward meeting the
    requirements of this certification.

However, non-#residential floor area# converted to vertical circulation and lobby space associated with a #community facility# with sleeping accommodations need not be replaced as non-#residential floor area#.

A restrictive declaration acceptable to the Department of City Planning shall be executed and recorded, binding the owners, successors and assigns to maintain the amount of non-#residential floor area# that existed within such qualifying #buildings# on (date of referral) on the #zoning lot#. Such restrictive declaration shall be recorded in the Office of the City Register. A copy of such declaration shall be provided to the Department of Buildings upon application for any building permit related to a change in #use# from non-#residential# to #community facility uses# with sleeping accommodations, or for any #development# containing #community facility uses# with sleeping accommodations.

(c) Ground floor #community facility uses# shall be subject to the streetscape provisions set forth in Section 88-131 (Streetscape Provisions).

#### 88-13 Commercial Use

The #commercial use# regulations applicable in M1 Districts shall apply in the #Special Hudson Square District#, except that:

- (a) food stores, including supermarkets, grocery stores, or delicatessen stores, shall not be limited as to the size of the establishment;
- (b) #uses# listed in Use Group 6A, other than food stores, Use Groups 6C, pursuant to Section 42-13, 6E, 10 and 12B, shall be limited to 10,000 square feet of #floor area# at the ground floor level, per establishment. Portions of such establishments located above or below ground floor level shall not be limited in size;
- (c) ground floor #commercial uses# shall be subject to special streetscape provisions set forth in Section 88-131 (Streetscape provisions);
- (d) #commercial uses# permitted in M1 Districts shall be subject to the modifications set forth in Section 123-22 (Modification of Use Groups 16, 17 and 18), inclusive;
- (e) #transient hotels# shall be allowed, except that:
  - <u>(4)</u> #development# or #enlargement# of #transient hotels# with greater than 100 sleeping units on #zoning lots# where #residential use# is permitted as-of-right, in accordance with paragraph (a) of Section 88-11, shall only be allowed upon certification by the Chairperson of the City Planning Commission to the Commissioner of Buildings that the "residential development goal" has been met for the #Special Hudson Square District# as set forth in this paragraph, (e)(1), or, where such "residential development goal" has not been met, by special permit pursuant to Section 88-132 (Special permit for large transient hotels):

#### Residential Development Goal

The residential development goal shall be met when at least 2,255 #dwelling units#, permitted pursuant to the provisions of Section 88-11 (Residential Use), within the #Special Hudson Square District# have received temporary or final certificates of occupancy subsequent to Idate of enactment].

- (5) A change of #use# within a qualifying
  #building# to a #transient hotel# with
  greater than 100 sleeping units shall only
  be allowed by special permit, pursuant to
  Section 88-132;
- (f) eating or drinking establishments with entertainment and a capacity of more than 200 persons, or establishments of any capacity with dancing, are permitted only by special permit of the Board of Standards and Appeals, pursuant to Section 73-244.

#### 88-131 Streetscape provisions

For #zoning lots# with #street# frontage of 50 feet or more, the location of certain #uses# shall be subject to the following #use# requirements:

- (d) For #uses# located on the ground floor or within five feet of #curb level#, limited to Use Groups 6A, 6C, 7B, 8A, 8B, 9A, 10A, 12A and 12B, shall have a depth of at least 30 feet from the #building wall# facing the #street# and shall extend along a minimum of 50 percent of the width of the #street# frontage of the #zoning lot#.
- (e) The remainder of the #street# frontage of the #zoning lot# may be occupied by any permitted #uses#, lobbies or entrances to parking spaces, except that lobbies shall be limited to a total width of 40 feet per #street# frontage. The 30 foot minimum depth requirement shall not apply where a reduction in such depth is necessary in order to accommodate a #residential lobby# or vertical circulation core.
- (f) In Subdistrict A, for portions of a #building#
  bounding a #public park#, the ground floor #use#
  requirements of paragraph (a) of this Section shall
  apply to 100 percent of the width of the #street#
  frontage of the #zoning lot#, and #residential#
  lobbies and #schools# shall be permitted #uses# on
  the ground floor for purposes of compliance with
  paragraph (a) of this Section.

For #zoning lots# with #street frontage# of less than 50 feet, no special ground floor #use# requirements shall apply.

Enclosed parking spaces, or parking spaces covered by a #building#, including such spaces #accessory# to #residences#, shall be permitted to occupy the ground floor provided they are located beyond 30 feet from the #building wall# facing the #street#.

Any ground floor #street wall# of a #development# or #enlargement# that contains #uses# listed in Use Groups 1 through 15, not including #dwelling units#, shall be glazed with transparent materials which may include #show windows#, transom windows or glazed portions of doors, provided such transparent materials have a minimum width of two feet. Such transparency shall occupy at least 50 percent of the surface area of each such ground floor #street wall# between a height of two feet, and 12 feet or the height

of the ground floor ceiling, whichever is higher, as measured from the adjoining sidewalk. The lowest level of any transparency that is provided to satisfy the requirements of this Section shall not be higher than four feet above the #curb level#, with the exception of transom windows. In addition, the maximum width of a portion of the ground floor level #street wall# without transparency shall not exceed ten feet. However, where an entrance to a parking facility is provided, the requirements of this Section shall not apply to that portion of the ground floor #street wall# occupied by such an entrance.

#### 88-132 Special permit for large transient hotels

#### (c) <u>Developments or enlargements</u>

In the #Special Hudson Square District#, prior to the "residential development goal" set forth in paragraph (f) of Section 88-13 (Commercial Use) having been achieved, the City Planning Commission may permit #developments# or #enlargements# of #transient hotels# with greater than 100 sleeping units on #zoning lots# where #residential use# is permitted as-of-right, in accordance with paragraph (a) of Section 88-11 (Residential Use), provided the Commission finds that:

- (1) sufficient development sites are available in the area to meet the "residential development goal"; or
- (2) a harmonious mix of #residential# and non-#residential uses# has been established in the surrounding area, and such #transient hotel# resulting from a #development# or #enlargement# is consistent with the character of such surrounding area.

### (d) Changes of use

In the #Special Hudson Square District#, the City Planning Commission may permit the change of #use# of #floor area# within qualifying #buildings# to a Use Group 5 #transient hotel# with greater than 100 sleeping units provided that, at minimum, the amount of #floor area# changed to such #transient hotel# is:

- (2) preserved for Use Group 6B office #use#
  within a qualifying #building# located
  within the #Special Hudson Square
  District#, or
- created for Use Group 6B office #use#
  within a #building developed# after (date
  of referral), or within the #enlarged#
  portion of a #building#, where such
  #enlargement# was constructed within
  one year of the date an application
  pursuant to this Section is filed with the
  Department of City Planning (DCP). Such
  #developed# or #enlarged buildings# may
  be located anywhere within the #Special
  Hudson Square District#, and shall have
  either temporary or final certificates of
  occupancy for Use Group 6B office #use#.

In order to permit such change of #use#, the Commission shall find that the proposed #transient hotel# is so located as not to impair the essential character, or the future use or development, of the surrounding area.

A restrictive declaration acceptable to the DCP shall be executed and recorded, binding the owners, successors and assigns to preserve an amount of Use Group 6B office #use# within a qualifying #building#, or created within a #development# or #enlargement#, as applicable. Such restrictive declaration shall be recorded in the Office of the City Register. A copy of such declaration shall be provided to the Department of Buildings upon application for any building permit related to a change in #use# from Use Group 6B office #use# to any other #use#.

The Commission may prescribe additional conditions and safeguards to minimize adverse effects on the character of the surrounding area.

#### 88-14 Manufacturing Use

In the #Special Hudson Square District#, #manufacturing uses# permitted in M1 Districts shall be subject to the modifications set forth in Section 123-22 (Modification of Use Groups 16, 17 and 18), inclusive.

#### 88-20 SIGN REGULATIONS

In the #Special Hudson Square District#, #signs# are subject to the regulations applicable in C6-4 Districts, as set forth in Section 32-60, inclusive.

#### 88-30 SPECIAL BULK REGULATIONS

Except as modified in this Chapter, the following bulk regulations shall apply:

(c) For #developments#, #enlargements#, or changes of #use# containing #residences#, the #bulk# regulations of an R10 District, as set forth in

Article II, Chapter 3 (Bulk Regulations for Residential Buildings in Residence Districts) shall apply:

(d) For #developments#, #enlargements#, or changes of #use# containing #manufacturing#, #commercial# or #community facility uses#, the #bulk# regulations set forth in Article IV, Chapter 3 (Bulk Regulations), shall apply.

For the purposes of applying the regulations of this Section, Greenwich Street shall be a #wide street#.

#### 88-31 Floor Area Regulations

Except in Subdistrict A, the maximum #floor area# ratio for #zoning lots# that do not contain #residences# shall be 10.0; no #floor area# bonuses shall apply.

The maximum base #floor area ratio# for #zoning lots# that contain #residences# shall be 9.0 plus an amount equal to 0.25 times the non-#residential floor area ratio# provided on the #zoning lot#, provided that such base #floor area ratio# does not exceed 10.0. Such #floor area ratio# may be increased to a maximum of 12.0 only as set forth in Section 88-32 (Inclusionary Housing).

#### 88-311 Special floor area regulations in Subdistrict A

For #zoning lots# in Subdistrict A that do not contain #residences#, the maximum #floor area# ratio shall be 10.0; no #floor area# bonuses shall apply.

For #zoning lots# in Subdistrict A containing #residences#, the maximum #floor area ratio# shall be 9.0 plus an amount equal to 0.25 times the non-#residential floor area ratio# provided on the #zoning lot#, provided that such base #floor area ratio# does not exceed 10.0.

Any floor space designated for #use# as a #school# shall be exempted from the definition of #floor area# for the purposes of calculating the permitted #floor area ratio# for #community facility uses# and the total maximum #floor area ratio# of the #zoning lot#, provided that such school is either:

- (a) a public school, subject to the jurisdiction of the
  New York City Department of Education, pursuant
  to an agreement accepted by the School
  Construction Authority; or
- (b) a charter school, subject to the New York State Education Law, pursuant to an agreement with a charter school organization.

#### 88-32 Inclusionary Housing

The #Special Hudson Square District#, except Subdistrict A, shall be an #Inclusionary Housing designated area#, and the provisions of Section 23-90 (INCLUSIONARY HOUSING) applicable to R10 Districts shall apply.

#### 88-33 Height and Setback

In the #Special Hudson Square District#, the height and setback regulations of the underlying districts shall not apply. In lieu thereof, the provisions of this Section shall apply to all #buildings#.

# (a) Rooftop regulations

# (1) Permitted obstructions

The provisions of Section 33-42 shall apply to all #buildings#, except that elevator or stair bulkheads, roof water tanks, cooling towers or other mechanical equipment (including enclosures), may penetrate a maximum height limit, provided that either the product, in square feet, of the #aggregate width of street walls# of such obstructions facing each #street# frontage, times their average height, in feet, shall not exceed a figure equal to eight times the width, i feet, of the #street wall# of the #building# facing such frontage; or that the #lot coverage# of all such obstructions does not exceed 20 percent of the #lot coverage# of the #building#, and the height of all such obstructions does not exceed 40 feet.

In addition, dormers may penetrate a maximum base height provided that on any #street# frontage, the aggregate width of all dormers at the maximum base height does not exceed 60 percent of the length of the #street wall# of the highest #story# entirely below the maximum base height. For each foot of height above the maximum base height, the aggregate width of all such dormers shall be decreased by one percent of the #street wall# width of the highest #story# entirely below the maximum base height.

(2) Screening requirements for mechanical equipment

For all #developments#, #enlargements# and #conversions# of non-#residential floor area# to #residences#, all mechanical equipment located on any roof

of a #building or other structure# shall be fully screened on all sides. However, no such screening requirements shall apply to water tanks.

# (b) Height and setback

#### (1) #Street wall# location

On #wide streets#, and on #narrow streets# within 50 feet of their intersection with a #wide street#, the #street wall# shall be located on the #street line# and extend along the entire #street# frontage of the #zoning lot# up to the minimum base height or the height of the #building#, whichever is less. On #narrow streets# beyond 50 feet of their intersection with a #wide street#, the #street wall# shall be located on the #street line#. For the purposes of this paragraph, (b), portions of #street walls# located up to 18 inches from a #street line# shall be considered to be located on the #street line# where a vertical element of such #street wall# is located on the #street line# and rises without setback from ground level to the top of the second #story# at intervals of at least once every 15 feet in plan and, above the level of the second #story#, where a vertical element rises without setback to the applicable minimum base height at an interval of at least once every 30 feet in plan.

On the ground floor, recesses shall be permitted where required to provide access to the #building#, provided such recesses do not exceed three feet in depth as measured from the #street line#.

Above the level of the ground floor, recesses shall be permitted beyond 20 feet of an adjacent #building# and beyond 30 feet of the intersection of two #street lines#, as follows:

#### (i) Along #wide streets#

Recesses shall be provided at the level of each #story# entirely above a height of 60 feet, up to the maximum base height of the #building#. Such recesses shall have a minimum depth of five feet and a width between 10 and 40 percent of the #aggregate width of street wall# of the #building# at the level of any #story#.

# (ii) Along #narrow streets#

Above the level of the second #story#, recesses in #street walls# deeper than 18 inches shall be permitted. Such recesses may not exceed 30 percent of the #aggregate width of street wall# of the #building# at the level of any #story.

# $\underline{\text{Base height}}$

On #wide streets#, and on #narrow streets# within 50 feet of their intersection with a #wide street#, the #street wall# of a #building# shall rise without setback to a minimum base height of 125 feet and a maximum base height of 150 feet.

On #narrow streets#, beyond 50 feet of their intersection with a #wide street#, the #street wall# of a #building# shall rise without setback to a minimum base height of 60 feet, or the height of the #building#, whichever is less, up to a maximum base height of 125 feet.

As an alternative, the minimum and maximum base heights applicable to a #wide street# may apply along a #narrow street# to a distance of 100 feet from its intersection with a #wide street#.

# (3) Required setbacks and maximum #building# heights

# (i) Along #wide streets#

The provisions of this paragraph, (b)(3)(i), shall apply to #buildings#, or portions thereof, located on #wide streets#, and on #narrow streets# within 100 feet from their intersection with a #wide street#. The portion of such #building# above a height of 150 feet shall be set back from the #street wall# of the #building# at least 10 feet along a #wide street# and at least 15 feet along a #narrow street#, except such dimensions may include the depth of any permitted recesses in the #street wall#. The maximum

height of such #buildings# shall be 320 feet. In addition, the gross area of each of either the highest two or three #stories# of such #building# located entirely above a height of 230 feet, shall not exceed 80 percent of the gross area of the #story# directly below such highest two or three #stories#.

#### <u>(ii)</u> Along #narrow streets#

The provisions of this paragraph, (b)(3)(ii), shall apply to #buildings#, or portions thereof, located on #narrow streets# beyond 100 feet from their intersection with a #wide street#.

The portion of such #building# above a height of 125 feet shall be set back from the #street wall# of the #building# at least 15 feet, except such dimensions may include the depth of any permitted recesses in the #street wall#.

The maximum height of such #buildings# shall be 185 feet.

For #buildings# containing #residences#, no portion of such #building# exceeding a height of 125 feet shall be nearer to a #rear yard line# than ten feet.

#### <u>(4)</u> Maximum length of #building wall#

The maximum length of any #story# located entirely above a height of 150 feet shall not exceed 150 feet. Such length shall be measured in plan view by inscribing within a rectangle the outermost walls at the level of each #story# entirely above a level of 150 feet.

#### <u>(5)</u> Vertical #enlargements#

- <u>(i)</u> Existing #buildings# may be vertically #enlarged# by up to one #story# or 15 feet without regard to the #street wall# location requirements of paragraphs (b)(1) and (b)(2) of this Section.
- <u>(ii)</u> Existing #buildings# with #street walls# that rise without setback to a height of at least 80 feet may be vertically #enlarged# in excess of one #story# or 15 feet without regard to the #street wall# <u>location requirements of</u>  $\underline{paragraphs}\;(b)\!(1)\;and\;(b)\!(2)\;of$ this Section, provided such #enlarged# portion is located at least 10 feet from a #wide street# and at least 15 feet from a #narrow street#.

# Special height and setback regulations in Subdistrict A

For #zoning lots# in Subdistrict A, the regulations in paragraph (b) of Section 88-33 applicable to #wide streets# shall apply, except where modified or superseded by the regulations of this Section.

Maximum #building# height <u>(a)</u> The maximum height of #buildings# shall be 430 feet.

#### <u>(b)</u> Lot coverage

Below a height of 290 feet, #buildings# shall have a minimum #floor area# coverage of at least 30 percent of the #lot area# of the #zoning lot#. Above a height of 290 feet, #buildings# shall have a minimum #floor area# coverage of at least 20 percent of the #lot area# of the #zoning lot#.

Modification of #bulk# regulations for #zoning lots# <u>(c)</u> bounding a #public park#

> In the case of a #zoning lot line# #abutting# the boundary of a #public park#, such #zoning lot line# shall be considered to be a #wide street line# for the purposes of applying all #bulk# regulations of this Resolution except for #street wall# regulations. For the purposes of applying #street wall# regulations  $\underline{\text{in the case of a \#zoning lot line# \#abutting# the}}$ boundary of a #public park#, a line no more than 45 feet west of and parallel to the nearest boundary line of the #public park# shall be considered a #wide street line#.

#### (<u>d</u>) #Street wall# location

The #street wall# provisions of this Chapter shall apply, except that, for the portion of a #building# bounding a #public park#, the #street wall# shall be located at the #street line# for at least 50 percent of the frontage bounding the #public park# and shall rise to the minimum base height, but not higher than the maximum base height.

#### **88-332 Courts**

Those portions of #buildings# that contain #residences# shall be subject to the court provisions applicable in R10 Districts as set forth in Section 23-80 (Court Regulations, Minimum <u>Distance between Windows and Walls or Lot Lines and Open</u> Area Requirements), inclusive.

#### **88-40** YARD REGULATIONS

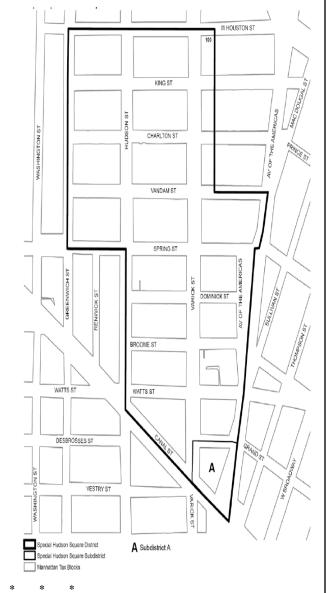
In the #Special Hudson Square District#, the yard provisions applicable in C6 Districts shall apply.

#### 88-50 PARKING AND LOADING REGULATIONS AND CURB **CUT LOCATIONS**

In the #Special Hudson Square District#, the parking regulations applicable in C6-4 Districts, as set forth in Article III, Chapter 6, and as modified, pursuant to Article I, Chapter 3 (Comprehensive Off-Street Parking Regulations in Community Districts 1,2,3,4,5,6,7 and 8 in the Borough of Manhattan and a Portion of Community Districts 1 and 2 in the Borough of Queens) shall apply

#### Appendix A

#### Map 1 - Special Hudson Square District and **Subdistrict**



## APPENDIX F **Inclusionary Housing Designated Areas**

The boundaries of #Inclusionary Housing designated areas# are shown on the maps listed in this Appendix F. The #Residence Districts# listed for such areas shall include #Commercial Districts# where #residential buildings# or the #residential# portion of #mixed buildings# are governed by the #bulk# regulations of such #Residence Districts#. Where #Inclusionary Housing designated areas# are manned in #Commercial Districts#, the residential district equivalent has instead been specified for each map.

Inclusionary Housing Designated Areas

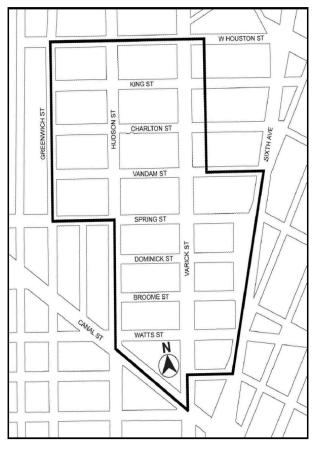
# by Zoning Map

Zoning Map	Community Distri	ict Maps of Inclusionary Housing Designated Areas
* * *	* * *	* * *
9b	Queens CD 2	Map 1
9d	Queens CD 2	Map 1, Map 2
12a	Manhattan CD 1	Map 1
<u>12a</u>	Manhattan CD 2	<u>Map 1</u>
12c	Manhattan CD 3	Map 1
12c	Brooklyn CD 1	Map 1, Map 2
* * *	* * *	* * *
* * *		
Manhattan		

Manhattan Community District 2

In the M1-6 Districts within the areas shown on the following <u>Map 1:</u>

## #Special Hudson Square District# - see Section 88-32



Portion of Community District 2, Manhattan

#### NOTICE

On Wednesday, November 28, 2012, at 10:00AM in Spector Hall, at the Department of City Planning, 22 Reade Street, in Lower Manhattan, a public hearing is being held by the City Planning Commission in conjunction with the above ULURP hearing to receive comments related to a Draft Environmental Impact Statement (DEIS) (CEQR # 12DCP045M) concerning zoning map and zoning text amendments affecting an 18-block area within the Hudson Square neighborhood of Manhattan Community District 2. The affected area is bounded generally by West Houston and Vandam Streets to the north, Avenue of the Americas and approximately 100 feet east of Varick Street to the east, Canal and Spring Streets to the south, and Hudson and Greenwich Streets to the west. The Proposed Action would facilitate a proposal by the applicant, the Rector, Church-Wardens and Vestrymen of Trinity Church in the City of New York, to create a Special Purpose zoning district (the "Special Hudson Square District"), within the affected area, allow new residential development to occur in the Special Hudson Square District, incentivize affordable housing, institute provisions to limit conversions of non-residential buildings to residential use and retain certain commercial uses. The public hearing will also consider a modification to the Proposed Action, (ULURP No. 120381ZRM(A)). Written comments on the DEIS are requested and would be received and considered by the Lead Agency until Monday, December 10, 2012.

This hearing is being held pursuant to the State Environmental Quality Review Act (SEQRA) and City Environmental Quality Review (CEQR), CEQR No. 12DCP045M.

#### BOROUGH OF QUEENS No. 5 PROLOGIS JFK SITE

C 130023 PPQ IN THE MATTER OF an application submitted by the NYC

Department of Citywide Administrative Services (DCAS), pursuant to Section 197-c of the New York City Charter, for the disposition of city-owned property located in the JFK Industrial Business Zone, on the south side of 146th Aven between 153rd Court and 157th Street (Block 14260, p/o Lot 1), pursuant to zoning.

#### BOROUGH OF BROOKLYN No. 6 4 METROTECH PLAZA OFFICE SPACE N 130111 PXK

IN THE MATTER OF a Notice of Intent to acquire office space submitted by the Department of Citywide Administrative Services, pursuant to Section 195 of the New York City Charter for use of property located at 4 MetroTech (Block 2059, Lot 1) (HRA offices).

CD 2

# BOROUGH OF MANHATTAN

No. 7

#### 1112 ST. NICHOLAS AVENUE OFFICE SPACE N 130106 PXM **CD 12**

IN THE MATTER OF a Notice of Intent to acquire office space submitted by the Department of Citywide Administrative Services, pursuant to Section 195 of the New York City Charter for use of property located at 1112 St. Nicholas Avenue (Block 2124, Lot 1) (CB 12 offices).

EAST VILLAGE/LES HISTORIC DISTRICT CD 3 N 130097 HKM

IN THE MATTER OF a communication dated October 19, 2012, from the Executive Director of the Landmarks Preservation Commission regarding the landmark designation of the East Village/Lower East Side Historic

District, by the Landmarks Preservation Commission on October 9, 2012 (Designation List No. 460/LP-2491). The district boundaries are:

Area I of the East Village/Lower East Side Historic District consists of the property bounded by a line beginning at the northeast corner of Second Avenue and East 2nd Street, extending westerly across Second Avenue and continuing westerly along the northern curbline of East 2nd Street to its intersection with a line extending southerly from the western side wall of 26 East 2nd Street, northerly along the western side wall of 26 East 2nd Street, easterly along the northern property line of 26 East 2nd Street and a portion of the northern property line of 28 East 2nd Street, northerly along a portion of the western property line of 28 East 2nd Street, easterly along a portion of the northern property line of 28 East 2nd Street and the northern property lines of 30 to 36 East 2nd Street to the western curbline of Second Avenue, northerly along the western curbline of Second Avenue to its intersection with a line extending easterly from the southern property line of 43 Second Avenue, westerly along the southern property line of 43 Second Avenue, northerly along the western property lines of 43 to 45-47 Second Avenue, westerly along a portion of the southern property line of 30East 3rd Street to the northern curbline of East 3rd Street, westerly along the southern curbline of East 3rd Street to its intersection with a line extending southerly from the western property line of 7 East 3rd Street, northerly along the western property line of 7 East 3rd Street, westerly along the southern property line of 56 East 4th Street and a portion of the southern property line of 54 East 4th Street, northerly along a portion of the western property line of 54 East 7th Street, westerly along a portion of the southern property line of 54 East 7th Street, northerly along a portion of the western property line of 54 East 7th Street to the northern curbline of East 4th Street, easterly along the northern curbline of East 4th Street to its intersection with a line extending southerly from the western property line of 57 East 4th Street, northerly along the western property line of 57East 4th Street, westerly along a portion of the southern property line of 210-214 East 5th Street, northerly along the western property line of 210-214 East 5th Street to the northern curbline of East 5th Street, westerly along the northern curbline of East 5th Street to its intersection with a line extending southerly from the western property line of 207 East 5th Street, northerly along the western property line of 207 East 5th Street, easterly along the northern property lines of 207 to 223 East 5th Street and a portion of the northern property line of 225 East 5th Street, northerly along the western property line of 226 East 6th Street to the southern curbline of East 6th Street, easterly along the southern curbline of East 6th Street to its intersection with a line extending southerly from the western property line of 103 Second Avenue (aka 239 East 6th Street), northerly along the western property lines of 103 Second Avenue (aka 239 East 6th Street) and 105 Second Avenue and a portion of the western property line of 107-113 Second Avenue, easterly along a portion of the northern property line of 107-113 Second Avenue, northerly along a portion of the western property line of 107-113 Second Avenue and the western property line of 46 East 7th Street to the northern curbline of East 7th Street, westerly along the northern property line of East 7th Street to its intersection with a line extending southerly from the western property line of 11 East 7th Street, northerly along the western property line of  $11~\mathrm{East}$ 7th Street, easterly along the northern property lines of 11 to 39 East 7th Street and a portion of the northern property line of 41-43 East 7th Street, northerly along western property line of 125 Second Avenue, easterly along a portion of the northern property line of 125 Second Avenue, northerly along the western property lines of 127 Second Avenue to 131 Second Avenue (aka 36 St. Mark's Place) to the southern curbline of St. Mark's Place, easterly along the southern curbline of St. Mark's Place, southerly along the western curbline of Second Avenue to the southwest corner of Second Avenue and East 7th Street, easterly along the southern curbline of East 7th Street to its intersection with a line extending southerly from the western property line of 49 East 7th Street, northerly along the western property line of 49 East 7th Street, easterly along the northern property line of 49 East 7th Street, northerly along a portion of the western property line of 51 East 7th Street, easterly along the northern property lines of 51 to 65 East 7th Street, southerly along a portion of the eastern property line of 65 East 7th Street, easterly along the northern property lines of 67 to 69 East 7th Street, northerly along a portion of the western property line of 71 East 7th Street, easterly along the northern property lines of 71 to 73-75 East 7th Street, southerly along a portion of the eastern property line of 73-75 East 7th Street, easterly along the northern property line of 77 East 7th Street, northerly along a portion of the western property line of 79 East 7th Street, easterly along the along the eastern property line of 85 East 7th Street to the northern curbline of East 7th Street, westerly along the northern curbline of East 7th Street to its intersection with a line extending northerly from the eastern property line of 84 East 7th Street, southerly along the eastern property line of 84 East 7th Street, westerly along the southern property line of 84 East 7th Street, southerly along a portion of the eastern property line of 82 East 7th Street and the eastern property line of 341 East 6th Street, continuing across East 6th Street and along the eastern property line of 340 East 6th Street, westerly along the southern property lines of 340 to 306-308 East 6th Street, southerly along the eastern property line of 92-94 Second Avenue, westerly along a portion of the southern property line of 92-94 Second Avenue, southerly along the eastern property line of 88-90 Second Avenue (aka 301 East 5th Street) to the southern curbline of East 5th Street, easterly along the southern curbline of East 5th Street to its intersection with a line extending northerly from the eastern property line of 86 Second Avenue (aka 300 East  $5 th \ Street$ ), southerly along the eastern property lines of 86Second Avenue (aka 300 East 5th Street) to 72 Second Avenue (aka 91 East 4th Street) to the northern curbline of East 4th Street, westerly along the northern curbline of East 4th Street to its intersection with a line extending northerly from the eastern property line of 68-70 Second Avenue (aka 86 East 4th Street), southerly along the eastern property lines of 68-70 Second Avenue (aka 86 East 4th Street) to 64 Second Avenue, easterly along a portion of the northern property line of 60-62 Second Avenue, southerly along the eastern property line of 60-62 Second Avenue, easterly along

a portion of the northern property line of 51-55 East 3rd

Street, northerly along a portion of the western property line of 51-55 East 3rd Street, easterly along a portion of the northern property line of 51-55 East 3rd Street and the northern property line of 57 East 3rd Street, southerly along the eastern property line of 57 East 3rd Street to the southern curbline of East 3rd Street, easterly along said curbline to a point on a line extending northerly from the eastern property line of 64 East 3rd Street, southerly along the eastern property line of 64 East 3rd Street, easterly along a portion of the northern property line of 52-74 East 2nd Street, southerly along the eastern property line of 52-74 East 2nd Street, westerly along a portion of the southern property line of 52-74 East 2nd Street, southerly along the eastern property line of 80 East 2nd Street to the northern curbline of East 2nd Street, westerly along said curbline to a point on a line extending northerly from the eastern property line of 77 East 2nd Street, southerly along said line and the eastern property line of 77 East 2nd Street, westerly along the southern property lines of 77 and 75 East 2nd Street, southerly along a portion of the eastern property line of 67-69 East 2nd Street, westerly along the southern property lines of 67-69 and 59-63 East 2nd Street, northerly along a portion of the western property line of 59-63 East 2nd Street, westerly along the southern property line of 47-55 East 2nd Street, southerly along a portion of the eastern property line of 43-45 East 2nd Street (aka 32-34 Second Avenue), westerly along the southern property line of 43-45 East 2nd Street to the eastern curbline of Second Avenue, northerly along said curbline, easterly along the southern curbline of East 2nd Street to a point on a line extending southerly from the western property line of 52-74 East 2nd Street, northerly along said line and the western property line of 52-74 East 2nd Street, westerly along the southern property lines of 54-56 and 50-52 East 3rd Street, northerly along a portion of the western property line of 50-52 East 3rd Street, westerly along the southern property lines of 48 through 40-42 East 2nd Street (aka 50-52 Second Avenue) to the eastern curbline of Second Avenue, and southerly along said curbline to the point or place of beginning.

Area II of the East Village/Lower East Side Historic District consists of the property bounded by a line beginning at the northeast corner of First Avenue and East 7th Street, extending northerly along the eastern curbline of First Avenue to its intersection with a line extending westerly from the northern property line of 122 First Avenue, easterly along the northern property line 122 First Avenue, northerly along a portion of the western property line of 95 East 7th Street, easterly along the northern property lines of 95 to 109 East 7th Street, southerly along a portion of the eastern property line of 109 East 7th Street, easterly along the northern property line of 111-115 East 7th Street, southerly along a portion of the eastern property ling of 117-119 East 7th Street, easterly the northern property lines of 117-119 to 129 East 7th Street, southerly along the eastern property line of 129 East 7th Street to the northern curbline of East 7th Street, westerly along the northern curbline of East 7th Street to its intersection with a line extending northerly from the eastern property line of 122 East 7th Street, southerly along the eastern property line of 122 East 7th Street, easterly along the northern property lines of 439 to 441 East 6th Street and 101 Avenue A to the western curbline of Avenue A, southerly along the western curbline of Avenue A to the northern curbline of East 6th Street, westerly along the northern curbline of East 6th Street to its intersection with a line extending southerly from the western property line of 405 East 6th Street, northerly along said property line, easterly along the northern property line of 405 East 6th Street, northerly along the western property line of 94 East 7th Street and across East 7th Street to its northern curbline, and westerly along the northern curbline of East 7th Street to the point of the beginning.

YVETTE V. GRUEL, Calendar Officer City Planning Commission 22 Reade Street, Room 2E New York, New York 10007 Telephone (212) 720-3370

n14-28

# COMMUNITY BOARDS

■ PUBLIC HEARINGS

PUBLIC NOTICE IS HEREBY GIVEN THAT the following matters have been scheduled for public hearing by Community Boards:

# BOROUGH OF QUEENS

COMMUNITY BOARD NO. 07 - Monday, November 26, 2012, 7:00 P.M., Union Plaza Care Center, 33-23 Union Street, Flushing, NY

#C070352ZMQ

#C070352ZMQ
Flushing Meadows East
IN THE MATTER OF an application submitted by Avery
Fowler Owners pursuant to Sections 197-c and 201 of the
New York City Charter, for an amendment of the zoning
map: changing from an M1-1 district to a C2-6A district
property; and changing from an M1-2 district to a C2-6A
property bounded by Avery Avenue, the southerly centerline
prolongation of Haight Street Fowler Avenue and 131st prolongation of Haight Street, Fowler Avenue and 131st Street.

PUBLIC NOTICE IS HEREBY GIVEN THAT the following matters have been scheduled for public hearing by Community Boards:

# BOROUGH OF THE BRONX

COMMUNITY BOARD NO. 10 - Thursday, November 29, 2012, 7:30 P.M., City Island Community Center, 190 Fordham Street, Bronx, NY

IN THE MATTER OF an application, the Italian Hospital Society's proposal to construct a 214 unit Italian Home for the Aged at 222 City Island Avenue, the Bronx.

PUBLIC NOTICE IS HEREBY GIVEN THAT the following matters have been scheduled for public hearing by Community Boards:

# BOROUGH OF QUEENS

COMMUNITY BOARD NO. 07 - Monday, November 26, 2012, 7:00 P.M., Union Plaza Care Center, 33-23 Union Street, Flushing, NY

#### BSA# 05-00-BZ

27-22/26 College Point Boulevard Request for a variance from the use regulations of ZR 22-10. The requested variance will permit within an R4 residential

zoning district the change of use from a Use Group 16 automotive service station and one-family dwelling to a Use Group 6 Bank at 27-22/26 College Point Boulevard in Queens (The "Zoning Lot").

n20-26

### **BOARD OF CORRECTION**

**■** MEETING

Please take note that the next meeting of the Board of Correction will be held on November 26, 2012 at 9:00 A.M., in the Conference Room of the Board of Correction. Located at: 51 Chambers Street, Room 929, New York, NY 10007.

At that time, there will be a discussion of various issues concerning New York City's correctional system.

n19-26

#### LANDMARKS PRESERVATION **COMMISSION**

■ PUBLIC HEARINGS

NOTICE IS HEREBY GIVEN that pursuant to the provisions of Title 25, chapter 3 of the Administrative Code of the City of New York (Sections 25-307, 25-308, 25,309, 25-313, 25-318, 25-320) (formerly Chapter 8-A, Sections 207-6.0, 207-7.0, 207-12.0, 207-17.0, and 207-19.0), on Tuesday, **November 27, 2012 at 9:00 A.M.** in the morning of that day, a public hearing will be held in the Conference Room at 1 Centre Street, 9th Floor, Borough of Manhattan with respect to the following properties and then followed by a public meeting. Any person requiring reasonable accommodation in order to participate in the hearing or attend the meeting should call or write the Landmarks Commission no later than five (5) business days before the hearing or meeting.

CERTIFICATE OF APPROPRIATENESS BOROUGH OF QUEENS 12-2297 - Block 1266, lot 7501-79-15 35th Avenue - Jackson Heights Historic District A neo-Georgian style apartment building designed by Cohn Brothers and built in 1936-37. Application is to legalize the installation of an areaway fence without Landmarks Preservation Commission permit(s). Community District 3.

CERTIFICATE OF APPROPRIATENESS BOROUGH OF BROOKLYN 13-5383 - Block 2563, lot 72-127 Milton Street - Greenpoint Historic District An Italianate style rowhouse designed by Thomas C. Smith and built c. 1876. Application is to alter window openings at the rear elevation and excavate the rear yard. Community District 1.

CERTIFICATE OF APPROPRIATENESS BOROUGH OF BROOKLYN 13-2190 - Block 249, lot 34-146 Montague Street - Brooklyn Heights Historic District A 19th century rowhouse, later altered with Gothic style elements. Application is to legalize a display box installed without a Landmarks Preservation Commission permit. Zoned R7-1, C1-3. Community District 2.

CERTIFICATE OF APPROPRIATENESS BOROUGH OF BROOKLYN 13-6245 - Block 244, lot 17-177 Montague Street - Former Brooklyn Trust Company Building-Individual & Interior Landmark A neo-Italian Renaissance style bank building and banking hall designed by York & Sawyer and built in 1913-16. Application is to alter the facade, and install a canopy Community District 2.

CERTIFICATE OF APPROPRIATENESS BOROUGH OF BROOKLYN 12-2916 - Block 261, lot 29-90 Joralemon Street - Brooklyn Heights Historic District A Greek Revival style rowhouse built in 1855. Application is to install a cornice. Community District 2.

CERTIFICATE OF APPROPRIATENESS BOROUGH OF BROOKLYN 13-1756 - Block 221, lot 29-70 Henry Street - Brooklyn Heights Historic District A one-story store building built in the 19th Century and later altered. Application is to demolish the existing building and construct a new building. Zoned R7-1, C1-5. Community District 2.

CERTIFICATE OF APPROPRIATENESS BOROUGH OF BROOKLYN 13-7280 - Block 238, lot 8-1 Pierrepont Street - Brooklyn Heights Historic District A brick apartment house with neo-Gothic style features designed by Caughey & Evans and built in 1924. Application is to establish a Master Plan governing the future installation of windows at the 11th and 12th floors. Community District 2.

CERTIFICATE OF APPROPRIATENESS BOROUGH OF BROOKLYN 13-6583 - Block 1922, lot 1-171-185 Steuben Street - Pratt Institute Faculty Rowhouses-Individual Landmark

Eight Colonial Revival style rowhouses designed by Hobart A. Walker and built in 1907. Application is to replace windows. Community District 2

CERTIFICATE OF APPROPRIATENESS BOROUGH OF BROOKLYN 13-6265 -Block 235, lot 37-105 Willow Street - Brooklyn Heights Historic District An Eclectic-Diverse style rowhouse built between 1861-1879. Application is to construct a rooftop bulkhead and railing and alter windows on the rear facade. Community District 2.

CERTIFICATE OF APPROPRIATENESS BOROUGH OF BROOKLYN 13-6099 - Block 1073, lot 14-20 Montgomery Place - Park Slope Historic District A rowhouse with Romanesque Revival style elements built in 1897-98. Application is to excavate the cellar. Zoned R7B. Community District 6.

CERTIFICATE OF APPROPRIATENESS BOROUGH OF BROOKLYN 13-4696 - Block 1151, lot 80-175 Prospect Place - Prospect Heights Historic District An altered Italianate style rowhouse built circa 1870. Application is to excavate the rear yard and to construct a rear yard addition. Zoned R6B. Community District 6.

CERTIFICATE OF APPROPRIATENESS BOROUGH OF MANHATTAN 13-7939  $\,$  - Block 172, lot 5-

372 Broadway - Tribeca East Historic District An Italianate style store and loft building built in 1852-54. Application is to construct a rooftop addition, alter the lotline facade and fire-escapes, and install storefront infill. Zoned C6-4A. Community District 1.

CERTIFICATE OF APPROPRIATENESS
BOROUGH OF MANHATTAN 13-5558 - Block 294, lot 854 Canal Street - S. Jarmulowsky Bank Building - Individual
Landmark

Landmark
A neo-Renaissance style bank and office building designed by
Rouse & Goldstone and built in 1911-12. Application is to
construct a rooftop addition, and to install windows, balconies
and ground-floor infill. Zoned C6-2C. Community District 1.

#### CERTIFICATE OF APPROPRIATENESS

BOROUGH OF MANHATTAN 13-6664 - Block 617, lot 1-76 Greenwich Avenue - Greenwich Village Historic District A brick building built in the mid -1980's and designed by Ferrenz and Taylor. Application is to amend Certificate of Appropriateness 12-7254 for the demolition of the building and the construction of a park. Community District 2.

#### CERTIFICATE OF APPROPRIATENESS

BOROUGH OF MANHATTAN 11-7958 - Block 592, 79 lot -123 Washington Place - Greenwich Village Historic District A transitional Federal style rowhouse built in 1831. Application is to construct a rear yard addition, alter a dormer window, and excavate the rear yard. Zoned R6. Community District 2.

#### CERTIFICATE OF APPROPRIATENESS

BOROUGH OF MANHATTAN 13-3756 - Block 590, lot 10-275 Bleecker Street - Greenwich Village Historic District Extension II

A Federal/Italianate style row house, built c.1818 and altered in 1876. Application is to modify storefront cladding installed without Landmarks Preservation Commission permits. Community District 2.

## CERTIFICATE OF APPROPRIATENESS

BOROUGH OF MANHATTAN 13-6318 - Block 672, lot 1-601 West 26th Street - Starrett-Lehigh Building - Individual Landmark

An International style warehouse building designed by Russell G. and Walter M. Cory with Yasuo Matsui and built in 1930-31. Application is to replace windows. Community District 4.

#### CERTIFICATE OF APPROPRIATENESS

BOROUGH OF MANHATTAN 13-6228 - Block 1015, lot 29-1501 Broadway - Paramount Building - Individual Landmark A French Beaux-Arts style-inspired skyscraper designed by Rapp and Rapp and built in 1926-1927. Application is to install a marquee with LED lighting and to create window openings. Community District 5.

### CERTIFICATE OF APPROPRIATENESS

BOROUGH OF MANHATTAN 13-6206 - Block 875, lot 35-141 East 19th Street - Gramercy Park Historic District A rowhose with Italianate style details built in 1842 and altered in the early 20th Century. Application is to construct an addition and stair bulkhead. Zoned R8B, LH1. Community District 6.

# CERTIFICATE OF APPROPRIATENESS

BOROUGH OF MANHATTAN 13-6148 - Block 1198, lot 60-70 West 85th Street - Upper West Side/Central Park Historic

A Romanesque Revival style rowhouse designed by John G. Prague and built in 1894-95. Application is to construct rooftop and rear yard additions. Community District 7.

# CERTIFICATE OF APPROPRIATENESS

BOROUGH OF MANHATTAN 13-1690 - Block 1249, lot 16-337 West 87th Street -Riverside-West End Historic District A Renaissance Revival style rowhouse design by Thom and Wilson and built in 1893. Application is to construct a rear yard addition. Zoned R8. Community District 7.

# CERTIFICATE OF APPROPRIATENESS

BOROUGH OF MANHATTAN 13-6410 - Block 1501, lot 1-1080 Fifth Avenue - Expanded Carnegie Hill Historic District A Modern style apartment building designed by Wechsler & Schimenti and built in 1960-61. Application is to modify the door surround and replace window and door grilles. Community District 8.

# CERTIFICATE OF APPROPRIATENESS

BOROUGH OF MANHATTAN 13-6306 - Block 1379, lot 51-30 East 65th Street - Upper East Side Historic District An apartment house designed by Kikkins & Lyras and built in 1959. Application is to modify the vestibule and replace the canopy. Community District 8.

# CERTIFICATE OF APPROPRIATENESS

BOROUGH OF MANHATTAN 13-6628 - Block 1405, lot 14-131 East 70th Street, aka 960 Lexington Avenue - Upper East Side Historic District

An rowhouse designed by Robert Mook and built circa 1871, and altered in the Anglo- Italianate style by Grosvenor Atterbury in 1909-11. Application is to replace an existing rear addition. Zoned C1-5, R9X. Community District 8.

# CERTIFICATE OF APPROPRIATENESS

BOROUGH OF MANHATTAN 13-5210 - Block 1383, lot 36-686 Park Avenue - Upper East Side Historic District A neo-Federal style residence designed by Delano and Aldrich built in 1917-19. Application is to install an LED sign box. Zoned R-10. Community District 8.

NOTICE IS HEREBY GIVEN that pursuant to the provisions of Title 25, chapter 3 of the Administrative Code of the City of New York (Sections 25-307, 25-308, 25,309, 25-313, 25-318, 25-320) (formerly Chapter 8-A, Sections 207-6.0, 207-7.0, 207-12.0, 207-17.0, and 207-19.0), on Tuesday, **December 4**, 2012 at 9:30 A.M. in the morning of that day, a public hearing will be held in the Conference Room at 1 Centre Street, 9th Floor, Borough of Manhattan with respect to the following properties and then followed by a public meeting. Any person requiring reasonable accommodation in order to participate in the hearing or attend the meeting should call or write the Landmarks Commission no later than five (5) business days before the hearing or meeting.

CERTIFICATE OF APPROPRIATENESS

BOROUGH OF QUEENS 13-7280 - Block 8038, lot 58-

17 Hollywood Avenue - Douglaston Historic District A freestanding Colonial Revival style house designed by Phillip Richardson and built in 1908. Application is to replace windows and alter the porch. Community District 11.

#### CERTIFICATE OF APPROPRIATENESS

BOROUGH OF BROOKLYN 13-7092 - Block 259, lot 26– 7 Columbia Place – Brooklyn Heights Historic District A Greek Revival style frame house built in 1848. Application is to construct a new dormer. Zoned R6. Community District 2.

CERTIFICATE OF APPROPRIATENESS BOROUGH OF BROOKLYN 13-6583 - Block 1922, lot 1-171-185 Steuben Street and 220-234 Willoughby Avenue -Pratt Institute Faculty Rowhouses – Individual Landmark Nineteen Colonial Revival style rowhouses designed by Hobart A. Walker and built in 1907. Application is to replace windows. Community District 2.

CERTIFICATE OF APPROPRIATENESS BOROUGH OF MANHATTAN 13-7097 - Block 474, lot 26-38 Greene Street, aka 38-40 Greene Street and 90-94 Grand Street – SoHo-Cast Iron Historic District

A store and warehouse building with French and Italianate style elements designed by Griffith Thomas and built in 1867. Application is to alter the ground floor and install storefronts. Community District 2.

CERTIFICATE OF APPROPRIATENESS BOROUGH OF MANHATTAN 13-8061 - Block 544, lot 76– 7 East 7th Street – Cooper Union – Individual Landmark An Italianate style brownstone clad school building designed by Frederick A. Paterson and built in 1853-59 with late stucco clad rooftop additions. Application is to extend the temporary installation of a sculpture. Community District 3.

#### CERTIFICATE OF APPROPRIATENESS

BOROUGH OF MANHATTAN 13-7317 - Block 1583, lot 25-6 Henderson Place – Henderson Place Historic District A Queen Anne style rowhouse designed by Lamb and Rich and built in 1882. Application is to reconstruct the façade. Community District 8.

## CERTIFICATE OF APPROPRIATENESS

BOROUGH OF MANHATTAN 13-6385 - Block 1385, lot 16-21 East 70th Street – Gustav & Virginia Pagenstecher House – Individual Landmark – Upper East Side Historic District A neo-French Classic style rowhouse designed by William J. Rogers and built in 1918 -19. Application is to alter the ground floor and the rear façade, install balconies and new lot-line windows, and construct a rooftop addition. Zoned C5-1. Community District 8.

n20-d4

# PARKS AND RECREATION

### REVENUE AND CONCESSIONS

**■** JOINT PUBLIC HEARING

NOTICE OF A JOINT PUBLIC HEARING of the Franchise and Concession Review Committee and the New York City Department of Parks and Recreation to be held on Monday, December 10, 2012 at 22 Reade Street, Borough of Manhattan, commencing at 2:30 P.M. relative to:

INTENT TO AWARD as a concession the development, operation and maintenance of a food service facility at 855 Arthur Kill Road and Richmond Avenue, Staten Island, NY, for one (1) twenty-year term, to Vista East Services, Inc. Compensation to the City will consist of the higher of a Compensation to the City will consist of the higher of a guaranteed minimum annual fee (Year 1: \$12,000; Year 2: \$72,000; Year 3: \$75,600; Year 4: \$79,380; Year 5: \$83,349; Year 6: \$87,516; Year 7: \$91,891; Year 8: \$96,485; Year 9: \$101,309; Year 10: \$106,374; Year 11: \$111,692; Year 12: \$117,276; Year 13: \$123,139; Year 14: \$129,295; Year 15: \$135,759; Year 16: \$142,546; Year 17: \$149,673; Year 18: \$157,156; Year 19: \$165,013; Year 20: \$173,263) versus a percentage of gross receipts (Year 1: NA; Year 2: 7%; Year 3: 7%; Year 4: 7.5%; Year 5: 7.5%; Year 6: 8%; Year 7: 8%; Year 8: 8.5%; Year 9: 8.5%; Year 10: 9%; Year 11: 9%; Year 12: 9.5%; Year 13: 9.5%; Year 14: 10%; Year 15: 10%; Year 16: 10.5%; Year 17: 10.5%; Year 18: 11%; Year 19: 11%; Year 20: 11.5%).

LOCATION: A draft copy of the license agreement may be reviewed or obtained at no cost, commencing December 3, 2012, through, December 10, 2012 between the hours of 9:00 A.M. and 5:00 P.M., excluding weekends and holidays at the NYC Department of Parks and Recreation, located at 830 Fifth Avenue, Room 313, New York, NY 10065.

Individuals requesting Sign Language Interpreters should contact the Mayor's Office of Contract Services, Public Hearings Unit, 253 Broadway, 9th Floor, New York, NY 10007, (212) 788-7490, no later than SEVEN (7) BUSINESS DAYS PRIOR TO THE PUBLIC HEARING.

TELECOMMUNICATION DEVICE FOR THE DEAF (TDD)

# **BOARD OF STANDARDS AND** APPEALS

■ PUBLIC HEARINGS

# DECEMBER 4, 2012, 10:00 A.M.

NOTICE IS HEREBY GIVEN of a public hearing, Tuesday morning, December 4, 2012, 10:00 A.M., in <u>Spector Hall</u>, <u>22 Reade Street</u>, New York, N.Y. 10007, on the following

# SPECIAL ORDER CALENDAR

# 135-46-BZ

APPLICANT – Eric Palatnik, P.C., for Arielle A. Jewels, Inc.,

\$\text{SUBJECT} - Application March 30, 2012 - Extension of Term (\\$11-411) and Amendment (\\$11-413) of previously approved variance which permitted an Automotive Service Station (UG 16B), which accessory uses, within a residential zoning district, which expired on January 29, 2012. The application seeks to convert the use to Auto Laundry (UG 16B) hand car wash; Waiver for the Rules. R4 zoning district. PREMISES AFFECTED – 3802 Avenue U, southeast corner of East 38th Street, between Ryder Avenue and East 38th

Street, Block 8555, Lot 37, Borough of Brooklyn. **COMMUNITY BOARD #18BK** 

#### 812-61-BZ

APPLICANT - Peter Hirshman, for 80 Park Avenue

Condominium, owner. SUBJECT – Application June 28, 2012 – Extension of Term (§11-411) of a previously approved variance permitting in a residential district, the use of an existing accessory multiple

dwelling garage for transient parking, which expires on October 24, 2012. R10 & R8B zoning district.

PREMISES AFFECTED – 74-82 Park Avenue, southwest corner of East 39th Street and Park Avenue, Block 868, Lot 7502, Borough of Manhattan.

COMMUNITY BOARD #6M

# 165-91-BZ

APPLICANT - Law Offices of Stuart A. Klein, for United Talmudical Academy, owner.

SUBJECT - Application August 17, 2012 - Extension of Term of a previously approved Special Permit (§73-19) which permitted the construction and operation of a school (UG 3) which expires on September 15, 2012. M1-2 zoning district. PREMISES AFFECTED – 45 Williamsburg Street West, aka 32-46 Hooper Street, Block 2203, Lot 20, Borough of Brooklyn.

## COMMUNITY BOARD #1BK

## APPEALS CALENDAR

#### 97-12-A & 98-12-A

APPLICANT – Fried Frank by Richard G. Leland, Esq., for

Van Wagner Communications, LLC.
OWNER OF PREMISES - 620 Properties Associates, LLC.
SUBJECT – Application April 11, 2012 – Appeal from determination of Manhattan Borough Commissioner of Department of Buildings regarding right to maintain existing advertising sign in manufacturing district. M1-5/CL zoning

PREMISES AFFECTED – 620 12th Avenue, between 47th and 48th Streets, Block 1095, Lot 11, Borough of Manhattan. COMMUNITY BOARD #4M

108-09-A & 109-12-A APPLICANT – Davidoff Malito & Hutcher LLP, for Lamar Advertising of Penn LLC.

OWNER OF PREMISES - Kehley Holding Corp. SUBJECT – Application April 18, 2012 – Appeal from Department of Buildings' determinations that signs are not entitled to non-conforming use status as accessory business or non-commercial signs, pursuant to Z.R.§§42-58 and 52-61. PREMISES AFFECTED – 46-12 Third Avenue, between 46th and 47th Streets, Block 185, Lot 25, Borough of Brooklyn. COMMUNITY BOARD #7BK

#### 205-12-A

APPLICANT – Fried Frank by Richard G. Leland, Esq., for Van Wagner Communication LLC. OWNER OF PREMISES - Borden Realty Corporation.

SUBJECT – Application June 29, 2012 – Appeal from the determination of the Department of Buildings that th esubject sign is not entitled to non -confrorming use status as an advertising sign .R7-2 /C2-4 (HRW) Zoning District . PREMISES AFFECTED – 355 Major Deegan Expressway, bounded by Exterior Street, Major Deegan Expressway to the east, Harlem River to the west, north of the Madison Avenue Bridge, Block 2349, Lot 46, Borough of Bronx. **COMMUNITY BOARD #1BX** 

NOTICE IS HEREBY GIVEN of a public hearing, Tuesday afternoon, December 4, 2012, at 1:30 P.M., in Spector Hall, 22 Reade Street, New York, N.Y. 10007, on the

**DECEMBER 4, 2012, 1:30 P.M.** 

# ZONING CALENDAR

# 75-12-BZ

following matters:

APPLICANT - Sheldon Lobel, P.C., for 547 Broadway Realty, Inc. c/o Andrews Building Corporation, owner. SUBJECT – Application March 30, 2012 – Variance (§72-21) to permit the legalization of a the use of retail (UG 6) on the first floor and expand the use into the cellar with accessory use in the sub-cellar, contrary to §42-14 (D)(2)(b). M1-5B

zoning district.
PREMISES AFFECTED – 547 Broadway, between Prince Street and Spring Street, Block 498, Lot 15, Borough of

# **COMMUNITY BOARD #2M**

# 200-12-BZ

APPLICANT – Sheldon Lobel, P.C., for Oversea Chinese Mission, owner.  $SUBJECT-Application\ June\ 26,\ 2012-Variance\ (\S72-21)\ to$ 

permit the enlargement of the existing UG4 house of worship contrary §109-121 (floor area), §109-122 (lot coverage) and §54-31 (enlargement of non-complying building). C6-2 zoning district.

PREMISES AFFECTED – 154 Hester Street, southwest corner of Hester Street and Elizabeth Street, Block 204, Lot 16, Borough of Manhattan.

# **COMMUNITY BOARD #2M**

APPLICANT – Watchel, Masyr & Missry LLP by Ellen Hay for EQR-600 Washington LLC, owner; Gotham Gym 1 LLC,

SUBJECT - Application August 8, 2012 - Special Permit (§73-36) to permit a physical culture establishment (Gotham *Gym*). M1-5 zoning district.

PREMISES AFFECTED – 600 Washington Street, west side of Washington Street between Morton and Leroy Streets, Block 602, Lot 10, Borough of Manhattan.

# **COMMUNITY BOARD #2M**

# $\mathbf{258}\text{-}\mathbf{12}\text{-}\mathbf{BZ}$

APPLICANT - Holland & Knight, LLP, for Old Firehouse No. 4 LLC, owner.

SUBJECT – Application August 29, 2012 – Variance (§72-21) to permit the conversion of two buildings into a single-family residence which does not comply with lot coverage, minimum distance between buildings and minimum distance of legally required windows. R8B zoning district.

PREMISES AFFECTED - 113 East 90th Street, north side of East 90th Street, 150' west of the intersection of 90th Street, and Park Avenue, Block 1519, Lot 7, Borough of Manhattan. COMMUNITY BOARD #8M

Jeff Mulligan, Executive Director

# PROPERTY DISPOSITION

#### CITYWIDE ADMINISTRATIVE **SERVICES**

#### ASSET MANAGEMENT

PUBLIC AUCTION

PROPOSED LEASES OF CERTAIN NEW YORK CITY REAL PROPERTY SEALED BID PUBLIC LEASE AUCTION

PUBLIC NOTICE IS HEREBY GIVEN THAT The Department of Citywide Administrative Services, Asset Management will conduct a Sealed Bid Public Lease Auction pertaining to Long-Term Leases, Short-Term Leases and Licenses on December 4, 2012, at 1 Centre Street, 18th floor Bid Room, New York, New York 10007. Sealed bids will be accepted from 10:00 A.M. to 11:00 A.M. and opened at 11:00

The offerings, including Terms and Conditions and Special Terms and Conditions, are set forth in a brochure which will be available on November 1, 2012. For further information, including a brochure and a bid packet, please visit the DCAS  $\,$ website after November 1, 2012 at nyc.gov/dcas or contact Shelley Goldman at 212-386-0608.

In accordance with Section 384 of the City Charter, long term leases will be offered for the properties listed below at Sealed Bid Public Lease Auction. A Public Hearing was held on August 15, 2012 at 22 Reade Street, in the Borough of Manhattan in the matter of the two properties listed below.

#### Brooklyn, Block 6036, Part of Lot 1

8501 Fifth Avenue Property Address: Property Type: Ground floor retail store and basement space

Minimum Annual Bid: \$99,960

Inspection Dates: Thursday, November 8, 2012, 11:00 A.M. to 12:00 P.M.

Friday, November 16, 2012, 10:00 A.M. to 11:00 A.M.

## Brooklyn, Block 6036, Part of Lot 1

8509 Fifth Avenue Property Address: Property Type: Ground floor retail store and basement space

\$85,680 Minimum Annual Bid:

**Inspection Dates:** Thursday, November 8, 2012, 10:00 A.M. to 11:00 A.M.

Friday, November 16, 2012, 11:00 A.M. to 12:00 P.M.

NOTE: Individuals requesting Sign Language Interpreters should contact the Mayor's Office of Contract Services, Public Hearings Unit, 253 Broadway, Room 915, New York, NY 10007, (212) 788-7490, no later than fourteen (14) days prior to the auction.

TDD users should call VERIZON relay services.

o16-d4

#### PROPOSED LEASES OF CERTAIN NEW YORK CITY REAL PROPERTY SEALED BID PUBLIC LEASE AUCTION

PUBLIC NOTICE IS HEREBY GIVEN THAT The Department of Citywide Administrative Services, Asset Management will conduct a Sealed Bid Public Lease Auction pertaining to Long-Term Leases, Short-Term Leases and Licenses on December 4, 2012, at 1 Centre Street, 18th floor Bid Room, New York, New York 10007. Sealed bids will be accepted from 10:00 A.M. to 11:00 A.M. and opened at 11:00 A.M.

The offerings, including Terms and Conditions and Special Terms and Conditions, are set forth in a brochure which will be available on November 1, 2012. For further information, including a brochure and a bid packet, please visit the DCAS website after November 1, 2012 at nyc.gov/dcas, or contact us at 212-386-0335.

In accordance with New York Administrative Code Section 4-203, the properties listed below will be offered at Sealed Bid Public Lease Auction:

# Queens, Block 3880, Lot 91

Property Description:

Unimproved land located approximately 167 feet from the north west corner of Margaret Place and Trotting Course Lane

Minimum Monthly Bid:

\$9.000

Tuesday, November 13, 2012, Inspection Dates: 1:00 P.M. to 2:00 P.M. Tuesday, November 20, 2012, 11:00 A.M. to 12:00 P.M.

# Staten Island, Block 1107, Lot 100

Property Description:

Unimproved land and adjacent land underwater located approximately 86 feet north of Richmond Terrace between Winant Street and Newark Avenue

Minimum Monthly Bid: \$6,000

Inspection Dates: Friday, November 9, 2012, 12:00

P.M. to 1:00 P.M. Thursday, November 15, 2012, 11:00 A.M. to 12:00 P.M.

Brooklyn, Block 2896, Lot 999

Property Description: Unimproved land (bed-of-street) located at the bed of Skillman Street between Morgan Avenue and Vandervoort Avenue

Minimum Monthly Bid: \$6.200

**Inspection Dates:** Wednesday, November 14, 2012,

11:00 A.M. to 12:00 P.M. Tuesday, November 20, 2012, 1:00 P.M. to 2:00 P.M.

#### Queens, Block 13420, Lots: 8 and 999

Property Description:

Unimproved land located west side of 183rd Street, 200 feet south of the southwest corner of 150th Drive and 183rd Street

Minimum Monthly Bid: \$6,500

Inspection Dates: Thursday, November 15, 2012,

12:00 P.M. to 1:00 P.M. Wednesday, November 21, 2012, 11:00 A.M. to 12:00 P.M.

Queens, Block 13432, Lots: Part of Lot 6, Part of Lot 20, Part of Lot 21, Part of Lot 40, Part of Lot 46, Part of Lot 49, Part of Lot 53;

Block 13433, Lots: Part of Lot 2, 5, 10, Part of Lot 15, Part of Lot 20, Part of Lot 23, Part of Lot 29, Part of Lot 34, Part of Lot 36, Part of Lot 53, Part of Lot 55, Part of Lot 57, 59, 69, Part of Lot 999 (formerly known as 150th Road) Property Description:

Unimproved land located on the east side of 183rd Street, 80 feet north of Rockaway Boulevard

\$23,460

Minimum Monthly Bid: Thursday, November 15, 2012, Inspection Dates:

1:00 P.M. to 2:00 P.M. Wednesday, November 21, 2012, 12:00 P.M. to 1:00 P.M.

NOTE: Individuals requesting Sign Language Interpreters should contact the Mayor's Office of Contract Services, Public Hearings Unit, 253 Broadway, Room 915, New York, NY 10007, (212) 788-7490, no later than fourteen (14) days prior to the auction.

TDD users should call VERIZON relay services.

n1-d4

### CITYWIDE PURCHASING

NOTICE

The Department of Citywide Administrative Services, Office of Citywide Purchasing is currently selling surplus assets on the internet. Visit

http://www.publicsurplus.com/sms/nycdcas.ny/browse/home. To begin bidding, simply click on 'Register' on the home page. There are no fees to register. Offerings may include but are not limited to: office supplies/equipment, furniture, building supplies, machine tools, HVAC/plumbing/electrical equipment, lab equipment, marine equipment, and more. Public access to computer workstations and assistance with placing bids is available at the following locations:

- DCAS Central Storehouse, 66-26 Metropolitan Avenue,
- Middle Village, NY 11379 • DCAS, Office of Citywide Purchasing, 1 Centre Street, 18th Floor, New York, NY 10007.

n1-d4

# **POLICE**

OWNERS ARE WANTED BY THE PROPERTY CLERK DIVISION OF THE NEW YORK CITY POLICE DEPARTMENT.

The following listed property is in the custody, of the Property Clerk Division without claimants. Recovered, lost, abandoned property, property obtained from prisoners, emotionally disturbed, intoxicated and deceased persons; and property obtained from persons incapable of caring for

Motor vehicles, boats, bicycles, business machines, cameras, calculating machines, electrical and optical property, furniture, furs, handbags, hardware, jewelry, photographic equipment, radios, robes, sound systems, surgical and musical instruments, tools, wearing apparel, communications equipment, computers, and other miscellaneous articles.

# **INQUIRIES**

Inquiries relating to such property should be made in the Borough concerned, at the following office of the

FOR MOTOR VEHICLES (All Boroughs):

College Auto Pound, 129-01 31 Avenue,

- College Point, NY 11354, (718) 445-0100 Gowanus Auto Pound, 29th Street and 2nd
- Avenue, Brooklyn, NY 11212, (718) 832-3852
- Erie Basin Auto Pound, 700 Columbia Street, Brooklyn, NY 11231, (718) 246-2029

# FOR ALL OTHER PROPERTY

- Manhattan 1 Police Plaza, New York, NY 10038, (212) 374-4925.
- Brooklyn 84th Precinct, 301 Gold Street,
- Brooklyn, NY 11201, (718) 875-6675. Bronx Property Clerk - 215 East 161 Street,
- Bronx, NY 10451, (718) 590-2806. Queens Property Clerk - 47-07 Pearson Place,
- Long Island City, NY 11101, (718) 433-2678. Staten Island Property Clerk - 1 Edgewater

Plaza, Staten Island, NY 10301, (718) 876-8484. i1-d31

# **PROCUREMENT**

"Compete To Win" More Contracts! Thanks to a new City initiative - "Compete to Win" - the NYC Department of Small Business Services offers a new set of FREE services to help create more opportunities for minority and women-owned businesses to compete, connect and grow their business with the City. With NYC Construction Loan, Technical Assistance, NYC Construction Mentorship, Bond Readiness, and NYC Teaming services, the City will be able to help even more small businesses than before.

● Win More Contracts at nyc.gov/competetowin

"The City of New York is committed to achieving excellence in the design and construction of its capital program, and building on the tradition of innovation in architecture and engineering that has contributed to the City's prestige as a global destination. The contracting opportunities for construction/construction services and construction-related services that appear in the individual agency listings below reflect that commitment to excellence.'

#### **AGING**

AWARDS

Human/Client Services

**NEIGHBORHOOD SENIOR CENTERS** – Innovative Procurement - Available only from a single source - The attached list of vendors have been awarded a contract by the Dept. for the Aging for the provision of Neighborhood Senior Center programs (e.g. congregate lunch, case assistance, health management, etc.). The contract terms shall each be from December 1, 2012 to June 30, 2016, each with a renewal option from July 1, 2016 to November 30, 2018.

Lenox Hill Neighborhood House, Inc. 331 East 70th Street, New York, NY 10021 PIN#: 12513NC1034M - \$1,227,742

United Block Association, Inc.  $292\ 5\mathrm{th}$  Avenue, Suite 305, New York, NY 10001PIN#: 12513NC10361 - \$1,231,010

Jewish Association for Services for the Aged 247 West 37th Street, 9th Fl., New York, NY 10018 PIN#: 12513NC1026J - \$1,109,283

Jewish Association for Services for the Aged 247 West 37th Street, 9th Fl., New York, NY 10018 PIN#: 12513NC1026M - \$1,524,424

415 East 93rd Street, New York, NY 10128 PIN#: 12513NC1034Y - \$1,417,489 United Jewish Council of the East Side, Inc.

235 East Broadway, New York, NY 10002

Stanley M Isaacs Neighborhood Center, Inc.

PIN#: 12513NC10362 - \$1,479,913 Fort Greene Council, Inc. 966 Fulton Street, Brooklyn, NY 11238

PIN#: 12513NC1025X - \$2,585,780

Hellenic American Neighborhood Action Center, Inc. 49 West 45th Street, 4th Fl., New York, NY 10036 PIN#: 12513NC1046F - \$1,155,392

Charles A. Walburg Multi-Service Organization, Inc. 163 West 125th Street, Rm. 1320, New York, NY 10027 PIN#: 12513NC1031T - \$949,495

BronxWorks, Inc. 60 East Tremont Avenue, Bronx, NY 10453 PIN#: 12513NC1013M - \$715,753

Allen AME Church/Allen Community Senior Citizens Center 166-01 Linden Blvd., Jamaica, NY 11434 PIN#: 12513NC1044Q - \$1,342,030

Jacob A. Riis Neighborhood House Settlement, Inc. 10-25 41st Avenue, Long Island City, NY 11101 PIN#: 12513NC1043W - \$1,036,816

United Block Association, Inc. 292 5th Avenue, New York, NY 10001 PIN#: 12513NC10355 - \$877,943

ARC XVI Ft. Washington, Inc. 4111 Broadway, New York, NY 10033 PIN#: 12513NC1030E - \$2,098,578

Lincoln Square Neighborhood Center, Inc. 250 West 65th Street, New York, NY 10023 PIN#: 12513NC1034N - \$864,880

Fort Greene Council, Inc. 966 Fulton Street, Brooklyn, NY 11238 PIN#: 12513NC1025T - \$1,523,687

Fort Greene Council, Inc. 966 Fulton Street, Brooklyn, NY 11238 PIN#: 12513NC1025Q - \$1,685,471

Henry Street Settlement  $265~{\rm \ddot{H}enry}$  Street, New York, NY 10002 PIN#: 12513NC10348 - \$2,164,024

Polish and Slavic Center, Inc. 177 Kent Street, Brooklyn, NY 11222 PIN#: 12513NC1034S - \$944,047

United Block Association, Inc.  $292\ 5\text{th}$  Avenue, Suite 305, New York, NY 10001PIN#: 12513NC10354 - \$2,032,112

The Carter Burden Center for the Aging, Inc. 1484 First Avenue, New York, NY 10075 PIN#: 12513NC10317 - \$1,238,443

Jewish Association for Services for the Aged 247 West 37th Street, 9th Fl., New York, NY 10018 PIN#:  $12513\mathrm{NC}1013\mathrm{Y}$  - \$1,280,540

Catholic Charities Neighborhood Services, Inc. 191 Joralemon Street, 14th Fl., Brooklyn, NY 11201 PIN#: 12513NC1024Y - \$1,317,065

Catholic Charities Neighborhood Services, Inc. 191 Joralemon Street, 14th Fl., Brooklyn, NY 11201 PIN#: 12513NC1042W - \$1,239,223

Young Israel Programs, Inc. 111 John Street, Suite 450, New York, NY 10038 PIN#: 12513NC1043Z - \$1,051,768

East Side Community Group for Senior Services, Inc. 245 East 17th Street, New York, NY 10003 PIN#: 12513NC10334 - \$2,255,934

Fort Greene Council, Inc. 966 Fulton Street, Brooklyn, NY 11238 PIN#: 12513NC1025U - \$890,776

Chinese-American Planning Council, Inc. 150 Elizabeth Street, New York, NY 10012 PIN#: 12513NC10320 - \$2,540,274

Southeast Queens Multi-Service Senior Citizen Center, Inc. 156-45 84th Street, Howard Beach, NY 11414 PIN#: 12513NC1044C - \$1,738,932

Young Israel Programs, Inc. 111 John Street, Suite 450, New York, NY 10038 PIN#: 12513NC10497 - \$920,968

Jewish Community Center of Staten Island, Inc. 1466 Manor Road, Staten Island, NY 10314 PIN#: 12513NC10548 - \$1,017,380

Catholic Charities Neighborhood Services, Inc. 191 Joralemon Street, 14th Fl., Brooklyn, NY 11201 PIN#: 12513NC1042X - \$2,649,199

Catholic Charities Neighborhood Services, Inc. 191 Joralemon Street, 14th Fl., Brooklyn, NY 11201 PIN#: 12513NC1044P - \$1,644,646

Jamaica Service Program for Older Adults 162-04 Jamaica Avenue, 3rd Fl., Jamaica, NY 11432 PIN#: 12513NC1044E - \$1,367,640

Elmcor Youth and Adult Activities, Inc. 33-16 108th Street, Corona, NY 11368 PIN#: 12513NC1043K - \$526,615

Chinese-American Planning Council 150 Elizabeth Street, New York, NY 10012 PIN#: 12513NC10488 - \$1,456,256

Italian Senior Citizens, Inc. 83-20 Queens Blvd, Elmhurst, NY 11373 PIN#: 12513NC1043V - \$1,909,446

Southside United Housing, DFC 213 South 4th Street, #2C, Brooklyn, NY 11211 PIN#: 12513NC1027E - \$511,012

Catholic Charities Community Services Archdiocese of NY 1011 First Avenue, New York, NY 10022

PIN#: 12513NC10546 - \$1,192,507 Institute for the Puerto Rican Hispanic Elderly, Inc. 105 E22nd Street, Suite 615, New York, NY 10010

PIN#: 12513NC1043N - \$2,503,435 Catholic Charities Community Services Archdiocese of NY

1011 First Avenue, New York, NY 10022 PIN#: 12513NC10545 - \$869,804

Elmcor Youth and Adult Activities, Inc. 33-16 108th Street, Corona, NY 11368 PIN#: 12513NC1042Y - \$776,863

Staten Island Community Services Friendship Club, Inc. 11 Sampson Avenue, Staten Island, NY 10308 PIN#: 12513NC10554 - \$1,295,326

Brooks Memorial United Methodist Church/Brooks Senior Center 143-22 109th Avenue, Jamaica, NY 11435 PIN#: 12513NC1042Á - \$822,854

Community Agency for Senior Citizens 56 Bay Street, Staten Island, NY 10301 PIN#: 12513NC10549 - \$1,291,186

Staten Island Community Services 11 Sampson Avenue, Staten Island, NY 10308 PIN#: 12513NC10553 - \$659,417

Staten Island Community Services Friendship Clubs, Inc. 11 Sampson Avenue, Staten Island, NY 10308 PIN#: 12513NC10552 - \$1.077.175

Services Now for Adult Persons, Inc. 80-45 Winchester Blvd., Bldg. 4/CBU 29, Queens Village, NY 11427 PIN#: 12513NC1044B - \$1,680,268

Staten Island Community Services Friendship Clubs, Inc. 11 Sampson Avenue, Staten Island, NY 10308 PIN#: 12513NC10551 - \$3,179,580

Catholic Charities Neighborhood Services, Inc. 191 Joralemon Street, 14th Fl., Brooklyn, NY 11201 PIN#: 12513NC1025H - \$1,694,704

Catholic Charities Neighborhood Services, Inc. 191 Joralemon Street, 14th Fl., Brooklyn, NY 11201 PIN#: 12513NC1043C - \$1,998,462 Samaritan Village, Inc. 138-02 Queens Blvd., Briarwood, NY 11435 PIN#: 12513NC1045C - \$1,040,643

Community Agency for Senior Citizens 56 Bay Street, Staten Island, NY 10301 PIN#: 12513NC10550 - \$1,370,815

### CITYWIDE ADMINISTRATIVE **SERVICES**

SOLICITATIONS

dhibbler@dcas.nyc.gov

Goods

GRP: ALLIS-CHALMERS MAIN SEWAGE PUMP -Competitive Sealed Bids – PIN# 8571200575 – DUE 12-21-12 AT 10:30 A.M. – A copy of the bid can be downloaded from the City Record Online site at

http://a856-internet.nyc.gov/nycvendoronline/home.asp. Enrollment is free. Vendors may also request the bid by contacting Vendor Relations via email at dcasdmssbids@dcas.nyc.gov, by telephone at (212) 669-8610 or by fax at (212) 669-7603.

Use the following address unless otherwise specified in notice, to secure, examine or submit bid/proposal documents, vendor pre-qualification and other forms; specifications/ blueprints; other information; and for opening and reading of bids at date and time specified above.

Department of Citywide Administrative Services, 1 Ĉentre Street, 18th Floor, New York, NY 10007. Deborah Hibbler (212) 386-0411; Fax: (212) 313-3167;

GRP: ALLIS-CHALMERS MAIN SEWAGE PUMP -

Competitive Sealed Bids – PIN# 8571200336 – DUE 12-21-12 AT 10:30 A.M. – A copy of the bid can be downloaded from the City Record Online site at http://a856-internet.nyc.gov/ nycvendoronline/home.asp. Enrollment is free. Vendors may also request the bid by

contacting Vendor Relations via email at dcasdmssbids@dcas.nyc.gov, by telephone at (212) 669-8610 or by fax at (212) 669-7603.

Use the following address unless otherwise specified in notice, to secure, examine or submit bid/proposal documents, vendor pre-qualification and other forms; specifications/ blueprints; other information; and for opening and reading of bids at date and time specified above. Department of Citywide Administrative Services, 1 Centre Street, 18th Floor, New York, NY 10007. Deborah Hibbler (212) 386-0411; Fax: (212) 313-3167; dhibbler@dcas.nyc.gov

**☞** n23

**☞** n23

# CITYWIDE PURCHASING

■ SOLICITATIONS

Services (Other Than Human Services)

PUBLIC SURPLUS ONLINE AUCTION - Other -PIN# 0000000000 - DUE 12-31-14.

Use the following address unless otherwise specified in notice, to secure, examine or submit bid/proposal documents, vendor pre-qualification and other forms; specifications/ blueprints; other information; and for opening and reading of bids at date and time specified above.

 $Department\ of\ Citywide\ Administrative\ Services,$ 66-26 Metropolitan Avenue, Queens Village, NY 11379. Donald Lepore (718) 417-2152; Fax: (212) 313-3135; dlepore@dcas.nyc.gov s6-f25

MUNICIPAL SUPPLY SERVICES

■ VENDOR LISTS

Goods

EQUIPMENT FOR DEPARTMENT OF SANITATION -In accordance with PPB Rules, Section 2.05(c)(3), an acceptable brands list will be established for the following equipment for the Department of Sanitation:

A. Collection Truck Bodies

B. Collection Truck Cab Chassis

C. Major Component Parts (Engine, Transmission, etc.)

Applications for consideration of equipment products for inclusion on the acceptable brands list are available from: Mr. Edward Andersen, Procurement Analyst, Department of Citywide Administrative Services, Office of Citywide Procurement, 1 Centre Street, 18th Floor, New York, NY 10007. (212) 669-8509.

j5-d31

# COMPTROLLER

ASSET MANAGEMENT

■ AWARDS

Services (Other Than Human Services)

INVESTMENT MANAGEMENT SERVICES - Innovative Procurement – Judgment required in evaluating proposals - PIN# 01511814812EY – AMT: \$2,333,000.00 – TO: ING Investment Management Co. LLC, 230 Park Avenue, New York, NY 10169.

# CORRECTION

# CENTRAL OFFICE OF PROCUREMENT

AWARDS

Goods

CORRECTION BADGES – Sole Source – Available only from a single source - PIN# 2-0441-0181/2013 – AMT: \$9,999.00 – TO: United Insignia, 397 Bridge Street, 4th Fl., Brooklyn, NY 11201. This procurement will be utilized

for new NYC Department of Correction Badges and replate of Correction Officer and Captain Badges.

#### **DESIGN & CONSTRUCTION**

CONTRACT

**☞** n23

SOLICITATIONS

Construction / Construction Services

RECONSTRUCTION OF SANITARY SEWERS AND APPURTENANCES IN WINDSOR ROAD, ETC., **STATEN ISLAND** – Competitive Sealed Bids – PIN# 85013B0026 – DUE 12-18-12 AT 11:00 A.M. – PROJECT NO.: SER002318/DDC PIN: 8502012SE0026C. Experience Requirements. Bid Documents are available at: http://www.nyc.gov/buildnyc

This bid solicitation includes M/WBE participation goal(s) for subcontracted work. For the M/WBE goals, please visit our website at www.nyc.gov/buildnyc see "Bid Opportunities." For more information about M/WBE certification, please call 311 or go to www.nyc.gov/getcertified. Vendor Source ID#: 82411.

Use the following address unless otherwise specified in notice, to secure, examine or submit bid/proposal documents, vendor pre-qualification and other forms; specifications/ blueprints; other information; and for opening and reading of bids at date and time specified above. Bid Document Deposit - \$35.00 per set. Company check or money order only. No cash accepted. Late bids will not be accepted. Department of Design and Construction, 30-30 Thomson Avenue, 1st Floor, Long Island City, NY 11101. Ben Perrone (718) 391-2200; Fax: (718) 391-2615.

**☞** n23

#### **EDUCATION**

### CONTRACTS AND PURCHASING

**■ SOLICITATIONS** 

 $Services\ (Other\ Than\ Human\ Services)$ 

MEDICAID REIMBURSEMENT FOR STUDENT TRANSPORTATION - Request for Proposals PIN# R0961040 - DUE 12-27-12 AT 1:00 P.M. - The New York City Department of Education (DOE), on behalf of the Office of Pupil Transportation (OPT), is seeking proposals from organizations with the demonstrated ability to provide and implement a turnkey solution to provide a system for Medicaid Reimbursement for student transportation. The contracted vendor will track all of the data elements required for a Medicaid claim for all students transported on buses regardless of Medicaid status. This will involve tracking approximately 150,000 students on approximately 6,000 bus routes provided by nearly 50 different bus companies traveling throughout New York City. The proposed system must have the ability to transfer data between various systems including those aligned with OPT (such as its routing system, Duologue), vendor school buses, and DOE data bases (such as the TATS). Data collected on students transported will then be reconciled with the existing systems and/or any other applicable Special Education systems in order to track students who are Medicaid eligible and receive transportation service; this date will be then processed for reimbursement. The ENCODE is prepared to enter into a three year requirements agreement with a one-two year option to renew based on performance, with one (1) vendor resulting from this Expedited Competitive Solicitation (SEC). If you cannot download this RFC, please send an e-mail to VendorHotline@schools.nyc.gov with the RFC number and title in the subject. For all questions related to this RFC, please send an e-mail to lrodriguez@schools.nyc.gov with the RFC number and title in the subject line of your e-mail.

There will be a pre-proposal conference on December 3rd, 2012 at 2:00 P.M. in Conference Room 1201 at the NYC Department of Education, 65 Court Street, Brooklyn, N.Y.

Use the following address unless otherwise specified in notice, to secure, examine or submit bid/proposal documents, vendor pre-qualification and other forms; specifications/ blueprints; other information; and for opening and reading of bids at date and time specified above.

Department of Education, 65 Court Street, Room 1201,
Brooklyn, NY 11201. Linda Rodriguez (718) 935-2300;

**☞** n23

### HEALTH AND HOSPITALS CORPORATION

lrodriguez@schools.nyc.gov

The New York City Health and Hospitals Corporation is regularly soliciting bids for supplies and equipment at its Central Purchasing Offices, 346 Broadway, New York City, Room 516, for its Hospitals and Diagnostic and Treatment Centers. All interested parties are welcome to review the bids that are posted in Room 516 weekdays between 9:00 a.m. and 4:30 p.m. For information regarding bids and the bidding process, please call (212) 442-4018.

# MATERIALS MANAGEMENT

SOLICITATIONS

Human/Client Services

EXPERT CONSULTING SERVICES IN DISASTER MANAGEMENT AND RECOVERY – Request for Proposals - PIN# DCN2035 - DUE 12-14-12 AT 6:00 P.M.

Use the following address unless otherwise specified in notice, to secure, examine or submit bid/proposal documents, vendor pre-qualification and other forms; specifications/

blueprints; other information; and for opening and reading of bids at date and time specified above.

Health and Hospitals Corporation, 346 Broadway, 5th Floor, Room 1226-R2, New York, NY 10013-3990. Alice Berkowitz (646) 458-7767; Alice.Berkowitz@nychhc.org

#### **HEALTH AND MENTAL HYGIENE**

#### AGENCY CHIEF CONTRACTING OFFICER

■ INTENT TO AWARD

Services (Other Than Human Services)

#### MAINTENANCE AND SUPPORT OF VRMS SOFTWARE

- Sole Source – Available only from a single source PIN# 14MI001301R0X00 - DUE 12-03-12 AT 4:00 P.M. - The Department intends to enter into a sole source negotiations with ImageWork Technologies Corp. to provide maintenance and technical support services for the Vital Records Management System (VRMS) Software. Any firm which believes that it can provide these services is invited to indicate an expression of interest by letter which must be received no later than December 3, 2012 by 4:00 P.M. Expressions of Interest should be sent in writing to the attention of the below Contracting Manager, no later than December 3, 2012.

Use the following address unless otherwise specified in notice, to secure, examine or submit bid/proposal documents, vendor pre-qualification and other forms; specifications/blueprints; other information; and for opening and reading of bids at date and time specified above.

Health and Mental Hygiene, 42-09 28th Street, 17th Flr., CN30A, New York, NY 11101.

Huguette Beauport (347) 396-6633; Fax: (347) 396-6759; hbeaupor@health.nyc.gov

**☞** n23-29

### PARKS AND RECREATION

SOLICITATIONS

Goods & Services

SCANNING, MAINTENANCE, AND SUPPORT OF ORACLE ENTERPRISE CONTENT MANAGEMENT SYSTEM - Competitive Sealed Bids - PIN# 84613B0001001 – DUE 12-10-12 AT 3:00 P.M.

Use the following address unless otherwise specified in notice, to secure, examine or submit bid/proposal documents, vendor pre-qualification and other forms; specifications/blueprints; other information; and for opening and reading of bids at date and time specified above.

Parks and Recreation, 24 West 61st Street, 3rd Floor, NY, NY 10023. Oishi Ahmed (212) 830-7964;

oishi.ahmed@parks.nyc.gov

#### ■ INTENT TO AWARD

Goods & Services

## SAFARI MAINTENANCE AND SUPPORT RENEWAL -

Sole Source - Available only from a single source -PIN# 85755846 - DUE 11-30-12 AT 12:00 P.M. - Department of Parks and Recreation intends to enter into a Sole Source negotiation with The Active Network. The Active Network provides Parks and Recreation with Safari software. Safari software intended purpose is to track, record membership and permits for Parks and Recreation. Maintenance and support is also provided. Any firm that would like to express their interest in providing services for similar projects in the future may do so by joining the city bidders list by filling out the NYC-FMS vendor enrollment application available on-line at www.NYC.gov/selltonyc, and hard copy by calling the Vendor Enrollment Center at (212) 857-1680.

Use the following address unless otherwise specified in notice, to secure, examine or submit bid/proposal documents, vendor pre-qualification and other forms; specifications/blueprints; other information; and for opening and reading of bids at date and time specified above.

Parks and Recreation, 24 W. 61st Street, 4th Floor, New York, NY 10023. Dorothea Clinton (212) 830-7934;

Fax: (917) 849-6666; Dorothea.Clinton@parks.nyc.gov

n19-26

# REVENUE AND CONCESSIONS

■ SOLICITATIONS

Services (Other Than Human Services)

#### DEVELOPMENT, OPERATION AND MAINTENANCE OF AN OUTDOOR CAFE AND BIKE RENTAL STATION

– Competitive Sealed Proposals – Judgment required in evaluating proposals - PIN# Q99-SB-O-BK BR 2012 -DUE 01-04-13 AT 3:00 P.M. – Request for Proposals (RFP) for the Development, Operation, and Maintenance of an Outdoor Cafe and Bike Rental Station, with optional Entertainment Venue and Boat Rental concession, at Flushing Meadows Corona Park, Queens.

There will be a recommended on-site proposer meeting and site tour on Friday, December 7, 2012 at 1:00 P.M. We will meet at the Ederle Terrace Pavilion. If you are considering responding to this RFP, please make every effort to attend this recommended meeting. To obtain driving or general directions to Ederle Terrace, please call (718) 760-6600.

Use the following address unless otherwise specified in notice, to secure, examine or submit bid/proposal documents, vendor pre-qualification and other forms; specifications/blueprints; other information; and for opening and reading of bids at date and time specified above.

Parks and Recreation, The Arsenal-Central Park, 830 Fifth Avenue, Room 407, New York, NY 10021. Glenn Kaalund (212) 360-1397; Fax: (212) 360-3434; glenn.kaalund@parks.nyc.gov

n16-30

OPERATION AND MAINTENANCE OF A CAFE AT **HUNTER'S POINT SOUTH** – Competitive Sealed Proposals - Judgment required in evaluating proposals -PIN# QHPS-SB-2012 – DUE 01-11-13 AT 3:00 P.M. – There will be a recommended on-site proposer meeting on Wednesday, December 5, 2012 at 11:00 A.M. We will be meeting in Room 407 of the Arsenal, which is located at 830 5th Avenue, in Central Park, Manhattan. If you are

considering responding to this RFP, please make every effort to attend this recommended meeting.

TELECOMMUNICATION DEVICE FOR THE DEAF (TDD) 212-504-4115.

Use the following address unless otherwise specified in notice, to secure, examine or submit bid/proposal documents, vendor pre-qualification and other forms; specifications/blueprints; other information; and for opening and reading of bids at date and time specified above.

Parks and Recreation, The Arsenal-Central Park. 830 Fifth Avenue, Room 407, New York, NY 10021. Alexander Han (212) 360-1397; Fax: (212) 360-3434; alexander.han@parks.nyc.gov

n16-30

MAINTENANCE OF LAKESIDE IN PROSPECT PARK, BROOKLYN – Competitive Sealed Proposals – Judgment required in evaluating proposals - PIN# PPA01-BK-2012 – DUE 01-31-13 AT 2:00 P.M.

TELECOMMUNICATION DEVICE FOR THE DEAF (TDD)

Use the following address unless otherwise specified in notice, to secure, examine or submit bid/proposal documents, vendor pre-qualification and other forms; specifications/blueprints; other information; and for opening and reading of bids at date and time specified above.

Parks and Recreation, Prospect Park Alliance, 95 Prospect Park West, Brooklyn, NY 11215. Barbara Christ (646) 393-9031; Fax: (212) 360-3434; bchrist@prospectpark.org

n16-30

#### SMALL BUSINESS SERVICES

SOLICITATIONS

Services (Other Than Human Services)

PAY FOR SUCCESS VALIDATOR - CUNY ASAP PROGRAM – Negotiated Acquisition – PIN# 80113N0004 – DUE 11-27-12 AT 12:00 P.M. – The New York City Department of Small Business Services (SBS), on behalf of the Center for Economic Opportunity (CEO), intends to enter into negotiations with one or more qualified vendors with expertise in providing verification and validation of outcome targets for the CUNY ASAP program. The CUNY ASAP program is designed to help students earn their Associate Degrees within three years by providing academic, social, and financial supports. The selected Vendor will advise and agree to the use of specific methodologies to assess outcomes, monitor outcome measures, and determine whether outcomes targets have been met. The selected Vendor will provide documentation that these targets have been met. Funding for this project is contingent upon receipt of a federal Department of Labor Employment and Training Administration grant. (EPIN: 80113N0004).

A contract award will be made by the Negotiated Acquisition source selection method, pursuant to City of New York

Procurement Policy Board Rules (PPB Rules) Section 3-04(b)(2) because SBS has determined that it is neither practical nor advantageous to award the proposed contract by competitive sealed bids or competitive sealed proposals, and that this source selection method is in the City's best interest.

It is anticipated that the contract to be awarded through this solicitation will have an initial four-year term with one 1-year renewal commencing on January 1, 2013 and ending on December 31, 2016.

Any vendors with similar expertise that wishes to express an interest to be considered for this procurement is invited to do so by contacting Daryl Williams, Agency Chief Contracting Officer by e-mail at procurementhelpdesk@sbs.nyc.gov or by mail sent to NYC SBS, Attn: Daryl Williams, 110 William Street, 7th Floor, New York, NY 10038 or by fax to (212) 618-8867. All expressions of interest must be received by the Agency by November 27, 2012 by 12:00 P.M. All expressions of interest must include the following information: Contact Person's Name, Organization's Name, Address, Telephone Number, Fax Number, and E-mail Address.

Use the following address unless otherwise specified in notice, to secure, examine or submit bid/proposal documents, vendor pre-qualification and other forms; specifications/blueprints; other information; and for opening and reading of bids at date and time specified above.

Department of Small Business Services, 110 William Street. 7th Floor, New York, NY 10038, William Choi (212) 618-8728: Fax: (212) 618-8867; wchoi@sbs.nyc.gov

n19-26

## SPECIAL MATERIALS

# **AGING**

NOTICE

#### **Notice of Concept Paper**

Prior to the release of a Request for Proposals (RFP) for the Naturally Occurring Retirement Community (NORC) Program, the NYC Department for the Aging (DFTA) has developed a Concept Paper that presents the Department's approach to this essential program. The Concept Paper describes the types of NORCs that DFTA seeks to fund and various elements of program design, as well as other information of interest to potential proposers. We invite your review and comment. The NORC Concept Paper will be posted on DFTA's website at www.nyc.gov/aging beginning November 28, 2012.

n20-27

# CITYWIDE ADMINISTRATIVE SERVICES

MUNICIPAL SUPPLY SERVICES

NOTICE

#### OFFICIAL FUEL PRICE SCHEDULE NO. 6985 FUEL OIL AND KEROSENE

CONTRACT NO.	ITEM NO.	FUEL/OIL TYPE		VENDOR	CHANGE	PRICE EFF. 11/19/2012
3187250	5.0	#1DULS	CITY WIDE BY TW	GLOBAL MONTELLO GROUP	0098 GAL.	3.5682 GAL.
3187250	6.0	#1DULS	P/U	GLOBAL MONTELLO GROUP	0098 GAL.	3.4432 GAL.
3187251	11.0	#1DULS >=80%	CITY WIDE BY TW	SPRAGUE ENERGY CORP.	0098 GAL.	3.7139 GAL.
3187251	12.0	#1DULS B100 <=20%	CITY WIDE BY TW	SPRAGUE ENERGY CORP.	0098 GAL.	4.9797 GAL.
3187251	13.0	#1DULS >=80%	P/U	SPRAGUE ENERGY CORP.	0098 GAL.	3.6296 GAL.
3187251	14.0	#1DULS B100 <=20%	P/U	SPRAGUE ENERGY CORP.	0098 GAL.	4.8953 GAL.
3087064	1.0	#1DULSB50	CITY WIDE BY TW	METRO FUEL OIL CORP.	0420 GAL.	3.9326 GAL.
3187249	1.0	#2DULS	CITY WIDE BY TW	CASTLE OIL CORPORATION	+.0067 GAL.	3.3410 GAL.
3187249	2.0	#2DULS	P/U	CASTLE OIL CORPORATION	+.0066 GAL.	3.2995 GAL.
3187249	3.0	#2DULS	CITY WIDE BY TW	CASTLE OIL CORPORATION	+.0066 GAL.	3.3565 GAL.
3187249	4.0	#2DULS	P/U	CASTLE OIL CORPORATION	+.0066 GAL.	3.3195 GAL.
3187249	7.0	#2DULS >=80%	CITY WIDE BY TW	CASTLE OIL CORPORATION	+.0067 GAL.	3.3488 GAL.
3187249	8.0	#2DULS B100 <=209	% CITY WIDE BY TW	CASTLE OIL CORPORATION	+.0067 GAL.	3.4860 GAL.
3187249	9.0	#2DULS >=80%	P/U	CASTLE OIL CORPORATION	+.0066 GAL.	3.3095 GAL.
3187249	10.0	#2DULS B100 <=20%	P/U	CASTLE OIL CORPORATION	+.0066 GAL.	3.4430 GAL.
3387022	15.1	#2DULS	BARGE MTF III & ST.	SPRAGUE ENERGY CORP.	+.0066 GAL.	3.4369 GAL.
			GEORGE & WI			
3087065	2.0	#2DULSB50	CITY WIDE BY TW	SPRAGUE ENERGY CORP.	0337 GAL.	3.7878 GAL.
3287257	7.1	#2DULSDISP	DISPENSED	SPRAGUE ENERGY CORP.	+.0066 GAL.	3.6774 GAL.
3187263	1.0	JETA	FLOYD BENNETT	METRO FUEL OIL CORP.	0371 GAL.	3.6438 GAL.
3387042	1.0	#2B5	CITY WIDE BY TW	CASTLE OIL CORPORATION	+.0067 GAL.	3.3086 GAL.
3387042	2.0	#4B5	CITY WIDE BY TW	CASTLE OIL CORPORATION	0014 GAL.	3.0065 GAL.
3387042	3.0	#6B5	CITY WIDE BY TW	CASTLE OIL CORPORATION	0102 GAL.	2.7312 GAL.
3387042	4.0	B100 <=20%	CITY WIDE BY TW	CASTLE OIL CORPORATION	+.0067 GAL.	3.9074 GAL.
3387042	5.0	#2(ULSH) >=80%	CITY WIDE BY TW	CASTLE OIL CORPORATION	+.0066 GAL.	3.2721  GAL.

#### OFFICIAL FUEL PRICE SCHEDULE NO. 6986 FUEL OIL, PRIME AND START

CONTRACT	ITEM	FUEL/	OIL	VENDOR	CHANGE	PRICE
NO.	NO.	TYPE				EFF. 11/19/2012
3087225	1.0	#4	CITY WIDE BY TW	METRO FUEL OIL CORP.	0019 GAL.	3.4005 GAL.
3087225	2.0	#6	CITY WIDE BY TW	METRO FUEL OIL CORP.	0111 GAL.	3.0577 GAL.
3087154	1.0	ULSH	MANH	F & S PETROLEUM CORP	. +.0067 GAL.	3.3613 GAL.
3087154	79.0	ULSH	BRONX	F & S PETROLEUM CORP	. +.0067 GAL.	3.3613 GAL.
3087154	157.0	ULSH	BKLYN, QUEENS, SI	F & S PETROLEUM CORP	. +.0067 GAL.	3.4413 GAL.

#### OFFICIAL FUEL PRICE SCHEDULE NO. 6987 FUEL OIL AND REPAIRS

CONTRACT NO.	ITEM NO.	FUEL/C	OIL	VENDOR	CHANGE	PRICE EFF. 11/19/2012
3087218	1.0	#4	CITY WIDE BY TW	PACIFIC ENERGY	0019 GAL.	3.3418 GAL.
3087218	2.0	#6	CITY WIDE BY TW	PACIFIC ENERGY	0111 GAL.	3.1106 GAL.
3087115	1.0	ULSH	MANH & BRONX	PACIFIC ENERGY	+.0067 GAL.	3.1867 GAL.
3087115	80.0	ULSH	BKLYN, QUEENS, SI	PACIFIC ENERGY	+.0066 GAL.	3.1919 GAL.

#### OFFICIAL FUEL PRICE SCHEDULE NO. 6988 GASOLINE

CONTRACT NO.	ITEM NO.	FUEL/C	OIL	VENDOR	CHANGE	PRICE EFF. 11/19/2012
3187093	5.0	E70	CITY WIDE BY TW	SPRAGUE ENERGY CORP	0081 GAL.	2.6786 GAL.
3187093	2.0	PREM	CITY WIDE BY TW	SPRAGUE ENERGY CORP	. +.0104 GAL.	3.0244 GAL.
3187093	4.0	PREM	P/U	SPRAGUE ENERGY CORP	. +.0104 GAL.	2.9453 GAL.
3287257	6.1	PREM	CITY WIDE BY VEHICLE	SPRAGUE ENERGY CORP	. +.0104 GAL.	3.3639 GAL.
3187093	1.0	U.L.	CITY WIDE BY TW	SPRAGUE ENERGY CORP	. +.0167 GAL.	2.8977 GAL.
3187093	3.0	U.L.	P/U	SPRAGUE ENERGY CORP	. +.0167 GAL.	2.8216 GAL.
3287257	1.1	U.L.	MANH P/U BY VEHICLE	SPRAGUE ENERGY CORP	. +.0167 GAL.	3.3089 GAL.
3287257	2.1	U.L.	BX P/U BY VEHICLE	SPRAGUE ENERGY CORP	. +.0167 GAL.	3.2089 GAL.
3287257	3.1	U.L.	BR P/U BY VEHICLE	SPRAGUE ENERGY CORP	. +.0167 GAL.	3.2089 GAL.
3287257	4.1	U.L.	QNS P/U BY VEHICLE	SPRAGUE ENERGY CORP	. +.0167 GAL.	3.2089 GAL.
3287257	5.1	U.L.	S.I. P/U BY VEHICLE	SPRAGUE ENERGY CORP	. +.0167 GAL.	3.2089 GAL.

#### REMINDER FOR ALL AGENCIES:

Please Send Inspection Copy Of Receiving Report for all Gasoline (E70, UL & PREM) Delivered by Tank Wagon to DMSS/Bureau Of Quality Assurance (BQA), 1 Centre St., 18th Floor, NY, NY 10007.

**☞** n23

● n23

**☞** n23

# ENVIRONMENTAL PROTECTION

LEGAL

NOTICE

#### NOTICE OF PETITION FOR VARIANCE

NOTICE is hereby given pursuant to Section 24-110 of the Air Pollution Control Code (Title 24, Chapter 1 of the Administrative Code), that on November 20, 2012, the Department of Environmental Protection received a petition for variance from Sections 24-118 and 24-149 of the Air Pollution Code from ECC, a contractor engaged in the Hurricane Sandy recovery effort.

The petition seeks a variance from the above-referenced provisions of the Air Pollution Control Code to allow ECC to conduct a seven-day pilot test of an air curtain burner to be located at Floyd Bennett Field in Brooklyn for the purpose of combusting storm-related vegetative debris, consisting of shredded and unshredded trees and branches generated by Hurricane Sandy.

MAYOR'S OFFICE OF ENVIRONMENTAL REMEDIATION

NOTICE

The New York City Office of Environmental Remediation (OER) has received a NYC Voluntary Cleanup Program (VCP) application from Satmar Meat for a site located at 823 Bedford Avenue in Brooklyn, New York. Site No. 13CVCP097K is assigned to this project.

Information regarding this site, including the site cleanup plan, can be found at: <a href="http://www.nyc.gov/html/oer/html/repository/RBrooklyn.shtml">http://www.nyc.gov/html/oer/html/repository/RBrooklyn.shtml</a>

The public comment period on the cleanup plan ends in December 23, 2012. Please send comments to Shaminder Chawla, NYCOER, 100 Gold Street, 2nd Fl., New York, NY 10038 or to <a href="mailto:shaminderc@dep.nyc.gov">shaminderc@dep.nyc.gov</a>

The New York City Office of Environmental Remediation (OER) has received a NYC Voluntary Cleanup Program (VCP) application from N 8th Realty Inc. for a site located at 66 North 8th Street in Brooklyn, New York. Site No. 13CVCP101K is assigned to this project.

Information regarding this site, including the site cleanup plan, can be found at: <a href="http://www.nyc.gov/html/oer/html/repository/RBrooklyn.shtml">http://www.nyc.gov/html/oer/html/repository/RBrooklyn.shtml</a>

The public comment period on the cleanup plan ends in December 23, 2012. Please send comments to Shaminder Chawla, NYCOER, 100 Gold Street, 2nd Fl., New York, NY 10038 or to <a href="mailto:shaminderc@dep.nyc.gov">shaminderc@dep.nyc.gov</a>

The New York City Office of Environmental Remediation (OER) has received a NYC Voluntary Cleanup Program (VCP) application from Jans Realty LP for a site located at 37-14 36th Street in Queens, New York. Site No. 13CVCP099Q is assigned to this project.

Information regarding this site, including the site cleanup plan, can be found at: <a href="http://www.nyc.gov/html/oer//html/repository/RQueens.shtml">http://www.nyc.gov/html/oer//html/repository/RQueens.shtml</a>

The public comment period on the cleanup plan ends in December 23, 2012. Please send comments to Shaminder Chawla, NYCOER, 100 Gold Street, 2nd Fl., New York, NY 10038 or to <a href="mailto:shaminderc@dep.nyc.gov">shaminderc@dep.nyc.gov</a>

The New York City Office of Environmental Remediation (OER) has received a NYC Voluntary Cleanup Program (VCP) application from Idle, LLC for a site located at 2016-2040 Westchester Avenue in Bronx, New York. Site No. 13CVCP096X is assigned to this project.

Information regarding this site, including the site cleanup plan, can be found at: <a href="http://www.nyc.gov/html/oer/html/repository/RBronx.shtml">http://www.nyc.gov/html/oer/html/repository/RBronx.shtml</a>

The public comment period on the cleanup plan ends in December 23, 2012. Please send comments to Shaminder Chawla, NYCOER, 100 Gold Street, 2nd Fl., New York, NY 10038 or to <a href="mailto:shaminderc@dep.nyc.gov">shaminderc@dep.nyc.gov</a>

The New York City Office of Environmental Remediation (OER) has received a NYC Voluntary Cleanup Program (VCP) application from Kenry Corp. for a site located at 45 India Street in Brooklyn, New York. Site No. 13CVCP098K is assigned to this project.

**●** n23

Information regarding this site, including the site cleanup plan, can be found at: <a href="http://www.nyc.gov/html/oer/html/repository/RBrooklyn.shtml">http://www.nyc.gov/html/oer/html/repository/RBrooklyn.shtml</a>

The public comment period on the cleanup plan ends in December 23, 2012. Please send comments to Shaminder Chawla, NYCOER, 100 Gold Street, 2nd Fl., New York, NY 10038 or to <a href="mailto:shaminderc@dep.nyc.gov">shaminderc@dep.nyc.gov</a>

CHANGES IN PERSONNEL

KEISHA

90702

DEPT OF HEALTH/MENTAL HYGIENE FOR PERIOD ENDING 10/12/12 TITLE ACTION NAME SALARY EFF DATE NUM PROV \$69304.0000 JONATHAN S 21849 INCREASE 09/30/12 LANZIERI MICHAEL 12158 \$40000.0000 INCREASE YES 09/23/12 MARIE DIANA APPOINTED 09/18/12 09/25/12 LASKER 10209 \$10.0000 \$73819.0000 LEHRER AMANDA Е 1002A RESIGNED YES AMANDA \$61233.0000 RESIGNED 09/25/12 LEWIS NICOLE 12627 \$72488.0000 RESIGNED YES 09/22/12 MANGINELLI MICHELE J 51022 \$29.4200 APPOINTED YES 09/23/12 MARIN MATTHEWS NORMAN \$69304.0000 APPOINTED 09/30/12 YONETTE RESIGNED 51022 \$29.4200 \$73212.0000 YES 09/23/12 HEATHER Α 21744 RESIGNED YES 09/26/12 SEAN 10020 \$104000.0000 INCREASE 09/30/12 LISA 21849 \$79965.0000 INCREASE YES 09/30/12 JAMIE 10069 \$85427.0000 INCREASE YES 09/16/12 HEATHER \$69304.0000 INCREASE 09/30/12 VICTORIA R 21849 \$55593.0000 INCREASE YES 09/30/12 CRAIG 21849 \$69304.0000 INCREASE YES 09/30/12 JAMES 21849 \$73462.0000 INCREASE 09/30/12 KATHERIN A \$55593.0000 21849 INCREASE YES 09/30/12 JEFFREY M 21849 \$55593.0000 INCREASE YES 09/30/12

MAVRONICOLAS MCFARLANE MERTZ NECKLES NELSON NELSON O'CONNOR O'CONNOR O'CONNOR OBLOCK JEFFRE: ... VINCENTI C BIBI F \$29.2000 \$56937.0000 ONYEJOSE 5100B APPOINTED 09/23/12 PARMAR BIBI 1002A RESIGNED YES 09/23/12 PAUL DONNA 51022 \$29.4200 RESIGNED YES 09/30/12 LAURA В \$52966.0000 RETIRED NO YES 09/30/12 RESIGNED QAZEN ULKAR 10069 \$92960.0000 08/26/12 09/30/12 RHODES ASHLEY 21849 \$69304.0000 INCREASE YES SHERINA E INCREASE 09/23/12 SHERINA \$52568.0000 APPOINTED RITTER NO NO 09/23/12 CHRISTIN 09/30/12 ROACH 51011 \$70824.0000 RETIRED MONIFA NATALIE ROBERTS 56058 \$53604.0000 RESIGNED YES 09/23/12 INCREASE ROBINSON 21849 \$55593.0000 YES 09/30/12 RESTGNED RODRIGUEZ LORELEY 10209 \$9.4100 YES 09/23/12 MEREDITH M \$48600.0000 RESIGNED CRYSTAL \$58426.0000 RUSH Z Z INCREASE YES 09/23/12 RUSH CRYSTAL 31215 \$52568.0000 APPOINTED NO 09/23/12 \$20.5900 \$87900.0000 MAITREYI RESIGNED YES 10001 RETIRED YES 09/05/12 MONICA SAMPSON 51011 \$70824.0000 RETIRED YES 09/30/12 RONA JESSICA \$64033.0000 10/02/12 J SEIFARTH 21849 \$55593.0000 INCREASE YES 09/30/12 08/05/12 TOMMY 10095 \$75000.0000 RESIGNED YES SINGH TOLKAMA 21849 \$55593.0000 INCREASE 09/30/12 \$29.4200 09/23/12 SINTIM KONTOH 51022 APPOINTED YES SMITH KRISTEN L 21849 \$69304.0000 INCREASE YES 09/30/12 SHANNON 09/30/12 SOLTYSIAK INCREASE TERMINATED \$71.6600 09/30/12 STERN RUBY 50210 SUMMERS CYNTHIA \$109435.0000 10069 RESIGNED YES 09/02/12 SAMANTHA \$55593.0000 INCREASE 09/30/12 TAYLOR THOMPSON MARINA 1002A \$80921.0000 RESIGNED YES 09/30/12 THOMPSON MARINA M 10124 \$75630.0000 RESTGNED NO 09/30/12 IROGHAMA RESIGNED YES 09/30/12 5100B \$29.2000 н \$138148.0000 VASSALL LINDA 10069 INCREASE NO 09/30/12 VELAZOUEZ NO AMINA 12626 \$34537.0000 APPOINTED 04/15/12 DANIEL \$70824.0000 RESIGNED YES 09/25/12 51011

ZIMMERMAN REGINA 10069 \$112000.0000 DECREASE YES 09/23/12 ADMIN TRIALS AND HEARINGS FOR PERIOD ENDING 10/12/12 NUM NAME ACTION PROV EFF DATE SALARY APPOINTED JUDITH ANGRAND 52406 \$13.6000 YES 09/23/12 DIXON SHATOYA 10209 \$9.4100 APPOINTED YES 09/25/12 FRIAS KATHLEEN A 52406 \$13.6000 APPOINTED YES 09/23/12 DANIELLE B 52406 APPOINTED YES 09/23/12 NICHOLAS \$13.6000 RESIGNED WARREN ANTOINET 56058 \$52457.0000 YES 09/23/12 DEPT OF ENVIRONMENT PROTECTION

\$261.9200

RESIGNED

YES

09/23/12

FERRARA

FITZGERALD

FRISCIA III

GALLAGHER

GALLINA

GARRITY

GERACE

FERRI

FOX

DANIEL

JOHN TIMOTHY

AUGUST

MICHAEL

PHILIP

NEIL DEREK

THOMAS

BRIAN

70196

70112

70196

70112

70196

92510

70112

92575

A N

FOR PERIOD ENDING 10/12/12 TITLE NAME ACTION PROV EFF DATE NUM SALARY APPOINTED BALGOBIN ROHAN \$33695.0000 08/23/12 BANNINGER JON-ERIK 31305 \$39957.0000 APPOINTED YES 09/23/12 \$55345.0000 BRANDI 20210 RESIGNED YES 09/09/12 BARRA 09/30/12 PETER \$369.9200 INCREASE YES CHANONA ROBLES ALEJANDR 1002A \$56937.0000 APPOINTED YES 09/23/12 CHEN SHANG JU 20302 \$43349.0000 APPOINTED YES 09/23/12 CORRADI INCREASE DEMETRIUS CARLINGT 20113 \$48126.0000 RESIGNED YES 09/16/12

EIMICKE ANNEMARI 56058 \$66000.0000 APPOINTED 09/23/12 09/23/12 09/16/12 91011 21744 \$34597.0000 \$76931.0000 FLYNN FORGIONE HELEN RESIGNED YES NELST GUZMAN 10251 \$35285,0000 APPOINTED YES 10/01/12 C TRAVIS KRISTINA \$34597.0000 \$54580.0000 09/23/12 09/23/12 21744 YES HILTON APPOINTED KULISHEVSKY MICHAEL 20410 \$59746.0000 APPOINTED 08/19/12 \$369.9200 \$59772.0000 DELROY APPOINTED 09/23/12 LOWE KERRY 22426 YES LUKE PERSIS D 82989 \$155000.0000 INCREASE YES 09/21/12 \$104573.0000 \$63876.0000 YUKLONG MA MATHIS 21538 DAWN INCREASE NO 09/23/12 MCKENZIE MATTHEW 20403 \$43349.0000 APPOINTED YES 09/23/12 CONSTANT TANISHA NO YES 10/04/12 MENDOZA N APPOINTED \$57000.0000 09/23/12 MILLS 30086 MORALES VELVETH 31305 \$39957.0000 APPOINTED YES 09/23/12 \$52000.0000 \$102320.0000 APPOINTED RETIRED DONALD ORAL 10026 NO 06/17/12 OWUSU-ASIAMAH KELLY 20616 \$52000.0000 APPOINTED YES 09/23/12 PINEDA PRYBYLSKI NO YES A M KATHRYN \$51976.0000 09/23/12 22426 APPOINTED RAMIA SOMANATHAN STEPHEN DWARAKAN 10015 \$122221,0000 RETIRED YES 03/03/12 YES YES 09/23/12 09/30/12 SANJITH \$43349.0000 INCREASE MARK 91628 \$369.9200 STEWART JR AINSLEY A 31305 \$39957.0000 APPOINTED YES 09/23/12 09/30/12 SULLIVAN STEPHEN \$369.9200

DEPARTMENT OF SANITATION FOR PERIOD ENDING 10/12/12 TITLE NAME ABBATANTUONO ACTION PROMOTED EFF DATE 09/23/12 <u>NUM</u> 70196 SALARY PROV MICHAEL \$93829.0000 NO ACQUAFREDDA ALAFOYIANNIS MICHELE 70196 \$93829,0000 PROMOTED NO NO 09/23/12 ANDERSON BRIDGET 12627 \$68466.0000 INCREASE 09/04/12 70112 70112 \$33746.0000 \$33746.0000 \$29217.0000 NO NO ARROYO ROBERTO APPOINTED 09/23/12 JOSHUA ANTHONY 71681 RESIGNED 09/25/12 BAKER \$33746.0000 NO NO 09/23/12 BALEY BRIAN 70112 APPOINTED BARRETO BEMBURY \$33746.0000 \$33746.0000 \$93829.0000 APPOINTED PROMOTED 70196 09/23/12 DARIN 70112 70112 \$33746.0000 \$33746.0000 \$93829.0000 NO NO 09/23/12 BENTON ROBERT APPOINTED APPOINTED PROMOTED BERNARDO III ANTHONY BIANCO 09/23/12 70196 \$33746.0000 \$33746.0000 09/23/12 BOYD RODNEY 70112 APPOINTED \$405.5600 YES 09/30/12 BROWN GEORGE 91215 APPOINTED BROWN PETER 70112 \$33746.0000 APPOINTED 09/23/12 NO 09/23/12 09/23/12 09/23/12 \$31.3700 \$31.3700 \$33746.0000 L T MATTHEW CALISE 70112 APPOINTED NO CALLANAN KEVIN 70112 \$33746.0000 APPOINTED NO 09/23/12 \$33746.0000 \$69339.0000 APPOINTED 09/23/12 09/23/12 09/23/12 KEVIN 70112 MARCUS RESIGNED CALLISTE 70112 \$115225.0000 CAMPORESE LUKE 92575 RETIRED NO 09/30/12 J 09/23/12 09/23/12 \$93829.0000 CARO JR JOHNNY 70196 PROMOTED NO APPOINTED 09/30/12 CARPINELLO ROBERT 12158 \$55000,0000 YES \$157931.0000 \$69339.0000 DAMIANO NO NO CHAMPLIN ALAN 70112 RETIRED 10/02/12 APPOINTED CHENG BYRON 0 70112 \$33746.0000 NO 09/23/12 ANTHONY APPOINTED SALVATOR J \$33746.0000 NO CIRILLO 70112 09/23/12 CONNETTY SEAN 70112 \$33746.0000 APPOINTED NO 09/23/12 \$33746.0000 \$33746.0000 CROKE PATRICK 70112 APPOINTED NO 09/23/12 09/23/12 CRUZ NELSON 70112 \$33746.0000 APPOINTED NO D'ALBORA DAVID \$33746.0000 \$50000.0000 т RYAN 06316 YES 09/23/12 APPOINTED APPOINTED 09/23/12 DELVALLE DAVID 70112 \$33746.0000 NO NO DRISCOLL NO 09/30/12 DUFFY KEVIN 7019B \$126438.0000 INCREASE THURRASE DURRELL ALBERT 7019B \$157931,0000 NO 09/30/12 EISENBERG APPOINTED В 70112 JASON \$33746.0000 NO 09/23/12 ESPOSITO PROMOTED 09/23/12 JOSEPH 70196 \$93829,0000 NO \$33746.0000 \$33746.0000 09/23/12 EVANGELISTA LEEROY 70112 APPOINTED NO EVANS TONATHAN M 70112 \$33746.0000 APPOINTED NO 09/23/12

\$93829.0000

\$69339,0000

\$93829.0000

\$33746.0000

\$93829.0000

\$36607.0000

\$102263.0000

\$31,3700

PROMOTED

RETIRED

PROMOTED

APPOINTED

PROMOTED

RESIGNED

RETIRED

APPOINTED

NO

NO

NO

NO

NO

YES

NO NO

**☞** n23

09/23/12

09/23/12

09/23/12

09/23/12

09/23/12

09/30/12

09/23/12

10/01/12

# **READER'S GUIDE**

The City Record (CR) is published each business day and includes notices of proposed New York City procurement actions, contract awards, and other procurement-related information. Solicitation notices for most procurements valued at or above \$100,000 for information technology and for construction and construction related services, above \$50,000 for other services, and above \$25,000 for other goods are published for at least one day. Other types of procurements, such as sole source, require notice in The City Record for five consecutive days. Unless otherwise specified, the agencies and offices listed are open for business Monday through Friday from 9:00 A.M. to 5:00 P.M., except on legal holidays.

#### NOTICE TO ALL NEW YORK CITY CONTRACTORS

The New York State Constitution ensures that all laborers, workers or mechanics employed by a contractor or subcontractor doing public work are to be paid the same wage rate that prevails in the trade where the public work is being done. Additionally, New York State Labor Law §§ 220 and 230 provide that a contractor or subcontractor doing public work in construction or building service must pay its employees no less than the prevailing wage. Section 6-109 (the Living Wage Law) of the New York City Administrative Code also provides for a "living wage", as well as prevailing wage, to be paid to workers employed by City contractors in certain occupations. The Comptroller of the City of New York is mandated to enforce prevailing wage. Contact the NYC Comptroller's Office at www.comptroller.nyc.gov, and click on Prevailing Wage Schedules to view rates.

# CONSTRUCTION/CONSTRUCTION SERVICES OR CONSTRUCTION-RELATED SERVICES

The City of New York is committed to achieving excellence in the design and construction of its capital program, and building on the tradition of innovation in architecture and engineering that has contributed to the City's prestige as a global destination.

## VENDOR ENROLLMENT APPLICATION

New York City procures approximately \$17 billion worth of goods, services, construction and construction-related services every year. The NYC Procurement Policy Board Rules require that agencies primarily solicit from established mailing lists called bidder/proposer lists. Registration for these lists is free of charge. To register for these lists, prospective suppliers should fill out and submit the NYC-FMS Vendor Enrollment application, which can be found online at www.nyc.gov/selltonyc. To request a paper copy of the application, or if you are uncertain whether you have already submitted an application, call the Vendor Enrollment Center at (212) 857-1680.

# SELLING TO GOVERNMENT TRAINING WORKSHOP

New and experienced vendors are encouraged to register for a free training course on how to do business with New York City. "Selling to Government" workshops are conducted by the Department of Small Business Services at 110 William Street, New York, NY 10038. Sessions are convened on the second Tuesday of each month from 10:00 A.M. to 12:00 P.M. For more information, and to register, call (212) 618-8845 or visit www.nyc.gov/html/sbs/nycbiz and click on Summary of Services, followed by Selling to Government.

# PRE-QUALIFIED LISTS

New York City procurement policy permits agencies to develop and solicit from pre-qualified lists of vendors, under prescribed circumstances. When an agency decides to develop a pre-qualified list, criteria for pre-qualification must be clearly explained in the solicitation and notice of the opportunity to pre-qualify for that solicitation must be published in at least five issues of the CR. Information and qualification questionnaires for inclusion on such lists may be obtained directly from the Agency Chief Contracting Officer at each agency (see Vendor Information Manual). A completed qualification questionnaire may be submitted to an Agency Chief Contracting Officer at any time, unless otherwise indicated, and action (approval or denial) shall be taken by the agency within 90 days from the date of submission. Any denial or revocation of pre-qualified status can be appealed to the Office of Administrative Trials and Hearings (OATH). Section 3-10 of the Procurement Policy Board Rules describes the criteria for the general use of pre-qualified lists. For information regarding specific pre-qualified lists, please visit www.nyc.gov/selltonyc.

# NON-MAYORAL ENTITIES

The following agencies are not subject to Procurement Policy Board Rules and do not follow all of the above procedures: City University, Department of Education, Metropolitan Transportation Authority, Health & Hospitals Corporation, and the Housing Authority. Suppliers interested in applying for inclusion on bidders lists for Non-Mayoral entities should contact these entities directly at the addresses given in the Vendor Information Manual.

#### PUBLIC ACCESS CENTER

The Public Access Center is available to suppliers and the public as a central source for supplier-related information through on-line computer access. The Center is located at 253 Broadway, 9th floor, in lower Manhattan, and is open Monday through Friday from 9:30 A.M. to 5:00 P.M., except on legal holidays. For more information, contact the Mayor's Office of Contract Services at (212) 341-0933 or visit www.nyc.gov/mocs.

# ATTENTION: NEW YORK CITY MINORITY AND WOMEN-OWNED BUSINESS ENTERPRISES

Join the growing number of Minority and Women-Owned Business Enterprises (M/WBEs) that are competing for New York City's business. In order to become certified for the program, your company must substantiate that it: (1) is at least fifty-one percent (51%) owned, operated and controlled by a minority or woman and (2) is either located in New York City or has a significant tie to New York City's business community. To obtain a copy of the certification application and to learn more about this program, contact the Department of Small Business Services at (212) 513-6311 or visit www.nyc.gov/sbs and click on M/WBE Certification and Access.

#### PROMPT PAYMENT

It is the policy of the City of New York to pay its bills promptly. The Procurement Policy Board Rules generally require that the City pay its bills within 30 days after the receipt of a proper invoice. The City pays interest on all late invoices. However, there are certain types of payments that are not eligible for interest; these are listed in Section 4-06 of the Procurement Policy Board Rules. The Comptroller and OMB determine the interest rate on late payments twice a year: in January and in July.

#### PROCUREMENT POLICY BOARD RULES

The Rules may also be accessed on the City's website at www.nyc.gov/selltonyc

#### COMMON ABBREVIATIONS USED IN THE CR

The CR contains many abbreviations. Listed below are simple explanations of some of the most common ones appearing in the CR:

ACCO	Agency Chief Contracting Officer
AMT	Amount of Contract
CSB	Competitive Sealed Bid including multi-step
CSP	Competitive Sealed Proposal including multi-ste
CR	The City Record newspaper
DP	Demonstration Project
DUE	Bid/Proposal due date; bid opening date
$\mathbf{EM}$	Emergency Procurement
FCRC	Franchise and Concession Review Committee
IFB	Invitation to Bid
IG	Intergovernmental Purchasing
LBE	Locally Based Business Enterprise
M/WBE	Minority/Women's Business Enterprise
NA	Negotiated Acquisition
OLB	Award to Other Than Lowest Responsive
	Bidder/Proposer
PIN	Procurement Identification Number
PPB	Procurement Policy Board
PQL	Pre-qualified Vendors List
RFEI	Request for Expressions of Interest
RFI	Request for Information
RFP	Request for Proposals
RFQ	Request for Qualifications
SS	Sole Source Procurement

# KEY TO METHODS OF SOURCE SELECTION

CSB

NA/10

ST/FED Subject to State and/or Federal requirements

The Procurement Policy Board (PPB) of the City of New York has by rule defined the appropriate methods of source selection for City procurement and reasons justifying their use. The CR procurement notices of many agencies include an abbreviated reference to the source selection method utilized. The following is a list of those methods and the abbreviations used:

Competitive Sealed Bidding including multi-step

Change in scope, essential to solicit one or limited

	Special Case Solicitations/Summary of
	Circumstances:
CSP	Competitive Sealed Proposal including multi-ste
CP/1	Specifications not sufficiently definite
CP/2	Judgement required in best interest of City
CP/3	Testing required to evaluate
CB/PQ/4	
CP/PQ/4	CSB or CSP from Pre-qualified Vendor List/
	Advance qualification screening needed
DP	Demonstration Project
SS	Sole Source Procurement/only one source
RS	Procurement from a Required Source/ST/FED
NA	Negotiated Acquisition
	For ongoing construction project only:
NA/8	Compelling programmatic needs
NA/9	New contractor needed for changed/additional
	work

number of contractors

NA/11	Immediate successor contractor required due to
	termination/default
	For Legal services only:
NA/12	Specialized legal devices needed; CSP not
	advantageous
WA	Solicitation Based on Waiver/Summary of
	Circumstances (Client Services / CSB or CSP only)
WA1	Prevent loss of sudden outside funding
WA2	Existing contractor unavailable/immediate need
WA3	Unsuccessful efforts to contract/need continues
IG	Intergovernmental Purchasing (award only)
IG/F	Federal
IG/S	State
IG/O	Other
$\mathbf{EM}$	Emergency Procurement (award only):
	An unforeseen danger to:
EM/A	Life
EM/B	Safety
EM/C	Property
EM/D	A necessary service
AC	Accelerated Procurement/markets with significant
	short-term price fluctuations
SCE	Service Contract Extension/insufficient time;
	necessary service; fair price
	Award to Other Than Lowest Responsible &
	$Responsive\ Bidder\ or\ Proposer/Reason$
	(award only)
OLB/a	anti-apartheid preference
OLB/b	local vendor preference

### HOW TO READ CR PROCUREMENT NOTICES

OLB/c recycled preference

 $OLB/d \quad other: (specify)$ 

Procurement notices in the CR are arranged by alphabetically listed Agencies, and within Agency, by Division if any. The notices for each Agency (or Division) are further divided into three subsections: Solicitations, Awards; and Lists & Miscellaneous notices. Each of these subsections separately lists notices pertaining to Goods, Services, or Construction.

Notices of Public Hearings on Contract Awards appear at the end of the Procurement Section.

At the end of each Agency (or Division) listing is a paragraph giving the specific address to contact to secure, examine and/or to submit bid or proposal documents, forms, plans, specifications, and other information, as well as where bids will be publicly opened and read. This address should be used for the purpose specified unless a different one is given in the individual notice. In that event, the directions in the individual notice should be followed.

The following is a SAMPLE notice and an explanation of the notice format used by the CR.

# SAMPLE NOTICE:

# POLICE

m27-30

# DEPARTMENT OF YOUTH SERVICES

■ SOLICITATIONS

Services (Other Than Human Services)

BUS SERVICES FOR CITY YOUTH PROGRAM – Competitive Sealed Bids – PIN# 056020000293 – DUE 04-21-03 AT 11:00 A.M.

Use the following address unless otherwise specified in notice, to secure, examine or submit bid/proposal documents, vendor pre-qualification and other forms; specifications/blueprints; other information; and for opening and reading of bids at date and time specified above.

NYPD, Contract Administration Unit, 51 Chambers Street, Room 310, New

NYPD, Contract Administration Unit, 51 Chambers Street, Room 310, New York, NY 10007. Manuel Cruz (646) 610-5225.

**☞** m27-30 EXPLANATION Name of contracting agency POLICE DEPARTMENT DEPARTMENT OF YOUTH SERVICES Name of contracting division ■ SOLICITATIONS Type of Procurement action Services (Other Than Category of procurement Human Services) BUS SERVICES FOR Short Title CITY YOUTH PROGRAM Method of source selection PIN # 056020000293 Procurement identification number DUE 04-21-03 AT 11:00 am Bid submission due 4-21-03 by 11:00 am; bid opening date/time is the same Use the following address unless otherwise specified Division listing providing Agency contact in notice, to secure, examine or submit bid/proposal information documents; etc.  $NYPD, Contract\ Administration\ Unit$ 51 Chambers Street, Room 310 New York, NY 10007. Manuel Cruz (646) 610-5225. Indicates New Ad

Date that notice appears in The City