

# THE CITY RECORD

Official Journal of The City of New York

**PRICE \$4.00** 

## Printed on paper containing 40% post-consumer material

#### **VOLUME CXXXVIV NUMBER 223**

TABLE OF CONTENTS

### TUESDAY, NOVEMBER 20, 2012

PUBLIC HEARINGS & MEETINGS	
City Council	
City Planning Commission3022	
Community Boards	

Environmental Control Board 30	)30
Independent Budget Office30	030

Landmarks Preservation Commission	3030

Asset Management303
Citywide Purchasing
Police
PROCUREMENT
Aging3032
Citywide Administrative Services3032

PROPERTY DISPOSITION

ROPERTY DISPOSITION	Education
litywide Administrative Services3031	Contracts and Purchasing
Asset Management3031	Environmental Protection
Citywide Purchasing3031	Environmental Protection
olice	Agency Chief Contracting Officer3032
PROCUREMENT	Water and Sewer Operations
ging3032	Health and Hospitals Corporation 3032
litywide Administrative Services3032	Health and Mental Hygiene3033
Citywide Purchasing3032	Agency Chief Contracting Officer3033
Municipal Supply Services3032	Housing Authority
Vendor Lists	Purchasing

Parks and Recreation3033
Revenue and Concessions
School Construction Authority
Contract Services
Small Business Services
SPECIAL MATERIALS
Aging3033
City Planning
Housing Preservation and Development 3034
Changes In Personnel
LATE NOTICE
City Council
READER'S GUIDE

#### THE CITY RECORD

## MICHAEL R. BLOOMBERG, Mayor

EDNA WELLS HANDY, Commissioner, Department of Citywide Administrative Services, **ELI BLACHMAN,** Editor of The City Record.

Published Monday through Friday, except legal holidays by the Department of Citywide Administrative Services of the City of New York under Authority of Section 1066 of the New York City Charter.

Subscription–\$500 a year; daily, \$4.00 a copy (\$5.00 by mail) POSTMASTER: Send address changes to THE CITY RECORD, 1 Centre Street, 17th Floor, New York, N.Y. 10007 - 1602

**Editorial Office** 1 Centre Street, 17th Floor New York N.Y. 10007-1602 Telephone (212) 669-8252

Subscription Changes/Information 1 Centre Street, 17th Floor New York N.Y. 10007-1602 Telephone (212) 669-8252

The City of New York Home Page provides Internet access via the world wide web to THE DAILY CITY RECORD http://www.nyc.gov/cityrecord

Periodicals Postage Paid at New York, N.Y.

## PUBLIC HEARINGS AND MEETINGS

See Also: Procurement; Agency Rules

## CITY COUNCIL

PUBLIC HEARINGS

NOTICE IS HEREBY GIVEN THAT the Council has scheduled the following public hearings on the matters indicated below:

The Subcommittee on Zoning and Franchises will hold a public hearing on the following matters in the Council Committee Room, 250 Broadway, 16th Floor, New York City, New York 10007, commencing at 9:30 A.M. on Monday, November 26, 2012:

#### MERCEDES HOUSE MANHATTAN CB - 4

N 120305 ZRM

Application submitted by Clinton Park Holdings pursuant to Section 201of the New York City Charter for an amendment of the Zoning Resolution of the City of New York, relating to Article IX, Chapter 6 (Special Clinton District).

Matter in <u>underline</u> is new, to be added; Matter in strikeout is old, to be deleted; Matter within # # is defined in Section 12-10;  $^{st}$  indicate where unchanged text appears in the Zoning

Article IX, Chapter 6 - Special Clinton District.

## 96-80

EXCLUDED AREAS

Except as provided in this Section, the regulations set forth in this Chapter shall not apply to the following areas:

parcels within the blocks bounded by West 50th (a) Street, Tenth Avenue, West 56th Street and Eleventh Avenue, provided that in this area the provisions of Sections 96-40 (MODIFICATION OF GENERAL LARGE-SCALE DEVELOPMENT PROVISIONS), 96-51 (Mandatory Tree Planting Provisions) and 96-82 (C6-3X Districts) shall apply.

> In addition, for parcels in C6-3X Districts, bounded by West 53rd Street, Tenth Avenue, West 54th Street and Eleventh Avenue, the following shall be permitted #uses# below the level of any floor occupied by #dwelling units#:

(1) automobile showrooms with automobile sales and preparation of automobiles for

(2)automobile repairs; and New York City Police Department stables for horses, with #accessory# automobile narking.

Should the floor to ceiling height of such Police Department stable, as measured from the #base plane#. exceed 23 feet, then any floor space occupied by #accessory# parking located on the floor immediately above the floor occupied by such Police Department stable and immediately below the level of any floor occupied by #dwelling units# shall be exempted from the definition of #floor area#.

For a #building#, that at the time of approval by the Department of Buildings, included space designed for stable use for New York City Police Department horses, and the ceiling height of such stable space, as measured from the #base plane#, exceeds 23 feet, then any floor space occupied by #accessory# parking located on the floor immediately above such stable space and immediately below the level of any floor occupied by #dwelling units# shall be exempted from the definition of #floor area#.

#### DOWNTOWN BROOKLYN PARKING TEXT BROOKLYN CB - 2 N 120384 (A) ZRK

Application submitted by the Department of City Planning pursuant to Section 201 of the New York City Charter, for an amendment of the Zoning Resolution of the City of New York, relating to Article X, Chapter I (Special Downtown Brooklyn District) to modify the parking regulations of the Special Downtown Brooklyn District.

#### Article X **Special Purpose Districts**

Special Downtown Brooklyn District

## 101-01

**Definitions** 

For purposes of this Chapter, matter in italics is defined in Section 12-10 (DEFINITIONS), Section 101-302 (Definitions Specific to the Atlantic Avenue Subdistrict) or in this Section.

Automated parking facility

An "automated parking facility" shall refer to an #accessory# off-street parking facility or #public parking garage# where vehicular storage and retrieval within such facility is accomplished entirely through a mechanical conveyance system, and shall not refer to a parking facility with parking <u>lift systems that require an attendant to operate the vehicle</u> that is to be parked.

Development or to develop

For purposes of this Chapter, "development" includes a #development#, an #enlargement# or an #extension#.

To "develop" is to create a #development#.

## 101-50

OFF-STREET PARKING AND OFF-STREET LOADING REGULATIONS

The provisions of Article II, Chapter 5 (ACCESSORY OFF-STREET PARKING AND LOADING REGULATIONS), and Article III, Chapter 6 (ACCESSORY OFF-STREET PARKING AND LOADING REGULATIONS), shall apply, except as modified in this Section 101-50, inclusive.

## Minimum Parking Requirements in R7-1 Districts

In R7 1 Districts, the provisions of Article II. Chapter 5 (ACCESSORY OFF STREET PARKING AND LOADING REGULATIONS), shall apply, except that-

The provisions of this Section shall apply to all districts within the #Special Downtown Brooklyn District#, except **R6B** Districts:

The #accessory# parking requirements of Section 25-23 (Requirements Where Group Parking Facilities Are Provided) shall be modified to require #accessory# off-street parking spaces for at least 50-20 percent of the total number of new #dwelling units#.

There shall be no minimum parking requirement for #affordable housing units# as defined in Section 23-90 (INCLUSIONARY HOUSING), inclusive, or for #dwelling units# eligible for reduced parking pursuant to Section 25-25  $\underline{(Modification\ of\ Requirements\ for\ Public,\ Publicly-Assisted}$ and Government-Assisted Housing or for Non-profit Residences for the Elderly).

## **Curb Cut Restrictions**

Along the #streets# specified on Map 5 (Curb Cut Restrictions) in Appendix E of this Chapter, no curb cuts for parking facilities or loading berths shall be permitted.

However, the City Planning Commission may, by authorization, permit a curb cut, on a #street# specified on Map 5, for parking facilities and loading berths on a #zoning lot# that does not have access or egress on another #street#, provided that such curb cut will not unduly inhibit surface traffic or result in conflict between pedestrian and vehicular circulation, and will result in a good overall site plan.

#### 101-53 Reservoir Spaces

The provisions of this Section shall apply to parking facilities created after (date of adoption) or for parking facilities  $\underline{enlarged\ by\ 50\ or\ more\ spaces\ after\ (date\ of\ adoption).\ For}$ the purpose of determining required reservoir spaces, fractions equal to or greater than one-half resulting from calculations in this Section shall be considered one reservoir space.

#### Attended parking facilities <u>(a)</u>

Attended #accessory# off-street parking facilities, #public parking garages# or #public parking lots# with more than 25 off-street parking spaces shall provide the following amount of off-street reservoir space at the vehicular entrance:

- $\underline{\text{for parking facilities with more than } 25}$ <u>(1)</u> parking spaces and up to 50 parking spaces; five percent of the total number of parking spaces;
- for parking facilities with more than 50 <u>(2)</u> parking spaces and up to 100 parking spaces: ten percent of the total number of parking spaces;
- for parking facilities with more than 100 <u>(3)</u> parking spaces and up to 200 parking spaces: ten parking spaces; and
- <u>(4)</u> for parking facilities with more than 200 off-street parking spaces: five percent of the total number of parking spaces. However such number of reservoir spaces need not exceed 50.

#### <u>(b)</u> #Automated parking facilities#

For #automated parking facilities#, off-street reservoir space

at the vehicle entrance shall be provided as set forth in paragraph (a) of this Section.

Each individual parking location where a driver is permitted to leave a vehicle for transfer to a mechanized automobile storage and retrieval unit shall constitute one reservoir space. Additional reservoir spaces may be located where drivers queue to access such locations for vehicle transfer.

In addition, the number of reservoir spaces required pursuant to paragraph (a) of this Section may be reduced where the Commissioner of Buildings determines that the operational characteristics of such #automated parking facility# warrant such a reduction.

#### Self-parking facilities

For self-parking #accessory# off-street parking facilities, #public parking garages# and #public parking lots#, where entering vehicles are required to stop before a mechanically operated barrier before entering the parking facility, such barrier shall be placed a minimum of 20 feet beyond the #street line#.

#### <u>101-54</u> **Garages**

#### 101-541 Public parking garages

#Public parking garages# with 225 or fewer spaces shall be permitted as of right, provided that such garages are, except for entrances and exits, entirely below the level of any #street# or #publicly accessible open area# upon which such facility, or portion thereof, fronts. In addition to a maximum number of 225 public parking spaces, such garages may include required #accessory# parking spaces, which may be provided at any level. Any #accessory# parking spaces that are not required shall be included with all other public parking spaces in such #public parking garage# for the purpose of applying any regulations in this Resolution relating to the number or location of parking spaces in such #public parking garage#.

## Off-site accessory parking spaces in public garages

Section 36-57 (Accessory Off-Street Parking Spaces in Public Garages) shall be modified to allow #accessory# off-street parking spaces in any #public parking garage developed# after (date of adoption) provided such off-site spaces comply with the provisions of Section 101-56 (Location of Off-Site Parking Spaces).

#### **101-543** Pedestrian safety

The provisions of this Section shall apply to parking facilities created after (date of adoption) or for parking facilities enlarged by 50 or more spaces after (date of adoption). For all #accessory# parking garages and #public parking garages#, the following safety features shall be provided at all vehicular

- <u>(a)</u> a 'stop' sign which shall be clearly visible to drivers.  $\underline{Such\ signage\ shall\ comply\ with\ the\ standards\ set}$ <u>forth in the Manual of Uniform Traffic Control</u> Devices (MUTCD) issued by the Federal Highway Administration (FHWA) for a conventional single lane road; and
- <u>(b)</u> a speed bump, which shall be located within the exit lane of the parking facility. Such speed bump shall:
  - <u>(1)</u> span the entire width of such exit lane;
  - <u>(2)</u> have a minimum of two inches in height, as measured from the adjoining grade of the exit lane and shall have a maximum depth of 12 inches; and
  - be located a minimum of four feet beyond (3)the #street line#, as measured perpendicular to the #street line#.

#### 101-544 in garages

Within an enclosed attended parking facility with parking lift systems, for individual lifted trays upon which a vehicle is stored, each tray upon which a vehicle is stored shall be considered 153 square feet of #floor area#, except for portions exempt from the definition of #floor area# pursuant to Section 12-10 (DEFINITIONS).

## 101-545

## Automated parking facilities

For an #automated parking facility#, the minimum size of spaces regulated in Sections 25-62 (Size and Location of Spaces) and 36-351 (Size of spaces) shall not apply. For the purpose of calculating parking spaces in #automated parking facilities#, each tray upon which a vehicle is stored shall constitute one off-street parking space. However, auxiliary parking trays may be exempted from constituting a parking space where the Commissioner of Buildings determines that such auxiliary parking trays are needed to routinely store and retrieve vehicles for the efficient operation of such #automated parking facility#.

Within an #automated parking facility#, each tray upon which a vehicle is stored shall be considered 153 square feet of #floor area#, except for portions exempt from the definition of #floor area# pursuant to Section 12-10 (DEFINITIONS).

Special permit for public parking garages Section 74-52 (Parking Garages or Public Parking Lots in

High Density Central Areas) shall not apply to #public parking garages#. In lieu thereof, the following provisions shall apply.

The City Planning Commission may permit:

- a #public parking garage# that does not comply with the provisions of Section 101-541 (Public parking garages) provided that such garage complies with all other applicable regulations set forth in Section 101-50 (OFF-STREET PARKING AND OFF-STREET LOADING REGULATIONS); and
- floor space on one or more #stories#, up to a height of 23 feet above #curb level#, to be exempted from the definition of #floor area# as set forth in Section 12-10 (DEFINITIONS)

In order to grant a special permit for such #use# or #floor area# exemption, the Commission shall find:

- that such #use# will be compatible with the surrounding area, and will not adversely affect the growth and development of #uses# comprising vital and essential functions in the general area within which such #use# is to be located:
- the proposed materials and articulation of the #street wall# of the parking facility are compatible with #buildings# in the surrounding area;
- the ground floor level of such parking facilities that front upon #streets# with a width of 60 feet or more, or that front upon public access areas, is occupied by #commercial#, #community facility# or #residential uses# that generate activity on all such adjoining #streets# or public areas, except at the entrances and exits to the parking facility. Where site planning constraints make such #uses# infeasible, the parking facility shall be screened from such adjoining #streets# or public access areas with a strip at least five feet deep, densely planted with shrubs or trees that are at least four feet high at the time of planting and that are of a type which may be expected to form a year-round dense screen at least six feet high within three years. Where such screening is not desirable, a total of at least 50 percent of the exterior building wall with adjacent parking spaces shall consist of opaque materials that include graphic or sculptural art, or living plant material;
- any floor space above the ground floor level utilized for parking is located, to the greatest extent feasible, behind #commercial#, #community facility# or #residential floor area#, so as to minimize the visibility of the parking facility from adjoining #streets# with a width of 60 feet or more, or public access areas. Any exterior wall of the parking facility visible from an adjoining #street# or public access area shall be articulated in a manner that is compatible with #buildings# in the surrounding area;
- that such #use# will not create or contribute to serious traffic congestion and will not unduly inhibit surface traffic and pedestrian flow and that the #streets# providing access to such #use# will be adequate to handle the traffic generated thereby;
- that such #use# and its vehicular entrances and exits are so located as to draw a minimum of vehicular traffic to and through residential #streets# in nearby areas; and
- that, if any floor space is exempted from the definition of #floor area#, such additional floor space is necessary to prevent excessive on-street parking demand and relieve traffic congestion.

The City Planning Commission may prescribe appropriate conditions and safeguards to minimize adverse effects on the character of the surrounding area including limitations on #signs#, or requirements for shielding of floodlights, or locations of entrances and exits.

## Restrictions on Use of Accessory Off-Street Parking

The provisions of Section 36-46 (Restrictions on Use of Accessory Off-Street Parking Spaces) shall apply, provided that all #Commercial Districts# within the #Special Downtown Brooklyn District# shall be considered a Co District for the purposes of such Section, inclusive. However, the provisions of this Section shall not apply within the Atlantic Avenue Subdistrict.

## **Location of Off-Site Parking Spaces**

Sections 25-50 and 36-40 (RESTRICTIONS ON LOCATION AND USE OF ACCESSORY OFF-STREET PARKING SPACES) shall apply, except that where the #use# generating the parking requirement and the #zoning lot# providing the parking spaces are both within the #Special Downtown Brooklyn District#, Sections 25-521 and 36-421 (Maximum distance from zoning lot) shall be modified to permit #accessory# parking spaces to be located up to 2,500 feet from the #zoning lot# occupied by the #residences# to which they are accessory.

## 101-60

FULTON MALL SUBDISTRICT

## 101-63

**Modification of Accessory Off-Street Parking and Loading Requirements** 

The parking regulations of Section 101-50 (OFF-STREET PARKING AND OFF-STREET LOADING REGULATIONS) shall apply except as set forth in this Section, inclusive.

## 101-70

ATLANTIC AVENUE SUBDISTRICT

**QUEENS CB - 4** 

**Modification of Accessory Off-Street Parking and Loading Requirements** 

The provisions of Section 101-50 (OFF-STREET PARKING AND OFF-STREET LOADING REGULATIONS), inclusive, shall not apply within the Atlantic Avenue Subdistrict.

The Subcommittee on Landmarks, Public Siting and Maritime Uses will hold a public hearing on the following matters in the Council Committee Room, 250 Broadway, 16th Floor, New York City, New York 10007, commencing at 11:00 A.M. on Monday, November 26,

#### 800-SEAT PRIMARY SCHOOL

## 20105658 SCQ

Application pursuant to Section 1732 of the New York School Construction Authority Act, concerning the proposed site selection for a new, approximately 800-Seat Primary School facility located on the east side of 98th Street between 50th and Christie Avenues (Block 1891, Lots 1, 12, 15, 20 and 22), Borough of Queens, Community School District No. 24.

## 444-SEAT PRIMARY SCHOOL

#### **QUEENS CB - 5** 20125527 SCQ

Application pursuant to Section 1732 of the New York School Construction Authority Act, concerning the proposed site selection for a new, approximately 444-Seat Primary School facility located at 360 Seneca Avenue (Block 3425, Lot 7), Borough of Queens, Community School District No. 24.

The Subcommittee on Planning, Dispositions and Concessions will hold a public hearing in the Council Committee Room, 250 Broadway, 16th Floor, New York City, New York 10007, commencing at 1:00 P.M. on Monday, November 26, 2012.

n19-26

#### CITY PLANNING COMMISSION

■ PUBLIC HEARINGS

NOTICE IS HEREBY GIVEN THAT RESOLUTIONS Have been adopted by the City Planning Commission Scheduling public hearings on the following matters to be held at Spector Hall, 22 Reade Street, New York, NY, on Wednesday, November 28, 2012 at 10:00 A.M.

### BOROUGH OF THE BRONX No. 1 CROTONA PARK CHILD CARE CENTER

IN THE MATTER OF an application submitted by the

Administration for Children's Services and the Department of Citywide Administrative Services, pursuant to Section 197-c of the New York City Charter for the acquisition of property located at 1600 Crotona Park East (Block 2939, Lot 90), for continued use as a child care center.

## **BOROUGH OF MANHATTAN** Nos. 2, 3 & 4 SPECIAL HUDSON SQUARE REZONING & TEXT **AMENDMENT**

C 120380 ZMM IN THE MATTER OF an application submitted by The

Rector, Church-Wardens and Vestrymen of Trinity Church in the City of New York pursuant to Sections 197-c and 201 of the New York City Charter for the amendment of the Zoning Map, Section No. 12a:

- changing from an M1-5B District to an M1-6 District property bounded by the former centerline of the Avenue of the Americas and its southerly prolongation, Canal Street, and the Avenue of the Americas and its southerly centerline prolongation; and
- 2. establishing a Special Hudson Square District bounded by West Houston Street, a line 100 feet easterly of Varick Street, Vandam Street, Avenue of the Americas, Spring Street, Avenue of the Americas and its southerly centerline prolongation, Canal Street, Hudson Street, Spring Street, and Greenwich Street:

as shown on a diagram (for illustrative purposes only) dated August 20, 2012, and subject to the conditions of CEQR Declaration E-288.

## No. 3

N 120381 ZRM CD 2  ${\bf IN}\ {\bf THE}\ {\bf MATTER}\ {\bf OF}$  an application submitted by The

Rector, Church-Wardens and Vestrymen of Trinity Church in the City of New York pursuant to Section 201 of the New York City Charter for an amendment of the Zoning Resolution of the City of New York, to add Article VIII Chapter 8, establishing the Special Hudson Square District in Community District 2, Borough of Manhattan and to modify related Sections.

Matter in <u>underline</u> is new, to be added; Matter in strikeout is to be deleted: Matter with # # is defined in Section 12-10; indicates where unchanged text appears in the Zoning Resolution

#### **Article 1 General Provisions**

#### Chapter 1

Title, Establishment of Controls and Interpretation of Regulations

11-12

### **Establishment of Districts**

\* \* \*

Establishment of the Special Hillsides Preservation District

In order to carry out the special purposes of this Resolution as set forth in Article XI, Chapter 9, the #Special Hillsides Preservation District# is hereby established.

Establishment of the Special Hudson Square District

In order to carry out the special purposes of this Resolution as set forth in Article VIII, Chapter 8, the #Special Hudson Square District# is hereby established.

Establishment of the Special Hudson Yards District

In order to carry out the special purposes of this Resolution as set forth in Article IX, Chapter 3, the #Special Hudson Yards District# is hereby established.

## Chapter 2

#### **Construction of Language and Definitions**

\* \* \* \*
12-10
Definitions

\* \* \* \*
Special Hillsides Preservation District (2/2/11)

The "Special Hillsides Preservation District" is a Special Purpose District mapped in Staten Island designated by the letters "HS" in which special regulations set forth in Article XI, Chapter 9, apply.

Special Hudson Square District

The #Special Hudson Square District# is a Special Purpose District designated by the letters "HSQ", in which special regulations set forth in Article VIII, Chapter 8, apply.

Special Hudson Yards District (2/2/11)

The "Special Hudson Yards District" is a Special Purpose District designated by the letters "HY" in which special regulations set forth in Article IX, Chapter 3, apply.

## Article VII - Administration

## Chapter 3 - Special Permits by the Board of Standards and Appeals

\* \* \*

## 73-244

In C2, C3, C4\*, C6-4\*\*, M1-5A, M1-5B, M1-5M and M1-6M Districts, the Special Hudson Square District and the Special Tribeca Mixed Use District

In C2, C3, C4\*, C6-4\*\*, M1-5A, M1-5B, M1-5M and M1-6M Districts, the Special Hudson Square District and the #Special Tribeca Mixed Use District#, the Board of Standards and Appeals may permit eating or drinking establishments with entertainment and a capacity of more than 200 persons or establishments of any capacity with dancing, for a term not to exceed three years, provided that the following findings are made:

- (a) that a minimum of four square feet of waiting area within the #zoning lot# shall be provided for each person permitted under the occupant capacity as determined by the New York City Building Code. The required waiting area shall be in an enclosed lobby and shall not include space occupied by stairs, corridors or restrooms. A plan shall be provided to the Board to ensure that the operation of the establishment will not result in the gathering of crowds or the formation of lines on the #street#;
- (b) that the entrance to such #use# shall be a minimum of 100 feet from the nearest #Residence District# boundary;
- (c) that such #use# will not cause undue vehicular or pedestrian congestion in local #streets#;
- (d) that such #use# will not impair the character or the future use or development of the surrounding residential or mixed use neighborhoods;
- (e) that such #use# will not cause the sound level in any affected conforming #residential use#, #joint living-work quarters for artists# or #loft dwelling# to exceed the limits set forth in any applicable provision of the New York City Noise Control Code; and
- (f) that the application is made jointly by the owner of the #building# and the operators of such eating or drinking establishment.

The Board shall prescribe appropriate controls to minimize adverse effects on the character of the surrounding area, including, but not limited to, location of entrances and operable windows, provision of sound-lock vestibules, specification of acoustical insulation, maximum size of establishment, kinds of amplification of musical instruments

or voices, shielding of flood lights, adequate screening, curb

Any violation of the terms of a special permit may be grounds for its revocation.

- \* In C4 Districts where such #use# is within 100 feet from a #Residence District# boundary
- \*\* In C6-4 Districts mapped within that portion of Community District 5, Manhattan, bounded by West 22nd Street, a line 100 feet west of Fifth Avenue, a line midway between West 16th Street and West 17th Street, and a line 100 feet east of Sixth Avenue

## Article VIII - Special Purpose Districts

#### <u>Chapter 8</u> <u>Special Hudson Square District</u>

#### 88-00 GENERAL PURPOSES

The Special Hudson Square District established in this Resolution is designed to promote and protect public health, safety and general welfare. These general goals include, among others, the following specific purposes:

- (a) support the growth of a mixed residential, commercial and industrial neighborhood by permitting expansion and new development of residential, commercial and community facility uses while promoting the retention of commercial uses and light manufacturing uses;
- (b) recognize and enhance the vitality and character of the neighborhood for workers and residents;
- (c) encourage the development of buildings compatible with existing development;
- (d) regulate conversion of buildings while preserving continued manufacturing or commercial use;
- (e) encourage the development of affordable housing;
- (f) promote the opportunity for workers to live in the vicinity of their work;
- (g) retain jobs within New York City; and
- (h) promote the most desirable use of land in accordance with a well-considered plan and thus conserve the value of land and buildings, and thereby protect City tax revenues.

#### 88-01 Definitions

Definitions specifically applicable to this Chapter are set forth in this Section. The definitions of other defined terms are set forth in Section 12-10 (DEFINITIONS).

Qualifying building

For the purposes of this Chapter, a "qualifying #building#" shall be any #building# that contained at least 70,000 square feet of #floor area# on (date of referral).

#### 88-02 General Provisions

In harmony with the general purposes and intent of this Resolution and the general purposes of the #Special Hudson Square District#, the provisions of this Chapter shall apply within the #Special Hudson Square District#. The regulations of all other Chapters of this Resolution are applicable, except as superseded, supplemented or modified by the provisions of this Chapter. In the event of a conflict between the provisions of this Chapter and other regulations of this Resolution, the provisions of this Chapter shall control.

#### 88-03 District Plan and Maps

The regulations of this Chapter are designed to implement the #Special Hudson Square District# Plan.

The District Plan includes the following map in the Appendix to this Chapter:

 $\underline{Map\ 1} \quad \underline{Special\ Hudson\ Square\ District\ and\ Subdistricts}$ 

This map is hereby incorporated and made part of this Resolution for the purpose of specifying locations where the special regulations and requirements set forth in this Chapter apply.

#### 88-04 Subdistricts

In order to carry out the purposes and provisions of this Chapter, two subdistricts are established as follows:

## $\underline{Subdistrict\ A}$

Subdistrict B.

The Subdistricts are specified on Map 1 (Special Hudson Square District and Subdistricts) in the Appendix to this Chapter.

#### 8-05

### Applicability of District Regulations

#### 88-051

### Applicability of Article I, Chapter 5

The conversion to #dwelling units# of non-#residential buildings# erected prior to January 1, 1977, or portions thereof, shall be permitted subject to Sections 15-11 (Bulk Regulations), 15-12 (Open Space Equivalent) and 15-30 (Minor Modifications), paragraph (b), except as superseded or modified by the provisions of this Chapter.

#### 88-10 SUPPLEMENTAL USE REGULATIONS

All permitted #uses# in the underlying districts, as set forth in Section 42-10 (USES PERMITTED AS-OF-RIGHT), shall comply with the provisions set forth in this Section, inclusive.

#### 88-11 Residential Use

#Residential use# shall be permitted in accordance with the provisions of this Section.

(a) Residential use as-of-right

#Residential use# shall be permitted as-of-right on any #zoning lot# that, on (date of referral), was not occupied by a qualifying #building#. As a condition to receiving a building permit, such absence of a qualifying #building# on the #zoning lot# must be demonstrated to the satisfaction of the Department of Buildings.

(b) Residential use by certification

#Residential use# shall be permitted on a #zoning lot# that, on (date of referral), was occupied by one or more qualifying #buildings#, only upon certification by the Chairperson of the City Planning Commission that the #zoning lot#, as it existed on (date of referral), will contain at least the amount of non-#residential floor area# that existed within such qualifying #buildings# on the zoning lot on (date of referral), subject to the following:

- (1) non-#residential floor area# that is preserved within existing non-qualifying #buildings# on the #zoning lot# through restrictive declaration may count toward meeting the requirements of this certification; and
- (2) #floor area# from #community facility
  uses# with sleeping accommodations shall
  not count toward meeting the
  requirements of this certification.

However, non-#residential floor area# converted to #residential# vertical circulation space and lobby space need not be replaced as non-#residential floor area#.

A restrictive declaration acceptable to the Department of City Planning shall be executed and recorded, binding the owners, successors and assigns to maintain the amount of non-#residential floor area# that existed within such qualifying #buildings# on (date of referral) on the #zoning lot#. Such restrictive declaration shall be recorded in the Office of the City Register. A copy of such declaration shall be provided to the Department of Buildings upon application for any building permit related to a change in #use# from non-#residential# to #residential#, or for any #development# containing #residences#.

#### 88-12 Community Facility Use

The #community facility use# regulations applicable in M1 Districts shall not apply in the #Special Hudson Square District#. In lieu thereof, all #community facility uses# listed in Use Groups 3 and 4 shall be permitted, except that #community facilities# with sleeping accommodations shall only be permitted in accordance with paragraphs (a) or (b) of this Section, as applicable.

- (a) #Community facilities# with sleeping accommodations shall be permitted as-of-right on any #zoning lot# that, on (date of referral), was not occupied by a qualifying #building#. As a condition to receiving a building permit, such absence of a qualifying #building# on the #zoning lot# shall be demonstrated to the satisfaction of the Department of Buildings.
- (b) #Community facilities# with sleeping accommodations shall be permitted on a #zoning lot# that, on (date of referral), was occupied by one or more qualifying #buildings#, only upon certification by the Chairperson of the City Planning Commission that the #zoning lot# will contain at least the amount of non-#residential floor area# that existed within qualifying #buildings# on the zoning lot on (date of referral), subject to the following:
  - (1) non-#residential floor area# that is preserved within existing non-qualifying #buildings# on the #zoning lot# through restrictive declaration may count toward meeting the requirements of this certification; and
  - (2) #floor area# from #community facility
    uses# with sleeping accommodations shall
    not count toward meeting the
    requirements of this certification.

However, non-#residential floor area# converted to vertical circulation and lobby space associated with a #community facility# with sleeping accommodations need not be replaced as non-#residential floor area#.

A restrictive declaration acceptable to the Department of City Planning shall be executed and recorded, binding the owners, successors and assigns to maintain the amount of non-#residential floor area# that existed within such qualifying #buildings# on (date of referral) on the #zoning lot#. Such restrictive declaration shall be recorded in the Office of the City Register. A copy of such declaration shall be provided to the Department of Buildings upon application for any building permit related to a change in #use# from non-#residential# to #community facility uses# with sleeping accommodations, or for any #development# containing #community facility uses# with sleeping accommodations.

(c) Ground floor #community facility uses# shall be subject to the streetscape provisions set forth in Section 88-131 (Streetscape Provisions).

#### 88-13 Commercial Use

The #commercial use# regulations applicable in M1 Districts shall apply in the #Special Hudson Square District#, except that:

- (a) food stores, including supermarkets, grocery stores, or delicatessen stores, shall not be limited as to the size of the establishment;
- (b) #uses# listed in Use Group 6A, other than food stores, Use Groups 6C, pursuant to Section 42-13, 6E, 10 and 12B, shall be limited to 10,000 square feet of #floor area# at the ground floor level, per establishment. Portions of such establishments located above or below ground floor level shall not be limited in size;
- (c) ground floor #commercial uses# shall be subject to special streetscape provisions set forth in Section 88-131 (Streetscape provisions);
- (d) #commercial uses# permitted in M1 Districts shall be subject to the modifications set forth in Section 123-22 (Modification of Use Groups 16, 17 and 18), inclusive:
- (e) #transient hotels# shall be allowed, except that:
  - (1) #development# or #enlargement# of
    #transient hotels# with greater than 100
    sleeping units on #zoning lots# where
    #residential use# is permitted as-of-right,
    in accordance with paragraph (a) of
    Section 88-11, shall only be allowed upon
    certification by the Chairperson of the
    City Planning Commission to the
    Commissioner of Buildings that the
    "residential development goal" has been
    met for the #Special Hudson Square
    District# as set forth in this paragraph,
    (e)(1), or,
  - (2) where such "residential development goal" has not been met, by special permit pursuant to Section 88-132 (Special permit for large transient hotels):

Residential Development Goal

The residential development goal shall be met when at least 2,255 #dwelling units#, permitted pursuant to the provisions of Section 88-11 (Residential Use), within the #Special Hudson Square District# have received temporary or final certificates of occupancy subsequent to [date of enactment].

- (3) A change of #use# within a qualifying
  #building# to a #transient hotel# with
  greater than 100 sleeping units shall only
  be allowed by special permit, pursuant to
  Section 88-132;
- (f) eating or drinking establishments with entertainment and a capacity of more than 200 persons, or establishments of any capacity with dancing, are permitted only by special permit of the Board of Standards and Appeals, pursuant to Section 73-244.

#### 88-131 Streetscape provisions

For #zoning lots# with #street# frontage of 50 feet or more, the location of certain #uses# shall be subject to the following #use# requirements:

- (a) For #uses# located on the ground floor or within five feet of #curb level#, limited to Use Groups 6A, 6C, 7B, 8A, 8B, 9A, 10A, 12A and 12B, shall have a depth of at least 30 feet from the #building wall# facing the #street# and shall extend along a minimum of 50 percent of the width of the #street# frontage of the #zoning lot#.
- (b) The remainder of the #street# frontage of the #zoning lot# may be occupied by any permitted #uses#, lobbies or entrances to parking spaces, except that lobbies shall be limited to a total width

of 40 feet per #street# frontage. The 30 foot minimum depth requirement shall not apply where a reduction in such depth is necessary in order to accommodate a #residential lobby# or vertical circulation core.

(c) In Subdistrict A, for portions of a #building#
bounding a #public park#, the ground floor #use#
requirements of paragraph (a) of this Section shall
apply to 100 percent of the width of the #street#
frontage of the #zoning lot#, and #residential#
lobbies and #schools# shall be permitted #uses# on
the ground floor for purposes of compliance with
paragraph (a) of this Section.

For #zoning lots# with #street frontage# of less than 50 feet, no special ground floor #use# requirements shall apply.

Enclosed parking spaces, or parking spaces covered by a #building#, including such spaces #accessory# to #residences#, shall be permitted to occupy the ground floor provided they are located beyond 30 feet from the #building wall# facing the #street#.

Any ground floor #street wall# of a #development# or #enlargement# that contains #uses# listed in Use Groups 1 through 15, not including #dwelling units#, shall be glazed with transparent materials which may include #show windows#, transom windows or glazed portions of doors, provided such transparent materials have a minimum width of two feet. Such transparency shall occupy at least 50 percent of the surface area of each such ground floor #street wall# between a height of two feet, and 12 feet or the height of the ground floor ceiling, whichever is higher, as measured from the adjoining sidewalk. The lowest level of any transparency that is provided to satisfy the requirements of this Section shall not be higher than four feet above the #curb level#, with the exception of transom windows. In addition, the maximum width of a portion of the ground floor level #street wall# without transparency shall not exceed ten feet. However, where an entrance to a parking facility is provided, the requirements of this Section shall not apply to that portion of the ground floor #street wall# occupied by such an entrance.

#### 88-132 Special permit for large transient hotels

(a) Developments or enlargements

In the #Special Hudson Square District#, prior to the "residential development goal" set forth in paragraph (f) of Section 88-13 (Commercial Use) having been achieved, the City Planning Commission may permit #developments# or #enlargements# of #transient hotels# with greater than 100 sleeping units on #zoning lots# where #residential use# is permitted as-of-right, in accordance with paragraph (a) of Section 88-11 (Residential Use), provided the Commission finds that:

- (1) sufficient development sites are available in the area to meet the "residential development goal"; or
- (2) a harmonious mix of #residential# and non-#residential uses# has been established in the surrounding area, and such #transient hotel# resulting from a #development# or #enlargement# is consistent with the character of such surrounding area.
- (b) Changes of use

In the #Special Hudson Square District#, the City Planning Commission may permit the change of #use# of #floor area# within qualifying #buildings# to a Use Group 5 #transient hotel# with greater than 100 sleeping units provided that, at minimum, the amount of #floor area# changed to such #transient hotel# is:

- (1) preserved for Use Group 6B office #use#
  within a qualifying #building# located
  within the #Special Hudson Square
  District#, or
- created for Use Group 6B office #use#
  within a #building developed# after (date
  of referral), or within the #enlarged#
  portion of a #building#, where such
  #enlargement# was constructed within
  one year of the date an application
  pursuant to this Section is filed with the
  Department of City Planning (DCP). Such
  #developed# or #enlarged buildings# may
  be located anywhere within the #Special
  Hudson Square District#, and shall have
  either temporary or final certificates of
  occupancy for Use Group 6B office #use#.

In order to permit such change of #use#, the Commission shall find that the proposed #transient hotel# is so located as not to impair the essential character, or the future use or development, of the surrounding area.

A restrictive declaration acceptable to the DCP shall be executed and recorded, binding the owners, successors and assigns to preserve an amount of Use Group 6B office #use# within a qualifying #building#, or created within a #development# or #enlargement#, as applicable. Such restrictive

declaration shall be recorded in the Office of the City Register. A copy of such declaration shall be provided to the Department of Buildings upon application for any building permit related to a change in #use# from Use Group 6B office #use# to any other #use#.

The Commission may prescribe additional conditions and safeguards to minimize adverse effects on the character of the surrounding area.

#### 88-14 Manufacturing Use

In the #Special Hudson Square District#, #manufacturing uses# permitted in M1 Districts shall be subject to the modifications set forth in Section 123-22 (Modification of Use Groups 16, 17 and 18), inclusive.

#### 88-20 SIGN REGULATIONS

In the #Special Hudson Square District#, #signs# are subject to the regulations applicable in C6-4 Districts, as set forth in Section 32-60, inclusive.

#### 88-30 SPECIAL BULK REGULATIONS

Except as modified in this Chapter, the following bulk regulations shall apply:

- (a) For #developments#, #enlargements#, or changes of
  #use# containing #residences#, the #bulk#
  regulations of an R10 District, as set forth in
  Article II, Chapter 3 (Bulk Regulations for
  Residential Buildings in Residence Districts) shall
  apply:
- (b) For #developments#, #enlargements#, or changes of #use# containing #manufacturing#, #commercial# or #community facility uses#, the #bulk# regulations set forth in Article IV, Chapter 3 (Bulk Regulations), shall apply.

For the purposes of applying the regulations of this Section, Greenwich Street shall be a #wide street#.

#### 88-31 Floor Area Regulations

Except in Subdistricts A and B, the maximum #floor area# ratio for #zoning lots# that do not contain #residences# shall be 10.0; no #floor area# bonuses shall apply.

The maximum base #floor area ratio# for #zoning lots# that contain #residences# shall be 9.0 plus an amount equal to 0.25 times the non-#residential floor area ratio# provided on the #zoning lot#, provided that such base #floor area ratio# does not exceed 10.0. Such #floor area ratio# may be increased to a maximum of 12.0 only as set forth in Section 88-32 (Inclusionary Housing).

#### 88-311 Special floor area regulations in Subdistrict A

For #zoning lots# in Subdistrict A that do not contain #residences#, the maximum #floor area# ratio shall be 10.0; no #floor area# bonuses shall apply.

For #zoning lots# in Subdistrict A containing #residences#, the maximum #floor area ratio# shall be 9.0 plus an amount equal to 0.25 times the non-#residential floor area ratio# provided on the #zoning lot#, provided that such base #floor area ratio# does not exceed 10.0.

Any floor space designated for #use# as a #school# shall be exempted from the definition of #floor area# for the purposes of calculating the permitted #floor area ratio# for #community facility uses# and the total maximum #floor area ratio# of the #zoning lot#, provided that such school is either:

- (a) a public school, subject to the jurisdiction of the
  New York City Department of Education, pursuant
  to an agreement accepted by the School
  Construction Authority; or
- (b) a charter school, subject to the New York State
  Education Law, pursuant to an agreement with a
  charter school organization.

#### 88-312 Special floor area regulations in Subdistrict B

The maximum #floor area ratios# in Subdistrict B shall be as set forth in the following table:

#Residential Use# 5.4<sup>1</sup>
#Community Facility Use# 6.5
#Commercial Use# 6.0

1 May be increased to a maximum of 7.2 only as set forth in Section 88-32 (Inclusionary Housing)

<u>6.0</u>

#### 88-32 Inclusionary Housing

#Manufacturing Use#

The #Special Hudson Square District#, except Subdistrict A, shall be an #Inclusionary Housing designated area#, and the provisions of Section 23-90 (INCLUSIONARY HOUSING) applicable to R10 Districts shall apply, except that within Subdistrict B, the provisions of Section 23-90 applicable to R8 Districts shall apply.

#### 88-33 Height and Setback

In the #Special Hudson Square District#, the height and setback regulations of the underlying districts shall not apply. In lieu thereof, the provisions of this Section shall apply to all #buildings#.

#### (a) Rooftop regulations

#### (1) Permitted obstructions

The provisions of Section 33-42 shall apply to all #buildings#, except that elevator or stair bulkheads, roof water tanks, cooling towers or other mechanical equipment (including enclosures), may penetrate a maximum height limit, provided that either the product, in square feet, of the #aggregate width of street walls# of such obstructions facing each #street# frontage, times their average height, in feet, shall not exceed a figure equal to eight times the width, in feet, of the #street wall# of the #building# facing such frontage; or that the #lot coverage# of all such obstructions does not exceed 20 percent of the #lot coverage# of the #building#, and the height of all such obstructions does not exceed 40 feet.

In addition, dormers may penetrate a maximum base height provided that on any #street# frontage, the aggregate width of all dormers at the maximum base height does not exceed 60 percent of the length of the #street wall# of the highest #story# entirely below the maximum base height. For each foot of height above the maximum base height, the aggregate width of all such dormers shall be decreased by one percent of the #street wall# width of the highest #story# entirely below the maximum base height.

(2) Screening requirements for mechanical equipment

For all #developments#, #enlargements# and #conversions# of non-#residential floor area# to #residences#, all mechanical equipment located on any roof of a #building or other structure# shall be fully screened on all sides. However, no such screening requirements shall apply to water tanks.

## (b) Height and setback

## (1) #Street wall# location

On #wide streets#, and on #narrow streets# within 50 feet of their intersection with a #wide street#, the #street wall# shall be located on the #street line# and  $\underline{extend\ along\ the\ entire\ \#street\#\ frontage}$ of the #zoning lot# up to the minimum base height or the height of the #building#, whichever is less. On #narrow streets# beyond 50 feet of their intersection with a #wide street#, the #street wall# shall be located on the #street line#. For the purposes of this paragraph, (b), portions of #street walls# located up to 18 inches from a #street <u>line# shall be considered to be located on</u> the #street line# where a vertical element of such #street wall# is located on the #street line# and rises without setback from ground level to the top of the second #story# at intervals of at least once every 15 feet in plan and, above the level of the second #story#, where a vertical element rises without setback to the applicable minimum base height at an interval of at least once every 30 feet in plan.

On the ground floor, recesses shall be permitted where required to provide access to the #building#, provided such recesses do not exceed three feet in depth as measured from the #street line#.

Above the level of the ground floor, recesses shall be permitted beyond 20 feet of an adjacent #building# and beyond 30 feet of the intersection of two #street lines#, as follows:

## (i) Along #wide streets#

Recesses shall be provided at the level of each #story# entirely above a height of 60 feet, up to the maximum base height of the #building#. Such recesses shall have a minimum depth of five feet and a width between 10 and 40 percent of the #aggregate width of street wall# of the #building# at the level of any #story#.

(ii) Along #narrow streets#

Above the level of the second #story#, recesses in #street

walls# deeper than 18 inches shall be permitted. Such recesses may not exceed 30 percent of the #aggregate width of street wall# of the #building# at the level of any #story.

#### (2) Base height

On #wide streets#, and on #narrow streets# within 50 feet of their intersection with a #wide street#, the #street wall# of a #building# shall rise without setback to a minimum base height of 125 feet and a maximum base height of 150 feet.

On #narrow streets#, beyond 50 feet of their intersection with a #wide street#, the #street wall# of a #building# shall rise without setback to a minimum base height of 60 feet, or the height of the #building#, whichever is less, up to a maximum base height of 125 feet.

As an alternative, the minimum and maximum base heights applicable to a #wide street# may apply along a #narrow street# to a distance of 100 feet from its intersection with a #wide street#.

## (3) Required setbacks and maximum #building# heights

### (i) Along #wide streets#

The provisions of this paragraph, (b)(3)(i), shall apply to #buildings#, or portions thereof, located on #wide streets#, and on #narrow streets# within 100 feet from their intersection with a #wide street#. The portion of such #building# above a height of 150 feet shall be set back from the #street wall# of the #building# at least 10 feet along a #wide street# and at least 15 feet along a #narrow street#, except such dimensions may include the depth of any permitted recesses in the #street wall#. The maximum height of such #buildings# shall be 320 feet. In addition, the gross area of each of either the highest two or three #stories# of such #building# located entirely above a height of 230 feet, shall  $\underline{not\ exceed\ 80\ percent\ of\ the}$ gross area of the #story# directly below such highest two or three #stories#.

## (ii) Along #narrow streets#

The provisions of this paragraph, (b)(3)(ii), shall apply to #buildings#, or portions thereof, located on #narrow streets# beyond 100 feet from their intersection with a #wide street#.

The portion of such #building# above a height of 125 feet shall be set back from the #street wall# of the #building# at least 15 feet, except such dimensions may include the depth of any permitted recesses in the #street wall#.

The maximum height of such #buildings# shall be 185 feet. For #buildings# containing #residences#, no portion of such #building# exceeding a height of 125 feet shall be nearer to a #rear yard line# than ten feet.

## (4) Maximum length of #building wall#

The maximum length of any #story# located entirely above a height of 150 feet shall not exceed 150 feet. Such length shall be measured in plan view by inscribing within a rectangle the outermost walls at the level of each #story# entirely above a level of 150 feet.

## (5) Vertical #enlargements#

- (i) Existing #buildings# may be vertically #enlarged# by up to one #story# or 15 feet without regard to the #street wall# location requirements of paragraphs (b)(1) and (b)(2) of this Section.
- (ii) Existing #buildings# with
  #street walls# that rise without
  setback to a height of at least 80
  feet may be vertically #enlarged#
  in excess of one #story# or 15
  feet without regard to the
  #street wall# location
  requirements of paragraphs
  (b)(1) and (b)(2) of this Section,

provided such #enlarged# portion is located at least 10 feet from a #wide street# and at least 15 feet from a #narrow street#.

#### **88-331**

#### Special height and setback regulations in Subdistrict A

For #zoning lots# in Subdistrict A, the regulations in paragraph (b) of Section 88-33 applicable to #wide streets# shall apply, except where modified or superseded by the regulations of this Section.

- (a) Maximum #building# height
- The maximum height of #buildings# shall be 430 feet.
  (b) Lot coverage

Below a height of 290 feet, #buildings# shall have a minimum #floor area# coverage of at least 30 percent of the #lot area# of the #zoning lot#. Above a height of 290 feet, #buildings# shall have a minimum #floor area# coverage of at least 20 percent of the #lot area# of the #zoning lot#.

(c) Modification of #bulk# regulations for #zoning lots# bounding a #public park#

In the case of a #zoning lot line# #abutting# the boundary of a #public park#, such #zoning lot line# shall be considered to be a #wide street line# for the purposes of applying all #bulk# regulations of this Resolution except for #street wall# regulations. For the purposes of applying #street wall# regulations in the case of a #zoning lot line# #abutting# the boundary of a #public park#, a line no more than 45 feet west of and parallel to the nearest boundary line of the #public park# shall be considered a #wide street line#.

#### (d) #Street wall# location

The #street wall# provisions of this Chapter shall apply, except that, for the portion of a #building# bounding a #public park#, the #street wall# shall be located at the #street line# for at least 50 percent of the frontage bounding the #public park# and shall rise to the minimum base height, but not higher than the maximum base height.

## Special height and setback regulations in Subdistrict B

For #zoning lots# in Subdistrict B, the regulations in paragraph (b) of Section 88-33 shall not apply. In lieu thereof, the height and setback regulations applicable in a C6-2A District shall apply.

## $\frac{88-333}{Courts}$

Those portions of #buildings# that contain #residences# shall be subject to the court provisions applicable in R10 Districts as set forth in Section 23-80 (Court Regulations, Minimum Distance between Windows and Walls or Lot Lines and Open Area Requirements), inclusive.

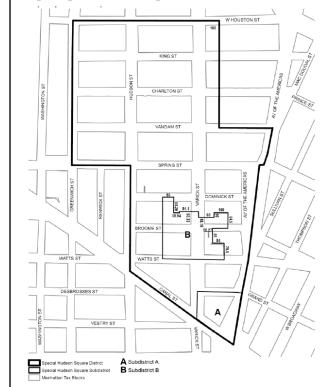
#### 88-40 YARD REGULATIONS

In the #Special Hudson Square District#, the yard provisions applicable in C6 Districts shall apply.

## 88-50 PARKING AND LOADING REGULATIONS AND CURB CUT LOCATIONS

In the #Special Hudson Square District#, the parking regulations applicable in C6-4 Districts, as set forth in Article III, Chapter 6, and as modified, pursuant to Article I, Chapter 3 (Comprehensive Off-Street Parking Regulations in Community Districts 1,2,3,4,5,6,7 and 8 in the Borough of Manhattan and a Portion of Community Districts 1 and 2 in the Borough of Queens) shall apply.

## Appendix A Map 1 - Special Hudson Square District and Subdistricts



## APPENDIX F **Inclusionary Housing Designated Areas**

The boundaries of #Inclusionary Housing designated areas# are shown on the maps listed in this Appendix F. The #Residence Districts# listed for such areas shall include #Commercial Districts# where #residential buildings# or the #residential# portion of #mixed buildings# are governed by the #bulk# regulations of such #Residence Districts#. Where #Inclusionary Housing designated areas# are mapped in #Commercial Districts#, the residential district equivalent has instead been specified for each map.

Inclusionary Housing Designated Areas

#### by Zoning Map

Zoning Map	<b>Community District</b>	Maps of Inclusionary
		Housing Designated Areas

* * *	* * *	* * *
9b	Queens CD 2	Map 1
9d	Queens CD 2	Map 1, Map 2
12a	Manhattan CD 1	Map 1
<u>12a</u>	Manhattan CD 2	<u>Map 1</u>
12c	Manhattan CD 3	Map 1
12c	Brooklyn CD 1	Map 1, Map 2
* * *	* * *	* * *

Manhattan

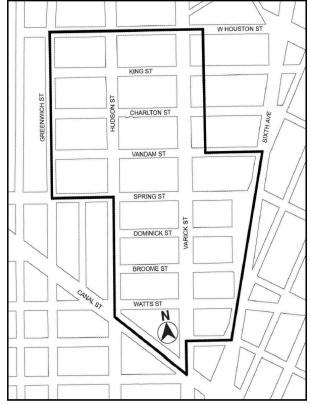
Manhattan Community District 1

Manhattan Community District 2

In the M1-6 Districts within the areas shown on the following <u>Map 1:</u>

<u>Map 1</u>

#### #Special Hudson Square District# - see Section 88-32 Portion of Community District 2, Manhattan



## No. 4

#### N 120381 (A) ZRM IN THE MATTER OF an application submitted by The Rector, Church-Wardens and Vestrymen of Trinity Church in the City of New York pursuant to Section 201 of the New York City Charter for an amendment of the Zoning Resolution of the City of New York, to add Article VIII Chapter 8, establishing the Special Hudson Square District in Community District 2, Borough of Manhattan and to modify related Sections.

Matter in <u>underline</u> is new, to be added; Matter in strikeout is to be deleted; Matter with # # is defined in Section 12-10; \* indicates where unchanged text appears in the Zoning Resolution

#### Article 1 **General Provisions**

#### Chapter 1 Title, Establishment of Controls and Interpretation of Regulations

## 11-12

## **Establishment of Districts**

Establishment of the Special Hillsides Preservation District

In order to carry out the special purposes of this Resolution as set forth in Article XI, Chapter 9, the #Special Hillsides Preservation District# is hereby established.

Establishment of the Special Hudson Square District

In order to carry out the special purposes of this Resolution as set forth in Article VIII, Chapter 8, the #Special Hudson Square District# is hereby established.

Establishment of the Special Hudson Yards District

In order to carry out the special purposes of this Resolution as set forth in Article IX, Chapter 3, the #Special Hudson Yards District# is hereby established.

#### \* Chapter 2

## Construction of Language and Definitions

## 12-10

### **Definitions**

Special Hillsides Preservation District (2/2/11)

The "Special Hillsides Preservation District" is a Special Purpose District mapped in Staten Island designated by the letters "HS" in which special regulations set forth in Article XI, Chapter 9, apply.

Special Hudson Square District

The #Special Hudson Square District# is a Special Purpose District designated by the letters "HSQ", in which special regulations set forth in Article VIII, Chapter 8, apply.

Special Hudson Yards District (2/2/11)

The "Special Hudson Yards District" is a Special Purpose District designated by the letters "HY" in which special regulations set forth in Article IX, Chapter 3, apply.

## **Article VII - Administration**

#### Chapter 3 - Special Permits by the Board of Standards and Appeals

#### 73-244

In C2, C3, C4\*, C6-4\*\*, M1-5A, M1-5B, M1-5M and M1-6M Districts, the Special Hudson Square District and the Special Tribeca Mixed Use District

In C2, C3, C4\*, C6-4\*\*, M1-5A, M1-5B, M1-5M and M1-6M Districts, the Special Hudson Square District and the #Special Tribeca Mixed Use District#, the Board of Standards and Appeals may permit eating or drinking establishments with entertainment and a capacity of more than 200 persons or establishments of any capacity with dancing, for a term not to exceed three years, provided that the following findings are made:

- that a minimum of four square feet of waiting area within the #zoning lot# shall be provided for each person permitted under the occupant capacity as determined by the New York City Building Code. The required waiting area shall be in an enclosed lobby and shall not include space occupied by stairs, corridors or restrooms. A plan shall be provided to the Board to ensure that the operation of the establishment will not result in the gathering of crowds or the formation of lines on the #street#;
- (b) that the entrance to such #use# shall be a minimum of 100 feet from the nearest #Residence District# boundary;
- that such #use# will not cause undue vehicular or (c) pedestrian congestion in local #streets#;
- (d) that such #use# will not impair the character or the future use or development of the surrounding residential or mixed use neighborhoods;
- (e) that such #use# will not cause the sound level in any affected conforming #residential use#, #joint living-work quarters for artists# or #loft dwelling# to exceed the limits set forth in any applicable provision of the New York City Noise Control Code;
- that the application is made jointly by the owner of the #building# and the operators of such eating or drinking establishment.

The Board shall prescribe appropriate controls to minimize adverse effects on the character of the surrounding area, including, but not limited to, location of entrances and operable windows, provision of sound-lock vestibules, specification of acoustical insulation, maximum size of establishment, kinds of amplification of musical instruments or voices, shielding of flood lights, adequate screening, curb cuts or parking.

Any violation of the terms of a special permit may be grounds for its revocation.

- In C4 Districts where such #use# is within 100 feet from a #Residence District# boundary
- \*\* In C6-4 Districts mapped within that portion of Community District 5, Manhattan, bounded by West 22nd Street, a line 100 feet west of Fifth Avenue, a line midway between West 16th Street and West 17th Street, and a line 100 feet east of Sixth Avenue

## **Article VIII - Special Purpose Districts**

**Chapter 8** 

## Special Hudson Square District

## **GENERAL PURPOSES**

The Special Hudson Square District established in this Resolution is designed to promote and protect public health, safety and general welfare. These general goals include, among others, the following specific purposes:

- support the growth of a mixed residential, (a) commercial and industrial neighborhood by permitting expansion and new development of residential, commercial and community facility uses while promoting the retention of commercial uses and light manufacturing uses;
- recognize and enhance the vitality and character of <u>(b)</u> the neighborhood for workers and residents;
- (c) encourage the development of buildings compatible with existing development;
- regulate conversion of buildings while preserving <u>(d)</u> continued manufacturing or commercial use;
- encourage the development of affordable housing; <u>(e)</u>
- <u>(f)</u> promote the opportunity for workers to live in the vicinity of their work;
- (g) retain jobs within New York City; and
- <u>(h)</u> promote the most desirable use of land in accordance with a well-considered plan and thus conserve the value of land and buildings, and thereby protect City tax revenues.

#### 88-01**Definitions**

<u>Definitions specifically applicable to this Chapter are set</u> forth in this Section. The definitions of other defined terms are set forth in Section 12-10 (DEFINITIONS).

Qualifying building

For the purposes of this Chapter, a "qualifying #building#" shall be any #building# that contained at least 70,000 square feet of #floor area# on (date of referral).

## **General Provisions**

In harmony with the general purposes and intent of this Resolution and the general purposes of the #Special Hudson Square District#, the provisions of this Chapter shall apply within the #Special Hudson Square District#. The regulations of all other Chapters of this Resolution are applicable, except as superseded, supplemented or modified by the provisions of this Chapter. In the event of a conflict between the provisions of this Chapter and other regulations of this Resolution, the provisions of this Chapter shall control.

## 88-03

## **District Plan and Maps**

The regulations of this Chapter are designed to implement the #Special Hudson Square District# Plan.

The District Plan includes the following map in the Appendix to this Chapter:

Map 1 Special Hudson Square District and Subdistrict

This map is hereby incorporated and made part of this Resolution for the purpose of specifying locations where the special regulations and requirements set forth in this Chapter apply.

#### 88-04 **Subdistricts**

In order to carry out the purposes and provisions of this Chapter, the following subdistrict is established:

## $\underline{Subdistrict\ A}$

The Subdistrict is specified on Map 1 (Special Hudson Square District and Subdistrict) in the Appendix to this Chapter.

## **Applicability of District Regulations**

## 88-051

## **Applicability of Article I, Chapter 5**

The conversion to #dwelling units# of non-#residential buildings# erected prior to January 1, 1977, or portions thereof, shall be permitted subject to Sections 15-11 (Bulk Regulations), 15-12 (Open Space Equivalent) and 15-30 (Minor Modifications), paragraph (b), except as superseded or modified by the provisions of this Chapter.

## SUPPLEMENTAL USE REGULATIONS

All permitted #uses# in the underlying districts, as set forth in Section 42-10 (USES PERMITTED AS-OF-RIGHT), shall comply with the provisions set forth in this Section, inclusive.

## 88-11

## Residential Use

#Residential use# shall be permitted in accordance with the provisions of this Section.

Residential use as-of-right

#Residential use# shall be permitted as-of-right on any #zoning lot# that, on (date of referral), was not occupied by a qualifying #building#. As a condition to receiving a building permit, such absence of a qualifying #building# on the #zoning lot# must be demonstrated to the satisfaction of the Department of Buildings.

#### (b) Residential use by certification

#Residential use# shall be permitted on a #zoning lot# that, on (date of referral), was occupied by one or more qualifying #buildings#, only upon certification by the Chairperson of the City Planning Commission that the #zoning lot#, as it existed on (date of referral), will contain at least the amount of non-#residential floor area# that existed within such qualifying #buildings# on the zoning lot on (date of referral), subject to the following:

- (1) non-#residential floor area# that is preserved within existing non-qualifying #buildings# on the #zoning lot# through restrictive declaration may count toward meeting the requirements of this certification; and
- (2) #floor area# from #community facility
  uses# with sleeping accommodations shall
  not count toward meeting the
  requirements of this certification.

However, non-#residential floor area# converted to #residential# vertical circulation space and lobby space need not be replaced as non-#residential floor area#

A restrictive declaration acceptable to the Department of City Planning shall be executed and recorded, binding the owners, successors and assigns to maintain the amount of non-#residential floor area# that existed within such qualifying #buildings# on (date of referral) on the #zoning lot#. Such restrictive declaration shall be recorded in the Office of the City Register. A copy of such declaration shall be provided to the Department of Buildings upon application for any building permit related to a change in #use# from non-#residential# to #residential#, or for any #development# containing #residences#.

#### 88-12 Community Facility Use

The #community facility use# regulations applicable in M1 Districts shall not apply in the #Special Hudson Square District#. In lieu thereof, all #community facility uses# listed in Use Groups 3 and 4 shall be permitted, except that #community facilities# with sleeping accommodations shall only be permitted in accordance with paragraphs (a) or (b) of this Section, as applicable.

- (a) #Community facilities# with sleeping
  accommodations shall be permitted as-of-right on
  any #zoning lot# that, on (date of referral), was not
  occupied by a qualifying #building#. As a condition
  to receiving a building permit, such absence of a
  qualifying #building# on the #zoning lot# shall be
  demonstrated to the satisfaction of the Department
  of Buildings.
- (b) #Community facilities# with sleeping
  accommodations shall be permitted on a #zoning
  lot# that, on (date of referral), was occupied by one
  or more qualifying #buildings#, only upon
  certification by the Chairperson of the City
  Planning Commission that the #zoning lot# will
  contain at least the amount of non-#residential
  floor area# that existed within qualifying
  #buildings# on the zoning lot on (date of referral),
  subject to the following:
  - (1) non-#residential floor area# that is preserved within existing non-qualifying #buildings# on the #zoning lot# through restrictive declaration may count toward meeting the requirements of this certification; and
  - (2) #floor area# from #community facility
    uses# with sleeping accommodations shall
    not count toward meeting the
    requirements of this certification.

However, non-#residential floor area# converted to vertical circulation and lobby space associated with a #community facility# with sleeping accommodations need not be replaced as non-#residential floor area#.

A restrictive declaration acceptable to the Department of City Planning shall be executed and recorded, binding the owners, successors and assigns to maintain the amount of non-#residential floor area# that existed within such qualifying #buildings# on (date of referral) on the #zoning lot#. Such restrictive declaration shall be recorded in the Office of the City Register. A copy of such declaration shall be provided to the Department of Buildings upon application for any building permit related to a change in #use# from non-#residential# to #community facility uses# with sleeping accommodations, or for any #development# containing #community facility uses# with sleeping accommodations.

Ground floor #community facility uses# shall be subject to the streetscape provisions set forth in Section 88-131 (Streetscape Provisions).

(c)

#### 88-13 Commercial Use

The #commercial use# regulations applicable in M1 Districts shall apply in the #Special Hudson Square District#, except that:

- (a) food stores, including supermarkets, grocery stores, or delicatessen stores, shall not be limited as to the size of the establishment;
- (b) #uses# listed in Use Group 6A, other than food stores, Use Groups 6C, pursuant to Section 42-13, 6E, 10 and 12B, shall be limited to 10,000 square feet of #floor area# at the ground floor level, per establishment. Portions of such establishments located above or below ground floor level shall not be limited in size;
- (c) ground floor #commercial uses# shall be subject to special streetscape provisions set forth in Section 88-131 (Streetscape provisions);
- (d) #commercial uses# permitted in M1 Districts shall be subject to the modifications set forth in Section 123-22 (Modification of Use Groups 16, 17 and 18), inclusive;
- (e) #transient hotels# shall be allowed, except that:
  - (4)#development# or #enlargement# of #transient hotels# with greater than 100 sleeping units on #zoning lots# where #residential use# is permitted as-of-right, in accordance with paragraph (a) of Section 88-11, shall only be allowed upon certification by the Chairperson of the City Planning Commission to the Commissioner of Buildings that the "residential development goal" has been  $\underline{met\ for\ the\ \#Special\ Hudson\ Square}$ District# as set forth in this paragraph, (e)(1), or, where such "residential development goal" has not been met, by special permit pursuant to Section 88-132 (Special permit for large transient hotels):

### Residential Development Goal

The residential development goal shall be met when at least 2,255 #dwelling units#, permitted pursuant to the provisions of Section 88-11 (Residential Use), within the #Special Hudson Square District# have received temporary or final certificates of occupancy subsequent to [date of enactment].

- (5) A change of #use# within a qualifying #building# to a #transient hotel# with greater than 100 sleeping units shall only be allowed by special permit, pursuant to Section 88-132;
- (f) eating or drinking establishments with entertainment and a capacity of more than 200 persons, or establishments of any capacity with dancing, are permitted only by special permit of the Board of Standards and Appeals, pursuant to Section 73-244.

#### 88-131 Streetscape provisions

For #zoning lots# with #street# frontage of 50 feet or more, the location of certain #uses# shall be subject to the following #use# requirements:

- (d) For #uses# located on the ground floor or within five feet of #curb level#, limited to Use Groups 6A, 6C, 7B, 8A, 8B, 9A, 10A, 12A and 12B, shall have a depth of at least 30 feet from the #building wall# facing the #street# and shall extend along a minimum of 50 percent of the width of the #street# frontage of the #zoning lot#.
- (e) The remainder of the #street# frontage of the #zoning lot# may be occupied by any permitted #uses#, lobbies or entrances to parking spaces, except that lobbies shall be limited to a total width of 40 feet per #street# frontage. The 30 foot minimum depth requirement shall not apply where a reduction in such depth is necessary in order to accommodate a #residential lobby# or vertical circulation core.
- (f) In Subdistrict A, for portions of a #building#
  bounding a #public park#, the ground floor #use#
  requirements of paragraph (a) of this Section shall
  apply to 100 percent of the width of the #street#
  frontage of the #zoning lot#, and #residential#
  lobbies and #schools# shall be permitted #uses# on
  the ground floor for purposes of compliance with
  paragraph (a) of this Section.

For #zoning lots# with #street frontage# of less than 50 feet, no special ground floor #use# requirements shall apply.

Enclosed parking spaces, or parking spaces covered by a #building#, including such spaces #accessory# to #residences#, shall be permitted to occupy the ground floor provided they are located beyond 30 feet from the #building wall# facing the #street#.

Any ground floor #street wall# of a #development# or #enlargement# that contains #uses# listed in Use Groups 1 through 15, not including #dwelling units#, shall be glazed with transparent materials which may include #show windows#, transom windows or glazed portions of doors, provided such transparent materials have a minimum width of two feet. Such transparency shall occupy at least 50 percent of the surface area of each such ground floor #street wall# between a height of two feet, and 12 feet or the height of the ground floor ceiling, whichever is higher, as measured from the adjoining sidewalk. The lowest level of any transparency that is provided to satisfy the requirements of this Section shall not be higher than four feet above the #curb level#, with the exception of transom windows. In addition, the maximum width of a portion of the ground floor level #street wall# without transparency shall not exceed ten feet. However, where an entrance to a parking facility is provided, the requirements of this Section shall not apply to that portion of the ground floor #street wall# occupied by such an entrance.

#### 88-132 Special permit for large transient hotels

(c) <u>Developments or enlargements</u>

In the #Special Hudson Square District#, prior to the "residential development goal" set forth in paragraph (f) of Section 88-13 (Commercial Use) having been achieved, the City Planning Commission may permit #developments# or #enlargements# of #transient hotels# with greater than 100 sleeping units on #zoning lots# where #residential use# is permitted as-of-right, in accordance with paragraph (a) of Section 88-11 (Residential Use), provided the Commission finds that:

- (1) sufficient development sites are available in the area to meet the "residential development goal"; or
- (2) a harmonious mix of #residential# and non-#residential uses# has been established in the surrounding area, and such #transient hotel# resulting from a #development# or #enlargement# is consistent with the character of such surrounding area.
- (d) Changes of use

In the #Special Hudson Square District#, the City Planning Commission may permit the change of #use# of #floor area# within qualifying #buildings# to a Use Group 5 #transient hotel# with greater than 100 sleeping units provided that, at minimum, the amount of #floor area# changed to such #transient hotel# is:

- (2) preserved for Use Group 6B office #use#
  within a qualifying #building# located
  within the #Special Hudson Square
  District#, or
- created for Use Group 6B office #use#
  within a #building developed# after (date
  of referral), or within the #enlarged#
  portion of a #building#, where such
  #enlargement# was constructed within
  one year of the date an application
  pursuant to this Section is filed with the
  Department of City Planning (DCP). Such
  #developed# or #enlarged buildings# may
  be located anywhere within the #Special
  Hudson Square District#, and shall have
  either temporary or final certificates of
  occupancy for Use Group 6B office #use#.

In order to permit such change of #use#, the Commission shall find that the proposed #transient hotel# is so located as not to impair the essential character, or the future use or development, of the surrounding area.

A restrictive declaration acceptable to the DCP shall be executed and recorded, binding the owners, successors and assigns to preserve an amount of Use Group 6B office #use# within a qualifying #building#, or created within a #development# or #enlargement#, as applicable. Such restrictive declaration shall be recorded in the Office of the City Register. A copy of such declaration shall be provided to the Department of Buildings upon application for any building permit related to a change in #use# from Use Group 6B office #use# to any other #use#.

The Commission may prescribe additional conditions and safeguards to minimize adverse effects on the character of the surrounding area.

#### 88-14 Manufacturing Use

In the #Special Hudson Square District#, #manufacturing uses# permitted in M1 Districts shall be subject to the modifications set forth in Section 123-22 (Modification of Use Groups 16, 17 and 18), inclusive.

## SIGN REGULATIONS

In the #Special Hudson Square District#, #signs# are subject to the regulations applicable in C6-4 Districts, as set forth in Section 32-60, inclusive.

#### 88-30 SPECIAL BULK REGULATIONS

Except as modified in this Chapter, the following bulk regulations shall apply:

c) For #developments#, #enlargements#, or changes of
#use# containing #residences#, the #bulk#
regulations of an R10 District, as set forth in
Article II, Chapter 3 (Bulk Regulations for

Residential Buildings in Residence Districts) shall apply;

(d) For #developments#, #enlargements#, or changes of #use# containing #manufacturing#, #commercial# or #community facility uses#, the #bulk# regulations set forth in Article IV, Chapter 3 (Bulk Regulations), shall apply.

For the purposes of applying the regulations of this Section, Greenwich Street shall be a #wide street#.

#### 88-31 Floor Area Regulations

Except in Subdistrict A, the maximum #floor area# ratio for #zoning lots# that do not contain #residences# shall be 10.0; no #floor area# bonuses shall apply.

The maximum base #floor area ratio# for #zoning lots# that contain #residences# shall be 9.0 plus an amount equal to 0.25 times the non-#residential floor area ratio# provided on the #zoning lot#, provided that such base #floor area ratio# does not exceed 10.0. Such #floor area ratio# may be increased to a maximum of 12.0 only as set forth in Section 88-32 (Inclusionary Housing).

#### 88-311 Special floor area regulations in Subdistrict A

For #zoning lots# in Subdistrict A that do not contain #residences#, the maximum #floor area# ratio shall be 10.0; no #floor area# bonuses shall apply.

For #zoning lots# in Subdistrict A containing #residences#, the maximum #floor area ratio# shall be 9.0 plus an amount equal to 0.25 times the non-#residential floor area ratio# provided on the #zoning lot#, provided that such base #floor area ratio# does not exceed 10.0.

Any floor space designated for #use# as a #school# shall be exempted from the definition of #floor area# for the purposes of calculating the permitted #floor area ratio# for #community facility uses# and the total maximum #floor area ratio# of the #zoning lot#, provided that such school is either:

- (a) a public school, subject to the jurisdiction of the
  New York City Department of Education, pursuant
  to an agreement accepted by the School
  Construction Authority; or
- (b) a charter school, subject to the New York State
  Education Law, pursuant to an agreement with a
  charter school organization.

#### 88-32 Inclusionary Housing

The #Special Hudson Square District#, except Subdistrict A, shall be an #Inclusionary Housing designated area#, and the provisions of Section 23-90 (INCLUSIONARY HOUSING) applicable to R10 Districts shall apply.

#### 88-33 Height and Setback

In the #Special Hudson Square District#, the height and setback regulations of the underlying districts shall not apply. In lieu thereof, the provisions of this Section shall apply to all #buildings#.

## (a) Rooftop regulations

## (1) Permitted obstructions

The provisions of Section 33-42 shall apply to all #buildings#, except that elevator or stair bulkheads, roof water tanks, cooling towers or other mechanical equipment (including enclosures), may penetrate a maximum height limit, provided that either the product, in square feet, of the #aggregate width of street walls# of such obstructions facing each #street# frontage, times their average height, in feet, shall not exceed a figure equal to eight times the width, in feet of the #street wall# of the #building# facing such frontage; or that the #lot coverage# of all such obstructions does not exceed 20 percent of the #lot coverage# of the #building#, and the height of all such obstructions does not exceed 40 feet.

In addition, dormers may penetrate a maximum base height provided that on any #street# frontage, the aggregate width of all dormers at the maximum base height does not exceed 60 percent of the length of the #street wall# of the highest #story# entirely below the maximum base height. For each foot of height above the maximum base height, the aggregate width of all such dormers shall be decreased by one percent of the #street wall# width of the highest #story# entirely below the maximum base height.

(2) Screening requirements for mechanical equipment

For all #developments#, #enlargements# and #conversions# of non-#residential floor area# to #residences#, all mechanical equipment located on any roof of a #building or other structure# shall be fully screened on all sides. However, no

such screening requirements shall apply to water tanks.

#### (b) Height and setback

#### (1) #Street wall# location

On #wide streets#, and on #narrow streets# within 50 feet of their intersection with a #wide street#, the #street wall# shall be located on the #street line# and extend along the entire #street# frontage of the #zoning lot# up to the minimum base height or the height of the #building#, whichever is less. On #narrow streets# beyond 50 feet of their intersection with a #wide street#, the #street wall# shall be located on the #street line#. For the purposes of this paragraph, (b), portions of #street walls# located up to 18 inches from a #street line# shall be considered to be located on the #street line# where a vertical element of such #street wall# is located on the #street line# and rises without setback from ground level to the top of the second #story# at intervals of at least once every 15 feet in plan and, above the level of the second #story#, where a vertical element rises without setback to the applicable minimum base height at an interval of at least once every 30 feet in plan.

On the ground floor, recesses shall be permitted where required to provide access to the #building#, provided such recesses do not exceed three feet in depth as measured from the #street line#.

Above the level of the ground floor, recesses shall be permitted beyond 20 feet of an adjacent #building# and beyond 30 feet of the intersection of two #street lines#, as follows:

#### (i) Along #wide streets#

Recesses shall be provided at the level of each #story# entirely above a height of 60 feet, up to the maximum base height of the #building#. Such recesses shall have a minimum depth of five feet and a width between 10 and 40 percent of the #aggregate width of street wall# of the #building# at the level of any #story#.

## (ii) Along #narrow streets#

Above the level of the second #story#, recesses in #street walls# deeper than 18 inches shall be permitted. Such recesses may not exceed 30 percent of the #aggregate width of street wall# of the #building# at the level of any #story.

## (2) Base height

On #wide streets#, and on #narrow streets# within 50 feet of their intersection with a #wide street#, the #street wall# of a #building# shall rise without setback to a minimum base height of 125 feet and a maximum base height of 150 feet.

On #narrow streets#, beyond 50 feet of

On #narrow streets#, beyond 50 feet of their intersection with a #wide street#, the #street wall# of a #building# shall rise without setback to a minimum base height of 60 feet, or the height of the #building#, whichever is less, up to a maximum base height of 125 feet.

As an alternative, the minimum and maximum base heights applicable to a #wide street# may apply along a #narrow street# to a distance of 100 feet from its intersection with a #wide street#.

## (3) Required setbacks and maximum #building# heights

## (i) Along #wide streets#

The provisions of this paragraph, (b)(3)(i), shall apply to #buildings#, or portions thereof, located on #wide streets#, and on #narrow streets# within 100 feet from their intersection with a #wide street#. The portion of such #building# above a height of 150 feet shall be set back from the #street wall# of the #building# at least 10 feet along a #wide street# and at least 15 feet along a #narrow street#, except such dimensions may include the depth of any permitted recesses in the #street wall#. The maximum height of such #buildings# shall be 320 feet. In addition, the gross area of each of either the highest two or three #stories# of such #building# located entirely above a height of 230 feet, shall not exceed 80 percent of the gross area of the #story# directly below such highest two or three #stories#.

#### (ii) Along #narrow streets#

The provisions of this paragraph, (b)(3)(ii), shall apply to #buildings#, or portions thereof, located on #narrow streets# beyond 100 feet from their intersection with a #wide street#.

The portion of such #building# above a height of 125 feet shall be set back from the #street wall# of the #building# at least 15 feet, except such dimensions may include the depth of any permitted recesses in the #street wall#.

The maximum height of such #buildings# shall be 185 feet.

For #buildings# containing #residences#, no portion of such #building# exceeding a height of 125 feet shall be nearer to a #rear yard line# than ten feet.

#### (4) Maximum length of #building wall#

The maximum length of any #story# located entirely above a height of 150 feet shall not exceed 150 feet. Such length shall be measured in plan view by inscribing within a rectangle the outermost walls at the level of each #story# entirely above a level of 150 feet.

#### (5) Vertical #enlargements#

- (i) Existing #buildings# may be vertically #enlarged# by up to one #story# or 15 feet without regard to the #street wall# location requirements of paragraphs (b)(1) and (b)(2) of this Section.
- (ii) Existing #buildings# with
  #street walls# that rise without
  setback to a height of at least 80
  feet may be vertically
  #enlarged# in excess of one
  #story# or 15 feet without
  regard to the #street wall#
  location requirements of
  paragraphs (b)(1) and (b)(2) of
  this Section, provided such
  #enlarged# portion is located at
  least 10 feet from a #wide
  street# and at least 15 feet from
  a #narrow street#.

#### 88-331 Special height and setback regulations in Subdistrict A

For #zoning lots# in Subdistrict A, the regulations in paragraph (b) of Section 88-33 applicable to #wide streets# shall apply, except where modified or superseded by the regulations of this Section.

(a) Maximum #building# height
The maximum height of #buildings# shall be 430 feet.

## (b) Lot coverage

Below a height of 290 feet, #buildings# shall have a minimum #floor area# coverage of at least 30 percent of the #lot area# of the #zoning lot#. Above a height of 290 feet, #buildings# shall have a minimum #floor area# coverage of at least 20 percent of the #lot area# of the #zoning lot#.

(c) Modification of #bulk# regulations for #zoning lots# bounding a #public park#

In the case of a #zoning lot line# #abutting# the boundary of a #public park#, such #zoning lot line# shall be considered to be a #wide street line# for the purposes of applying all #bulk# regulations of this Resolution except for #street wall# regulations. For the purposes of applying #street wall# regulations in the case of a #zoning lot line# #abutting# the boundary of a #public park#, a line no more than 45 feet west of and parallel to the nearest boundary line of the #public park# shall be considered a #wide street line#.

## (d) #Street wall# location

The #street wall# provisions of this Chapter shall apply, except that, for the portion of a #building# bounding a #public park#, the #street wall# shall be located at the #street line# for at least 50 percent of the frontage bounding the #public park# and shall rise to the minimum base height, but not higher than the maximum base height.

## $\frac{88-332}{Courts}$

Those portions of #buildings# that contain #residences# shall

be subject to the court provisions applicable in R10 Districts as set forth in Section 23-80 (Court Regulations, Minimum Distance between Windows and Walls or Lot Lines and Open Area Requirements), inclusive.

## YARD REGULATIONS

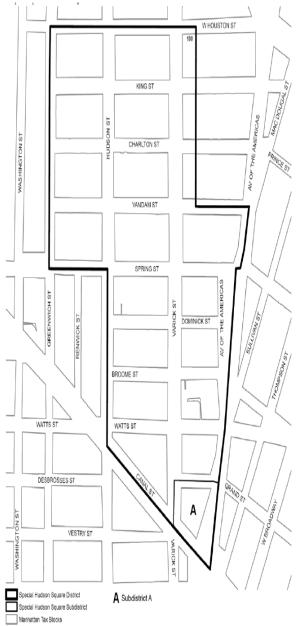
In the #Special Hudson Square District#, the yard provisions applicable in C6 Districts shall apply.

## PARKING AND LOADING REGULATIONS AND CURB **CUT LOCATIONS**

In the #Special Hudson Square District#, the parking regulations applicable in C6-4 Districts, as set forth in Article III, Chapter 6, and as modified, pursuant to Article I, Chapter 3 (Comprehensive Off-Street Parking Regulations in Community Districts 1,2,3,4,5,6,7 and 8 in the Borough of Manhattan and a Portion of Community Districts 1 and 2 in the Borough of Queens) shall apply

#### Appendix A

Map 1 - Special Hudson Square District and **Subdistrict** 



## APPENDIX F **Inclusionary Housing Designated Areas**

The boundaries of #Inclusionary Housing designated areas# are shown on the maps listed in this Appendix F. The #Residence Districts# listed for such areas shall include #Commercial Districts# where #residential buildings# or the #residential# portion of #mixed buildings# are governed by the #bulk# regulations of such #Residence Districts#. Where #Inclusionary Housing designated areas# are manned in  $\#Commercial\ Districts\#,\ the\ residential\ district\ equivalent$ has instead been specified for each map. Table of

Inclusionary Housing Designated Areas

## by Zoning Map

Zoning Map	Community District	Maps of Inclusionary
		Housing Designated Areas

* * *	* * *	* * *
9b	Queens CD 2	Map 1
9d	Queens CD 2	Map 1, Map 2
12a	Manhattan CD 1	Map 1
<u>12a</u>	Manhattan CD 2	<u>Map 1</u>
12c	Manhattan CD 3	Map 1
12c	Brooklyn CD 1	Map 1, Map 2
* * *	* * *	* * *

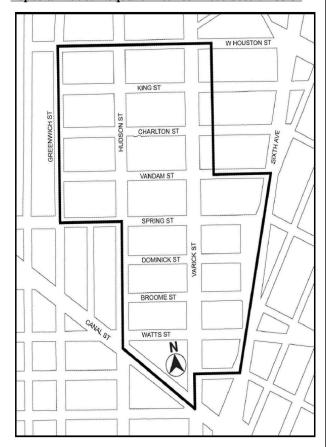
## Manhattan

Manhattan Community District 1

 $\underline{Manhattan\ Community\ District\ 2}$ 

In the M1-6 Districts within the areas shown on the following <u>Map 1:</u>

#Special Hudson Square District# - see Section 88-32



Portion of Community District 2, Manhattan

#### NOTICE

On Wednesday, November 28, 2012, at 10:00 AM in Spector Hall, at the Department of City Planning, 22 Reade Street, in Lower Manhattan, a public hearing is being held by the City Planning Commission in conjunction with the above ULURP hearing to receive comments related to a Draft Environmental Impact Statement (DEIS) (CEQR # 12DCP045M) concerning zoning map and zoning text amendments affecting an 18-block area within the Hudson Square neighborhood of Manhattan Community District 2. The affected area is bounded generally by West Houston and Vandam Streets to the north, Avenue of the Americas and approximately 100 feet east of Varick Street to the east, Canal and Spring Streets to the south, and Hudson and Greenwich Streets to the west. The Proposed Action would facilitate a proposal by the applicant, the Rector, Church-Wardens and Vestrymen of Trinity Church in the City of New York, to create a Special Purpose zoning district (the "Special Hudson Square District"), within the affected area, allow new residential development to occur in the Special Hudson Square District, incentivize affordable housing, institute provisions to limit conversions of non-residential buildings to residential use and retain certain commercial uses. The public hearing will also consider a modification to the Proposed Action, (ULURP No. 120381ZRM(A)). Written comments on the DEIS are requested and would be received and considered by the Lead Agency until Monday, December 10, 2012.

This hearing is being held pursuant to the State **Environmental Quality Review Act (SEQRA) and City** Environmental Quality Review (CEQR), CEQR No. 12DCP045M.

#### BOROUGH OF QUEENS No. 5 PROLOGIS JFK SITE

CD 13 C 130023 PPQ

IN THE MATTER OF an application submitted by the NYC Department of Citywide Administrative Services (DCAS), pursuant to Section 197-c of the New York City Charter, for the disposition of city-owned property located in the JFK Industrial Business Zone, on the south side of 146th Avenue, between 153rd Court and 157th Street (Block 14260, p/o Lot 1), pursuant to zoning.

#### BOROUGH OF BROOKLYN No. 6 4 METROTECH PLAZA OFFICE SPACE N 130111 PXK

IN THE MATTER OF a Notice of Intent to acquire office space submitted by the Department of Citywide Administrative Services, pursuant to Section 195 of the New York City Charter for use of property located at 4 MetroTech (Block 2059, Lot 1) (HRA offices).

CD 2

**CD 12** 

## BOROUGH OF MANHATTAN No. 7 1112 ST. NICHOLAS AVENUE OFFICE SPACE N 130106 PXM

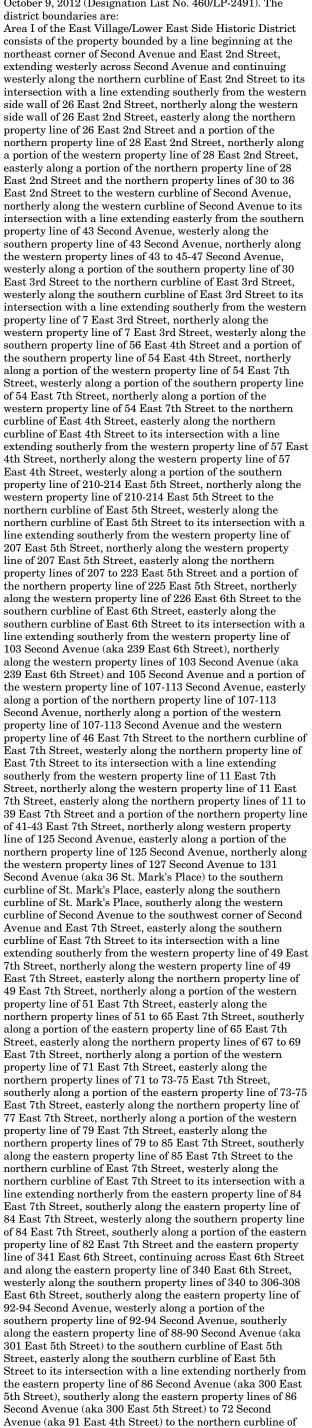
IN THE MATTER OF a Notice of Intent to acquire office space submitted by the Department of Citywide Administrative Services, pursuant to Section 195 of the New York City Charter for use of property located at 1112 St. Nicholas Avenue (Block 2124, Lot 1) (CB 12 offices).

#### No. 8 EAST VILLAGE/LES HISTORIC DISTRICT CD 3 N 130097 HKM

IN THE MATTER OF a communication dated October 19. 2012, from the Executive Director of the Landmarks Preservation Commission regarding the landmark designation of the East Village/Lower East Side Historic District, by the Landmarks Preservation Commission on

October 9, 2012 (Designation List No. 460/LP-2491). The

district boundaries are:



East 4th Street, westerly along the northern curbline of East

4th Street to its intersection with a line extending northerly

from the eastern property line of 68-70 Second Avenue (aka

86 East 4th Street), southerly along the eastern property

lines of 68-70 Second Avenue (aka 86 East 4th Street) to 64 Second Avenue, easterly along a portion of the northern property line of 60-62 Second Avenue, southerly along the eastern property line of 60-62 Second Avenue, easterly along a portion of the northern property line of 51-55 East 3rd Street, northerly along a portion of the western property line of 51-55 East 3rd Street, easterly along a portion of the northern property line of 51-55 East 3rd Street and the northern property line of 57 East 3rd Street, southerly along the eastern property line of 57 East 3rd Street to the southern curbline of East 3rd Street, easterly along said curbline to a point on a line extending northerly from the eastern property line of 64 East 3rd Street, southerly along the eastern property line of 64 East 3rd Street, easterly along a portion of the northern property line of 52-74 East 2nd Street, southerly along the eastern property line of 52-74 East 2nd Street, westerly along a portion of the southern property line of 52-74 East 2nd Street, southerly along the eastern property line of 80 East 2nd Street to the northern curbline of East 2nd Street, westerly along said curbline to a point on a line extending northerly from the eastern property line of 77 East 2nd Street, southerly along said line and the eastern property line of 77 East 2nd Street, westerly along the southern property lines of 77 and 75 East 2nd Street, southerly along a portion of the eastern property line of 67-69 East 2nd Street, westerly along the southern property lines of 67-69 and 59-63 East 2nd Street, northerly along a portion of the western property line of 59-63 East 2nd Street, westerly along the southern property line of 47-55 East 2nd Street, southerly along a portion of the eastern property line of 43-45 East 2nd Street (aka 32-34 Second Avenue), westerly along the southern property line of 43-45 East 2nd Street to the eastern curbline of Second Avenue, northerly along said curbline, easterly along the southern curbline of East 2nd Street to a point on a line extending southerly from the western property line of 52-74 East 2nd Street, northerly along said line and the western property line of 52-74 East 2nd Street, westerly along the southern property lines of 54-56 and 50-52 East 3rd Street, northerly along a portion of the western property line of 50-52 East 3rd Street, westerly along the southern property lines of 48 through 40-42 East 2nd Street (aka 50-52 Second Avenue) to the eastern curbline of Second Avenue, and southerly along said curbline to the point or place of beginning.

Area II of the East Village/Lower East Side Historic District consists of the property bounded by a line beginning at the northeast corner of First Avenue and East 7th Street, extending northerly along the eastern curbline of First Avenue to its intersection with a line extending westerly from the northern property line of 122 First Avenue, easterly along the northern property line 122 First Avenue, northerly along a portion of the western property line of 95 East 7th Street, easterly along the northern property lines of 95 to 109 East 7th Street, southerly along a portion of the eastern property line of 109 East 7th Street, easterly along the northern property line of 111-115 East 7th Street, southerly along a portion of the eastern property ling of 117-119 East 7th Street, easterly the northern property lines of 117-119 to 129 East 7th Street, southerly along the eastern property line of 129 East 7th Street to the northern curbline of East 7th Street, westerly along the northern curbline of East 7th Street to its intersection with a line extending northerly from the eastern property line of 122 East 7th Street, southerly along the eastern property line of 122 East 7th Street, easterly along the northern property lines of 439 to 441 East 6th Street and 101 Avenue A to the western curbline of Avenue A, southerly along the western curbline of Avenue A to the northern curbline of East 6th Street, westerly along the northern curbline of East 6th Street to its intersection with a line extending southerly from the western property line of 405 East 6th Street, northerly along said property line, easterly along the northern property line of 405 East 6th Street, northerly along the western property line of 94 East 7th Street and across East 7th Street to its northern curbline, and westerly along the northern curbline of East 7th Street to the point of the beginning.

YVETTE V. GRUEL, Calendar Officer City Planning Commission 22 Reade Street, Room 2E New York, New York 10007 Telephone (212) 720-3370

n14-28

## **COMMUNITY BOARDS**

■ PUBLIC HEARINGS

PUBLIC NOTICE IS HEREBY GIVEN THAT the following matters have been scheduled for public hearing by Community Boards:

## BOROUGH OF BROOKLYN

COMMUNITY BOARD NO. 18 - Wednesday, November 21, 2012, 7:00 P.M., Community Board Office, 1097 Bergen Avenue, Brooklyn, NY

## BSA# 206-12-BZ

Premises: 2372 East 70th Street between Avenues W and X An application filed pursuant to Section 23-141 of the Zoning Resolution for a special permit to legalize removal of existing one-car garage and convert the area into recreational use in a R3-1 zoning district.

n15-2

PUBLIC NOTICE IS HEREBY GIVEN THAT the following matters have been scheduled for public hearing by Community Boards:

## BOROUGH OF QUEENS

COMMUNITY BOARD NO. 07 - Monday, November 26, 2012, 7:00 P.M., Union Plaza Care Center, 33-23 Union Street, Flushing, NY

#C070352ZMQ Flushing Meadows East IN THE MATTER OF an application submitted by Avery Fowler Owners pursuant to Sections 197-c and 201 of the New York City Charter, for an amendment of the zoning map: changing from an M1-1 district to a C2-6A district property; and changing from an M1-2 district to a C2-6A property bounded by Avery Avenue, the southerly centerline prolongation of Haight Street, Fowler Avenue and 131st Street.

n20\_26

PUBLIC NOTICE IS HEREBY GIVEN THAT the following matters have been scheduled for public hearing by Community Boards:

#### BOROUGH OF QUEENS

COMMUNITY BOARD NO. 07 - Monday, November 26, 2012, 7:00 P.M., Union Plaza Care Center, 33-23 Union Street, Flushing, NY

#### BSA# 05-00-BZ

27-22/26 College Point Boulevard

Request for a variance from the use regulations of ZR 22-10. The requested variance will permit within an R4 residential zoning district the change of use from a Use Group 16 automotive service station and one-family dwelling to a Use Group 6 Bank at 27-22/26 College Point Boulevard in Queens (The "Zoning Lot").

n20-26

#### **BOARD OF CORRECTION**

■ MEETING

Please take note that the next meeting of the Board of Correction will be held on November 26, 2012 at 9:00 A.M., in the Conference Room of the Board of Correction. Located at: 51 Chambers Street, Room 929, New York, NY 10007.

At that time, there will be a discussion of various issues concerning New York City's correctional system.

n19-26

### ENVIRONMENTAL CONTROL BOARD

■ MEETING

#### OFFICE OF ADMINISTRATIVE TRIALS AND HEARINGS/ ENVIRONMENTAL CONTROL BOARD

The next meeting will take place on Thursday, November 29, 2012 at 66 John Street, 10th Floor Conference Room, New York, NY 10038 at 9:15 A.M., at the call of the Chairman.

n19-21

## INDEPENDENT BUDGET OFFICE

MEETING

The New York City Independent Budget Office Advisory Board will hold a meeting on Tuesday, November 27, 2012, beginning at 8:30 A.M., at the offices of the NYC Independent Budget Office, 110 William Street, 14th Floor. There will be an opportunity for the public to address the advisory board during the public portion of the meeting.

n19-20

## LANDMARKS PRESERVATION COMMISSION

■ PUBLIC HEARINGS

NOTICE IS HEREBY GIVEN that pursuant to the provisions of Title 25, chapter 3 of the Administrative Code of the City of New York (Sections 25-307, 25-308, 25,309, 25-313, 25-318, 25-320) (formerly Chapter 8-A, Sections 207-6.0, 207-7.0, 207-12.0, 207-17.0, and 207-19.0), on Tuesday, **November 27, 2012 at 9:00 A.M.** in the morning of that day, a public hearing will be held in the Conference Room at 1 Centre Street, 9th Floor, Borough of Manhattan with respect to the following properties and then followed by a public meeting. Any person requiring reasonable accommodation in order to participate in the hearing or attend the meeting should call or write the Landmarks Commission no later than five (5) business days before the hearing or meeting.

## CERTIFICATE OF APPROPRIATENESS

BOROUGH OF QUEENS 12-2297 - Block 1266, lot 7501-79-15 35th Avenue - Jackson Heights Historic District A neo-Georgian style apartment building designed by Cohn Brothers and built in 1936-37. Application is to legalize the installation of an areaway fence without Landmarks Preservation Commission permit(s). Community District 3.

CERTIFICATE OF APPROPRIATENESS BOROUGH OF BROOKLYN 13-5383 - Block 2563, lot 72-127 Milton Street - Greenpoint Historic District An Italianate style rowhouse designed by Thomas C. Smit

An Italianate style rowhouse designed by Thomas C. Smith and built c. 1876. Application is to alter window openings at the rear elevation and excavate the rear yard. Community District 1.

## CERTIFICATE OF APPROPRIATENESS

BOROUGH OF BROOKLYN 13-2190 - Block 249, lot 34-146 Montague Street - Brooklyn Heights Historic District A 19th century rowhouse, later altered with Gothic style elements. Application is to legalize a display box installed without a Landmarks Preservation Commission permit. Zoned R7-1, C1-3. Community District 2.

CERTIFICATE OF APPROPRIATENESS BOROUGH OF BROOKLYN 13-6245 - Block 244, lot 17-177 Montague Street - Former Brooklyn Trust Company Building- Individual & Interior Landmark A neo-Italian Renaissance style bank building and banking hall designed by York & Sawyer and built in 1913-16. Application is to alter the facade, and install a canopy. Community District 2.

CERTIFICATE OF APPROPRIATENESS BOROUGH OF BROOKLYN 12-2916 - Block 261, lot 29-90 Joralemon Street - Brooklyn Heights Historic District A Greek Revival style rowhouse built in 1855. Application is to install a cornice. Community District 2.

CERTIFICATE OF APPROPRIATENESS BOROUGH OF BROOKLYN 13-1756 - Block 221, lot 29-70 Henry Street - Brooklyn Heights Historic District A one-story store building built in the 19th Century and later altered. Application is to demolish the existing building and construct a new building. Zoned R7-1, C1-5. Community District 2.

CERTIFICATE OF APPROPRIATENESS BOROUGH OF BROOKLYN 13-7280 - Block 238, lot 8-1 Pierrepont Street - Brooklyn Heights Historic District A brick apartment house with neo-Gothic style features designed by Caughey & Evans and built in 1924. Application is to establish a Master Plan governing the future installation of windows at the 11th and 12th floors. Community District 2.

CERTIFICATE OF APPROPRIATENESS BOROUGH OF BROOKLYN 13-6583 - Block 1922, lot 1-171-185 Steuben Street - Pratt Institute Faculty Rowhouses-Individual Landmark

Eight Colonial Revival style rowhouses designed by Hobart A. Walker and built in 1907. Application is to replace windows. Community District 2.

CERTIFICATE OF APPROPRIATENESS BOROUGH OF BROOKLYN 13-6265 -Block 235, lot 37-105 Willow Street - Brooklyn Heights Historic District An Eclectic-Diverse style rowhouse built between 1861-1879. Application is to construct a rooftop bulkhead and railing and alter windows on the rear facade. Community District 2.

CERTIFICATE OF APPROPRIATENESS BOROUGH OF BROOKLYN 13-6099 - Block 1073, lot 14-20 Montgomery Place - Park Slope Historic District A rowhouse with Romanesque Revival style elements built in 1897-98. Application is to excavate the cellar. Zoned R7B. Community District 6.

CERTIFICATE OF APPROPRIATENESS BOROUGH OF BROOKLYN 13-4696 - Block 1151, lot 80-175 Prospect Place - Prospect Heights Historic District An altered Italianate style rowhouse built circa 1870. Application is to excavate the rear yard and to construct a rear yard addition. Zoned R6B. Community District 6.

CERTIFICATE OF APPROPRIATENESS BOROUGH OF MANHATTAN 13-7939 - Block 172, lot 5-372 Broadway - Tribeca East Historic District An Italianate style store and loft building built in 1852-54. Application is to construct a rooftop addition, alter the lotline facade and fire-escapes, and install storefront infill. Zoned C6-4A. Community District 1.

CERTIFICATE OF APPROPRIATENESS BOROUGH OF MANHATTAN 13-5558 - Block 294, lot 8-54 Canal Street - S. Jarmulowsky Bank Building - Individual Landmark

A neo-Renaissance style bank and office building designed by Rouse & Goldstone and built in 1911-12. Application is to construct a rooftop addition, and to install windows, balconies and ground-floor infill. Zoned C6-2C. Community District 1.

CERTIFICATE OF APPROPRIATENESS BOROUGH OF MANHATTAN 13-6664 - Block 617, lot 1-76 Greenwich Avenue - Greenwich Village Historic District A brick building built in the mid -1980's and designed by Ferrenz and Taylor. Application is to amend Certificate of Appropriateness 12-7254 for the demolition of the building and the construction of a park. Community District 2.

CERTIFICATE OF APPROPRIATENESS BOROUGH OF MANHATTAN 11-7958 - Block 592, 79 lot -123 Washington Place - Greenwich Village Historic District A transitional Federal style rowhouse built in 1831. Application is to construct a rear yard addition, alter a dormer window, and excavate the rear yard. Zoned R6. Community District 2.

CERTIFICATE OF APPROPRIATENESS BOROUGH OF MANHATTAN 13-3756 - Block 590, lot 10-275 Bleecker Street - Greenwich Village Historic District -Extension II

A Federal/Italianate style row house, built c.1818 and altered in 1876. Application is to modify storefront cladding installed without Landmarks Preservation Commission permits. Community District 2.

CERTIFICATE OF APPROPRIATENESS BOROUGH OF MANHATTAN 13-6318 - Block 672, lot 1-601 West 26th Street - Starrett-Lehigh Building - Individual Landmark

An International style warehouse building designed by Russell G. and Walter M. Cory with Yasuo Matsui and built in 1930-31. Application is to replace windows. Community District 4.

COMMUNITY DISTRICT 4.

CERTIFICATE OF APPROPRIATENESS
BOROUGH OF MANHATTAN 13-6228 - Block 1015, lot 291501 Broadway - Paramount Building - Individual Landmark

BOROUGH OF MANHATTAN 13-6228 - Block 1015, lot 29-1501 Broadway - Paramount Building - Individual Landmark A French Beaux-Arts style-inspired skyscraper designed by Rapp and Rapp and built in 1926-1927. Application is to install a marquee with LED lighting and to create window openings. Community District 5.

CERTIFICATE OF APPROPRIATENESS BOROUGH OF MANHATTAN 13-6206 - Block 875, lot 35-141 East 19th Street - Gramercy Park Historic District A rowhose with Italianate style details built in 1842 and altered in the early 20th Century. Application is to construct an addition and stair bulkhead. Zoned R8B, LH1. Community District 6.

#### CERTIFICATE OF APPROPRIATENESS

BOROUGH OF MANHATTAN 13-6148 - Block 1198, lot 60-70 West 85th Street - Upper West Side/Central Park Historic District

A Romanesque Revival style rowhouse designed by John G. Prague and built in 1894-95. Application is to construct rooftop and rear yard additions. Community District 7.

#### CERTIFICATE OF APPROPRIATENESS

BOROUGH OF MANHATTAN 13-1690 - Block 1249, lot 16- $337~\mathrm{West}~87\mathrm{th}~\mathrm{Street}$ -Riverside-West End Historic District A Renaissance Revival style rowhouse design by Thom and Wilson and built in 1893. Application is to construct a rear yard addition. Zoned R8. Community District 7.

#### CERTIFICATE OF APPROPRIATENESS

BOROUGH OF MANHATTAN 13-6410 - Block 1501, lot 1-1080 Fifth Avenue - Expanded Carnegie Hill Historic District A Modern style apartment building designed by Wechsler & Schimenti and built in 1960-61. Application is to modify the door surround and replace window and door grilles. Community District 8.

### CERTIFICATE OF APPROPRIATENESS

BOROUGH OF MANHATTAN 13-6306 - Block 1379, lot 51-30 East 65th Street - Upper East Side Historic District An apartment house designed by Kikkins & Lyras and built in 1959. Application is to modify the vestibule and replace the canopy. Community District 8.

### CERTIFICATE OF APPROPRIATENESS

BOROUGH OF MANHATTAN 13-6628 - Block 1405, lot 14-131 East 70th Street, aka 960 Lexington Avenue - Upper East Side Historic District

An rowhouse designed by Robert Mook and built circa 1871, and altered in the Anglo- Italianate style by Grosvenor Atterbury in 1909-11. Application is to replace an existing rear addition. Zoned C1-5, R9X. Community District 8.

## CERTIFICATE OF APPROPRIATENESS

BOROUGH OF MANHATTAN 13-5210 - Block 1383, lot 36-686 Park Avenue - Upper East Side Historic District A neo-Federal style residence designed by Delano and Aldrich built in 1917-19. Application is to install an LED sign box. Zoned R-10. Community District 8.

n13-27

NOTICE IS HEREBY GIVEN that pursuant to the provisions of Title 25, chapter 3 of the Administrative Code of the City of New York (Sections 25-307, 25-308, 25,309, 25-313, 25-318, 25-320) (formerly Chapter 8-A, Sections 207-6.0, 207-7.0, 207-12.0, 207-17.0, and 207-19.0), on Tuesday, **December 4, 2012** at **9:30 A.M.** in the morning of that day, a public hearing will be held in the Conference Room at 1 Centre Street, 9th Floor, Borough of Manhattan with respect to the following properties and then followed by a public meeting. Any person requiring reasonable accommodation in order to participate in the hearing or attend the meeting should call or write the Landmarks Commission no later than five (5) business days before the hearing or meeting.

## CERTIFICATE OF APPROPRIATENESS

BOROUGH OF QUEENS 13-7280 - Block 8038, lot 58-17 Hollywood Avenue – Douglaston Historic District A freestanding Colonial Revival style house designed by Phillip Richardson and built in 1908. Application is to replace windows and alter the porch. Community District 11.

## CERTIFICATE OF APPROPRIATENESS

BOROUGH OF BROOKLYN 13-7092 - Block 259, lot 26-7 Columbia Place – Brooklyn Heights Historic District A Greek Revival style frame house built in 1848. Application is to construct a new dormer. Zoned R6. Community District 2.

## CERTIFICATE OF APPROPRIATENESS

BOROUGH OF BROOKLYN 13-6583 - Block 1922, lot 1-171-185 Steuben Street and 220-234 Willoughby Avenue -Pratt Institute Faculty Rowhouses - Individual Landmark Nineteen Colonial Revival style rowhouses designed by Hobart A. Walker and built in 1907. Application is to replace windows. Community District 2.

## CERTIFICATE OF APPROPRIATENESS

BOROUGH OF MANHATTAN 13-7097 - Block 474, lot 26-38 Greene Street, aka 38-40 Greene Street and 90-94 Grand Street - SoHo-Cast Iron Historic District

A store and warehouse building with French and Italianate style elements designed by Griffith Thomas and built in 1867. Application is to alter the ground floor and install storefronts. Community District 2.

## CERTIFICATE OF APPROPRIATENESS

BOROUGH OF MANHATTAN 13-8061 - Block 544, lot 76-7 East 7th Street - Cooper Union - Individual Landmark An Italianate style brownstone clad school building designed by Frederick A. Paterson and built in 1853-59 with late stucco clad rooftop additions. Application is to extend the temporary installation of a sculpture. Community District 3.

## CERTIFICATE OF APPROPRIATENESS

BOROUGH OF MANHATTAN 13-7317 - Block 1583, lot 25-6 Henderson Place – Henderson Place Historic District A Queen Anne style rowhouse designed by Lamb and Rich and built in 1882. Application is to reconstruct the façade. Community District 8.

## CERTIFICATE OF APPROPRIATENESS

BOROUGH OF MANHATTAN 13-6385 - Block 1385, lot 16-21 East 70th Street - Gustav & Virginia Pagenstecher House – Individual Landmark – Upper East Side Historic District A neo-French Classic style rowhouse designed by William J. Rogers and built in 1918 -19. Application is to alter the ground floor and the rear facade, install balconies and new lot-line windows, and construct a rooftop addition. Zoned C5-1. Community District 8.

**☞** n20-d4

## PROPERTY DISPOSITION

#### CITYWIDE ADMINISTRATIVE **SERVICES**

#### ASSET MANAGEMENT

PUBLIC AUCTION

PROPOSED LEASES OF CERTAIN NEW YORK CITY REAL PROPERTY SEALED BID PUBLIC LEASE AUCTION

#### PUBLIC NOTICE IS HEREBY GIVEN THAT The Department of Citywide Administrative Services, Asset Management will conduct a Sealed Bid Public Lease Auction pertaining to Long-Term Leases, Short-Term Leases and Licenses on December 4, 2012, at 1 Centre Street, 18th floor Bid Room, New York, New York 10007. Sealed bids will be

accepted from 10:00 A.M. to 11:00 A.M. and opened at 11:00

The offerings, including Terms and Conditions and Special Terms and Conditions, are set forth in a brochure which will be available on November 1, 2012. For further information, including a brochure and a bid packet, please visit the DCAS website after November 1, 2012 at nyc.gov/dcas or contact Shelley Goldman at 212-386-0608.

In accordance with Section 384 of the City Charter, long term leases will be offered for the properties listed below at Sealed Bid Public Lease Auction. A Public Hearing was held on August 15, 2012 at 22 Reade Street, in the Borough of Manhattan in the matter of the two properties listed below.

#### Brooklyn, Block 6036, Part of Lot 1

Property Address: 8501 Fifth Avenue Ground floor retail store and Property Type: basement space

Minimum Annual Bid: \$99,960 Inspection Dates:

Thursday, November 8, 2012, 11:00 A.M. to 12:00 P.M. Friday, November 16, 2012, 10:00 A.M. to 11:00 A.M.

#### Brooklyn, Block 6036, Part of Lot 1

8509 Fifth Avenue Property Address: Ground floor retail store and Property Type:

basement space

Minimum Annual Bid: \$85,680 Thursday, November 8, 2012, 10:00 A.M. to 11:00 A.M. Inspection Dates:

Friday, November 16, 2012, 11:00 A.M. to 12:00 P.M.

NOTE: Individuals requesting Sign Language Interpreters should contact the Mayor's Office of Contract Services, Public Hearings Unit, 253 Broadway, Room 915, New York, NY 10007, (212) 788-7490, no later than fourteen (14) days prior to the auction.

TDD users should call VERIZON relay services.

o16-d4

#### PROPOSED LEASES OF CERTAIN NEW YORK CITY REAL PROPERTY SEALED BID PUBLIC LEASE AUCTION

## PUBLIC NOTICE IS HEREBY GIVEN THAT The Department of Citywide Administrative Services, Asset

Management will conduct a Sealed Bid Public Lease Auction pertaining to Long-Term Leases, Short-Term Leases and Licenses on December 4, 2012, at 1 Centre Street, 18th floor Bid Room, New York, New York 10007. Sealed bids will be accepted from 10:00 A.M. to 11:00 A.M. and opened at 11:00

The offerings, including Terms and Conditions and Special Terms and Conditions, are set forth in a brochure which will be available on November 1, 2012. For further information, including a brochure and a bid packet, please visit the DCAS website after November 1, 2012 at nyc.gov/dcas, or contact us at 212-386-0335

In accordance with New York Administrative Code Section 4-203, the properties listed below will be offered at Sealed Bid Public Lease Auction:

## Queens, Block 3880, Lot 91

Property Description:

Unimproved land located approximately 167 feet from the north west corner of Margaret Place and Trotting Course Lane

Minimum Monthly Bid: Inspection Dates:

Tuesday, November 13, 2012, 1:00 P.M. to 2:00 P.M. Tuesday, November 20, 2012, 11:00 A.M. to 12:00 P.M.

## Staten Island, Block 1107, Lot 100

Property Description:

Unimproved land and adjacent land underwater located approximately 86 feet north of Richmond Terrace between Winant Street and Newark Avenue

Minimum Monthly Bid:

Inspection Dates: Friday, November 9, 2012, 12:00

P.M. to 1:00 P.M. Thursday, November 15, 2012,

11:00 A.M. to 12:00 P.M.

### Brooklyn, Block 2896, Lot 999

Property Description:

Inspection Dates:

Unimproved land (bed-of-street) located at the bed of Skillman Street between Morgan Avenue and Vandervoort Avenue

Minimum Monthly Bid: \$6.200

Wednesday, November 14, 2012, 11:00 A.M. to 12:00 P.M. Tuesday, November 20, 2012, 1:00 P.M. to 2:00 P.M.

#### Queens, Block 13420, Lots: 8 and 999

Property Description:

Unimproved land located west side of 183rd Street, 200 feet south of the southwest corner of 150th Drive and 183rd Street

Minimum Monthly Bid: \$6.500

Inspection Dates: Thursday, November 15, 2012,

12:00 P.M. to 1:00 P.M. Wednesday, November 21, 2012, 11:00 A.M. to 12:00 P.M.

Queens, Block 13432, Lots: Part of Lot 6, Part of Lot 20, Part of Lot 21, Part of Lot 40, Part of Lot 46, Part of Lot 49, Part of Lot 53;

Block 13433, Lots: Part of Lot 2, 5, 10, Part of Lot 15, Part of Lot 20, Part of Lot 23, Part of Lot 29, Part of Lot 34, Part of Lot 36, Part of Lot 53, Part of Lot 55, Part of Lot 57, 59, 69, Part of Lot 999 (formerly known as 150th Road) Property Description:

Unimproved land located on the east side of 183rd Street, 80

feet north of Rockaway Boulevard Minimum Monthly Bid: \$23,460

Thursday, November 15, 2012, Inspection Dates:

1:00 P.M. to 2:00 P.M. Wednesday, November 21, 2012, 12:00 P.M. to 1:00 P.M.

NOTE: Individuals requesting Sign Language Interpreters should contact the Mayor's Office of Contract Services, Public Hearings Unit, 253 Broadway, Room 915, New York, NY 10007, (212) 788-7490, no later than fourteen (14) days prior to the auction.

TDD users should call VERIZON relay services.

n1-d4

#### CITYWIDE PURCHASING

The Department of Citywide Administrative Services, Office of Citywide Purchasing is currently selling surplus assets on

http://www.publicsurplus.com/sms/nycdcas.ny/browse/home. To begin bidding, simply click on 'Register' on the home page. There are no fees to register. Offerings may include but are not limited to: office supplies/equipment, furniture, building supplies, machine tools, HVAC/plumbing/electrical equipment, lab equipment, marine equipment, and more. Public access to computer workstations and assistance with placing bids is available at the following locations:

- $\bullet\,$  DCAS Central Storehouse, 66-26 Metropolitan Avenue, Middle Village, NY 11379
- DCAS, Office of Citywide Purchasing, 1 Centre Street, 18th Floor, New York, NY 10007.

n1-d4

## **POLICE**

#### OWNERS ARE WANTED BY THE PROPERTY CLERK DIVISION OF THE NEW YORK CITY POLICE DEPARTMENT.

The following listed property is in the custody, of the Property Clerk Division without claimants. Recovered, lost, abandoned property, property obtained from prisoners, emotionally disturbed, intoxicated and deceased persons; and property obtained from persons incapable of caring for themselves.

Motor vehicles, boats, bicycles, business machines, cameras, calculating machines, electrical and optical property, furniture, furs, handbags, hardware, jewelry, photographic equipment, radios, robes, sound systems, surgical and musical instruments, tools, wearing apparel, communications equipment, computers, and other miscellaneous articles.

## **INQUIRIES**

Inquiries relating to such property should be made in the Borough concerned, at the following office of the **Property Clerk.** 

FOR MOTOR VEHICLES

(All Boroughs):

- College Auto Pound, 129-01 31 Avenue,
- College Point, NY 11354, (718) 445-0100 Gowanus Auto Pound, 29th Street and 2nd Avenue, Brooklyn, NY 11212, (718) 832-3852
- Erie Basin Auto Pound, 700 Columbia Street, Brooklyn, NY 11231, (718) 246-2029

## FOR ALL OTHER PROPERTY

Manhattan - 1 Police Plaza, New York, NY 10038, (212) 374-4925.

Brooklyn - 84th Precinct, 301 Gold Street,

- Brooklyn, NY 11201, (718) 875-6675.
- Bronx Property Clerk 215 East 161 Street, Bronx, NY 10451, (718) 590-2806. Queens Property Clerk - 47-07 Pearson Place,
- Long Island City, NY 11101, (718) 433-2678.

Staten Island Property Clerk - 1 Edgewater Plaza, Staten Island, NY 10301, (718) 876-8484.

j1-d31

## PROCUREMENT

"Compete To Win" More Contracts! Thanks to a new City initiative - "Compete to Win" - the NYC Department of Small Business Services offers a new set of FREE services to help create more opportunities for minority and women-owned businesses to compete, connect and grow their business with the City. With NYC Construction Loan, Technical Assistance, NYC Construction Mentorship, Bond Readiness, and NYC Teaming services, the City will be able to help even more small businesses than before.

Win More Contracts at nyc.gov/competetowin

"The City of New York is committed to achieving excellence in the design and construction of its capital program, and building on the tradition of innovation in architecture and engineering that has contributed to the City's prestige as a global destination. The contracting opportunities for construction/construction services and construction-related services that appear in the individual agency listings below reflect that commitment to excellence."

#### **AGING**

AWARDS

Human/Client Services

**NEIGHBORHOOD SENIOR CENTERS** – Innovative Procurement - Available only from a single source - The attached list of vendors have been awarded a contract by the Dept. for the Aging for the provision of Neighborhood Senior Center programs (e.g. congregate lunch, case assistance, health management, etc.). The contract terms shall each be from December 1, 2012 to June 30, 2016, each with a renewal option from July 1, 2016 to November 30, 2018.

The Neighborhood Self-Help by Older Persons Project, Inc. 953 Southern Blvd., Bronx, NY 10459 PIN#: 12513NC1014G - \$1,515,633

Dorchester Senior Citizen Center, Inc. 1419 Dorchester Road, Brooklyn, NY 11226 PIN#: 12513NC1025M - \$1.367.406

Fort Greene Council, Inc. 966 Fulton Street, Brooklyn, NY 11238

PIN#: 12513NC1025P - \$1,924,127

**Encore Community Services** 239 West 49th Street, New York, NY 10019 PIN#: 12513NC1033L - \$2,784,230

Wayside Out-Reach Development, Inc. 1746-60 Broadway, Brooklyn, NY 11207 PIN#: 12513NC1027Q - \$957,377

Fort Greene Council, Inc. 966 Fulton Street, Brooklyn, NY 11238 PIN#: 12513NC1025Z - \$1,110,266

Brooklyn Section National Council of Jewish Women 1001 Quentin Road, Brooklyn, NY 11223 PIN#: 12513NC1026U - \$1,962,360

The Educational Alliance, Inc. 197 East Broadway, New York, NY 10002 PIN#: 12513NC10335 - \$2,310,150

PIN#: 12513NC1034Q - \$1,419,541

New York Foundation for Senior Citizens, Inc. 11 Park Place, Suite 1416, New York, NY 10007

Bergen Basin Community Development Corp./Millennium Development Corp.

2331 Bergen Avenue, Brooklyn, NY 11234 PIN#: 12513NC1024Q - \$1,404,742

Bergen Basin Community Development Corp./Millennium Development Corp.

2331 Bergen Avenue, Brooklyn, NY 11234 PIN#: 12513NC1024M - \$1,361,030

Wayside Out-Reach Development, Inc. 1746-60 Broadway, Brooklyn, NY 11207 PIN#: 12513NC1027S - \$1,033,603

Senior Citizens League of Flatbush, Inc. 550 Ocean Parkway, Brooklyn, NY 11218 PIN#: 12513NC1027C - \$2,599,043

Senior Citizens League of Flatbush, Inc. 550 Ocean Parkway, Brooklyn, NY 11218 PIN#: 12513NC1027D - \$1,743,509

Fort Greene Council, Inc. 966 Fulton Street, Brooklyn, NY 11238 PIN#: 12513NC1025S - \$1,083,876

Cypress Hills Fulton Street Senior Citizens Center, Inc. 3208 Fulton Street, Brooklyn, NY 11208 PIN#: 12513NC1025L - \$1,535,720

Catholic Charities Neighborhood Services, Inc. 191 Joralemon Street, 14th Fl., Brooklyn, NY 11201 PIN#: 12513NC1024Z - \$1,369,826

Wayside Out-Reach Development Inc. 1746-60 Broadway, Brooklyn, NY 11207 PIN#: 12513NC1027R - \$1,623,447

Jewish Association for Services for the Aged 247 West 37th Street, 9th Fl., New York, NY 10018 PIN#: 12513NC1013Z - \$985,277

Bronx House, Inc. 990 Pelham Parkway, South Bronx, NY 10461 PIN#: 12513NC1013J - \$1,064,275

United Senior Citizens of Sunset Park, Inc. 475 53rd Street, Brooklyn, NY 11220 PIN#: 12513NC1027N - \$2,025,146

Roosevelt Island Seniors Association, Inc. 546 Main Street, 1st Fl., New York, NY 10044 PIN#: 12513NC1034X - \$748,888

Park Slope Senior Citizens Center, Inc. 463A 7th Street, Brooklyn, NY 11215 PIN#: 12513NC1026X - \$1,130,163

Riverstone Senior Life Services, Inc. 99 Fort Washington Avenue, New York, NY 10032 PIN#: 12513NC1034V - \$1,452,116

Presbyterian Senior Services 2095 Broadway, Suite 409, New York, NY 10023 PIN#: 12513NC1034T - \$1,001,882

Presbyterian Senior Services 2095 Broadway, Suite 409, New York, NY 10023 PIN#: 12513NC1014N - \$883,828

Wayside Out-Reach Development, Inc. 1746-60 Broadway, Brooklyn, NY 11207 PIN#: 12513NC1027P - \$1,288,108

Riverdale Senior Services, Inc. 2600 Netherland Avenue, Bronx, NY 10463 PIN#: 12513NC1014Y - \$2,257,721

Catholic Charities Neighborhood Services, Inc. 191 Joralemon Street, 14th Fl., Brooklyn, NY 11201 PIN#: 12513NC10258 - \$2,205,046

Find Aid for the Aged, Inc. 160 West 71st Street, Room 2F, New York, NY 10023 PIN#: 12513NC1033Q - \$2,471,032

Agudath Israel of America Community Services 42 Broadway, 14th Fl., New York, NY 10004 PIN#: 12513NC1023Q - \$1,616,677

Canaan Baptist Church of Christ  $132~\mathrm{West}~116\mathrm{th}~\mathrm{Street},~\mathrm{New}~\mathrm{York},~\mathrm{NY}~10026$ PIN#: 12513NC1030R - \$1,827,002

Jewish Association for Services for the Aged 247 West 37th Street, 9th Fl., New York, NY 10018 PIN#: 12513NC1026K - \$772,483

Jewish Community Council of Greater Coney Island 3001 West 37th Street, Brooklyn, NY 11224 PIN#: 12513NC1026T - \$1,158,936

Cothoa Luncheon Club, Inc. 2005 Amsterdam Avenue, New York, 10032 PIN#: 12513NC10329 - \$1,436,157

## CITYWIDE ADMINISTRATIVE

**SERVICES** CITYWIDE PURCHASING

■ SOLICITATIONS

Services (Other Than Human Services)

PUBLIC SURPLUS ONLINE AUCTION - Other -PIN# 0000000000 - DUE 12-31-14.

Use the following address unless otherwise specified in notice, to secure, examine or submit bid/proposal documents, vendor pre-qualification and other forms; specifications/ blueprints; other information; and for opening and reading of bids at date and time specified above. Department of Citywide Administrative Services,

66-26 Metropolitan Avenue, Queens Village, NY 11379. Donald Lepore (718) 417-2152; Fax: (212) 313-3135; dlepore@dcas.nyc.gov

s6-f25

**☞** n20

MUNICIPAL SUPPLY SERVICES

■ AWARDS

GENUINE HURST RESCUE TOOLS AND ACCESSORIES - Competitive Sealed Bids -PIN# 8571200628 – AMT: \$5,880,000.00 – TO: Firematic Supply Co., Inc., 10 Ramsay Road, E Yaphank, NY 11967.

■ VENDOR LISTS

Goods

**EQUIPMENT FOR DEPARTMENT OF SANITATION –** In accordance with PPB Rules, Section 2.05(c)(3), an acceptable brands list will be established for the following equipment for the Department of Sanitation:

A. Collection Truck Bodies

B. Collection Truck Cab Chassis

C. Major Component Parts (Engine, Transmission, etc.)

Applications for consideration of equipment products for inclusion on the acceptable brands list are available from: Mr. Edward Andersen, Procurement Analyst, Department of Citywide Administrative Services, Office of Citywide Procurement, 1 Centre Street, 18th Floor, New York, NY 10007. (212) 669-8509.

### **EDUCATION**

CONTRACTS AND PURCHASING

SOLICITATIONS

Goods & Services

REPAIR AND INSTALLATION OF ELECTRIC FEEDERS - Competitive Sealed Bids - PIN# B2190040 -DUE 01-14-13 AT 4:00 P.M. – The Contractor shall provide all labor, instruments, materials, equipment, services, and supervision required and necessary to service, repair, modify, make additions to and/or install Electric Feeders and related electrical repair work. To download, please go to http://schools.nyc.gov/Offices/DCP/Vendor/RequestsforBids/ Default.htm. If you cannot download, send an e-mail to vendorhotline@schools.nyc.gov with the RFB number and title in the subject line. For all questions related to this RFB, please e-mail sepstei@schools.nyc.gov with the RFB number and title in the subject line of your e-mail.

There will be a Pre-Bid Conference on Thursday, December 13, 2012 at 1:00 P.M. at 65 Court Street, 12th Floor, Conference Room 1201, Brooklyn, NY 11201.

Use the following address unless otherwise specified in notice, to secure, examine or submit bid/proposal documents, vendor pre-qualification and other forms; specifications/ blueprints; other information; and for opening and reading of bids at date and time specified above.

Department of Education, 65 Court Street, Room 1201, Brooklyn, NY 11201. Shelloy Epstein (718) 935-3000; vendorhotline@schools.nyc.gov

#### **ENVIRONMENTAL PROTECTION**

AGENCY CHIEF CONTRACTING OFFICER

■ INTENT TO AWARD

Services (Other Than Human Services)

CAT-415 - Sole Source - Available only from a single source - PIN# 82613S0005 – DUE 12-05-12 – DEP intends to enter into a Sole Source Agreement with the Catskill Watershed Corporation for CAT-415: Septic System Rehabilitation and Replacement Program IV-Home Reimbursement. This Capital contract was negotiated with the Catskill Watershed Corporation ("CWC") pursuant to the 2007 FAD Part II, (2012-2017) and consistent with the 2010 Water Supply Permit whereby DEP will provide Thirty-six million dollars (\$36,000,000) for the continuation and implementation of the Residential Septic Repair and Remediation Program, to be known here as the Septic IV Program. The City has agreed to commit significant new resources for the continuation and expansion of key watershed protection and partnership programs in the City's watershed that lies west of the Hudson River ("West of Hudson Watershed") which were initially funded and implemented pursuant to the 1997 Watershed Memorandum of Agreement ("Watershed MOA"). Any firm which believes it can also provide the required service IN THE FUTURE is invited to so, indicated by letter which must be received no later than December 05, 2012, 4:00 P.M. at: Department of Environmental Protection, Agency Chief Contracting Officer, 59-17 Junction Blvd., 17th Floor, Flushing, NY 11373, Attn: Ms. Debra Butlien, dbutlien@dep.nyc.gov, (718) 595-3423.

Use the following address unless otherwise specified in notice, to secure, examine or submit bid/proposal documents, vendor pre-qualification and other forms; specifications/ blueprints; other information; and for opening and reading of bids at date and time specified above. Department of Environmental Protection,

59-17 Junction Blvd., 17th Floor, Flushing, NY 11373. Glorivee Roman (718) 595-3226; Fax: (718) 595-3208; glroman@dep.nyc.gov

n15-21

## WATER AND SEWER OPERATIONS

**■ SOLICITATIONS** 

 $Services\ (Other\ Than\ Human\ Services)$ CLEANING AND CCTV INSPECTION OF SEWERS

LEADING TO PAERDEGAT CSO RETENTION FACILITY, BRONX, N.Y. - Competitive Sealed Bids PIN# 82613F0SC104 - DUE 12-12-12 AT 11:30 A.M. • CLEANING AND CCTV INSPECTION OF SEWERS IN HP-10 OUTFALL SYSTEM, HUNTS POINT, BRONX, N.Y. - Competitive Sealed Bids - PIN# 82613F0SC105 -DUE 12-13-12 AT 11:30 A.M.

Document Fee: \$80.00 per set. There will be a pre-bid conference on 11/26/12 at 10:30 A.M. at 59-17 Junction Blvd., 6th Floor Conference Room. Project Manager, Mazda Riazi (718) 595-4843

Use the following address unless otherwise specified in notice, to secure, examine or submit bid/proposal documents, vendor pre-qualification and other forms; specifications/ blueprints; other information; and for opening and reading of bids at date and time specified above. Department of Environmental Protection,

59-17 Junction Boulevard, 17th Floor, Flushing, New York 11373. Greg Hall (718) 595-3236; g.hall@dep.nyc.gov

### **HEALTH AND HOSPITALS CORPORATION**

The New York City Health and Hospitals Corporation is regularly soliciting bids for supplies and equipment at its Central Purchasing Offices, 346 Broadway, New York City, Room 516, for its Hospitals and Diagnostic and Treatment Centers. All interested parties are welcome to review the bids that are posted in Room 516 weekdays between 9:00 a.m. and 4:30 p.m. For information regarding bids and the bidding process, please call (212) 442-4018.

j1-d31

#### **HEALTH AND MENTAL HYGIENE**

#### AGENCY CHIEF CONTRACTING OFFICER

Services (Other Than Human Services)

CISCO PHONES AND SWITCHES – Intergovernmental Purchase – Judgment required in evaluating proposals -PIN# 13MI021501R0X00 – AMT: \$283,933.42 – TO: Bluewater Communications Group, LLC, 110 Parkway Drive South, Suite A, Hauppauge, NY 11788.

• MENTAL HEALTH SERVICES - PSYCHOSOCIAL **CLUB** – Required Method (including Preferred Source) – PIN# 13AZ002001R0X00 – AMT: \$1,314,130.00 – TO: Venture House, Inc., 150-10 Hillside Avenue, Jamaica,

#### HOUSING AUTHORITY

■ SOLICITATIONS

 $Construction \, / \, Construction \, Services$ 

ELEVATOR REHABILITATION AND MAINTENANCE AND SERVICE FOR THIRTY-TWO (32) ELEVATORS AT DOUGLASS I, II, AND DOUGLASS ADDITION – AT 10:00 A.M. – Bid documents are available Monday through Friday, 9:00 A.M. to 4:00 P.M., for a \$25.00 fee in the form of a money order or certified check made payable to NYCHA. Documents can also be obtained by registering with I-supplier and downloading documents.

Use the following address unless otherwise specified in notice, to secure, examine or submit bid/proposal documents, vendor pre-qualification and other forms; specifications/ blueprints; other information; and for opening and reading of bids at date and time specified above.

Housing Authority, 90 Church Street, New York, NY 10007.

Vaughn Banks (212) 306-6727; Fax: (212) 306-5152; vaughn.banks@nycha.nyc.gov

**☞** n20

### PURCHASING

■ SOLICITATIONS

Goods

 $\begin{array}{l} \textbf{SCO\_PEST CONTROL, BAITS} - \text{Competitive Sealed Bids} \\ - \text{RFQ\# } 58973 \text{ RS} - \text{DUE } 12\text{-}06\text{-}12 \text{ AT } 10\text{:}35 \text{ A.M.} \end{array}$ 

 $Use\ the\ following\ address$  unless otherwise specified in notice, to secure, examine or submit bid/proposal documents, vendor pre-qualification and other forms; specifications/ blueprints; other information; and for opening and reading of bids at date and time specified above.

Housing Authority, 23-02 49th Avenue, 5th Floor SCOD Long Island City, NY 11101.

Bid documents available via internet ONLY: http://www.nyc.gov/html/nycha/html/business/goods\_materials.shtml Robin Smith (718) 707-5446;

Robin.Smith@nycha.nyc.gov

## PARKS AND RECREATION

■ INTENT TO AWARD

Goods & Services

SAFARI MAINTENANCE AND SUPPORT RENEWAL Sole Source – Available only from a single source -PIN# 85755846 – DUE 11-30-12 AT 12:00 P.M. – Department of Parks and Recreation intends to enter into a Sole Source negotiation with The Active Network. The Active Network provides Parks and Recreation with Safari software. Safari software intended purpose is to track, record membership and permits for Parks and Recreation. Maintenance and support is also provided. Any firm that would like to express their interest in providing services for similar projects in the future may do so by joining the city bidders list by filling out the NYC-FMS vendor enrollment application available online at www.NYC.gov/selltonyc, and hard copy by calling the Vendor Enrollment Center at (212) 857-1680.

Use the following address unless otherwise specified in notice, to secure, examine or submit bid/proposal documents, vendor pre-qualification and other forms; specifications/ blueprints; other information; and for opening and reading of bids at date and time specified above.

Parks and Recreation, 24 W. 61st Street, 4th Floor, New York, NY 10023. Dorothea Clinton (212) 830-7934;  $Fax: (917)\ 849\text{-}6666;\ Dorothea. Clinton@parks.nyc.gov$ 

n19-26

n16-30

## REVENUE AND CONCESSIONS

■ SOLICITATIONS

 $Services\ (Other\ Than\ Human\ Services)$ 

DEVELOPMENT, OPERATION AND MAINTENANCE OF AN OUTDOOR CAFE AND BIKE RENTAL STATION - Competitive Sealed Proposals - Judgment required in evaluating proposals - PIN# Q99-SB-O-BK BR 2012 - DUE 01-04-13 AT 3:00 P.M. - Request for Proposals (RFP) for the Development, Operation, and Maintenance of an Outdoor Cafe and Bike Rental Station, with optional Entertainment Venue and Boat Rental concession, at Flushing Meadows Corona Park, Queens.

There will be a recommended on-site proposer meeting and site tour on Friday, December 7, 2012 at 1:00 P.M. We will meet at the Ederle Terrace Pavilion. If you are considering responding to this RFP, please make every effort to attend this recommended meeting. To obtain driving or general directions to Ederle Terrace, please call (718) 760-6600.

Use the following address unless otherwise specified in notice, to secure, examine or submit bid/proposal documents, vendor pre-qualification and other forms; specifications/ blueprints; other information; and for opening and reading of bids at date and time specified above.

Parks and Recreation, The Arsenal-Central Park, 830 Fifth Avenue, Room 407, New York, NY 10021. Glenn Kaalund (212) 360-1397; Fax: (212) 360-3434; glenn.kaalund@parks.nyc.gov

OPERATION AND MAINTENANCE OF A CAFE AT HUNTER'S POINT SOUTH – Competitive Sealed Proposals – Judgment required in evaluating proposals - PIN# QHPS-SB-2012 – DUE 01-11-13 AT 3:00 P.M. – There will be a recommended on-site proposer meeting on Wednesday, December 5, 2012 at 11:00 A.M. We will be meeting in Poor 407 of the Arrend which is leasted at \$20 meeting in Room 407 of the Arsenal, which is located at 830 5th Avenue, in Central Park, Manhattan. If you are considering responding to this RFP, please make every effort to attend this recommended meeting

TELECOMMUNICATION DEVICE FOR THE DEAF (TDD)

Use the following address unless otherwise specified in notice, to secure, examine or submit bid/proposal documents, vendor pre-qualification and other forms; specifications/blueprints; other information; and for opening and reading of bids at date and time specified above.

Parks and Recreation, The Arsenal-Central Park,
830 Fifth Avenue, Room 407, New York, NY 10021 Alexander Han (212) 360-1397; Fax: (212) 360-3434;

MAINTENANCE OF LAKESIDE IN PROSPECT PARK, BROOKLYN – Competitive Sealed Proposals – Judgment required in evaluating proposals - PIN# PPA01-BK-2012 – DUE 01-31-13 AT 2:00 P.M.

TELECOMMUNICATION DEVICE FOR THE DEAF (TDD)

Use the following address unless otherwise specified in notice, to secure, examine or submit bid/proposal documents, vendor pre-qualification and other forms; specifications venuor pre-quamication and other forms; specifications/ blueprints; other information; and for opening and reading of bids at date and time specified above. Parks and Recreation, Prospect Park Alliance, 95 Prospect Park West, Brooklyn, NY 11215. Barbara Christ (646) 393-9031; Fax: (212) 360-3434; behrist@prospectnark.gr bchrist@prospectpark.org

n16-30

### SCHOOL CONSTRUCTION AUTHORITY

CONTRACT SERVICES

alexander.han@parks.nyc.gov

■ SOLICITATIONS

 $Construction \, / \, Construction \, \, Services$ 

NEW THREE (3) STORY ADDITION – Competitive Sealed Bids – PIN# SCA13-025004-1 – DUE 01-03-13 AT 3:00 P.M. – PS 343 at Peck Slip (Manhattan). Project Range: \$41,520,000.00 to \$43,702,000.00. Non-refundable bid document charge: \$250.00.
Limited List, Bids will only be accepted from the following

Prime General Contractors: Citnalta Construction; Leon D. DeMatteis Construction Co.; Iannelli Construction Co.; Turner Construction Company; Plaza Construction Corp.; Pavarini McGovern; Hunter Roberts Construction; Skanska USA Building, Inc.; and E.W.

Use the following address unless otherwise specified in notice, to secure, examine or submit bid/proposal documents, vendor pre-qualification and other forms; specifications/ blueprints; other information; and for opening and reading of bids at date and time specified above. School Construction Authority, 30-30 Thomson Avenue, First Floor, Long Island City, NY 11101. Ricardo Forde (718) 752-5288; Fax: (718) 472-0477;

**☞** n20

## SMALL BUSINESS SERVICES

■ SOLICITATIONS

Services (Other Than Human Services)

PAY FOR SUCCESS VALIDATOR - CUNY ASAP PROGRAM – Negotiated Acquisition – PIN# 80113N0004 – DUE 11-27-12 AT 12:00 P.M. – The New York City Department of Small Business Services (SBS), on behalf of the Center for Economic Opportunity (CEO), intends to enter into negotiations with one or more qualified vendors with into negotiations with one or more qualified vendors with expertise in providing verification and validation of outcome targets for the CUNY ASAP program. The CUNY ASAP program is designed to help students earn their Associate Degrees within three years by providing academic, social, and financial supports. The selected Vendor will advise and agree to the use of specific methodologies to assess outcomes, monitor outcome measures, and determine whether outcomes targets have been met. The selected Vendor will provide documentation that these targets have been met. Funding for this project is contingent upon receipt of a federal this project is contingent upon receipt of a federal Department of Labor Employment and Training Administration grant. (EPIN: 80113N0004).

A contract award will be made by the Negotiated Acquisition source selection method, pursuant to City of New York Procurement Policy Board Rules (PPB Rules) Section 3-04(b) (2) because SBS has determined that it is neither practical nor advantageous to award the proposed contract by competitive sealed bids or competitive sealed proposals, and that this source selection method is in the City's best

It is anticipated that the contract to be awarded through this solicitation will have an initial four-year term with one 1-year renewal commencing on January 1, 2013 and ending on December 31, 2016

Any vendors with similar expertise that wishes to express an interest to be considered for this procurement is invited to do so by contacting Daryl Williams, Agency Chief Contracting Officer by e-mail at procurementhelpdesk@sbs.nyc.gov or by mail sent to NYC SBS, Attn: Daryl Williams, 110 William Street, 7th Floor, New York, NY 10038 or by fax to (212) 618-8867. All expressions of interest must be received by the Agency by November 27, 2012 by 12:00 P.M. All expressions of interest must include the following information: Contact Person's Name, Organization's Name, Address, Telephone Number, Fax Number, and E-mail

Use the following address unless otherwise specified in notice, to secure, examine or submit bid/proposal documents, vendor pre-qualification and other forms; specifications blueprints; other information; and for opening and reading of bids at date and time specified above.

Department of Small Business Services, 110 William Street, 7th Floor, New York, NY 10038. William Choi (212) 618-8728; Fax: (212) 618-8867; wchoi@sbs.nyc.gov

## SPECIAL MATERIALS

### **AGING**

NOTICE

#### **Notice of Concept Paper**

Prior to the release of a Request for Proposals (RFP) for the Naturally Occurring Retirement Community (NORC) Program, the NYC Department for the Aging (DFTA) has developed a Concept Paper that presents the Department's approach to this essential program. The Concept Paper describes the types of NORCs that DFTA seeks to fund and various elements of program design, as well as other information of interest to potential proposers. We invite your review and comment. The NORC Concept Paper will be posted on DFTA's website at <a href="www.nyc.gov/aging">www.nyc.gov/aging</a> beginning November 28, 2012.

#### **CITY PLANNING**

ENVIRONMENTAL ASSESSMENT AND REVIEW

NOTICE

#### **CONDITIONAL NEGATIVE DECLARATION**

**Project Identification** CEQR No. 07DCP050Q ULURP Nos. 070352ZMQ SEQRA Classification: Unlisted Lead Agency City Planning Commission 22 Reade Street New York, NY 10007 Contact: Robert Dobruskin (212) 720-3423

#### Name, Description and Location of Proposal

#### Flushing Meadows East Rezoning

The applicant, Avery Fowler Owners, is proposing a zoning map amendment to rezone a block (Block 5076, Lots 1, 5, 7, 9, 11, 14, 16, 18, 20, 29, 31, 43, 61, 65, 67, 69, 75 and 160) from M1-1 and M1-2 to C2-6A. The proposed action would facilitate a proposal by the applicant to develop their property (Block 5076, Lots 9, 11, 14, 16, 18, 31, 43, 61, 65, 69, 75 and 160) with five, five- to seven-story, mixed-use buildings consisting of approximately 350 dwelling units and 138,000 square feet of commercial space. The proposed rezoning area is bounded by College Point Boulevard, 131st Street, Avery Avenue and Fowler Avenue in the Flushing neighborhood of Queens, Community District 7.

The eastern end of the rezoning area is located within an M1-1 zoning district. The remainder of area is within an M1-2 zoning district. M1-1 and M1-2 are light industrial districts permitting manufacturing and commercial Use Groups 4 through 14, 16 and 17 at a floor area ratio (FAR) of 1.0 and 2.0, respectively. Community Facilities without sleeping accommodations are permitted in M1-1 districts at 2.4 FAR, and in M1-2 Districts, at 4.8 FAR. Currently, the rezoning area consists of a mid-block two-family dwelling, a gas station, two live poultry establishments, office and general retail establishments, and accessory surface parking

The proposed C2-6A district is a local service commercial district that is generally occupied by residential buildings with retail uses on the lower floors. Permitted commercial uses in C2-6A districts include retailers such as grocery stores, dry cleaners, and restaurants that serve the immediate neighborhood.

C2-6A districts permit a maximum 2.0 FAR for commercial uses and a maximum 4.0 FAR for residential uses. Residential uses in C2-6A districts are governed by the bulk  $\,$ regulations of the R7A district, which allows a maximum base and building height of 65 and 85 feet, respectively.

Parking is required for 50% of the total dwelling units.

In order to assess the impacts associated with the proposed action, a Reasonable Worst Case Development Scenario was established. In total five projected development sites were most likely to be developed in the future v the proposed action. As a result of the proposed action, it is anticipated that new development on those sites would consist of 378 dwelling units and 148,100 square feet of retail or service space. Absent the proposed action, it is anticipated that those sites would contain 2 dwelling units and 243,947 square feet of commercial space. The projected incremental change on those sites over the no-action scenario is 376 dwelling units and a 95,847 square feet reduction of retail or

Additionally, one potential development site was identified as less likely to be developed in the future with the proposed action. The build year is 2014.

The proposed rezoning includes (E) designations on projected and potential development sites in order to preclude future air quality, noise and hazardous materials impacts, which could occur as a result of the proposed action. The  $\left( E\right)$ designation number is E-290.

The (E) designation requirements related to hazardous materials would apply to the following block and lots:

Projected Development Sites 1-5

Block 5076 Lot(s) 5, 7, 9, 11, 14, 16, 67 and 160 Block 5076 Lot(s)18, 20 and 29 Block 5076Lot 31

43

61, 65, 69 and 75

Lot

Lot(s)

Potential Development Site 1

5076

5076

Block

Block

Block 5076 Lot 1

The text of the (E) designation for hazardous materials is as

#### <u>Task 1 – Sampling Protocol</u>

The applicant must submit to the Mayor's Office of Environmental Remediation (OER) for review and approval, a Phase 1 of the site.

If site sampling is necessary, a soil and groundwater testing protocol including a description of methods and a site map with all sampling locations clearly and precisely represented must be submitted to OER. No sampling program should begin until written approval of a protocol is received from the OER. The number and location of sample sites should be selected to adequately characterize the site, the specific source of suspected contamination (i.e., petroleum based contamination or non-petroleum based contamination) and the remainder of the site's condition. The characterization should be complete enough to determine what remediation strategy (if any) is necessary after review of sampling data. Guidelines and criteria for selecting sampling locations and collecting samples are provided by the OER upon request.

#### Task 2 - Remediation Determination and Protocol

A written report with findings and a summary of the data must be submitted to the OER after completion of the testing phase and laboratory analysis for review and approval. After receiving such tests results, a determination will be made by the OER if the results indicate that remediation is necessary.

If the OER determines that no remediation is necessary, written notice shall be given by the OER.

If based on the test results, the OER concludes that remediation is required; a remediation plan must be prepared and submitted to the OER for review and approval. The applicant must complete such remediation when and as determined necessary by the OER. The applicant should then provide proper documentation, including an engineering certification, that the work has been satisfactorily completed.

An OER-approved construction-related health and safety plan would be implemented during excavation and construction activities to protect workers and the community from potentially significant adverse impacts associated with contaminated soil and/or groundwater. This Plan would be submitted to the OER with the remediation plan for review and approval prior to implementation.

The (E) designation for air quality would preclude the potential for significant adverse air quality impacts related to heating and hot water systems (HVAC) emissions. The following properties require both natural gas and setbacks for the HVAC systems in order to avoid the potential for significant adverse impacts related to air quality:

Projected Development Sites 1-5

1 rojected Betetophient Stics 1 9			
Block	5076	Lot(s)	5, 7, 9, 11, 14, 16, 67 and 160
Block	5076	Lot(s)	18, 20 and 29
Block	5076	Lot	31
Block	5076	Lot	43
Block	5076	Lot(s)	61, 65, 69 and 75

The text for the (E) designations for air quality for the above properties is as follows:

Block 5076, Lots 5, 7, 9, 11, 14, 16, 67 and 160 (Projected Development Site 1): Any new residential and/or commercial development on the above-referenced properties must use natural gas as the type of fuel for space heating and hot water (HVAC) systems and ensure that the HVAC stack(s) are located on a 6-story roof at least 25 feet from the lot line facing 131st Street to avoid any potential significant adverse air quality impacts.

Block 5076, Lots 18, 20 and 29 (Projected Development Site 2): Any new residential and/or commercial development on the above-referenced properties must use natural gas as the type of fuel for space heating and hot water (HVAC) systems and ensure that the HVAC stack(s) are located on the 6-story rooftop at least 25 feet from the lot lines facing 131st Street and College Point Boulevard to avoid any potential significant adverse air quality impacts.

Block 5076, Lot 31 (Projected Development Site 3): Any new residential and/or commercial development on the abovereferenced properties must use natural gas as the type of fuel for space heating and hot water (HVAC) systems and ensure that the HVAC stack(s) are located on the 6-story rooftop t least 20 feet from the lot line facing, College Point Boulevard, to avoid any potential significant adverse air quality impacts.

Block 5076, Lot 43 (Projected Development Site 4): Any new residential and/or commercial development on the abovereferenced properties must use natural gas as the type of fuel for space heating and hot water (HVAC) systems and ensure that the HVAC stack(s) are located on the 5-story roof top at least 25 feet from the lot lines facing College Point Boulevard to avoid any potential significant adverse air quality impacts.

Block 5076, Lots 61, 65, 69 and 75 (Projected Development Site 5): Any new residential and/or commercial development on the above-referenced properties must use natural gas as the type of fuel for space heating and hot water (HVAC) systems and ensure that the HVAC

stack(s) are located on the five-story rooftop at least 20 feet from the lot lines facing Fowler Avenue and College Point Boulevard to avoid any potential significant adverse air quality impacts.

With the placement of the (E) designations on the above block and lots, no significant air quality impacts related to HVAC emissions would be expected as the result of the proposed

There are two levels of required noise attenuation. Depending on the ambient noise levels they would require 31 and 33 dBA of window/wall attenuation. The (E) designation for noise would preclude the potential for significant adverse impacts related to high levels of ambient noise. The text of the (E) designation for certain noise attenuation requirements for the properties identified follows below.

The following properties require 31 dBA of noise attenuation in order to avoid the potential for significant adverse impacts related to noise:

Projected Development Sites 2 and 3 5076Block Lot(s) 18, 20 and 29 Block 5076 Lot 31

The text for the (E) designation for noise for the above properties is as follows:

In order to ensure an acceptable interior noise environment, future residential/commercial uses must provide a closed window condition with a minimum of 31 dB(A) window/wall attenuation on all facades in order to maintain an interior noise level of 45 dB(A). In order to maintain a closed-window condition, an alternate means of ventilation must also be provided. Alternate means of ventilation includes, but is not limited to, central air conditioning or air conditioning sleeves containing air conditioners.

The following properties require 33 dBA of noise attenuation in order to avoid the potential for significant adverse impacts related to noise:

Projected Development Sites 1, 4 and 5 Lot(s) 5, 7, 9, 11, 14, 16, 67 and 160 Block 5076Block 5076 Lot 43 61, 65, 69 and 75 Block 5076 Lot(s)

The text of the (E) designation for noise for the above properties is as follows:

In order to ensure an acceptable interior noise environment, future residential/commercial uses must provide a closed window condition with a minimum of 33 dB(A) window/wall attenuation on all facades in order to maintain an interior noise level of 45 dB(A). In order to maintain a closed-window condition, an alternate means of ventilation must also be provided. Alternate means of ventilation includes, but is not limited to, central air conditioning or air conditioning sleeves containing air conditioners.

With the attenuation measures specified above, the proposed action would not result in any significant adverse noise impacts, and would meet CEQR guidelines.

Additionally, to avoid any potential significant adverse impacts, the applicant has entered into a Restrictive Declaration for archaeology for their properties at Block 5076 Lots 9, 11, 14, and 16.

## Statement of No Significant Effect:

The Environmental Assessment and Review Division of the Department of City Planning, on behalf of the City Planning Commission, has completed its technical review of the Environmental Assessment Statement, dated July 31, 2012, prepared in connection with the ULURP Application (No. 070352ZMQ). The City Planning Commission has determined that the proposed action will have no significant effect on the quality of the environment, once it is modified as follows:

The applicant agrees via a restrictive declaration to conduct archaeological identification, investigation and mitigation in accordance with the CEQR Technical Manual and New York City Landmarks Preservation Commission (LCP) Guidelines for Archaeological Work in New York City. The restrictive declaration also restricts the applicant from submitting any permit applications to the DOB that would allow for soil disturbance on the subject property until such time that LPC provides the necessary written notice to DOB.

## **Supporting Statement:**

The above determination is based on an environmental assessment which finds that:

By letter dated April 12, 2010, LPC determined that the site may be archaeologically significant and that further testing would be required in order to determine if the site contains Native American remains from burials and occupation as well as from circa 1859 residential occupation. As such, the applicant has entered into a restrictive declaration which requires that prescribed archaeological work be conducted in accordance with CEQR Technical Manual and LPC Guidelines for Archaeological Work in New York City.

The restrictive declaration is binding upon the property's successors and assigns. The declaration serves as a mechanism to assure the archaeological testing be conducted and that any necessary mitigation measures be undertaken prior to any site disturbance (i.e., site grading, excavation, demolition, or building construction). The restrictive declaration was prepared in a form acceptable to the LPC and the restrictive declaration was executed on August 4, 2010 and submitted for recordation with the City's Department of Finance on December 7, 2010.

Consequently, no significant adverse impacts to archaeological resources are expected.

- The (E) designation for air quality, noise and hazardous materials for properties at Block 5076and Lots 1 (Potential Development Site #1), 5, 7, 9, 11, 14, 16, 67, 160 (Projected Development Site #1), 20, 29 (part of Projected Development Site #2), 31 (Projected Development Site #3), 61, 65, 69 and 75 (Projected Development Site #5), where new construction is projected for these sites, would ensure that the proposed actions would not result in significant adverse impacts.
- (E) designations for air quality, noise and hazardous materials on existing buildings at Block 5076 and 3. Lots 18 (part of Projected Development Site #2), and 43 (Projected Development Site #4) would ensure the projected enlargement of the existing warehouse/office buildings on the site and the conversion of the enlarged buildings to residential use would incorporate appropriate window wall attenuation, HVAC stack location and fuel type, and begoverness where the With the conversion of the stack location and stack when the conversion of the stack location and stack when the work when the stack hazardous materials controls. With these measures in place no significant adverse impacts are expected
- 4. No other significant adverse effects on the environment which would require an Environmental Impact Statement are foreseeable.

It is fully agreed and understood that if the foregoing conditions, modification, and alterations are not fully incorporated into the proposed action, this Conditional Negative Declaration shall become null and void. In such event, the applicant shall be required to prepare a Draft Environmental Impact Statement before proceeding further with said proposal.

This Conditional Negative Declaration has been prepared in accordance with Article 8 of the Environmental Conservation Law 6NYCRR part 617.

**☞** n20

### **HOUSING PRESERVATION & DEVELOPMENT**

NOTICE

10101

#### REQUEST FOR COMMENT REGARDING AN APPLICATION FOR A CERTIFICATION OF NO HARASSMENT

Notice Date: November 13, 2012

To: Occupants, Former Occupants, and Other **Interested Parties** 

I	Property: <u>Address</u>	Application #	<b>Inquiry Period</b>
	225 Bowery, Manhattan a/k/a 223½ -225 Bowery	117/12	October 1, 2009 to Present
ı	136 West 127th Street, Manh		October 1, 2009 to Present
ı	17 West 127th Street, Manha 255 West 121st Street, Manha		October 9, 2009 to Present October 10, 2009 to Present
ı	118 West 127th Street, Manh		October 18, 2009 to Present
ı	4 West 31st Street, Manhatta a/k/a 4-10 West 31st Street	n 124/12	October 18, 2009 to Present
I	104 East 10th Street, Manhat	ttan 127/12	October 26, 2009 to Present
I	563 Walton Avenue, Bronx	119/12	October 1, 2009 to Present

## Authority: SRO, Administrative Code §27-2093

Before the Department of Buildings can issue a permit for the alteration or demolition of a single room occupancy multiple dwelling, the owner must obtain a "Certification of No Harassment" from the Department of Housing Preservation and Development ("HPD") stating that there has not been harassment of the building's lawful occupants during a specified time period. Harassment is conduct by an owner that is intended to cause, or does cause, residents to leave or otherwise surrender any of their legal occupancy rights. It can include, but is not limited to, failure to provide essential services (such as heat, water, gas, or electricity), illegally locking out building residents, starting frivolous lawsuits, and using threats or physical force.

The owner of the building identified above has applied for a Certification of No Harassment. If you have any comments or evidence of harassment at this building, please notify HPD at CONH Unit, 100 Gold Street, 3rd Floor, New York, NY 10038 by letter postmarked not later than 30 days from the date of this notice or by an in-person statement made within the same period. To schedule an appointment for an in-person statement, please call (212) 863-5277, (212) 863-8211 or (212) 863-8298.

n13-20

#### 09/23/12 ARSHAD \$8.0000 APPOINTED MAHMOOD 10101 YES MASCOLL MELISA 10101 \$8.0000 APPOINTED YES 09/27/12 MEDICA MILLER NARESKI 04841 04294 04096 \$23968.0000 \$36.4725 \$51568.0000 NO YES 09/27/12 09/09/12 09/02/12 RONELLA RESIGNED **CHANGES IN PERSONNEL** KATHERIN A KATHARIN M APPOINTED APPOINTED YES 10102 10101 \$10.9900 09/30/12 09/21/12 09/09/12 NIEVES ELISSA RESIGNED YES APPOINTED COMMUNITY COLLEGE (KINGSBORO) NUNES CILIENA \$8.0000 YES FOR PERIOD ENDING 10/12/12 PALMERI MARIA 04601 APPOINTED YES \$14.0000 \$8.0000 \$43662.0000 09/30/12 09/27/12 09/04/12 10102 10101 YES YES SHERONE TITLE PEMBERTON-CARTE RESIGNED PEREGRING APPOINTED RAMIRO NAME NUM SALARY ACTION PROV EFF DATE KATHERYN L YES PETRYSSYN 04017 APPOINTED KOKOTAS IRENE \$56126.0000 APPOINTED 09/02/12 04096 YES ANDREW S JENIFFER P 04294 10102 \$48.6300 \$12.9700 \$8.0000 09/09/12 09/13/12 09/19/12 APPOINTED PRAYZNER YES 09/09/12 KUCHIRKO YANA 04294 \$85.1025 APPOINTED YES APPOINTED QUEVEDO VARGAS PAULE \$10.9900 RESIGNED 09/16/12 10101 LA FORTUNE N 10102 YES RIVERA, JR. EDWIN APPOINTED YES \$8.0000 \$12.1800 \$8.0000 APPOINTED APPOINTED APPOINTED YES YES 09/20/12 09/11/12 09/20/12 SINGH SALWINDE 10101 XIAOTING \$43662.0000 APPOINTED 09/09/12 LAU 04017 YES SUSAN KENLEY SMALE M W PENG FEI APPOINTED LI 04294 \$36.4725 YES 09/09/12

TUESDAY, N	OVEMB	E	R 20, 2	2012		T	HE CIT
STANDFORD STELL EDMAN	YVONNE ALEXIS	E	04294 04294	\$109.4175 \$29.1780	APPOINTED	YES YES	09/09/12 09/23/12
STELLERMAN STEVENSON TAITT	MONA DAWN	н	10102 04294	\$29.1780 \$9.7200 \$85.1025	APPOINTED APPOINTED APPOINTED	YES YES	09/23/12 09/09/12 09/09/12
THOMPSON	BRIAN	W	10101	\$8.0000	APPOINTED	YES	09/19/12
TISO	ELISABET		04294	\$36.4725	APPOINTED	YES	09/09/12
TURNER	COURTNEY	L	10102	\$9.7200	RESIGNED	YES	09/29/12
VANDYKE		J	04294	\$38.9040	APPOINTED	YES	09/23/12
WYNN	LARISE	М	04294	\$77.8080	APPOINTED	YES	09/09/12
ZAMBRANO	ABIGAIL		04294	\$38.9040	APPOINTED	YES	09/23/12
	112101112	С	OMMUNIT	Y COLLEGE (MANHAT	TTAN)	110	03/23/22
NAME BHATIA	ANNETTE	0	TITLE NUM 04099	SALARY \$51195.0000	ACTION APPOINTED	PROV YES	EFF DATE 09/30/12
BRATHWAITE BROWN	NYEISHA KNIKIA	Z	10102 04716	\$9.8500 \$114.2805	APPOINTED APPOINTED	YES YES	09/30/12 09/14/12 08/26/12
CAMACHO	JESSICA	L	10102	\$11.0000	APPOINTED	YES	10/01/12
CASTILLO	KARIM		04865	\$32571.0000	INCREASE	YES	09/16/12
CASTILLO	MARIA	M	04802	\$33036.0000	APPOINTED	NO	09/28/12
CHOI	FELICE		04716	\$142.2338	INCREASE	YES	08/26/12
COUCHMAN	CHRSTAL	N	10102	\$9.8500	APPOINTED	YES	09/06/12
D'AMATO	BO		04294	\$36.4725	DECREASE	YES	08/26/12
DEFILLIPPO	PATRICIA		04294	\$36.4725	INCREASE	YES	08/26/12
ELEGBE	IYABODE		04294	\$77.4720	DECREASE	YES	10/07/12
FAROOK	SUWAIBA		10102	\$11.0000	APPOINTED	YES	09/15/12
FELIZ	MARIO		10102	\$12.0000	APPOINTED	YES	09/24/12
FOUT	ANGELA	M	04294	\$83.3031	DECREASE	YES	08/26/12
GARCIA TORRES	JOSE	L	10102	\$9.8500	APPOINTED	YES	09/10/12
GEDEON	MYRLANDE	A	10102	\$9.8500	RESIGNED	YES	03/01/12
GEORGE	MICHAEL		04686	\$47.5800	APPOINTED	YES	08/24/12
GRASSO	DOROTHY	L	04607	\$72.0594	INCREASE	YES	10/07/12
GREENE	LOUISE		04294	\$72.0594	INCREASE	YES	10/07/12
HALL	AMANDA	м	10102	\$12.0000	APPOINTED	YES	09/24/12
HARAN	KELLY		04601	\$25.6000	APPOINTED	YES	09/17/12
HELDENFELS	BRENDAN		10102	\$9.8500	RESIGNED	YES	07/01/12
HENDERSON	PAMELA		04716	\$45.3880	APPOINTED	YES	10/07/12
HORSFORD	MARIA		10102	\$9.8500	APPOINTED	YES	09/03/12
ISAAC	ROCHELL		04294	\$137.8688	INCREASE	YES	08/26/12
	MOHAMED JUDINE	Α_	10102 04716	\$9.8500 \$78.6185	APPOINTED DECREASE	YES YES	09/24/12 08/26/12
KAPLAN	ERIN	R	04294	\$48.6300	APPOINTED	YES	09/23/12
KARRASS	MARGARET	_	04687	\$44.1200	APPOINTED	YES	08/22/12
KERNIS	NEIL	I	04716	\$85.3727	APPOINTED	YES	10/07/12
KIEFER	DAVID	R	04294	\$131.5313	INCREASE	YES	08/26/12
KIM	JUNGAH	M	04294	\$75.0000	APPOINTED	YES	09/23/12
KLIMKIEWICZ	LISA		04625	\$37.5700	APPOINTED	YES	09/20/12
LA SALLE-ACEVED LABARGE LACSAMANA	AXEL SARAH CORAZON	J A	10102 04716 04294	\$10.0000 \$78.8887 \$57.8738	APPOINTED APPOINTED INCREASE	YES YES VES	09/24/12 10/07/12 09/23/12
LACSAMANA LINARES LITTILEFIELD	CORAZON CARLOS MARCI		04606	\$123.7050	INCREASE INCREASE	YES YES VES	09/23/12 08/26/12 09/23/12
LITTLEFIELD	MARCI		04607	\$75.0000	APPOINTED	YES	09/23/12
LYNCH	TENESHA		04099	\$51195.0000	RESIGNED	YES	09/30/12
MALAJ	AUREL		10102	\$14.0000	APPOINTED	YES	09/24/12
MASON	SEAN	T	04841	\$11.4700	APPOINTED	YES	08/07/12
MASTERSON	ROBERT		04608	\$75.0000	APPOINTED	YES	09/23/12
MEDINA	KARINA	L	04294	\$48.6300	DECREASE	YES	09/23/12
MELECIO	EDYL		10102	\$9.8500	RESIGNED	YES	09/08/12
MIAH	ALAM		10102	\$10.0000	APPOINTED	YES	09/27/12
MOBARAK	SARAH		10102	\$12.0600	APPOINTED	YES	09/10/12
NIYAZOV	RAFAEL	S	04606	\$61.8525	DECREASE	YES	08/26/12
NOSSA	GEORGE	A	04294	\$60.5250	DECREASE	YES	08/26/12
PIPER	KAREN	s	10102	\$9.8500	APPOINTED	YES	08/27/12
POMNICHOWSKI	ALEC		04689	\$38.9100	APPOINTED	YES	08/27/12
RANI	CHIGURUP	s	04293	\$57.3600	INCREASE	YES	08/26/12
ROBERTS	KAREEM		04294	\$87.5340	INCREASE	YES	08/26/12
SALVATI	ANNA		04607	\$65.4675	INCREASE	YES	08/26/12
SELVARASA	SUKIRTHA		10102	\$14.0000	APPOINTED	YES	10/01/12
SPEVACK	HAROLD	M	04605	\$40.1400	DECREASE	YES	08/26/12
STROBEL	AMY	E	10102	\$10.9900	APPOINTED	YES	09/10/12
SUNDERLAND SZTUKA	MICHAEL MARIANNE	s	04294 04294	\$65.7656 \$153.1845	INCREASE	YES YES	08/26/12 08/26/12
THOMPSON	CODY		10102	\$9.8500	RESIGNED	YES	08/11/12
TOWNSEND	ROSE		10102	\$10.0000	APPOINTED	YES	10/01/12
VANDROSS WILKINSON WINE	ALANDRA SEAN LINDA	0	10102 10102 10102	\$9.8500 \$12.0000 \$13.2500	RESIGNED APPOINTED APPOINTED	YES YES YES	08/25/12 09/24/12 09/10/12
			COMMUN	ITY COLLEGE (HOST	ros)	110	03/10/12
NAME ADEDJOUMAN	MASKANA		TITLE NUM 10102	SALARY \$15.0000	ACTION APPOINTED	PROV YES	EFF DATE 09/20/12
BAEZ TACTUK	THOMAS	A	10102	\$15.0000	APPOINTED	YES	09/20/12
BRANCO MORENO	DAVID		04294	\$88.9200	APPOINTED	YES	09/09/12
BRIGGS	CHAZ	E	10102	\$10.9900	APPOINTED	YES	09/14/12
CAPPI	STEFANIA		10102	\$9.8500	APPOINTED	YES	09/20/12
CASTRO	ADELYN	E	10102	\$11.0000	APPOINTED	YES	09/24/12
CESPEDES	CARLOS		10102	\$16.0000	APPOINTED	YES	09/12/12
COLLINS	JOHN	J	04888	\$25.0000	APPOINTED	YES	09/18/12
DIAS	CHRISTIN	M	04099	\$64956.0000	APPOINTED	YES	09/23/12
GARCIA GOODALL	DAVID TIMOTHY	_	10102	\$11.0000 \$9.8500	APPOINTED APPOINTED	YES YES	09/21/12 09/18/12
GUICE	MARVELA	L	04625	\$45.0000	APPOINTED	YES	09/13/12
HAIDARA	FATOUMAT		10102	\$10.9900	RESIGNED	YES	08/31/12
HUTT JONES LUND	CASSANDR LAUREN RICHARD	M	10102 04294 04888	\$10.2400 \$33.3500 \$25.0000	APPOINTED APPOINTED APPOINTED	YES YES YES	09/24/12 09/09/12 09/25/12
LYNCH MARTINEZ	ALBA SHIANNY	I M	04099 10102	\$44552.0000 \$9.8500	APPOINTED APPOINTED	YES YES	09/23/12 09/23/12 09/12/12
MENDEZ DE LEON	EDUARDO	A	10102	\$9.8500	APPOINTED	YES	09/20/12
MOORE	DWAYNE		10102	\$10.0000	APPOINTED	YES	09/19/12
MORALES	MARIBEL	м	04625	\$33.1800	APPOINTED	YES	09/10/12
ORTEGA DE LEON	EMERLIN		10102	\$15.0000	APPOINTED	YES	09/20/12
PALMIERI	DEBRA		04294	\$35.6600	APPOINTED	YES	09/23/12
PEREZ	ELIANA		10102	\$16.0000	APPOINTED	YES	09/12/12
PEREZ	JESSICA	A	04625	\$40.0000	APPOINTED	YES	09/15/12
PINEDA	SASHA		10102	\$15.0000	APPOINTED	YES	09/20/12
ROSAS	SANDY	C	10102	\$15.0000	APPOINTED	YES	09/20/12
SEVERINO VARGAS	NATIELIX		10102	\$9.8500	APPOINTED	YES	09/18/12
TILGHMAN WASHINGTON WILLIAMS	EDWARD SHARON CHERYL	S	04888 04294 04294	\$25.0000 \$41.6800 \$76.1900	APPOINTED APPOINTED APPOINTED	YES YES YES	09/18/12 09/09/12 08/26/12
	шин	С	OMMUNIT	Y COLLEGE (LAGUAF	RDIA)	150	50/20/IZ
NAME	MADY		TITLE NUM	RIOD ENDING 10/12  SALARY	ACTION	PROV	EFF DATE
ABD EL MALEK	MARK	E	10102	\$9.7200	APPOINTED	YES	09/10/12
ABDEL AAL	SAMAR	A	04294	\$64.8400	APPOINTED	YES	09/18/12
AGUILAR-MALDONA AKUZIE BOLLANOS	STELLA	N	04688 10102 04294	\$40.4500 \$9.7200 \$64.8400	APPOINTED APPOINTED	YES YES	09/06/12 09/04/12
BOLLANOS BROWN CORREA	THEMISTO VICTORIA IVAN	D	04294 04294 04017	\$64.8400 \$67.4200 \$46328.0000	APPOINTED APPOINTED APPOINTED	YES YES YES	09/06/12 09/10/12 09/30/12
CORREA COXSON COXSON	LISA LISA	ע	04017 04294 04688	\$46328.0000 \$64.8400 \$38.9100	APPOINTED APPOINTED APPOINTED	YES YES YES	09/30/12 09/06/12 09/07/12
CRUMP DANIELS	BRADLEY BREEANNE	A	04688 04294	\$38.9100 \$38.9100 \$64.8400	APPOINTED APPOINTED	YES YES	09/07/12 09/07/12 09/10/12
GONZALEZ	JOANNA	L	04688	\$38.9100	APPOINTED	YES	09/06/12
GULLIVER	DESIREE	C	04294	\$64.8400	APPOINTED	YES	09/10/12
ILDEFONSO-SANCH	GIVANNI	M	04687	\$44.1200	APPOINTED	YES	09/10/12
JORDAN	KEVIN	D	04097	\$91511.0000	APPOINTED	YES	09/30/12
KAPETANAKOS	DEMETRIO		04008	\$59608.0000	INCREASE	YES	09/02/12
KAPLAN	KRYSTAL		04294	\$64.8400	APPOINTED	YES	09/10/12
KELDERMAN LAM	JULIE KATHERIN		04294 04294	\$64.8400 \$64.8400	APPOINTED APPOINTED	YES YES	10/10/12 09/18/12
LASKER	MAKSUD	R	04294	\$64.8400	APPOINTED	YES	09/10/12
LEHRER	STACEY	H	04294	\$64.8400	APPOINTED	YES	09/06/12
LEWIS	AUDREY	L	04097	\$82299.0000	APPOINTED	YES	09/30/12
LINK	FLORENCE		04688	\$38.9100	APPOINTED	YES	09/07/12
LOPEZ	MAGALIE	_	04608	\$64.8400	APPOINTED	YES	06/27/12
MA	JIA		04294	\$64.8400	APPOINTED	YES	09/10/12
MC MAHON	ROBERT	B	04688	\$38.9100	APPOINTED	YES	09/06/12
MCINTOSH	CHESTER	A	04601	\$25.6000	APPOINTED	YES	09/16/12
MEACHAM MONTOYA NECHANEVA	THOMAS CARMEN	F	04008 04294	\$59608.0000 \$64.8400	INCREASE APPOINTED	YES YES	09/02/12 09/06/12
NECHAYEVA OYATSI DANODA	MARINA CONRAD	0	04686 04294	\$47.5800 \$64.8400	APPOINTED APPOINTED	YES YES	09/01/12 09/10/12
PANORA POWELL SCHARF	JANET KENNETH AARON	W A	10102 10102 04625	\$10.0000 \$12.0000 \$33.1800	APPOINTED APPOINTED APPOINTED	YES YES YES	08/27/12 09/10/12 09/08/12
SCHARF SCHROEDER SILVA	JIANNA STEPHEN	A R E	04625 04601 04017	\$33.1800 \$31.3500 \$35576.0000	APPOINTED APPOINTED APPOINTED	YES YES YES	09/08/12 09/17/12 09/30/12
STENSON	MARY	J	04688	\$38.9100	APPOINTED	YES	09/06/12
TSUZURANO	AKIKO		10102	\$12.0000	APPOINTED	YES	09/10/12
VAN HOUTEN	CHRISTOP	С	04601	\$25.6000	APPOINTED	YES	09/16/12
VARUZZA	MICHELLE		04688	\$38.9100	APPOINTED	YES	09/07/12

l							
VEGA VELASQUEZ	OLGA ANDRES	F	10102 10102	\$9.7200 \$10.0000	APPOINTED APPOINTED	YES YES	09/29/12 09/24/12
VERA	NUVE	C	10102	\$9.7200	APPOINTED	YES	09/04/12
YOUN YOUNG	JAE WOON JONATHAN	т.	10102 04294	\$18.0000 \$64.8400	APPOINTED APPOINTED	YES YES	09/25/12 09/06/12
ZEGARRA	CARIDAD		04075	\$74133.0000	APPOINTED	YES	09/30/12
			піншер	COLLEGE HIGH SCI	#00T		
			FOR PE	RIOD ENDING 10/12			
NTA MEP			TITLE NUM	CATADV	A CTT ON	_PROV_	EFF DATE
NAME SERRANO	NICOLE	E	04603	<u>SALARY</u> \$21225.0000	ACTION APPOINTED	YES	09/01/12
			DDOOM! M	N COMMINITES BOXDI	D #14		
				N COMMUNITY BOARI RIOD ENDING 10/12			
NAME			TITLE _NUM_	CATADV	ACTION	_PROV_	EFF DATE
CAMPBELL	SHAWN	A	56086	<u>SALARY</u> \$82000.0000	INCREASE	YES	09/30/12
		_	ED A DEME	NT OF EDUCATION A	NDMIN		
		ם	FOR PE	RIOD ENDING 10/12			
NAME			TITLE _NUM_	SALARY	ACTION	_PROV_	EFF DATE
ADAMIC	JOHNNY		10062	\$75000.0000	APPOINTED	YES	09/23/12
AHAMMAD	KAZI	F	40510	\$44048.0000	APPOINTED	NO	08/30/12
AJAY ALCORN	GEETHA KATE		50910 10062	\$56136.0000 \$99200.0000	RESIGNED APPOINTED	YES YES	09/16/12 09/27/12
ALSTON	NILSA	S	56057	\$53649.0000	RESIGNED	YES	09/04/12
ANDERSON APONTE	LISA ELSIE		10124 56057	\$56175.0000 \$39000.0000	PROMOTED APPOINTED	NO YES	09/06/12 09/20/12
ARCINIEGA	MARIO		56056	\$27351.0000	APPOINTED	YES	09/04/12
BABAEV BABBIT	ALBINA LAUREL		06216 1263A	\$56094.0000 \$57774.0000	APPOINTED APPOINTED	YES YES	09/04/12 09/09/12
BAGGA	POOJA		1263B	\$75828.0000	INCREASE	YES	09/04/12
BALSAM BARCA	CHERYL BARBARA		06219 54504	\$60731.0000 \$31759.0000	APPOINTED RETIRED	YES YES	09/14/12 09/28/12
BARRETT	TARIKA	A	10062	\$124000.0000	RESIGNED	YES	10/03/12
BELGRAVE	TRACY	s	06520	\$113300.0000 \$53031.0000	INCREASE	YES	07/01/12 09/23/12
BENJAMIN BIDOS	AUDREY MARLYNNE		50910 06745	\$77896.0000	APPOINTED RESIGNED	YES YES	09/23/12
BOGDANSKI	BONNIE		10062	\$75000.0000	APPOINTED	YES	09/09/12
BORGESE BROWNE	BARBARA DENISE		56058 56057	\$60000.0000 \$39000.0000	APPOINTED APPOINTED	YES YES	09/07/12 08/12/12
CALDWELL	COLIN	P	06688	\$58401.0000	INCREASE	YES	09/23/12
CAMPBELL CAPPOLA	TAISHA KRISTIN		10124 10062	\$45978.0000 \$70000.0000	PROMOTED APPOINTED	NO YES	09/06/12 09/23/12
CRAYTON	DONNA		56057	\$37072.0000	APPOINTED	YES	08/19/12
DAGROSA DALEY	LAUREL	A	54483 56057	\$47708.0000 \$39000.0000	RESIGNED	NO VEC	10/05/12 09/19/12
DANIEL	DWAYNE SHAKIERA	_	56056	\$27351.0000	APPOINTED RESIGNED	YES YES	09/06/12
DASHTGARD	PASHA	_	56058	\$52322.0000	APPOINTED	YES	09/09/12
DE LEON DIMANCHE	KAREN NIKKI	L R	56057 10026	\$44695.0000 \$108000.0000	RESIGNED INCREASE	YES YES	09/19/12 09/16/12
DIXON	BRENDON	G	13631	\$64574.0000	INCREASE	YES	09/02/12
DONATO DUNN	DONNA ALLI	м	06217 10062	\$61798.0000 \$75000.0000	INCREASE INCREASE	YES YES	09/04/12 09/12/12
ECCHER	BARBARA	P	06219	\$60731.0000	APPOINTED	YES	09/04/12
EDAKULAM FARR DEMEGLIO	STEPHEN LISA	G A	06216 54503	\$56094.0000 \$22305.0000	APPOINTED RESIGNED	YES YES	09/23/12 08/24/12
FIGUEROA	DENISE	A	56057	\$37072.0000	RESIGNED	YES	09/28/12
FINEMAN	HOWARD	G	10062	\$145584.0000	APPOINTED	YES	09/16/12
FIOTE FLEISCHMAN	ROSAIRE ELIZABET	ĸ	54503 34171	\$29928.0000 \$47500.0000	RETIRED APPOINTED	YES YES	08/28/12 09/28/12
GOLDSTEIN	STEPHANI		1263A	\$57774.0000	APPOINTED	YES	09/20/12
GONZALEZ GRAFALS	SYLVIA VICTORIA		56057 56057	\$37072.0000 \$39000.0000	APPOINTED RESIGNED	YES YES	09/04/12 09/13/12
GRANDY	JULIA	F	56057	\$39000.0000	APPOINTED	YES	09/07/12
GRINNAGE	TONIETTE		10124	\$75969.0000	RETIRED	NO	10/05/12
GROVES	JUDITH	M	56073	\$52307.0000	RETIRED	YES	06/29/12
GUBERMAN HANRAHAN	STUART JENNIFER	D T.	06786 12633	\$34563.0000 \$57774.0000	APPOINTED INCREASE	YES YES	09/13/12 08/31/12
HARRINGTON	DENNIS	J	31143	\$72521.0000	RESIGNED	YES	09/21/12
HARRISONLYON	ANN		10124	\$51445.0000	PROMOTED	NO	09/06/12
HAVER HAYES	KYLE ANDRE	W	10062 56057	\$128449.0000 \$37072.0000	RETIRED RESIGNED	YES YES	09/02/12 09/29/12
HEALEY	ELLEN	**	50910	\$53031.0000	APPOINTED	YES	09/29/12
HO YUN	MAY		06217	\$51.2400	DECREASE	YES	09/07/12
HUANG	YUGEN		13620	\$21.7600	RESIGNED	NO	08/31/12
JACKSON JARMEL	CURTIS ERIN	L	06786 06216	\$34563.0000 \$56094.0000	RESIGNED APPOINTED	YES YES	09/09/12 09/19/12
JEROME	ALILA	L	56057	\$32237.0000	APPOINTED	YES	09/27/12
JOHNSON	DANIELLE		06216	\$56094.0000	APPOINTED	YES	09/04/12
JONES	JACQUELI		54483	\$42383.0000	RETIRED	NO	07/28/12
KAISER KAMDAR	KIM VIRAJ	D J	56057 10062	\$32237.0000 \$81000.0000	APPOINTED APPOINTED	YES YES	09/06/12 09/25/12
KIM	DANA	C	B0087	\$85000.0000	APPOINTED	YES	09/23/12
KINDBORG	PATRICIA	_	60888	\$56680.0000	INCREASE	YES	07/29/12
KRAUSHAR	JEREMY	J	1263B	\$75828.0000	APPOINTED	YES	09/13/12
LARIVEAU LAU	MARIE-JE TIFFANY		50910 06216	\$53031.0000 \$56094.0000	APPOINTED APPOINTED	YES YES	09/23/12 09/04/12
LEFTY	LAUREN		56058	\$52322.0000	APPOINTED	YES	09/16/12
LEMONIER	RASHAD	_	60910	\$46552.0000	RESIGNED	YES	09/23/12
LEMPEL LIBARDI	GILAH ANGELINA	R	06217 10026	\$60731.0000 \$112827.0000	APPOINTED INCREASE	YES YES	09/13/12 09/20/12
LICITRA	JENNIFER		06217	\$50.0500	APPOINTED	YES	09/20/12
LOMBARDI	FRANK	A	92235	\$284.1300	RETIRED	NO	09/25/12
LOMBARDO	SALVATOR		54483	\$42383.0000	RESIGNED	NO	09/23/12
LOZA MARCELO	FRANZ KAISY		1263B 56057	\$75828.0000 \$32237.0000	APPOINTED RESIGNED	YES YES	09/19/12 09/07/12
MARINI	NICHOLAS		1263A	\$62000.0000	INCREASE	YES	09/20/12
MARTE	PATRYCJA		06218	\$56094.0000	APPOINTED	YES	09/25/12
MAYARD MILLER	JEAN PAU EMMA		06786 56058	\$34563.0000 \$62000.0000	APPOINTED APPOINTED	YES YES	09/28/12 09/23/12

## LATE NOTICE

## CITY COUNCIL

HEARING

HEARING BY THE COMMITTEE ON RULES, PRIVILEGES AND ELECTIONS

09/23/12 **☞** n20

THE COMMITTEE ON RULES, PRIVILEGES AND ELECTIONS WILL HOLD A HEARING ON TUESDAY, NOVEMBER 27, 2012 AT 10:30 A.M. IN THE COMMITTEE ROOM AT CITY HALL, NEW YORK, NEW YORK 10007 ON THE FOLLOWING MATTERS:

Advice and Consent

Preconsidered-M, Communication from the Mayor submitting the name of Nicholas Scoppetta, a resident of Manhattan, for appointment to the New York City Conflicts of Interest Board pursuant to §§ 31 and 2602 of the New York City Charter. Should Mr. Scoppetta receive the advice and consent of the Council, he will replace Steven Rosenfeld and serve the remainder of a six-year term that will expire on March 31, 2014.

## AND SUCH OTHER BUSINESS AS MAY BE NECESSARY

A Calendar of speakers will be established in advance. Persons interested in being heard should write to the Honorable Christine C. Quinn, Speaker of the City Council, City Hall, New York, New York 10007, setting forth their name, representation and viewpoints.

Michael M. McSweeney City Clerk, Clerk of the Council

## **READER'S GUIDE**

The City Record (CR) is published each business day and includes notices of proposed New York City procurement actions, contract awards, and other procurement-related information. Solicitation notices for most procurements valued at or above \$100,000 for information technology and for construction and construction related services, above \$50,000 for other services, and above \$25,000 for other goods are published for at least one day. Other types of procurements, such as sole source, require notice in The City Record for five consecutive days. Unless otherwise specified, the agencies and offices listed are open for business Monday through Friday from 9:00 A.M. to 5:00 P.M., except on legal holidays.

#### NOTICE TO ALL NEW YORK CITY CONTRACTORS

The New York State Constitution ensures that all laborers, workers or mechanics employed by a contractor or subcontractor doing public work are to be paid the same wage rate that prevails in the trade where the public work is being done. Additionally, New York State Labor Law §§ 220 and 230 provide that a contractor or subcontractor doing public work in construction or building service must pay its employees no less than the prevailing wage. Section 6-109 (the Living Wage Law) of the New York City Administrative Code also provides for a "living wage", as well as prevailing wage, to be paid to workers employed by City contractors in certain occupations. The Comptroller of the City of New York is mandated to enforce prevailing wage. Contact the NYC Comptroller's Office at www.comptroller.nyc.gov, and click on Prevailing Wage Schedules to view rates.

#### CONSTRUCTION/CONSTRUCTION SERVICES OR CONSTRUCTION-RELATED SERVICES

The City of New York is committed to achieving excellence in the design and construction of its capital program, and building on the tradition of innovation in architecture and engineering that has contributed to the City's prestige as a global destination.

### VENDOR ENROLLMENT APPLICATION

New York City procures approximately \$17 billion worth of goods, services, construction and construction-related services every year. The NYC Procurement Policy Board Rules require that agencies primarily solicit from established mailing lists called bidder/proposer lists. Registration for these lists is free of charge. To register for these lists, prospective suppliers should fill out and submit the NYC-FMS Vendor Enrollment application, which can be found online at www.nyc.gov/selltonyc. To request a paper copy of the application, or if you are uncertain whether you have already submitted an application, call the Vendor Enrollment Center at (212) 857-1680.

## SELLING TO GOVERNMENT TRAINING WORKSHOP

New and experienced vendors are encouraged to register for a free training course on how to do business with New York City. "Selling to Government" workshops are conducted by the Department of Small Business Services at 110 William Street, New York, NY 10038. Sessions are convened on the second Tuesday of each month from 10:00A.M. to 12:00 P.M. For more information, and to register, call (212) 618-8845 or visit www.nyc.gov/html/sbs/nycbiz and click on Summary of Services, followed by Selling to Government.

## PRE-QUALIFIED LISTS

New York City procurement policy permits agencies to develop and solicit from pre-qualified lists of vendors, under prescribed circumstances. When an agency decides to develop a pre-qualified list, criteria for pre-qualification must be clearly explained in the solicitation and notice of the opportunity to pre-qualify for that solicitation must be published in at least five issues of the CR. Information and qualification questionnaires for inclusion on such lists may be obtained directly from the Agency Chief Contracting Officer at each agency (see Vendor Information Manual). A completed qualification questionnaire may be submitted to an Agency Chief Contracting Officer at any time, unless otherwise indicated, and action (approval or denial) shall be taken by the agency within 90 days from the date of submission. Any denial or revocation of pre-qualified status can be appealed to the Office of Administrative Trials and Hearings (OATH). Section 3-10 of the Procurement Policy Board Rules describes the criteria for the general use of pre-qualified lists. For information regarding specific pre-qualified lists, please visit www.nyc.gov/selltonyc.

## NON-MAYORAL ENTITIES

The following agencies are not subject to Procurement Policy Board Rules and do not follow all of the above procedures: City University, Department of Education, Metropolitan Transportation Authority, Health & Hospitals Corporation, and the Housing Authority. Suppliers interested in applying for inclusion on bidders lists for Non-Mayoral entities should contact these entities directly at the addresses given in the Vendor Information Manual.

#### PUBLIC ACCESS CENTER

The Public Access Center is available to suppliers and the public as a central source for supplier-related information through on-line computer access. The Center is located at 253 Broadway, 9th floor, in lower Manhattan, and is open Monday through Friday from 9:30 A.M. to 5:00 P.M., except on legal holidays. For more information, contact the Mayor's Office of Contract Services at (212) 341-0933 or visit www.nvc.gov/mocs.

#### ATTENTION: NEW YORK CITY MINORITY AND WOMEN-OWNED BUSINESS ENTERPRISES

Join the growing number of Minority and Women-Owned Business Enterprises (M/WBEs) that are competing for New York City's business. In order to become certified for the program, your company must substantiate that it: (1) is at least fifty-one percent (51%) owned, operated and controlled by a minority or woman and (2) is either located in New York City or has a significant tie to New York City's business community. To obtain a copy of the certification application and to learn more about this program, contact the Department of Small Business Services at (212) 513-6311 or visit www.nyc.gov/sbs and click on M/WBE Certification and Access

#### PROMPT PAYMENT

It is the policy of the City of New York to pay its bills promptly. The Procurement Policy Board Rules generally require that the City pay its bills within 30 days after the receipt of a proper invoice. The City pays interest on all late invoices. However, there are certain types of payments that are not eligible for interest; these are listed in Section 4-06 of the Procurement Policy Board Rules. The Comptroller and OMB determine the interest rate on late payments twice a year: in January and in July.

#### PROCUREMENT POLICY BOARD RULES

ACCO Agency Chief Contracting Officer

The Rules may also be accessed on the City's website at www.nyc.gov/selltonyc

### COMMON ABBREVIATIONS USED IN THE CR

The CR contains many abbreviations. Listed below are simple explanations of some of the most common ones appearing in the CR:

	e <b>:</b>
AMT	Amount of Contract
CSB	Competitive Sealed Bid including multi-step
CSP	Competitive Sealed Proposal including multi-ste
CR	The City Record newspaper
DP	Demonstration Project
DUE	Bid/Proposal due date; bid opening date
$\mathbf{E}\mathbf{M}$	Emergency Procurement
FCRC	Franchise and Concession Review Committee
IFB	Invitation to Bid
IG	Intergovernmental Purchasing
LBE	Locally Based Business Enterprise
M/WBE	Minority/Women's Business Enterprise
NA	Negotiated Acquisition
OLB	Award to Other Than Lowest Responsive
	Bidder/Proposer
PIN	Procurement Identification Number
PPB	Procurement Policy Board
PQL	Pre-qualified Vendors List
RFEI	Request for Expressions of Interest
RFI	Request for Information
RFP	Request for Proposals
RFQ	Request for Qualifications
SS	Sole Source Procurement
ST/FED	Subject to State and/or Federal requirements

## KEY TO METHODS OF SOURCE SELECTION

CSB

NA/10

The Procurement Policy Board (PPB) of the City of New York has by rule defined the appropriate methods of source selection for City procurement and reasons justifying their use. The CR procurement notices of many agencies include an abbreviated reference to the source selection method utilized. The following is a list of those methods and the abbreviations used:

Competitive Sealed Bidding including multi-step

Change in scope, essential to solicit one or limited

	Special Case Solicitations/Summary of
	Circumstances:
CSP	Competitive Sealed Proposal including multi-ste
CP/1	Specifications not sufficiently definite
CP/2	Judgement required in best interest of City
CP/3	Testing required to evaluate
CB/PQ/4	
CP/PQ/4	CSB or CSP from Pre-qualified Vendor List/
	Advance qualification screening needed
DP	Demonstration Project
SS	Sole Source Procurement/only one source
RS	Procurement from a Required Source/ST/FED
NA	Negotiated Acquisition
	For ongoing construction project only:
NA/8	Compelling programmatic needs
NA/9	New contractor needed for changed/additional
	work

number of contractors

NA/11	Immediate successor contractor required due to
	termination/default
	For Legal services only:
NA/12	Specialized legal devices needed; CSP not
	advantageous
WA	Solicitation Based on Waiver/Summary of
	Circumstances (Client Services / CSB or CSP only)
WA1	Prevent loss of sudden outside funding
WA2	Existing contractor unavailable/immediate need
WA3	Unsuccessful efforts to contract/need continues
IG	Intergovernmental Purchasing (award only)
IG/F	Federal
IG/S	State
IG/O	Other
$\mathbf{EM}$	Emergency Procurement (award only):
	An unforeseen danger to:
EM/A	Life
EM/B	Safety
EM/C	Property
EM/D	A necessary service
AC	Accelerated Procurement/markets with significant
	short-term price fluctuations
SCE	Service Contract Extension/insufficient time;
	necessary service; fair price
	Award to Other Than Lowest Responsible &
	$Responsive\ Bidder\ or\ Proposer/Reason$
	(award only)
OLB/a	anti-apartheid preference
OLB/b	local vendor preference

#### HOW TO READ CR PROCUREMENT NOTICES

OLB/c recycled preference

 $OLB/d \quad other: (specify)$ 

Procurement notices in the CR are arranged by alphabetically listed Agencies, and within Agency, by Division if any. The notices for each Agency (or Division) are further divided into three subsections: Solicitations, Awards; and Lists & Miscellaneous notices. Each of these subsections separately lists notices pertaining to Goods, Services, or Construction.

Notices of Public Hearings on Contract Awards appear at the end of the Procurement Section.

At the end of each Agency (or Division) listing is a paragraph giving the specific address to contact to secure, examine and/or to submit bid or proposal documents, forms, plans, specifications, and other information, as well as where bids will be publicly opened and read. This address should be used for the purpose specified unless a different one is given in the individual notice. In that event, the directions in the individual notice should be followed.

The following is a SAMPLE notice and an explanation of the notice format used by the CR.

## SAMPLE NOTICE:

## POLICE

## DEPARTMENT OF YOUTH SERVICES

**■** SOLICITATIONS

Services (Other Than Human Services)

BUS SERVICES FOR CITY YOUTH PROGRAM - Competitive Sealed Bids- PIN# 056020000293 - DUE 04-21-03 AT 11:00 A.M.

 $\label{the continuous} Use the following address \ unless otherwise specified in notice, to secure, examine or submit bid/proposal documents, vendor pre-qualification and other forms; specifications/blueprints; other information; and for opening and reading$ of bids at date and time specified above.

NYPD, Contract Administration Unit, 51 Chambers Street, Room 310, New

EXPLANATION

**☞** m27-30

York, NY 10007. Manuel Cruz (646) 610-5225.

Name of contracting agency POLICE DEPARTMENT DEPARTMENT OF YOUTH SERVICES Name of contracting division ■ SOLICITATIONS Type of Procurement action Services (Other Than Category of procurement Human Services) BUS SERVICES FOR Short Title CITY YOUTH PROGRAM Method of source selection PIN # 056020000293 Procurement identification number DUE 04-21-03 AT 11:00 am Bid submission due 4-21-03 by 11:00 am; bid opening date/time is the same Use the following address unless otherwise specified Division listing providing Agency contact in notice, to secure, examine or submit bid/proposal information documents; etc.

 $NYPD, Contract\ Administration\ Unit$ 51 Chambers Street, Room 310 New York, NY 10007. Manuel Cruz (646) 610-5225.

Indicates New Ad

m27-30 Date that notice appears in The City