

Official Journal of The City of New York

THE CITY RECORD U.S.P.S.0114-660

Printed on paper containing 40% post-consumer material

VOLUME CXXXVIII NUMBER 139

WEDNESDAY, JULY 20, 2011

PRICE \$4.00

TABLE OF CONTENTS
PUBLIC HEARINGS & MEETINGS
Brooklyn Borough President
Bronx Borough President
Business Integrity Commission1669
City Council
City Planning Commission1669
Employees' Retirement System
Fire
Information Technology and
Telecommunications
Landmarks Preservation Commission1676

MEETINGS

PUBLIC HEARINGS

CALENDAR ITEM 1

DISPOSITION

ADMIRAL'S ROW PLAZA

COMMUNITY DISTRICT 2

City University1677
Citywide Administrative Services1677
Municipal Supply Services1677
<i>Sale by Auction</i>
Sale By Sealed Bid1678
Police
PROCUREMENT
Administration for Children's Services .1678
Citywide Administrative Services1678
Municipal Supply Services
Vendor Lists

PROPERTY DISPOSITION

Design and Construction	Parks and Recreation
Contract Section	Revenue and Concessions
Economic Development Corporation1678	Payroll Administration
<i>Contracts</i>	School Construction Authority
Finance	Contract Administration1679
<i>Contracts</i>	Contract Services1679
Health and Hospitals Corporation1679	SPECIAL MATERIALS
Health and Mental Hygiene1679	City Planning Commission
Agency Chief Contracting Officer1679	Changes in Personnel1682
Housing Authority	LATE NOTICES
Purchasing1679	Banking Commission1682
Human Resources Administration1679	Probation
Contract Management1679	Parks and Recreation1682
<i>Contracts</i> 1679	Homeless Services

b.

c.

b.

c.

5.

3.

Changes in Personnel	2
LATE NOTICES	
Banking Commission	2
Probation	2
Parks and Recreation	2
Homeless Services	2

East 233rd Street, a line 100 feet

MICHAEL R. BLOOMBERG, Mayor THE CITY RECORD

EDNA WELLS HANDY, Commissioner, Department of Citywide Administrative Services. ELI BLACHMAN, Editor of The City Record.

Published Monday through Friday, except legal holidays by the Department of Citywide Administrative Services of the City of New York under Authority of Section 1066 of the New York City Charter. Denie dies le Deste ne Deid et New Verle N.V.

Subscription-\$500 a year; daily, \$4 POSTMASTER: Send address char		1 Centre Str	Periodicals Postage Paid at New York, N.Y. eet, Room 2208, New York, N.Y. 10007 - 1602
Editorial Office 1 Centre Street, Room 2208 New York N.Y. 10007-1602 Telephone (212) 669-8252	Subscription Changes/Information 1 Centre Street, Room 2208 New York N.Y. 10007-1602 Telephone (212) 669-8252		The City of New York Home Page provides Internet access via the world wide web to THE DAILY CITY RECORD http://www.nyc.gov/cityrecord
Douglass Street, and a line 100 feet northwesterly of 4th Avenue. This would facilitate ground floor retail use along Fourth Avenue for new developments.			

Note: To request a sign language interpreter, or to request TTD services, call Mr. Kevin Parris at (718) 802-3856 at least five business days before the day of the hearing. 🖝 jy20-27

BRONX BOROUGH PRESIDENT

PUBLIC HEARINGS

a.

c.

2.

A PUBLIC HEARING IS BEING CALLED by the President of the Borough of The Bronx, Honorable Ruben Diaz Jr. on Thursday July 21, 2011 commencing at 11:00 A.M. in the office of the Borough President, 851 Grand Concourse, Room 206, Bronx, New York 10451 on the following items:

CD 1-ULURP APPLICATION NO: C 110260 PQX-IN THE MATTER OF an application submitted by the Administration for Children's Services and the Department of Citywide Administrative Services, pursuant to Section 197-c of the New York City Charter for the acquisition of property located at 629 Courtland Avenue (Block 2411, lot 41) for the continued use as a child care center.

CD 12-ULURP APPLICATION NO: C 110384 ZMX-IN THE MATTER OF an application submitted by the Department of City Planning pursuant to Sections 197-c and 201 of the New York City Charter for an amendment of the Zoning Map, Section Nos. 1d, 2a, and 2b:

eliminating from within an existing R4 District a 1. C1-2 District bounded by:

northwesterly of Barnes Avenue, a line midway between East 233rd Street and East 232nd Street, a line 150 southeasterly of White Plains Road, East 230th Street, a line 150 feet northwesterly of White Plains Road, East 233rd Street, and a line 150 feet southeasterly of White Plains Road; East 226th Street, the southwesterly and northwesterly boundary line of a playground and its northeasterly prolongation, a line 150 feet southeasterly of White Plains Road, East 224th Street, and a line 150 feet northwesterly of White Plains Road; East 227th Street, Laconia Avenue, East 225th Street, a line 250 feet southeasterly of Laconia Avenue, East 224th Street, and a line 150 feet northwesterly of

- Laconia Avenue; d. East Gun Hill Road, Lurting Avenue, a line 100 feet southwesterly of Gun Hill Road, and Bronxwood Avenue; and
- a line 100 feet northeasterly of East Gun e. Hill Road, a line 100 feet northwesterly of Boston Road, East Gun Hill Road, and Laconia Avenue;

eliminating from within an existing R6 District a C1-2 District, bounded by:

- East 220th Street, a line 150 feet southwesterly of White Plains Road, East a. 218th Street and its northwesterly centerline prolongation, a line midway between Willett Avenue and White Plains Road, East 219th Street, and a line 150 feet northwesterly of White Plains Road;
- a line midway between East 212th Street b. and East 211th Street, a line 150 feet southeasterly of White Plains Road, East gun Hill Road and White Plains Road; and
- Tilden Street, Barnes Avenue, a line 100 c. feet northeasterly of East Gun Hill Road, Bronxwood Avenue, and East Gun Hill Road;
- eliminating from within an existing R5 District a

Yard Development Corporation pursuant to Sections 197-c and 201 of the New York City Charter for: a) the grant of special permits pursuant to Sections 74-743(a)(2); 74-744(c); 74-53; and, 74-922 of the Zoning Resolution; (b) the acquisition of property located at the Brooklyn Navy Yard; (c) disposition to the Brooklyn Navy Yard Development Corporation of city-owned property, subject to restrictions; and, (d) an amendment of the Zoning Map from an M1-2 District to an M1-4 District. This would facilitate 153,000 square feet of retail development, including a 74,000 square foot supermarket, and 127,000 square feet of industrial space.

See Also: Procurement; Agency Rules

UNIFORM LAND USE REVIEW PROCEDURE

NOTICE IS HEREBY GIVEN that, pursuant to Sections 82

Brooklyn, New York 11201, commencing at 6:00 P.M. on Wednesday July 27, 2011.

AMENDMENT ZONING SPECIAL PERMITS; ZONING

CERTIFICATION; PROPERTY ACQUISITION AND

110375 - 110378 ZSK; 110379 ZCK; 110380 PQK; 110381 PPK; 110382 ZMK; 110383 ZRK

In the matter of applications submitted by the Brooklyn Navy

and 197-C of the New York City Charter, the Brooklyn Borough President will hold a public hearing on the following

matters in the Borough President's Court Room,

Brooklyn Borough Hall, 209 Joralemon Street,

ZONING MAP AMENDMENT: ZONING TEXT

BROOKLYN BOROUGH PRESIDENT

CALENDAR ITEM 2 SPECIAL 4TH AVENUE ENHANCED COMMERCIAL DISTRICT ZONING MAP AMENDMENT: ZONING TEXT AMENDMENT **COMMUNITY DISTRICTS 2, 6, 7** 110386 ZMK; 110387 ZRK

In the matter of an application submitted by the Department of City Planning pursuant to Sections 197-c and 201 of the New York City Charter for the amendment of the Zoning Map by establishing a Special 4th Avenue Enhanced Commercial District (EC) bounded by a line midway between Atlantic Avenue and Pacific Street, 4th Avenue, Pacific Street, a line 100 feet southeasterly of 4th Avenue, President Street, a line 150 feet southeasterly of 4th Avenue, the northeasterly boundary line of James J. Byrne Memorial Park and Playground, a line 100 feet southeasterly of 4th Avenue, 24th Street, 4th Avenue, Prospect Avenue, a line 100 feet northwesterly of 4th Avenue, 6th Street, 4th Avenue,

- a line midway between East 234th Street and East 233rd Street, Bussing Avenue, East 233rd Street, and Barnes Avenue:
- a line 100 feet northeasterly of East 233rd b. Street, Digney Avenue, East 233rd Street, Paulding Avenue, a line midway between East 233rd Street and East 232nd Street. Bronxwood Avenue, East 233rd Street and Bronxwood Avenue:
 - East 228th Street, Bronxwood Avenue, East 226th Street, a line 150 feet southeasterly of Bronxwood Avenue, East 224th Street, a line 100 feet southeasterly of Bronxwood Avenue, a line 100 feet southwesterly of East 224th Street, Bronxwood Avenue East 224th Street, and a line 150 feet northwesterly of Bronxwood Avenue; and
- d. a line 100 feet northeast of East Gun Hill Road, Laconia Avenue, East Gun Hill Road, and Bronxwood Avenue;
- eliminating from within an existing R5 District a C1-2 District bounded by:
 - a line midway between East 224th Street a. and East 233rd Street, Byron Avenue,

- C2-2 District bounded by:
 - East 233rd Street, Bronxwood Avenue, a a. line midway between East 233rd Street and East 232nd Street, and Bussing Avenue;
 - East 230th Street, a line 150 feet southeasterly of White Plains Road, East 226th Street, and a line midway between Lowerre Place and White Plains Road; and
 - East 224th Street, a line 150 feet southeasterly of White Plains Road, East 222nd Street, and a line 100 feet northwesterly of White Plains Road; and
 - eliminating from within an existing R6 District a C2-2 District bounded by;
 - East 224th Street, a line 100 feet $% \left({{{\rm{T}}_{{\rm{T}}}}_{{\rm{T}}}} \right)$ a. northwesterly of White Plains Road, East 222nd Street, a line 150 feet southeasterly of White Plains Road, East 220th Street, and a line 150 feet northwesterly of White Plains Road; and
 - b. East 218th Street and its northwesterly centerline prolongation, a line 150 feet

southeasterly of White Plains Road, a line midway between East 212th Street and East 211th Street, White Plains Road, East Gun Hill Road, Willett Avenue, a line 400 feet southwesterly of East 213th Street, a line 100 feet southeasterly of Willett Avenue, East 213th Street, a line 100 feet northwesterly of White Plains Road, and a line midway between White Plains Road and Willett Avenue;

changing from an R5 District to and R4 District property bounded by:

- a line midway between East 233rd Street and East 232nd Street, a line 100 feet northwesterly of Bronxwood Avenue, a line midway between East 229th Street and East 228th Street, a line 400 feet southeasterly of Barnes Avenue, East 227th Street, Barnes Avenue, a line midway between East 227th Street, a line 500 feet northwesterly of Barnes Avenue, a line midway between East 228th Street and East 227th Street, a line 400 feet northwesterly of Barnes Avenue, a line midway between East 229th Street and East 228th Street, a line 500 feet northwesterly of Barnes Avenue, East 229th Street, a line 200 feet southeasterly of Barnes Avenue, a line midway between East 230th Street and East 229th Street, a line 500 feet southeasterly of Barnes Avenue, East 230th Street, a line 150 feet southeasterly of White Plains Road, East 231st Street, Barnes Avenue, and Bussing Avenue; and <u>excluding</u> property bounded by East 231st Street, a line 250 feet southeasterly of Barnes Avenue, a line midway between East 230th Street and East 231st Street, and Barnes Avenue;
- a line midway between East 226th Street b. and East 227th Street, a line 150 feet northwesterly of Bronxwood Avenue, East 224th Street, Bronxwood Avenue, East 223rd Street, a line 500 feet northwesterly of Bronxwood Avenue, East 224th Street, a line 100 feet northwesterly of Barnes Avenue, a line midway between East 223rd Street and East 224th Street, a line 150 feet southeasterly of White Plains Road, a line midway between East 224th Street and East 225th Street, aline 500 feet northwesterly of Bronxwood Avenue, East 225th Street, a line 200 feet southeasterly of Barnes Avenue, a line midway between East 226th Street and East 225th Street, Barnes Avenue, East 225th Street, a line 100 feet northwesterly of Barnes Avenue, East 226th Street, and a line 400 feet southeasterly of Barnes Avenue;
- c. East 227th Street, a line 100 feet northwesterly of Laconia Avenue, East 224th Street; and a line 150 feet northwesterly of Laconia Avenue;
- d. a line midway between East 225th Street and East 224th Street, a line 340 feet northwesterly of Needham Avenue, East 224th Street, a line 225 feet northwesterly of Needham Avenue, a line midway between East 224th Street and East 223rd Street, a line 100 feet northwesterly of Needham Avenue, East 223rd Street, a line 100 feet northwesterly of Boston Road, a line midway between East 223rd Street and East 222nd Street, Needham Avenue, East 222nd Street, Eastchester Road, a line midway between 224th Street and East 223rd Street, and a line 675 feet northwesterly of Schieffelin Place; and
 - A line 100 feet southeasterly of Boston Road, a line midway between Gunther Avenue and Tiemann Avenue, a line 70 feet northwesterly of Tillotson Avenue,

e.

Ely Avenue, a line 350 feet southeasterly of Boston Road, and a line midway between Grace Avenue and Ely Avenue;

15.

16.

- b. the southeasterly boundary line of the MTA New York City Transit right-of-way, De Reimer Avenue and its northwesterly centerline prolongation, Tillotson Avenue, a line 100 feet southwesterly of Boller Avenue, a line 250 feet northwesterly of Tillotson Avenue, Boller Avenue, a line 400 feet northwesterly of Tillotson Avenue, a line midway between Boller Avenue and Hunter Avenue, a line perpendicular to the northeasterly street line of Boller Avenue distant 160 feet (as measured along the street line) from the point of intersection of the southeasterly street line of Tillotson Avenue and the northeasterly street line of Boller Avenue, Boller Avenue, a line perpendicular to the southwesterly street line Boller Avenue distant 180 feet southeasterly (as measured along the street line) from the point of intersection of the southeasterly street line of Tillotson Avenue and the southwesterly street line of Boller Avenue, Palmer Avenue and De Reimer Avenue, a line 150 feet southeasterly of Tillotson Avenue, a line midway between De Reimer Avenue and Baychester Avenue, a line 100 feet southeasterly of Tillotson Avenue, Baychester Avenue, Tillotson Avenue, and a line midway between De Reimer Avenue and Baychester Avenue and its northwesterly prolongation;
- 8. changing from an R5 District to an R4A District property bounded by Burke Avenue, Edson Avenue, Hammersley Avenue, and Grace Avenue;
- 9. changing from an R4 District to an R5 District property bounded by East 228th Street, a line 100 feet northwesterly of Bronxwood Avenue, a line midway between East 226th Street and East 227th Street; and a line 150 feet northwesterly of Bronxwood Avenue;
- 10 changing from an R6 District to an R5 District property bounded by East 222nd Street, a line 100 feet northwesterly of Bronxwood Avenue, East 213th Street, Barnes Avenue, East 215th Street a line 125 feet southeasterly of Holland Avenue, a line midway between 215th Street and East 214th Street, Holland Avenue, East 215th Street, a line 350 feet southeasterly of White Plains Road, East 217th Street, a line 230 feet southeasterly of White Plains Road, a line midway between East 218th Street and East 217th Street, a line 100 feet southeasterly of White Plains Road;
- 11. changing from a C8-1 District to an R5 District property bounded by a line 100 feet southwesterly of East Gun Hill Road, a line midway between Lurting Avenue and Laconia Avenue, s line 100 feet northwesterly of Boston Road, a line 100 feet northerly of Burke Avenue, and Lurting Avenue;
- 12. changing from an R5 District to an R5A District property bounded by East 226th Street, a line 100 feet northwesterly of White Plains Road, East 225th Street; and a line 150 feet northwesterly of White Plains Road;
- 13. changing from a R6 District to an R5A District property bounded by:
 - a. a line midway between East 232nd Street and East 231st Street, a line 180 feet northwesterly of White Plains Road, a line midway between East 231st Street and East 230th Street, a line 140 feet northwesterly of White Plains Road, East 230th Street, Lowerre Place, East 229th Street, a line 100 feet northwesterly of White Plains Road, East 226th Street, a line 150 feet northwesterly of White Plains Road, East 226th Street, a line 150 feet northwesterly of White Plains Road, East 226th Street, a line 150 feet northwesterly of White Plains Road, East 226th Street, a line 150 feet northwesterly of White East 225th Street, Carpenter Avenue, East 227th Street, a line 100 feet

Avenue, East 226th Street, Bronx Boulevard, a line 280 feet northeasterly of East 226th Street, a line midway between Bronx Boulevard and Carpenter Avenue;

changing from an R4 District to an R5D District property bounded by:

- a. a line midway between East 234th Street and East 233rd Street, Bronxwood Avenue, East 233rd Street, and Barnes Avenue;
- East 233rd Street, Paulding Avenue, A line midway between East 233rd Street and East 232nd Street, a line 100 feet southeasterly of Bronxwood Avenue, a line 130 feet northeasterly of East Gun Hill Road, Bronxwood Avenue, East 224th Street, a line 100 feet northwesterly of Bronxwood Avenue, East 228th Street, and Bronxwood Avenue;
- c. East 233rd Street, Laconia Avenue, East 227th Street, and a line 100 northwesterly of Laconia Avenue; and
- d. East 224th Street, Laconia Avenue, a line 130 feet northeasterly of East Gun Hill Road, and a line 100 feet northwesterly of Laconia Avenue;

changing from an R5 District to an R5D District property bounded by:

- a. East 233rd Street, Bronxwood Avenue, East 228th Street, a line 100 feet northwesterly of Bronxwood Avenue, a line midway between East 233rd Street and East 232nd Street, and Barnes Avenue;
- b. East 223rd Street, Bronxwood Avenue, East 222nd Street, and aline 100 feet northwesterly of Bronxwood Avenue;
- c. East 233rd Street, a line 100 feet southeasterly of Laconia Avenue, East 231st Street, Grenada Place, and Laconia Avenue; and
- 17. changing from an R6 District to an R5D District property bounded by East 222nd Street, Bronxwood Avenue, East 213th Street, and a line 100 feet northwesterly of Bronxwood Avenue;
- 18. changing from an R5 District to an R6 District property bounded by East 233rd Street, a line 100 feet southeasterly of White Plains Road, East 231st Street, and line 150 feet southeasterly of White Plains Road, East 229th Street, a line 100 feet southeasterly of White Plains Road, East 225th Street, a line 150 feet southeasterly of White Plains Road, East 22rd Street, a line 100 feet southeasterly of White Plains Road, East 22rd Street, a line 100 feet northwesterly of White Plans Road, East 230th street, and aline 150 feet northwesterly of White Plans Road, East 230th street, and aline 150 feet northwesterly of White Plans Road, East 230th street, and aline 150 feet northwesterly of White Plans Road, East 230th street, and aline 150 feet northwesterly of White Plans Road;
- 19. changing from an R4 District to an R6A District property bounded by a line 130 feet northeasterly of East Gun Hill Road, Laconia Avenue, East Gun Hill Road, and Bronxwood Avenue;

20. changing from an R5 District to an R6A District property bounded by:

a. a line midway between East 233rd Street and East 234th Street, Barnes Avenue, East 232nd Street, a line 140 feet northwesterly of Barnes Avenue, a line midway between East 233rd Street and East 232nd Street, a line 100 feet southwesterly of White Plains Road, East 233rd Street, and a line 150 feet southeasterly of White Plains Road,; and <u>excluding</u> property bounded by a line 100 northeasterly of East 233rd Street, a line

6.

a.

Gunther Avenue, Tillotson Avenue, a line midway between Wickham Avenue and Gunther Avenue, Givan Avenue, Eastchester Road, a line 100 feet northwesterly of Burke Avenue, a line midway between Corsa Avenue and Fenton Avenue, Givan Avenue, Fenton Avenue, a line 440 feet northwesterly of Givan Avenue, Eastchester Road, a line 70 feet southeasterly of Tillotson Avenue, Mickle Avenue, Tillotson Avenue and Kingsland Avenue;

- 7. changing from an R4 District to an R4A District property bounded by:
 - a. a line 100 feet southeasterly of Boston Road, Edson Avenue, the northwesterly boundary line of the MTA New York City Transit right-of-way, the northeasterly prolongation of a line 85 feet northwesterly of Tillotson Avenue, a line midway between Grace Avenue and Ely Avenue and its southeasterly prolongation, the northwesterly boundary line of the MTA New York City Transit right-of-way, East 222nd Street, a line midway between Ely Avenue and Bruner Avenue, the southwesterly prolongation of a line 170 feet northwesterly of Tillotson Avenue,

southeasterly of Carpenter Avenue, East 228th Street, a line 200 feet southeasterly of Carpenter Avenue, a line midway between East 229th Street and East 228th Street, a line 100 feet southeasterly of Carpenter Avenue, East 229th Street, a line 290 feet southeasterly of Carpenter Avenue, a line midway between East 230th Street and East 229th Street, a line 100 feet southeasterly of Carpenter Avenue, East 230th Street, a line 180 feet of Carpenter Avenue, a line midway between East 230th Street and Eat 231st Street, a line 350 feet southeasterly of Carpenter Avenue, East 231st Street, and a line 300 feet southeasterly of Carpenter Avenue; and

- b. East 222nd Street, a line 180 feet northwesterly of White Plains Road, a line midway between East 222nd Street and East 221st Street, a line 130 feet northwesterly of White Plains Road, East 221st Street, a line 100 feet northwesterly of White Plains Road, a line midway between East 220th Street and East 219th Street and a line 100 feet southeasterly of Carpenter Avenue;
- 14. changing from an R7-1 District to an R5A District property bounded by East 228th Street, Carpenter

70 feet southeasterly of Byron Avenue, East 233rd Street, and Byron Avenue;

East 225th Street, a line 150 feet northwesterly of White Plains Road, East 224th Street, a line 100 feet northwesterly of White Plains Road, East 222nd Street, aline 100 feet southeasterly of Carpenter Avenue and its southwesterly prolongation, a line 125 feet southwesterly of East 219th Street, a line midway between Olinville Avenue and Bronx Boulevard, a line 100 feet southwesterly of East 213th Street, Olinville Avenue, a line 100 feet northeasterly of East 213th Street, a line midway between Olinville Avenue, and Willet Avenue, a line 350 feet southwesterly of East 213th Street, Willet Avenue, East 213th Street, a line 100 feet southeasterly of Willet Avenue, a line 100 northwesterly of White Plains Road, a line 400 feet southwesterly of East 214th Street, Willet Avenue, East Gun Hill Road, Olinville Avenue, East 211th Street, Bronx Boulevard, and Carpenter Avenue; and

c.

b.

East 215th Street, Barnes Avenue, East 213th Street, Bronxwood Avenue, Eat Gun Hill Road, Holland Avenue, a line 100 feet southwesterly of East 213th Street, Carlisle Place, Eat 213th Street, a line 100 feet southeasterly of Holland Avenue, East 214th Street, a line 275 feet southeasterly of Holland Avenue, a line midway between East 215th Street and East 214th Street, and a line 125 feet southeasterly of Holland Avenue;

- changing from an C8-1 District to an R6A District 22. property bounded by East Gun Hill Road, Yates Avenue, a line 100 feet southwesterly of East Gun Hill Road, and Lurting Avenue;
- changing from an R6 District to an R7A District 23.property bounded by East 218th Street and its northwesterly centerline prolongation, a line 100 feet southeasterly of White Plains Road, a line midway between East 218th Street and East 217th Street, a line 230 feet southeasterly of White Plains Road, East 217th Street, a line 350 feet southeasterly of White Plains Road, East 215th Street, Holland Avenue, a line midway between East 215th Street and East 214th Street, a line 275 feet southeasterly of Holland Avenue, East 214th Street, a line 100 feet southeasterly of Holland Avenue, East 213th Street, Carlisle Place, a line 100 feet southwesterly of East 213th Street, Holland Avenue, East Gun Hill Road, Willet Avenue, line 400 feet southwesterly of Willet Avenue, East 213th Street, a line 100 feet northwesterly of White Plains Road, and a line 150 feet northwesterly of White Plans Road and its southwesterly prolongation (East East 217th Street);
- establishing within an existing R4 District a C1-4 $\,$ 24.District bounded by a line 100 feet northeasterly of East 233rd Street, Digney Avenue, East 233rd Street and Bronxwood Avenue;
- 25.establishing within a proposed R5D District a C1-4 District bounded by:
 - a line midway between East 23th Street a. and East 233rd Street, Bussing Avenue, East 233rd Street, and Barnes Avenue;
 - East 233rd Street, Paulding Avenue, a b. line midway between East 233rd STret and East 232nd Street, and Bronxwood Avenue;
 - East 228th Street, Bronxwood Avenue, c. East 226th Street, a line 100 feet southeasterly of Bronxwood Avenue, a line 100 feet southwesterly of East 224th Street, Bronxwood Avenue, East 224th Street, and a line 100 feet northwesterly of Bronxwood Avenue;
 - East 231st Street, Laconia Avenue, East d. 230th Street, and a line 100 feet northwesterly of Laconia Avenue; and
 - East 228th Street, Laconia Avenue, Eat e. 225th Street, a line 100 feet southeasterly of Laconia Avenue, East 224th Street, and a line 100 northwesterly of Laconia Avenue;
- 26.establishing within existing and proposed R6 Districts a C1-4 District bounded by:
 - East 233rd Street, a line 100 feet a. southeasterly of White Plains Road, East 231st Street, a line 150 feet southeasterly of White Plains Road, East 230th Street, and a line 100 feet northwesterly of White Plains Road;
 - b. East 226th Street, a line 100 feet southeasterly of White Plains Road, East 225th Street, a line 150 feet southeasterly of White Plains Road, East 224th Street, and a line 100 feet northwesterly of White Plains Road; and
 - East 220th Street, a line 100 feet c. southeasterly of White Plains Road, East 218th Street, and its northwesterly centerline prolongation, a line 150 feet $% \left({{{\left[{{{\left[{{{\left[{{{c}} \right]}}} \right]_{i}}} \right]}_{i}}}} \right)$ northwesterly of White Plains Road, East 219th Street, and al ine 100 feet northwesterly of White Plains Road;

229th Street, a line 100 feet southeasterly of White Plains Road, East 226th Street, and a line 100 feet northwesterly of White Plains Road; and

- East 224th Street, a line 150 southeasterly $% \left({{{\rm{T}}_{{\rm{T}}}}} \right)$ b. of White Plains Road, East 223rd Street, a line 100 feet southeasterly of White Plains Road, East 220th Street, and a line 100 northwesterly of White Plains Road;
- 31. establishing within a proposed R6A District a C2-4 District bounded by a line midway between East 233rd Street and East 234th Street, Byron Avenue, East 233rd Street, a line 70 feet southeasterly of Byron Avenue, a line midway between East 233rd Street and East 232nd Street, a line 100 southeasterly of White Plains Road, East 233rd Street; and a line 150 feet southeasterly of White Plains Road; and
- 32. establishing within a proposed R7A District a C2-4 District bounded by East 218th Street and its northwesterly centerline prolongation, a line 100 feet southeasterly of White Plains Road, a line midway between East 212th Street and East 211th Street, White Plains Road, East Gun Hill Road, Willet Avenue, a line 400 feet southwesterly of East 213th Street, a line 100 feet northwesterly of White Plains Road, a line 100 feet southeasterly of Willet Avenue, Eat 213th Street, a line 100 feet northwesterly of White Plains Road, and a line 150 feet northwesterly of White Plains Road and its southwesterly prolongation at East 217th Street;

Borough of The Bronx, Community District 12, as shown in a diagram (for illustrative purposes only) dated June 20, 2011, and subject to the conditions of CEQR Declaration E-279

ANYONE WISHING TO SPEAK MAY REGISTER AT THE HEARING. PLEASE DIRECT ANY QUESTIONS CONCERNING THESE MATTERS TO THE OFFICE OF THE BOROUGH PRESIDENT (718) 590-6124.

jy14-20

BUSINESS INTEGRITY COMMISSION

MEETING

Pursuant to Section 104 of the Public Officers Law, notice is hereby given of an open meeting of the Commissioners of the New York City Business Integrity Commission. The meeting will be held on Tuesday, August 2, 2011 at 10:00 A.M. at Spector Hall, 22 Reade Street, 1st Floor, New York, New York.

jy18-21

CITY COUNCIL

PUBLIC HEARINGS

NOTICE IS HEREBY GIVEN THAT the Council has scheduled the following public hearings on the matters indicated below:

The Subcommittee on Zoning and Franchises will hold a public hearing on the following matters in the Council Committee Room, 250 Broadway, 16th Floor, New York City, New York 10007, commencing at 9:30 A.M. on Monday, July 25, 2011:

TEDDY'S BAR & GRILL

BROOKLYN CB - 1 C 080491 ZMK Application submitted by The Glef, Ltd. pursuant to Sections 197-c and 201 of the New York City Charter for an amendment of the Zoning Map, Section No 12c, by establishing within an existing R6B District a C2-4 District bounded by a line midway between North 9th Street and North 10th Street, Berry Street, North 7th Street, and a line 100 feet northwesterly of Berry Street, as shown on a diagram (for illustrative purposes only) dated February 28, 2011.

TD BANK

C 100175 ZMQ **QUEENS CB - 7** Application submitted by TD Bank, NA pursuant to Sections 197-c and 201 of the New York City Charter for an amendment of the Zoning Map, Section No. 7d, by establishing within an existing R3A District a C1-2 district bounded by 14th Avenue, Cross Island Parkway Service Road South, a line 100 feet northerly of 15th Avenue, and 148th Street, as shown on a diagram (for illustrative purposes only) dated February 14, 2011, and subject to the conditions of **CEQR** Declaration E-271.

FREE PUBLIC BATHS

MANHATTAN CB - 6 20115757 HKM (N 110344 HKM) Designation (List No. 442/LP-2435) by the Landmarks Preservation Commission pursuant to 3020 of the New York City Charter regarding the landmark designation of the Free Public Baths of the City of New York East 54th Street Bath and Gymnasium, located at 342-348 East 54th Street (Block 1346, Lot 32), as an historic landmark.

97-36 43RD AVENUE - P.S./I.S. 311

QUEENS CB - 4 20105361 SCQ Application pursuant to Section 1732 of the New York School Construction Authority Act, concerning the proposed site selection for a new, approximately 800-Seat Primary/ Intermediate School Facility to be located at 97-36 43rd Avenue (Block 1628, Lot 21), Borough of Queens, Community School District No. 24.

476 SEAT PRIMARY SCHOOL/PECK SLIP SCHOOL **MANHATTAN CB - 1** 20115806 SCM

Application pursuant to Section 1732 of the New York School Construction Authority Act, concerning the proposed site selection for a new, approximately 476-Seat Primary School Facility to be located at 1 Peck Slip (Block 106, Lot 6), Borough of Manhattan, Community School District No. 2.

WEST 43RD STREET HIGH SCHOOL

MANHATTAN CB - 4 20125005 SCM Application pursuant to Section 1732 of the New York School Construction Authority Act, concerning the proposed site selection for a new, approximately 1400-Seat High School Facility (Beacon High School Replacement) to be located at 530 West 44th Street (Block 1072, Lot 15), Borough of Manhattan, Community School District No. 2.

P.S. 315-QUEENS

QUEENS CB - 4 20125006 SCQ Application pursuant to Section 1732 of the New York School Construction Authority Act, concerning the proposed site selection for a new, approximately 1100-Seat Primary School Facility to be located at 96-18 43rd Avenue (Block 1613, Lot 17), Borough of Queens, Community School District No. 24.

The Subcommittee on Planning, Dispositions and Concessions will hold a public hearing on the following matters in the Council Committee Room, 250 Broadway, 16th Floor, New York City, New York 10007, commencing at 1:00 P.M. on Monday, July 25, 2011.

TRUXTON RESIDENCE

BROOKLYN CB - 16 C 110250 HAK Application submitted by the Department of Housing Preservation and Development (HPD):

- pursuant to Article 16 of the General Municipal 1) Law of New York State for:
 - the designation of property located at 21 a) Truxton Street (Block 1542, Lot 44) as an Urban Development Action Area; and
 - b) an Urban Development Action Area Project for such area; and
- 2) pursuant to Section 197-c of the New York City Charter for the disposition of such property to a developer selected by HPD;

to facilitate development of a five story building with approximately 48 units, to be developed under the Department of Housing Preservation and Development's Supportive Housing Loan Program.

GOTHAM CENTER

QUEENS CB - 2 C 110225 PPQ Application submitted by the Department of Citywide Administrative Services (DCAS), pursuant to Section 197-c of the New York City Charter, for a change to the amount of public parking required in connection with development pursuant to the disposition of one city-owned property located at 28-10 Queens Plaza South (Block 420), Borough of Queens, Community District 2, pursuant to zoning.

Note: This formerly city-owned property was sold pursuant to a previously approved application (C 010260 PPQ), submitted by the Department of Citywide Administrative Services and approved by the City Planning Commission on May 23, 2001, Cal. No. 18. The previously approved application required that development pursuant to the disposition include a specified amount of public parking.

- establishing within a proposed R6A District a C1-4 27.District bounded by Tilden Street, Barnes Avenue, a line 100 feet northeasterly of East Gun Hill Road, Bronxwood Avenue, a line 130 feet northeasterly of East Gun Hill Road, a line 100 feet northwesterly of Boston Road, East Gun Hill Road, Yates Avenue, a line 100 feet southwesterly of East Gun Hill Road, Bronxwood Avenue, and East Gun Hill Road;
- establishing within a proposed R7A District a C1-4 28.District bounded by a line midway between East 212th Street and East 211th Street, a line 100 feet southeasterly of White Plains Road, East Gun Hill Road and White Plains Road.
- establishing within a proposed R5D District a $\operatorname{C2-4}$ 29. District bounded by East 233rd Street, Bronxwood Avenue, a line midway between East 233rd Street and East 232nd Street, and Bussing Avenue;
- 30. establishing within existing and proposed R6 Districts a C2-4 District bounded by:
 - East 230th Street, a line 150 feet a. southeasterly of White Plains Road, East

The Subcommittee on Landmarks, Public Siting and Maritime Uses will hold a public hearing on the following matters in the Council Committee Room, 250 Broadway, 16th Floor, New York City, New York 10007, commencing at 11:00 A.M. on Monday, July 25, 2011.

ST. PAUL'S EVANGELICAL LUTHERAN CHURCH BROOKLYN CB -1 20115689 HKK (N 110296 HKK) Designation (List No. 441/LP-2418) by the Landmarks Preservation Commission pursuant to Section 3020 of the New York City Charter regarding the landmark designation of the St. Paul's Evangelical Lutheran Church, located at 334 South 5 Street (Block 2462, Lot 2), as an historic landmark.

BROOKLYN UNION GAS BROOKLYN CB - 2 20115756 HKK (N 110345 HKK) Designation (List 442/LP-2336) by the Landmarks Preservation Commission pursuant to Section 3020 of the New York City Charter regarding the landmark designation of the Brooklyn Union Gas Company Building, located at 176 Remsen Street (part of Block 255, Lot 36), as an historic landmark.

CITY PLANNING COMMISSION

PUBLIC HEARINGS

1.

NOTICE IS HEREBY GIVEN THAT RESOLUTIONS Have been adopted by the City Planning Commission Scheduling public hearings on the following matters to be held at Spector Hall, 22 Reade Street New York, New York, on Wednesday, July 27, 2011 at 10:00 A.M.

BOROUGH OF THE BRONX Nos. 1, 2, 3, 4, 5 & 6 CROTONA PARK EAST/WEST FARMS REZONING & TEXT AMENDMENT No. 1

C 100310 ZMX

CD 3, 6 IN THE MATTER OF an application submitted by Industco Holdings, LLC pursuant to Sections 197-c and 201 of the New York City Charter for an amendment of the Zoning Map, Section No. 3d:

changing from an M1-1 District to an R6A District property bounded by a line midway between Longfellow Avenue and Boone Avenue and its northeasterly prolongation, a service exit of Cross Bronx Expressway, Boone Avenue, and East 172nd Street:

- 2. changing from an M1-1 District to an R7A District property bounded by Boone Avenue, a service exit of Cross Bronx Expressway, a line 200 feet northeasterly of East 174th Street, a line 100 feet southeasterly of Boone Avenue, East 173rd Street, a line 50 feet southeasterly of Boone Avenue, a line 350 feet southwesterly of East 172nd Street, Sheridan Expressway, Westchester Avenue, Whitlock Avenue, Freeman Street, Boone Avenue, and the former centerline of Boone Avenue;
- changing from an M1-1 District to an R7X District property bounded by a line 100 feet southeasterly of Boone Avenue, a line 200 feet northeasterly of East 174th Street, a service exit of Cross Bronx Expressway, Sheridan Expressway, East 173rd Street and its southeasterly centerline prolongation;
- 4. changing from an R7-1 District to an R8X District property bounded by Longfellow Avenue, Boston Road, West Farms Road, a line 250 northeasterly of Rodman Place, a line 100 feet southeasterly of Longfellow Avenue and its northeasterly prolongation, a line 100 feet easterly of Longfellow Avenue, and Cross Bronx Expressway;
- 5. changing from an M1-1 District to an R8X District property bounded by:
 - a. a line 100 feet southeasterly of Longfellow Avenue and its northeasterly prolongation, a line 250 feet northeasterly of Rodman Place, West Farms Road, the southeasterly prolongation of the northeasterly street line of Rodman Place, and a service exit of Sheridan Expressway; and
 - b. a line 50 feet southeasterly of Boone Avenue, East 173rd Street and its southeasterly centerline prolongation, Sheridan Expressway, and a line 350 feet southwesterly of East 172nd Street;
- 6. establishing within a proposed R6A District a C2-4 District bounded by:
 - a. a line midway between Longfellow Avenue and Boone Avenue and its northeasterly prolongation, a line 100 feet northeasterly of East 174th Street, Boone Avenue, and a line 100 feet southwesterly of East 174th Street;
 - b. a line midway between Longfellow Avenue and Boone Avenue, a line 100 feet northeasterly of East 173rd Street, Boone Avenue and East 173rd Street; and
- 7. establishing within a proposed R7A District a C2-4 District bounded by:
 - a. Boone Avenue, a line 100 feet northeasterly of East 174th Street, a line 100 feet southeasterly of Boone Avenue, and a line 100 feet southwesterly of East 174th Street; and
 - b. Boone Avenue, a line 100 feet northeasterly of East 173rd Street, a line 100 feet southeasterly of Boone Avenue, East 173rd Street, a line 50 feet southeasterly of Boone Avenue, and a line 350 feet southwesterly of East 172nd Street;
 - establishing within a proposed R7X District a C2-4 District bounded by:

8.

9.

- a. a line 100 feet southeasterly of Boone Avenue, a line 100 feet northeasterly of East 174th Street, West Farms Road, and a line 100 feet southwesterly of East 174th Street; and
- b. a line 100 feet southeasterly of Boone Avenue, a line 100 feet northeasterly of East 173rd Street, West Farms Road, and East 173rd Street; and

Holdings LLC pursuant to Section 201 of the New York City Charter, for an amendment of the Zoning Resolution of the City of New York concerning Appendix F (Inclusionary Housing designated areas) and related Sections pertaining to the establishment of Inclusionary Housing designated areas in Community Districts 3 and 6, and the modification of Section 74-743 (Special provisions for bulk modifications) regarding lot coverage calculations in large-scale general developments within the boundaries of Community District 3, in the Borough of the Bronx.

Matter in <u>underline</u> is new, to be added; Matter in strikeout is to be deleted; Matter with # # is defined in Section 12-10; * * * indicates where unchanged text appears in the Zoning Resolution

* *

23-144 In designated areas where the Inclusionary Housing Program is applicable

In #Inclusionary Housing designated areas#, as listed in the table in this Section, the maximum permitted #floor area ratios# shall be as set forth in Section 23-952 (Floor area compensation in Inclusionary Housing designated areas). The locations of such districts are specified in <u>APPENDIX F</u> (Inclusionary Housing Designated Areas) of this Resolution.

Community District	Zoning District
Community District 1, Bronx	R6A R7-2 R7A R7X R8A
Community District 3, Bronx	<u>R6A R7A R7X R8X</u>
Community District 4, Bronx	R8A R9D
Community District 6, Bronx	R8X
Community District 1, Brooklyn	R6 R6A R6B R7A R7-3
Community District 2, Brooklyn	R7A R8A R9A
Community District 3, Brooklyn	R7D
Community District 6, Brooklyn	R7-2
Community District 7, Brooklyn	R7A R8A
Community District 14, Brooklyn	R7A
Community District 3, Manhattan	R7A R8A R9A
Community District 6, Manhattan	R10
Community District 7, Manhattan	R9A R10
Community District 1, Queens	R7A
Community District 2, Queens * * *	R7X

74-743

* * *

* * *

Special provisions for bulk modification

- (a) For a #large-scale general development#, the City Planning Commission may permit:
 - modification of the definition of #outer court# in Section 12-10 (DEFINITIONS) and the provisions of Section 23-84 (Outer Court Regulations) to include any open area that is bounded on all sides but one by #building# walls and is not otherwise a #yard# or an #inner court#, provided that:
 - the minimum distance between a #legally required window# facing onto such #outer court# and a #building# wall shall be 30 feet, measured in a horizontal plane at the sill level of, and perpendicular to, such window for the full width of the rough window opening; er
 - (8) in an #Inclusionary Housing designated area# in a C4-7 District within the boundaries of Manhattan Community District 7, for the purpose of applying the Inclusionary Housing Program within such #Inclusionary Housing designated area#, as set forth in a restrictive declaration:
 - modification of the requirements regarding distribution of #affordable housing units#, as defined in Section 23-911, specified in paragraph (b) of Section of Section 23-96 (Requirements for Generating Sites);<u>or</u>

of #buildings# containing #accessory# parking spaces to be excluded from the calculation of #lot coverage# in accordance with the provisions of paragraph (a)(7) of this Section, the exclusion of #lot coverage# will result in a better site plan and a better relationship among #buildings# and open areas than would be possible without such exclusion and therefore benefit the residents of the #large-scale general development#; and

(8)(9) a declaration with regard to ownership requirements in paragraph (b) of the #large-scale general development# definition in Section 12-10 (DEFINITIONS) has been filed with the Commission.

APPENDIX F

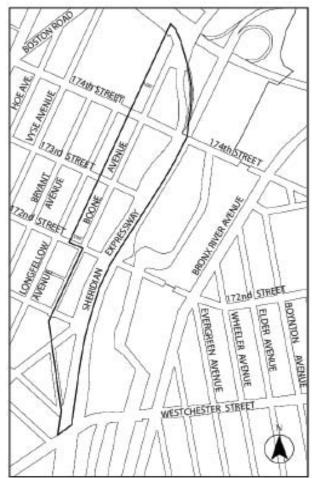
Inclusionary Housing Designated Areas

The Bronx

*

<u>The Bronx Community District 3</u> In the R6A, R7A, R7X and R8X Districts within the areas shown on the following Map 1:



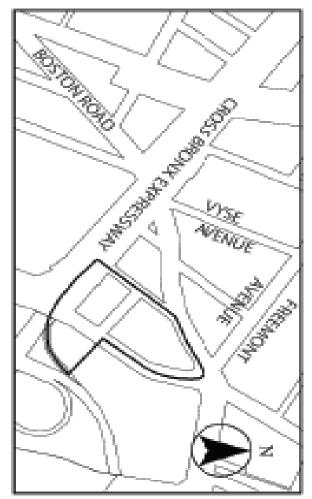


Portion of Community District 3, The Bronx

The Bronx Community District 6

In the R7A, R7X, and R8A and R8X Districts within the areas shown on the following Maps 1, 2, 3, and 4 and 5:

<u>Map 5 -</u>



- establishing within a proposed R8X District a C2-4 District bounded by:
 - a. Longfellow Avenue, a line 80 feet northeasterly of Rodman Place, a line 100 feet southeasterly of Longfellow Avenue, and Rodman Place;
 - b. a line 70 feet northwesterly of West Farms Road, a line 250 northeasterly of Rodman Place, West Farms Road, and Cross Bronx Expressway; and
 - c. a line 50 feet southeasterly of Boone Avenue, East 173rd Street, West Farms Road, a line 100 feet southwesterly of East 173rd Street, a line 100 feet southeasterly of Boone Avenue, East 172nd Street, West Farms Road, and a line 350 feet southwesterly of East 172nd Street;

as shown in a diagram (for illustrative purposes only) dated May 9, 2011 and subject to the conditions of CEQR Declaration E-277.

No. 2 CD 3, 6 N 100311 ZRX IN THE MATTER OF an application submitted by Industco

- (9) within the boundaries of Community District 3 in the Bronx, portions of any #building#, at any level, that contain permitted or required #accessory# offstreet parking spaces, to be excluded from the calculation of #lot coverage#.
- (b) In order to grant a special permit pursuant to this Section for any #large-scale general development#, the Commission shall find that:
 - where the Commission permits the (7)exclusion of #lot area# or #floor area# in accordance with the provisions of paragraph (a)(5) of this Section or modification of the base and maximum #floor area ratios# or requirements regarding distribution of #affordable housing units# in accordance with paragraph (a)(8) of this Section, such modification will facilitate a desirable mix of #uses# in the #large-scale general development# and a plan consistent with the objectives of the Inclusionary Housing Program and those of Section 74-74 (Large-Scale General Development) with respect to better site planning; and

(8) where the Commission permits portions

Portion of Community District 6, The Bronx * * *

No. 3 CD 3 C 100312 ZSX IN THE MATTER OF an application submitted by Industco Holdings, LLC pursuant to Sections 197-c and 201 of the New York City Charter for the grant of a special permit pursuant to Section 74-743* of the Zoning Resolution:

- a. to allow the distribution of total allowable floor area, dwelling units and lot coverage without regard for zoning lot line and zoning district boundaries;
- b. allow the location of buildings without regard for the applicable height and setback and court regulations; and
- c. to exclude portions of a building containing permitted or required accessory off-street parking spaces to be excluded from the calculation of lot coverage;

in connection with two proposed mixed use developments (Zoning Lot A, Block 3013, Lots 12, 29, 31, 35, 37 & 46 and Zoning Lot B, Block 3014, Lots 9, 15 & 45), in R7A/C2-4**, R8X** and R8X/C2-4** Districts, within a Large-Scale General Development bounded by Boone Avenue, East 173rd Street, West Farms Road, and a line approximately 331 feet southwesterly of East 172nd Street.

 \ast Note: Section 74-743 is proposed to be changed under a concurrent related application (N 100311 ZRX) for a zoning text amendment.

** Note: The site is proposed to be rezoned from an M1-1 District to R7A/C2-4, R8X and R8X/C2-4 Districts under a concurrent related application (C 100310 ZMX).

Plans for this proposal are on file with the City Planning Commission and may be seen in Room 3N, 22 Reade Street, New York, N.Y. 10007.

No. 4

CD 3 C 100313 ZSX IN THE MATTER OF an application submitted by Industco Holdings, LLC pursuant to Sections 197-c and 201 of the New York City Charter for the grant of a special permit pursuant to Section 74-745 of the Zoning Resolution to allow the distribution of required or permitted accessory off-street parking spaces without regard for zoning lot lines, in connection with two proposed mixed use developments (Zoning Lot A, Block 3013, Lots 12, 29, 31, 35, 37 & 46 and Zoning Lot B, Block 3014, Lots 9, 15 & 45), in R7A/C2-4**, R8X** and R8X/C2-4** Districts, within a Large-Scale General Development bounded by Boone Avenue, East 173rd Street, West Farms Road, and a line approximately 331 feet southwesterly of East 172nd Street.

** Note: The site is proposed to be rezoned from an M1-1 District to R7A/C2-4, R8X and R8X/C2-4 Districts under a concurrent related application (C 100310 ZMX).

Plans for this proposal are on file with the City Planning Commission and may be seen in Room 3N, 22 Reade Street, New York, N.Y. 10007.

No. 5

CD 3 C 110234 HAX IN THE MATTER OF an application submitted by the Department of Housing Preservation and Development (HPD):

- 1) pursuant to Article 16 of the General Municipal Law of New York State for:
 - a) the designation of property located at 1525 West Farms Road (Block 3014, Lot 45) as an Urban Development Action Area; and
 - b) an Urban Development Action Area Project for such area; and
- 2) pursuant to Section 197-c of the New York City Charter for the disposition of such property.

to facilitate the disposition of the property to an adjacent leasehold owner for future development of affordable housing. held by the City Planning Commission in conjunction with the above ULURP hearing to receive comments related to a Draft Environmental Impact Statement (DEIS) concerning a zoning map amendment and zoning text amendments as well as special permits for a large-scale general development project (LSGD) and the disposition of a City-owned property. The zoning map amendment would change the existing M1-1 and R7-1 zoning districts to a mix of R6A, R7A, R7X, and **R8X residential districts with selected C2-4** commercial overlays for eleven blocks located in the Crotona Park East and West Farms neighborhoods of the Bronx in Community Districts 3 and 6. The proposed actions would facilitate a proposal by the applicant, Industco Holdings, LLC, to develop ten new primarily residential buildings of which seven would comprise a large-scale general development (LSGD). Comments are requested on the DEIS and will be accepted until Monday, August 8, 2011.

This hearing is being held pursuant to the State Environmental Quality Review Act (SEQRA) and City Environmental Quality Review (CEQR), CEQR No. 10DCP017X.

BOROUGH OF MANHATTAN No. 7

COMMUNITY HEALTH CARE NETWORK

CD 3 C 110247 PPM IN THE MATTER OF an application submitted by the New York City Department of Citywide Administrative Services (DCAS), pursuant to Section 197-c of the New York City Charter, for the disposition of one (1) city-owned property, located at 150 Essex Street (Block 354 Lot 12).

Nos. 8, 9 & 10 M1-6D/WEST 28TH STREET REZONING No. 8

CD 5 C100063 ZMM IN THE MATTER OF an application submitted by 249 W 28th Street Properties, LLC pursuant to Sections 197-c and 201 of the New York City Charter for an amendment of the Zoning Map Section No. 8d, by changing an M1-5 District to an M1-6D* District property bounded by West 30th Street, a line 100 feet westerly of Fashion Avenue (7th Avenue), West 28th Street and a line 100 feet easterly of Eight Avenue, as shown on a diagram (for illustrative purposes only), dated April 25, 2011, and subject to the conditions of CEQR Declaration E-276.

*Note: An M1-6D District is proposed to be created under a concurrent related application N 110285 ZRY for a Zoning Text Amendment.

No. 9

CD 5 C100064 ZSM IN THE MATTER OF an application submitted by 249 W 28th Street Properties, LLC pursuant to Sections 197-c and 201 of the New York City Charter for the grant of a special permit pursuant to Sections 13-562 and 74-52 of the Zoning Resolution to allow an attended Public Parking Garage with a maximum capacity of 325 spaces on portions of the ground floor, cellar level and sub-cellar level of a proposed mixed-use development on property located at 241-251 West 28th Street a.k.a. 240-250 West 29th Street (Block 778, Lots 13, 16, 18 & 66), in an M1-6D* District.

*Note: An M1-6D District is proposed to be created under a concurrent related application N 110285 ZRY for a Zoning Text Amendment. The site also is proposed to be rezoned by changing an M1-5 District to the M1-6D District under a concurrent related application C 100063 ZMM. Plans for this proposal are on file with the City Planning Commission and may be seen in Room 3N, 22 Reade Street, New York, N.Y. 10007.

CD 5 N 110285 ZRY IN THE MATTER OF an application submitted by the Department of City Planning pursuant to Section 201 of the New York City Charter, for an amendment of the Zoning Resolution of the City of New York to create a new zoning district, M1-6D, and to modify related Sections pertaining to the establishment of the new district; and to modify Appendix F to facilitate a new Inclusionary Housing designated area.

No. 10

Matter in <u>underline</u> is new, to be added; Matter in strikeout is to be deleted; Matter with # # is defined in Section 12-10; * * * indicates where unchanged text appears in the Zoning Resolution 15-012

Applicability within C6-1G, C6-2G, M1-5A<u>, or M1-5B <u>or</u> <u>M1-6D</u> Districts</u>

#Conversions# in #buildings#, or portions thereof, in C6-1G or C6-2G Districts shall be permitted only by special permit pursuant to Section 74-782 (Residential conversion within C6-1G, C6-2G, C6-2M, C6-4M, M1-5A, M1-5B, M1-5M and M1-6M Districts).

Except as specifically set forth in Sections 15-013 and 15-026, the provisions of this Chapter are not applicable in M1-5A or M1-5B Districts.

In M1-6D Districts, the conversion to #dwelling units# of non-#residential buildings# erected prior to January 1, 1977, or portions thereof, shall be permitted subject to Sections 15-11 (Bulk Regulations), 15-12 (Open Space Equivalent) and 15-30 (Minor Modifications), paragraph (b), except as superseded or modified by the provisions of Section 42-481 (Residential uses).

* * * Article II Residence District Regulations

Chapter 3 Bulk Regulations for Residential Buildings in Residence Districts

* * * 23-90 INCLUSIONARY HOUSING

* * * 23-954

Additional requirements for compensated developments

- (a) Height and setback in #Inclusionary Housing designated areas#
 - (1) In #Inclusionary Housing designated areas#, except within:
 - (i) #Special Mixed Use Districts#;
 - (ii) R10 Districts without a letter suffix; and
 - (iii) #large-scale general developments# in C4-7 Districts within the boundaries of Manhattan Community District 7, subject to the provisions of a restrictive declaration₇;

the #compensated development# must comply with the height and setback regulations of Sections 23-633 (Street wall location and height and setback regulations in certain districts) or 35-24 (Special Street Wall Location and Height and Setback Regulations in Certain Districts), as applicable.

(2)In #Inclusionary Housing designated areas# within #Special Mixed Use Districts#, the #compensated development# must comply with the provisions of paragraphs (a) or (b) of Section 123-662 (All buildings in Special Mixed Use Districts with R6, R7, R8, R9 and R10 District designations), as applicable. However, where the #Residence District# designation is an R6 District without a letter suffix, the #compensated development# must comply with the height and setback regulations of Section 23-633, regardless of whether the #building# is #developed# or #enlarged# pursuant to the Quality Housing Program.

* * * *

Manufacturing District Regulations

Chapter 1 Statement of Legislative Intent

IN

CD 3

C 110297 ZSX

IN THE MATTER OF an application submitted by Industco Holdings, LLC pursuant to Sections 197-c and 201 of the New York City Charter for the grant of a special permit pursuant to Section 74-744 of the Zoning Resolution to allow residential and non residential uses to be arranged within a building without regard for the use regulation set forth in Section 32-42 (Location within buildings), in connection with two proposed mixed use developments (Zoning Lot A, Block 3013, Lots 12, 29, 31, 35, 37 & 46 and Zoning Lot B, Block 3014, Lots 9, 15 & 45), in R7A/C2-4**, R8X** and R8X/C2-4** Districts, within a Large-Scale General Development bounded by Boone Avenue, East 173rd Street, West Farms Road, and a line approximately 331 feet southwesterly of East 172nd Street.

** Note: The site is proposed to be rezoned from an M1-1 District to R7A/C2-4, R8X and R8X/C2-4 Districts under a concurrent related application (C 100310 ZMX).

Plans for this proposal are on file with the City Planning Commission and may be seen in Room 3N, 22 Reade Street, New York, N.Y. 10007.

NOTICE

On Wednesday, July 27, 2011, at 10:00 A.M., in Spector Hall, at the Department of City Planning, 22 Reade Street, in Lower Manhattan, a public hearing is being * * *

Article 1 General Provisions

Chapter 1 Title, Establishment of Controls and Interpretation of Regulations

* * * 11-122 Districts established

In order to carry out the purposes and provisions of this Resolution, the following districts are hereby established:

* * *

Manufacturing Districts

* * *

M1-6 Light Manufacturing District (High Performance) M1-6D Light Manufacturing District (High Performance) M1-6M Light Manufacturing District (High Performance)

* *

Chapter 5 Residential Conversion of Existing Non-Residential Buildings * *

* * 41-10

PURPOSES OF SPECIFIC MANUFACTURING DISTRICTS

41-11

<u>(c)</u>

M1 Light Manufacturing Districts (High Performance)

These districts are designed for a wide range of manufacturing and related uses which can conform to a high level of performance standards. Manufacturing establishments of this type, within completely enclosed buildings, provide a buffer between Residence (or Commercial) Districts and other industrial uses which involve more objectionable influences. New residential development is New residences are excluded from these districts, except for:

- (a) joint living-work quarters for artists in M1-5A and M1-5B Districts;
- (b) dwelling units in M1-5M and M1-6M Districts;-and
 - dwelling units in M1-1D, M1-2D, M1-3D, M1-4D and M1-5D Districts, where authorized by the City Planning Commission, both to protect residences from an undesirable environment and to ensure the reservation of adequate areas for industrial development<u>; and</u>

(d) dwelling units in M1-6D Districts.

*	*	*
Ch	apte	r 2
Use	e Re g	gulations
*	*	*
42-	02	
D		

Residential Use

In M1-1D, M1-2D, M1-3D, M1-4D and M1-5D Districts, the #use# regulations governing M1 Districts shall apply, except that #residential uses# may be permitted by authorization of the City Planning Commission in accordance with the provisions of Section 42-47 (Residential Uses in M1-<u>1D</u> <u>through M1-5D</u> Districts), subject to the regulations of Sections 43-61 (Bulk Regulations for Residential Uses in M1-<u>1D</u> <u>through M1-5D</u> Districts) and 44-28 (Parking Regulations for Residential Uses in M1-<u>1D</u> through M1-5D Districts).

In the M1-1 District bounded by 95th Avenue, 148th Street, 97th Avenue and 147th Place in Community District 12 in the Borough of Queens, the #use# regulations of an M1 District shall apply, except that #residential use# is allowed subject to the #bulk# regulations of Section 43-01 (Applicability of this Chapter) and the #accessory# off-street parking regulations of Section 44-024 (Applicability of regulations in an M1-1 District in Community District 12 in the Borough of Queens).

In M1-6D Districts, #residences# shall be permitted in accordance with the #use# regulations set forth in Section 42-48, the #bulk# regulations set forth in Section 43-62, and the parking regulations applicable in C6-4 Districts as set forth in Article III, Chapter 6, and as modified, pursuant to Article I, Chapter 3 (Comprehensive Off-Street Parking Regulations in Community Districts 1, 2, 3, 4, 5, 6, 7 and 8 in the Borough of Manhattan and a Portion of Community Districts 1 and 2 in the Borough of Queens).

* * * 42-10 USES PERMITTED AS-OF-RIGHT

* * * 42-131 M1-5A and M1-5B Districts

M1-5A M1-5B

The regulations governing M1 Districts shall apply in M1-5A and M1-5B Districts except where the special #use# regulations set forth in Section 42-14, paragraph D(D) (Special Uses in M1-5A and M1-5B Districts) provide otherwise.

* *

42-133 Provisions for dwelling units in certain M1-5 or M1-6 Districts

 In M1-5 and M1-6 Districts, except for M1-6D <u>Districts</u>, located within the rectangle formed by West 23rd Street, Fifth Avenue, West 31st Street, and Eighth Avenue, no new #dwelling units# shall be permitted. However, #dwelling units# which the Chairperson of the City Planning Commission determines were occupied on September 1, 1980 shall be a permitted #use# provided that a complete application to permit such #use# is filed by the owner of the #building# or the occupant of a #dwelling unit# in such #building# not later than June 21, 1983.

Such #dwelling units# shall comply with the requirements of Sections 15-026 or 15-22, where applicable and with Section 15-23. For the purposes of Article 7C of the New York State Multiple Dwelling Law, such a determination of #residential# occupancy on September 1, 1980, shall be deemed to permit #residential use# as-of-right for such #dwelling units#.

- (b) In M1-6 Districts located within the rectangle formed by West 35th Street, Fifth Avenue, West 40th Street and Sixth Avenue, no #dwelling units# shall be permitted, except that:
 - #dwelling units# which the Chairperson of the City Planning Commission determines were occupied on May 18, 1981 shall be a permitted #use# provided

shall be permitted as-of-right subject to the supplemental #use# regulations set forth in Section 42-48 (Supplemental Use Regulations in M1-6D Districts).

* * 42-40

SUPPLEMENTARY USE REGULATIONS AND SPECIAL PROVISIONS APPLYING ALONG DISTRICT BOUNDARIES

* * 42-47 *

Residential Uses in M1-1D through M1-5D Districts

In M1-1D, M1-2D, M1-3D, M1-4D and M1-5D Districts, new #residences# or #enlargements# of existing #residences# may be permitted by authorization of the City Planning Commission provided the #zoning lot# existing on June 20, 1988 meets the criteria of paragraph (a), (b), or (c) of this Section.

<u>42-48</u> Supplemental Use Regulations in M1-6D Districts

All permitted #uses# in M1-6D Districts, as set forth in Section 42-10 (USES PERMITTED AS-OF-RIGHT), shall comply with the provisions set forth in this Section, inclusive.

<u>42-481</u>

Residential use

<u>#Residential use# shall be permitted in M1-6D Districts only</u> in accordance with the provisions of this Section. For the purposes of this Section, a "qualifying #building#" shall be any #building# that existed on (date of referral), and which contained at least 50,000 square feet of #floor area# on such date.

 (a) Residential use as-of-right #Residential use# shall be permitted as-of-right on any #zoning lot# that, on (date of referral), was not occupied by a qualifying #building#. Prior to issuance of a building permit on such #zoning lot#, an affidavit shall be submitted to the Department of Buildings from a professional engineer or a registered architect, licensed under the laws of the State of New York, stating that no #building# on such #zoning lot# contained at least 50,000 square feet of #floor area# on (date of referral).

(b) Residential use by certification

#Residential use# shall be permitted on a #zoning lot# that, on (date of referral), was occupied by one or more qualifying #buildings#, only upon certification by the Chairperson of the City Planning Commission that the #zoning lot# will contain at least the amount of non-#residential floor area# that existed within qualifying #buildings# on the zoning lot on (date of referral), subject to the following:

- (1) preservation of non-#residential floor area# within existing non-qualifying #buildings# on the #zoning lot# shall not be counted toward meeting the requirements of this certification;
- (2) #floor area# from #community facility uses# with sleeping accommodations shall not be counted toward meeting the requirements of this certification; and
- (3) non-#residential floor area# converted to #residential# vertical circulation and lobby space need not be replaced as non-#residential floor area#.

A restrictive declaration acceptable to the Department of City Planning shall be executed and recorded, binding the owners, successors and assigns to provide the amount of non-#residential floor area# that existed within qualifying #buildings# on (date of referral) on the #zoning lot#. Such restrictive declaration shall be recorded in the Office of the City Register. A copy of such declaration shall be provided to the Department of Buildings upon application for any building permit related to a change in #use# from non-#residential# to #residential#, or for the demolition of a qualifying #building# and its replacement by a new #building# containing #residences#. such #zoning lot# contained at least 50,000 square feet of #floor area# on (date of referral).

- (b)#Community facilities# with sleeping
accommodations shall be permitted on a #zoning
lot# that, on (date of referral), was occupied by one
or more qualifying #buildings#, only upon
certification by the Chairperson of the City
Planning Commission that the #zoning lot# will
contain at least the amount of non-#residential
floor area# that existed within qualifying
#buildings# on the zoning lot on (date of referral),
subject to the following:
 - (1) preservation of non-#residential floor area# within existing non-qualifying #buildings# on the #zoning lot# shall not be counted toward meeting the requirements of this certification;
 - (2) #floor area# from #community facility uses# with sleeping accommodations shall not be counted toward meeting the requirements of this certification; and
 - (3) non-#residential floor area# converted to #community facility# with sleeping accommodations or #residential# vertical circulation and lobby space need not be replaced as non-#residential floor area#.

A restrictive declaration acceptable to the Department of City Planning shall be executed and recorded, binding the owners, successors and assigns to provide the amount of non-#residential floor area# that existed within qualifying #buildings# on (date of referral) on the #zoning lot#. Such restrictive declaration shall be recorded in the Office of the City Register. A copy of such declaration shall be provided to the Department of Buildings upon application for any building permit related to a change in #use# from non-#residential# to #community facility# with sleeping accommodations, or for the demolition of a qualifying #building# and its replacement by a new #building# containing a #community facility# with sleeping accommodations.

 (c)
 on #narrow streets#, ground floor #community

 facility uses# shall be subject to the streetscape

 provisions set forth in Section 42-485 (Streetscape

 Provisions).

<u>42-483</u> <u>Commercial uses</u>

The #commercial use# regulations applicable in M1 Districts shall apply in M1-6D Districts except as follows:

(a) #Transient hotels# shall be allowed, except that
#developments# or #enlargements# of #transient
hotels# with greater than 100 sleeping units on
#zoning lots# where #residential use# is permitted
as-of-right, in accordance with paragraph (a) of
Section 42-481 (Residential use), shall only be
allowed upon certification by the Chairperson of the
City Planning Commission to the Commissioner of
Buildings that the residential development goal has
been met for the area in which such #transient
hotel# is located, as set forth below, or, where such
"residential development goal" has not been met, by
special permit pursuant to Section 74-802 (In M1-6D Districts).

Residential Development Goal Specified by Area

For #zoning lots# located within an area bounded by West 28th Street, West 30th Street, a line 100 feet west of Seventh Avenue, and a line 100 feet east of Eighth Avenue, the residential development goal shall be met when at least 865 #dwelling units# within such area have received certificates of occupancy subsequent to [date of enactment].

- (b) Food stores, including supermarkets, grocery stores, or delicatessen stores, shall not be limited as to size of establishment.
- (c) On #narrow streets#, ground floor #commercial

that a complete application to permit such #use# is filed by the owner of the #building# or the occupant of the #dwelling unit# not later than June 21, 1983. For the purposes of Article 7C of the New York State Multiple Dwelling Law, such a determination of #residential# occupancy shall be deemed to permit #residential use# as-of-right for such #dwelling unit#; and

(2)in any #building# for which an alteration application for #conversion# of #floor area# used for non-#residential use# to #dwelling units# or for an #extension# or minor #enlargement# of existing #residential use#, was filed prior to May 18, 1981, #dwelling units# shall be permitted, provided that such alterations shall comply with the regulations in effect on the date of such filing. The right to #convert# to #dwelling units# or #extend# or #enlarge# existing #residential use# pursuant to the provisions of this subsection shall expire one year from July 23, 1981, unless a temporary or permanent certificate of occupancy has been issued- ; and

(3) in M1-6D Districts, #residential use#

<u>42-482</u> <u>Community facility uses</u>

<u>(a)</u>

The #community facility use# regulations applicable in M1 Districts shall not apply in M1-6D Districts. In lieu thereof, all #community facility uses# listed in Use Groups 3 and 4 shall be permitted, except that #community facilities# with sleeping accommodations shall only be permitted in accordance with paragraphs (a) or (b) of this Section, as applicable. =

For the purposes of this Section, a "qualifying #building#" shall be any #building# that existed on (date of referral), and which contained at least 50,000 square feet of #floor area# on such date.

> #Community facilities# with sleeping accommodations shall be permitted as-of-right on any #zoning lot# that, on (date of referral), was not occupied by a qualifying #building#. Prior to issuance of a building permit on such #zoning lot#, an affidavit shall be submitted to the Department of Buildings from a professional engineer or a registered architect, licensed under the laws of the State of New York, stating that no #building# on

- uses# shall be subject to special streetscape provisions as set forth in Section 42-485 (Streetscape Provisions).
- (d) All #uses# listed in Use Group 10 shall be permitted without limitation, except as provided for in paragraph (c) of this Section.

<u>42-484</u> <u>Manufacturing uses</u>

In M1-6D Districts, the #manufacturing use# regulations applicable in #Special Mixed Use Districts#, as set forth in Section 123-22 (Modification of Use Groups 16, 17 and 18), inclusive, shall apply.

<u>42-485</u>

Streetscape Provisions

On #narrow streets#, for #zoning lots# with #street# frontage of 50 feet or more, ground floor #uses# limited to Use Groups 6A, 6C, 7B, 8A, 8B, 9A, 10A, 12A and 12B shall have a depth of at least 30 feet from the #street wall# and shall extend along a minimum of 50 percent of the width of the #street# frontage of the #zoning lot#. The remainder of the #street# frontage of the #zoning lot# may be occupied by any permitted #uses#, lobbies, or entrances to parking spaces, except that lobbies shall be limited to a total width of 40 feet. No minimum 30 foot depth requirement shall apply where a reduction in such depth is necessary in order to accommodate

a #residential lobby# or vertical circulation core.

On #narrow streets#, for #zoning lots# with #street frontage# of less than 50 feet, no special ground floor #use# limitations or minimum 30 foot depth of #use# requirement shall apply.

Enclosed parking spaces, or parking spaces covered by a #building#, including such spaces #accessory# to #residences#, shall be permitted to occupy the ground floor provided they are located beyond 30 feet of the #street wall#.

For any #development# or #enlargement# that includes a ground floor #street wall#, each ground floor #street wall# occupied by #uses# listed in Use Groups 1 through 15, not including #dwelling units#, shall be glazed with transparent materials which may include show windows, transom windows or glazed portions of doors. Such transparency shall occupy at least 50 percent of the surface area of that portion of the ground floor #street wall# located between a height of two feet and 12 feet, or the height of the ground floor ceiling, whichever is higher, above the level of the adjoining sidewalk. The lowest point of any such required transparency shall not be higher than four feet above the level of the adjoining sidewalk, with the exception of transom windows, and the minimum width of any such required transparency shall be two feet. In addition, the maximum width of a portion of the ground floor level #street wall# without transparency shall not exceed ten feet. However, the transparency requirements of this Section shall not apply to that portion of the ground floor level #street wall# occupied by an entrance to a parking facility.

* * * 42-50 SIGN REGULATIONS * * *

<u>42-59</u>

Sign Regulations in M1-6D Districts In M1-6D Districts, #signs# are permitted subject to the signage regulations applicable in C6-4 Districts, as set forth

in Section 32-60 (Sign Regulations), inclusive.

* * * Chapter 3

Bulk Regulations

43-01 Applicability of this Chapter * * *

In M1-1D, M1-2D, M1-3D, M1-4D and M1-5D Districts, the #bulk# regulations governing M1 Districts shall apply to #community facility#, #commercial#, and #manufacturing uses#, and the regulations of Section 43-61 (Bulk Regulations for Residential Uses in M1-<u>1D through M1-5D</u> Districts) shall apply to #residential uses# authorized pursuant to Section 42-47 (Residential Uses in M1-<u>1D through M1-5D</u> Districts). M1-6D Districts shall be subject to the #bulk# regulations set forth in Section 43-62 (Bulk Regulations in M1-6D Districts).

* * * 43-12 Maximum Floor Area Ratio

M1 M2 M3

In all districts, as indicated, for any #zoning lot#, the maximum #floor area ratio# shall not exceed the #floor area ratio# set forth in the following table, except as otherwise provided in the following Sections:

Section 43-121 (Expansion of existing manufacturing buildings)

Section 43-122 (Maximum floor area ratio for community facility buildings)

Section 43-13 (Floor Area Bonus for Public Plazas)

Section 43-14 (Floor Area Bonus for Arcades)

Section 43-15 (Existing Public Amenities for which Floor Area Bonuses Have Been Received)

Section 43-16 (Special Provisions for Zoning Lots Divided by District Boundaries)

Section 43-61 (Bulk Regulations for Residential Uses in M1-

THE CITY RECORD

a #zoning lot#, the maximum #floor area ratio# shall not exceed the #floor area ratio# set forth in the following table:

Maximum	Permitted
//T31 A	D

#Floor Area Ratio#	Districts
2.40	M1-1
4.80	M1-2
6.50	M1-3 M1-4 M1-5
10.00	M1-6

In M1-1D, M1-2D, M1-3D, M1-4D and M1-5D Districts, for any #zoning lot# containing both #residential use# and #community facility use#, the total #floor area# used for #residential use# shall not exceed the amount permitted in Section 43-61 (Bulk Regulations for Residential Uses in M1-<u>1D through M1-5D</u> Districts).

*	*	
43-	13	

Floor Area Bonus for Public Plazas

M1-6

In the district indicated, <u>except for M1-6D Districts</u>, for each square foot of #public plaza# provided on a #zoning lot#, in accordance with the provisions of Section 37-70, inclusive, the total #floor area# permitted on that #zoning lot# under the provisions of Section 43-12 (Maximum Floor Area Ratio) may be increased by six square feet. <u>However</u>, the provisions of this Section shall not apply to #zoning lots# that are both within 100 feet of the western #street line# of Seventh Avenue and between West 28th and West 30th Streets in the Borough of Manhattan.

43-14

Floor Area Bonus for Arcades

M1-6

In the district indicated, <u>except for M1-6D Districts</u>, for each square foot of #arcade# provided on a #zoning lot#, the total #floor area# permitted on the #zoning lot# under the provisions of Section 43-12 (Maximum Floor Area Ratio) may be increased by three square feet. <u>However</u>, the provisions of this Section shall not apply to #zoning lots# that are both within 100 feet of the western #street line# of Seventh Avenue and between West 28th and West 30th Streets in the Borough of Manhattan.

* *

43-43

Maximum Height of Front Wall and Required Front Setbacks

M1 M2 M3

In all districts, as indicated, if the front wall or any other portion of a #building or other structure# is located at the #street line# or within the #initial setback distance# as set forth in the following table, the height of such front wall or other portion of a #building or other structure#, except as otherwise set forth in this Section, shall not exceed the maximum height above #curb level# set forth in the following table. Above such maximum height and beyond the #initial setback distance#, the #building or other structure# shall not penetrate the #sky exposure plane# set forth in the following table.

The regulations of this Section shall apply except as otherwise provided in Sections 43-42 (Permitted Obstructions), 43-44 (Alternate Front Setbacks) or 43-45 (Tower Regulations). In M1-1 Districts, for #community facility buildings# the maximum height of a front wall shall be 35 feet or three #stories#, whichever is less, and the height above the #street line# shall be 35 feet, and in M1-4 Districts, for #community facility buildings#, the maximum height of a front wall shall be 60 feet or six #stories#, whichever is less.

For #zoning lots# in M1-6 Districts that are both within 100 feet of the western #street line# of Seventh Avenue and between West 28th and West 30th Streets in the Borough of Manhattan, the #street wall# of a #building# shall be located on the #street line# and extend along the entire #street# frontage of the #zoning lot# up to a minimum height of 125 feet or the height of the #building#, whichever is less, and a maximum height of 150 feet. Above a height of 150 feet, no portion of a #building# may penetrate a #sky exposure plane# except for towers, pursuant to Section 43-45 (Tower <u>Regulations</u>). The #sky exposure plane# shall begin at a <u>height of 150 feet above the #street line# and rise over the</u> #zoning lot# at a slope of 5.6 feet of vertical distance for each foot of horizontal distance on a #wide street#, and at a slope of 2.7 feet of vertical distance for each foot of horizontal distance on a #narrow street#. The provisions of Section 43-44 (Alternate Front Setbacks) shall not apply. On the ground floor, recesses shall be permitted where required to provide access to the #building#, provided such recesses do not exceed three feet in depth as measured from the #street line#. Above the level of the second #story#, up to 30 percent of the #aggregate width of street walls# may be recessed beyond the <u>#street line#. However, no recesses shall be permitted within</u> 20 feet of an adjacent #building# and within 30 feet of the intersection of two #street lines#.

be the maximum #floor area# permitted for either the #commercial# or #manufacturing use# as set forth in Sections 43-12 (Maximum Floor Area Ratio) through 43-14 (Floor Area Bonus for Arcades), or the #community facility use# as set forth in Section 43-122 (Maximum floor area ratio for community facility buildings), or the #residential use# as set forth in this Section, whichever permits the greatest amount of #floor area#.

On #zoning lots# containing both #residential use# and #manufacturing# or #commercial use#, the total #floor area# used for #manufacturing# or #commercial use# shall not exceed the amount permitted by Sections 43-12 through 43-14.

(b) The maximum number of #dwelling units# shall equal the total #residential floor area# provided on the #zoning lot# divided by 675. Fractions equal to or greater than three quarters resulting from this calculation shall be considered to be one #dwelling unit#.

- The maximum #building# height above #curb level# shall be 32 feet.
- (d) No such #development# or #enlargement# shall be permitted within 30 feet of the #rear lot line#.

(e) The maximum distance from the #street line# to the #street wall# of such #development# shall be ten feet, unless modified by the Commission pursuant to Section 44-28 (Parking Regulations for Residential Uses in M1-<u>1</u>D through M1-<u>5D</u> Districts).

(f) No #side yards# shall be required. However, if any open area extending along a #side lot line# is provided at any level it shall have a width of not less than eight feet. However, #enlargements# of #single-family# or #two-family residences# existing as of June 20, 1988, shall be exempt from this requirement, provided such #enlarged building# does not exceed a height of two #stories#.

<u>43-62</u>

(c)

Bulk Regulations in M1-6D Districts

<u>43-621</u>

Floor area regulations in M1-6D Districts

- (a) The maximum #floor area# ratio for #zoning lots# shall be 10.0, and no #floor area# bonuses shall apply, except as set forth in paragraph (b) of this Section.
- (b) In #Inclusionary Housing designated areas#

For M1-6D Districts mapped within an #Inclusionary Housing designated area#, the provisions of Section 23-90 (INCLUSIONARY HOUSING) applicable to R10 Districts without a letter suffix shall apply, as modified in this Section.

- (1) For #zoning lots# that do not contain #residences#, the maximum #floor area ratio# shall be 10.0.
- (2) The maximum base #floor area ratio# for #zoning lots# containing #residences# shall be 9.0 plus an amount equal to 0.25 times the non-#residential floor area ratio# provided on the #zoning lot#, provided that such base #floor area ratio# does not exceed 10.0. Such #floor area ratio# may be increased to a maximum of 12.0 only through the provision of #lower income housing# pursuant to Section 23-90 (INCLUSIONARY HOUSING), inclusive.

43-622 Maximum lot coverage in M1-6D Districts

Any story of a #building# containing #dwelling units# shall not exceed a maximum #lot coverage# of 70 percent for #interior# or #through lots# and 100 percent for #corner lots#. However, where any such level contains parking spaces or non-#residential uses#, such level shall be exempt from #lot coverage# regulations.

<u>43-623</u>

Density in M1-6D Districts

<u>1D through M1-5D</u> Districts)

Section 43-62 (Bulk Regulations in M1-6D Districts) Any given #lot area# shall be counted only once in determining the #floor area ratio#.

Maximum Permitted #Floor

Area Ratio#	Districts
1.00	M1-1
2.00	M1-2 M1-4 M2-1 M2-3 M3
5.00	M1-3 M1-5 M2-2 M2-4
10.00	M1-6

For #zoning lots# containing both #community facility use# and #manufacturing# or #commercial use#, the total #floor area# used for #manufacturing# or #commercial use# shall not exceed the amount permitted in the preceding table or by the bonus provisions in Sections 43-13 or 43-14.

Notwithstanding any other provisions of this Resolution, the maximum #floor area ratio# in an M1-6 District shall not exceed 12.0.

* * *

43-122 Maximum floor area ratio for community facilities

M1

In the districts indicated, for any #community facility use# on

* * *

43-61 Bulk Regulations for Residential Uses in M1-<u>1</u>D <u>through M1-5D</u> Districts

The following regulations shall apply to any #development# or #enlargement# authorized pursuant to Section 42-47 (Residential Uses in M1-<u>1D through M1-5D</u> Districts):

(a) The total amount of #residential floor area# permitted on any #zoning lot# shall not exceed a #floor area ratio# of 1.65.

> On #zoning lots# containing both #residential use# and #community facility#, #manufacturing# or #commercial use#, the maximum #floor area# shall

The provisions of 35-40 (APPLICABILITY OF DENSITY REGULATIONS TO MIXED BUILDINGS) shall apply. The applicable factor shall be 790.

<u>43-624</u>

Yard regulations in M1-6D Districts

In M1-6D Districts, the provisions of Section 43-20 (Yard Regulations) shall apply, except that #residential# portions of a #building# shall provide a #rear yard# with a minimum depth of 30 feet at any level not higher than the floor level of the lowest #story# containing #dwelling units# with a #window# opening upon such #rear yard#. On any #through lot# that is 110 feet or more in depth from #street# to #street#, a #rear yard equivalent# shall be provided within 15 feet of the centerline of the #through lot# on which a #rear yard equivalent# is provided, the requirements of this Section shall apply as if such #rear yard equivalent# were two adjoining #rear yards#.

<u>43-625</u>

Height and setback in M1-6D Districts

In M1-6D Districts, the height and setback provisions of this Section shall apply to all #buildings#.

- (a) <u>Rooftop regulations</u>
 - (1) <u>Permitted obstructions</u>

The provisions of Section 33-42

(Permitted Obstructions) shall apply to all <u>#buildings#, except that elevator or stair</u> bulkheads, roof water tanks, cooling towers or other mechanical equipment (including enclosures) may penetrate a maximum height limit or #sky exposure plane#, provided that either the product, in square feet, of the #aggregate width of street walls# of such obstructions facing each #street# frontage, times their average height, in feet, shall not exceed a figure equal to eight times the width, in feet, of the #street wall# of the #building# facing such frontage; or the #lot coverage# of all such obstructions does not exceed 20 percent of the #lot coverage# of the #building#, and the height of all such obstructions does not exceed 40 feet.

In addition, on #narrow streets#, a maximum base height or #sky exposure plane# may be penetrated pursuant to the following.

(i) Structural columns

Structural columns may penetrate a maximum height limit or #sky exposure plane#, provided that they are one story or less in height, have a #street wall# no greater than 30 inches in width, and are spaced not less than 15 feet on center.

- (ii) Dormers
- <u>(a)</u> On any #street# frontage, the aggregate width of all dormers at the maximum base height shall not exceed 60 percent of the length of the #street wall# of the highest #story# entirely below the maximum base height. For each foot of height above the maximum base height, the aggregate width of all such dormers shall be decreased by one percent of the #street wall# width of the highest #story# entirely below the maximum base height.
- <u>(b)</u> The aggregate width of dormers at the maximum base height facing the #rear yard line# or #rear yard equivalent# shall not exceed 60 percent of the length of wall of the #building# facing a #rear yard line# at the highest <u>#story# entirely below the</u> maximum base height. For each foot of height above the maximum base height, the aggregate width of all such rear dormers shall be decreased by one percent of the width of the #building# wall facing the #rear lot line#, at the level of the highest #story# entirely below the maximum base height. Where two rear setbacks are provided as set forth in paragraph (b)(3)(ii) of this Section, the aggregate width of rear dormers,

measured separately within each setback, shall not exceed 60 percent of the length of #building# wall facing a #rear yard line# at the highest #story# entirely below each rear setback. For each foot of height that a dormer is above the level of a setback, the aggregate width of dormers within such setback shall be decreased by specified in paragraph (b)(2) of this Section. On the ground floor, recesses shall be permitted where required to provide access to the #building#, provided such recesses do not exceed three feet in depth as measured from the #street line#.

Above the level of the second #story#, up to 30 percent of the #aggregate width of street walls# may be recessed beyond the #street line#. However, no recesses shall be permitted within 20 feet of an adjacent #building# and within 30 feet of the intersection of two #street lines#.

(2) Base height

On #wide streets#, and on #narrow streets# within 50 feet of their intersection with a #wide street#, the #street wall# of a #building# shall rise without setback to a minimum base height of 125 feet and a maximum base height of 150 feet.

On #narrow streets#, beyond 50 feet of their intersection with a #wide street#, the #street wall# of a #building# shall rise without setback to a minimum base height of 85 feet and a maximum base height of 125 feet.

As an alternative, the minimum and maximum base heights applicable to a #wide street# may apply along a #narrow street# to a distance of 100 feet from a #wide street#.

- (3) Required setbacks and maximum #building# heights
 - (i) Along #wide streets#

The provisions of this paragraph, (b)(3)(i), shall apply to #buildings#, or portions thereof, located on #wide streets# and on #narrow streets# within 100 feet of a <u>#wide street#. The portion of such</u> #building# above a height of 150 feet shall be set back from the #street wall# of the #building# at least 10 feet along a #wide street# and at least 15 feet along a #narrow street#, except such dimensions may include the depth of any permitted recesses in the #street wall#. The maximum height of such #buildings# shall be 290 feet. In addition, the gross area of each of either the highest two or three #stories# of such #building# shall not exceed 80 percent of the gross area of the #story# directly below such highest two or three #stories#.

(ii) Along #narrow streets#

The provisions of this paragraph, (b)(3)(ii), shall apply to #buildings#, or potions thereof, located on #narrow streets# beyond 100 feet of a #wide street#. No portion of such #building or other structure# shall penetrate a #sky exposure plane# which begins at a height of 125 feet above the #narrow street line# and rises over the #zoning lot# with a slope of four feet of vertical distance for every foot of horizontal distance. The maximum height of such #buildings# shall be 210 feet. However, any portion of such #building or other structure# that is located beyond 15 feet of the #street line# may penetrate such #sky exposure plane#, provided such portion does not exceed a height of 210 feet. In addition, the gross area of each of the top two #stories# of a #building# may not be greater than 80 percent of the gross area of the #story# directly below such top two #stories#.

located entirely above a height of 150 feet shall not exceed 150 feet. Such length shall be measured in plan view by inscribing within a rectangle the outermost walls at the level of each #story# entirely above a level of 150 feet.

<u>43-626</u>

Courts in M1-6D Districts Residential portions of #buildings# shall be subject to the court provisions applicable in R10 Districts as set forth in Section 23-80 (Court Regulations, Minimum Distance between Windows and Walls or Lot Lines and Open Area Requirements), inclusive.

*

Chapter 4

Accessory Off-Street Parking and Loading Regulations

* * 44-022

Applicability of regulations in Community Districts 1, 2, 3, 4, 5, 6, 7 and 8 in the Borough of Manhattan and a portion of Community Districts 1 and 2 in the Borough of Queens

Special regulations governing permitted or required #accessory# off-street parking are set forth in Article I, Chapter 3.

44-023

Applicability of regulations in M1-<u>1</u>D <u>through M1-5D</u> Districts

In M1-1D, M1-2D, M1-3D, M1-4D and M1-5D Districts, the parking regulations governing M1 Districts shall apply to #manufacturing#, #commercial# or #community facility uses#, and the regulations of Section 44-28 (Parking Regulations for Residential Uses in M1-<u>1</u>D <u>through M1-5D</u> Districts) shall apply to #residential uses# authorized pursuant to Section 42-47 (Residential Uses in M1-<u>1</u>D <u>through M1-5D</u> Districts).

<u>44-024</u>

Applicability of regulations in M1-6D Districts

In M1-6D Districts, the parking regulations governing M1 Districts shall apply to #commercial# and #manufacturing uses#. For #residential# and #community facility uses#, the parking regulations applicable in C6-4 Districts as set forth in Article III, Chapter 6, shall apply.

In addition, parking regulations shall be modified by Article 1, Chapter 3 (Comprehensive Off-Street Parking Regulations in Community Districts 1, 2, 3, 4, 5, 6, 7 and 8 in the Borough of Manhattan and a Portion of Community Districts 1 and 2 in the Borough of Queens), as applicable.

44-024 <u>44-025</u>

Applicability of regulations in an M1-1 District in Community District 12 in the Borough of Queens

In the M1-1 District bounded by 95th Avenue, 148th Street, 97th Avenue and 147th Place in Community District 12 in the Borough of Queens, the #accessory# off-street parking regulations of an M1 District shall apply, except that the #accessory# off-street parking regulations for an R5 District set forth in Article II, Chapter 5, shall apply to #residential uses#.

* *

44-28

Parking Regulations for Residential Uses in M1-<u>1</u>D <u>through M1-5D</u> Districts

In M1-1D, M1-2D, M1-3D, M1-4D and M1-5D Districts, the regulations of this Section shall apply to #residential uses# authorized pursuant to Section 42-47 (Residential Uses in M1-1D through M1-5D Districts).

52-46

(2)

(4)

(5)

Conforming and Non-conforming Residential Uses in M1-<u>1</u>D <u>through M1-5D</u> Districts

In M1-1D, M1-2D, M1-3D, M1-4D and M1-5D Districts, a #building# containing conforming or #non-conforming residential uses# may be #enlarged# and the #residential uses extended# thereby, provided that no non-#residential uses# exist above the level of the first #story# ceiling.

one percent of the width of the highest #story# entirely below such setback.

In the case of a #through lot# on which a #rear yard equivalent# is provided, the requirements of this Section shall apply as if such #rear yard equivalent# were two adjoining #rear yards#.

(2) Screening requirements for mechanical equipment

For all #developments# and #enlargements#, and conversions of non-#residential buildings# to #residences#, all mechanical equipment located on any roof of a #building or other structure# shall be fully screened on all sides. However, no such screening requirements shall apply to water tanks.

- (b) Height and setback
 - (1) #<u>Street wall# location</u>

The #street wall# shall be located on the #street line# and extend along the entire #street# frontage of the #zoning lot# up to at least the minimum base height In addition, for #buildings# containing #residences#, no portion of such #building# exceeding a height of 125 feet shall be nearer to a #rear yard line# than ten feet. Alternatively, a pair of setbacks may be provided in accordance with the following:

- (a) <u>a setback of five feet from the</u> <u>#rear yard line# shall be</u> <u>provided between a height of 85</u> <u>feet and 125 feet; and</u>
- (b) <u>a setback of ten feet from the</u> #rear yard line# shall be provided between a height of 125 and 165 feet.

However the heights of such setbacks shall be vertically equidistant from a height of 125 feet.

In the case of a #through lot# on which a #rear yard equivalent# is provided, the requirements of this Section shall apply as if such #rear yard equivalent# were two adjoining #rear yards#.

(4) Maximum length of #building# wall

The maximum length of any #story#

 $S_{\underline{S}}$ uch #enlargement# is subject to all of the following regulations:

(1) There shall be no increase in the number of #dwelling units# in the #building# beyond the lawful number in existence on December 21, 1989.

The total amount of #residential floor area# in the #building# shall not exceed 500 square feet additional to the #residential floor area# in existence on December 21, 1989, or a #floor area ratio# of 1.65, whichever is less.

- (3) No #residential enlargement# shall be permitted within 30 feet of the #rear lot line#.
 - No #enlarged# portion shall exceed a height of 32 feet above #curb level#.
 - No #side yards# shall be required. However, if any open area extending along a #side lot line# is provided at any level it shall have a width of not less then than eight feet. However, #enlargements# of #single-family# or #two-family residences# existing as of June 20, 1988 shall be exempt from this requirement, provided such #enlarged building# does not exceed a height of two #stories#.

WEDNESDAY, JULY 20, 2011

#Enlargements# in excess of those permitted above, and #enlargements# that create additional #dwelling units# may be permitted by authorization of the City Planning Commission, pursuant to the regulations of Section 42-47 $(Residential \ Uses \ in \ M1-\underline{1}D \ \underline{through} \ M1-\underline{5}D \ Districts) \ \underline{and}$ Section 42-48 (Supplemental Use Regulations in M1-6D Districts).

*

*

52-50 DAMAGE OR DESTRUCTION

52-53 **Buildings or Other Structures in All Districts**

52-531

Permitted reconstruction or continued use

In all districts, if any #building#, except a #building# subject to the provisions of Section 52-54 (Buildings Designed for Residential Use in Residence Districts), or of Section 52-56 (Multiple Dwellings in M1-D Districts), which is substantially occupied by a #non-conforming use# is damaged or destroyed by any means, including any demolition as set forth in Sections 52-50 et seq., to the extent of 50 percent or more of its total #floor area#, such #building# may either:

* For the purposes of this Section, any #single-family# or #two family residence# located within an M1-1D, M1-2D, M1-3D, M1-4D, or M1-5D or M1-6D District and existing on June 20, 1988 shall be a conforming #use#.

52-56 Multiple Dwellings in M1-1D through M1-5D Districts

In the case of damage or destruction of less than 75 percent of the total #floor area# of a #non-conforming building# containing three or more #dwelling units# in an M1-1D, M1-2D, M1-3D, M1-4D or M1-5D District, such #building# may be repaired or reconstructed, and its #residential use# continued, subject to the following regulations:

- there shall be no increase in the number of (a) #dwelling units# in the #building# beyond the lawful number in existence prior to such damage and destruction; and
- (b) there shall be no increase to the pre-existing amount of #floor area# except as expressly provided in Section 52-46 (Conforming and Non-conforming Residential Uses in M1-D Districts).

#Enlargements# in excess of those permitted above, and #enlargements# that create additional #dwelling units# may be permitted by authorization of the City Planning Commission pursuant to the regulations of Section 42-47 (Residential Uses in M1-1D through M1-5D Districts).

52-62

Buildings Containing Residences in M1-1D through M1-5D Districts

In M1-1D, M1-2D, M1-3D, M1-4D and M1-5D Districts, vacant #floor area# in a #building# originally designed as #dwelling units# or #rooming units# may be occupied by a #residential use# provided that the requirements of either paragraph (a) or (b) are met.

<u>74-80</u> **Transient Hotels**

74-80 74-801 Transient Hotels In R10H Districts

In R10H Districts, the City Planning Commission may permit #transient hotels#. Where a #building# in existence on December 15, 1961, is located on a #zoning lot#, a substantial portion of which is located in an R10H District and the remainder in a #Commercial District#, the Commission may also permit the #conversion# of specified #floor area# within such #building# from #residential use# to #transient hotel use# without regard to the #floor area# supplementary #use# or density regulations otherwise applicable in the #Commercial District#. The Commission may also allow any subsequent #conversion# of such specified #floor area# to and from #residential# or #transient hotel use# to occur without further Commission approval, subject to the conditions of the special permit.

safeguards to minimize adverse effects on the character of the surrounding area.

APPENDIX F: Inclusionary Housing Designated Areas

Manhattan, Community District 3

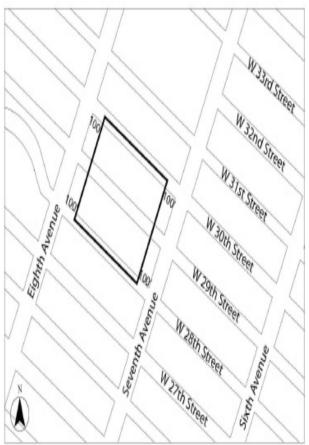
In the R7A, R8A and R9A Districts within the areas shown on the following Map 1:

Map 1 - MAP -

Manhattan, Community District 5

In the M1-6D Districts within the areas shown on the following Map 1:

<u>Map 1</u>



Map_____. Portion of Community District 5, Manhattan

No. 11 15 WILLIAM STREET GARAGE

CD 1 C 110341 ZSM IN THE MATTER OF an application submitted by 15 William (NY) Owner, LLC pursuant to Sections 197-c and 201 of the New York City Charter for the grant of a special permit pursuant to Sections 13-562 and 74-52 of the Zoning Resolution to allow an attended public parking garage with a maximum capacity of 166 spaces on portions of the ground floor, cellar, and sub-cellar of an existing mixed-use building on property located at 15 William Street (Block 25, Lots 27 and 1401-1722), in a C5-5 District, within the Special Lower Manhattan District

Plans for this proposal are on file with the City Planning Commission and may be seen in Room 3N, 22 Reade Street, New York, N.Y. 10007.

BOROUGH OF QUEENS No. 12 ROCKAWAY FIREHOUSE REHAB

CD 14 N 110272 HAQ IN THE MATTER OF submitted by the Department of Housing Preservation and Development (HPD):

- pursuant to Article 16 of the General Municipal 1) Law of New York State for:
 - the designation of property located at 58a. 03 Rockaway Beach Boulevard (Block 15926, Lot 44, p/o Lot 100 and p/o Lot 200) as an Urban Development Action Area;
 - b. and an Urban Development Action Area

FIRE

NOTICE

PLEASE TAKE NOTICE that in accordance with Sections 201 through 204 (inclusive) of the New York State Eminent Domain Procedure Law ("EDPL"), a Public Hearing will be held by the New York City Fire Department, on behalf of the City of New York, in connection with the acquisition of a property (Capital Project F202PENN), located at 265 Pennsylvania Avenue in the Borough of Brooklyn (Community District 5), for its continued use as a Fire Department Emergency Medical Services ("EMS") Station. The time and place of the hearing is as follows:

DATE:	Wednesday, August 10, 2011
TIME:	10:00 A.M.
LOCATION:	EMS Station 39, 265 Pennsylvania
	Avenue, Brooklyn, New York 11207

The purpose of this hearing is to inform the public of the proposed acquisition of this property and to review the public use to be served by the project and its impact on the community and its residents.

The property proposed to be acquired, 265 Pennsylvania Avenue, Brooklyn, New York, is located on the east side of Pennsylvania Avenue between Pitkin and Belmont Avenues. The property consists of Block 3738, Lot 7, as shown on the Tax Map of the City of New York for the Borough of Brooklyn.

The proposed property will be acquired for continued use as a Fire Department ambulance station. The property has been used for an ambulance station since 1987. The ambulance station houses nine (9) ambulance units and twenty-seven $\left(27\right)$ ambulance tours in an approximately 8,250 square foot one-story building, and is staffed by approximately one hundred and twenty-five (125) employees who report over three shifts.

The continued use of this proposed property as an EMS facility is critical to maintaining Fire Department EMS operations in the area. Its location is well-situated to serve the surrounding community. Accordingly, alternative locations were not considered because equally-situated locations were not readily available.

Any person in attendance at this meeting will be given a reasonable opportunity to present oral or written statements, and to submit other documents concerning the proposed acquisition. Each speaker will be allotted a maximum of five (5) minutes. In addition, written statements may be submitted to the Counsel to the Department at the address stated below, provided the comments are received no later than 5:00 P.M. on August 17th, 2011.

New York City Fire Department Bureau of Legal Affairs 9 Metrotech Center, Room 4W-18 Brooklyn, NY 11201-3857 Attention: EMS Station 39 Acquisition

Important note: Property owners who may subsequently wish to challenge condemnation of their property via judicial review may do so only on the basis of issues, facts and objections raised at the **Public Hearing.**

jy18-22

INFORMATION TECHNOLOGY AND TELECOMMUNICATIONS

FRANCHISE ADMINISTRATION PUBLIC HEARINGS

NOTICE OF A FRANCHISE AND CONCESSION REVIEW COMMITTEE (FCRC) PUBLIC HEARING to be held on Monday, August 8, 2011 commencing at 1:00 P.M. at 125 Worth Street, Second Floor Auditorium, in the matter of proposed franchise agreements (the "proposed Franchise Agreements") authorizing Cablevision Systems New York City Corporation to provide cable television services in the Bronx and Brooklyn.

The proposed Franchise Agreements include, but are not limited to, provisions regarding consumer protection, public, educational, and government channels, and an institutional network. The term of the agreements as proposed would run through July 18, 2020.

THE CITY RECORD

<u>74-802</u> In M1-6D Districts

In M1-6D Districts, in areas that have not met the <u>"residential development goal" set forth in paragraph (a) of</u> Section 42-483 (Commercial uses), the City Planning Commission may permit #developments# or #enlargements# of #transient hotels# with greater than 100 sleeping units on #zoning lots# where #residential use# is permitted as-ofright, in accordance with Section 42-481 (Residential use), provided the Commission finds that:

- sufficient development sites are available in the <u>(a)</u> area to meet the residential development goal; or
- <u>(b)</u> a harmonious mix of #residential# and non-#residential uses# has been established in the area, and such #transient hotel# resulting from a #development# or #enlargement# is consistent with such character of the surrounding area.

The Commission may prescribe additional conditions and

Project for such an area; and

pursuant to Section 197-c of the New York City Charter for the disposition of a portion of such property (Block 15926, p/o Lot 100 and p/o Lot 200) to a developer to be selected by HPD;

to facilitate the rehabilitation of an existing two-story building for community facility use and accessory outdoor activity space.

YVETTE V. GRUEL, Calendar Officer City Planning Commission 22 Reade Street, Room 2E New York, New York 10007 Telephone (212) 720-3370

jy14-27

EMPLOYEES' RETIREMENT SYSTEM

■ INVESTMENT MEETING

2)

Please be advised that the next Investment Meeting of the Board of Trustees of the New York City Employees' Retirement System has been scheduled for Tuesday, July 26, 2011 at 9:30 A.M. to be held at the New York City Employees' Retirement System, 335 Adams Street, 22nd Floor, Boardroom, Brooklyn, NY 11201-3751. jy19-25 Copies of the proposed Franchise Agreements are available for public inspection between the hours of 9:30 A.M. and 3:00 P.M., excluding Saturdays, Sundays and holidays, at the New York City Department of Information Technology and Telecommunications (" DoITT"), 2 Metrotech Center, 4th Floor, Brooklyn, New York, 11201, and (in accordance with Section 891.2 (a) of Title 16 of the New York State Codes, Rules and Regulations) at the offices of the City Clerk, 141 Worth Street, New York, New York 10013, commencing July 18, 2011 through August 8, 2011.

Hard copies of one or more of the proposed Franchise Agreements may be obtained at DoITT, 2 Metrotech Center, 4th Floor, Brooklyn, New York 11201, by appointment, at a cost of 0.25 per page. All payments shall be made at the time of pickup by check or money order made out to the New York City Department of Finance. One or more of the proposed Franchise Agreements may also be obtained in PDF form at no cost, by email request. Interested parties should contact Roxanne Chambers by phone at 212-788-6610 or by email at RChambers@doitt.nyc.gov.

NOTE: Individuals requesting sign language interpreters at the public hearing should contact the Mayor's Office of Contract Services, Public Hearings Unit, 253 Broadway, 9th Floor, New York, New York 10007, (212) 788-7490, no later than SEVEN (7) BUSINESS DAYS PRIOR TO THE PUBLIC HEARING. TDD users should call Verizon relay service.

Recordings of the hearing may be cablecast on NYC TV Media Group channels.

jy15-a8

NOTICE OF A FRANCHISE AND CONCESSION REVIEW COMMITTEE (FCRC) PUBLIC HEARING to be held on Monday, August 8, 2011 commencing at 1:00 P.M. at 125 Worth Street, Second Floor Auditorium, in the matter of proposed franchise agreements (the "proposed Franchise Agreements") authorizing Time Warner Entertainment Company, L.P. and Time Warner NY Cable LLC to provide cable television services in Manhattan, Queens, Staten Island and Brooklyn.

The proposed Franchise Agreements include, but are not limited to, provisions regarding consumer protection, public, educational, and government channels, and an institutional network. The term of the agreements as proposed would run through July 18, 2020.

Copies of the proposed Franchise Agreements are available for public inspection between the hours of 9:30 A.M. and 3:00 P.M., excluding Saturdays, Sundays and holidays, at the New York City Department of Information Technology and Telecommunications ("DOITT"), 2 Metrotech Center, 4th Floor, Brooklyn, New York 11201, and (in accordance with Section 891.2 (a) of Title 16 of the New York State Codes, Rules and Regulations) at the offices of the City Clerk, 141 Worth Street, New York, New York 10013, commencing July 18, 2011 through August 8, 2011.

Hard copies of one or more of the proposed Franchise Agreements may be obtained at DoITT, 2 Metrotech Center, 4th Floor, Brooklyn, New York 11201, by appointment, at a cost of \$0.25 per page. All payments shall be made at the time of pickup by check or money order made out to the New York City Department of Finance. One or more of the proposed Franchise Agreements may also be obtained in PDF form at no cost, by email request. Interested parties should contact Roxanne Chambers by phone at 212-788-6610 or by email at RChambers@doitt.nyc.gov.

NOTE: Individuals requesting sign language interpreters at the public hearing should contact the Mayor's Office of Contract Services, Public Hearings Unit, 253 Broadway, 9th Floor, New York, New York 10007, (212) 788-7490, no later than SEVEN (7) BUSINESS DAYS PRIOR TO THE PUBLIC HEARING. TDD users should call Verizon relay service.

Recordings of the hearing may be cablecast on NYC TV Media Group channels.

jy15-a8

LANDMARKS PRESERVATION COMMISSION

PUBLIC HEARINGS

Notice is hereby given that pursuant to the provisions of Title 25, chapter 3 of the Administrative Code of the City of New York (Sections 25-307, 25-308, 25,309, 25-313, 25-318, 25-320) (formerly Chapter 8-A, Sections 207-6.0, 207-7.0, 207-12.0, 207-17.0, and 207-19.0), on Tuesday, **July 26, 2011 at 9:30 A.M.** in the morning of that day, a public hearing will be held in the Conference Room at 1 Centre Street, 9th Floor, Borough of Manhattan with respect to the following properties and then followed by a public meeting. Any person requiring reasonable accommodation in order to participate in the hearing or attend the meeting should call or write the Landmarks Commission no later than five (5) business days before the hearing or meeting.

CERTIFICATE OF APPROPRIATENESS

BOROUGH OF QUEENS 11-6169 -Block 1445, lot 44-34-51 84th Street – Jackson Heights Historic District A neo-Georgian style attached house built in 1927 designed by Robert Tappan. Application is to modify a brick retaining wall installed without Landmark Preservation Commission permits. Community District 5.

CERTIFICATE OF APPROPRIATENESS

BOROUGH OF QUEENS 11-8552 - Block 8058, lot 5-14 Melrose Lane - Douglaston Historic District A Colonial Revival style house built c. 1920. Application is to remodel and enlarge the existing garage. Zoned R1-1. Community District 11. CERTIFICATE OF APPROPRIATENESS BOROUGH OF BROOKLYN 11-5818 - Block 1951, lot 1-85 St. James Place, aka 185 Greene Avenue- Clinton Hill Historic District

An Italianate style brownstone rowhouse, built c. 1868 by William B. Nichols. Application to legalize the installation of an awning, light fixtures, and conduits without Landmarks Preservation Commission permits. Community District 2.

CERTIFICATE OF APPROPRIATENESS

BOROUGH OF BROOKLYN 12-0699 - Block 1918, lot 32-241 Washington Avenue - Clinton Hill Historic District A neo-Grec style rowhouse designed by W.H. Gaylor and built in 1879. Application is to replace the sidewalk. Community District 2.

CERTIFICATE OF APPROPRIATENESS

BOROUGH OF BROOKLYN 12-1357 - Block 251, lot 1-1 Grace Court Alley - Brooklyn Heights Historic District An apartment house built in 1925. Application is to replace windows. Community District 2.

CERTIFICATE OF APPROPRIATENESS

BOROUGH OF BROOKLYN 12-0873 - Block 253, lot 27-6 Grace Court Alley - Brooklyn Heights Historic District A converted brick carriage house built c.1920. Application is to alter openings at the front and rear facades and construct a rooftop bulkhead. Community District 2.

CERTIFICATE OF APPROPRIATENESS

BOROUGH OF BROOKLYN 11-7865 - Block 20, lot 6-25 Jay Street, aka 19-27 Jay Street - DUMBO Historic District

A Renaissance Revival style factory building designed by Flemer & Koehler and built in 1892. Application is to construct a rooftop addition. Zoned MX-2/R-8A. Community District 2.

CERTIFICATE OF APPROPRIATENESS

BOROUGH OF MANHATTAN 12-1781 - Block 1, lot 10-Buildings 96, 146, 147, 148,309, 400, a garage and a pool Governor Island - Governor Island Historic District A wood frame garage constructed mid-20th century; a shop building built in 1986; two one-story brick transformer buildings built in 1934; a ferry waiting room with Colonial style details built in 1917; a vernacular style church built c.1942 and later altered in the 1970s; an open air swimming pool built in the mid-20th century; and a neo-Georgian style barracks administration and training building designed by McKim, Mead and White, and built in 1929-30 with additions built in the 1950s and 1967-68. Application is to demolish six buildings, additions and a pool and install landscaping. Community District 1.

CERTIFICATE OF APPROPRIATENESS

BOROUGH OF MANHATTAN 11-7230 - Block 49, lot 2-111-113 Broadway, aka 2-10 Thames Street and 91-95 Trinity Place- Trinity Building - Individual Landmark A neo-Gothic style commercial skyscraper designed by Francis H. Kimball and built in 1904-07. Application is to install awnings and signage. Community District 1.

CERTIFICATE OF APPROPRIATENESS

BOROUGH OF MANHATTAN 09-4750 - Block 214, lot 6-407-411 Greenwich Street - Tribeca West Historic District A utilitarian store and loft building with Italianate style elements, designed by John M. Forster, and built in 1867. Application is to construct rooftop additions and to install new storefront infill. Zoned M1-5. Community District 1.

CERTIFICATE OF APPROPRIATENESS

BOROUGH OF MANHATTAN 11-9175 - Block 473, lot 14-484 Broadway - SoHo-Cast Iron Historic District A store building built in 1879, designed by J. B. Snook, and altered in 1911. Application is to replace windows. Community District 2.

CERTIFICATE OF APPROPRIATENESS

BOROUGH OF MANHATTAN 11-8232 - Block 488, lot 22-400 West Broadway - SoHo-Cast Iron Historic District Extension

An Italianate style store building, designed by William Jose, and built in 1870-71 and altered in the late 20th century. Application is to construct a new lobby entrance adjacent to the building. Community District 2.

CERTIFICATE OF APPROPRIATENESS

BOROUGH OF MANHATTAN 11-4401 - Block 535, lot 7501-2-6 West 4th Street, aka 693-697 Broadway – NoHo Historic mechanical equipment, and remove tiles from the facade. Community District 2.

CERTIFICATE OF APPROPRIATENESS

BOROUGH OF MANHATTAN 12-0043 - Block 623, lot 22-417 Bleecker Street - Greenwich Village Historic District A hotel built in 1901 and altered in the 1930s. Application is to replace storefronts infill. Community District 2.

CERTIFICATE OF APPROPRIATENESS

BOROUGH OF MANHATTAN 11-8547 - Block 611, lot 69-139 West 10th Street - Greenwich Village Historic District A house designed by Myndert Van Schaick and built in 1834. Application is to legalize the installation of a bracket sign and menu box without Landmarks Preservation Commission permits. Community District 2.

CERTIFICATE OF APPROPRIATENESS

BOROUGH OF MANHATTAN 12-0320 - Block 623, lot 53-277-279 West 11th Street - Greenwich Village Historic District

An apartment building, designed by George F. Pelham and built in 1906. Application is to replace entrance doors. Community District 2.

CERTIFICATE OF APPROPRIATENESS

BOROUGH OF MANHATTAN 12-1302 - Block 593, lot 13-3 Greenwich Avenue - Greenwich Village Historic District A one-story commercial building built in the 20th century. Application is to legalize a wall constructed without Landmarks Preservation Commission permits. Community District 2.

CERTIFICATE OF APPROPRIATENESS

BOROUGH OF MANHATTAN 12-1522 - Block 606, lot 6-22 Greenwich Avenue - Greenwich Village Historic District A building built in 1839 and remodeled after the turn of the century. Application is to reconstruct the primary facade. Community District 2.

CERTIFICATE OF APPROPRIATENESS

BOROUGH OF MANHATTAN 12-0801 - Block 745, lot 61-344 West 22nd Street - Chelsea Historic District A Greek Revival style rowhouse built in 1841. Application is to construct a rear yard addition and reconstruct the rear façade. Zoned R7-B. Community District 4.

CERTIFICATE OF APPROPRIATENESS

BOROUGH OF MANHATTAN 11-9310 - Block 818, lot 37-5 West 16th Street - 5 West 16th Street Building – Individual Landmark

A Greek Revival style rowhouse, constructed c.1846 and altered to accommodate stores at the lower floors in 1894 and 1912, with a penthouse addition constructed in 1918. Application is to construct a barrier free access ramp and alter the storefront. Community District 5.

CERTIFICATE OF APPROPRIATENESS

BOROUGH OF MANHATTAN 12-1704 - Block 1265, lot 7501-600 Fifth Avenue - Manufacturers Hanover Trust Building-Rockefeller Center-Individual Landmark A commercial and office tower designed by Carson & Lundin

and built in 1950-52 as part of the Art Deco style Rockefeller Center complex. Application is to install new storefront infill. Community District 5.

CERTIFICATE OF APPROPRIATENESS

BOROUGH OF MANHATTAN 12-1787 - Block 892, lot 19-135 East 36th Street - Murray Hill Historic District An Italianate style rowhouse designed by Thomas Kilpatrick and built c. 1856. Application is to reconstruct the facades. Community District 6.

CERTIFICATE OF APPROPRIATENESS

BOROUGH OF MANHATTAN 11-9016 - Block 1218, lot 12-163 West 87th Street - Upper West Side/Central Park West Historic District

A Romanesque/Renaissance Revival style rowhouse designed by Gilbert A. Schellenger and built in 1889-1890. Application is to construct rooftop and rear yard additions. Zoned R7-2. Community District 7.

CERTIFICATE OF APPROPRIATENESS

BOROUGH OF MANHATTAN 12-0599 - Block 1202, lot 36-285 Central Park West - Upper West Side/Central Park West Historic District

A Beaux-Arts style apartment building designed by Robert Lyons and built in 1904-05. Application is to install HVAC louvers. Community District 7.

CERTIFICATE OF APPROPRIATENESS

BOROUGH OF STATEN ISLAND 10-8898 - Block 891, lot 205-91 Flagg Court - Ernest Flagg Estate A garage constructed prior to 1909 and altered c.1989. Application is to alter the façade of the garage, and to construct an addition. Zoned R 1-1. Community District 2.

MODIFICATION OF USE AND BULK BOROUGH OF STATEN ISLAND 11-8774 - Block 891, lot 205-91 Flagg Court - Ernest Flagg Estate A garage constructed prior to 1909 and altered c.1989. Application is to request that the Landmarks Preservation Commission issue a report to the City Planning Commission relating to an application for a Modification of Bulk pursuant to Section 74-711 of the Zoning Resolution. Zoned R1-1 Community District 2.

CERTIFICATE OF APPROPRIATENESS BOROUGH OF BROOKLYN 11-8498 - Block 8775, lot 41-1901 Emmons Avenue - F.W.I.L. Lundy Brothers Restaurant-Individual Landmark

A Spanish Colonial Revival style restaurant building designed by Bloch & Hesse and built in 1934. Application is to legalize the installation of mechanical units and a sidewalk without Landmarks Preservation Commission permits, to construct a wall, and install a sidewalk canopy. Community District 15.

District

A Beaux-Arts style store and office building, designed by William C. Frohne and built in 1908. Application is to replace storefront infill and signage. Community District 2.

CERTIFICATE OF APPROPRIATENESS BOROUGH OF MANHATTAN 11-0464 - Block 506, lot 16-30 Charlton Street - Charlton-King- Vandam Historic District

An eclectic Georgian style apartment building built in 1927. Application is to legalize facade alterations, and the installation of windows, light fixtures, and intercom boxes all without Landmarks Preservation Commission permits, and to install through-wall air conditioning units. Community District 2.

CERTIFICATE OF APPROPRIATENESS

BOROUGH OF MANHATTAN 11-6192 - Block 572, lot 68-49 West 8th Street - Greenwich Village Historic District A Greek Revival style rowhouse built in 1845 and altered in the early 20th century to accommodate stores at the first two floors. Application is to install signage. Community District 2.

CERTIFICATE OF APPROPRIATENESS

BOROUGH OF MANHATTAN 12-1018 - Block 617, lot 55-20 7th Avenue - Greenwich Village Historic District A contemporary institutional building designed by Arthur A. Schiller and Albert Ledner and built in 1962-63. Application is to alter the ground floor, install canopies and rooftop

CERTIFICATE OF APPROPRIATENESS BOROUGH OF MANHATTAN 12-0880 - Block 1206, lot 7501-327 Central Park West, aka 2 West 93rd Street - Upper West Side/Central Park West Historic District A neo-Renaissance style apartment building designed by Nathan Korn and built in 1928-29. Application is to establish a Master Plan governing the future installation of windows.

Community District 7.

CERTIFICATE OF APPROPRIATENESS

BOROUGH OF MANHATTAN 10-8578 - Block 1396, lot 63-124 East 62nd Street - Upper East Side Historic District A residence built in 1869-70 and later altered in 1938 by Eldredge Snyder. Application is to legalize the installation of an areaway fence installed without Landmarks Preservation Commission permit(s). Community District 8.

CERTIFICATE OF APPROPRIATENESS

BOROUGH OF MANHATTAN 12-0688 - Block 1383, lot 22-815 Madison Avenue - Upper East Side Historic District A rowhouse built in 1881-82, and re-designed in the neo-Georgian style by Walter B. Chambers in 1926. Application is to replace the storefront infill. Community District 8.

CERTIFICATE OF APPROPRIATENESS

BOROUGH OF MANHATTAN 11-7941 - Block 1384, lot 69-2 East 70th Street - Upper East Side Historic District A neo-Renaissance style apartment house designed by Rosario Candela and built in 1927-28. Application is to replace doors. Community District 8. BOROUGH OF MANHATTAN 11-9057 - Block 1408, lot 25-163 East 73rd Street - 163 East 73rd Street Building -Individual Landmark

A late Romanesque Revival style carriage house designed by Thomas Rae and built in 1896-97. Application is to construct a rooftop addition and reconstruct the rear facade. Zoned R8B. Community District 8.

CERTIFICATE OF APPROPRIATENESS

BOROUGH OF MANHATTAN 12-0252 - Block 1386, lot 1-900 Fifth Avenue - Upper East Side Historic District A modern style apartment building designed by Sylvan Bien and built in 1958. Application is to install a metal and glass canopy. Community District 8.

CERTIFICATE OF APPROPRIATENESS

BOROUGH OF MANHATTAN 11-8566 - Block 1412, lot 164-116 East 78th Street - Upper East Side Historic District A rowhouse built in the 1860s and re-designed in the neo-Georgian style by Rouse & Goldstone in 1909-10. Application is to install new ironwork, alter the penthouse facade and construct new bulkheads, and to demolish the existing rear facade and extension and construct a new rear yard addition. Zoned R8B. Community District 8.

CERTIFICATE OF APPROPRIATENESS

BOROUGH OF MANHATTAN 11-8149 - Block 1383, lot 57-822 Madison Avenue - Upper East Side Historic District A neo-Grec style rowhouse, designed by Charles Buek and built in 1881-82 and altered in the early and mid 20th century. Application is to modify the window openings. Community District 8.

CERTIFICATE OF APPROPRIATENESS

BOROUGH OF MANHATTAN 11-7475 - Block 1388, lot 48-32 East 74th Street - Upper East Side Historic District An International style residence designed by William Lescaze and built in 1934-35. Application is to relocate the entrance infill and construct rooftop and rear yard additions. Zoned R7B. Community District 8.

CERTIFICATE OF APPROPRIATENESS

BOROUGH OF MANHATTAN 10-9363 - Block 2062, lot 145-417 Convent Avenue - Hamilton Heights/ Sugar Hill Historic District

A Classic Revival style rowhouse designed by Henri Fouchaux and built in 1896-97. Application is to legalize the construction of a stair bulkhead without Landmarks Preservation Commission permits. Community District 9.

ADVISORY REPORT

BOROUGH OF MANHATTAN 11-5319 - Block 2878, lot 150-1771 Andrews Avenue South - Messiah Home for Children -Individual Landmark

A Jacobethan Revival style orphanage designed by Charles Brigham and built in 1905-08. Application is to replace windows, install window louvers and install rooftop mechanical equipment. Community District 5.

jy13-26

NOTICE IS HEREBY GIVEN THAT PURSUANT to the provisions of 3020 of the New York City Charter and Chapter 3 of Title 24 of the Administrative Code of the City of New York (Sections 25-303 and 25-313) that on Tuesday, July 26, 2011 at 9:30 AM, at the Landmarks Preservation Commission will conduct a *public hearing* in the Public Meeting Room of the Landmarks Preservation Commission, located at The Municipal Building, 1 Centre Street, 9th Floor North, City of New York with respect to the following proposed Landmarks and Landmark Sites. Any person requiring reasonable accommodation in order to participate in the hearing should call or write the Landmarks Preservation Commission, [Municipal Building, 1 Centre Street, 9th Floor North, New York, NY 10007, (212) 669-7700] no later than five (5) business days before the hearing. There will also be a public meeting on that day

ITEMS TO BE HEARD

PUBLIC HEARING ITEM No. 1

LP-2425

MADISON BELMONT (CHENEY SILK) BUILDING, 181-183 Madison Avenue (aka 31 East 33rd Street; 44-46 East 34th Street), Manhattan [Community District 5]

ITEM TO BE HEARD

PUBLIC HEARING ITEM No. 1

LP-2496

PROPOSED BEDFORD STUYVESANT/EXPANDED STUYVESANT HEIGHTS HISTORIC DISTRICT, Borough of Brooklyn

Boundary Description

The proposed Bedford-Stuyvesant/Expanded Stuyvesant Heights Historic District consists of the property bounded by a line beginning at the intersection of the western curbline of Malcolm X Boulevard and the northern curbline of Chauncey Street, westerly along the northern curbline of Chauncey Street, southerly across Chauncey Street along a line extending northerly from the eastern property line of 82 Chauncey Street, southerly along the eastern property line of 82 Chauncey Street, westerly along the southern property lines of 82 through 78 Chauncey Street and 419 Stuyvesant Avenue, westerly across Stuyvesant Avenue, southerly along the western curbline of Stuyvesant Avenue, northwesterly along the northern curbline of Fulton Street to a point in the middle of the roadbed of Lewis Avenue, northerly along a line extending up the middle of the roadbed of Lewis Avenue to its intersection with a point on a line which continues the northern curbline of Bainbridge Street, westerly along that line and the northern curbline of Bainbridge Street, northerly from the curbline to the western property line of 430 Lewis Avenue (aka 67 Bainbridge Street) through 424 Lewis Avenue, westerly along part of the southern property line of 422 Lewis Avenue, westerly along the southern property lines of 206 through 142-144 Decatur Street (aka 471-477 Marcus Garvey Boulevard), westerly to the eastern curbline of Marcus Garvey Boulevard, northerly along the eastern curbline of Marcus Garvey Boulevard, westerly across Marcus Garvey Boulevard to the southern property line of 140 Decatur Street (aka 464 Marcus Garvey Boulevard), westerly along the southern property lines of 140 Decatur Street (aka 464 Marcus Garvey Boulevard) and 138 Decatur Street, northerly along part of the western property line of 138 Decatur Street, westerly along the southern property lines of 136 through 132 Decatur Street, northerly along part of the western property line of 132 Decatur Street, westerly along the southern property line of 3 Albany Avenue, westerly across Albany Avenue, southerly along the western curbline of Albany Avenue, westerly to the northern building line of 8 Albany Avenue, westerly along the northern building line of 8 Albany Avenue, southerly along part of the eastern property line of 116 Decatur Street, westerly along the southern property lines of 116 through 110 Decatur Street and part of the southern property line of 108 Decatur Street, westerly along the southern property lines of 104 through 88 Decatur Street and 631 Throop Avenue, westerly to the eastern curbline of Throop Avenue, northerly along the eastern curbline of Throop Avenue, westerly across Throop Avenue to the easternmost point of the southern property line of 70-72 Decatur Street (aka 644 Throop Avenue), westerly, northerly, and northwesterly along the southern property line of 70-72 Decatur Street (aka 644 Throop Avenue), northwesterly along the southern property lines of 68 through 52 Decatur Street, southwesterly along part of the eastern property line of 50 Decatur Street (aka 1497 Fulton Street), northwesterly along a line to the southern property line of 44 Decatur Street, northwesterly along the southern property line of 44 Decatur Street, southwesterly along part of the eastern property line of 42 Decatur Street, northwesterly along the southern property lines of 42 and 40 Decatur Street, southwesterly along part of the eastern property line of 38 Decatur Street, northwesterly along the southern property lines of 38 and 36 Decatur Street, northeasterly along the western property line of 36 Decatur Street, northerly across Decatur Street, westerly along the northern curbline of Decatur Street, northerly along the eastern curbline of Tompkins Avenue, westerly to the southern property line of 58-72 MacDonough Street (aka 468-480 Tompkins Avenue), westerly along the southern property line of 58-72 MacDonough Street (aka 469-480 Tompkins Avenue), northerly along the western property line of 58-72 MacDonough Street (aka 469-480 Tompkins Avenue), northerly to the southern curbline of MacDonough Street, terly along the southern curbline of MacDonough Street northerly across MacDonough Street to the western property line of 61-73 MacDonough Street (aka 458-466 Tompkins Avenue), northerly along the western property line of 61-73 MacDonough Street (aka 458-466 Tompkins Avenue), easterly along the northern property line of 61-73 MacDonough Street (aka 458-466 Tompkins Avenue), easterly across Tompkins Avenue, northerly along the eastern curbline of Tompkins Avenue, easterly to the northern property line of 467 Tompkins Avenue, easterly along the northern property line of 467 Tompkins Avenue, easterly to the northern property line of 91-97 MacDonough Street, easterly along the northern property lines of 91-97 through 129 MacDonough Street, southerly along part of the eastern property line of 129 MacDonough Street, easterly along the northern property line of 133 MacDonough Street, northerly along part of the western property line of 137 MacDonough Street, easterly along the northern property line of 137 MacDonough Street. southerly along part of the eastern property line of 137 MacDonough Street, easterly along the northern property line of 141 MacDonough Street (aka 622 Throop Avenue), easterly to a point in the middle of the roadbed of Throop Avenue, northerly along a line extending up the middle of the roadbed of the Throop Avenue to a point in the middle of its intersection with Macon Street, easterly along a line extending down the middle of the roadbed of Macon Street to its intersection with a point on a line which continues the eastern curbline of Throop Avenue, northerly along that line and the eastern curbline of Throop Avenue, easterly to the northern property line of 267 Macon Street (aka 579 Throop

Avenue), easterly along the northern property lines of 267 Macon Street (aka 579 Throop Avenue) through 331 Macon Street and part of the northern property line of 333 Macon Street, northerly along the western property lines of 410 through 404 Marcus Garvey Boulevard (aka 394-400 Halsey Street) to the southern curbline of Halsey Street, easterly along the southern curbline of Halsey Street, southerly along the western curbline of Marcus Garvey Boulevard, easterly across Marcus Garvey Boulevard to the northern property line of 417 Marcus Garvey Boulevard, easterly along the northern property line of 417 Marcus Garvey Boulevard, southerly along part of the eastern property line 417 Marcus Garvey Boulevard, easterly along the northern property lines of 351 through 403 Macon Street, northerly along part of the western property line of 364 Lewis Avenue and the western property lines of 362 through 354-356 Lewis Avenue (aka 468-476 Halsey Street) to the southern curbline of Halsey Street, easterly along the southern curbline of Halsey Street, easterly across Lewis Avenue to its intersection with the eastern curbline of Lewis Avenue, northerly across Halsey Street, northerly along the eastern curbline of Lewis Avenue, easterly to the northern property line of 437 Halsey Street (aka 343-351 Lewis Avenue), easterly along the northern property lines of 437 Halsey Street (aka 343-351 Lewis Avenue) through 503 Halsey Street, northerly along the western property lines of 308 through 302 Stuyvesant Avenue (aka 568 Hancock Street), northerly across Hancock Street, northerly along the western property lines of 300 Stuvvesant Avenue (aka 561 Hancock Street) through 284 Stuyvesant Avenue (aka 624-632 Jefferson Avenue) to the southern curbline of Jefferson Avenue, easterly along the southern curbline of Jefferson Avenue, easterly across Stuyvesant Avenue, easterly along the southern curbline of Jefferson Avenue, southerly to the eastern property line of 273-279 Stuyvesant Avenue (aka 634 Jefferson Avenue), southerly along the eastern property line of 273-279 Stuyvesant Avenue (aka 634 Jefferson Avenue), easterly along part of the northern property line of 281 Stuyvesant Avenue, southerly along the eastern property lines of 281 Stuyvesant Avenue and 575 Hancock Street (aka 285 Stuyvesant Avenue), southerly across Hancock Street, southerly along the eastern property lines of 291 Stuyvesant Avenue (aka 576 Hancock Street) through 297 Stuyvesant Avenue and part of the eastern property line of 299 Stuyvesant Avenue, easterly along the northern property lines of 525 through 533 Halsey Street, southerly along part of the eastern property line of 553 Halsey Street, easterly along the northern property lines of 553A and 555 Halsey Street, northerly along part of the western property line of 557 Halsey Street, easterly along the northern property lines of 557 through 559 Halsey Street, southerly along part of the eastern property lines of 559 Halsey Street, easterly along the northern property lines of 561 through 573 Halsey Street and part of the northern property line of 254 Malcolm X Boulevard, northerly along the western property lines of 248 through 240 Malcolm X Boulevard (aka 654 Hancock Street) to the southern curbline of Hancock Street, easterly along the southern curbline of Hancock Street, and southerly along the western curbline of Malcolm X Boulevard to the point of the beginning.

[Community Board 3]

jy19-a1

PROPERTY DISPOSITION

CITY UNIVERSITY

SOLICITATIONS

Goods **SALE OF 2000 BLUE FORD ECONOLINE CLUB WAGON 15 PASSENGER VAN** – Competitive Sealed Bids – PIN# JJ000711 – DUE 08-03-11 AT 4:00 P.M. – 44,305 miles (Automatic Transmission) fair condition, has some body damage scratches, AM/FM radio, VIN# 1FBSS31L5YHB71017

Use the following address unless otherwise specified in notice, to secure, examine or submit bid/proposal documents, vendor pre-qualification and other forms; specifications/ blueprints; other information; and for opening and reading of bids at date and time specified above. John Jay College, Purchasing Department, 555 West 57th St., Rm. 606, New York, NY 10019. Hazel Stewart (212) 237-8510; Fax: (212) 237-8922; hstewart@jiay.cuny.edu jy19-29

PUBLIC HEARING ITEM No. 2

LP-2526

MADISON BELMONT (CHENEY SILK) BUILDING, FIRST FLOOR INTERIOR, 181-183 Madison Avenue (aka 31 East 33rd Street; 44-46 East 34th Street), Manhattan [Community District 5]

PUBLIC HEARING ITEM No. 3

LP-2495

BARBIZON HOTEL FOR WOMEN, 140 East 63rd Street (aka136-146 East 63rd Street; 813-817 Lexington Avenue), Manhattan: Landmark Site: Borough of Manhattan Tax Map Block 1397, Lots 1501-1588

[Community District 8]

jy11-25

NOTICE IS HEREBY GIVEN THAT PURSUANT to the provisions of 3020 of the New York City Charter and Chapter 3 of Title 24 of the Administrative Code of the City of New York (Sections 25-303 and 25-313) that on **Tuesday, August 2, 2011 at 2:00 P.M.**, at the Landmarks Preservation Commission will conduct a *public hearing* in the Public Meeting Room of the Landmarks Preservation Commission, located at The Municipal Building, 1 Centre Street, 9th Floor North, City of New York with respect to the following proposed Historic District. Any person requiring reasonable

CITYWIDE ADMINISTRATIVE SERVICES

MUNICIPAL SUPPLY SERVICES

SALE BY AUCTION

PUBLIC AUCTION SALE NUMBER 12001-B

NOTICE IS HEREBY GIVEN of a public auction of City fleet vehicles consisting of cars, vans, light duty vehicles, trucks, heavy equipment and miscellaneous automotive equipment to be held on Wednesday, July 20, 2011 (SALE NUMBER 12001-B). Viewing is on auction day only from 8:30 A.M. until 9:00 A.M. The auction begins at 9:00 A.M.

LOCATION: 570 Kent Avenue, Brooklyn, NY (in the Brooklyn Navy Yard between Taylor and Clymer Streets).

A listing of vehicles to be offered for sale in the next auction can be viewed on our web site, on the Friday prior to the sale

date at: http://www.nyc.gov/autoauction or http://www.nyc.gov/autoauctions

Terms and Conditions of Sale can also be viewed at this site.

For further information, please call (718) 417-2155 or (718) 625-1313

SALE BY SEALED BID

SALE OF: 1 LOT OF SALVAGED ARCHITECTURAL ELEMENTS.

S.P.#: 11030

DUE: July 21, 2011

jy7-20

Use the following address unless otherwise specified in vendor pre-qualification and other forms; specifications/ blueprints; other information; and for opening and reading of

bids at date and time specified above. DCAS, Division of Municipal Supply Services, 18th Floor Bid Room, Municipal Building, New York, NY 10007. For sales proposal, contact Gladys Genoves-McCauley (718) 417-2156. j29-jy21

SALE OF: POLICE BOAT AND HOIST, USED.

S.P.#: 11031

DUE: August 2, 2011

Use the following address unless otherwise specified in notice, to secure, examine or submit bid/proposal documents, vendor pre-qualification and other forms; specifications/ blueprints; other information; and for opening and reading of bids at date and time specified above. DCAS, Division of Municipal Supply Services, 18th Floor Bid Room, Municipal Building, New York, NY 10007. For sales proposal contact Gladys Genoves-McCauley (718) 417-2156.

🖝 jy20-a2

POLICE

OWNERS ARE WANTED BY THE PROPERTY CLERK DIVISION OF THE NEW YORK CITY POLICE DEPARTMENT.

The following listed property is in the custody, of the Property Clerk Division without claimants

Recovered, lost, abandoned property, property obtained from prisoners, emotionally disturbed, intoxicated and deceased persons; and property obtained from persons incapable of caring for

themselves. Motor vehicles, boats, bicycles, business machines, cameras, calculating machines, electrical and optical property, furniture, furs, handbags, hardware, jewelry, photographic equipment, radios, robes, sound systems, surgical and musical instruments, tools, uncompared communications conjugates. wearing apparel, communications equipment, computers, and other miscellaneous articles.

INQUIRIES

Inquiries relating to such property should be made in the Borough concerned, at the following office of the **Property Clerk.**

FOR MOTOR VEHICLES

- (All Boroughs): * College Auto Pound, 129-01 31 Avenue, College Point, NY 11354, (718) 445-0100
- Gowanus Auto Pound, 29th Street and 2nd Avenue, Brooklyn, NY 11212, (718) 832-3852
- Erie Basin Auto Pound, 700 Columbia Street, Brooklyn, NY 11231, (718) 246-2029

FOR ALL OTHER PROPERTY

- Manhattan 1 Police Plaza, New York, NY 10038, (212) 374-4925.
- Brooklyn 84th Precinct, 301 Gold Street, Brooklyn, NY 11201, (718) 875-6675. Bronx Property Clerk - 215 East 161 Street,
- Bronx, NY 10451, (718) 590-2806.
- Queens Property Clerk 47-07 Pearson Place, Long Island City, NY 11101, (718) 433-2678. Staten Island Property Clerk 1 Edgewater Plaza, Staten Island, NY 10301, (718) 876-8484.

j1-d31

PROCUREMENT

Use the following address unless otherwise specified in notice, to secure, examine or submit bid/proposal documents, vendor pre-qualification and other forms; specifications/ blueprints; other information; and for opening and reading of bids at date and time specified above. Administration for Children's Services, 150 William Street, 9th Floor, New York, NY 10038. Patricia Chabla (212) 341-3505; Fax: (212) 341-3625; patricia.chabla@dfa.state.ny.us j1-n14

CITYWIDE ADMINISTRATIVE SERVICES

MUNICIPAL SUPPLY SERVICES SOLICITATIONS

Goods

TRUCK, HIGH PRESSURE PUMPER APPARATUS -FDNY - Competitive Sealed Bids - PIN# 8571100449 DUE 08-12-11 AT 10:30 A.M.

Use the following address unless otherwise specified in notice, to secure, examine or submit bid/proposal documents, vendor pre-qualification and other forms; specifications/ blueprints; other information; and for opening and reading of bids at date and time specified above. Department of Citywide Administrative Services, 1 Centre Street, 18th Floor, New York, NY 10007. Anna Wong (212) 669-8610; Fax: (212) 669-7603; dcasdmssbids@dcas.nyc.gov

jv19-20

AWARDS

Goods

PAPER, DUAL PURPOSE, WHITE FOR DCAS CENTRAL STOREHOUSE – Intergovernmental Purchase – PIN# 8571200014 – AMT: \$1,601,827.50 – TO: Graphic Paper New York, 31 Windsor PI., P.O. Box 9024, Central Islip, NY 11722. NYS Contract #PC63219

Suppliers wishing to be considered for a contract with the Office of General Services of New York State are advised to contact the Procurement Services Group, Corning Tower, Room 3711, Empire State Plaza, Albany, NY 12242 or by phone: 518-474-6717.

🖝 jy20

CMBD SERVICES FOR NOC -FDNY – Intergovernmental Purchase – PIN# 8571100798 – AMT: \$102,845.69 – TO: Oracle America Inc., 500 Oracle Parkway, Redwood Shores, CA 94065. NYS Contract #PT63783.

Suppliers wishing to be considered for a contract with the Office of General Services of New York State are advised to contact the Procurement Services Group, Corning Tower Room 3711, Empire State Plaza, Albany, NY 12242 or by phone: 518-474-6717.

🖝 jy20

ENTREES, FRESH AND FROZEN, GP FOR DOC – Competitive Sealed Bids – PIN# 8571100609 – AMT: \$339,050.24 – TO: UFS Industries Incorporated, DBA Sally Sherman Foods, 300 N Macquesten Parkway, Mt. /ernon,

Salry Sherman Foods, 500 N Macquesten Farkway, Mt. Vernon, NY.
ENTREES, FRESH AND FROZEN, GP FOR DOC – Competitive Sealed Bids – PIN# 8571100609 –
AMT: \$1,532,049.60 – TO: Golden Platter Foods Inc., 37 Tompkins Point Road, Newark, NJ 07114.
ENTREES, FRESH AND FROZEN, GP FOR DOC – Competitive Sealed Bids – PIN# 8571100609 –
AMT: \$225,150.00 – TO: Tony's Fish and Seafood Corp., A-1 Hunt's Point Co-op Market, Bronx, NY 10474.
ENTREES, FRESH AND FROZEN, GP FOR DOC – Competitive Sealed Bids – PIN# 8571100609 –
AMT: \$398,341.97 – TO: Robbins Sales Company Inc., P.O. Box 251, Syosset, NY 11791.
ENTREES, FRESH AND FROZEN, GP FOR DOC – Competitive Sealed Bids – PIN# 8571100609 –
AMT: \$173,113.60 – TO: Qualipaq Meats Inc., 1285 Main Street, Swoyersville, PA 18704.
ENTREES, FRESH AND FROZEN, GP FOR DOC – Competitive Sealed Bids – PIN# 8571100609 –

ENTREES, FRESH AND FROZEN, GP FOR DOC – Competitive Sealed Bids – PIN# 8571100609 – AMT: \$16,889.28 – TO: Jamac Frozen Food Corporation, 570 Grand Street, Jersey City, NJ 07302.
 ENTREES, FRESH AND FROZEN, HALAL FOR DOC – Competitive Sealed Bids – PIN# 8571100608 – AMT: \$102,321.96 – TO: Chef's Choice Cash and Carry Food Dist., Inc., 1051 Utica Avenue, Brooklyn, NY 11203.
 ENTREES, FRESH AND FROZEN, HALAL FOR DOC – Competitive Sealed Bids – PIN# 8571100608 – AMT: \$493,886.88 – TO: Jamac Frozen Food Corp., 570 Grand Street, Jersey City, NJ 07302.
 ENTREES, FRESH AND FROZEN, HALAL FOR DOC – Competitive Sealed Bids – PIN# 8571100608 –

Competitive Sealed Bids – PIN# 8571100608 –
 AMT: \$814,287,08 – TO: Golden Platter Foods, Inc., 37 Tompkins Point Road, Newark, NJ 07114.

Administrative Services, Division of Municipal Supply Services, 1 Centre Street, 18th Floor, New York, NY 10007, (212) 669-4207. j5-d31

EQUIPMENT FOR DEPARTMENT OF SANITATION -

In accordance with PPB Rules, Section 2.05(c)(3), an acceptable brands list will be established for the following equipment for the Department of Sanitation:

A. Collection Truck Bodies B. Collection Truck Cab Chassis

C. Major Component Parts (Engine, Transmission, etc.)

Applications for consideration of equipment products for inclusion on the acceptable brands list are available from: Vendor Relations, Department of Citywide Administrative Services, Division of Municipal Supply Services, 1 Centre Street, 18th Floor, New York, NY 10007. (212) 669-8610.

j5-d31

OPEN SPACE FURNITURE SYSTEMS - CITYWIDE – In accordance with PPB Rules, Section 2.05(c)(3), an Acceptable Brands List, #AB-17W-1:99, has been established for open space furniture systems.

Application for consideration of product for inclusion on this acceptable brands list shall be made in writing and addressed to: Vendor Relations, Department of Citywide Administrative Services, Division of Municipal Supply Services, 1 Centre Street, 18th Floor, New York, NY 10007, (212) 669-8610.

j5-d31

DESIGN & CONSTRUCTION

CONTRACT SECTION

SOLICITATIONS

Construction / Construction Services

CONSTRUCTION OF STORM SEWERS AND APPURTENANCES IN 34TH AVENUE, ETC., QUEENS – Competitive Sealed Bids – PIN# 85011B0147 –

DUE 08-16-11 AT 11:00 A.M. – PROJECT NO.: SEQ200473/DDC PIN: 8502011SE0021C Experience Requirements. Apprenticeship participation requirements apply to this contract. Bid documents are available at: http://www.nyc.gov/buildnyc This bid solicitation includes M/WBE participation goal(s) for subcontracted work. For the M/WBE goals, please visit our website at www.nyc.gov/buildnyc see "Bid Opportunities." For more information about M/WBE certification, please call 311 or go to www.nyc.gov/getcertified. Vendor Source ID#: 75442.

Use the following address unless otherwise specified in notice, to secure, examine or submit bid/proposal documents, vendor pre-qualification and other forms; specifications/ blueprints; other information; and for opening and reading of bids at date and time specified above. Bid document deposit -\$35.00 per set. Company check or money order only. No cash accepted. Late bids will not be accepted. Department of Design and Construction, 30-30 Thomson Avenue, 1st Floor, Long Island City, NY

11101. Ben Perrone (718) 391-2614; Fax: (718) 391-2615.

🖝 jy20

ECONOMIC DEVELOPMENT CORPORATION

CONTRACTS

SOLICITATIONS

 $Goods \And Services$

58TH STREET FIREHOUSE DEVELOPMENT RIGHTS **58TH STREET FIREHOUSE DEVELOPMENT RIGHTS** – Request for Proposals – PIN# 2640-0 – DUE 08-03-11 AT 4:00 P.M. – New York City Economic Development Corporation ("NYCEDC"), on behalf of the City of New York (the "City"), is offering to sell approximately 18,650 square feet of development rights (the "Development Rights") associated with a city-owned landmark firehouse currently occupied by FDNY Engine 23 (the "Firehouse") located at 215 West 58th Street, Manhattan (Block 1030, Lot 23) (the "Firehouse Lot"), and/or a fee interest in a volume of airspace above the Firehouse (the "Fee Interest").

The sale of the Development Rights and/or Fee Interest (collectively, the "Asset") will benefit New York City through realized proceeds as well as potential additional tax revenues and job generation associated with new construction generated by the Development Rights transfer.

NYCEDC plans to select a developer on the basis of factors stated in the RFP which include, but are not limited to: respondent team qualifications, economic impact on New York City, and employment impact.

"The City of New York is committed to achieving excellence in the design and construction of its capital program, and building on the tradition of innovation in architecture and engineering that has contributed to the City's prestige as a global destination. The contracting opportunities for construction/construction services and construction-related services that appear in the individual agency listings below reflect that commitment to excellence."

ADMINISTRATION FOR CHILDREN'S SERVICES

SOLICITATIONS

Human / Client Services

NON-SECURE DETENTION GROUP HOMES

Negotiated Acquisition – Judgment required in evaluating proposals - PIN# 06811N0004 - DUE 05-31-13 AT 2:00 P.M. - The Administration for Children's Services, Division of Youth and Family Justice is soliciting applications from organizations interested in operating non-secure detention group homes in New York City. This is an open-ended solicitation; applications will be accepted on a rolling basis until 2:00 P.M. on 5/31/13.

ENTREES, FRESH AND FROZEN, HALAL FOR DOC
 Competitive Sealed Bids – PIN# 8571100608 –
 AMT: \$69,056.00 – TO: Qualipaq Meats, Inc., 1285 Main Street, Swoyersville, PA 18704.

🖝 jy20

VENDOR LISTS

Goods

ACCEPTABLE BRAND LIST – In accordance with PPB Rules, Section 2-05(c)(3), the following is a list of all food for which an Acceptable Brands List has been established

Mix, Biscuit - AB-14-1:92 Mix, Bran Muffin - AB-14-2:91 Mix, Corn Muffin - AB-14-5:91 2. 3. Mix, Corn Mullin - AB-14-5:91 Mix, Pie Crust - AB-14-9:91 Mixes, Cake - AB-14-11:92A Mix, Egg Nog - AB-14-19:93 Canned Beef Stew - AB-14-25:97 Canned Ham Shanks - AB-14-28:91 Canned Corned Beef Hash - AB-14-26:94 Canned Corned Beef Hash - AB-14-26:94 4. 5. 6. 7. 8. 9. 10. Canned Boned Chicken - AB-14-27:91 11. Canned Corned Beef - AB-14-30:91 12. Canned Ham, Cured - AB-14-29:91 Complete Horse Feed Pellets - AB-15-1:92
 Canned Soups - AB-14-10:92D
 Infant Formula, Ready to Feed - AB-16-1:93 16. Spices - AB-14-12:95 17. Soy Sauce - AB-14-03:94 18. Worcestershire Sauce - AB-14-04:94

Application for inclusion on the above enumerated Acceptable Brand Lists for foods shall be made in writing and addressed to: Purchase Director, Food Unit, Department of Citywide

Companies who have been certified with the New York City Department of Small Business Services as Minority and Women Owned Business Enterprises ("M/WBE") are strongly encouraged to apply. To learn more about M/WBE certification and NYCEDC's M/WBE program, please visit www.nycedc.com/opportunitymwd.

Respondents may submit questions and/or request clarifications from NYCEDC no later than 4:00 P.M. on July 27th, 2011. Questions regarding the subject matter of this RFP should be directed to

58thStreetFirehouseRFP @nycedc. com. For all questions that do not pertain to the subject matter of this RFP, please contact NYCEDC's Contracts Hotline at (212) 312-3969. Answers to all questions will be posted by July 29, 2011, to www.nycedc.com/RFP.

The RFP is available for in-person pick-up between 9:30 A.M. and 4:30 P.M., Monday through Friday, from NYCEDC. Please submit three (3) hard copies and one copy on disc in PDF format of your proposal to NYCEDC.

Use the following address unless otherwise specified in notice, to secure, examine or submit bid/proposal documents, vendor pre-qualification and other forms; specifications/ blueprints; other information; and for opening and reading of bids at date and time specified above. Economic Development Corp., 110 William Street, 6th Floor, New York, NY 10038. Maryann Catalano (212) 312-3969;

Fax: (212) 312-3918; 58thStreetFirehouseRFP@nycedc.com

1	67	79
---	----	----

	Use the
FINANCE	notice, vendor bluepri
CONTRACTS	bids at
INTENT TO AWARD	Housin

Services (Other Than Human Services)

OPERATION AND MAINTENANCE OF THE SHERIFF'S INCOME EXECUTION SYSTEM – Negotiated Acquisition – Available only from a single source -PIN# 8362010211641 – DUE 07-25-11 AT 3:30 P.M. – TO: Operation and Maintenance of the Sheriff's Income

Execution System. Bank of New York Mellon, One Wall Street, 19th Floor, New York, NY 10286.

Use the following address unless otherwise specified in notice, to secure, examine or submit bid/proposal documents, vendor pre-qualification and other forms; specifications/ blueprints; other information; and for opening and reading of bids at date and time specified above. Department of Finance, 1 Centre Street, New York, NY 10007. Rob Schaffer (212) 669-4477; Schafferr@finance.nyc.gov

jy18-22

HEALTH AND HOSPITALS CORPORATION

The New York City Health and Hospitals Corporation The New York City Health and Hospitals Corporation is regularly soliciting bids for supplies and equipment at its Central Purchasing Offices, 346 Broadway, New York City, Room 516, for its Hospitals and Diagnostic and Treatment Centers. All interested parties are welcome to review the bids that are posted in Room 516 weekdays between 9:00 a.m. and 4:30 p.m. For information regarding bids and the bidding process, please call (212) 442-4018. j1-d31

SOLICITATIONS

Goods & Services

PREVENITVE MAINTENANCE BOILER SERVICE, NON MEDICAL EQUIPMENT - Competitive Sealed Bids -PIN# 22212002 – DUE 08-08-11 AT 3:00 P.M. – Site visit to take place on 07/27/11 and 07/28/11 at 10:00 A.M. Vendors to meet in the Purchasing Department in Room 2A2 prior to site visit. Request for Bids to be mailed out will not be honored after August 1, 2011.

Use the following address unless otherwise specified in notice, to secure, examine or submit bid/proposal documents, vendor pre-qualification and other forms; specifications/ blueprints; other information; and for opening and reading of bids at date and time specified above. Lincoln Hospital Center, 234 East 149th Street, Bronx, NY

10451. John Dixon (718) 579-5988; Fax: (718) 579-4788; john.dixon@nychhc.org

🖝 jy20

HEALTH AND MENTAL HYGIENE

AGENCY CHIEF CONTRACTING OFFICER SOLICITATIONS

Human / Client Services

NEW YORK/NY III SUPPORTED HOUSING ${\bf CONGREGATE-Competitive\ Sealed\ Proposals-Judgment}$ required in evaluating proposals -

PIN# 81608PO076300R0X00-R - DUE 09-18-12 AT 4:00 P.M. - The Department is issuing a RFP to establish 3,000 units of citywide supportive housing in newly constructed or rehabilitated single-site buildings for various homeless populations pursuant to the New York III Supported Housing agreement. The subject RFP will be open-ended and proposals will be accepted on an on-going basis. The RFP is available on-line at

http://www.nyc.gov/html/doh/html/acco/acco-rfp-nynycongregate-20070117-form.shtml. A pre-proposal conference was held on March 6, 2007 at 2:00 P.M. at 125 Worth Street, 2nd Floor Auditorium, New York, N.Y. Any questions regarding this RFP must be sent in writing in advance to Contracting Officer at the above address or e-mailed to the above address. All proposals must be hand delivered at the Agency Chief Contracting Officer, Gotham Center, CN#30A, 42-09 28th Street, 17th Floor, Queens, NY 11101-4132, no later than September 18, 2012.

ne following address unless otherwise specified in to secure, examine or submit bid/proposal documents, pre-qualification and other forms; specifications/ rints; other information; and for opening and reading of tt date and time specified above. ing Authority, 90 Church Street, 11th Floor, New York, 2007. Gloria Guillo, MPA, CPPO, (212) 306-3121; Fax: (212) 306-5151; gloria.guillo@nycha.nyc.gov

Goods

Use the following address unless otherwise specified in notice, to secure, examine or submit bid/proposal documents, yendor pre-qualification and other forms; specifications/

blueprints; other information; and for opening and reading of

SCO-SILICONE CAULKING SEALANT – Competitive Sealed Bids – SCO# 28563,1 RJ – DUE 07-28-11 AT 10:32 A.M. – Note to Suppliers: This is a RFQ for a 2 year blanket

agreement. The awarded bidder/vendor agrees to have these sealants readily available for delivery within 5 days after receipt of the order on an "as needed" basis during the

duration of the contract period. The quantities provided are estimates based on prior usage and the New York City Housing Authority may order more or less depending on our

Use the following address unless otherwise specified in notice, to secure, examine or submit bid/proposal documents, vendor pre-qualification and other forms; specifications/

blueprints; other information; and for opening and reading of

needs. Prices are firm for the first year and only boxed quantities will be ordered (units of 24 or 12; as packaged).

bids at date and time specified above. Housing Authority, 23-02 49th Avenue, 5th Floor, Long Island City, NY 11101.

bids at date and time specified above.

Housing Authority, 23-02 49th Avenue, 5th Floor Long Island City, NY 11101. Renato Jedreicich (718) 707-5431.

SCO-CERAMIC TILE GROUT, ADHESIVE AND CEMENT – Competitive Sealed Bids – SCO# 28564 RJ – DUE 07-28-11 AT 10:35 A.M.

TELECOMMUNICATION DEVICE FOR THE DEAF (TDD) 🖝 jy20 212-504-4115

🖝 jy20

Use the following address unless otherwise specified in notice, to secure, examine or submit bid/proposal documents, vendor pre-qualification and other forms; specifications/ blueprints; other information; and for opening and reading of bids at date and time specified above. Parks and Recreation, The Arsenal-Central Park, 830 Fifth Avenue, Room 407, New York, NY 10021 Charlotte Hall (212) 360-3407; Fax: (212) 360-3434; charlotte.hall@parks.nyc.gov

DUE 08-29-11 AT 3:00 P.M. - At the Boathouse at Clove

entrance. If you are considering responding to this RFP, please make every effort to attend this recommended site

2011 at 3:00 P.M. We will be meeting at the restauran

Lakes Park, Staten Island. There will be a recommended site visit on Thursday, July 21,

jy7-20

PAYROLL ADMINISTRATION

SOLICITATIONS

Services (Other Than Human Services) NYC EMPLOYEE DIRECT DEPOSIT PROGRAM -Other – PIN# 2012OPARFQ01 – DUE 08-04-11 AT 3:00 P.M. – The NYC Office of Payroll Administration, in collaboration with the Mayor's Office of Operations and the NYC Office of Financial Empowerment (together, "the City"), is requesting Statements of Qualification from financial institutions willing to provide a free checking account to City employees, as well as to other individuals that receive recurring payments from the City, when such employees or other individuals opt to receive direct deposit of their City payment into such checking account.

Three copies of the response to this Request for Statements of Qualification ("RFQ") must be submitted. A response to this RFQ may be submitted electronically (up to a capacity of 10MB) by email to Valerie Himelewski at vhimelewski@payroll.nyc.gov with the subject heading "RFQ may NVC Functure Direct Departie Bargerere". re NYC Employee Direct Deposit Program."

Questions regarding this RFQ may be submitted in writing to Valerie Himelewski at vhimelewski@payroll.nyc.gov with the subject heading noted above by no later than July 22, 2011.

Please note the effect of this RFQ on financial institutions who are currently participating in the original phase of the City's direct deposit program launched in 2004. See the RFQ for further information in CROL.

Use the following address unless otherwise specified in notice, to secure, examine or submit bid/proposal documents, vendor pre-qualification and other forms; specifications/ blueprints; other information; and for opening and reading of bids at date and time specified above. Office of Payroll Admin., 1 Centre Street, Room 200N, New York, NY 10007. Valerie Himelewski (212) 669-3455; Fax: (212) 669-4626; vhimelewski@payroll.nyc.gov

				Q
JУ	Ľ	4-	a	J

SCHOOL CONSTRUCTION AUTHORITY

CONTRACT ADMINISTRATION SOLICITATIONS

 $Construction\,/\,Construction\,\,Services$

NEW SCHOOL – Competitive Sealed Bids – PIN# SCA12-010634-1 – DUE 08-24-11 AT 3:00 P.M. – PS 287 (Queens). Project Range: \$34,870,000.00 to \$36,710,000.00. Non-refundable bid document charge:

\$250.00Limited list, Bids will only be accepted from the following Construction Managers/Prime General Contractors (See Attached List):

Andron Construction Corp.; Arnell Construction Corp.; Citnalta Construction Corp.; E.W. Howell Co., LLC; Hunter Roberts Construction Group; Iannelli Construction Co., Inc.; J. Kokolakis Contracting, Inc.; J. Petrocelli Construction, Inc.; Leon D. DeMatteis Construction Corp.; Morgan Construction Ent. Inc.; Pavarini McGovern; Petracca and Sons, Inc.; Plaza Construction Corp.; Skanska USA Building, Inc.; T.A. Ahern Contractors Corp.; Turner Construction Co.; VRH Construction Corp.

Use the following address unless otherwise specified in notice, to secure, examine or submit bid/proposal documents, vendor pre-qualification and other forms; specifications/ blueprints; other information; and for opening and reading of bids at date and time specified above. School Construction Authority, 30-30 Thomson Avenue, Long Island City, NY 11101. Kevantae Idlett (718) 472-8360; kidlett@nycsca.org

🖝 jy20

HUMAN RESOURCES ADMINISTRATION

Renato Jedreicich (718) 707-5431.

CONTRACT MANAGEMENT

AWARDS

CONTRACTS

■ SOLICITATIONS

PURCHASING

SOLICITATIONS

Services (Other Than Human Services) ONLINE POLICIES AND PROCEDURES TRAINING IN HRA – Intergovernmental Purchase – Judgment required in evaluating proposals - PIN# 069113103036 – AMT: \$316,680.00 – TO: Cenosystems Inc., P.O. Box 311306, Jamaica, NY 11431. The contract term shall be from 1/1/11 -12/31/13 and the E-PIN number is 0961100053001.

🖝 jy20

Goods & Services

INSTALLATION, OPERATION AND MAINTENANCE **OF LICENSED BEVERAGE MACHINES** – Competitive Sealed Bids – PIN# 069-10-110-0011 – DUE 08-05-11 AT 3:00 P.M. – Pursuant to Section 1-12 of the NYC Concession Rules this procurement is being processed as a concession. A nonmandatory pre-bid conference will be held on Tuesday, July 26, 2011 at 2:00 P.M., at 180 Water Street, 7th Floor Conference Room, New York, NY 10038.

Use the following address unless otherwise specified in notice, to secure, examine or submit bid/proposal documents, vendor pre-qualification and other forms; specifications/ blueprints; other information; and for opening and reading of bids at date and time specified above. Human Resources Administration, 180 Water Street, 14th Floor, New York, NY 10038. Donna Wilson (212) 331-4843; Fax: (212) 331-3457; wilsond@hra.nyc.gov

jy12-25

PARKS AND RECREATION

■ SOLICITATIONS

Goods & Services YARDI ENTERPRISE LICENSE AND ONGOING **SUPPORT** – Sole Source – Available only from a single source - PIN# 56563846 – DUE 07-22-11 AT 12:00 P.M. Department of Parks and Recreation intends to enter into a Sole Source negotiation with the Yardi Systems Inc. Yardi Systems Inc., provides Parks and Recreation with Yardi Enterprise Software. Yardi Enterprise Software is a proprietary software. Yardi Enterprise Software intended purpose is to track concessionaire information and record the payment of fees for Parks and Recreation. Maintenance and support is also provided. Any firm that would like to express their interest in providing services for similar projects in the future may do so by joining the city bidders list by filling out the NYC-FMS vendors enrollment application available online at www.nyc.gov/selltonyc, and in hard copy by calling the vendor Enrollment Center (212) 857-1680.

As a minimum qualification requirement for (1) the serious and persistent mentally ill populations, the proposer must be incorporated as a not-for-profit organization, and (2) for the young adult populations, the proposer must document site control and identify the source of the capital funding and being used to construct or renovate the building.

Use the following address unless otherwise specified in notice, to secure, examine or submit bid/proposal documents, vendor pre-qualification and other forms; specifications/ blueprints; other information; and for opening and reading of Had bids at date and time specified above. Health and Mental Hygiene, ACCO, Gotham Center, CN#30A, 42-09 28th Street, 17th Floor, Queens, NY 11101-4132. Huguette Beauport (347) 396-6633; hbeaupor@health.nyc.gov

a6-s17

HOUSING AUTHORITY

SOLICITATIONS

Construction / Construction Services

REQUIREMENT CONTRACT FOR LOCAL LAW 11 EXTERIOR BRICKWORK AT VARIOUS DEVELOPMENTS (CITYWIDE) - Competitive Sealed Bids – PIN# BW1114564 – DUE 08-10-11 AT 10:00 A.M. – Bid documents are available Monday through Friday, 9:00 A.M. to 4:00 P.M., for a \$25.00 fee in the form of a money order or certified check made payable to NYCHA.

Use the following address unless otherwise specified in notice, to secure, examine or submit bid/proposal documents, vendor pre-qualification and other forms; specifications/ blueprints; other information; and for opening and reading of bids at date and time specified above. Parks and Recreation, 24 W. 61 St., 4th Fl., NY, NY 10023. Dorothea Clinton (212) 830-7934; Fax: (917) 849-6666; Dorothea.Clinton@parks.nyc.gov

jy18-21

REVENUE AND CONCESSIONS

■ SOLICITATIONS

Services (Other Than Human Services)

RENOVATION, OPERATION AND MAINTENANCE OF A RESTAURANT, SNACK BAR, AND BOAT RENTAL Competitive Sealed Proposals – Judgment required in evaluating proposals - PIN# R5-R, SB, BT-2011 –

Construction Related Services

WATER PENETRATION - Competitive Sealed Bids -PIN# SCA12-13823D-1 - DUE 08-08-11 AT 11:30 A.M. -NYC School Construction Authority, Plans Room Window, Room #1046, 30-30 Thomson Avenue, 1st Floor, Long Island City, New York 11101. Non-refundable bid document charge: \$100.00, certified check or money order only. Make payable to the New York City School Construction Authority. Bidders must be pre-qualified by the SCA.

Use the following address unless otherwise specified in notice, to secure, examine or submit bid/proposal documents, vendor pre-qualification and other forms; specifications/ blueprints; other information; and for opening and reading of

bids at date and time specified above. School Construction Authority, 30-30 Thomson Avenue, Long Island City, NY 11101. Stacia Edwards (718) 752-5849; sedwards@nycsca.org

🖝 jy20

🖝 jy20

CONTRACT SERVICES

■ SOLICITATIONS

 $Construction\,/\,Construction\,\,Services$

INTERIOR AND EXTERIOR RENOVATIONS -Competitive Sealed Bids – PIN# SCA12-010633-1 – DUE 08-16-11 AT 3:00 P.M. – Richmond Hill HS (Annex). Project Range \$11,690,000.00 to \$12,310,000.00. Non-refundable document fee \$250.00. Limited list bids will ONLY be accepted from the following Construction Manager/Prime General Contractors:

Andron Construction Corp., Iannelli Construction Co., Inc.; Arnell Construction Corp.; Henegan Construction Co., Inc.; Manhattan Business Interiors, Inc.; Morgan Construction Enterprises, Inc.; Plaza Construction Corporation; Triton Construction Company, LLC; VRH Construction Corp. Make check payable to the New York City School Construction Authority. Bidders must be pre-qualified at the time of the bid opening by the SCA.

Use the following address unless otherwise specified in notice, to secure, examine or submit bid/proposal documents, vendor pre-qualification and other forms; specifications/ blueprints; other information; and for opening and reading of bids at date and time specified above. School Construction Authority, 30-30 Thomson Avenue, First Floor, Long Island City, NY 11101. Ricardo Forde (718) 752-5288; Fax: (718) 472-0477; rforde@nycsca.org

🖝 jy20

SPECIAL MATERIALS

CITY PLANNING COMMISSION

NOTICE

REVISED NEGATIVE DECLARATION Supersedes Negative Declaration Issued February 28, 2011

July 11, 2011

Project Identification CEQR No.11DCP080Q ULURP Nos. 110207ZMQ, N110208ZRQ, N110209ZRQ SEQRA Classification: Type 1

Lead Agency **City Planning Commission** 22 Reade Street New York, NY 10007 Contact: Celeste Evans (212) 720-3321

Name, Description, and Location of Proposal:

Sunnyside Woodside Rezoning

This Revised Negative Declaration supersedes the Negative Declaration issued on February 28, 2011. This Revised Negative Declaration reflects the Zoning Map Amendment (C110207 ZMQ) and Inclusionary Housing Text Amendment (N110208ZRQ) modifications filed by the City Council on July 6th, 2011 subsequent to the issuance of the previous Negative Declaration.

The City Council modification to the proposal replaces the R7X and C4-5 districts with R7A and C4-4A districts. The modifications reduce the proposed residential densities from 5.0 FAR to 4.6 FAR. Consequently, this would eliminate two previously identified development sites, which reduces the number of dwelling units projected as a result of the rezoning by 32 units. This Revised Negative Declaration considers the effects of the modifications made by the City Council.

The New York City Department of City Planning (DCP) is proposing zoning map and text amendments (collectively referred to as the "proposed actions") affecting all or portions of approximately 130 blocks and 2,800 lots, roughly bounded by the Sunnyside Rail Yard, 37th Avenue, the Brooklyn-Queens Expressway, the NY Connecting Railroad, 72nd Street, Woodside, Roosevelt and 48th Avenues, and 39th Street in the Sunnyside Woodside neighborhood of Queens, Community District 2.

The proposed actions include four components:

- 1. A Zoning Map amendment to change all or portions of approximately 130 blocks currently zoned R4, R5, R6, R7-1, C4-2, C8-1 and M1-1 to R4, R4-1, R5B, R5D, R6A, R7A, C4-4A to reinforce established development patterns. This action would result in a modest increase in residential and commercial density
- 2. A Zoning Map amendment to update commercial overlay districts in the rezoning area by reducing overlay depth or eliminating overlays where only residential uses exist and establishing new C1-3 and C1-4 overlay districts to reflect existing

public transportation. An Inclusionary Housing program would be applied to the proposed R7A and C4-4A district to provide incentives for the construction or preservation of affordable housing

- The lower-scale residential land use patterns found in certain sections of the Sunnyside Gardens Special Planned Community Preservation District in Sunnyside would be more closely reflected by rezoning two areas that are currently zoned R7-1 and M1-1 to R4.
- . The modifications to the commercial overlay districts are intended to prevent encroachment of commercial uses on residential blocks, make parking requirements more appropriate, and create new districts that would reflect existing commercial uses and provide new business location opportunities.
- The proposed text amendments for small sidewalk cafés would support the location of such uses along Queens Boulevard were they are currently restricted; and Skillman Avenue, where currently all cafés, including those that are enclosed, are allowed.

Zoning updates for Sunnyside and Woodside would provide opportunities to channel new growth to appropriate locations near wide streets and transit, while more closely reflecting established built contexts and land use patterns that define portions of these neighborhoods. This rezoning effort would complement contextual zoning changes adopted in 2006 as part of the Maspeth-Woodside rezoning and the revised zoning regulations that were updated in 2009 for the Special Planned Community Preservation District that regulate development in Sunnyside Gardens. The related zoning text amendment would extend the existing inclusionary housing district on Queens Boulevard, established as part of the Maspeth-Woodside rezoning, west into Sunnyside and would also allow for only small sidewalk cafés operating along portions of Queens Boulevard and Skillman Avenue

In order to assess the impacts associated with the proposed actions, a Reasonable Worst Case Development Scenario was established. In total, under the council modifications, 9 projected development sites, considered most likely to be developed in the future with the proposed actions, were identified. As a result of the proposed actions, it is anticipated that new development on those sites would consist of 380 residential units, including 64 affordable units under the Inclusionary Housing program, and 89,125 gross sf of commercial space. Under the no-action scenario, it is anticipated that those sites would contain 86,245 gross sf of commercial space and 161 residential units. The projected incremental change on those sites include 219 dwelling units, of which 64 would be affordable pursuant to the Inclusionary Housing Program, a 2,880 square feet increase in the total amount of commercial space and a net reduction of 7,065 square feet of community facility space. In addition, a total of 23 potential development sites were identified; these sites are considered less likely to be developed in the future with the proposed actions. The affected area is currently zoned for R4, R5, R6, R7-1, C4-2, C8-1 and M1-1. The build year is 2020.

The reduction in density, as noted above results in the removal of two development sites previously analyzed in the EAS dated February 24, 2010 - one projected site, Site 8, and one potential site, Site K. With the removal of the projected site, the total number of residential units projected in the area decreases from 249 to 219 units. Consequently, the (E) designations for air and noise for those sites are no longer needed, and not included in the modified proposal. Additionally, the building heights on Sites 5 and 9 will be reduced from 125 feet to 80 feet. The height reduction on Sites 5 and 9 do not affect the applicability of the (E) designations previously identified for those sites. This Revised Negative Declaration has been updated to reflect the removal of two of the previously identified (E) designations.

To avoid the potential for significant adverse air quality, noise and hazardous materials, an (E) designation (E-272) has been incorporated into the proposed actions, as described below.

The (E) designation requirements related to air quality would apply to the following development sites:

Projected Development Sites:

Block 189, Lot 5 (Projected Development Site 2) Block 193, Lot 25 (Projected Development Site 3) Block 188, Lot 43 (Projected Development Site 4) Block 168, Lot 26 (Projected Development Site 6) Block 157, Lot 28 (Projected Development Site 7) Block 175, Lot 12 (Projected Development Site 10)

Potential Development Sites:

significant adverse air quality impacts.

Block 188, Lot 43 (Projected Development Site 4): Any new residential and/or commercial development on the abovereferenced properties must ensure that the heating, ventilating and air conditioning stack(s) are located at least 18 feet for oil No.4/2 from the lot line facing 41st Street for fuel oil or use natural gas as the type of fuel for space heating and hot water (HVAC) systems, to avoid any potential significant adverse air quality impacts.

Block 168, Lot 26 (Projected Development Site 6): Any new residential and/or commercial development on the abovereferenced properties must ensure that the heating, ventilating and air conditioning $\ensuremath{\mathsf{stack}}(s)$ are located at least 16 feet for oil No.4/2 from the lot line facing 44th Street for fuel oil or use natural gas as the type of fuel for space heating and hot water (HVAC) systems, to avoid any potential significant adverse air quality impacts.

Block 157, Lot 28 (Projected Development Site 7): Any new residential and/or commercial development on the abovereferenced properties must ensure that the heating, ventilating and air conditioning $\ensuremath{\mathsf{stack}}(s)$ are located at least 16 feet for oil No.4/2 from the lot line facing 44th Street for fuel oil or use natural gas as the type of fuel for space heating and hot water (HVAC) systems, to avoid any potential significant adverse air quality impacts.

Block 175, Lot 12 (Projected Development Site 10): Any new residential and/or commercial development on the abovereferenced properties must ensure that the heating, ventilating and air conditioning stack(s) are located at least 13 feet for oil No.4/2 from the lot line facing 42nd Street for fuel oil or use natural gas as the type of fuel for space heating and hot water (HVAC) systems, to avoid any potential significant adverse air quality impacts.

Block 189, Lot 45 (Potential Development Site E): Any new residential and/or commercial development on the abovereferenced properties must ensure that the heating, ventilating and air conditioning stack(s) are located at least 17 feet for oil No.4/2 from the lot line facing 40th Street for fuel oil or use natural gas as the type of fuel for space heating and hot water (HVAC) systems, to avoid any potential significant adverse air quality impacts.

Block 193, Lots 30 (Potential Development Site F): Any new residential and/or commercial development on the abovereferenced properties must ensure that the heating, ventilating and air conditioning stack(s) are located at least 15 feet for oil No.4/2 from the lot line facing 40th Street for fuel oil or use natural gas as the type of fuel for space heating and hot water (HVAC) systems, to avoid any potential significant adverse air quality impacts.

Block 188, Lot 5 (Potential Development Site G): Any new residential and/or commercial development on the abovereferenced properties must ensure that the heating, ventilating and air conditioning $\ensuremath{\mathsf{stack}}(s)$ are located at least 15 feet for oil No.4/2 from the lot line facing 42nd Street for fuel oil or use natural gas as the type of fuel for space heating and hot water (HVAC) systems, to avoid any potential significant adverse air quality impacts.

Block 163, Lot 37 (Potential Development Site H): Any new residential and/or commercial development on the abovereferenced properties must ensure that the heating, ventilating and air conditioning stack(s) are located at least $25~{\rm feet}$ for oil No.4/2 from the lot line facing 42nd Street and at least 22 feet from the lot line facing 43rd Avenue for fuel oil or use natural gas as the type of fuel for space heating and hot water (HVAC) systems, to avoid any potential significant adverse air quality impacts.

Block 168, Lot 31 (Potential Development Site J): Any new residential and/or commercial development on the abovereferenced properties must ensure that the heating, ventilating and air conditioning stack(s) are located at least 17 feet for oil No.4/2 from the lot line facing 43rd Street and at least 14 feet from the lot line facing $\,47\mathrm{th}$ Avenue for fuel oil or use natural gas as the type of fuel for space heating and hot water (HVAC) systems, to avoid any potential significant adverse air quality impacts.

Block 160, Lot 5 (Potential Development Site L): Any new residential and/or commercial development on the abovereferenced properties must ensure that the heating, ventilating and air conditioning stack(s) are located at least 21 feet for oil No.4/2 from the lot line facing 43rd Avenue for fuel oil or use natural gas as the type of fuel for space heating and hot water (HVAC) systems, to avoid any potential significant adverse air quality impacts

commercial use patterns.

- A text amendment to Appendix F of the NYC 3. Zoning Resolution (ZR) to make the Inclusionary Housing Program applicable in R7A and C4-4A districts proposed to be mapped on Queens Boulevard.
- A text amendment to ZR Sections 14-41 and 14-43 $\,$ 4. of the NYC Zoning Resolution $\left(ZR\right)$ to make small sidewalk cafes permissible on Queens Boulevard and allow only small sidewalk cafés on Skillman Avenue.

It is the objective of the proposed actions to:

- Address concerns about recent development through the use of newer contextual zoning districts to more closely reflect residential building types and development patterns that characterize the neighborhood on a block-by-block basis. The proposed contextual zoning is intended to preserve the scale and character of Sunnyside and Woodside's blocks and ensure that future residential development would be more consistent with the surrounding neighborhood's building patterns.
 - Provides opportunities for moderate growth. The proposed R7A and C4-4A districts would support new mixed-use, moderate-density developments along Queens Boulevard. Queens Boulevard is a wide street, functioning as one of the neighborhood's primary commercial corridors, and is well served by
- Block 189, Lot 45 (Potential Development Site E) Block 193, Lots 30 (Potential Development Site F Block 188, Lot 5 (Potential Development Site G) Block 163, Lot 37 (Potential Development Site H) Block 168, Lot 31 (Potential Development Site J) Block 160, Lot 5 (Potential Development Site L) Block 141, Lot 10 (Potential Development Site M) Block 152, Lot 5 (Potential Development Site N): Block 152, Lot 1 (Potential Development Site O) Block 140, Lot 47 (Potential Development Site P) Block 196, Lot 1 (Potential Development Site R) Block 196, Lot 42 (Potential Development Site S) Block 175, Lot 7 (Potential Development Site U)

The E designation text related to air quality is as follows:

Block 189, Lot 5 (Projected Development Site 2): Any

new residential and/or commercial development on the abovereferenced properties must ensure that the heating, ventilating and air conditioning stack(s) are located at least 15 feet for oil No.4/2 from the lot line facing 41st Street for fuel oil or use natural gas as the type of fuel for space heating and hot water (HVAC) systems, to avoid any potential significant adverse air quality impacts.

Block 193, Lot 25 (Projected Development Site 3): Any new residential and/or commercial development on the abovereferenced properties must ensure that the heating, ventilating and air conditioning stack(s) are located at least 15 feet for oil No.4/2 from the lot line facing 41st Street for fuel oil or use natural gas as the type of fuel for space heating and hot water (HVAC) systems, to avoid any potential

Block 141, Lot 10 (Potential Development Site M): Any

new residential and/or commercial development on the abovereferenced properties must ensure that the heating, ventilating and air conditioning $\ensuremath{\mathsf{stack}}(s)$ are located at least 15 feet for oil No.4/2 from the lot line facing 43rd Avenue for fuel oil or use natural gas as the type of fuel for space heating and hot water (HVAC) systems, to avoid any potential significant adverse air quality impacts.

Block 152, Lot 5 (Potential Development Site N): Any

new residential and/or commercial development on the abovereferenced properties must ensure that the heating, ventilating and air conditioning $\ensuremath{\mathsf{stack}}(s)$ are located at least 14 feet for oil No.4/2 from the lot line facing 47th Street for fuel oil or use natural gas as the type of fuel for space heating and hot water (HVAC) systems, to avoid any potential significant adverse air quality impacts.

Block 152, Lot 1 (Potential Development Site O): Any

new residential and/or commercial development on the abovereferenced properties must ensure that the heating, ventilating and air conditioning $\ensuremath{\mathsf{stack}}(s)$ are located at least 17 feet for oil No.4/2 from the lot line facing 46th Street for fuel oil or use natural gas as the type of fuel for space heating and hot water (HVAC) systems, to avoid any potential significant adverse air quality impacts.

Block 140, Lot 47 (Potential Development Site P): Any new residential and/or commercial development on the abovereferenced properties must ensure that the heating,

ventilating and air conditioning stack(s) are located at least 17 feet for oil No.4/2 from the lot line facing 43rd Avenue for fuel oil or use natural gas as the type of fuel for space heating and hot water (HVAC) systems, to avoid any potential significant adverse air quality impacts.

Block 196, Lot 1 (Potential Development Site R): Any new residential and/or commercial development on the abovereferenced properties must ensure that the heating, ventilating and air conditioning stack(s) are located at least 12 feet for oil No.4/2 from the lot line facing 47th Avenue for fuel oil or use natural gas as the type of fuel for space heating and hot water (HVAC) systems, to avoid any potential significant adverse air quality impacts.

Block 196, Lot 42 (Potential Development Site S): Any new residential and/or commercial development on the above referenced properties must ensure that the heating, ventilating and air conditioning stack(s) are located at least 17 feet for oil No.4/2 from the lot line facing 41st Street and at least 16 feet from the lot line facing 47th Avenue for fuel oil or use natural gas as the type of fuel for space heating and hot water (HVAC) systems, to avoid any potential significant adverse air quality impacts.

Block 175, Lot 7 (Potential Development Site U): Any

new residential and/or commercial development on the abovereferenced properties must ensure that the heating, ventilating and air conditioning stack(s) are located at least 11 feet for oil No.4/2 from the lot line facing 43rd Street for fuel oil or use natural gas as the type of fuel for space heating and hot water (HVAC) systems, to avoid any potential significant adverse air quality impacts.

The (E) designation requirements related to noise would apply to the following development sites:

Projected Development Sites:

Block 191, Lot 44 (Projected Development Site 1) Block 189, Lot 5 (Projected Development Site 2) Block 193, Lot 25 (Projected Development Site 3) Block 175, Lot 12 (Projected Development Site 10) Block 2281, Lot 25 (Projected Development Site 9)

Potential Development Sites:

Block 195, Lot 29 (Potential Development Site B)
Block 190, Lot 5 (Potential Development Site C)
Block 190, Lot 44 (Potential Development Site D)
Block 189, Lot 45 (Potential Development Site E)
Block 193, Lot 30 (Potential Development Site F)
Block 162, Lot 47 (Potential Development Site I)
Block 152, Lot 5 (Potential Development Site N)
Block 196, Lot 1 (Potential Development Site R)
Block 196, Lot 42 (Potential Development Site S)
Block 197, Lot 1 (Potential Development Site T)
Block 175, Lot 7 (Potential Development Site U)
Block 173, Lot 1 (Potential Development Site V)
Block 172, Lot 1 (Potential Development Site W)
Block 129, Lot 67 (Potential Development Site X)
Block 138, Lot 25 (Potential Development Site Q)

The (E) designation text related to noise is as follows:

Projected Development Sites:

Block 191, Lot 44 (Projected Development Site 1) To ensure an acceptable interior noise environment, future residential/commercial uses must provide a closed window condition with a minimum of 31 dBA window/wall attenuation on all facades to maintain an interior noise level of 45 dBA. To maintain a closed-window condition, an alternate means of ventilation must also be provided. Alternate means of ventilation includes, but is not limited to, central air conditioning.

Block 189, Lot 5 (Projected Development Site 2)

To ensure an acceptable interior noise environment, future residential/commercial uses must provide a closed window condition with a minimum of 31 dBA window/wall attenuation on all facades to maintain an interior noise level of 45 dBA. To maintain a closed-window condition, an alternate means of ventilation must also be provided. Alternate means of ventilation includes, but is not limited to, central air conditioning.

Block 193, Lot 25 (Projected Development Site 3)

To ensure an acceptable interior noise environment, future residential/commercial uses must provide a closed window condition with a minimum of 31 dBA window/wall attenuation on all facades to maintain an interior noise level of 45 dBA. To maintain a closed-window condition, an alternate means of ventilation must also be provided. Alternate means of ventilation includes, but is not limited to, central air conditioning.

To ensure an acceptable interior noise environment, future residential/commercial uses must provide a closed window condition with a minimum of 31 dBA window/wall attenuation on all facades to maintain an interior noise level of 45 dBA. To maintain a closed-window condition, an alternate means of ventilation must also be provided. Alternate means of ventilation includes, but is not limited to, central air conditioning

Block 190, Lot 44 (Potential Development Site D)

To ensure an acceptable interior noise environment, future residential/commercial uses must provide a closed window condition with a minimum of 31 dBA window/wall attenuation on all facades to maintain an interior noise level of 45 dBA. To maintain a closed-window condition, an alternate means of ventilation must also be provided. Alternate means of ventilation includes, but is not limited to, central air conditioning

<u>Block 189, Lot 45 (Potential Development Site E)</u>

To ensure an acceptable interior noise environment, future residential/commercial uses must provide a closed window condition with a minimum of 31 dBA window/wall attenuation on all facades to maintain an interior noise level of 45 dBA. To maintain a closed-window condition, an alternate means of ventilation must also be provided. Alternate means of ventilation includes, but is not limited to, central air conditioning

Block 193, Lot 30 (Potential Development Site F)

To ensure an acceptable interior noise environment, future residential/commercial uses must provide a closed window condition with a minimum of 31 dBA window/wall attenuation on all facades to maintain an interior noise level of 45 dBA. To maintain a closed-window condition, an alternate means of ventilation must also be provided. Alternate means of ventilation includes, but is not limited to, central air conditioning

Block 162, Lot 47 (Potential Development Site I)

To ensure an acceptable interior noise environment, future residential/commercial uses must provide a closed window condition with a minimum of 31 dBA window/wall attenuation on all facades to maintain an interior noise level of 45 dBA. To maintain a closed-window condition, an alternate means of ventilation must also be provided. Alternate means of ventilation includes, but is not limited to, central air conditioning

Block 152, Lot 5 (Potential Development Site N)

To ensure an acceptable interior noise environment, future residential/commercial uses must provide a closed window condition with a minimum of 31 dBA window/wall attenuation on all facades to maintain an interior noise level of 45 dBA. To maintain a closed-window condition, an alternate means of ventilation must also be provided. Alternate means of ventilation includes, but is not limited to, central air conditioning

Block 196, Lot 1 (Potential Development Site R)

To ensure an acceptable interior noise environment, future residential/commercial uses must provide a closed window condition with a minimum of 31 dBA window/wall attenuation on all facades to maintain an interior noise level of 45 dBA. To maintain a closed-window condition, an alternate means of ventilation must also be provided. Alternate means of ventilation includes, but is not limited to, central air conditioning

Block 196, Lot 42 (Potential Development Site S)

To ensure an acceptable interior noise environment, future residential/commercial uses must provide a closed window condition with a minimum of 31 dBA window/wall attenuation on all facades to maintain an interior noise level of 45 dBA. To maintain a closed-window condition, an alternate means of ventilation must also be provided. Alternate means of ventilation includes, but is not limited to, central air conditioning

Block 197, Lot 1 (Potential Development Site T)

To ensure an acceptable interior noise environment, future residential/commercial uses must provide a closed window condition with a minimum of 31 dBA window/wall attenuation on all facades to maintain an interior noise level of 45 dBA. To maintain a closed-window condition, an alternate means of ventilation must also be provided. Alternate means of ventilation includes, but is not limited to, central air conditioning

Block 175, Lot 7 (Potential Development Site U)

To ensure an acceptable interior noise environment, future residential/commercial uses must provide a closed window all facades to maintain an interior noise level of 45 dBA. To maintain a closed-window condition, an alternate means of ventilation must also be provided. Alternate means of ventilation includes, but is not limited to, central air conditioning

maintain a closed-window condition, an alternate means of ventilation must also be provided. Alternate means of ventilation includes, but is not limited to, central air conditioning

Block 138, Lot 25 (Potential Development Site Q)

To ensure an acceptable interior noise environment, future residential/commercial uses must provide a closed window condition with a minimum of 35 dBA window/wall attenuation on all facades to maintain an interior noise level of 45 dBA. To maintain a closed-window condition, an alternate means of ventilation must also be provided. Alternate means of ventilation includes, but is not limited to, central air conditioning.

The (E) designation requirements related to hazardous materials would apply to the following development sites:

Projected Development Sites:

Block 191, Lot 44 (Projected Development Site 1) Block 189, Lot 5 (Projected Development Site 2) 193, Lot 25 (Projected Development Site 3) Block Block 188, Lot 43 (Projected Development Site 4) Block 169, Lot 22 (Projected Development Site 5) Block 168, Lot 26 (Projected Development Site 6) Block 157, Lot 28 (Projected Development Site 7) Block 2281, Lot 25 (Projected Development Site 9) Block 175, Lot 12 (Projected Development Site 10)

Potential Development Sites: Block 187, Lot 29 (Potential Development Site A) Block 195, Lot 29 (Potential Development Site B) Block 190, Lot 5 (Potential Development Site C) Block 190, Lot 44 (Potential Development Site D) Block 189, Lot 45 (Potential Development Site E)

The (E) designation text related to Hazardous Materials is as follows:

Task 1

The applicant submits to OER, for review and approval, a Phase 1A of the site along with a soil and groundwater testing protocol, including a description of methods and a site map with all sampling locations clearly and precisely represented.

If site sampling is necessary, no sampling should begin until written approval of a protocol is received from OER. The number and location of sample sites should be selected to adequately characterize the site, the specific source of suspected contamination (i.e., petroleum based contamination and non-petroleum based contamination), and the remainder of the site's condition. The characterization should be complete enough to determine what remediation strategy (if any) is necessary after review of sampling data. Guidelines and criteria for selecting sampling locations and collecting samples are provided by OER upon request.

Task 2

A written report with findings and a summary of the data must be submitted to OER after completion of the testing phase and laboratory analysis for review and approval. After receiving such results, a determination is made by OER if the results indicate that remediation is necessary. If OER determines that no remediation is necessary, written notice shall be given by OER.

If remediation is indicated from the test results, a proposed remediation plan must be submitted to OER for review and approval. The applicant must complete such remediation as determined necessary by OER. The applicant should then provide proper documentation that the work has been satisfactorily completed.

A OER-approved construction-related health and safety plan would be implemented during evacuation and construction and activities to protect workers and the community from potentially significant adverse impacts associated with contaminated soil and/or groundwater. This plan would be submitted to OER for review and approval prior to implementation.

All demolition or rehabilitation would be conducted in accordance with applicable requirements for disturbance, handling and disposal of suspect lead-paint and asbestoscontaining materials.

Statement of No Significant Effect:

The Environmental Assessment and Review Division of the Department of City Planning, on behalf of the City Planning Commission, has completed its technical review of the Environmental Assessment Statement, dated February 24, 2011 prepared in connection with the ULURP Application (ULURP Nos. 110207ZMQ, N110208ZRQ, N 110209 ZRQ). The City Planning Commission has determined that the

Block 175, Lot 12 (Projected Development Site 10)

To ensure an acceptable interior noise environment, future residential/commercial uses must provide a closed window condition with a minimum of 31 dBA window/wall attenuation on all facades to maintain an interior noise level of 45 dBA. To maintain a closed-window condition, an alternate means of ventilation must also be provided. Alternate means of ventilation includes, but is not limited to, central air conditioning.

Block 2281, Lot 25 (Projected Development Site 9)

To ensure an acceptable interior noise environment, future residential/commercial uses must provide a closed window condition with a minimum of 35 dBA window/wall attenuation on all facades to maintain an interior noise level of 45 dBA. To maintain a closed-window condition, an alternate means of ventilation must also be provided. Alternate means of ventilation includes, but is not limited to, central air conditioning.

Block 195, Lot 29 (Potential Development Site B)

To ensure an acceptable interior noise environment, future residential/commercial uses must provide a closed window condition with a minimum of 31 dBA window/wall attenuation on all facades to maintain an interior noise level of 45 dBA. To maintain a closed-window condition, an alternate means of ventilation must also be provided. Alternate means of ventilation includes, but is not limited to, central air conditioning.

Block 190, Lot 5 (Potential Development Site C)

Block 173, Lot 1 (Potential Development Site V)

To ensure an acceptable interior noise environment, future residential/commercial uses must provide a closed window condition with a minimum of 31 dBA window/wall attenuation on all facades to maintain an interior noise level of 45 dBA. To maintain a closed-window condition, an alternate means of ventilation must also be provided. Alternate means of ventilation includes, but is not limited to, central air conditioning

Block 172, Lot 1 (Potential Development Site W)

To ensure an acceptable interior noise environment, future residential/commercial uses must provide a closed window condition with a minimum of 31 dBA window/wall attenuation on all facades to maintain an interior noise level of 45 dBA. To maintain a closed-window condition, an alternate means of ventilation must also be provided. Alternate means of ventilation includes, but is not limited to, central air conditioning

Block 129, Lot 67 (Potential Development Site X)

To ensure an acceptable interior noise environment, future residential/commercial uses must provide a closed window condition with a minimum of 31 dBA window/wall attenuation on all facades to maintain an interior noise level of 45 dBA. To

proposed action will have no significant effect on the quality of the environment.

Supporting Statement:

The above determination is based on an environmental assessment which finds that:

- 1. The (E) designations for air quality, noise and hazardous materials would ensure that the proposed action would not result in significant adverse impacts due to air quality.
- 2. No other significant adverse effects on the environment which would require an Environmental Impact Statement are foreseeable.

This Negative Declaration has been prepared in accordance with Article 8 of the Environmental Conservation Law 6NYCRR part 617.

Should you have any questions pertaining to this Negative Declaration, you may contact Celeste Evans at (212) 720-3321.

> Date: July 8, 2011

Celeste Evans, Deputy Director Environmental Assessment & Review Division Department of City Planning

Date: July 11, 2011 Amanda M. Burden, FAICP, Chair **City Planning Commission**

WEDNESDAY, JULY 20, 2011

CHANGES IN PERSONNEL

POLICE DEPARTMENT FOR PERIOD ENDING 07/08/11 TITLE								
NAME			_NUM_	SALARY	ACTION	PROV	EFF DATE	
ROBERTS	TREVIS	L	71651	\$36210.0000	INCREASE	NO	05/27/11	
RODRIGUEZ	LYDIA		71651	\$36210.0000	INCREASE	NO	05/27/11	
RODRIGUEZ	PASQULIA	м	70205	\$12.9000	RETIRED	YES	06/30/11	
RODRIGUEZ	SHARRON	P	71651	\$36210.0000	RESIGNED	NO	05/13/11	
ROSARIO	JOSEPH	O	7021A	\$87278.0000	RETIRED	NO	07/01/11	
RUDOLPH	BRENDA	J	80609	\$32671.0000	PROMOTED	NO	05/27/11	
RUFFIN	VERONICA	R	10124	\$45978.0000	PROMOTED	NO	05/27/11	
RYAN	THOMAS	J	70265	\$146583.0000	RETIRED	NO	07/01/11	
SALMON	BRIAN	J	70210	\$76488.0000	RETIRED	NO	07/01/11	
SANDERS	ROBIN	ĸ	60820	\$57813.0000	PROMOTED	NO	05/27/11	
SANES-PAUL	JESSICA		10124	\$45978.0000	PROMOTED	NO	05/27/11	
SCANDARIATO	ANTHONY		70210	\$76488.0000	RETIRED	NO	06/29/11	
SCLAFANI	CHRISTIN		70205	\$9.8800	APPOINTED	YES	06/22/11	
SHEA	THOMAS	М	70235	\$98072.0000	RETIRED	NO	07/01/11	
SHOULDERS	CHRISTOP	T	7021B	\$98072.0000	RETIRED	NO	07/01/11	
SHULER-STEPNEY	SELENA	R	10124	\$45978.0000	PROMOTED	NO	05/27/11	
SICILIANO	CHRISTOP	С	10234	\$10.7100	APPOINTED	YES	06/13/11	
SILVERMAN	SYDNEY	H	06750	\$77171.0000	INCREASE	YES	05/27/11	
SIMMONDS	FAYMIN	A	71012	\$32710.0000	APPOINTED	NO	06/29/11	
SMYKOWSKI	CHRISTIN	A	70210	\$76488.0000	RETIRED	NO	07/01/11	
SOCCOA	JOSEPH	M	12202	\$44604.0000	RETIRED	NO	07/02/11	
SOTO	CELEST		10144	\$35285.0000	RESIGNED	NO	06/02/11	
SPEARMAN JR	ROBERT	B	71651	\$36210.0000	INCREASE	NO	05/27/11	
SPENNATO	ROBERT	J	71012	\$32710.0000	APPOINTED	NO	06/29/11	
STIANSEN	CHRISTOP	R	7021B	\$98072.0000	RETIRED	NO	06/24/11	
SUSSEX	EMMA	J	10232	\$17.0000	APPOINTED	YES	06/21/11	
TERRASI	DEAN		7021A	\$87278.0000	RETIRED	NO	07/01/11	
THOMAS	PHYLLIS	т.	60817	\$35455.0000	RETIRED	NO	06/22/11	
THOMPSON	SHAWNETT		71012	\$32710.0000	APPOINTED	NO	06/29/11	
TOUMA	MARCEL		70210	\$76488.0000	DEMOTED	NO	06/22/11	
TOWPASH	ANN	S	70260	\$112574.0000	RETIRED	NO	06/26/11	
TRAPASHKA	VOLHA		71012	\$32710.0000	APPOINTED	NO	06/29/11	
TRIGGS	THOMAS	в	70260	\$112574.0000	RETIRED	NO	07/01/11	
TRISCHITTA	JOSEPH	F	70210	\$76488.0000	RETIRED	NO	07/01/11	
TUMBRINK	KATHLEEN	E	21849	\$55593.0000	INCREASE	YES	05/27/11	
UDDIN	MD	R	60817	\$35323.0000	RESIGNED	NO	05/26/11	
URENA	KAILYN		10234	\$10.7100	APPOINTED	YES	06/13/11	
VALENTIN, JR.	BENJAMIN		60821	\$59836.0000	PROMOTED	NO	05/27/11	
VAN KUST	MURIEL	м	71012	\$32710.0000	APPOINTED	NO	06/29/11	
VARGAS JR	FRANCISC		7021B	\$98072.0000	RETIRED	NO	06/30/11	
VASQUEZ	PHILIP	A	71651	\$36210.0000	INCREASE	NO	05/27/11	
VAZQUEZ	JOSE	L	70210	\$76488.0000	RETIRED	NO	07/01/11	
VELEZ	KELLY	V	71012	\$32710.0000	APPOINTED	NO	06/29/11	
VELEZ	NORMA	I	10124 70205	\$45978.0000	PROMOTED	NO	05/27/11	
VENABLE	SHENAY	D	70203	\$9.8800	APPOINTED	YES	06/22/11	
VENERO	TANYA	I	7021A	\$87278.0000	RETIRED	NO	07/01/11	
VILNYANSKIY	ROMAN	P	70206	\$14.1600	APPOINTED	YES	06/07/11	
WADE	RAQUEL		71012	\$32710.0000	APPOINTED	NO	06/29/11	
WEBSTER	TAMARA	г	71012	\$32710.0000	APPOINTED	NO	06/29/11	
WEISSE	STEVEN	G	7026B	\$123836.0000	RETIRED	NO	07/01/11	
WEN	LILY		10234	\$10.7100	APPOINTED	YES	06/22/11	
WERNER WHEELER	KATHRYN SCOTT	A A	10232 52110	\$17.0000	APPOINTED RESIGNED	YES YES	06/26/11	
WIGGINS	JORDAN	в	71012	\$62191.0000 \$32710.0000	APPOINTED	NO	05/12/11 06/29/11	
WILLIAMS	CHANTEA	S	71651	\$36210.0000	INCREASE	NO	05/27/11	
WILLIAMS	DIANA		70205	\$10.2600	RESIGNED	YES	06/15/11	
WILLIAMS	JOYCE	L	10124	\$51482.0000	RESIGNED	NO	06/08/11	
WILLIAMS	KIMBERLY	C	71012	\$32710.0000	APPOINTED	NO	06/29/11	
WILLIAMS	SHANIQUA	D	60817	\$32658.0000	DECREASE	NO	06/27/11	
WILLIAMS	SHAWANN	L	10124	\$45978.0000	PROMOTED	NO	05/27/11	
WILLIAMS DARAMO	GLENDA	D	71652	\$43249.0000	PROMOTED	NO	05/27/11	
WILSON	AKEYA	м	10234	\$10.7100	APPOINTED	YES	06/19/11	
WILSON	GLADYS	A	70205	\$13.6800	RETIRED	YES	06/23/11	
WILSON	TERISHA		71651	\$36210.0000	INCREASE	NO	05/27/11	
WINSKI	EDWARD	J	7026D	\$154300.0000	PROMOTED	NO	06/24/11	
WITHERSPOON	CHRISTOP		71651	\$36210.0000	INCREASE	NO	05/27/11	
WRIGHT	JOAN		71652	\$43249.0000	PROMOTED	NO	05/27/11	
WRIGHT	TINA	L	71651	\$36210.0000	INCREASE	NO	05/27/11	
YOUNG JR	GLENN		7021A	\$87278.0000	RETIRED	NO	07/01/11	
ZHANG	JING	G	71651	\$36210.0000	INCREASE	NO	05/27/11	
			FOR PE	IRE DEPARTMENT RIOD ENDING 07/08	/11			
NAME			TITLE NUM	SALARY	ACTION	PROV	EFF DATE	
ADEWUNMI	TUNJI	O	10251	\$51445.0000	APPOINTED	YES	06/26/11	
ANOWAI	ANDREW	N	31662	\$56702.0000	INCREASE		06/19/11	
ARASANYIN	ALEX	0	31661	\$45311.0000	DISMISSED	NO	06/23/11	
ATILGAN-QUESADA	ULYA		53054	\$59658.0000	RESIGNED	NO	06/05/11	
BISMARCK	BAFFOUR		53054	\$59658.0000	RETIRED	NO	06/24/11	
BUNN	LAURI	R	10251	\$51445.0000	APPOINTED	YES	06/26/11	
CALVANESE	JOSEPH	H	70310	\$76488.0000	RETIRED	NO	06/19/11	
CAPLE	CHARLES	E	53055	\$64698.0000	RETIRED	NO	07/02/11	
CHOW	CHICHUNG	J	90733	\$328.0000	RETIRED	NO	06/30/11	
CRUZ	YUDERKA		10251	\$38801.0000	APPOINTED	YES	06/26/11	
DEANGELO	NICHOLAS		91925	\$341.8800	INCREASE	YES	06/26/11	
DEMARCO	MICHAEL	A	53055	\$57206.0000	PROMOTED	NO	08/05/10	
DEVANE	JAMES	M	70310	\$76488.0000	RETIRED	NO	06/30/11	
ENG	ALEXANDE		20515	\$57129.0000	APPOINTED	YES	06/26/11	
ESCARRAMAN	NURYS	A	10251	\$38801.0000	APPOINTED	YES	06/26/11	
FIELDS	BRETT	J	53055	\$61025.0000	PROMOTED	NO	07/06/10	
FINIGUERRA	GARY	J	30087	\$75000.0000	RESIGNED	YES	07/02/11	
FRIEDMAN	BENJAMIN	T	53053	\$31931.0000	APPOINTED	NO	05/01/11	
FUSEYAMORE	DAMON	L	92511	\$292.0800	DECEASED	YES	06/26/11	
FUSEYAMORE	DAMON	L	92509	\$40597.0000	DECEASED	NO	06/26/11	
GANDOLFO	CARL	A	53053	\$31931.0000	APPOINTED	NO	05/01/11	
GRGURIC	STACI	L	53055	\$57206.0000	PROMOTED	NO	03/14/10	
GUTIERREZ	BRYANT		53053	\$31931.0000	APPOINTED	NO	05/01/11	
HIGGINS	CHRISTOP		53054	\$59658.0000	RESIGNED	NO	06/29/11	
HINCHEY	TIMOTHY	P	70310	\$76488.0000	RETIRED	NO	06/27/11	
HONEY	DONALD	A	70310	\$76488.0000	RETIRED	NO	06/24/11	
JENKINS	PEKOIA	R	10251	\$38801.0000	APPOINTED	YES	06/27/11	
JOHNSON	DAVID	L	53053	\$48153.0000	RETIRED	NO	06/29/11	
KERCADO	REBECCA		12627	\$80360.0000	RETIRED	YES	07/01/11	
KERCADO	REBECCA	F	13611	\$49786.0000	RETIRED	NO	07/01/11	
KNUTH	KATHLEEN		53055	\$57206.0000	PROMOTED	NO	06/26/11	
LAI	PAMELA		53040	\$71.1800	APPOINTED	YES	07/01/11	
LEE	DAVID	к	53053	\$39764.0000	APPOINTED	NO	05/01/11	

ALDEA	SIKIRU JULIUS HOWARD IVELISSE ADEOLA MARILYN MIGDALIA NINA	Т	52295 10251 52295 10251 52300 52304 10016 51585	\$40224.0000 \$41263.0000 \$40224.0000 \$49528.0000 \$40224.0000 \$40224.0000 \$91145.0000 \$102500.0000	APPOINTED APPOINTED TRANSFER APPOINTED APPOINTED APPOINTED APPOINTED	YES YES NO YES YES YES YES	07/03/11 07/03/11 06/26/11 07/03/11 07/03/11 07/03/11 07/03/11
ALEDORT	NINA		51585	\$102500.0000	APPOINTED	YES	07/03/11

🖝 jy20

LATE NOTICES

BANKING COMMISSION

MEETING

PLEASE TAKE NOTICE THAT THERE WILL BE A

Meeting of the Banking Commission on Thursday, July 28, 2011 at 12:00 P.M. in the Conference Room at 66 John Street, 12th Floor, Manhattan.

🖝 jy20-26

PARKS AND RECREATION

CONTRACT ADMINISTRATION

SOLICITATIONS

Construction / Construction Services

RECONSTRUCTION OF SIDEWALKS DAMAGED BY ADJACENT CITY-OWNED TREES - Competitive Sealed Bids - PIN# 8462011C000C14 - DUE 08-11-11 AT 10:30 A.M. - Known as Contract #CNYG-2011M PLaNYC. E-PIN: 84611B0242. CONSTRUCTION OF A COMFORT STATION AND RECONSTRUCTION OF THE

PLAYGROUND AT P.S. 197 – Competitive Sealed Bids – PIN# 8462011Q407C01 – DUE 08-18-11 AT 10:30 A.M. – Located between Beach 9th Street, Lanett Avenue and Beach 87th Street, Queens, known as Contract #Q407-109M. E-PIN: 84611B0204.

Bid documents are available for a fee of \$25.00 in the Blueprint Room, Room #64, Olmsted Center, from 8:00 A.M. to 3:00 P.M. The fee is payable by company check or money order to the City of NY, Parks and Recreation. A separate check/money order is required for each project. The Company name, address and telephone number as well as the project contract number must appear on the check/money order. Bidders should ensure that the correct company name, address, telephone and fax numbers are submitted by your company/messenger service when picking up bid documents.

Use the following address unless otherwise specified in notice, to secure, examine or submit bid/proposal documents, vendor pre-qualification and other forms; specifications/blueprints; other information; and for opening and reading of bids at date and time specified above. *Parks and Recreation, Olmsted Center, Room 64, Flushing Meadows Corona Park,* Flushing, NY 11368. Juan Alban (718) 760-6771, Juan.Alban@parks.nyc.gov

🖝 iv20

PROBATION

CONTRACT PROCUREMENT

SOLICITATIONS

Human / Client Services

YOUNG ADULT JUSTICE PROGRAMS - Request for Proposals - PIN# 78111P0002 -DUE 08-25-11 AT 2:00 P.M. - The New York City Department of Probation (DOP) in collaboration with the Center for Economic Opportunity (CEO) is seeking qualified vendors to provide programming for young adults involved in the criminal justice system. The two proposed competitions in the RFP are Young Adult Justice Scholars and Young Adult Justice Community. The ultimate goals of these programs are to help build stronger and safer communities, reduce crime and recidivism, promote lifelong educational gains, career exploration, employment attainment and retention for court involved young adults in New York City.

A pre-proposal conference will be held on July 29, 2011, with two sessions at 10:00 A.M. or 2:00 P.M. at 156 William Street, 2nd Floor, DYCD Auditorium. Attendance is optional but recommended by DOP/CEO. If you will attend the pre-proposal conference, DOP/CEO request that you RSVP in advance.

Use the following address unless otherwise specified in notice, to secure, examine or submit bid/proposal documents, vendor pre-qualification and other forms; specifications/blueprints; other information; and for opening and reading of bids at date and time specified above. Department of Probation, 33 Beaver Street, 21st Floor, New York, NY 10004. Vincent Pernetti (212) 232-0656; vpernetti@probation.nyc.gov

пре	DAVID	r.	22022	\$3570 4. 0000	AFFOINIED	INO	03/01/11
LEHMANN JR.	WILLIAM	J	53053	\$31931.0000	APPOINTED	NO	05/01/11
LOPEZ	DAVID		31662	\$50615.0000	INCREASE	YES	06/19/11
MATALLANA	LUIS		53055	\$64629.0000	RETIRED	NO	06/25/11
MAZUZAN	KEVIN	М	53055	\$61025.0000	PROMOTED	NO	03/19/10
MCCARTHY	MICHAEL	J	70310	\$76488.0000	RETIRED	NO	06/24/11
MITTLEMAN	LARRY	D	5305E	\$95000.0000	RETIRED	NO	07/01/11
MORRISSEY	JASON		70310	\$36400.0000	PROMOTED	NO	07/01/08
PAUL	RACHEALL		53053	\$48153.0000	DISMISSED	NO	06/14/11
PETRIZZO	THOMAS	С	70310	\$76488.0000	RETIRED	NO	06/28/11
PHILLIPS	KEITH	R	53053	\$48153.0000	RESIGNED	NO	06/26/11
REDLENER	MICHAEL		53040	\$71.1800	APPOINTED	YES	07/01/11
RIVERA	GLADIS	Е	10251	\$45259.0000	RETIRED	NO	06/26/11
ROZZI	STEPHEN	М	70310	\$36400.0000	PROMOTED	NO	07/01/08
SANTY	NICHOLAS	0	53054	\$48127.0000	RESIGNED	YES	06/23/11
SANTY	NICHOLAS	0	53053	\$33740.0000	RESIGNED	NO	06/23/11
SHERMAN	JEREMY	в	53054	\$50091.0000	RESIGNED	NO	06/26/11
TENORIO	KEVIN	R	53053	\$48153.0000	DISMISSED	NO	06/23/11
TORRES JR	WILLIAM		53055	\$66219.0000	RESIGNED	NO	06/14/11
VAVAL	JOHN	W	53053	\$33020.0000	APPOINTED	NO	05/01/11
WILDING	SAMANTHA	z	53053	\$31931.0000	APPOINTED	NO	05/01/11
WILLIAMS	JOSEPH	F	70310	\$76488.0000	RETIRED	NO	06/24/11

\$39764.0000

DAVID

к 53053 APPOINTED

NO

05/01/11

			ADMIN F	OR CHILDREN'S S	vcs				
			FOR PERIOD ENDING 07/08/11						
			TITLE						
NAME		_	NUM	SALARY	ACTION	PROV	EFF DATE		
ABEL	ALAIBI	U	52295	\$40224.0000	APPOINTED	YES	07/03/11		
ACOSTA	DENISE		52366	\$42797.0000	APPOINTED	NO	06/19/11		
ADDISON	ANTOINET	R	52295	\$40224.0000	APPOINTED	YES	07/03/11		
ADENIYI	CHRISTOP	Α	52295	\$40372.0000	APPOINTED	YES	07/03/11		
ADEOYE	JULIUS		52295	\$40224.0000	APPOINTED	YES	07/03/11		
ADEREMI	TOLANI	0	10251	\$35402.0000	APPOINTED	YES	07/03/11		
ADEWUNMI	TUNJI	0	10251	\$51445.0000	TRANSFER	NO	06/26/11		
ADJEI	YAA	А	52295	\$40224.0000	APPOINTED	YES	07/03/11		
AGBASONU	GERTRUDE	Α	52295	\$40224.0000	APPOINTED	YES	07/03/11		
AGOSTO	AMANDA		10251	\$45978.0000	TRANSFER	NO	06/26/11		
AHANEKU	IKE		52300	\$58482.0000	APPOINTED	YES	07/03/11		
AHUNAMBA	EMEKA		52295	\$40224.0000	APPOINTED	YES	07/03/11		
AIKEN	STEPHEN	N	52295	\$40372.0000	APPOINTED	YES	07/03/11		
AIKENS	KIA		81803	\$29184.0000	APPOINTED	YES	07/03/11		
AIKMAN	MICHAEL	М	52295	\$40224.0000	APPOINTED	YES	07/03/11		

AGENCY PUBLIC HEARINGS ON CONTRACT AWARDS

NOTE: Individuals requesting Sign Language Interpreters should contact the Mayor's Office of Contract Services, Public Hearings Unit, 253 Broadway, 9th Floor, New York, N.Y. 10007, (212) 788-7490, no later than SEVEN (7) BUSINESS DAYS PRIOR TO THE PUBLIC HEARING. TDD users should call Verizon relay services.

HOMELESS SERVICES

PUBLIC HEARINGS

NOTICE IS HEREBY GIVEN that a Contract Public Hearing will held on Thursday, July 28, 2011, in Spector Hall, 22 Reade Street, Main Floor, Borough of Manhattan, commencing at 10:00 A.M. on the following:

IN THE MATTER of a proposed contract between the Department of Homeless Services (DHS) and Consolidated Technologies Inc., 10 Midland Avenue, 2nd Floor, Port Chester, NY 10573, to extend Telecom Maintenance services at DHS facilities. The contract amount shall be \$182,726.67. The contract term shall be from July 1, 2011 to June 30, 2012. E-PIN#: 07106O0001CNVN001.

The proposed contractor has been selected by Negotiated Acquisition Extension, pursuant to Section 3-04 (b)(2)(iii) of the Procurement Policy Board Rules.

A draft copy of the proposed contract is available for public inspection at the Department of Homeless Services, 33 Beaver Street, New York, NY 10004 from July 20, 2011 to July 28, 2011, excluding Saturdays, Sunday and Holidays from 9:00 A.M. to 5:00 P.M.