


THE CITY RECORD

Official Journal of The City of New York



VOLUME CXXXVIII NUMBER 2

TUESDAY, JANUARY 4, 2011

PRICE \$4.00

TABLE OF CONTENTS
PUBLIC HEARINGS & MEETINGS
Brooklyn Borough President
Staten Island Borough President $\dots 13$
City Planning Commission
Community Board16
Franchise and Concession Review
Committee
In Rem Foreclosure Release Board $\dots 16$
Landmarks Preservation Commission16
Transportation

Health and Hospitals Corporation 18
Health and Mental Hygiene
Agency Chief Contracting Officer19
Homeless Services
Office of Contracts and Procurement $\dots 19$
Housing Authority
Purchasing Division
Juvenile Justice
Parks and Recreation
Revenue and Concessions
Police
Contract Administration Unit

Contract Administration19
Small Business Services
AGENCY RULES
Environmental Protection
SPECIAL MATERIALS
Environmental Protection
Probation
Transportation
Youth and Community Development 23 $$
Changes in Personnel
READERS GUIDE

THE CITY RECORD

MICHAEL R. BLOOMBERG, Mayor

EDNA WELLS HANDY, Commissioner, Department of Citywide Administrative Services. **ELI BLACHMAN,** Editor of The City Record.

Published Monday through Friday, except legal holidays by the Department of Citywide Administrative Services of the City of New York under Authority of Section 1066 of the New York City Charter.

Subscription–\$500 a year; daily, \$4.00 a copy (\$5.00 by mail)

Periodicals Postage Paid at New York, N.Y. POSTMASTER: Send address changes to THE CITY RECORD, 1 Centre Street, Room 2208, New York, N.Y. 10007 - 1602

Editorial Office 1 Centre Street, Room 2208 New York N.Y. 10007-1602 Telephone (212) 669-8252

Subscription Changes/Information 1 Centre Street, Room 2208 New York N.Y. 10007-1602 Telephone (212) 669-8252

The City of New York Home Page provides Internet access via the WORLD WIDE WEB to solicitations and awards http://www.nyc.gov/cityrecord

PUBLIC HEARINGS AND MEETINGS

See Also: Procurement; Agency Rules

BROOKLYN BOROUGH PRESIDENT

■ PUBLIC HEARINGS

UNIFORM LAND USE REVIEW PROCEDURE

NOTICE IS HEREBY GIVEN that, pursuant to Sections 82and 197-C of the New York City Charter, the Brooklyn Borough President will hold a public hearing on the following matters in the Borough President's Court Room, Brooklyn Borough Hall, 209 Joralemon Street, Brooklyn, New York 11201, commencing at 6:00 P.M. on Wednesday, January 5,

CALENDAR ITEM 1 CARROLL STREET REZONING ZONING MAP AMENDMENT **COMMUNITY DISTRICT 6** 090225ZMK

In the matter an application submitted by the Center for Negative Thinking LLC pursuant to Sections 197-c and 201 of the New York City Charter for an amendment of the zoning Map, changing from an M1-1 District to an R6B District erty bounded by a line 100 feet southwesterly of President Street, a line 240 feet northwesterly of Columbia Street, Carroll Street, and a line 375 feet northwesterly of Columbia Street.

CALENDAR ITEM 2 20-30 CARROLL STREET REZONING ZONING MAP AMENDMENT **COMMUNITY DISTRICT 6** 110118ZMK

In the matter an application submitted by the NYC Department of City Planning pursuant to Sections 197-c and 201 of the New York City Charter for an amendment of the Zoning Map, changing from an M1-1 District to an R6B District property bounded by Carroll Street, a line 260 feet northwesterly of Columbia Street, a line midway between Carroll Street and Summit Street, and a line 380 feet northwesterly of Columbia Street.

CALENDAR ITEM 3 HOWARD AVENUE REZONING **542/556 HOWARD AVENUE** ZONING MAP AMENDMENT **COMMUNITY DISTRICT 16** 070579ZMK

In the matter of an application submitted by S&H Glazer Bros., Inc. pursuant to Sections 197-c and 201 of the New York City Charter for an amendment to the Zoning Map changing from a C8-2 District property bounded by Eastern

Parkway, Howard Avenue, and Pitkin Avenue; and, establishing within the proposed R6A District a C2-4 District bounded by Eastern Parkway, Howard Avenue, and Pitkin Avenue.

Note: To request a sign language interpreter, or to request TTD services, call Mr. Kevin Parris at (718) 802-3856 at least five business days before the day of the hearing.

d29-j5

STATEN ISLAND BOROUGH PRESIDENT

■ PUBLIC MEETING

NOTICE OF PUBLIC MEETING of the Staten Island Borough Board on Wednesday, January 5, 2011 in Conference Room 122 at 5:30 P.M. at the Staten Island Borough Hall, Stuyvesant Place, Staten Island, New York 10301.

d28-j5

CITY PLANNING COMMISSION

■ PUBLIC HEARINGS

NOTICE IS HEREBY GIVEN THAT RESOLUTIONS Have been adopted by the City Planning Commission Scheduling public hearings on the following matters to be held at Spector Hall, 22 Reade Street New York, New York, on Wednesday, January 5, 2011 at 10:00 A.M.

BOROUGH OF THE BRONX Nos. 1 & 2 WEBSTER AVENUE/BEDFORD PARK/NORWOOD REZONING No. 1

C110085 ZMX CDs 7 & 12 IN THE MATTER OF an application submitted by the Department of City Planning pursuant to Sections 197-c and 201 of the New York City Charter for an amendment of the Zoning Map, Section Nos. 1d and 3c:

- 1. eliminating from within an existing R7-1 District a C13 District bounded by:
 - line 100 feet southwesterly of East Gun Hill Road, Reservoir Place, a line 150 feet southwesterly of East Gun Hill Road, and Putnam Place:
 - a line 100 feet southerly of East Gun Hill b. Road, a line midway between Decatur Avenue and Webster Avenue, a line 150 feet southerly of East Gun Hill Road, and Perry Avenue;
 - East 207th Street-Msgr. John C. McCarthy c. Place and its westerly centerline prolongation, a line 150 feet easterly of Bainbridge Avenue, East 205th Street, a line 150 feet northeasterly of East 204th Street, a line 100 feet southeasterly of Decatur Avenue, a line 100 feet northeasterly of East 204th Street, Webster Avenue, a line 100 feet

southwesterly of East 204th Street, a line midway between Decatur Avenue and Webster Avenue, a line 150 feet southwesterly of East 204th Street, Bainbridge Avenue, and a line midway between Rochambeau Avenue and Bainbridge Avenue;

- Valentine Avenue, a line 150 feet d. northeasterly of East 198th Street, Bainbridge Avenue, and line 100 feet northeasterly of East 198th Street;
- Valentine Avenue, a line 100 feet e. southwesterly of East 198th Street, a line 100 feet southeasterly of Bainbridge Avenue, East 198th Street, a line midway between Bainbridge Avenue and Pond Place, and a line 150 feet southwesterly of East 198th Street;
- a line 100 feet northwesterly of Decatur Avenue, Bedford Park Boulevard, Decatur Avenue, a line 150 feet northeasterly of Bedford Park Boulevard, Webster Avenue, and a line 100 feet southwesterly of Bedford Park Boulevard;
- a line 150 feet northeasterly of East 194th Street, Marion Avenue, and a line 100 feet northeasterly of East 194th Street, and a line midway between Valentine Avenue and Briggs Avenue; and
- Briggs Avenue, a line perpendicular to the southeasterly street line of Briggs Avenue distant 125 feet southwesterly (as measured along the street line) from the point of intersection of the southeasterly street line of Briggs Avenue and the southwesterly street line of East 194th Street, Bainbridge Avenue, a line midway between East 193rd Street and East 194th Street, Marion Avenue, Bainbridge Avenue, and a line 150 feet southwesterly of East 194th Street;
- eliminating from within an existing R7-1 District a C2-3 District bounded by:
- Van Courtlandt Avenue East and its northeasterly centerline prolongation, Reservoir Oval East, a line 150 feet easterly of Bainbridge Avenue, East 207th Street- Msgr. John C. McCarthy Place and its westerly centerline prolongation, and a line midway between Rochambeau Avenue and Bainbridge Avenue:
 - a line 100 feet southeasterly of Decatur Avenue, East 205th Street, Webster Avenue, and a line 100 feet northeasterly of East 204th Street;
 - a line 100 feet northwesterly of Webster c. Avenue, East 201st Street, Webster Avenue, and a line 150 feet northeasterly of Bedford Park Boulevard;
 - d. a line 100 feet northwesterly of Webster Avenue, a line 100 feet southwesterly of Bedford Park Boulevard, Webster Avenue, and East 197th Street; and
 - East 194th Street, Webster Avenue, a line e. 100 feet southwesterly of East 193rd Street, and a line 100 feet northwesterly of Decatur Avenue:
- eliminating from within an existing R8 District a C2-3 District bounded by a line 100 feet northwesterly of Webster Avenue, East Mosholu Parkway South, Webster Avenue, and East 201st
- changing from an R7-1 District to an R4A District 4. property bounded by East 193rd Street, a line 150 feet northwesterly of Decatur Avenue, a line 100 feet southwesterly of East 193rd Street, a line 300

- feet northerly of East Fordham Road and its easterly prolongation, and Marion Avenue;
- 5. changing from an C4-4 District to an R4A District property bounded by a line 300 feet northwesterly of East Fordham Road and its easterly prolongation, a line 100 feet northwesterly of Decatur Avenue, a line perpendicular to the northwesterly street line of Marion Avenue distant 280 feet northeasterly (as measured along the street line) from the point of intersection of the northwesterly street line of Marion Avenue and the northerly street line of East Fordham Road, and Marion Avenue;
- 6. changing from an R7-1 District to an R5A District property bounded by:
 - a. East 210th Street, Bainbridge Avenue, a line 100 feet southwesterly of East 210th Street, a line midway between Bainbridge Avenue and Reservoir Oval West, a line perpendicular to the northwesterly street line of Reservoir Oval West distant 320 feet southwesterly (as measured along the street line) from the point of intersection of the northwesterly street line of Reservoir Oval West and the southwesterly street line of East 210th Street, Reservoir Oval West, East 208th Street, and a line midway between Rochambeau Avenue and Bainbridge Avenue;
 - b. East 207th Street, a line perpendicular to East 206th Street distant 315 feet westerly (as measured along the street line) from the point of intersection of northerly street line of East 206th Street and the westerly street line of Perry Avenue, East 206th Street, and a line 100 feet easterly of Bainbridge Avenue;
 - c. Hull Avenue, a line perpendicular to the southeasterly street line of Hull Avenue distant 100 feet southwesterly (as measured along the street line) from the point of intersection of the southeasterly street line of Hull Avenue and the southwesterly street line of East 207th Street, a line midway between Hull Avenue and Decatur Avenue, and a line perpendicular to the southeasterly street line of Hull Avenue distant 450 feet southwesterly (as measured along the street line) from the point of intersection of the southeasterly street line of Hull Avenue and the southwesterly street line of East 207th Street:
 - d. Hull Avenue, a line 270 feet southwesterly of East 205th Street, a line midway between Hull Avenue and Decatur Avenue, a line 210 feet southwesterly of East 205th Street, Decatur Avenue, and a line 100 feet northeasterly of East 204th Street;
 - e. East 201st Street, Bainbridge Avenue, a line 100 feet northeasterly of Bedford Park Boulevard, a line midway between Briggs Avenue and Bainbridge Avenue, a line 100 feet southwesterly of East 201st Street, and a line 70 feet southeasterly of Briggs Avenue;
 - East 201st Street, a line 120 feet northwesterly of Webster Avenue, a line f. perpendicular to the southeasterly street line of Decatur Avenue distant 275 feet southwesterly (as measured along the street line) from the point of intersection of the southeasterly street line of Decatur Avenue and the southwesterly street line of East 201st Street, Decatur Avenue, a line 100 feet northeasterly of Bedford Park Boulevard, a line midway between Marion Avenue and Decatur Avenue, a line perpendicular to northwesterly street line of Decatur Avenue distant 130 feet southwesterly (as measured along the street line) from the point of intersection of the northwesterly street line of Decatur Avenue and the southwesterly street line of East 201st Street, and Decatur
 - g. East 198th Street, a line 100 feet northwesterly of Marion Avenue, East 196th Street, Bainbridge Avenue, a line 100 feet southwesterly of East 198th Street, and a line 100 feet southeasterly of Bainbridge Avenue; and
 - h. a line 260 feet northeasterly of East 194th Street, a line 150 feet northwesterly of Marion Avenue, a line 100 feet northeasterly of East 194th Street, and a line midway between Briggs Avenue and Valentine Avenue;
- 7. changing from an R8 District to an R5A District property bounded by a line 100 feet southwesterly of east Mosholu Parkway South, a line 125 feet northwesterly of Perry Avenue, a line 100 feet northeasterly of East 201st Street, Perry Avenue, East 201st Street, a line 90 feet northwesterly of Bainbridge Avenue, a line 100 feet northeasterly of East 201st Street, and Bainbridge Avenue;
- 8. changing from an R7-1 District to an R5B District property bounded by:
 - a. a line 100 feet southwesterly and southerly of East Gun Hill Road, a line midway between Perry Avenue and Hull

- Avenue, a line 200 feet northeasterly of East 209th Street, Perry Avenue, a line 375 feet northeasterly of Holt Place, Reservoir Oval East, and Putnam Place;
- b. a line 50 feet southwesterly of East 209th Street, a line 100 feet southeasterly of Decatur Avenue, East 207th Street, a line midway between Perry Avenue and Hull Avenue, a line 350 feet southwesterly of East 209th Street, Perry Avenue, Holt Place, Reservoir Oval East, a line 200 feet northeasterly of Holt Place, Perry Avenue, a line 100 feet southwesterly of East 209th Street, and Hull Avenue;
- East 207th Street-Msgr. John C. McCarthy Place, Perry Avenue, a line 220 feet northeasterly of East 205th Street, a line midway between Perry Avenue and Hull Avenue, a line 55 feet northeasterly of East 205th Street, Hull Avenue, a line 100 feet northeasterly of East 204th Street, a line 100 feet easterly of Bainbridge Avenue, East 206th Street, and a line perpendicular to the northerly street line of East 206th Street distant 315 feet westerly (as measured along the street line) from the point of intersection of the northerly street line of East 206th Street and the northwesterly street line of Perry Avenue;
- d. a line 120 feet southwesterly of East 205th Street, a line 120 feet northwesterly of Webster Avenue, a line 100 feet northeasterly of East 204th Street, and Decatur Avenue;
- Bainbridge Avenue, East 201st Street, a line 110 feet northwesterly of Marion Avenue, a line perpendicular to the southeasterly street line of Perry Avenue distant 180 feet southwesterly (as measured along the street line) from the point of intersection of the southeasterly street line of Perry Avenue and the southwesterly street line of East 201st Street, Perry Avenue, a line 100 feet northeasterly of Bedford Park Boulevard, a line 100 feet southeasterly of Bainbridge Avenue, and a line perpendicular to the southeasterly street line of Bainbridge $\,$ Avenue distant 195 feet southwesterly (as measured along the street line) from the point of intersection of the southeasterly street line of Bainbridge Avenue and the southwesterly street line of East 201st
- f. Valentine Avenue, a line 100 feet southwesterly of East 199th Street, a line 125 feet southeasterly of Briggs Avenue, a line perpendicular to the southeasterly street line of Briggs Avenue distant 325 feet southwesterly (as measured along the street line) from the point of intersection of the southeasterly street line of Briggs Avenue and the southwesterly street line of East 199th Street, Bainbridge Avenue, and a line 100 feet northeasterly of East 198th Street;
- g. Marion Avenue, East 199th Street, a line 80 feet northwesterly of Decatur Avenue, Oliver Place, Decatur Avenue, East 198th Street, a line 100 feet southeasterly of Decatur Avenue, a line 130 feet northeasterly of East 197th Street, Decatur Avenue, a line 150 feet southwesterly of East 198th Street, a line 90 feet northwesterly of Decatur Avenue, East 197th Street, a line 60 feet northwesterly of Decatur Avenue, a line 75 feet southwesterly of East 197th Street, Marion Avenue, and East 197th Street, a line 100 feet westerly of Marion Avenue, and East 198th Street; and
- h. a line 320 feet southwesterly of East 196th Street, a line 110 feet southeasterly of Bainbridge Avenue, a line 450 feet northeasterly of East 194th Street, Marion Avenue, East 195th Street, a line 175 feet southeasterly of Marion Avenue, a line 350 feet northeasterly of East 194th Street, a line 150 feet northwesterly of Marion Avenue, a line 260 feet northeasterly of East 194th Street, and a line midway between Briggs Avenue and Valentine Avenue;
- 9. changing from an R7-1 District to an R5D District property bounded by the westerly centerline prolongation of East 207th Street-Msgr. John C. McCarthy Place, Bainbridge Avenue, East 205th Street, a line 100 feet northeasterly of East 204th Street, a line 120 feet northwesterly of Webster Avenue, East 204th Street, a line midway between Decatur Avenue and Webster Avenue, a line 100 feet southwesterly of East 204th Street, Bainbridge Avenue, and a line midway between Rochambeau Avenue and Bainbridge Avenue;
- 10. changing from an R7-1 District to an R6B District property bounded by:
 - a. a line 100 feet southerly of East Gun Hill
 Road, a line midway between Hull Avenue
 and Decatur Avenue, a line 305 feet
 northeasterly of East 209th Street, Decatur
 Avenue, a line 250 feet northeasterly of
 East 209th Street, a line 100 feet
 southeasterly of Decatur Avenue, a line

- 50 feet northeasterly of East 209th Street, Decatur Avenue, a line 75 feet northeasterly of East 209th Street, and Hull Avenue;
- b. a line 100 feet northwesterly of
 Bainbridge Avenue, a line midway
 between Rochambeau Avenue and
 Bainbridge Avenue, Bainbridge Avenue, a
 line 100 feet southwesterly of East 204th
 Street, a line midway between Decatur
 Avenue and Webster Avenue, a line 100
 feet northeasterly of East Mosholu
 Parkway North, a line 400 feet
 southwesterly of East 204th Street,
 Bainbridge Avenue, and East Mosholu
 Parkway North, a line 110 feet
 northwesterly of Bainbridge Avenue, and
 Rochambeau Avenue;
- c. East 197th Street, Bainbridge Avenue, a line 150 feet southwesterly of East 197th Street, Briggs Avenue, a line 100 feet northeasterly of East 196th Street, and a line midway between Valentine Avenue and Briggs Avenue; and
- d. East 193rd Street, Marion Avenue, a line perpendicular to the northwesterly street line of Marion Avenue distant 460 feet northeasterly (as measured along the street line) from the point of intersection of the northwesterly street line of Marion Avenue and the northerly street line of East Fordham Road, Bainbridge Avenue, a line 100 feet northeasterly of Coles Lane, a line 85 feet northwesterly of Bainbridge Avenue, a line 125 feet northeasterly of Coles Lane, Briggs Avenue, a line 470 feet northeasterly of Coles Lane, and Bainbridge Avenue;
- 11. changing from an R7-1 District to an R7A District property bounded by:
 - East Gun Hill Road, a line midway between Decatur Avenue and Webster Avenue, a line 100 feet southerly and southwesterly of East Gun Hill Road, and Putnam Place;
 - b. Van Courtlandt Avenue East, Reservoir Oval East, a line 100 feet easterly of Bainbridge Avenue, East 205th Street, Bainbridge Avenue, the westerly centerline prolongation of East 207th Street-Msgr. John C. McCarthy Place, a line midway between Rochambeau Avenue and Bainbridge Avenue, a line 100 feet southeasterly of Van Courtlandt Avenue East, a line 100 feet easterly of easterly and northeasterly of East Mosholu Parkway North, a line 110 feet northwesterly of Bainbridge Avenue, and East Mosholu Parkway North;
 - c. Bainbridge Avenue, a line 400 feet southwesterly of East 204th Street, a line 100 feet northeasterly of East Mosholu Parkway North, a line midway between Decatur Avenue and Webster Avenue, and East Mosholu Parkway North; and
 - Valentine Avenue, a line 100 feet d. northeasterly of Bedford Park Boulevard, Bainbridge Avenue, a line perpendicular to the southeasterly street line of Bainbridge Avenue distant 195 feet southwesterly (as measured along the street line) from the point of intersection of the southeasterly street line of Bainbridge Avenue and the southwesterly street line of East 201st Street, a line 100 feet southeasterly of Bainbridge Avenue, a line 100 feet northeasterly of Bedford Park Boulevard, Decatur Avenue, a line perpendicular to the southeasterly street line of Decatur Avenue distant 275 feet southwesterly (as measured along the street line) from the point of intersection of the southeasterly street line of Decatur Avenue and the southwesterly street line of East 201st Street, a line 120 feet northwesterly of Webster Avenue, a line 100 feet southwesterly of Bedford Park Boulevard, Marion Avenue, a line 190 feet northeasterly of East 198th Street, Bainbridge Avenue, and a line 100 feet southwesterly of Bedford Park Boulevard;
- 12. changing from an R7-1 District to an R7B District property bounded by:
 - a line 100 feet southwesterly of East Gun Hill Road, Hull Avenue, a line 75 feet northeasterly of East 209th Street, Decatur Avenue, a line 50 feet northeasterly of East 209th Street, a line 100 feet southeasterly of Decatur Avenue, a line 250 feet northeasterly of East 209th Street, Decatur Avenue, a line 305 feet northeasterly of East 209th Street, a line midway between Hull Avenue and Decatur Avenue, a line 100 feet southerly of East Gun Hill Road, a line midway between Decatur Avenue and Webster Avenue, the northwesterly centerline prolongation of East 210th Street, Webster Avenue, a line 130 feet northeasterly of East 205th Street, a line 100 feet southeasterly of Decatur Avenue, East 205th Street, a line 120 feet northwesterly of Webster Avenue, a line 120 feet southwesterly of East 205th Street, Decatur Avenue, a line 210 feet

southwesterly of East 205th Street, a line midway between Hull Avenue and Decatur Avenue, a line 270 feet southwesterly of East 205th Street, Hull Avenue, a line 55 feet northeasterly of East 205th Street, a line midway between Perry Avenue and Hull Avenue, a line 220 feet northeasterly of East 205th Street, Perry Avenue, East 207th Street-Msgr. John C. McCarthy Place, a line 100 feet easterly of Bainbridge Avenue, Reservoir Oval East, Holt Place, Perry Avenue, a line 350 feet southwesterly of East 209th Street, a line midway between Perry Avenue and Hull Avenue, East 207th Street, a line 100 feet southeasterly of Decatur Avenue, a line 50 feet southwesterly of East 209th Street, Hull Avenue, a line 100 feet southwesterly of East 209th Street, Reservoir Oval East, a line 375 feet northeasterly of Holt Place, Perry Avenue, a line 200 feet northeasterly of East 209th Street, and a line midway between Hull Avenue and Perry Avenue; and excluding the area bounded by Hull Avenue, a line perpendicular to the southeasterly street line of Hull Avenue distant 100 feet southwesterly (as measured along the street line) from the point of intersection of the southeasterly street line of Hull Avenue and the southwesterly street line of East 207th Street, a line midway between Hull Avenue and Decatur Avenue, and a line perpendicular to the southeasterly street line of Hull Avenue distant 450 feet southwesterly (as measured along the street line) from the point of intersection of the southeasterly street line of Hull Avenue and the southwesterly street line of East 207th

- b. a line 100 feet southerly of Van
 Courtlandt Avenue, a line midway
 between Bainbridge Avenue and
 Rochambeau Avenue, a line 100 feet
 northwesterly of Bainbridge Avenue, and
 a line 100 feet easterly of East Mosholu
 Parkway North;
- c. East 201st Street, a line 70 feet southeasterly of Briggs Avenue, a line 100 feet southwesterly of East 201st Street, a line midway between Briggs Avenue and Bainbridge Avenue, a line 100 feet northeasterly of Bedford Park Boulevard, and Valentine Avenue;
- d. Valentine Avenue, a line 100 feet southwesterly of Bedford Park Boulevard, Bainbridge Avenue, a line perpendicular to the southeasterly street line of Briggs Avenue distant 325 feet southwesterly (as measured along the street line) from the point of intersection of the southeasterly street line of Briggs Avenue and the southwesterly street line of East 199th Street, a line 125 feet southeasterly of Briggs Avenue, and a line 100 feet southwesterly of East 199th Street;
- Perry Avenue, a line perpendicular to the southeasterly street line of Perry Avenue distant 180 feet southwesterly (as measured along the street line) from the point of intersection of the southeasterly street line of Perry Avenue and the southwesterly street line of East 201st Street, a line 110 feet northwesterly of Marion Avenue, East 201st Street, Decatur Avenue, a line perpendicular to $northwesterly\ street\ line\ of\ Decatur$ Avenue distant 130 feet southwesterly (as measured along the street line) from the point of intersection of the northwesterly street line of Decatur Avenue and the southwesterly street line of East 204th Street, a line midway between Marion Avenue and Decatur Avenue, and a line 100 feet northeasterly and easterly of Bedford Park Boulevard;
- f. Marion Avenue, a line 100 feet southwesterly of Bedford Park Boulevard, a line 120 feet northwesterly of Webster Avenue, East 198th Street, Decatur Avenue, Oliver Place, a line 80 feet northeasterly of Decatur Avenue, and East 199th Street;

g.

Valentine Avenue, a line 100 feet northeasterly of East 198th Street, Bainbridge Avenue, a line 190 feet northeasterly of East 198th Street, Marion Avenue, East 198th Street, a line 100 feet southeasterly of Bainbridge Avenue, a line 100 feet southwesterly of East 198th Street, Bainbridge Avenue, East 197th Street, a line midway between Valentine Avenue and Briggs Avenue, a line 100 feet northeasterly of East 196th Street, Briggs Avenue, a line 150 feet southwesterly of East 197th Street, Bainbridge Avenue, East 196th Street, a line 100 feet northwesterly of Marion Avenue, East 197th Street, Marion Avenue, a line 75 feet southwesterly of East 197th Street, a line 60 feet northwesterly of Decatur Avenue, East 197th Street, a line 90 feet northwesterly of Decatur Avenue, a line 150 feet southwesterly of East 198th Street, Decatur Avenue, a line 130 feet northeasterly of East 197th Street, a line

100 feet southeasterly of Decatur Avenue, East 197th Street, a line midway between Decatur Avenue and Webster Avenue, East 194th Street, Decatur Avenue, a line 100 feet southwesterly of East 193rd Street, a line 150 feet northwesterly of Decatur Avenue, East 193rd Street, Bainbridge Avenue, a line 470 feet northeasterly of Coles Lane, Briggs Avenue, a line 100 feet northeasterly of East 194th Street, a line 150 feet northwesterly of Marion Avenue, a line $350~{
m feet}$ northeasterly of East $194{
m th}$ Street, a line 175 feet southeasterly of Marion Avenue, East 195th Street, Marion Avenue, a line 450 feet northeasterly of East 194th Street, a line 110 feet southeasterly of Bainbridge Avenue, a line 320 feet southwesterly of East 196th Street, a line midway between Valentine Avenue and Briggs Avenue, and a line 100 feet northeasterly of East 194th Street; and

- h. a line 125 feet northeasterly of Coles
 Lane, Poe Place, a line 100 feet
 northeasterly of Coles Lane, Bainbridge
 Avenue, a line perpendicular to the
 northwesterly street line of Marion
 Avenue distant 460 feet northeasterly (as
 measured along the street line) from the
 point of intersection of the northwesterly
 street line of Marion Avenue and the
 northerly street line of East Fordham
 Road, Marion Avenue, the westerly
 prolongation of a line 300 feet northerly of
 East Fordham Road, Bainbridge Avenue,
 Coles Lane, and Briggs Avenue;
- 13. changing from an C4-4 District to an R7B District property bounded by the westerly prolongation of a line 300 feet northerly of Fordham Road, Marion Avenue, and a line perpendicular to the northwesterly street line of Marion Avenue distant 280 feet northeasterly (as measured along the street line) from the point of intersection of the northwesterly street line of Marion Avenue and the northerly street line of East Fordham Road;
- 14. changing from an C8-2 District to an R7B District property bounded by a line 360 feet southerly of East Gun Hill Road, Webster Avenue, the westerly centerline prolongation of East 210th Street, and a line midway between Decatur Avenue and Webster Avenue.
- 15. changing from an R7-1 District to an R7D District property bounded by:
 - a. a line 130 feet northeasterly of East 205th Street, Webster Avenue, a line 100 feet southwesterly of East 204th Street, a line midway between Decatur Avenue and Webster Avenue, East 204th Street, a line 120 feet northwesterly of Webster Avenue, East 205th Street, and a line 100 feet southeasterly of Decatur Avenue;
 - b. East 201st Street, Webster Avenue,
 Botanical Square, Webster Avenue, East
 197th Street, a line 100 feet southeasterly
 of Decatur Avenue, East 198th Street,
 and a line 120 feet northwesterly of
 Webster Avenue;
 - c. East 194th Street, Webster Avenue, a line 100 feet southwesterly of East 193rd Street, and Decatur Avenue;
- 16. changing from an C8-2 District to an R7D District property bounded by:
 - a. a line 320 feet northeasterly of the southeasterly prolongation of the northeasterly street line of East 205th Street, the southeasterly boundary line of a Rail Road right-of-way (New York and Harlem Rail Road), East Mosholu Parkway North and its southerly centerline prolongation, a line midway between Decatur Avenue and Webster Avenue, a line 100 feet southwesterly of East 204th Street, and Webster Avenue;
 - b. Webster Avenue, Botanical Square and its southeasterly centerline prolongation, the southeasterly boundary line of a Rail Road right-of-way (New York and Harlem Rail Road), and Bedford Park Boulevard; and
 - a line midway between Decatur Avenue and Webster Avenue, East 197th Street, Webster Avenue, and East 194th Street;
- 17. changing from a C8-2 District to a C4-4 District property bounded by a line 800 feet northeasterly of East Gun Hill Road, the southeasterly boundary line of a Rail Road right-of-way (New York and Harlem Rail Road), East Gun Hill Road, Newell Street, East 210th Street, Webster Avenue, a line 360 feet southwesterly of East Gun Hill Road, a line midway between Decatur Avenue and Webster Avenue, East 211th Street, and Webster Avenue;
- 18. changing from a C8-2 District to a C4-5D District property bounded by Bedford Park Boulevard, the southeasterly boundary line of a Rail Road right-of-way (New York and Harlem Rail Road), a line perpendicular to the centerline of a Rail Road right-of-way (New York and Harlem Rail Road) distant 1322 feet southwesterly (as measured along the Rail Road right-of-way) from the point of

intersection of the centerline of a Rail Road rightof-way (New York and Harlem Rail Road) and the southwesterly street line of Bedford Park Boulevard, and Webster Avenue;

15

- 19. establishing within a proposed R5D District a C1-4
 District bounded by the westerly centerline
 prolongation of East 207th Street-Msgr. John C.
 McCarthy Place, Bainbridge Avenue, East 205th
 Street, a line 100 feet northeasterly of East 204th
 Street, a line 120 feet northwesterly of Webster
 Avenue, East 204th Street, a line midway between
 Decatur Avenue and Webster Avenue, a line 100
 feet southwesterly of East 204th Street, and a line
 midway between Rochambeau Avenue and
 Bainbridge Avenue;
- 20. establishing within a proposed R7A District a C1-4 District bounded by:
 - a. East 207th Street-Msgr. John C. McCarthy Place, a line 100 feet easterly of Bainbridge Avenue, East 205th Street, and Bainbridge Avenue; and
 - b. a line midway between Marion Avenue and Decatur Avenue, Bedford Park Boulevard, Decatur Avenue, a line 100 feet northeasterly of Bedford Park Boulevard, a line 120 feet northwesterly of Webster Avenue, and a line 100 feet southwesterly of Bedford Park Boulevard;
- 21. establishing within a proposed R7A District a C2-4
 District bounded by Van Courtlandt Avenue East,
 Reservoir Oval East, a line 100 feet easterly of
 Bainbridge Avenue, East 207th Street, the westerly
 centerline prolongation of East 207th Street-Msgr.
 John C. McCarthy Place, and a line midway
 between Rochambeau Avenue and Bainbridge
 Avenue:
- 22. establishing within a proposed R7B District a C2-4
 District bounded by a line 100 feet northwesterly of
 Decatur Avenue, a line midway between East 194th
 Street and East 193rd Street, Decatur Avenue, and
 a line 100 feet southwesterly of East 193rd Street;
- 23. establishing within a proposed R7D District a C2-4 District bounded by
 - a line 320 feet northeasterly of the southeasterly prolongation of the northeasterly street line of East 205th Street, the northwesterly boundary line of a Rail Road right-of-way (New York and Harlem Rail Road), a line 110 feet northeasterly of East 204th Street, a line 100 feet southeasterly of Webster Avenue, East Mosholu Parkway North and its southeasterly centerline prolongation, a line midway between Decatur Avenue and Webster Avenue, East 204th Street, a line 120 feet northwesterly of Webster Avenue, East 205th Street, a line 100 feet southeasterly of Decatur Avenue, a line 130 feet northeasterly of East 205th Street, and Webster Avenue; and
 - b. East 201st Street, Webster Avenue,
 Botanical Square and its southeasterly
 centerline prolongation, the northwesterly
 boundary line of a Rail Road right-of-way
 (New York and Harlem Rail Road),
 Bedford Park Boulevard, Webster
 Avenue, a line 100 feet southwesterly of
 East 193rd Street, Decatur Avenue, East
 194th Street, a line midway between
 Decatur Avenue and Webster Avenue,
 East 197th Street, a line 100 feet
 southeasterly of Decatur Avenue, East
 198th Street, and a line 120 feet
 northwesterly of Webster Avenue; and
- 24. establishing within an existing R8 District a C2-4
 District bounded by East Mosholu Parkway South,
 Webster Avenue, East 201st Street, and a line 120
 feet northwesterly of Webster Avenue;

as shown on a diagram (for illustrative purposes only) dated September 27, 2010 and subject to the conditions of CEQR Declaration E249.

No. 2

CD 7 N 110086 ZRX IN THE MATTER OF an application submitted by the

Department of City Planning pursuant to Section 201 of the New York City Charter, for an amendment of the Zoning Resolution of the City of New York, concerning Appendix F (Inclusionary housing designated areas).

Matter in <u>underline</u> is new, to be added; Matter with # # is defined in Section 12-10; * * * indicates where unchanged text appears in the Zoning Resolution

Article II

Residence District Regulations

Chapter 3

Bulk Regulations for Residential Buildings in Residence Districts

23-144

In designated areas where the Inclusionary Housing Program is applicable

In #Inclusionary Housing designated areas#, as listed in the following table, the maximum permitted #floor area ratios# shall be as set forth in Section 23-942 (In Inclusionary Housing designated areas). The locations of such districts are specified in Section 23-922 (Inclusionary Housing designated areas).

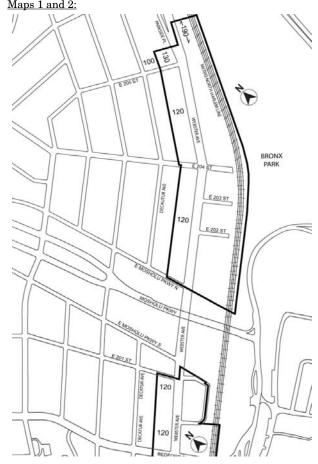
Community District	Zoning District
Community District 1, Bronx	R6A R7-2 R7A R7X R8A
Community District 4, Bronx	R8A R9D
Community District 7, Bronx	$\underline{\text{R7D}}$
Community District 1, Brooklyn	R6 R6A R6B R7A R7-3
Community District 2, Brooklyn	R7A R8A R9A
Community District 3, Brooklyn	R7D
Community District 6, Brooklyn	R7-2
Community District 7, Brooklyn	R7A R8A
Community District 14, Brooklyn	R7A
Community District 3, Manhattan	R7A R8A R9A
Community District 6, Manhattan	R10
Community District 7, Manhattan	R9A
Community District 1, Queens	R7A
Community District 2, Queens	R7X

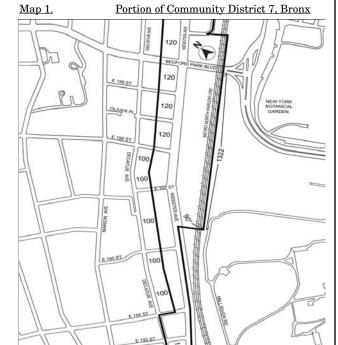
APPENDIX F: Inclusionary Housing Designated Areas

The Bronx

The Bronx Community District 7

In the R7D Districts within the areas shown on the following





Map 2.

Portion of Community District 7, Bronx

NOTICE

On Wednesday, January 5, 2011, at 10:00 A.M., in Spector Hall, at the Department of City Planning, 22 Reade Street, in Lower Manhattan, a public hearing is being held by the City Planning Commission in conjunction with the above ULURP hearing to receive comments related to the Webster Avenue Rezoning **Draft Environmental Impact Statement (DEIS)** concerning Amendments to the Zoning Map and the text of the Zoning Resolution (ZR) within the Bedford Park and Norwood neighborhoods of the Bronx. The zoning map amendment changes portions of 18 blocks currently zoned from C8-2, R7-1, R7-1/C1-3, and R7-1/C2-3 to R7D/C2-4, generally located along Webster Avenue north of East 193rd Street and south of East 205th Street; changes a portion of one block currently zoned C8-2 to C4-5D, generally located along Webster Avenue, north of East 195th Street and south of Bedford Park Boulevard; changes portions of four blocks from C8-2 to C4-4 and R7B generally located along Webster avenue, north of East 210th Street and south of East 213th Street; changes portions of 71 blocks from R7-1, R7-1/C1-3, R7-1/C2-3, R8, R8/C2-3, and C4-4 to contextual districts R4A, R5A, R5B, R5D/C1-4, R6B, R7B, R7B/C1-3, R7B/C2-4, R7A, R7A/C1-3, R7A/C1-

4, R7A/C2-4, and R8/C2-4 generally located northwest of Webster Avenue, North of Fordham Road, southeast of Valentine Avenue, east of Rochambeau Avenue, and south of East Gun Hill Road. The zoning text amendment will establish the Inclusionary Housing program in the R7D and C4-5D districts within the proposed rezoning area in Community District 7. The proposed action will rezone 80 blocks (known as "Webster Avenue Rezoning") generally bounded by the Metro-North Railroad Harlem Line right-of-way to the southeast, Fordham Road and East Kingsbridge Road to the southwest, the Grand Concourse and Jerome Avenue to the northwest, and East Gun Hill Road to the northeast located in Bronx Community Districts 7

This hearing is being held pursuant to the State Environmental Quality Review Act (SEQRA) and City Environmental Quality Review (CEQR), CEQR No. 10DCP035X.

BOROUGH OF BROOKLYN No. 3 WHYTHE AVENUE REZONING

C 070245 ZMK CD 1 IN THE MATTER OF an application submitted by JBJ, LLC pursuant to Sections 197-c and 201 of the New York City Charter for an amendment of the Zoning Map, Section

- 1. changing from an M3-1 District to an M1-4/R6A District property bounded by South 2nd Street, Wythe Avenue, South 3rd Street, and a line 210 feet northwesterly of Wythe Avenue; and
- 2 establishing a Special Mixed Use District (MX-8) bounded by South 2nd Street, Wythe Avenue, South 3rd Street, and a line 210 feet northwesterly of Wythe Avenue;

as shown on a diagram (for illustrative purposes only) dated September 13, 2010 and subject to the conditions of CEQR Declaration E-261.

BOROUGH OF MANHATTAN No. 4 SOHO BID

CD 2 N 110128 BDM ${\bf IN} {\bf \ THE \ MATTER \ OF}$ an application submitted by the Department of Small Business Services on behalf of the SoHo

Business Improvement District pursuant to Section 25-405 of the Administrative Code of the City of New York, as amended, concerning the formation of the SoHo Business Improvement

YVETTE V. GRUEL, Calendar Officer City Planning Commission 22 Reade Street, Room 2E New York, New York 10007 Telephone (212) 720-3370

d22-j5

COMMUNITY BOARDS

■ PUBLIC HEARINGS

No. 12d:

PUBLIC NOTICE IS HEREBY GIVEN THAT the following matters have been scheduled for public hearing by Community Boards:

BOROUGH OF QUEENS

COMMUNITY BOARD NO. 07 - Tuesday, January 10, 2011 at 7:00 P.M., Union Plaza Care Center, 33-23 Union Street, 1st Fl., Flushing, NY

BSA# 192-10-BZ

Location: 39-16 College Point Boulevard Applicant seeks a waiver of the Height Restrictions within the flight obstruction area for a 12-story hotel building.

BSA# 193-10-BZ

Location: 36-27 Prince Street Applicant seeks a waiver of the Height Restrictions within the flight obstruction area for a 12-story hotel building.

PUBLIC NOTICE IS HEREBY GIVEN THAT the following ieduled for public nearing by Community Boards:

BOROUGH OF BROOKLYN

COMMUNITY BOARD NO. 16 - Tuesday, January 4, 2011 at 7:00 P.M., 444 Thomas S. Boyland Street, Brooklyn, NY

#C 070579ZMK

Howard Avenue Rezoning

IN THE MATTER OF an application submitted by S & H Glazer Bros., Inc., pursuant to Sections 197-c and 201 of the New York City Charter for an amendment of the Zoning Map; changing from a C8-2 district to an R6A district property.

BSA# 218-10-BZ

An application to the New York City Board of Standards and Appeals to allow a community facility Use Group 3 school to occupy the 1st, 2nd, 3rd, and 4th Floors of a newly altered building at 123 East 98th Street in a C8-2 zoning district.

d30-j4

FRANCHISE AND CONCESSION **REVIEW COMMITTEE**

■ MEETING

PUBLIC NOTICE IS HEREBY GIVEN THAT the Franchise and Concession Review Committee will hold a Public Meeting on Wednesday, January 12, 2011 at 2:30 P.M. at 22 Reade Street, Spector Hall, Borough of Manhattan.

NOTE: Individuals requesting Sign Language Interpreters should contact the Mayor's Office of Contracts Services, Public Hearings Unit, 253 Broadway, 9th Floor, New York, NY 10007, (212) 788-7490, no later than SEVEN (7) BUSINESS DAYS PRIOR TO THE PUBLIC MEETING. TDD users should call Verizon relay service.

j3-12

IN REM FORECLOSURE RELEASE **BOARD**

MEETING

PUBLIC NOTICE IS HEREBY GIVEN THAT THE IN REM FORECLOSURE RELEASE BOARD will meet on Tuesday, January 11, 2011 at 10:00 A.M., Spector Hall, 22 Reade Street, Main Floor, Borough of Manhattan.

NOTE: Individuals requesting Sign Language Interpreters should contact the Mayor's Office of Contract Services, Public Hearings Unit, 253 Broadway, 9th Floor, New York, New York 10007, (212) 788-7490, no later than SEVEN (7 BUSINESS DAYS PRIOR TO THE PUBLIC MEETING. TDD users should call Verizon relay services.

j3-11

LANDMARKS PRESERVATION COMMISSION

■ PUBLIC HEARINGS

NOTICE IS HEREBY GIVEN THAT PURSUANT to the provisions of 3020 of the New York City Charter and Chapter 3 of Title 24 of the Administrative Code of the City of New York (Sections 25-303 and 25-313) that on Tuesday, January 11, 2011 at 9:30 AM, at the Landmarks Preservation Commission will conduct a public hearing in the Public Meeting Room of the Landmarks Preservation Commission, located at The Municipal Building, 1 Centre Street, 9th Floor North, City of New York with respect to the following proposed Landmark and Landmark Site. Any person requiring reasonable accommodation in order to participate in the hearing should call or write the Landmarks Preservation Commission, [Municipal Building, 1 Centre Street, 9th Floor North, New York, NY 10007, (212) 669-7700] no later than five (5) business days before the hearing. There will also be a public meeting on that day.

ITEM TO BE HEARD

BOROUGH OF MANHATTAN

FREE PUBLIC BATH OF THE CITY OF NEW YORK. 344 East 54th Street (aka 324-348 East 54th Street), Manhattan. Landmark Site: Borough of Manhattan Tax Map Block 1346,

NOTICE IS HEREBY GIVEN that pursuant to the provisions of Title 25, chapter 3 of the Administrative Code of the City of New York (Sections 25-307, 25-308, 25,309, 25-313, 25-318, 25-320) (formerly Chapter 8-A, Sections 207-6.0, 207-7.0, 207-12.0, 207-17.0, and 207-19.0), on Tuesday, **January 18, 2011** at 9:30 A.M. in the morning of that day, a public hearing will be held in the Conference Room at 1 Centre Street, 9th Floor, Borough of Manhattan with respect to the following properties and then followed by a public meeting. Any person requiring reasonable accommodation in order to participate in the hearing or attend the meeting should call or write the Landmarks Commission no later than five (5) business days before the hearing or meeting.

BINDING REPORT

Historic District

BOROUGH OF THE BRONX 11-4500 - Block 2651, lot 23 & 27 -722 Home Street, aka 1146-1148 Jackson Avenue - Morris High School Historic District A vacant lot. Application is to replace a fence.

Community District 3.

CERTIFICATE OF APPROPRIATENESS BOROUGH OF BROOKLYN 10-7380 - Block 261, lot 54 -56 Garden Place, aka 67-73 State Street - Brooklyn Heights

A neo-Grec style rowhouse built circa 1870. Application is to install a railing. Community District 2.

CERTIFICATE OF APPROPRIATENESS BOROUGH OF BROOKLYN 11-4239 -Block 1165, lot 17-286 Park Place - Prospect Heights Historic District A Renaissance Revival style rowhouse with Romanesque Revival style elements designed by William H. Reynolds and built c. 1897. Application is to install rooftop skylights and solar panels, alter the areaway, install a rear yard addition, and modify the rear facade. Zoned R6B. Community District 8.

CERTIFICATE OF APPROPRIATENESS BOROUGH OF BROOKLYN 11-5094-Block 1103, lot 12 -446 14th Street - Park Slope Historic District A late Romanesque Revival style rowhouse built in 1894-95. Application is to legalize the painting of the facade and the installation of a lamppost without Landmarks Preservation Commission permits. Community District 6.

CERTIFICATE OF APPROPRIATENESS BOROUGH OF STATEN ISLAND 11-5352 - Block 955, lot 200 -460 Brielle Avenue - New York City Farm Colony - Seaview Hospital

A group of hospital and dormitory buildings and grounds designed by Raymond F. Almirall and Renwich, Aspinwall & Tucker and built in 1905-1917. Application is to construct a new building. Zoned R3-2/NA-1. Community District 2.

CERTIFICATE OF APPROPRIATENESS

BOROUGH OF MANHATTAN 11-4362 - Block 1400, lot 14 -195-207 Broadway, aka 2-18 Dey Street, aka 170 Fulton Street - American Telephone & Telegraph Building -Individual and Interior Landmark

A neo-Classical style office building designed by William Welles Bosworth and built in phases from 1912-1922. Application is to create a new masonry opening, install a door and partitions, and a fire stair enclosure. Community District 1.

CERTIFICATE OF APPROPRIATENESS

BOROUGH OF MANHATTAN 11-4203 - Block 1400, lot 14 -195-207 Broadway, aka 2-18 Dey Street, aka 170 Fulton Street - American Telephone & Telegraph Building Individual and Interior Landmark

A neo-Classical style office building designed by William Welles Bosworth and built in phases from 1912-1922. Application is to install lighting at the ceiling and to establish a master plan governing the future installation of stairs, signage, displays, light fixtures, partitions, furniture, and power connections. Community District 1.

CERTIFICATE OF APPROPRIATENESS

BOROUGH OF MANHATTAN 11-4117 - Block 215, lot 25 -151 Hudson Street - Tribeca North Historic District A Romanesque Revival style store and loft building designed by Julius Kastner and built in 1894. Application is to install storefront infill. Community District 1.

CERTIFICATE OF APPROPRIATENESS

BOROUGH OF MANHATTAN 11-4013 - Block 13, lot 27 -25 Broadway, aka 13-39 Greenwich Street, aka 1-9 Morris Street - Conard Building - Individual & Interior Landmark A neo-Renaissance style office building designed by Benjamin Wistar Morris with consulting architects Carrere and Hastings and constructed in 1917-21. Application is to install a Con Edison transformer. Community District 1.

CERTIFICATE OF APPROPRIATENESS

BOROUGH OF MANHATTAN 11-4093 - Block 615, lot 21 -252 West 12th Street - Greenwich Village Historic District An Italianate style rowhouse built in 1857. Application is to construct rooftop and rear yard additions, excavate the rear yard, and replace windows. Zoned R6. Community District 2.

CERTIFICATE OF APPROPRIATENESS

BOROUGH OF MANHATTAN 09-2330 - Block 552, lot 63 -69 Washington Place - Greenwich Village Historic District A Greek revival style house built in 1842. Application is to construct a rear yard addition and replace a window. Zoned R7-2. Community District 2.

CERTIFICATE OF APPROPRIATENESS

BOROUGH OF MANHATTAN 10-5631 - Block 550, lot 1 -14A Washington Mews- Greenwich Village Historic District An apartment building designed by J.E. Terhune and built in 1884. Application is to alter the areaway and side facades, replace windows, and construct a roof bulkhead. Zoned R-6. Community District 2.

CERTIFICATE OF APPROPRIATENESS BOROUGH OF MANHATTAN 11-3580 - Block 512, lot 16 -

591 Broadway, aka 164 Mercer Street - SoHo-Cast Iron Historic District

A store and loft building built in 1859. Application is to install painted wall signs. Zoned M1-5B. Community District 2.

CERTIFICATE OF APPROPRIATENESS

BOROUGH OF MANHATTAN 11-1560 - Block 1287, lot 1 -52 West 22nd Street - Ladies' Mile Historic District An Italianate style rowhouse built 1851 and altered in the late 19th century. Application is to enlarge a penthouse addition. Zoned C6-4A. Community District 5.

CERTIFICATE OF APPROPRIATENESS

BOROUGH OF MANHATTAN 10-9484 - Block 1333, lot 23 -5 Tudor City Place - Tudor City Historic District A Tudor Revival style apartment building designed by Fred F. French and built in 1929-30. Application is to establish a master plan governing the future installation of signage. Community District 6.

CERTIFICATE OF APPROPRIATENESS

BOROUGH OF MANHATTAN 11-4175 - Block 1204, lot 11 -51 West 90th Street - Upper West Side/Central Park West Historic District

A Renaissance Revival style rowhouse designed by Henry Andersen and built in 1893-94. Application is to demolish the rear extension and alter the rear facade. Community District 7.

CERTIFICATE OF APPROPRIATENESS

BOROUGH OF MANHATTAN 11-1047 - Block 1416, lot 8 -215 East $61\mathrm{st}$ Street - Treadwell Farm Historic District A rowhouse designed by A. & S. Bussell, built in 1875 and later altered. Application is to construct a rear yard addition, replace windows and alter the facade. Zoned R8B. Community District 8.

CERTIFICATE OF APPROPRIATENESS

BOROUGH OF MANHATTAN 11-3388 - Block 1380, lot 69 -4 East 66th Street - Upper East Side Historic District A neo-Italian Renaissance style apartment building, designed by J.E.R. Carpenter and built in 1919-20. Application is to install new masonry chimneys at the roof. Community District 8.

CERTIFICATE OF APPROPRIATENESS

BOROUGH OF MANHATTAN 10-8688 - Block 1388, lot 7501 -923 Fifth Avenue - Upper East Side Historic District An apartment building designed by Sylvan Bien and built in 1949-51. Application is to alter window openings and construct terrace trellises. Community District 8.

CERTIFICATE OF APPROPRIATENESS

BOROUGH OF MANHATTAN 10-8643 - Block 1399, lot 20 -

851 Lexington Avenue - Upper East Side Historic District Extension

A altered neo-Grec style rowhouse designed by Robert H. Coburn, and built in 1880-1. Application is to legalize the installation of storefront infill without Landmarks Preservation Commission permits. Community District 8.

CERTIFICATE OF APPROPRIATENESS

BOROUGH OF MANHATTAN 11-4128 - Block 1523, lot 9 -123 East 94th Street - Expanded Carnegie Hill Historic District

A neo-Grec style rowhouse, designed by F.S. Barus and built in 1878-79, and altered in 1946-47. Application is to construct a rear yard addition and alter the main entrance and areaway. Community District 8.

CERTIFICATE OF APPROPRIATENESS

BOROUGH OF MANHATTAN 11-0776 - Block 2024, lot 20 -223 West 138th Street - St. Nicholas Historic District A neo-Georgian style rowhouse designed by Bruce Price and Clarence S. Luce and built in 1891-92. Application is to legalize the installation of an areaway fence and parlor floor security grilles without Landmarks Preservation Commission permits. Community District 10.

CERTIFICATE OF APPROPRIATENESS

BOROUGH OF MANHATTAN 11-0187 - Block 2024, lot 113 -243 West 138th Street - St. Nicholas Historic District A neo-Georgian rowhouse built in 1891-92 and designed by Bruce Price and Clarence S. Luce. Application is to legalize the installation of an areaway fence and window security grilles installed without Landmarks Preservation Commission permits. Community District 10.

● j4-17

NOTICE IS HEREBY GIVEN THAT that pursuant to the provisions of Title 25, chapter 3 of the Administrative Code of the City of New York (Sections 25-307, 25-308, 25,309, 25-313, 25-318, 25-320) (formerly Chapter 8-A, Sections 207-6.0, 207-7.0, 207-12.0, 207-17.0, and 207-19.0), on Tuesday, January 4, 2011 at 9:30 A.M. in the morning of that day, a public hearing will be held in the Conference Room at 1Centre Street, 9th Floor, Borough of Manhattan with respect to the following properties and then followed by a public meeting. Any person requiring reasonable accommodation in order to participate in the hearing or attend the meeting should call or write the Landmarks Commission no later than five (5) business days before the hearing or meeting.

CERTIFICATE OF APPROPRIATENESS

BOROUGH OF QUEENS 11-1140 - Block 8051, lot 61-223 Ridge Road - Douglaston Historic District A free-standing Colonial Revival style home designed by Dorothy W. Chapman and built in 1921. Application is to construct an addition and modify the entrance. Zoned R1-1. Community District 11.

CERTIFICATE OF APPROPRIATENESS

BOROUGH OF BROOKLYN 11-3455 -Block 2101, lot 51 -238 Cumberland Street - Fort Greene Historic District A Greek Revival style rowhouse built in the 1850s. Application is to legalize windows installed in noncompliance with Permit for Minor Work 04-2027. Community District 2.

CERTIFICATE OF APPROPRIATENESS

BOROUGH OF BROOKLYN 11-3162 - Block 286, lot 33 -140 Court Street - Cobble Hill Historic District A building built between 1915 and 1917 with a store at the ground floor. Application is to construct a rear yard addition. Zoned R6 in C2-3. Community District 6.

CERTIFICATE OF APPROPRIATENESS

BOROUGH OF BROOKLYN 11-4331 - Block 149, lot 75-9 Dekalb Avenue-Dime Saving Bank-Individual Landmark-Interior Landmark

A neo-Classical style bank building with a designated banking hall built in 1906-08 and enlarged and altered in 1931-32. Application is to replace exterior ATM's, and alter the facade. Community District 2.

CERTIFICATE OF APPROPRIATENESS

BOROUGH OF BROOKLYN 11-4239 - Block 1165, lot 17-268 Park Place - Prospect Heights Historic District A Renaissance Revival style rowhouse with Romanesque Revival style elements designed by William H. Reynolds and built c. 1897. Application is to install rooftop skylights and solar panels, alter the areaway and modify the rear facade. Zoned R6B. Community District 8.

CERTIFICATE OF APPROPRIATENESS

BOROUGH OF BROOKLYN 11-0828 - Block 5237, lot 142-69 Dekoven Court, aka 700 East 17th Street - Fiske Terrace-Midwood Park Historic District

A Queen Anne style house designed by Benjamin Driesler and built in 1903. Application is to legalize the construction of a garage addition commenced without Landmarks Preservation Commission permits. Zoned R1-2. Community District 14.

CERTIFICATE OF APPROPRIATENESS BOROUGH OF MANHATTAN 11-4081 - Block 474, lot 15 -

51 Mercer Street - SoHo-Cast Historic District A garage built in 1940. Application is to install new storefront infill and an HVAC pipe at the front facade. Community District 2.

CERTIFICATE OF APPROPRIATENESS

BOROUGH OF MANHATTAN 11-3308 - Block 231, lot 30-459 Broadway - SoHo-Cast Iron Historic District A store and loft building built in 1861. Application is to legalize and modify work completed in non-compliance with Certificate of Appropriateness 07-3733, Certificate of No Effect 07-4039 and Miscellaneous/Amendment 09-0875. Community District 2.

CERTIFICATE OF APPROPRIATENESS

BOROUGH OF MANHATTAN 11-4242 - Block 485, lot 34-

454 Broome Street, aka 65-67 Mercer Street - SoHo - Cast Iron Historic District

A store building designed by Samuel Warner and built in 1879-80. Application is to replace granite sidewalk slabs with concrete paving. Community District 2.

CERTIFICATE OF APPROPRIATENESS

BOROUGH OF MANHATTAN 11-3020 - Block 635, lot 11-753 Washington Street - Greenwich Village Historic District A Greek Revivial style residence built in 1842 and later altered with a ground floor storefront. Application is to install new storefront infill. Community District 2.

CERTIFICATE OF APPROPRIATENESS

BOROUGH OF MANHATTAN 11-4284 - Block 823, lot 76-62 West 22nd Street - Ladies' Mile Historic District A converted dwelling, built in 1849. Application is to install storefront infill and signage. Community District 5.

CERTIFICATE OF APPROPRIATENESS

BOROUGH OF MANHATTAN 11-3352 - Block 697, lot 31 -259 10th Avenue - West Chelsea Historic District An Industrial Modern style warehouse building designed by Cass Gilbert and built in 1927-28. Application is to alter the ground floor, construct rooftop additions, and install mechanical equipment. Zoned C6-3. Community District 4.

MODIFICATION OF USE AND BULK

BOROUGH OF MANHATTAN 11-3525 - Block 697, lot 31- $259~\mathrm{West}~10\mathrm{th}$ Avenue - West Chelsea Historic District An Industrial Modern style warehouse building designed by Cass Gilbert and built in 1927-28. Application is to request that the Landmarks Preservation Commission issue a report to the City Planning Commission relating to an application for a Modification of Use pursuant to Section 74-711 of the Zoning Resolution. Zoned C6-3. Community District 4.

CERTIFICATE OF APPROPRIATENESS

BOROUGH OF MANHATTAN 11-4327 - Block 1183, lot 2 -515-523 West 26th Street - West Chelsea Historic District A vernacular style factory building designed by Abraham Ratner and built in 1921. Application is to replace windows. Community District 5.

CERTIFICATE OF APPROPRIATENESS

BOROUGH OF MANHATTAN 11-4240 - Block 1185, lot 25-333 West End Avenue - West End Collegiate Historic District A neo-Venetian Gothic style apartment building designed by Emery Roth and built in 1925. Application is to legalize the installation of AC condensers without Landmarks Preservation Commission permits. Community District 7.

CERTIFICATE OF APPROPRIATENESS

BOROUGH OF MANHATTAN 11-3719 - Block 1127, lot 25 -11 West 74th Street - Upper West Side/Central Park West

A Queen Anne style rowhouse with neo-Grec style elements designed by Daniel Burgess and built in 1889-90. Application is to modify a fence and install a barrier-free access lift. Community District 7.

CERTIFICATE OF APPROPRIATENESS

BOROUGH OF MANHATTAN 11-4989 - Block 1128, lot 18 -25 West 75th Street- Upper West Side/Central Park West Historic District

A Renaissance Revival style rowhouse designed by George M. Walgrove and built in 1892-93. Application is to alter the basement entrance and the areaway. Community District 7.

CERTIFICATE OF APPROPRIATENESS

BOROUGH OF MANHATTAN 11-4892 - Block 1211, lot 63- $180~\mathrm{West}~81\mathrm{st}~\mathrm{Street}$ - Upper West Side/ Central Park West Historic District

A Renaissance/Romanesque Revival style apartment building built in 1889-90 designed by A.B. Odgen & Son. Application is to legalize painting limestone without Landmarks Preservation Commission permits. Community District 7.

CERTIFICATE OF APPROPRIATENESS BOROUGH OF MANHATTAN 11-1047 - Block 1416, lot 8-

215 East 61st Street - Treadwell Farm Historic District A rowhouse designed by A. & S. Bussell and built in 1875 and later altered. Application is to construct a rear yard addition, replace windows and alter the facade. Zoned R8B. Community District 8.

CERTIFICATE OF APPROPRIATENESS

BOROUGH OF MANHATTAN 11-3388 - Block 1380, lot 69-4 East 66th Street - Upper East Side Historic District A neo-Italian Renaissance style apartment building designed by J.E.R. Carpenter and built in 1919-20. Application is to install new masonry chimneys at the roof. Community District 8.

CERTIFICATE OF APPROPRIATENESS

BOROUGH OF MANHATTAN 11-3001 - Block 1404, lot 67- $110\ East\ 70th\ Street$ - Upper East Side Historic District A residence originally built in 1869 and altered by Robertson & Potter in 1905 in the simplified Beaux-Arts style. Application is to create an areaway. Community District 8.

CERTIFICATE OF APPROPRIATENESS

BOROUGH OF MANHATTAN 10-8643 - Block 1399, lot 20 -851 Lexington Avenue - Upper East Side Historic District Extension

A altered neo-Grec style rowhouse designed by Robert H. Coburn, and built in 1880-81. Application is to legalize the installation of storefront infill without Landmarks Preservation Commission permits. Community District 8.

CERTIFICATE OF APPROPRIATENESS

BOROUGH OF MANHATTAN 11-4128 - Block 1523, lot 9-123 East 94th Street - Expanded Carnegie Hill Historic

A neo-Grec style rowhouse, designed by F.S. Barus and built in 1878-79, and altered in 1946-47. Application is to construct rear yard addition and alter the main entrance and areaway. Community District 8.

CERTIFICATE OF APPROPRIATENESS

BOROUGH OF MANHATTAN 09-4201 - Block 2067, lot 10-469 West 152nd Street - Hamilton Heights/Sugar Hill Northwest Historic District

A Renaissance Revival style apartment house designed by John P. Leo and built in 1895. Application is to legalize the installation of windows and alterations to the cornice and parapet without Landmarks Preservation Commission permits. Community District 9.

CERTIFICATE OF APPROPRIATENESS

BOROUGH OF MANHATTAN 11-3372 - Block 2067, lot 5 -479 West 152nd Street - Hamilton Heights/Sugar Hill Northwest Historic District

A Renaissance Revival style apartment house designed by John P. Leo and built in 1897. Application is to legalize the installation of windows without Landmarks Preservation Commission permits. Community District 9.

TRANSPORTATION

NOTICE

COMMUTER VAN SERVICE AUTHORITY APPLICATION Bronx/Manhattan

Notice is hereby given that the Department of Transportation has received an application for a commuter van service authority. The applicant proposes to operate a van service in the Boroughs of Bronx and Manhattan. From the Borough of The Bronx bounded on the north by East 181 Street from the Major Deegan Expressway to Walton Avenue, bounded on the east by Walton Avenue from East 181 Street to East 161st Street, bounded on the southwest by East 161 Street from Westchester Avenue to Walton Avenue, bounded on the west by 153rd Street, continuing northwest to Sedgwich Avenue/ the Major Deegan Expressway, bounded on the west by Sedgwich Avenue/ the Major Deegan Expressway to East 181st Street to the Borough of Manhattan bounded on the north by 57th Street from 11th Avenue to First Avenue, bounded on the east by First Avenue from 57th Street to 46th Street, bounded on the south by 46th Street from First Avenue to 11th Avenue, bounded on the west by 11th Avenue from 46th Street to 57th Street. . The applicant is Heng Tong Transportation, Inc. They can be reached at 126-13 11th Avenue 2nd Floor, College Point, New York 11356. The applicant is proposing to use 15 van(s) daily to provide this service 16 hours a day.

There will be a public hearing held on Thursday, January 20, 2011 at The Bronx Borough President's Office, 851 Grand Concourse, Veteran's Memorial Hall, 1st Floor, Bronx, NY 10351 from 2:00 P.M. to 4:00 P.M. and Thursday, January 27, 2011 at the at the Manhattan Borough President's Office, One Centre Street, 19th Floor South, New York, NY 10007 from 2:00 P.M. to 4:00 P.M. for an opportunity to voice your position on this application. In addition, written comments in support or in opposition to this application may be sent to Ms. Dorothy Szorc at the New York City Department of Transportation, Office of Alternative Modes, 55 Water Street - 6th Floor, New York, NY 10041 no later than January 27, 2011. Any written comments received after this date may not be considered. Those opposing the application must clearly specify why the proposed additional van service will not meet present and/or future public convenience and necessity.

PROPERTY DISPOSITION

CITYWIDE ADMINISTRATIVE SERVICES

MUNICIPAL SUPPLY SERVICES

SALE BY AUCTION

PUBLIC AUCTION SALE NUMBER 11001-K

NOTICE IS HEREBY GIVEN of a public auction of City fleet vehicles consisting of cars, vans, light duty vehicles, trucks, heavy equipment and miscellaneous automotive equipment to be held on Wednesday, January 5, 2011 (SALE NUMBER 11001-K). Viewing is on auction day only from 8:30 A.M. until 9:00 A.M. The auction begins at 9:00 A.M.

LOCATION: 570 Kent Avenue, Brooklyn, NY (in the Brooklyn Navy Yard between Taylor and Clymer Streets).

A listing of vehicles to be offered for sale in the next auction can be viewed on our website, on the Friday prior to the sale date at:

http://www.nyc.gov/autoauction

http://www.nyc.gov/autoauctions

Terms and Conditions of Sale can also be viewed at this site.

For further information, please call (718) 417-2155 or

d8-j5

POLICE

OWNERS ARE WANTED BY THE PROPERTY CLERK DIVISION OF THE NEW YORK CITY POLICE DEPARTMENT.

The following listed property is in the custody, of the Property Clerk Division without claimants.

Recovered, lost, abandoned property, property obtained from prisoners, emotionally disturbed, intoxicated and deceased persons; and property obtained from persons incapable of caring for themselves

Motor vehicles, boats, bicycles, business machines, cameras, calculating machines, electrical and optical property, furniture, furs, handbags, hardware, jewelry, photographic equipment, radios, robes, sound systems, surgical and musical instruments, tools, wearing apparel, communications equipment, computers, and other miscellaneous articles.

INQUIRIES

Inquiries relating to such property should be made in the Borough concerned, at the following office of the Property Clerk.

FOR MOTOR VEHICLES

(All Boroughs):

- College Auto Pound, 129-01 31 Avenue. College Point, NY 11354, (718) 445-0100
- Gowanus Auto Pound, 29th Street and 2nd Avenue, Brooklyn, NY 11212, (718) 832-3852
 - Erie Basin Auto Pound, 700 Columbia Street, Brooklyn, NY 11231, (718) 246-2029

FOR ALL OTHER PROPERTY

- Manhattan 1 Police Plaza, New York, NY 10038, (212) 374-4925.
- Brooklyn 84th Precinct, 301 Gold Street, Brooklyn, NY 11201, (718) 875-6675.
- Bronx Property Clerk 215 East 161 Street, Bronx, NY 10451, (718) 590-2806.
- Queens Property Clerk 47-07 Pearson Place, Long Island City, NY 11101, (718) 433-2678.
- Staten Island Property Clerk 1 Edgewater Plaza, Staten Island, NY 10301, (718) 876-8484.

PROCUREMENT

"The City of New York is committed to achieving excellence in the design and construction of its capital program, and building on the tradition of innovation in architecture and engineering that has contributed to the City's prestige as a global destination. The contracting opportunities for construction/construction services and construction-related services that appear in the individual agency listings below reflect that in the individual agency listings below reflect that commitment to excellence.

CITYWIDE ADMINISTRATIVE **SERVICES**

MUNICIPAL SUPPLY SERVICES

■ SOLICITATIONS

Goods

BID EXTENSION: TRUCK, COLLECTION, HYBRID HYDRAULIC - DSNY - Competitive Sealed Bids PIN# 8571100108 - DUE 01-20-11 AT 10:30 A.M.

Use the following address unless otherwise specified in notice, to secure, examine or submit bid/proposal documents, vendor pre-qualification and other forms; specifications/ blueprints; other information; and for opening and reading of bids at date and time specified above.

Department of Citywide Administrative Services 1 Centre Street, Room 1800, New York, NY 10007. Anna Wong (212) 669-8610, fax: (212) 669-7603 dcasdmssbids@dcas.nyc.gov

■ VENDOR LISTS

Goods

ACCEPTABLE BRAND LIST - In accordance with PPB Rules, Section 2-05(c)(3), the following is a list of all food items for which an Acceptable Brands List has been

- 1. Mix, Biscuit AB-14-1:92
- 2. Mix, Bran Muffin AB-14-2:91
- Mix, Corn Muffin AB-14-5:91
- Mix, Pie Crust AB-14-9:91 Mixes, Cake - AB-14-11:92A
- Mix, Egg Nog AB-14-19:93
- Canned Beef Stew AB-14-25:97
- Canned Ham Shanks AB-14-28:91 Canned Corned Beef Hash - AB-14-26:94
- 10. Canned Boned Chicken AB-14-27:91
- 11. Canned Corned Beef AB-14-30:91 12. Canned Ham, Cured - AB-14-29:91
- 13. Complete Horse Feed Pellets AB-15-1:92 14. Canned Soups - AB-14-10:92D
- 15. Infant Formula, Ready to Feed AB-16-1:93
- 16. Spices AB-14-12:95 17. Soy Sauce - AB-14-03:94
- 18. Worcestershire Sauce AB-14-04:94

Application for inclusion on the above enumerated Acceptable Brand Lists for foods shall be made in writing and addressed to: Purchase Director, Food Unit, Department of Citywide Administrative Services, Division of Municipal Supply Services, 1 Centre Street, 18th Floor, New York, NY 10007. (212) 669-4207.

jy17-j4

☞ j4

EQUIPMENT FOR DEPARTMENT OF SANITATION -

In accordance with PPB Rules, Section 2.05(c)(3), an acceptable brands list will be established for the following equipment for the Department of Sanitation:

- A. Collection Truck Bodies
- B. Collection Truck Cab Chassis
- C. Major Component Parts (Engine, Transmission, etc.)

Applications for consideration of equipment products for inclusion on the acceptable brands list are available from: Vendor Relations, Department of Citywide Administrative Services, Division of Municipal Supply Services, 1 Centre Street, 18th Floor, New York, NY 10007. (212) 669-8610.

jy17-j4

OPEN SPACE FURNITURE SYSTEMS - CITYWIDE - In accordance with PPB Rules, Section 2.05(c)(3), an Acceptable Brands List, #AB-17W-1:99, has been established for open space furniture systems.

Application for consideration of product for inclusion on this acceptable brands list shall be made in writing and addressed to: Vendor Relations, Department of Citywide Administrative Services, Division of Municipal Supply Services, 1 Centre Street, 18th Floor, New York, NY 10007, (212) 669-8610.

iv17-i4

CORRECTION

CENTRAL OFFICE OF PROCUREMENT

SOLICITATIONS

Construction / Construction Services

UPGRADE TO VENTILATION SYSTEM – Negotiated Acquisition – PIN# 072201109CPD – DUE 02-01-11 AT 11:00 A.M. - The project is required due to Benjamin Litigation Court Order by the Federal Court. This order requires DOC to upgrade and enhance the ventilation in all six housing areas of Robert N. Davoren Center (RNDC). The Benjamin Litigation stipulates compliance by December 2011. A mandatory site visit will be held Friday, January 7, 2011 at 10:00 A.M. at Rikers Island, Construction Management Unit (CMU). Vendors must complete an Authorization Clearance Request Form and fax to Cassandra L. Dunham at (212) 278-6205 by Tuesday, January 4, 2011 by close of business 4:00 P.M.

Robert N. Davoren Center (RNDC) Mechanical, Electrical and Structural Ventilation System is being upgraded. This Procurement is time sensitive and mandated by Federal Court order. This project is Project Law Agreement (PLA)

Use the following address unless otherwise specified in notice, to secure, examine or submit bid/proposal documents, vendor pre-qualification and other forms; specifications/ blueprints; other information; and for opening and reading of

bids at date and time specified above.

Department of Correction, 75-20 Astoria Boulevard, Suite 160, East Elmhurst, NY 11370. Cassandra Dunham (718) 546-0766, fax: (718) 278-6205, cassandra.dunham@doc.nyc.gov

DESIGN & CONSTRUCTION

CONTRACT SECTION

SOLICITATIONS

Construction / Construction Services

CONSTRUCTION OF SANITARY SEWERS AND APPURTENANCES IN VALHALLA DRIVE, ETC., THE BRONX - Competitive Sealed Bids - PIN# 85011B0076 -DUE 01-26-11 ÅT 11:00 A.M.

PROJECT NO.: SEX20041/DDC PIN: 8502011SE0004C. Experience Requirements.

Bid documents are available at: http://www.nyc.gov/buildnyc. This bid solicitation includes M/WBE participation goal(s) for subcontracted work. For the M/WBE goals, please visit our website at www.nyc.gov/buildnyc see "Bid Opportunities." For more information about M/WBE certification, please call 311 or go to www.nyc.gov/getcertified. Vendor Source ID#: 72239.

 $\it Use the following address unless otherwise specified in$ notice, to secure, examine or submit bid/proposal documents, vendor pre-qualification and other forms; specifications/ blueprints; other information; and for opening and reading of bids at date and time specified above. Bid document deposit -\$35.00 per set. Company check or money order only. No cash accepted. Late bids will not be accepted.

Department of Design and Construction
30-30 Thomson Avenue, 1st Floor, Long Island City, NY 11101. Ben Perrone (718) 391-2614, fax: (718) 391-2615.

HEALTH AND HOSPITALS CORPORATION

The New York City Health and Hospitals Corporation is regularly soliciting bids for supplies and equipment at its Central Purchasing Offices, 346 Broadway, New York City, Room 516, for its Hospitals and Diagnostic and Treatment Centers. All interested parties are welcome to review the bids that are posted in Room 516 weekdays between 9:00 a.m. and 4:30 p.m. For information regarding bids and the bidding process, please call (212) 442-4018.

j1-d31

HEALTH AND MENTAL HYGIENE

SOLICITATIONS

Services (Other Than Human Services)

2 GOTHAM FOOD CONCESSION - Request for Proposals- PIN# 11DC015200R0X00 – DUE 01-25-11 AT 1:00 P.M. -The Department is seeking a concessionaire for provision of food and beverages to approximately 2,700 DOHMH employees and their guests (Cafe Service) within a 900 square food designated area on the 14th floor of DOHMH's new office facility located at 2 Gotham Plaza, Long Island City, Queens. There will be one (1) three-year term, with one (1) three-year option to renew, exercisable at the

Department's sole discretion. No longer term will be considered. This concession wil be operated pursuant to a concession agreement issued by the Department; no leasehold or other proprietary right is offered. A recommended proposal meeting is scheduled for January 10, 2011 at 10:00 A.M. at 125 Worth Street, 3rd Floor Board Room, Room 330, New York, New York 10013.

Use the following address unless otherwise specified in notice, to secure, examine or submit bid/proposal documents, vendor pre-qualification and other forms; specifications/ venuor pre-qualification and other forms; specifications/blueprints; other information; and for opening and reading of bids at date and time specified above.

Health and Mental Hygiene, 125 Worth Street, Room 812, New York, NY 10013. Dorothy Thompson (212) 442-2816, fax: (212) 788-9232, dthomps1@health.nyc.gov

ACCO 93 Worth Street Room 812 New York NY 10013 ACCO, 93 Worth Street, Room 812, New York, NY 10013.

d28-j4

AGENCY CHIEF CONTRACTING OFFICER

SOLICITATIONS

Human / Client Services

NEW YORK/NY III SUPPORTED HOUSING CONGREGATE - Competitive Sealed Proposals - Judgment required in evaluating proposals -

PIN# 81608PO07630 \tilde{R} 0 \tilde{X} 00-R – DUE 03-22-12 AT 4:00 P.M. - The Department is issuing a RFP to establish 3,000 units of citywide supportive housing in newly constructed or rehabilitated single-site buildings for various homeless populations pursuant to the New York III Supported Housing agreement. The subject RFP will be open-ended and proposals will be accepted on an on-going basis. The RFP is available on-line at

http://www.nyc.gov/html/doh/html/acco/acco-rfp-nynycongregate-20070117-form.shtml. A pre-proposal conference was held on March 6, 2007 at 2:00 P.M. at 125 Worth Street, 2nd Floor Auditorium, New York, N.Y. Any questions regarding this RFP must be sent in writing in advance to Contracting Officer at the above address or fax to (212) 219-5865. All proposals must be hand delivered at the Agency Chief Contracting Officer, 93 Worth Street, Room 812, New York, NY 10013, no later than March 22, 2012.

As a minimum qualification requirement for (1) the serious and persistent mentally ill populations, the proposer must be incorporated as a not-for-profit organization, and (2) for the young adult populations, the proposer must document site control and identify the source of the capital funding and being used to construct or renovate the building.

Use the following address unless otherwise specified in notice, to secure, examine or submit bid/proposal documents, vendor pre-qualification and other forms; specifications/ blueprints; other information; and for opening and reading of bids at date and time specified above. Health and Mental Hygiene, 93 Worth Street, Room 812 New York, NY 10013. Huguette Beauport (212) 219-5883

o1-m21

HOMELESS SERVICES

OFFICE OF CONTRACTS AND PROCUREMENT

fax: (212) 219-5890, hbeaupor@health.nyc.gov

SOLICITATIONS

Human / Client Services

CORRECTION: TRANSITIONAL RESIDENCES FOR HOMELESS/ DROP-IN CENTERS - Competitive Sealed Proposals - Judgment required in evaluating proposals -PIN# 071-00S-003-262Z - DUE 06-27-11 AT 10:00 A.M. -CORRECTION: The Department of Homeless Services is soliciting proposals from organizations interested in developing and operating transitional residences for homeless adults and families including the Neighborhood Based Cluster Residence and drop-in centers for adults. This is an open-ended solicitation; there is no due date for

Use the following address unless otherwise specified in notice, to secure, examine or submit bid/proposal documents, vendor pre-qualification and other forms; specifications/ blueprints; other information; and for opening and reading of bids at date and time specified above.

Department of Homeless Services, 33 Beaver Street 13th Floor, New York, NY 10004. Marta Zmoira (212) 361-0888, mzmoira@dhs.nyc.gov

HOUSING AUTHORITY

PURCHASING DIVISION SOLICITATIONS

SCO - FURNISHING ELECTRICAL WIRING DEVICES Competitive Sealed Bids – RFQ# 27685,1 AS DUE 01-19-11 AT 10:40 A.M.

Use the following address unless otherwise specified in notice, to secure, examine or submit bid/proposal documents, vendor pre-qualification and other forms; specifications/ blueprints; other information; and for opening and reading of bids at date and time specified above.

Housing Authority, 23-02 49th Avenue, 5th Floor SCOD Long Island City, NY 11101. Bid documents available via

 $http://www.nyc.gov/html/nycha/html/business/goods_materials.$ shtml Atul Shah (718) 707-5450.

JUVENILE JUSTICE

SOLICITATIONS

Human / Client Services

PROVISION OF NON-SECURE DETENTION GROUP HOMES - Negotiated Acquisition - Judgment required in

evaluating proposals - PIN# 13010DJJ000 - DUE 06-30-11 AT 5:00 P.M. - ACS Division of Youth and Family Justice is soliciting applications from organizations interested in operating non-secure detention group homes in New York City. This is an open-ended solicitation; applications will be accepted on a rolling basis until 5:00 P.M. on 6/30/11.

Use the following address unless otherwise specified in notice, to secure, examine or submit bid/proposal documents, vendor pre-qualification and other forms; specifications/ blueprints; other information; and for opening and reading of bids at date and time specified above.

Department of Juvenile Justice, 150 William Street, 9th Floor. New York, NY 10038. Patricia Chabla (212) 341-3505, fax: (212) 341-3625, Patricia.chabla@dfa.state.ny.us

d15-j29

PARKS AND RECREATION

REVENUE AND CONCESSIONS

■ SOLICITATIONS

Services (Other Than Human Services)

DEVELOPMENT, OPERATION AND MAINTENANCE OF A SPORTS/RECREATION AND FOOD SERVICE $\textbf{FACILITY}-Competitive \ Sealed \ Proposals-Judgment$ required in evaluating proposals - PIN# X39-O-2010 -DUE 02-16-11 AT 3:00 P.M. - At Turtle Cove, in Pelham Bay Park. Bronx.

There will be a recommended proposer meeting and site tour on Friday, January 21, 2011 at 11:00 A.M. We will be meeting at the proposed concession site (Block# 5650 and Lot# 1), which is located at 1 City Island Road, Pelham Bay Park, Bronx. If you are considering responding to this RFP, please make every effort to attend this recommended meeting.

TELECOMMUNICATION DEVICE FOR THE DEAF (TDD) 212-504-4115

 $\it Use the following address unless otherwise specified in$ notice, to secure, examine or submit bid/proposal documents, vendor pre-qualification and other forms; specifications/ blueprints; other information; and for opening and reading of bids at date and time specified above.

 $Parks\ and\ Recreation,\ The\ Arsenal\text{-}Central\ Park$ 830 Fifth Avenue, Room 407, New York, NY 10021. Alexander Han (212) 360-1397, fax: (212) 360-3434, alexander.han@parks.nyc.gov

☞ j4-18

POLICE

CONTRACT ADMINISTRATION UNIT

■ INTENT TO AWARD

Goods

MINNESOTA MULTIPHASIC, PERSONALITY INVENTORY - 2 RESTRUCTURED FORM (MMPI-2-RF) AND ANSWER SHEETS - Sole Source - Available only from a single source - PIN# $056110000739 - DUE\ 01-10-11$ AT 2:00 P.M. - The New York City Police Department intends to enter into Sole Source negotiations with NCS Pearson, Inc., located at 5601 Green Valley Drive, Bloomington, MN 55437, for the provision of a psychological test called the Minnesota Multiphasic Personality Inventory-2-Restructured Form (MMPI-2-RF) and the accompanying Answer Sheets for the test. Any entity which believes that it can provide the required services is invited to indicate such interest by letter. The letter should be sent to Jordan Glickstein, Deputy ACCO, NYPD Contract Amdinistration Unit, 51 Chambers Street, Room 310, New York, NY 10007, and must be received on or before Monday, January 10, 2011 at 2:00 P.M. Please note that it is anticipated that since the items being purchased are goods that any final contract would be entered into with the New York City Department of Citywide Administrative Services.

Pursuant to Section 3-05 (b) of the NYC Procurement Policy Board Rules, the ACCO has made a determination that a Sole Source procurement is justified due to the following circumstances: NCS Pearson, Inc. is the sole provider of the MMPI-2-RF tests and answer sheets. NCS Pearson, Inc. is the exclusive licensee of the University of MN Press for the distribution of the copyrighted MMPI-2-RF test in the United States. Thus, no other entity can provide the required materials to the NYPD.

Use the following address unless otherwise specified in notice, to secure, examine or submit bid/proposal documents, vendor pre-qualification and other forms; specifications/ blueprints; other information; and for opening and reading of bids at date and time specified above.

Police Department, 51 Chambers Street, Room 310, New York, NY 10007. Jordan Glickstein (646) 610-5753, fax: (646) 610-5224, jordan.glickstein@nypd.org

d29-i5

SCHOOL CONSTRUCTION AUTHORITY

CONTRACT ADMINISTRATION ■ SOLICITATIONS

Construction Related Services

SPECIAL AND PROGRESS INSPECTION SERVICES -

Request for Proposals – PIN# 11-00043R – DUE 01-25-11 AT 2:00 P.M. – Please see attachment on City Record Online for additional details.

 $\it Use the following address unless otherwise specified in$ notice, to secure, examine or submit bid/proposal documents, vendor pre-qualification and other forms; specifications/ blueprints; other information; and for opening and reading of bids at date and time specified above. School Construction Authority, 30-30 Thomson Avenue, 1st Floor, Long Island City, NY 11101.
Donald Mezick (718) 752-5479, fax: (718) 752-3479, dmezick@nycsca.org

SMALL BUSINESS SERVICES

AWARDS

Human/Client Services

OPERATE A BUSINESS SOLUTIONS CENTER -Competitive Sealed Proposals – Judgment required in evaluating proposals - PIN# 80111P0001001 – AMT: \$1,582,200.00 – TO: DB Grant Associates, Inc., 60 Madison Ávenue, Suite 703, New York, NY 10010.

AGENCY RULES

ENVIRONMENTAL PROTECTION

NOTICE

Promulgation of Chapter 1 of Title 15 of the Rules of the City of New York Rules Governing the Asbestos Control Program

NOTICE IS HEREBY GIVEN PURSUANT TO THE AUTHORITY VESTED IN THE Commissioner of Environmental Protection by Section 1043 and 1403(c) of the Charter of the City of New York, and Section 24-146.1 of the Administrative Code of the City of New York, and in accordance with the requirements of Section 1043 of the Charter of the City of New York, that the Department of Environmental Protection promulgates a rule governing the Asbestos Control Program within the City of New York (15 RCNY 1-01 et seq.) These amendments were proposed and published on November 5th, 2010 in the City Record. The required hearing was held on December 6th, 2010.

Statement of Basis of Purpose

The amendments to Section 1-01 et seq. further clarify the meaning of definitions and concepts that are used in Chapter 1. The amendments to the definitions contained in Section 1-02 have been amended to provide the types of material referenced within this chapter. Section 1-23 has been amended to reflect the activities that are eligible for an asbestos exemption certification form. Section 1-26 has been amended to provide the items that must be contained in the work place safety plan which are contingent upon the size and scope of the asbestos project. Section 1-109 has been amended to provide guidance as to when abatement should not be performed. The remaining sections have been amended to further explain in detail specific requirements as well as to correct typographical inaccuracies.

Chapter 1 of Title 15 of the Rules of the City of New York is enacted to read as follows:

Section one. Section 1-02 of Title 15 of the Rules of the City of New York is amended to read as follows:

§ 1-02 Definitions.

Asbestos project. "Asbestos project" shall mean any form of work performed in a building or structure or in connection with the replacement or repair of equipment, pipes, or <u>electrical equipment not located in a building or structure</u> which will disturb (e.g., remove, enclose, encapsulate) more than 25 linear feet or more than 10 square feet of asbestoscontaining material.

Building materials. "Building materials" shall mean any and all [manmade] materials listed as Presumed Asbestos Containing Materials (PACM) and Suspect Miscellaneous ACM in NYSDOL ICR 56, including but not limited to interior and exterior finishes, equipment, [bricks, mortar, concrete,] plaster, roofing, flooring, caulking, sealants, tiles, insulation, and [outdoor paving such as sidewalks, paving tiles and asphalt] mortar and refractory bricks used in the construction of boilers.

Log. "Log" shall mean an official record, maintained by the abatement contractor, of all activities that occurred during the project. At a minimum, the log shall identify the building owner, agent, contractor, and workers, and other pertinent information including daily activities, cleanings and waste transfers, names and certificate numbers of asbestos handler supervisors and asbestos handlers; results of inspections of decontamination systems, barriers, and negative pressure ventilation equipment; summary of corrective actions and repairs; work stoppages with reason for stoppage; manometer readings at least twice per work shift; daily checks of emergency and fire exits and any unusual events.

Obstruction. "Obstruction" shall mean the blocking of a means of egress with any temporary structure or barrier. [A double layer of fire-retardant 6-mil plPolyethylene sheeting shall not be considered an obstruction when it is prominently marked [as an exit] with [photoluminescent] exit signage or paint and cutting tools (knife, razor) are attached to the work area side of the sheeting for use in the event that the sheeting must be cut to permit egress. A corridor shall not be considered obstructed when there is a clear path measuring at least three (3) feet wide.

Work place safety plan. "Work place safety plan" shall mean [construction] documents prepared by a registered design professional and submitted for review by DEP in order to obtain an asbestos abatement permit. Such plan shall include, but not be limited to, plans, sections, and details of

the work area clearly showing the extent, sequence, and means and methods by which the work is to be performed.

§2. Subdivision (c) of Section 1-15 of Title 15 of the Rules of the City of New York is amended to read as follows:

\$1-15 Renewal of Asbestos Handler Supervisor Certificate.

(c) An applicant denied a certificate on any grounds other than failure to complete a certificate application or failure to meet the minimum requirements set forth in these rules may request a hearing before the commissioner or his/her designee to contest said denial by submitting a written request for such hea[d]ring within ten days of receipt of denial.

§3. Paragraph four of Subdivision (h) of Section 1-16 of Title 15 of the Rules of the City of New York is deleted to read as follows:

§1-16 Asbestos Investigator Certificate.

- [(4) Use of personal valid "professional engineer" or "registered architect" seal in lieu of investigators' seal by certified investigators is allowed.]
- §4. The initial paragraph, paragraphs one and four, of subdivision (b) of Section 1-22 of Title 15 of the Rules of the City of New York are amended to read as follows:

§1-22 Projects Requiring Certification to the Department of Buildings.

- (b) In accordance with section 28-106.1 of the Administrative Code, the building owner or his/her authorized agent shall submit one of the following certifications to the Department of Buildings except as set forth below:
- (1) Asbestos Assessment Report. If the building (or portions thereof) affected by the work are free of asbestos-containing material or the amount of ACM to be abated constitutes a minor project, an asbestos assessment report (Form ACP-5) completed, signed, and sealed by a DEP-certified asbestos investigator, along with a fee of [25]47.00 shall be submitted to [DOB] <u>DEP</u> prior to construction document approval and to any amendment of the construction document approval which increases the scope of the project to include (a) work area(s) not previously covered.
- (4) An Asbestos Project Conditional [Close-out] <u>Completion</u> Form. If an asbestos project has been performed but would be subject to the procedures of section 1-26(c)(2)(ii), a copy of the asbestos project conditional [close-out] <u>completion</u> form issued to the building owner or its authorized representative by DEP shall be submitted to DOB prior to the issuance of a DOB permit and to any amendment of the underlying construction document approval which increases the scope of the project to include (a) work area(s) not previously covered.
- §5. Subdivisions (a) (b) and (c) of Section 1-23 of Title 15 of the Rules of the City of New York are amended to read as follows:

§1-23 Alterations/Renovations/Modifications.

(a) As early as possible before an alteration, renovation, modification, demolition, or plumbing work takes place, or changes in such work occur, the building owner shall be responsible for having an asbestos survey performed by a DEP-certified asbestos investigator to determine[ing] the absence or presence of asbestos-containing material which may be disturbed during the course of the work. The owner of the building or authorized agent shall comply with the notification requirements of section 1-25 regarding asbestos-containing material.

(b) Asbestos Exemption Certification (ASB4 Form). Where the work to be performed requires a permit to be issued by the Department of Buildings, an asbestos exemption certification (ASB4 Form) may be submitted to the Department of Buildings in accordance with section 1-22(b)(2) of these rules where the applicant for construction document approval certifies that:

- (1) the permit sought does not involve the performance of any physical work, such as permits for zoning lot subdivisions, zoning lot reapportionment, or changes in the certificate of occupancy; or
- (2) no existing building materials are to be disturbed by the proposed work[.]; <u>or</u>
- (3) the activities being performed include work on one of the following:

Awnings

Cranes not anchored to building or structure

Emergency power not involving hard wiring, e.g. battery packs

Exterior concrete work (e.g. sidewalks, curb cuts, traffic islands) except if waterproofing compound is present

Exterior scaffolding not anchored to building or structure

Exterior trenching and drainage

Ground-mounted flagpoles

New storefronts in existing masonry openings (no disturbance of existing building)

Radio antennas (free-standing towers)

Relocating free-standing parking lot sheds

Replacing rooftop air conditioning (no modification of ductwork or disturbance of building)

Roadway asphalt

Sealing unsafe or abandoned buildings with cinderblock and mortar

Sidewalk sheds, bridges, fences, elevators, hoists and café signs (no penetration of building materials)

Street furniture, e.g. candy or newsstands, bus shelters, kiosks

Installation of new outdoor swimming pool

 $\underline{Free\text{-standing tents}}$

Erection of temporary structures (e.g. trailers) with electric/water lines only

- (c) Asbestos Assessment Report (ACP-5 Form). If, after a survey performed by a DEP-certified asbestos investigator, it is determined that the building (or portion thereof) affected by the work is free of asbestos-containing material or the amount of ACM to be abated constitutes a minor project, said asbestos investigator shall complete, sign, and affix his or her seal to the asbestos assessment report (ACP-5 Form) which shall be submitted with an fee of \$[25]47.00 [together with the appropriate Department of Buildings application forms] to [the Department of Buildings] <u>DEP</u> in accordance with section 1-22(b)(1) of these rules.
- §6. Paragraph 14 of subdivision (a) is deleted and paragraph one of subdivision (b) of Section 1-26 of Title 15 of the Rules of the City of New York is amended, a new paragraph three of subdivision (b) has been added, paragraph four of subdivision (b) is amended and renumbered and subdivisions (c) and (g) are amended to read as follows:

\S 1-26 Asbestos Abatement Permit.

- (a) *Permit required*. An asbestos abatement permit authorizing the performance of construction work shall be required for asbestos projects involving one or more of the following activities:
- [(14) Any abatement activity that requires immediate construction work that would otherwise requires a permit from the Department of Buildings.]
- (b) Work Place Safety Plan.
 - (1) Plan required. For projects requiring an asbestos abatement permit due to one or more of the activities listed in (a) (1-9), [and (a) (14)] the building owner or its authorized representative shall submit, together with the asbestos project notification, a work place safety plan (WPSP) and any other applicable construction documents, which shall be prepared by a registered design professional, and a permit fee as specified in subsection (g).
 - (3) Plan requirements. The WPSP shall include, but not be limited to, the following items, depending on the size and scope of the asbestos project:
 - (i) Floor plans showing the locations of all asbestos project work areas in the building.
 - (ii) Floor plans indicating the locations of any components of the fire alarm system which have been deactivated, and setting forth mitigation measures to be implemented for the duration of the
 - (iii) Floor plans indicating the locations of obstructed or removed exit signage and lighting and setting forth mitigation measures to be implemented for the duration of the project.
 - (iv) Floor plans indicating the locations of any obstructed means of egress or required exit and setting forth mitigation measures to be implemented for the duration of the project.
 - (v) Floor plans or riser diagrams indicating the locations of any disengaged or removed components of the fire protection system and setting forth mitigation measures to be undertaken for the duration of the project.
 - (vi) A written description of all measures
 taken to mitigate compromised fire
 protection systems or means of egress,
 including but not limited to surveillance
 by a fire watch and an action plan setting
 forth procedures to be taken for the safety
 of building occupants in the event of an
 emergency.
 - (vii) If the asbestos project is being performed in a building where any dwelling unit is to be occupied for the duration of the permit, the WPSP shall include a tenant protection plan as required by chapter 1 of Title 28 of the Administrative Code.
 - (viii) A list of all non asbestos contractors who will perform work on the project.
 - [(3)] (4) Approval. The documents submitted pursuant to subsection (b) will be

reviewed by DEP's asbestos technical review unit (A-TRU) and by any other relevant city agencies. Upon approval by A-TRU, DEP will issue an asbestos abatement permit to the building owner or its authorized representative.

(c) Inspections required. (1) All inspections required pursuant to Title 28 of the Administrative Code, including but not limited to special inspections required by Chapter 17 of the Building Code, shall be performed by a registered design professional who is independent of the abatement contractor.

(g) Permit fee. The WPSP, asbestos abatement permit construction documents, as applicable, shall be accompanied by a filing fee, as follows:

Project Size	Fee
[25 to] Small projects up to 99 linear	\$100
feet or [10 to] 49 square feet of ACM	
100 to 259 linear feet or 50 to 159	\$300
square feet of ACM	
Large projects up to 1000 square/	\$500
linear feet of ACM	
1000 to 4999 square/linear feet of ACM	\$700
5000 to 9999 square/linear feet of ACM	\$1100
10,000 or more square/linear feet of ACM	\$1300

§7. Paragraph one of subdivision (a) of Section 1-36 of the Title 15 of the Rules of the City of New York is amended to read as follows:

$\$1\mbox{-}36$ Persons Qualified to Perform Sampling and Analysis.

- (a) Sampling and analysis shall be performed by:
- (1) a third party who is contracted by the building owner, holds a current NYSDOL asbestos handling license, and is completely independent of all parties involved in the asbestos project. The third party who conducts air sampling on an asbestos project shall not be a subcontractor of the abatement contractor, and shall not have any business, personal, or other relationship with the abatement contractor. The building owner shall select and hire the air monitoring firm without recommendation or reference from the abatement contractor. It shall be a violation of this subsection, chargeable against the abatement contractor, the air monitoring firm, and the building owner, for an air monitoring firm to conduct air monitoring on an asbestos project where there is a business or personal relationship between the abatement contractor and the air monitoring firm. It shall be considered prima facie evidence of a business or personal relationship between an abatement contractor and an air monitoring firm when the same firm performs air monitoring on all or virtually all of a given abatement contractor's projects. The person who conducts sampling shall [possess a valid] be currently certified as a $\,$ New York State Asbestos Project Air Sampling Technician [Certificate] when performing air sampling. Failure to produce the certificate upon request shall be a violation chargeable against the individual conducting the sampling; or
- §8. Subdivision (f) of Section 1-37 of Title 15 of the Rules of the City of New York have been amended and renumbered to read as follows:

§1-37 Sampling Equipment Requirements.

- (f) A project air sampling log shall be created and maintained in a bound notebook by the air monitoring company. The project air sampling log shall be available at the work site. A copy of the log shall be submitted to the department within 24 hours of request. The log shall contain the following information for all area air samples collected on the asbestos project:
 - (1) Name of the firm and the certified air sampling technician performing the project air sampling, per work shift or day for all area air samples collected.
 - (2) Dates of project air sample collection, per work shift or day of area air samples, with appropriate reference to the work area to which the air samples apply.
 - (3) Sample location sketch, identifying all project air sample locations, per work shift or day of area air samples.
 - [(4) Identifying information for each area air sample collected.]
 - [(5) Sampling time and duration for each area air sample collected.]
 - [(6)] (4) Flow rate primary or secondary calibration device identification number, method of flow rate primary or secondary device calibration and date of last calibration, per work shift or day of area air samples.
 - [(7)] (5) Flow rate of sampling pumps with pre and post calibration listed for each area air sample collected.
 - [(8) Chain of custody for each workshift or day of area air samples.]

§9. Subdivision (a), paragraph 3 of subdivision (b), and subdivisions (c) and(d) of Section 1-41 of Title 15 of the Rules of the City of New York are amended to read as follows:

§1-41 Air Sampling Schedule. (a) At a minimum, air sampling shall be conducted in accordance with the following schedule:

Abatement Activity	Pre- Abatement	During Abatement	Post- Abatement	
Equal to or Greater than 10,000 ft. 2 or 10,000 linear ft. of ACM per work area	PCM	PCM	TEM	
Less than 10,000 ft. 2 or 10,000 linear ft. of ACM	PCM	PCM	PCM	
	Pre- Abatement	During Abatement	Post Abatemen	t

	Pre-	During		Post
	Abatement	Abatemen	ıt	Abatement
	Large Asbestos Projects			
1.	Full Containment	10	5	10
2.	Glovebag inside Tent	5^{a}	5^{a}	5 ^a
3.	Exterior Foam and Vertical Surfac	es —-	5^{c}	5[c] <u>d</u>
4.	Interior Foam	10	5^{c}	10 ^d
	Small Asbestos Projects			
1.	Full Containment	6	3	6
2.	Glovebag inside Tent	3^{b}	3p	3b
3.	Tent	$3^{\mathbf{b}}$	3^{b}	3b
4.	Exterior Foam and Vertical Surfac	es —-	3^{c}	3^{d}
5.	Interior Foam	6	3^{c}	6 ^d
	Minor Projects			
1.	Glovebag inside Tent			1 ^d
2.	Tent			1^{d}
3.	Exterior Foam and Vertical Surfac	es —-		1 ^d
4.	Interior Foam			1^{d}

- a if more than three (3) tents then two (2) samples required per enclosure.
- $^{\mbox{\scriptsize b}}\,$ if more than three (3) tents then one (1) sample required per enclosure.
- c samples shall be taken within the work area(s).
- d area sampling is required only if:
- visible emissions are detected during the project
- during-abatement area sampling results exceeded 0.01 f/cc or the pre abatement area sampling result(s) for interior projects where applicable.
- work area to be reoccupied is an interior space at a school, healthcare,

Note: TEM is acceptable wherever PCM is required.

- (b) Pre-Abatement. Prior to commencement of abatement activities, the number of samples specified below shall be taken during normal occupancy activities and circumstances at the work site. Samples shall be taken at the following locations:
- (3) For large [or] and small asbestos projects employing the glovebag procedure within a tent, a minimum of five and three samples, respectively, or two samples per enclosure if more than three enclosures.
- (c) During abatement. Frequency and duration of the air sampling during abatement shall be representative of the actual conditions during the abatement. Area sampling shall be conducted daily and continuously during a work shift. If more than one daily work shift is required to accomplish the work, area sampling shall be performed on each work shift. Area sampling is not required on days when there are no abatement activities. For project air samples collected during the abatement, the period of time permitted between completion of air sample collection and receipt of results on the job site shall not exceed 48 hours. The following minimum schedule of samples shall be required during the work shift.
- (1) For large asbestos projects employing full containment, area air sampling shall be performed at the following locations:
 - One area sample within five feet of the (ii) uncontaminated entrance to each worker decontamination and waste decontamination enclosure system, or parallel worker and waste decontamination system, if applicable; and
- For large asbestos projects involving interior foam (2)method, area air sampling shall be performed at the following sampling locations:
 - One area sample taken within five feet of the uncontaminated entrance to each worker decontamination and waste decontamination enclosure system, or parallel worker and waste decontamination system, if applicable.
- (3) For large asbestos projects involving exterior foam method or removal of ACM from vertical surfaces, a minimum of five continuous area samples shall be taken concurrently with the abatement for each work area using the following minimum requirements:
 - [Three] Four area samples inside the work area and remote from the decontamination systems.
 - One area sample taken within five feet of the (ii) uncontaminated entrance to each worker decontamination and waste decontamination enclosure system, or parallel worker and waste decontamination system, if applicable.
- For large asbestos projects employing the glovebag (4) procedure within a tent, a minimum of five continuous air samples shall be taken concurrently with the abatement for each work area, unless there are more than three enclosures, in which case two area samples per enclosure are required.
 - One area sample taken within five feet of the uncontaminated entrance to each worker decontamination and waste decontamination

- enclosure system, or parallel worker and waste decontamination system, if applicable.
- (5) For small asbestos projects employing full containment, a minimum of three continuous area samples shall be taken concurrently with the abatement for each work area at the following
 - One area sample taken within five feet of the uncontaminated entrance to each worker decontamination and waste decontamination $enclosure\ system, \underline{or\ parallel\ worker\ and\ waste}$ decontamination system, if applicable.
- (6) For small asbestos projects involving the use of foam method on the exterior of a building or the removal of ACM from exterior surfaces, a minimum of three continuous area samples shall be taken concurrently with the abatement for each work area at the following locations:
 - One area sample taken within five feet of the uncontaminated entrance to each worker decontamination and waste decontamination enclosure system, or parallel worker and waste decontamination system, if applicable.
- (7) For small asbestos projects using the tent procedure (with or without the use of glovebags), a minimum of three area samples shall be taken concurrently with the abatement for each work area unless there are more than two enclosures, in which case one sample per enclosure is required.
 - One area sample taken within five feet of the uncontaminated entrance to each worker decontamination and waste decontamination enclosure system, or parallel worker and waste decontamination system, if applicable.
- (8)For small asbestos projects employing interior foam procedures, a minimum of three continuous area samples shall be taken concurrently with the abatement for each work area at the following
 - (ii) One area sample taken within five feet of the uncontaminated entrance to each worker decontamination and waste decontamination enclosure system, or parallel worker and waste decontamination system, if applicable.
- (d) Post-abatement. Post-abatement clearance air monitoring shall include at a minimum the number of area samples specified below, to be taken for each homogeneous work area.
- (1) For small asbestos projects:
 - involving tent procedure (with or without the use of glovebags), three area samples inside each work area or one area sample inside each tent if there are more than three tents;
 - involving exterior foam method or removal from vertical surfaces, three area samples inside the restricted area beneath and/or immediately adjacent to the work area, only if visible emissions were detected during the project, or abatement area samples exceeded 0.01 f/cc.
- (2) For large asbestos projects,
 - involving exterior foam method or removal from vertical surfaces, five area samples inside the restricted area beneath and/or immediately adjacent to the work area, only if visible emissions were detected during the project, or abatement area samples exceeded 0.01 f/cc.
- §10. Subdivision (d) of Section 1-42 of Title 15 of the Rules of the City of New York is amended to read as follows:
- §1-42 Monitoring Requirements. Monitoring requirements and procedures for other than post-abatement clearance air monitoring are as follows:
- (d) In accordance with the above criteria, area samples (see §1-41) shall conform to the following schedule:

Area Samples for Analysis by	Minimum Volume	Flow Rate
PCM 25 mm	560 [Liters]	5 to 15 liters/min.
TEM 25 mm	560 [Liters]	1 to 10 liters/min.
TEM 37 mm	1250 [Liters]	1 to 10 liters/min.

- §11. Paragraph one of subdivision (a) of Section 1-43 of Title 15 of the Rules of the City of New York is amended to read as
- §1-43 Post-Abatement Clearance Air Monitoring. Post-abatement clearance air monitoring requirements
- (a) (1) Sampling shall not begin until a visual inspection, conducted by a project monitor [employed by the air monitoring company] who is independent of the abatement contractor and by the asbestos handler supervisor, confirms that all containerized waste has been removed from work and holding areas and there is no visible ACM debris or residue on or about all abated surfaces; and
- §12. Paragraph three of subdivision (f) of Section 1-51 of Title 15 of the Rules of the City of New York is amended to read as follows:

§1-51 Worker Protection Requirements.

- The contractor shall have available the following information at the work place:
- (3) A copy of these Rules, the most recent Asbestos [Project Notification (Form ACP-7) filed including amendments] Abatement Notice (Form ACP-13), permits, any variance application (Form ACP-9) and DEP approval thereof, and
- §13. Subdivision (k) of Section 1-61 of Title 15 of the Rules of the City of New York is amended to read as follows:
- §1-61 Materials and Equipment. The materials and equipment used during all abatement activities shall conform with the following:
- (k) [Materials] Plastic sheeting used in the construction of temporary enclosures shall be [noncombustible or] fireretardant in accordance with NFPA 701 [and 255]. Wood or other materials used in the construction of temporary enclosures shall be noncombustible or fire-retardant in accordance with NFPA 255, ASTM D-2898, ASTM E84, and <u>UL 723.</u>
- §14. Paragraph one of subdivision (g) and paragraph four of subdivision (o) and subdivisions (k), (l), (u),(v) and (z) of Section 1-81 of Title 15 of the Rules of the City of New York are amended to read as follows:

§1-81 General Work Place Preparation Requirements.

- (g) All boilers and other equipment within the work area shall be shut down, locked out, and tagged out and the burner/boiler/equipment accesses and openings shall be sealed in accordance with $\S1-81(n)$ until abatement activities are complete. If the boiler or other exhausted equipment will be subject to abatement, all breeching, stacks, columns, flues, shafts, and double-walled enclosures serving as exhausts or vents shall be segregated from the affected boiler or equipment and sealed airtight to eliminate potential chimney effects within the work area. Heating, Ventilation and Air Conditioning (HVAC) System Isolation methods are listed below in order of preference; the more complex and potentially problematic methods maybe used when the more preferred procedures are impractical.
- (1) shut down and lock out HVAC systems and install isolation barriers (see §1-81([k](n) to prevent contamination and fiber dispersal to other areas of the structure, or
- (k) Fixed objects which will remain within the proposed work areas shall be pre-cleaned using HEPA filtered vacuum equipment and/or wet cleaning methods as appropriate, and enclosed with two layers of fire retardant 6-mil plastic sheeting sealed to protect from re-contamination. Sprinklers, standpipes, and other fire suppression systems shall remain in service and shall not be plasticized.
- (l) Any source of emergency lighting which is temporarily blocked as a result of work place preparation shall be replaced for the duration of the project by battery operated or temporary exit signs, exit lights, or [photoluminescent] exit path markings.
- (o) The work area shall be segregated from the remainder of the work site by construction of temporary structural partitions as follows:
- Where the opening is an exit covered in subdivision (s) below, or where the partition would block egress, the partition shall consist of two sheets of fire-retardant 6-mil plastic, prominently marked as an exit with [photoluminescent paint or] signage so as to be visible both in normal light and in the event of a power failure. Cutting tools (e.g., knife, razor) shall be attached to the work area side of the sheeting for use in the event that the barrier must be cut open to allow egress.
- (u) Signs clearly indicating the direction of exits shall be maintained and prominently displayed within the work area. The signs shall bear a horizontal arrow or arrows indicating the direction to the exit, above which the word "EXIT" shall be printed in minimum 5" letter size.
- (v) No smoking signs shall be maintained and prominently displayed within the work place. The signs shall be a minimum of 10 by 14 inches and shall bear the International "No Smoking" symbol, under which the words "NO SMOKING" shall be printed in minimum 2" letter size.
- $\left(z\right)$ At least one $\underline{functional}$ fire extinguisher with a minimum rating 2-A:10-B:C shall be required for each work place. In the case of large asbestos projects, at least two such fire extinguishers shall be required.
- §15. Paragraph three of subdivision (i) of Section 1-82 of title 15 of the Rules of the City of New York is amended to read as follows:
- §1-82 Worker Decontamination Enclosure System. The following procedures shall be followed during the conduct of abatement activities on asbestos projects:
- (i) The equipment room:
 - shall contain labeled [fire retardant] 6-mil plastic bags for collection of disposable clothing, and
- §16. Paragraphs one and two of subdivision (a) and subdivisions (b) and (c) of Section 1-83 of Title 15 of the Rules of the City of New York are amended to read as
- §1-83 Waste Decontamination Enclosure System. The

following procedures shall be followed for removal of asbestos-containing waste material and equipment during the conduct of abatement activities on asbestos projects:

- (a) The waste decontamination enclosure system shall be located outside the work area and attached to all locations through which ACM waste will be removed from the work area. A waste decontamination enclosure system shall consist of two totally enclosed chambers and shall also comply with the following requirements:
 - (1) the washroom shall be constructed with [an airlock] a curtained doorway to the work area and an airlock doorway to the holding area (see Illustration II); and be equipped with a catch basin and a drain installed to collect and deliver wastewater to either the shower drain or to a separate holding vessel where it is filtered:
 - (2) the holding area shall be constructed with [an airlock] a <u>curtained</u> doorway to the washroom and a lockable door to the outside (see Illustration II); if remote from the washroom, it shall comply with all applicable NYC Department of Sanitation regulations pursuant to Local Laws 70 of 1985 and 21 of 1987.
- (b) Where there is only one means of egress from the work area:
 - (1) the holding area of the waste decontamination enclosure system may branch off from the equipment/decontamination room (see Illustration III). Thus constructed, the equipment room alternates as a waste washroom. In this case the waste washroom shall be equipped with a catch basin and a drain, installed to collect [water] and deliver [it] waste water to either the shower drain or a separate holding vessel from where it is filtered, or
 - (2) where total asbestos-containing material disturbed in the asbestos project is less than 1,000 linear feet or 1,000 square feet, the shower room may be used as a waste washroom and shall be equipped as set forth in section 1-83(b)(1), and
 - (i) the clean room, in the configuration shown in Illustration I, may not be used for waste storage but may be used for waste transfer to carts, which are stored outside the clean room in a designated holding area.
- (c) The waste decontamination enclosure system shall be constructed to meet the requirements of §§1-82 (a), (c), (d), (e), [(f)](g)(3) and (h).
- §17. Paragraph one of Subdivision (l) of Section 1-91 of Title 15 of the Rules of City of New York is amended to read as follows:
- **§1-91 Engineering Controls.** The following procedures shall be followed during the conduct of abatement activities on asbestos projects:
- (l) Negative pressure ventilation equipment shall be exhausted to the outside of the building away from occupied areas.
 - (1) All openings (including but not limited to operable windows, doors, vents, air intakes or exhausts of any mechanical devices) less than 15 feet from the exterior exhaust duct termination location shall be plasticized [with two layers of fire retardant 6-mil polyethylene sheeting] or made airtight, or a second negative pressure ventilation unit with the primary unit's capacity shall be connected in series prior to exhausting to the outside.
- §18. Subdivision (e) of Section 1-93 of Title 15 of the Rules of the City of New York is amended to read as follow:

§1-93 Equipment and Waste Container Decontamination and Removal Procedures.

The following procedures shall be followed whenever equipment or containers are removed from the work area during an asbestos project:

- (e) The cleaned containers of ACM and equipment shall be recontainerized (double-bagged) by either plac[ed]ing them in uncontaminated leak-tight plastic bags or sheeting as the item's physical characteristics demand while in the washroom of the waste decontamination enclosure system. Air volume shall be minimized and the bags of sheeting shall be sealed. Items that may puncture or tear the plastic bags or sheeting shall be placed in a hardwall container and sealed.
- §19. Subdivision (f) of Section 1-94 of Title 15 of the Rules of the City of New York is amended to read as follows:
- **§1-94 Maintenance of Decontamination Enclosure Systems and Barriers.** The following procedures shall be followed during the conduct of abatement activities on asbestos projects:
- (f) The daily inspection to ensure that exits have been checked against exterior blockage or impediments to exiting as per section 1-81[(s)] (t) shall be documented in the log book.
- §20. Subdivision (d) of Section 1-105 of Title 15 of the Rules of the City of New York is amended to read as follows:
- **§1-105** Glovebag Procedures. The following procedures shall be followed during the conduct of abatement activities:
- (d) Glovebag procedures may only be utilized as part of a large or small asbestos project within full containment as set forth in section 1-8[2] of this chapter, or inside a tent constructed in accordance with section 1-106 of this chapter.
- §21. Subdivision (a) of Section 1-106 of Title 15 of the Rules of the City of New York is amended to read as follows:
- **§1-106 Tent Procedures.** Tent Procedures shall be conducted as follows:
- (a) Tent procedures shall be limited to the removal of less than 260 linear feet and 160 square feet of ACM and shall

not result in disturbance of ACM during tent erection. Tent procedures may be used as part of a large asbestos project only as provided for in section 1-81(f) or in conjunction with the glovebag procedure set forth in section 1-105 of these rules. Multiple tent enclosures may be used as part of a large asbestos project only in conjunction with the use of the glovebag procedure.

§22. Subdivisions (a), (g), and (l) of Section 1-107 of Title 15 of the Rules of the City of New York are amended to read as follows:

§1-107 Foam Procedure for Roof Removal

- (a) These procedures apply only to the removal of asbestos-containing roofing material (ACRM) from exterior roof surfaces. The work area on the roof shall be cordoned off with clearly visible barriers such as caution tape, and only authorized persons shall have access. All sections of these rules shall be followed in conjunction with this section with the exception of [§1-41(c), §1-41(d)], §1-81(m), §1-81(p), §1-91, §1-102(b), §1-112(d), and §1-112(e).
- (g) The worker decontamination unit may be attached to each work area at an entry/exit from each work area in accordance with section 1-82, or may be remote, in which case [it] the work area shall be equipped with an airlock at the entrance. In addition to the shower head(s), the shower room shall be equipped with a flexible hose for waste decontamination for removal of less than 1,000 square feet of ACRM. For 1,000 square feet or more of ACRM removal, a separate waste decontamination facility as per section 1-83 shall be located at an entry/exit from each work area. Remote holding areas for the asbestos containing waste shall comply with Title 16, Chapter 8, Rules of the City of New York (16 RCNY 8 et seq.)
- (l) [Hand-held p] Power tools used to drill, cut into, or otherwise disturb the ACRM shall be equipped with [the] HEPA-filtered local exhaust ventilation and operated to prevent potential fiber release.
- §23. Subdivision (a) of Section 1-108 of Title 15 of the Rules of the City of New York is amended to read as follow:

§1-108 Foam/Viscous Liquid Use in Flooring Removal

- (a) These procedures only apply to the removal of <u>surface flooring material including</u> vinyl asbestos floor tiles (VAT), ACM floor coverings (e.g., linoleum) and associated mastics and adhesives, where the only ACM being abated in the work area is flooring material. All sections of these rules shall be followed in conjunction with this section with the exception of [\S 1-41(c), \S 1-41(d),] \S 1-81(m), \S 1-81(p), \S 1-91(c), \S 1-91(h), \S 1-102(b), \S 1-112(d), and \S 1-112(e).
- §24. The initial paragraphs of Section 1-109 and subdivisions (a) of Section 1-109 of Title 15 of the Rules of the City of New York are amended and subdivisions, (e), and (f) are added to read as follows:

§ 1-109 Abatement from Vertical Exterior Surfaces

This section shall apply to projects involving the abatement of asbestos-containing materials from the vertical exterior surfaces (and associated horizontal surfaces, e.g. coping stones on top of a parapet wall) of a building or structure, including but not limited to the following materials:

Caulking or glazing compounds
Asphaltic mastic or tar (e.g., flashing on parapet walls)
Cement siding or shingles (including Transite)
Paints

Sealants for coping stone caps or clay roofing tiles

All applicable sections of these rules shall be followed in conjunction with this section except sections [1-41(c), 1-41(d), 1-81(p), [1-82(a), 1-83(b), and] 1-91, and 1-112(d, e, g, and h).

- (a) The work area shall be prepared as follows:
 - (1) The entire surface to be abated and ground-level perimeter shall be considered the work area unless partitions and warning tape are used to define the work area[.], except that if the horizontal surface below the surface to be abated is not the ground (e.g., surface to be abated is inside parapet wall on roof), the horizontal surface underneath the abatement shall be considered the work area, not the ground.
 - (5) All openings to the building or structure's interior which are within 25 feet of the affected ACM shall be closed and [sealed] <u>made airtight</u>.
 - (6) Scaffolding erected to access the ACM shall be constructed, maintained, and used in accordance with applicable federal, state, and city laws.
 - (7) [Horizontal surfaces beneath the affected ACM shall be covered with two layers of fire-retardant 6-mil plastic to a width of six feet.
 - (8)] Elevated platforms being used to access the affected ACM shall be plasticized with two layers of fire-retardant 6-mil plastic, which shall extend up from the platform to at least the height of the mid-rail on three sides, and shall be attached directly to the building just below the surfaces under abatement.
 - [(9)] (8) The ground-level restricted area shall be cleared of all moveable objects and plasticized with two sheets of fire-retardant 6-mil plastic, which shall be extended one foot up the side of the building. The plasticized area shall be [ten] twenty-five feet wide [for every floor up to a maximum width of thirty feet], or to the curb. This plastic shall be cleaned, replaced, and disposed of as asbestos waste at the end of each shift.
 - [(10)] (9) Sidewalk bridges in the restricted area shall be covered with two layers of fire-retardant 6-mil plastic, placed over and secured to the bridge, spread across the full width, draped over the side to ground level, and extended to a width of at least thirty feet.
- (e) Abatement shall not be performed under this section

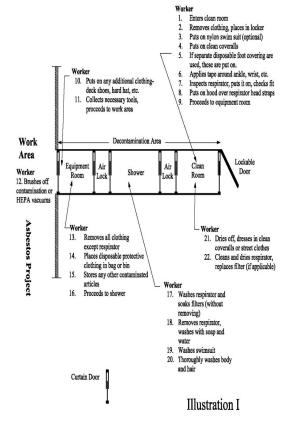
during adverse weather conditions (e.g. precipitation, high winds, ambient temperatures below 32 degrees Fahrenheit, etc.)

- (f) Power tools used to drill, cut into, or otherwise disturb ACM shall be equipped with HEPA-filtered local exhaust ventilation and operated to prevent potential fiber release.
- \$25. Subdivision (m) of Section 1-112 of Tile 15 of the Rules of the City of New York is amended to read as follows:

§1-112 Additional Clean-up Procedures (Final). Additional clean-up procedures shall be performed in the order set forth below prior to commencement of clearance air monitoring.

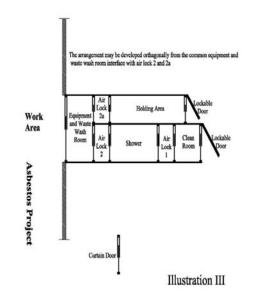
- (m) Within 21 days of the completion of all steps set forth above, including successful clearance air monitoring, a project monitor's report shall be submitted to DEP on a DEP-approved form. This report shall be based on an inspection performed after the completion of all steps listed in this section, and shall not be based on the visual inspection performed prior to the commencement of clearance air monitoring. The project monitor who prepares the report shall be independent of the abatement contractor. If a project is being performed on multiple floors of a building, a separate project monitor's report may be submitted as each floor is completed. Failure to comply with this subdivision shall be the responsibility of the building owner.
- §26. Subdivision (1) of Section 1-125 of Title 15 of the Rules of the City of New York is amended to read as follows:
- § 1-125 Work Area Preparation. The following work area preparation shall be followed during the conduct of predemolition abatement activities:
- (l) Suspended ceiling tiles and T-grid components in proximity to [friable] ACM shall remain in place until the work area has been fully prepared as outlined in this section and electrical and HVAC systems have been shut down. Contaminated suspended ceiling components shall be removed prior to abatement and treated with a penetrating encapsulant.
- §27. All existing illustrations for Chapter 1 of Title 15 of the Rules of the City of New York are deleted and replaced with the following illustrations which shall be inserted following Subchapter G:

Large Asbestos Project (Small Asbestos Project Option) Worker Decontamination Enclosure System



Large Asbestos Project (Small Asbestos Project Option)

Parallel Worker and Waste Decontamination Enclosure Systems



Large Asbestos Project (Small Asbestos Project Option) te Decontamination Enclosure System

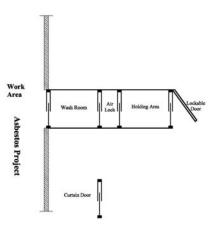


Illustration II

SPECIAL MATERIALS

ENVIRONMENTAL PROTECTION

BUREAU OF WATER SUPPLY

NOTICE

GARTELMAN

MELANIE

10124

The New York City Department of Environmental Protection, Bureau of Water Supply - Watershed Lands and Community Planning is posting this notice for the annual adjustment to Fee Schedule for Revocable Land Use Permits. Each year, ree Schedule for Kevocable Land Use Permits. Each year, there is an annual adjustment to the fees NYCDEP charges for Revocable Land Use Permits. This annual adjustment is based on the United States Bureau of Labor Statistic's Consumer Price Index (CPI-W). For 2011, the annual adjustment is 0%. For a copy of the Fee Schedule, contact Judy Lapiner - Permit Specialist (914) 742-2076, jlapiner@dep.nyc.gov, 465 Columbus Avenue, Suite 350, Valhalla, NY 10595-1336.

PROBATION

■ NOTICE

Notice of Concept Paper

The New York City Department of Probation (DOP) will release the Young Adult Justice Programs Concept Paper on Monday, January 10, 2011. This concept paper is the precursor to a forthcoming Request for Proposal (RFP) that will include programming for young adults involved in the criminal justice system. The goals of the Young Adult Justice Programs are to reduce crime and recidivism and to promote lifelong educational gains, career exploration, employment attainment (and retention) and community/civic engagement for court involved young adults in New York City.

All responses to this notice are due by February 4, 2011 and should be directed to: New York City Department of Probation, Basil Ciraolo, 33 Beaver Street, 21st Floor, New York, NY 10004 or (procurement@probation.nyc.gov).

TRANSPORTATION

■ NOTICE

PUBLIC NOTICE OF A CONCESSION OPPORTUNITY FOR THE OPERATION, MANAGEMENT AND MAINTENANCE OF PEDESTRIAN PLAZAS LOCATED AT ASTOR PLACE, LAFAYETTE STREET, EAST 9TH STREET AND 4TH AVENUE, BOROUGH OF <u>MANHATTAN</u>

Pursuant to the Concession Rules of the City of New York, the Department of Transportation ("DOT") intends to enter into a concession for the operation, management, and maintenance of pedestrian plazas located at Astor Place, Lafayette Street, East 9th Street, and 4th Avenue in Manhattan ("Licensed Plaza"), including through DOTapproved events, sponsorships, and subconcessions including but not limited to providing for the sale of any of the following: prepared food, flowers, locally grown produce or locally manufactured products, merchandise (such as souvenirs or T-shirts) that helps brand or promote the neighborhood or the concessionaire, and other similar merchandise.

Subconcessions would be awarded based on solicitations issued by the concessionaire in the basic form of Request for Proposals or Request for Bids, subject to DOT's prior written approval of both solicitation and award.

The concession agreement will provide for one (1) five-year term, with four (4) one-year renewal options. The renewal options shall be exercisable at DOT's sole discretion. DOT has identified the Village Alliance District Management Association, Inc. as a potential concessionaire, but DOT will consider additional expressions of interest from other potential not-for-profit concessionaires for the operation, management, and maintenance of the Licensed Plaza. In order to qualify, interested organizations should be active in the neighborhood of the Licensed Plaza and have demonstrated experience in the management, operation and maintenance of publicly accessible facilities, including but not limited to programming/events management and concession or retail operation/management.

Not for profit organizations may express interest in the proposed concession by contacting Andrew Wiley-Schwartz, Assistant Commissioner for Public Spaces, by email at awileyschwartz@dot.nyc.gov or in writing at 55 Water Street, 9th Floor, New York, NY 10041 by January 10, 2011. Mr. Wiley-Schwartz may also be contacted with any questions relating to the proposed concession by email or by telephone at (212) 839-6678.

Please note that the New York City Comptroller is charged with the audit of concession agreements in New York City. Any person or entity that believes that there has been unfairness, favoritism or impropriety in the concession process should inform the Comptroller, Office of Contract Administration, 1 Centre Street, New York, New York 10007, telephone number (212) 669-2323.

d17-j10

YOUTH AND COMMUNITY **DEVELOPMENT**

NOTICE

Notice of Concept Paper

The Department of Youth and Community Development (DYCD) will release the Teen ACTION Initiative Concept Paper on January 4, 2011. This concept paper is the precursor to a forthcoming Request for Proposals (RFP) in which the Department of Youth and Community Development (DYCD) will seek appropriately qualified organizations to deliver Teen ACTION programs at selected sites in New York City (City). Through a separate competition in the RFP, DYCD will also seek one Technical Assistance (TA) vendor to provide training on the Sexual and Reproductive Health (SRH) component of the Teen ACTION curriculum and related service projects. All responses to this ad are due by February 1, 2011 and should be directed to: NYC Department of Youth and Community Development, Cressida Wasserman, 156 William Street, 2nd Floor, New York, NY 10038 or ConceptPaper@dycd.nyc.gov

d28-j4

CHANGES IN DEDSONNE

CHANGES 1	IN PER	S	ONNE	CL .			
			DED:		3 m T O V		
				ENT OF TRANSPORTS RIOD ENDING 12/1			
			TITLE	RIOD ENDING 12/1	0/10		
NAME			NUM	SALARY	ACTION	PROV	EFF DATE
BARR	JOSEPH	E	10053	\$109337.0000	RESIGNED	YES	10/31/10
CASILLO	MICHAEL	M	92509	\$33944.0000	APPOINTED	YES	06/23/05
CRUZ	THERESA		10251	\$35285.0000	APPOINTED	NO	11/21/10
DIBRA GLADE	MIRELA ROBERT	Е	12626 91529	\$52162.0000 \$49793.0000	INCREASE DISMISSED	NO NO	11/17/10 11/26/10
MARTELLY	HENRY	ь	92406	\$315.6800	PROMOTED	NO	07/06/10
PLOUMIS	GEORGIOS	G	91871	\$352.0300	RETIRED	YES	12/01/10
PLOUMIS	GEORGIOS	G	91805	\$308.0000	RETIRED	NO	12/01/10
ROXON	CAROLYN	J	30080	\$41670.0000	APPOINTED	YES	11/28/10
SHERMAN	RANDY	S	92406	\$291.8400	DECREASE	NO	11/04/10
VILLIERS	ROBERT	J	91542	\$64231.0000	RETIRED	NO	12/02/10
WILKINSON-GETTE	MONIQUE	J	90642	\$35086.0000	DISMISSED	YES	11/22/10
			FOR PE	F PARKS & RECREA' RIOD ENDING 12/1			
NAME			TITLE NUM	SALARY	ACTION	PROV	EFF DATE
ABBATIELLO	MARIO		81310	\$58588.0000	RETIRED	NO NO	12/02/10
AGNELLO	BENNETT		92575	\$391.8100	INCREASE	YES	11/21/10
ALOMERI	MOHAMMED		60421	\$32963.0000	RESIGNED	YES	11/26/10
AMARO	EMILIO		90641	\$37631.0000	APPOINTED	YES	01/28/07
ARMINAS JR.	LAWRENCE		91644	\$49.2100	APPOINTED	YES	12/03/10
ARNAUD	AYANA	A	80633	\$9.2100	RESIGNED	YES	11/12/10
BISHOP BLANDING	CORTRELL LASHAUN	E	06664 60421	\$14.9000 \$20.7500	INCREASE DECREASE	YES YES	11/09/10 09/27/10
BOSTIC	BROCK	ь	90641	\$33764.0000	RETIRED	YES	11/23/10
BROGDON	ALISA	М	90641	\$36420.0000	APPOINTED	YES	12/09/07
CARRERO	PHILLIP		91406	\$11.1100	RESIGNED	YES	10/18/10
CROCKER	WILLIE	M	90641	\$38159.0000	APPOINTED	YES	02/17/08
ENGRAM	MONIQUE	V	90641	\$33662.0000	APPOINTED	YES	02/15/09
FLORES	ENRIQUE		80633	\$9.2100	RESIGNED	YES	11/05/10
FOSTER	PETER		90641 60421	\$33662.0000	APPOINTED	YES YES	02/15/09
GRAHAM GUNTHER	VIRGINIA BRAM	Е	10026	\$18.0400 \$123302.0000	RESIGNED INCREASE	YES	11/21/10 11/14/10
HOWELL	KALEM	_	81309	\$42092.0000	RESIGNED	NO	11/20/10
JOHNSON	LENORE	C	60421	\$37939.0000	RETIRED	NO	11/24/10
JONES	ROSALEE	D	80633	\$9.2100	RESIGNED	YES	11/05/10
LANGSTON	BRUCE	Α	90641	\$33662.0000	APPOINTED	YES	06/29/08
LOUALLEN	DAWN		90641	\$14.0200	APPOINTED	YES	06/22/04
LUCAS	RONALD JOSEPH		90641 90641	\$33662.0000	RESIGNED APPOINTED	YES YES	11/24/10 11/30/08
MAGNERI MELENDEZ	SILKA		80633	\$33662.0000 \$9.2100	RESIGNED	YES	11/12/10
MILLEVOI	CHRISTOP	A	91644	\$49.2100	APPOINTED	YES	12/03/10
MITCHELL	RONYA	L	90641	\$26977.0000	APPOINTED	YES	11/04/07
MORRISON	KENNETH	S	80633	\$9.2100	RESIGNED	YES	11/16/10
PEREZ	RICHARD		91644	\$49.2100	APPOINTED	YES	12/03/10
PHOENIX	ELBA	R	80633	\$9.2100	RESIGNED	YES	11/21/10
PINKETT POPE	EDWARDO	С	80633	\$9.2100	RESIGNED	YES	11/17/10
REID	ADRIANE SHANETTE		10250 80633	\$15.6500 \$9.2100	DECREASE RESIGNED	YES YES	12/03/10 11/25/10
RICHARDSON	OLIVIA	С	90641	\$33869.0000	RETIRED	YES	11/25/10
ROBERTS	JOHN	F	90641	\$26977.0000	APPOINTED	YES	12/03/07
SEGARRA	LUCAS		90641	\$27525.0000	APPOINTED	YES	06/29/06
SFOUGGATAKIS	GEORGE		92305	\$385.9200	RETIRED	NO	11/30/10
VALENTIC	DINKO		91644	\$49.2100	APPOINTED	YES	12/03/10
WHITESIDE JR	HERMAN		90641	\$12.9200	APPOINTED	YES	11/04/07
WILLIAMS ZAREMSKI	HERBERT LISA		90641 12626	\$33662.0000 \$52162.0000	DECEASED INCREASE	YES NO	11/23/10 12/01/10
ZAREMORI	шэх	Е	EPT. OF	DESIGN & CONSTR RIOD ENDING 12/1	UCTION	NO	12/01/10
NAME		_	_NUM_	SALARY	ACTION	PROV	EFF DATE
YEUNG	CHI MAN		20202	\$43349.0000	APPOINTED	YES	11/28/10
		D		INFO TECHNOLOGY RIOD ENDING 12/1			
NAME		_	_NUM_	SALARY	ACTION	PROV	EFF DATE
ADAMS	JOHN		10050	\$114181.0000	INCREASE	YES	11/21/10
BOND	KEVIN	L	20246	\$42075.0000	APPOINTED	YES	11/28/10
CARBONE	SUSANNA		10050	\$98000.0000	RESIGNED	YES	09/26/10
CHERVENAK CHUNG	JOHN WAILUN	н	10050 10050	\$95000.0000 \$90000.0000	RESIGNED RESIGNED	YES YES	10/24/10 11/21/10
C11011G	**ETTOM		T0000	420000.0000	VED T GMED	ترند	//_U

\$51445.0000

RESIGNED

YES

GREEN	CHERYL	Е	10260	\$29580.0000	RESIGNED	YES	11/21/10
KARP	OLGA		13611	\$52258.0000	INCREASE	YES	11/21/10
PATEL	KALPESH	K	13641	\$106080.0000	RESIGNED	YES	11/28/10
RICHARDS	NEVILLE		10260	\$34017.0000	RESIGNED	YES	11/12/10
SINGH	TUMUL	K	10050	\$95000.0000	RESIGNED	YES	10/14/10
SORRENTINO	JOSEPH		82984	\$156472.0000	RETIRED	YES	09/01/10
SZE	HELENA	X	13611	\$60156.0000	INCREASE	YES	11/28/10
TAURO	SUDHIR	L	10050	\$124422.0000	INCREASE	YES	11/21/10
			C	ONSUMER AFFAIRS			
			FOR PE	RIOD ENDING 12/10	0/10		
			TITLE				
NAME			NUM	SALARY	ACTION	PROV	EFF DATE
BEREZIN	MIKHAIL		56057	\$32321.0000	APPOINTED	YES	11/30/10
CARWIN	FLORENCE		10251	\$36268.0000	RETIRED	NO	12/02/10
WALKER	MARISOL	М	56058	\$66000.0000	TERMINATED	YES	11/10/10
				• • • • • • • • • • • • • • • • • • • •			, ,
			DEPT OF	CITYWIDE ADMIN S	svcs		
				RIOD ENDING 12/10			
			TITLE		-,		
NAME			NUM	SALARY	ACTION	PROV	EFF DATE
CARO	ALEJANDR	_	91628	\$369.9200	RETIRED	NO	11/27/10
CHANG	JENNIFER	v	82976	\$86035.0000	RETIRED	YES	08/10/10
COOKE	ERNEST	C	10020	\$91139.0000	RETIRED	YES	08/10/10
DEMAIO	JOHN	_	91644	\$393.6800	RETIRED	YES	10/31/10
LOPEZ	WILLIAM				RETIRED	YES	11/27/10
		v	12200 91644	\$33147.0000 \$393.6800			
LUCCHI	JOHN	٧			APPOINTED	NO VEC	11/07/10
LUONGO	GERARD	3.5	91644	\$393.6800	RESIGNED	YES	11/16/10
WAHN	VINCENT	M	40425 91212	\$95784.0000	RETIRED	YES	07/17/10
WILLIAMS	WILLIAM	H	31414	\$40868.0000	RETIRED	NO	11/23/10
			הדמשהדמי	T ATTODATES MANUA	DUL 2 21		
				r attorney-manhat			
				RIOD ENDING 12/10	0/10		
			TITLE				
NAME		_	_NUM_	SALARY	ACTION	PROV	EFF DATE
BONFOEY	ALISON	M	56058	\$70000.0000	RESIGNED	YES	11/28/10
GOKANI	JINAL		10209	\$10.0000	APPOINTED	YES	11/28/10
SALKIN	SAMANTHA	L	56057	\$41619.0000	APPOINTED	YES	11/28/10
STANIZAI	LAILA		56057	\$31346.0000	RESIGNED	YES	11/24/10
TEITELBAUM	AARON	M	56057	\$37674.0000	RESIGNED	YES	12/01/10
VONSOVER	AMIR	J	30114	\$78500.0000	RESIGNED	YES	12/02/10
				DISTRICT ATTORNE			
				RIOD ENDING 12/10	0/10		
			TITLE				
NAME		_	_NUM_	SALARY	ACTION	PROV	EFF DATE
CAMERON	CHARLSIE		56057	\$32321.0000	RESIGNED	YES	11/21/10
RAMOS	AMANDA	Н	52406	\$24756.0000	APPOINTED	YES	11/28/10
SMITH	TROY	A	30114	\$95000.0000	RESIGNED	YES	11/21/10
WANG	FRANCES	Y	30114	\$74000.0000	RESIGNED	YES	11/21/10
		_	T. C.	**************************************	COTTATELL		
		Ľ		ATTORNEY KINGS (
				RIOD ENDING 12/10	0/10		
MAME			TITLE	CATADY	3 CITTON	DDOTT	
NAME	ammr	_	NUM_	SALARY	ACTION	PROV	EFF DATE
DWIMOH	STEPHANI	E			RESIGNED	YES	12/01/10
MARTINEZ III	ELIAS		56057	\$34683.0000	APPOINTED	YES	11/21/10
ROSSELL JAFFE	NATASHA		30114	\$54080.0000	RESIGNED	YES	11/24/10
				r attorney ons co			
				RIOD ENDING 12/10	0/10		
			TITLE				
NAME		_	NUM_	SALARY	ACTION	PROV	EFF DATE
CELESTIN	SCOTTIE	M		\$54000.0000	RESIGNED	YES	11/21/10
RUIZ	DANIEL		12001	\$8.0000	RESIGNED	YES	12/03/08
VENTIMIGLIA	LILIANA		10251	\$35285.0000	RETIRED	NO	12/01/10
ZITRIN	ARIEL	S	30114	\$57500.0000	RESIGNED	YES	01/11/08
		E		ATTORNEY-SPECIAL			
				RIOD ENDING 12/10	0/10		
			TITLE				
NAME			_NUM_	SALARY	ACTION	PROV	EFF DATE
COLLINS	ERIN		56057		RESIGNED	YES	11/21/10
DAVIS	MARY	н	10026	\$99073.0000	RETIRED	YES	12/01/10
							☞ j4

READER'S GUIDE

The City Record (CR) is, published each business day and includes notices of proposed New York City procurement actions, contract awards, and other procurement-related information. Solicitation notices for most procurements valued at or above \$100,000 for information technology and for construction and construction related services, above \$50,000 for other services, and above \$25,000 for other goods are published for at least one day. Other types of procurements, such as sole source, require notice in the City Record for five consecutive days. Unless otherwise specified, the agencies and offices listed are open for business Mondays thru Fridays from 9:00 A.M. to 5:00 P.M. except legal holidays.

NOTICE TO ALL NEW YORK CITY CONTRACTORS

The New York State Constitution ensures that all laborers. workers or mechanics employed by a contractor or subcontractor doing public work are to be paid the same wage rate that prevails in the trade where the public work is being done. Additionally, New York State Labor Law §§ 220 and 230 provide that a contractor or subcontractor doing public work in construction or building service must pay its employees no less than the prevailing wage. Section 6-109 (the Living Wage Law) of the New York City Administrative Code also provides for a "living wage", as well as prevailing wage, to be paid to workers employed by City contractors in certain occupations. The Comptroller of the City of New York is mandated to enforce prevailing wage. Contact the NYC Comptrollers Office at www.comptroller.nyc.gov, click on Labor Law Schedules to view rates.

New York City's "Burma Law" (Local Law No. 33 of 1997) No Longer to be Enforced. In light of the United States Supreme Court's decision in **Crosby v. National Foreign** Trade Council, 530 U.S. 363 (2000), the City has determined that New York City's Local Law No. 33 of 1997 (codified in Administrative Code Section 6-115 and Charter Section 1524), which restricts City business with banks and companies doing business in Burma, is unconstitutional. This is to advise, therefore, that the language relating to Burma contained in existing New York City contracts may

CONSTRUCTION/CONSTRUCTION SERVICES OR CONSTRUCTION RELATED SERVICES

The City of New York is committed to achieving excellence in the design and construction of its capital program, and building on the tradition of innovation in architecture and engineering that has contributed to the City's prestige as a global destination.

VENDOR ENROLLMENT APPLICATION

New York City procures approximately \$7 billion worth of goods, services, construction and construction-related services every year. The NYC Procurement Policy Board Rules require that agencies primarily solicit from established mailing lists called bidder/proposer lists. To register for these lists--free of charge-, prospective suppliers should fill out and submit the NYC-FMS Vendor Enrollment application.

- Online at http://nyc.gov/selltonyc
- To request a hardcopy application, call the Vendor Enrollment Center at (212) 857-1680.

Attention Existing Suppliers:

Even if you already do business with NYC agencies, be sure to fill out an application. We are switching over to citywide, centralized Bidders Lists instead of the agency-specific lists previously used to issue notices about upcoming contract opportunities. To continue receiving notices of New York City contract opportunities, you must fill out and submit a NYC-FMS Vendor Enrollment application.

If you are uncertain whether you have already submitted an application, call us at (212) 857-1680.

SELLING TO GOVERNMENT TRAINING WORKSHOP

New and experienced vendors are encouraged to register for a free training course on how to do business with New York City. "Selling to Government" workshops are conducted by the Department of Small Business Services, 110 William Street, New York, NY 10038. Morning and afternoon sessions are convened on the first Tuesday of each month. For more information, and to register, call (212) 618-8845.

PRE-QUALIFIED LIST

New York City procurement policy permits agencies to develop and solicit from pre-qualified lists of vendors, under prescribed circumstance. When it is decided by an agency to develop a pre-qualified list, criteria for pre-qualification must be clearly explained in the solicitation and notice of the opportunity to pre-qualify for that solicitation must be published in at least five issues of the CR.

Information and qualification questionnaires for inclusion on such list may be obtained directly from the Agency Chief Contracting Officer at each agency, (see Vendor Information Manual). A completed qualification Questionnaire may be submitted to the Chief Contracting Officer at any time, unless otherwise indicated and action (approval or denial) shall be taken by the agency within 90 days from the date of submission. Any denial or revocation of pre-qualified status can be appealed to the Office of Administrative Trials and Hearings, (OATH), Section 3-11 of the Procurement Policy Board Rules describes the criteria for the general use of prequalified lists.

NON-MAYORAL ENTITIES

The following agencies are not subject to Procurement Policy Board rules and do not follow all of the above procedures: City University, Department of Education, Metropolitan Transportation Authority, Health & Hospitals Corporation, Housing Authority. Suppliers interested in applying for inclusion on bidders list should contact these entities directly (see Vendor Information Manual) at the addresses given.

PUBLIC ACCESS CENTER

The Public Access Center is available to suppliers and the public as a central source for supplier-related information through on-line computer access. The Center is located at 253 Broadway, 9th floor, in lower Manhattan, and is open Monday through Friday from 10:00 A.M to 3:00 P.M. For information, contact the Mayor's Office of Contract Services at (212) 788-0010.

ATTENTION: NEW YORK CITY MINORITY AND WOMEN OWNED BUSINESS ENTERPRISES

Join the growing number of Minority and Women Owned Business Enterprises (M/WBEs) that are competing for New York City's business. In order to become certified for the program, your company must substantiate that it: (1) is at least fifty-one percent (51%) owned, operated and controlled by a minority or woman and (2) is either located in New York City or has a significant tie to New York City's business community. To obtain a copy of the certification application and to learn more about the program, contact the New York City Department of Small Business Services, 110 William Street, 2nd Floor, New York, New York 10038 (212) 513-6311.

PROMPT PAYMENT

It is the policy of the City of New York to pay its bills promptly. The Procurement Policy Board Rules generally require that the City pay its bills within 30 days after the receipt of a proper invoice. The City now pays interest on all late invoices. The grace period that formerly existed was eliminated on July 1, 2000. However, there are certain types of payments that are not eligible for interest. These are listed in Section 4-06 of the Procurement Policy Board Rules. The Comptroller and OMB determine the interest rate on late payments twice a year, in January and in July.

PROCUREMENT POLICY BOARD RULES

The Rules may also be accessed on the City Website, http://nyc.gov/selltonyc

COMMON ABBREVIATIONS USED IN THE CR

The CR contains many abbreviations. Listed below are simple explanations of some of the most common ones

List

appearing in the CR:
AB Acceptable Brands List
ACAccelerated Procurement
AMTAmount of Contract
BLBidders List
CSBCompetitive Sealed Bidding
(including multi-step)
CB/PQCB from Pre-qualified Vendor
CPCompetitive Sealed Proposal
(including multi-step)
CP/PQCP from Pre-qualified Vendor

CRThe City Record newspaper DA.....Date bid/proposal documents available DUEBid/Proposal due date; bid opening date EMEmergency Procurement

 $IG.....Intergovernmental\ Purchasing$ LBE.....Locally Based Business Enterprise M/WBEMinority/Women's Business Enterprise

.Negotiated Acquisition NOTICE....Date Intent to Negotiate Notice was published .Award to Other Than Lowest Responsible &

Responsive Bidder/Proposer PIN.....Procurement Identification Number

PPB.....Procurement Policy Board PQ.....Pre-qualified Vendors List RS.....Source required by state/federal law or grant

SCE.....Service Contract Short-Term Extension DP.....Demonstration Project

SS.....Sole Source Procurement

ST/FED.....Subject to State &/or Federal requirements

KEY TO METHODS OF SOURCE SELECTION

The Procurement Policy Board (PPB) of the City of New York has by rule defined the appropriate methods of source selection for City procurement and reasons justifying their use. The CR procurement notices of many agencies include an abbreviated reference to the source selection method utilized. The following is a list of those methods and the abbreviations used:

CSB.....Competitive Sealed Bidding

(including multi-step)

 $Special\ Case\ Solicitations/Summary\ of\ Circumstances:$

CPCompetitive Sealed Proposal (including multi-step)

CP/1Specifications not sufficiently definite ${
m CP/2}$ Judgement required in best interest of City CP/3Testing required to evaluate

CB/PQ/4 CP/PQ/4CB or CP from Pre-qualified Vendor List/

Advance qualification screening needed DP.....Demonstration Project

SS.....Sole Source Procurement/only one source RS.....Procurement from a Required Source/ST/FED NA.....Negotiated Acquisition

For ongoing construction project only: NA/8.....Compelling programmatic needs

NA/9.....New contractor needed for changed/additional

NA/10......Change in scope, essential to solicit one or limited number of contractors

> termination/default For Legal services only:

NA/11......Immediate successor contractor required due to

NA/12.....Specialized legal devices needed; CP not advantageous

WASolicitation Based on Waiver/Summary of Circumstances (Client Services/BSB or CP

WA1Prevent loss of sudden outside funding

WA2Existing contractor unavailable/immediate need WA3Unsuccessful efforts to contract/need continues

IGIntergovernmental Purchasing (award only)

IG/F....Federal

IG/S.....State IG/OOther

EMEmergency Procurement (award only) An unforeseen danger to:

EM/A....Life

EM/B.....Safety

EM/C.....Property

EM/D.....A necessary service

ACAccelerated Procurement/markets with significant short-term price fluctuations

SCE.....Service Contract Extension/insufficient time; necessary service; fair price

Award to Other Than Lowest Responsible & Responsive Bidder or Proposer/Reason (award only)

OLB/a.....anti-apartheid preference

OLB/b.....local vendor preference

OLB/c....recycled preference OLB/d.....other: (specify)

HOW TO READ CR PROCUREMENT NOTICES

Procurement Notices in the CR are arranged by alphabetically listed Agencies, and within Agency, by Division if any. The notices for each Agency (or Division) are further divided into three subsections: Solicitations, Awards; and Lists & Miscellaneous notices. Each of these subsections separately lists notices pertaining to Goods, Services, or Construction.

Notices of Public Hearings on Contract Awards appear at the end of the Procurement Section. At the end of each Agency (or Division) listing is a paragraph giving the specific address to contact to secure, examine and/or to submit bid or proposal documents, forms, plans, specifications, and other information, as well as where bids will be publicly opened and read. This address should be used for the purpose specified UNLESS a different one is given in the individual notice. In that event, the directions in the individual notice should be followed. The following is a SAMPLE notice and an explanation of the notice format used by the CR.

SAMPLE NOTICE:

POLICE

DEPARTMENT OF YOUTH SERVICES

SOLICITATIONS

Services (Other Than Human Services)

BUS SERVICES FOR CITY YOUTH PROGRAM - Competitive Sealed Bids- PIN# 056020000293 - DUE 04-21-03 AT 11:00 A.M.

Use the following address unless otherwise specified in notice, to secure, examine or submit bid/proposal documents, vendor pre-qualification and other forms; specifications/blueprints; other information; and for opening and reading of bids at date and time specified above NYPD, Contract Administration Unit, 51 Chambers Street, Room 310, New

York, NY 10007. Manuel Cruz (646) 610-5225.

☞ m27-30

ITEM

DEPARTMENT OF YOUTH SERVICES ■ SOLICITATIONS

POLICE DEPARTMENT

Services (Other Than Human Services

BUS SERVICES FOR CITY YOUTH PROGRAM PIN # 056020000293 DUE 04-21-03 AT 11:00 am

Use the following address unless otherwise specified in notice, to secure, examinesubmit bid/proposal documents; etc.

EXPLANATION

Name of contracting division

Type of Procurement action

Category of procurement

Short Title

Method of source selection Procurement identification number Bid submission due 4-21-03 by 11:00 am; bid opening date/time is the same

Paragraph at the end of Agency Division listing giving contact information, or submit bid/information or and Agency Contact address

NYPD, Contract Administration Unit 51 Chambers Street, Room 310 New York, NY 10007. Manuel Cruz (646) 610-5225.

Indicates New Ad

Date that notice appears in City Record

NUMBERED NOTES

m27-30

Numbered Notes are Footnotes. If a Numbered Note is referenced in a notice, the note so referenced must be read as part of the notice. 1. All bid deposits must be by company certified check or money order made payable to Agency or Company.