

THE CITY RECOR

Official Journal of The City of New York



VOLUME CXXXVII NUMBER 146

FRIDAY, JULY 30, 2010

PRICE \$4.00

TABLE OF CONTENTS				
PUBLIC HEARINGS & MEETINGS				
Administration for Children's Services .1993				
City Planning Commission				
Consumer Affairs				
Education				
Equal Employment Practices				
Commission				
Information Technology and				
Telecommunications				
$Landmarks\ Preservation\ Commission\ \ 2013$				
Transportation				

PROPERTY DISPOSITION
Citywide Administrative Services2014
Division of Municipal Supply Services 2014
Sale By Sealed Bids
Division of Real Estate Services 2014
Police
PROCUREMENT
Aging
Citywide Administrative Services2015
Contracts
Division of Municipal Supply Services 2015
Vendor Lists
Design and Construction
Contract Section

Finance
<i>Contracts</i>
Health and Hospitals Corporation 2016
Homeless Services
${\it Office of Contracts and Procurement . . 2016}$
Housing Authority
Purchasing Division
Human Resources Administration 2016
Information Technology and
Telecommunications
Agency Chief Contracting Officer2016
Juvenile Justice

Revenue and Concessions
School Construction Authority
Contract Administration2017
Contract Services
AGENCY RULES
Housing Preservation and Development 2017
SPECIAL MATERIALS
Citywide Administrative Services 2017
Citywide Administrative Services2017 City Record
City Record

Parks and Recreation2016

THE CITY RECORD

MICHAEL R. BLOOMBERG, Mayor

ELI BLACHMAN, Editor of The City Record.

Published Monday through Friday, except legal holidays by the Department of Citywide Administrative Services of the City of New York under Authority of Section 1066 of the New York City Charter.

Subscription-\$500 a year; daily, \$4.00 a copy (\$5.00 by mail) Periodicals Postage Paid at New York, N.Y. POSTMASTER: Send address changes to THE CITY RECORD, 1 Centre Street, Room 2208, New York, N.Y. 10007 - 1602

Editorial Office 1 Centre Street, Room 2208 New York N.Y. 10007-1602 Telephone (212) 669-8252

Subscription Changes/Information 1 Centre Street, Room 2208 New York N.Y. 10007-1602 Telephone (212) 669-8252

The City of New York Home Page provides Internet access via the WORLD WIDE WEB to solicitations and awards http://www.nyc.gov/cityrecord

PUBLIC HEARINGS AND MEETINGS

See Also: Procurement; Agency Rules

ADMINISTRATION FOR CHILDREN'S **SERVICES**

■ PUBLIC HEARINGS

NOTICE IS HEREBY GIVEN that a Contract Public Hearing will be held at the Administration for Children's Services, 150 William Street, 9th Floor-Conference Room 9C-1, Borough of Manhattan, on Tuesday, August 10, 2010 commencing at 10:00 A.M. on the following:

IN THE MATTER of five (5) proposed contracts between the Administration for Children's Services of the City of New York and the contractors listed below, for the provision of Analytical Services. The term of the contracts will be thirtysix (36) months from date of award and include two (2) one (1) year renewal options.

Contractor/Address

1. The Vera Institute of Justice 233 Broadway, 12th Floor, New York, NY 10279

PIN# 06810P0004001

PIN# 06810P0004002

Amount \$506,250.00

Amount \$506,250.00

2. The University of Chicago Chapin Hall 1313 East 60th Street, Chicago, IL 60637

3. The University of Chicago Chapin Hall 1313 East 60th Street, Chicago, IL 60637

PIN# 06810P0004003 **Amount** \$253, 125.00

4. Beacon Analytics, LLC 209 10th Avenue South, Suite 340, Nashville, TN 37203

PIN# 06810P0004004 Amount \$253,125.00

5. Beacon Analytics, LLC 209 10th Avenue South, Suite 340, Nashville, TN 37203

Amount \$506,250.00 **PIN#** 06810P0004005

The proposed contractors were selected by means of Competitive Sealed Proposals, pursuant to Section 3-03 of the Procurement Policy Board Rules.

Draft copies of the available contracts are available for public inspection at the New York City Administration for Children's Services, Office of Procurement, 150 William Street, 9th Floor, Borough of Manhattan, on business days from Friday, July 30, 2010 through Tuesday, August 10, 2010, exclusive of holidays, between the hours of 10:00 A.M. and 4:00 P.M. Please contact Beverly Matthews of the Office of Administrative Contracts at (212) 341-3464 to arrange a

IN THE MATTER of a proposed contract between the Administration for Children's Services of the City of New York and the contractor listed below, for the provision of Specialized Preventive Services- Deaf/Hearing Impaired. The term of the contract will be from approximately October 1,

2010 to June 30, 2014 and will contain one five-year renewal option from July 1, 2014 to June 30, 2019.

Contractor/Address

E-PIN

Amount

New York Foundling Hospital 06811P0006001 \$2,727,000 590 Avenue of the Americas New York, NY 10011

The proposed contractors have been selected by means of a Competitive Sealed Proposal process, pursuant to Section 3-03 of the Procurement Policy Board Rules.

Draft copies of the available contracts are available for public inspection at the New York City Administration for Children's Services, Office of Procurement, 150 William Street, 9th Floor, Borough of Manhattan, on business days from Friday, July 30, 2010 through Tuesday, August 10, 2010, exclusive of holidays, between the hours of 10:00 A.M. and 4:00 P.M. Please contact Doron Pinchas of the Office of Child Welfare Services Contracts at (212) 341-3499 to arrange a visitation.

IN THE MATTER of a proposed contract between the Administration for Children's Services of the City of New York and the contractor listed below, for the provision of Specialized Preventive Services- Respite Care. The term of the contract will be from approximately October 1, 2010 to June 30, 2014 and will contain one five-year renewal option from July 1, 2014 to June 30, 2019.

Contractor/Address

E-PIN

Amount

New York Foundling Hospital 06811P0005001 \$2,437,500 590 Avenue of the Americas New York, NY 10011

The proposed contractors have been selected by means of a Competitive Sealed Proposal process, pursuant to Section 3-03 of the Procurement Policy Board Rules.

Draft copies of the available contracts are available for public inspection at the New York City Administration for Children's Services, Office of Procurement, 150 William Street, 9th Floor, Borough of Manhattan, on business days from Friday, July 30, 2010 through Tuesday, August 10, 2010, exclusive of holidays, between the hours of 10:00 A.M. and 4:00 P.M. Please contact Doron Pinchas of the Office of Child Welfare Services Contracts at (212) 341-3499 to arrange a visitation.

IN THE MATTER of a proposed contract between the Administration for Children's Services of the City of New York and the contractor listed below, for the provision of Specialized Preventive Services for Children who have been Sexually Exploited. The term of the contract will be from approximately October 1, 2010 to June 30, 2014 and will contain one five-year renewal option from July 1, 2014 to June 30, 2019.

Contractor/Address

E-PIN

St. Luke's Roosevelt Hospital 06811P0007001 \$2,727,000 1111 Amsterdam Avenue New York, NY 10025

The proposed contractors have been selected by means of a Competitive Sealed Proposal process, pursuant to Section 3-03 of the Procurement Policy Board Rules.

Draft copies of the available contracts are available for public inspection at the New York City Administration for Children's Services, Office of Procurement, 150 William Street, 9th Floor, Borough of Manhattan, on business days from Friday. July 30, 2010 through Tuesday, August 10, 2010, exclusive of holidays, between the hours of 10:00 A.M. and 4:00 P.M. Please contact Doron Pinchas of the Office of Child Welfare Services Contracts at (212) 341-3499 to arrange a visitation.

CITY PLANNING COMMISSION

PUBLIC HEARINGS

NOTICE IS HEREBY GIVEN THAT RESOLUTIONS Have been adopted by the City Planning Commission scheduling public hearings on the following matters to be held at Spector Hall, 22 Reade Street New York, New York, on Wednesday, August 11, 2010 at 10:00 A.M.

BOROUGH OF THE BRONX

Nos. 1 & 2
THIRD AVENUE-TREMONT AVENUE REZONING AND TEXT AMENDMENT

No. 1

C 100407 ZMX ${\bf IN} {\bf \ THE \ MATTER \ OF}$ an application submitted by the Department of City Planning pursuant to Sections 197-c and 201 of the New York City Charter for an amendment of the Zoning Map, Section Nos. 3c and 3d:

- eliminating from within an existing R7-1 District a C1-4 District bounded by East 178th Street, Hughes Avenue, a line 100 feet northeasterly of East Tremont Avenue, Clinton Avenue, a line 150 feet northeasterly of East Tremont Avenue, Marmion Avenue, a line 100 feet southwesterly of East Tremont Avenue, Arthur Avenue, East Tremont Avenue, Third Avenue, a line 100 feet southwesterly of East 178th Street, and a line midway between Third Avenue and Monterey
- eliminating from within an existing R7-1 District a C2-4 District bounded by:
 - East 189th Street, Park Avenue (northwesterly portion), East 188th Street, and Webster Avenue; and
 - b. Quarry Road, East 181st Street, Monterey Avenue and its southwesterly centerline prolongation, a line 100 feet southwesterly of East 180th Street, and Third Avenue:
- changing from an R7-1 District to an R5 District property bounded by:
 - East 186th Street, Washington Avenue, a line midway between East 185th Street and East 186th Street, a line 300 feet southeasterly of Park Avenue (southeasterly portion), a line midway between East 184th Street and East 185th Street, Washington Avenue, East 184th Street, a line 100 feet southeasterly of Park Avenue (southeasterly portion), a line 130 feet northeasterly of East 184th Street, and Park Avenue (southeasterly portion); and
 - East 180th Street, Bathgate Avenue, a b. line 330 feet northeasterly of East 179th Street, a line midway between Bathgate Avenue and Third Avenue, a line 110 feet northeasterly of East 178th Street, Bathgate Avenue, East 179th Street, Washington Avenue, a line 220 feet northeasterly of East 178th Street, and a line midway between Park Avenue (southeasterly portion) and Washington
- changing from an R7-1 District to an R6A District property bounded by:
 - Cyrus Place, a line 100 feet westerly of Third Avenue, a line 170 feet southeasterly of Park Avenue (southeasterly portion), a line midway between Cyrus Place and East 187th Street, a line 100 feet westerly of Third Avenue, a line 250 feet southeasterly of Park Avenue (southeasterly portion),

4.

- East 187th Street, a line 100 feet northwesterly of Washington Avenue, East 186th Street, and Park Avenue (southeasterly portion);
- b. Park Avenue (southeasterly portion), a line 130 feet northeasterly of East 184th Street, a line 100 feet southeasterly of Park Avenue (southeasterly portion), East 184th Street, Washington Avenue, a line midway between East 184th Street and East 185th Street, a line 300 feet southeasterly of Park Avenue (southeasterly portion), a line midway between East 185th Street and East 186th Street, Washington Avenue, East 185th Street, Bassford Avenue, East 184th Street, a line 130 feet northwesterly of Third Avenue, East 181st Street, Bathgate Avenue, East 180th Street, a line midway between Park Avenue (southeasterly portion) and Washington Avenue, and East 183rd Street;
- East 179th Street, Bathgate Avenue, a line 110 feet northeasterly of East 178th Street, a line midway between Bathgate Avenue and Third Avenue, a line 220 feet southwesterly of East 178th Street, Washington Avenue, a line 150 feet northeasterly of East Tremont Avenue, a line 100 feet northwesterly of Washington Avenue, a line 240 feet southwesterly of East 178th Street, a line midway between Park Avenue (southeasterly portion) and Washington Avenue, a line 220 feet northeasterly of East 178th Street, and Washington Avenue; and
- East 180th Street, a line midway between d. Bathgate Avenue and Third Avenue, a line 330 feet northeasterly of East 179th Street, and Bathgate Avenue;
- changing from a C4-4 District to an R6A District 5. property bounded by a line 150 feet northeasterly of East Tremont Avenue, Washington Avenue, a line 340 feet southwesterly of East 178th Street, and a line 100 feet northwesterly of Washington
- changing from an C8-3 District to an R6A District 6. property bounded by:
 - Cyrus Place, a line 170 feet southeasterly a. of Park Avenue (southeasterly portion), and a line 100 feet westerly of Third Avenue; and
 - a line midway between Cyrus Place and b. East 187th Street, a line 250 feet southeasterly of Park Avenue (southeasterly portion), and a line 100 feet westerly of Third Avenue;
- changing from an R7-1 District to an R7X District 7. property bounded by Marmion Avenue, a line 100 feet northeasterly of East Tremont Avenue, Honeywell Avenue, a line 150 feet northeasterly of East Tremont Avenue, Daly Avenue, and a line 100 feet southwesterly of East Tremont Avenue;
- 8. changing from an R7-1 District to a C4-4A District property bounded by:
 - East 181st Street, Monterey Avenue and its southwesterly centerline prolongation, a line 100 feet southwesterly of East 180th Street, and Third Avenue;
 - b. East 181st Street, a line 100 feet northwesterly of Third Avenue, East 180th Street, and Bathgate Avenue; and
 - c. Belmont Avenue, a line 100 feet northeasterly of East Tremont Avenue, Clinton Avenue, a line 150 feet northeasterly of East Tremont Avenue, Marmion Avenue, a line 100 feet southwesterly of East Tremont Avenue, Belmont Avenue, and East Tremont
- changing from a C8-3 District to a C4-4A District 9. property bounded by East 181st Street, Third Avenue, a line 330 feet northeasterly of East 179th Street, a line midway between Bathgate Avenue and Third Avenue, and a line 100 feet northwesterly of Third Avenue;
- changing from an R7-1 District to a C4-4D District 10. property bounded by East 184th Street, a line 100 feet northwesterly of Third Avenue, East 181st Street, and a line 130 feet northwesterly of Third
- changing from a C8-3 District to a C4-4D District 11. property bounded by East 184th Street, Third Avenue, East 181st Street, and a line 100 feet northwesterly of Third Avenue;
- changing from an R7-1 District to a C4-5X District 12. property bounded by:
 - East 189th Street, Park Avenue a. (southeasterly portion), East 188th Street, and Webster Avenue;
 - b. Third Avenue, a line 100 feet southwesterly of East 178th Street, a line midway between Third Avenue and Monterey Avenue, a line 110 feet northeasterly of East 178th Street, Monterey Avenue, East 178th Street,

- Hughes Avenue, a line 100 feet northeasterly of East Tremont Avenue, Belmont Avenue, East Tremont Avenue, Belmont Avenue, a line 100 feet southwesterly of East Tremont Avenue, Arthur Avenue, and East Tremont
- Washington Avenue, a line 220 feet southwesterly of East 178th Street, a line midway between Bathgate Avenue and Third Avenue, and a line 150 feet northeasterly of East Tremont Avenue;
- a line 240 feet southwesterly of East d. 178th Street, a line 100 feet northwesterly of Washington Avenue, a line 150 feet northeasterly of East Tremont Avenue, and a line midway between Park Avenue (southeasterly portion) and Washington Avenue;
- changing from a C4-4 District to a C4-5X District 13. property bounded by Webster Avenue, a line 150 feet northeasterly of East Tremont Avenue, the northwesterly boundary line of a railroad right-ofway (New York and Harlem R.R. Division), a line 150 feet northeasterly of East Tremont Avenue, a line 100 feet northwesterly of Washington Avenue, a line 340 feet southwesterly of East 178th Street, Washington Avenue, a line 150 feet northeasterly of East Tremont Avenue, Third Avenue, a line 330 feet northeasterly of East 176th Street, Bathgate Avenue, a line 150 feet southwesterly of East Tremont Avenue, a line 220 feet northeasterly of East 176th Street, Washington Avenue, a line 150 feet southwesterly of East Tremont Avenue, a line $200~{\rm feet}$ northwesterly of East 176th Street, a line 120 feet northwesterly of Washington Avenue, and a line 100 feet northeasterly of East 176th Street;
- changing from an M1-1 District to a C4-5X District 14. property bounded by:
 - a line 220 feet northeasterly of East 178th Street, Park Avenue (northwesterly portion), East 178th Street, and a line 230 feet northwesterly of Park Avenue (northwesterly portion);
 - Park Avenue (southeasterly portion), a b. line 240 feet southwesterly of East 178th Street, a line midway between Park Avenue (southeasterly portion) and Washington Avenue, and a line 150 feet northeasterly of East Tremont Avenue;
 - a line midway between Webster Avenue and Park Avenue (northwesterly portion), a line 300 feet southwesterly of East 178th Street, Park Avenue (northwesterly portion), and a line 150 feet northeasterly of East Tremont Avenue;
- changing from an M1-4 District to a C4-5X District 15. property bounded by:
 - a line 150 feet southwesterly of East Tremont Avenue, Bathgate Avenue, and a line 220 feet northeasterly of East 176th
 - a line 150 feet southwesterly of East b. Tremont Avenue, Washington Avenue, and a line 200 feet northeasterly of East 176th Street; and
 - a line 150 feet southwesterly of East Tremont Avenue, a line 120 feet northwesterly of Washington Avenue, a line 100 feet northeasterly of East 176th Street, and a line midway between Park Avenue (southeasterly portion) and Washington Avenue;
- changing from a C8-3 District to a C4-5X District 16. property bounded by:
 - East 189th Street, a line 100 feet northwesterly of Washington Avenue, a et northeasterly of Eas Street, Washington Avenue, East 188th Street, Third Avenue, Cyrus Place, and Park Avenue (southeasterly portion);
 - b. Webster Avenue, a line 220 feet northeasterly of East 178th Street, a line 230 feet northwesterly of Park Avenue (northwesterly portion), East 178th Street, a line midway between Webster Avenue and Park Avenue (northwesterly portion), and a line 150 feet northeasterly of East Tremont Avenue;
 - East 178th Street, a line midway between Third Avenue and Monterey Avenue, a line 100 feet southwesterly of East 178th Street, and Third Avenue; and
 - d. a line midway between Bathgate Avenue and Third Avenue, a line 200 feet southwesterly of East 178th Street, Third Avenue, and a line 150 feet northeasterly of East Tremont Avenue;
- 17. changing from an R7-1 District to an M1-4/R7A District property bounded by:
 - a line 170 feet southeasterly of Park Avenue (southeasterly portion), a line 100 feet southwesterly of Third Avenue, and a line midway between Cyrus Place and East 187th Street; and

- a line 250 feet southeasterly of Park b. Avenue (southeasterly portion), a line 100 feet southwesterly of Third Avenue, and East 187th Street;
- changing from an C4-4 District to an M1-4/R7A 18. District property bounded by Bathgate Avenue, a line 330 feet northeasterly of East 176th Street, a line midway between Bathgate Avenue and Third Avenue, and a line 150 feet southwesterly of East Tremont Avenue; changing from a C8-3 District to an M1-4/R7A
- 19. District property bounded by:
 - East 188th Street, Washington Avenue, a a. line 170 feet southwesterly of East 188th Street, a line perpendicular to the last named course and passing through a point distant 180 feet southeasterly (as measured along the last named course) from the southeasterly street line of Washington Avenue, East 187th Street, Bathgate Avenue, a line 100 feet northeasterly of Third Avenue, Lorillard Place, a line 100 feet northeasterly of Third Avenue, Third Avenue and its northeasterly centerline prolongation, East 184th Street, Bassford Avenue, East 185th Street, Washington Avenue, East 186th Street, a line 100 feet northwesterly of Washington Avenue, a line 100 feet westerly of Third Avenue, a line 250 feet southeasterly of Park Avenue (southeasterly portion), a line midway between Cyrus Place and East 187th Street, a line 100 feet westerly of Third Avenue, a line 170 feet southeasterly of Park Avenue (southeasterly portion), Cyrus Place, and Third Avenue; and
 - b. a line midway between Bathgate Avenue and Third Avenue, a line 330 feet northeasterly of East 179th Street, Third Avenue, East 179th Street, a line midway between Third Avenue and Monterey Avenue, a line 125 feet southwesterly of East 179th Street, Third Avenue, a line 100 feet northeasterly of East 178th Street, a line midway between Third Avenue and Monterey Avenue, East 178th Street, Third Avenue, and a line 200 feet southwesterly of East 178th
- changing from an M1-4 District to an M1-4/R7A 20. District property bounded by a line midway between Park Avenue (southeasterly portion) and Washington Avenue, a line 100 feet northeasterly of East 176th Street, a line 120 feet northwesterly of Washington Avenue, a line 200 feet northeasterly of East 176th Street, Washington Avenue, a line 150 feet southwesterly of East Tremont Avenue, a line 220 feet northeasterly of East 176th Street, Bathgate Avenue, a line 150 feet southwesterly of East Tremont Avenue, a line midway between Bathgate Avenue and Third Avenue, a line 100 feet northeasterly of East 175th Street, Bathgate Avenue, and East 175th Street;
- changing from a C4-4 District to an M1-4/R7X 21. District property bounded by a line 330 feet northeasterly of East 176th Street, Third Avenue, a line 150 feet southwesterly of East Tremont Avenue, and a line midway between Bathgate Avenue and Third Avenue;
- changing from an M1-4 District to an M1-4/R7X 22. District property bounded by a line 150 feet southwesterly of East Tremont Avenue, Third Avenue, East 175th Street, Bathgate Avenue, a line 100 feet northeasterly of East 175th Street, and a line midway between Bathgate Avenue and Third
- establishing within an existing R7-1 District a C1-4 23. District bounded by Third Avenue, a line 400 feet northeasterly of East 181st Street, a line 100 feet southeasterly of Third Avenue, and East 181st
- establishing a Special Mixed Use District (MX-14) 24.
 - East 188th Street, Washington Avenue, a line 170 feet southwesterly of East 188th Street, a line perpendicular to the last named course and passing through a point distant 180 feet southeasterly (as measured along the last named course) from the southeasterly street line of Washington Avenue, East 187th Street, Bathgate Avenue, a line 100 feet northeasterly of Third Avenue, Lorillard Place, a line 100 feet northeasterly of Third Avenue, Third Avenue and its northeasterly centerline prolongation, East 184th Street, Bassford Avenue, East 185th Street, Washington Avenue, East 186th Street, a line 100 feet northwesterly of Washington Avenue, East 187th Street, a line 250 feet southeasterly of Park Avenue (southeasterly portion), a line midway between East 187th Street and Cyrus Place, a line 170 feet southeasterly of Park Avenue (southeasterly portion), Cyrus Place, and Third Avenue;
 - b. a line 330 feet northeasterly of East 179th Street, Third Avenue, East 179th Street, a line midway between Third Avenue and Monterey Avenue, a line 125 feet southwesterly of East 179th Street, Third Avenue, a line 100 feet northeasterly of East 178th Street, a line midway between

Third Avenue and Monterey Avenue, East 178th Street, Third Avenue, a line 200 feet southwesterly of East 178th Street, and a line midway between Bathgate Avenue and Third Avenue; and

a line midway between Park Avenue (southeasterly portion) and Washington Avenue, a line 100 feet northeasterly of East 176th Street, a line 120 feet northwesterly of Washington Avenue, a line 200 feet northeasterly of East 176th Street, Washington Avenue, a line 220 feet northeasterly of East 176th Street, Bathgate Avenue, a line 330 feet northeasterly of East 176th Street, Third Avenue, and East 175th Street;

as shown on a diagram (for illustrative purposes only) dated May 24, 2010 and subject to the conditions in CEQR Declaration E-255.

No. 2

CD 6 N 100408 ZRX IN THE MATTER OF an application submitted by the Department of City Planning pursuant to Section 201 of the New York City Charter, for an amendment of the Zoning

New York City Charter, for an amendment of the Zoning Resolution of the City of New York, relating to Article II, Chapter 3 (Bulk regulations for Residential Buildings in Residence Districts), Section 23-90, and Appendix F (Inclusionary Housing Designated Areas), inclusive, relating to the extension of the Inclusionary Housing Program to proposed R7A, R7X, and R8A districts; and, Article XII, Chapter 3 (Special Mixed Use District), Section 123-63, 123-90, and Appendix D specifying a Special Mixed Use District (MX-14).

Matter in <u>underline</u> is new, to be added; Matter in strikeout is old, to be deleted; Matter within # # is defined in Section 12-10; * * indicates where unchanged text appears in the Zoning Resolution

23-90 INCLUSIONARY HOUSING

*

Inclusionary housing designated areas

The Inclusionary Housing Program shall apply in #Inclusionary Housing designated areas#.

The Inclusionary Housing Program shall also apply in special purpose districts when specific zoning districts or areas are defined as #Inclusionary Housing designated areas# within the special purpose district.

 $\# Inclusionary\ Housing\ designated\ areas \#$ are listed in APPENDIX F of this Resolution.

Article XII - Special Purpose Districts

Chapter 3 Special Mixed Use District

* 123-63

Maximum Floor Area Ratio and Lot Coverage Requirements for Residential Buildings in R6, R7, R8 and R9 Districts

Where the designated #Residence District# is an R6, R7, R8 or R9 District, the minimum required #open space ratio# and maximum #floor area ratio# provisions of Sections 23-142, 23-143 and paragraph (a) of Section 23-147 shall not apply. In lieu thereof, all #residential buildings#, regardless of whether they are required to be #developed# or #enlarged# pursuant to the Quality Housing Program, shall comply with the maximum #floor area ratio# and #lot coverage# requirements set forth for the designated district in Section 23-145, or paragraph (b) of Section 23-147 for #non-profit residences for the elderly#. For purposes of this Section, #non-profit residences for the elderly# in R6 and R7 Districts without a letter suffix, shall comply with the provisions for R6A or R7A Districts, respectively, as set forth in paragraph (b) of Section 23-147.

Where the designated district is an R7-3 District, the maximum #floor area ratio# shall be 5.0 and the maximum #lot coverage# shall be 70 percent on an #interior# or #through lot# and 80 percent on a #corner lot#.

Where the designated district is an R9-1 District, the maximum #floor area ratio# shall be 9.0, and the maximum #lot coverage# shall be 70 percent on an #interior# or #through lot# and 80 percent on a #corner lot#.

The provisions of this Section shall not apply on #waterfront blocks#, as defined in Section 62-11. In lieu thereof, the applicable maximum #floor area ratio# and #lot coverage# requirements set forth for #residential uses# in Section 62-30 (SPECIAL BULK REGULATIONS) through 62-32 (Maximum Floor Area Ratio and Lot Coverage on Waterfront Blocks), inclusive, shall apply.

However, in #Inclusionary Housing designated areas#, as listed in the table in this Section, the maximum permitted #floor area ratio# shall be as set forth in Section 23-952. The locations of such districts are specified in APPENDIX F of this Resolution.

Special Mixed Use District	Residence District
MX 2- Community District 2, Brooklyn	R7A R8A
MX 8- Community District 1, Brooklyn	R6 R6A R6B R7A
APT 11 C II DI I I O D II	DE 0

MX 11- Community District 6, Brooklyn R7-2

MX 14 - Community District 6, the Bronx R7A, R7X

* * 123-90

SPECIAL MIXED USE DISTRICTS SPECIFIED

The #Special Mixed Use District# is mapped in the following areas:

#Special Mixed Use District# - 1: Port Morris, the Bronx

The #Special Mixed Use District# - 1 is established in Port Morris in The Bronx as indicated on the #zoning maps#.

#Special Mixed Use District# - 13: Lower Concourse, the Bronx

The #Special Mixed Use District# - 13 is established in the Lower Concourse in The Bronx as indicated on the #zoning maps#.

#Special Mixed Use District# - 14: Third Avenue, the Bronx

The #Special Mixed Use District# - 14 is established along Third Avenue in the Bronx as indicated on the #zoning maps#.

APPENDIX D Index of Special Purpose Districts

SPECIAL DISTRICT SECTION ZONING CP/ULURP CPC BOE/COUNCIL (SYMBOL) NUMBER MAP(S) NUMBER* ADOPTION ADOPTION

Mixed Use District- 11 (MX-11) Gowanus, Brooklyn	123-00	16a	090049 ZRK	2/17/09	3/11/09
Mixed Use District- 13 (MX-13) Lower Concourse, the Bronx	123-00	ба	090302 ZRX	5/20/09	6/30/09
Mixed Use District- 14 (AIX-14) Third Avenue, the Bronx	123-00	3c 3d	100408 ZRX	<u>feffective</u> date of adoption)	(effective date of adoption)
Natural Area District-1 (NA-1)	105-00	21b 26a 26b 26c 26d 27a	22748(A)	11/18/74	12/19/74

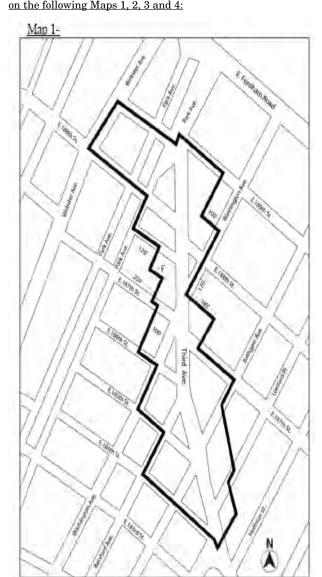
APPENDIX F Inclusionary Housing Designated Areas

The boundaries of #Inclusionary Housing designated areas# are shown on the maps listed in this Appendix F. The #Residence Districts# listed for such areas shall include #Commercial Districts# where #residential buildings# or the #residential# portion of #mixed buildings# are governed by #bulk# regulations of such #Residence Districts#.

The Bronx, Community District 1

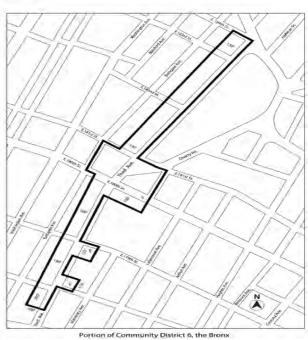
In the R6A, R7-2, R7A, R7X and R8A Districts within the areas shown on the following Map 1:

The Bronx, Community District 6 In the R7A, R7X and R8A Districts within the areas shown



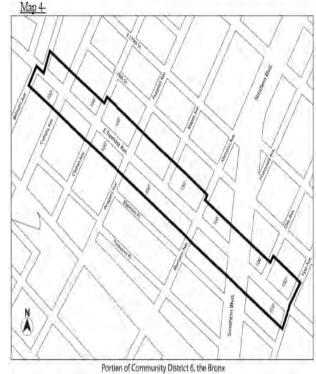
Portion of Community District 6, the Bronx

Map 2-



Map 3
The first of the first

Partian of Community District 6, the Bronx



No. 3 THE CROSSINGS AT SOUTHERN BOULEVARD

CD 2 C 100036 ZMX IN THE MATTER OF an application submitted by Crossings Partners LLC pursuant to Sections 197-c and 201 of the New York City Charter for an amendment of the Zoning Map, Section No. 6c:

- eliminating from within an existing R7-1 District a C2-4 District bounded by Southern Boulevard, Hunts Point Avenue, Bruckner Boulevard, a line 200 feet northeasterly of Barretto Street, a line midway between Southern Boulevard and Bruckner Boulevard, and a line 400 feet northeasterly of Barretto Street; and
- 2. changing from an R7-1 District to a C4-5X District property bounded by Southern Boulevard, East 163rd Street, Bruckner Boulevard, a line 200 feet northeasterly of Barretto Street, a line midway between Southern Boulevard and Bruckner Boulevard, and a line 400 feet northeasterly of

as shown on a diagram (for illustrative purposes only) dated June 7, 2010 and subject to the conditions of CEQR Declaration E258.

No. 4 3500 PARK AVENUE

CD 3 C 080129 ZMX IN THE MATTER of an application submitted by 3500 Park Avenue LLC, pursuant to Sections 197-c and 201 of the New York City Charter for an amendment of the Zoning Map, Section No. 3d:

- changing from an M1-1 District to an R7-1 District 1. property bounded by East 168th Street, a line midway between Park Avenue and Washington Avenue, a line 100 feet southwesterly of East 168th Street, and Park Avenue; and
- establishing within an existing and proposed R7-1 $\,$ 2. District a C2-4 District bounded by East 168th Street, Washington Avenue, a line 100 feet southwesterly of East 168th Street, and Park

as shown on a diagram (for illustrative purposes only) dated June 7, 2010 and subject to the conditions of CEQR Declaration E-259.

BOROUGH OF MANHATTAN No. 5 83 SPRING STREET

C 100249 ZSM

IN THE MATTER OF an application submitted by 83 Spring Street Associates, LLC and 83 Spring Group LLC pursuant to Sections 197-c and 201 of the New York City Charter for the grant of a special permit pursuant to Section 74-781 of the Zoning Resolution to modify the use regulations of Section 42-14(D)(2)(b) to allow Use Group 6 uses on the ground floor and cellar floor of an existing 5-story building, on property located at 83 Spring Street (Block 497, Lots 1001-1005), in an M1-5B District, within the SoHo-Cast Iron Historic District.

Plans for this proposal are on file with the City Planning Commission and may be seen at 22 Reade Street, Room 3N, New York, NY 10007.

Nos. 6, 7 & 8 NORTH TRIBECA REZONING AND TEXT AMENDMENT No. 6

C 100369 ZMM CD 1

IN THE MATTER OF an application submitted by the NYC Department of City Planning pursuant to Sections 197-c and 201 of the New York City Charter for an amendment of the Zoning Map, Section No. 12a, changing from an M1-5 District to a C6-2A District property bounded by Canal Street, Hudson Street, Vestry Street and its easterly centerline prolongation, Canal Street, Broadway, Walker Street, West Broadway, North Moore Street, a line 100 feet westerly of Varick Street, Ericson Place, Beach Street, Greenwich Street, Hubert Street, Washington Street, Watts Street, and West Street, as shown on a diagram (for illustrative purposes only) dated June 7, 2010 and subject to the conditions of CEQR Declaration E-257.

No. 7

N 100370 ZRM

IN THE MATTER OF an application submitted by the Department of City Planning pursuant to Section 201 of the New York City Charter, for an amendment of the Zoning Resolution of the City of New York, concerning Article XI, Chapter I (Special Tribeca Mixed Use District)

Matter in <u>underline</u> is new, to be added Matter in strikeout is old, to be deleted; Matter within # # is defined in 12-10 or * indicates where unchanged text appears in the Zoning Resolution

Article I

Chapter 2 **Construction of Language and Definitions**

12-10

DEFINITIONS

Accessory use, or accessory

An #accessory use# includes:

in C6-2M, C6-4M, M1-5M, M1-6M, M1-5A, and M1-(iv) 5B Districts and the #Special Tribeca Mixed Us District#, no living or sleeping accommodation for caretakers is permitted in any #building# which contains a #residential use# or a #joint living-work quarters for artists#

Joint living-work quarters for artists

A "joint living-work quarters for artists" consists of one or -#residentiai bullding#, floors, with lawful cooking space and sanitary facilities meeting the requirements of the Housing Maintenance Code,

- (a) and arranged and designed for use by, and is used by, not more than four non-related #artists#, or an #artist# and his household, and including adequate working space reserved for the #artist#, or #artists# residing therein;
- by any household residing therein on September 15, (b) 1986, whose members are all unable to meet the #artist# certification qualifications of the Department of Cultural Affairs that registers with the Department of Cultural Affairs prior to nine months from January 8, 1987; or
- (c) by any person who is entitled to occupancy by any other provision of law.

An #artist# is a person so certified by the New York City Department of Cultural Affairs.

Regulations governing #joint living-work quarters for artists# are set forth in Article I, Chapter 5, Sections 42-14, paragraph (D) (Use Group 17 - Special Uses), 42-141 (Modification by certification of the City Planning Commission of uses in M1-5A and M1-5B Districts), 43-17 (Special Provisions for Joint Living-Work Quarters for Artists), and 74-78 (Conversions of Non-Residential Buildings) and Article XI, Chapter 1 (Special Tribeca

Use District)

Loft dwelling

A "loft dwelling" is a #dwelling unit# in the #Special Tribeca Mixed Use District#, in a #building# designed for non-#residential use# erected prior to December 15, 1961. Regulations governing #loft dwellings# are set forth in Sections 111-11 (Residential use modification) and 111-40 (REQUIREMENTS FOR LOFT DWELLINGS CONSTRUCTED PRIOR TO (EFFECTIVE DATE). Article XI, Chapter 1 (Special Tribeca Mixed Use

Chapter 5 Residential Conversion of Existing Non-Residential **Buildings**

15-011 Applicability within Special Districts

The provisions of this Chapter shall apply in any #Special Mixed Use District# as modified by Article XII, Chapter 3 (Special Mixed Use District).

The provisions of this Chapter shall apply in the #Special Downtown Jamaica District# as modified by Article XI, Chapter 5 (Special Downtown Jamaica District).

The provisions of this Chapter shall apply in the #Special St. George District# as modified by Article XII, Chapter 8 (Special St. George District).

The provisions of this Chapter shall apply in the #Special Coney Island District# as modified by Article XIII, Chapter 1 (Special Coney Island District).

The Preservation Area of the #Special Clinton District# is excluded from the applicability of the provisions of this

The provisions of this Chapter shall apply in the #Special Tribeca Mixed Use District# as modified by Article XI, Chapter 1 (Special Tribeca Mixed Use District),

Except as specifically set forth in Sections 15 013 and 15 026, the provisions of this Chapter are not applicable in the #Special Tribeca Mixed Use District#.

15-013

Building permits and variances issued before the effective date of amendment

Building permits in Manhattan Community (a) Districts 1, 2, 3, 4, 5 and 6

- (2)for all #floor area# for which the Board has made a finding that, as of the date said building permit lapsed, there was substantial construction in compliance with the approved plans pursuant to which said lapsed permit has been granted. A finding of substantial construction shall not be made unless, as of the date said permit lapsed, the #floor area# was either vacant or occupied by #residential# or #joint living-work quarters for artists use#, and unless the expenditures prior to the date said permit lapsed were significant in proportion to the costs of construction of the entire project, not including the costs of acquisition, demolition, professional fees or financing. Notwithstanding anything to the contrary above, the building permit shall only be reinstated pursuant to the provisions of this Section, provided that for any portion of the #building# for which said permit is reinstated:
 - the conversion shall comply with the provisions of Sections 15-12, 15-24, or 42-14, paragraph (D)(1)(e), or 111-112, as appropriate in the zoning district in which the #building# being converted is located, except that the Board may modify the requirements of Sections 15-12, 15-24, or 42-14, paragraph (D)(1)(e), or 111-112, provided that the rooftop open space was not permitted under said building permit and the Board determines that the roof either is unsuited for open space #use# or cannot be made suitable for open space #use# at a reasonable cost;

15-026

(1)

Special bulk regulations for certain pre-existing dwelling units, joint living-work quarters for artists and loft dwellings

- The minimum size, #yard#, and density requirements of Sections 15-111, 15-22, 43-17 and 111-111 Section 111-40 (REQUIREMENTS FOR LOFT DWELLINGS CONSTRUCTED PRIOR TO (EFFECTIVE DATE)) may be replaced by the requirements of this Section for #dwelling units#, #joint living-work quarters for artists# or #loft
 - existing on September 1, 1980 for which a determination of #residential# or #joint living-work quarters for artists# occupancy has been made pursuant to Sections 15-021, paragraph (c), 15-215,

42-133<u>,</u> paragraph (a), 42-141<u>,</u> paragraph (b); or 74-782; or 111 201 paragraph (a);

- (2)that are registered Interim Multiple Dwellings or are found covered by the New York City Loft Board pursuant to Article 7C of the New York State Multiple Dwelling Law; or
- that the Loft Board determines were (3) occupied for #residential use# or as #joint living-work quarters for artists# on September 1, 1980.
- Unless required by the Loft Board for the legalization of Interim Multiple Dwelling Units in the implementation of Article 7C of the New York State Multiple Dwelling Law, #dwelling units# or #joint living-work quarters for artists# described in paragraph (a) and existing on such dates may not be divided subsequently into units or quarters of less than 1,200 square feet, and $\#loft\ dwellings\#$ may not be divided subsequently into dwellings that do not meet the requirements of Section 111 Section 111-40.

(b)

No #building# that meets the density requirements of Sections 15-111 or paragraph (c) of Section 111-40 111 111 paragraph (e), may subsequently add additional units or quarters except in accordance thereof. No #building# to which the regulations of this Section have been applied may subsequently add additional units or quarters except in accordance with the requirements of Sections 15-111 or 111 111 paragraph (e).

- (c) In lieu of the stated minimum size, #yard#, and density requirements of Sections 15-111, 15-22, 43-17 and <u>Section 111-40</u> <u>111 111</u>, the following regulations shall apply:
 - (1) The minimum size of a #dwelling unit#, #joint livingwork quarters for artists#, or #loft dwelling# may be no less than 415 square feet of #floor area#, provided that all of the following requirements are met:
 - (i) the unit or quarters shall contain one or more windows that open onto a #street# or thirty foot #yard#;
 - (ii) the area of such required window shall be not less than eight percent of the #floor area# of the unit or quarters and 50 percent of the area of such required window shall be openable; and
 - (iii) the interior dimension of the wall in which such required window is located shall be no less than 12 feet in width; or
 - The minimum size of a #dwelling unit#, (2)#joint livingwork quarters for artists#, or #loft dwelling# may be no less than 600 square feet of #floor area#, provided that all of the following requirements are met:
 - (i) the unit or quarters shall contain one or more windows that open onto either:
 - (a) a ten foot #yard#, where the window sill of such required window is at least 23 feet above #curb level#; er
 - a 15 foot #yard#, (b) where the window sill of such required window is less than 23 feet above #curb level#; e
 - a #court# with a (c) minimum dimension perpendicular to such required window and 375 square feet or more in area; or
 - a #street#; (d)
 - (ii) the minimum horizontal distance between such required window opening onto a #yard# and any wall opposite such window on the same or another #zoning lot# shall be at least 15
 - (iii) the area of such required window shall be no less than five percent of the #floor area# of the unit or quarters, and 50 percent of the area of such required window shall be openable;
 - (iv) the interior dimension of the wall in which such required window is located shall be no less than 12 feet in width;
 - (v) the average width of such unit or quarters shall be no less than 14 feet; and

not less than two-thirds of the (vi) #floor area# of the unit or quarters shall have a floor-toceiling height of nine feet or

32-01

Special Provisions for Adult Establishments

In addition to the applicable regulations for the #uses# listed in a permitted Use Group, #adult establishments# shall be subject to the following provisions:

- #Adult establishments# are not permitted in C1, C2, C3, C4, C5, C6-1, C6-2 or C6-3 Districts.
- In C6-4, C6-5, C6-6, C6-7, C6-8, C6-9, C7 or C8 (b) Districts, no #adult establishment# shall be established less than 500 feet from a house of worship, a #school#, a #Residence District#, a C1, C2, C3, C4, C5-1, C6-1, C6-2 or C6-3 District, or a #Manufacturing District#, other than an M1-6M District, in which new #residences# $\frac{1}{2}$ or new #joint living-work quarters for artists# or new #loft dwellings# are allowed, under the provisions of Zoning Resolution, as-of-right or by special permit or authorization. No provisions or findings of such special permit or authorization which require an assessment of the impact of new #residences#, or new #joint living-work quarters for artists# or new ellings# on #commercial# or #manufacturing uses# within a #Manufacturing District# shall be construed as a limitation on the scope of this provision. However, on or after October 25, 1995, an #adult establishment# that otherwise complies with the provisions of this paragraph shall not be rendered #non-conforming# if a house of worship or a #school# is established on or after April 10, 1995, within 500 feet of such #adult establishment#.

42-01

Special Provisions for Adult Establishments

In addition to the applicable regulations for the #uses# listed in a permitted Use Group, #adult establishments# shall be subject to the following provisions:

- #Adult establishments# are not permitted in a (a) #Manufacturing District# in which #residences#, or #joint living-work quarters for artists# or #loft Resolution, allowed as-of-right or by special permit or authorization. No provisions or findings of such special permit or authorization which require an assessment of the impact of new #residences#; or new #joint living-work quarters for artists# or no #loft dwellings# on #commercial# or #manufacturing uses# within a #Manufacturing District# shall be construed as a limitation on the scope of this provision.
- (b) In all other #Manufacturing Districts#, no #adult establishment# shall be established less than 500 feet from a house of worship, a #school#, a #Residence District#, a C1, C2, C3, C4, C5-1, C6-1, C6-2 or C6-3 District, or a #Manufacturing District#, other than an M1-6M District, in which new #residences#; or new #joint living-work quarters for artists# or new #loft dwellings# are allowed, under the provisions of the Zoning Resolution, as-of-right or by special permit or authorization. No provisions or findings of such special permit or authorization which require an assessment of the impact of new #residences#, or new #joint living-work quarters for artists# or new ellings# on #commercial# or #manufacturing uses# within a #Manufacturing District# shall be construed as a limitation on the scope of this provision. However, on or after October 25, 1995, an #adult establishment# that otherwise complies with the provisions of this paragraph shall not be rendered #nonconforming# if a house of worship or a #school# is established on or after April 10, 1995, within 500 feet of such #adult establishment#.

42-53

Surface Area and Illumination Provisions

M1 M2 M3

#illuminated sign# shall have a degree or method of illumination that exceeds standards established by the Department of Buildings by rule pursuant to the City Administrative Procedure Act. Such standards shall ensure that illumination on any #illuminated sign# does not project or reflect on #residences#, #loft dwellings# or #joint livingwork quarters for artists# so as to interfere with the reasonable use and enjoyment thereof. Nothing herein shall be construed to authorize a #sign with indirect illumination# to arrange an external artificial source of illumination so that direct rays of light are projected from such artificial source into #residences#, #loft-dwellings# or #joint living-work quarters for artists#.

42-532

Non-illuminated signs

M1 M2 M3

In all districts, as indicated, non-#illuminated signs# with total #surface areas# not exceeding six times the #street# frontage of the #zoning lot#, in feet, but in no event more than 1,200 square feet for each #sign#, are permitted.

However, in any #Manufacturing District# in which #residences#, #loft dwellings# or #joint living-work quarters for artists# are, under the provisions of the Zoning Resolution, allowed as-of-right or by special permit or authorization, the total #surface area# of all such permitted #signs# shall not exceed six times the #street# frontage of the #zoning lot#, in feet, and that the #surface area# of each #sign# shall not exceed 750 square feet.

42-533

Illuminated or flashing signs

M1 M2 M3

However, in any #Manufacturing District# in which #residences#, #loft dwellings# or #joint living-work quarters for artists# are, under the provisions of the Zoning Resolution, allowed as-of-right or by special permit or authorization, the total #surface area# of all such permitted #signs# shall not exceed five times the #street# frontage of the #zoning lot#, in feet, and that the #surface area# of each #sign# shall not exceed 500 square feet.

42-541

Permitted projection

M1 M2 M3

In all districts, as indicated, except as otherwise provided in Section 42-542 (Additional regulations for projecting signs), no permitted #sign# shall project across a #street line# more than 18 inches for double- or multi-faceted #signs# or 12 inches for all other #signs#, except that:

4in M1-5A, M1-5B, M1-5M and M1-6M Districts and in #Manufacturing Districts# mapped w the #Special Tribeca Mixed Use District#, for each establishment located on the ground floor, non-#illuminated signs# other than #advertising signs# may project no more than 40 inches across a #street line#, provided that along each #street# on which such establishment fronts, the number of such #signs# for each establishment shall not exceed two two-sided #signs# separated at least 25 feet apart, and further provided that any such #sign# shall not exceed a #surface area# of 24 by 36 inches and shall not be located above the level of the first #story#

(b)

Ffor #zoning lots# occupies . . .

Article VII

Administration

Special Permits by the City Planning Commission

74-92 Use Groups 3A and 4A Community Facilities and Certain Large Retail Establishments in Manufacturing Districts

74-921 Use Groups 3A and 4A community facilities

Use modifications for Use Groups 3A and 4A in M1

In M1 Districts, except for houses of worship, the City Planning Commission may permit #uses# listed in Use Group 4A - Community Facilities and, in M1-5 Districts, except in M1-5A, M1-5B and M1-5M Districts, the Commission may permit museums and non-commercial art galleries as listed in Use Group 3A, provided that such community facility is located not more than 400 feet from the boundary of a district where such facility is permitted as-of-right and the Commission finds

(6) such facility will not impair the essential character of the surrounding area.

sions of this special permit relating to Use Group 3A museums and non commercial art galleries shall be inapplicable to the #Special Tribeca Mixed Use District#.

Article XI - Special Purpose Districts

Special Tribeca Mixed Use District

111-00

GENERAL PURPOSES

The "Special Tribeca Mixed Use District" established in this Resolution is designed to promote and protect public health, safety, and general welfare. These general goals include,

- among others, the following specific purposes: to retain adequate wage, job producing, stable industries within the Tribeca neighborhood;
- (b) to protect light manufacturing and to encourage stability and growth in the Tribeca neighborhood by permitting light manufacturing and controlled residential uses to coexist where such uses are deemed compatible;
- (c) to provide a limited new housing opportunity of a type and at a density appropriate to this mixed use
- to insure the provision of safe and sanitary housing (d) units in converted buildings; and
- (e) to promote the most desirable use of land and building development in accordance with the Plan for Lower Manhattan as adopted by the City Planning Commission.

111-02

General Provisions

The provisions of this Chapter shall apply to all #developments, enlargements, extensions#, alterations, #accessory uses#, open and enclosed, and changes in #uses# within the Special District.

#Loft dwellings# and #joint living work quarters are permitted #uses# within the Special District and #loft dwellings# are the only permitted #re #buildings# designed for non #residential use# and erected prior to December 15, 1961. #Loft dwellings# and #joint living work quarters for artists# converted under the provisions of this Chapter, are not subject to the provisions Section 32-42 (Location within Buildings).

#Buildings# designed for non #residential use#, and ere prior to December 15, 1961, that have not since been #enlarged# may be converted to #loft dwellings#, subject to the #bulk# regulations of Section 111 11 (Bulk Regulations for Buildings Containing Loft Dwellings or Joint Living Work

prior to December 15, 1961, that have since been #enlarged# may be converted to #loft dwellings#, and #buildings# designed for non #residential use# and erected prior to cember 15, 1961, may be #enlarged# for #loft dwellings#, provided that such conversion or #enlargement# shall be made only by special permit of the City Planning Comm pursuant to Section 111 51 (Special Permit for Enlargements of Buildings Containing Loft Dwellings).

occupation# may occupy a #loft dwelling# as ory use# in excess of the #floor area# limitations of Section 12 10 (DEFINITIONS Home occupation), and subject to the following:

- Businesses operated as #home occupations# may have up to three non #residential# employe
- rithstanding the limitation on #us Section 12 10, a #home occupation# may include a permitted #commercial# or permitted #manufacturing use#. It shall not include the rchandise produced elsewhere.
- sioner of Buildings may iss regulations setting forth appropriate standards to implement the intent of this Section.

#uses# within Areas B1 and B2 of the Special District in accordance with the provisions of Section 111 105 (Mus or non commercial art galleries), and are subject to the #bulk# regulations applicable to #manufactu g R1 and R2

Except as modified by the express provisions of the District, the regulations of the underlying districts remain in effect.

111-03 **District Map**

The District Map for the #Special Tribeca Mixed Use District#, in Appendix A, identifies special areas comprising the Special District in which special zoning regulations carry out the general purposes of the #Special Tribeca Mixed Use District#. These areas are as follows

- Area A1 General Mixed Use Area
- Area A2 Limited Mixed Use Area (Commercial and
- Area A3 General Mixed Use Area
- Area A4 General Mixed Use Area
- Area B1 Limited Mixed Use Area
- Area B2 Limited Mixed Use Area Area A5 - General Mixed Use Area
- Area A6 General Mixed Use Area
- Area A7 General Mixed Use Area

111-10 SPECIAL USE REGULATIONS

Location of permitted uses in buildings containing loft dwellings or joint living-work quarters for artists

Within Areas B1 and B2, #loft dwellings# and #joint living level of the third #story#, unless modified by the Chairper (MINOR MODIFICATIONS), paragraph (a), by authorization of the City Planning Commission pursuant to Section 111 23 (Modification of Location and Additional Use Regulations by Authorization of the City Planning Commission) or by special permit of the City Planning Commission pursuant to Section 111 50 (SPECIAL PERMIT FOR CONVERSION TO LOFT DWELLINGS OR JOINT LIVING WORK QUARTERS FOR ARTISTS).

<u>111-11</u> Residential use modification

Loft dwellings

<u>#Loft dwellings# created prior to (effective date)</u> shall be governed by the provisions for #loft dwellings# in Section 111-40 (REQUIREMENTS FOR LOFT DWELLINGS CONSTRUCTED PRIOR TO (EFFECTIVE DATE)). Such #loft dwellings# may be #extended#, #enlarged#, or subdivided into two or more #loft dwellings# only in accordance with such provisions. No #loft dwellings# may be created after (effective date), except as the result of a subdivision of a #loft dwelling# existing prior to (effective date).

<u>(b)</u> Home occupations

A #home occupation# may occupy a #loft dwelling#,

or a #dwelling unit# converted pursuant to Article I, Chapter 5 (Residential Conversion of Existing Non-Residential Buildings), as an #accessory use# pursuant to Section 15-13 (Special Home Occupation Provision), except that:

- (1) businesses operated as #home occupations# may have up to three non-#residential# employees; and
- (2) notwithstanding the limitation on #uses# listed in Section 12-10, a #home occupation# may include a permitted #commercial# or permitted #manufacturing use#.

111-102 <u>12</u> Ground floor use restrictions

(a) In all areas except Areas A2,s A1, A3 and A4C ground floor spaces in separate #buildings# may not be combined for #uses# in Use Groups 3, 4, 5 and 6, except in those #buildings# having frontage on Broadway, Chambers Street, Church Street, Greenwich Street, Hudson Street, Sixth Avenue, Varick Street, West Broadway or West Street.

(b) Areas B1 and B2

- (1) Use of the ground floor in #buildings#
 constructed prior to March 10, 1076, shall
 be restricted to #uses# in Use Groups 7, 9,
 11, 16, 17a, 17b, 17e or 17e, except that
 where a #use# other than these occupied
 the ground floor of a #building# prior to
 March 10, 1076, it shall be permitted in
 conformance with the underlying district
 regulations.
- (2) In #buildings# having frontage on
 Greenwich Street, West Street, Hudson
 Street, West Broadway or Canal Street,
 ground floor #uses# shall be permitted in
 conformance with the underlying districts
 except as provided in Section 111 103,
 paragraph (c).

111-103 <u>13</u> Additional use regulations

- (a) Areas A1, and A3 and A4
 - (1) #Uses# in Use Groups 16 and 17 shall be permitted, except the following #uses# are prohibited in all #buildings#:
 - within Use Group 16A:
 crematoriums, poultry or rabbit
 killing establishments,
 unenclosed automobile, boat,
 motorcycle or trailer sales,
 motorcycle rentals;
 - (ii)——all Use Group 16B #uses#, except #automotive service stations# by special permit pursuant to Section 73-21;
 - (iii) ——all Use Group 16C #uses#;
 - within Use Group 16D: dry
 cleaning or cleaning or dyeing
 establishments, with no
 limitation on type of operation,
 solvents, #floor area# or
 capacity per establishment;
 - within Use Group 17B:
 manufacture of aircraft,
 automobiles, trucks, trailers,
 boats, motorcycles or chemicals;
 - all Use Group 17C #uses#, except agriculture.
- (2) The following #uses# are prohibited in #buildings# that do not front on Chambers Street, Church Street, Greenwich Street, Hudson Street, or West Broadway or West Street:

(i)—all Use Group 8A #uses#;

all Use Group 8D #uses#;

depositories, photographic or motion picture studios, radio or television studios; and

(iv)—all Use Group 12A #uses#.

(3) In #buildings# fronting on Chambers Street, Church Street, Greenwich Street, Hudson Street, or West Broadway or West Street, the following retail facilities #uses# shall be limited to 20,000 square feet of #floor area# on a #zoning lot#, including retail #cellar# space allotted to such #uses#, except as otherwise provided in Section 111 40 111-32 (Special Permit For Certain Large Commercial Establishments):

<u>cstablishments)</u>: i) ____all #uses# in Use Groups 6A and 6C;

all #uses# in Use Group 10 with parking categories B or B1; and

the above #uses# when listed in other use groups.

Separate #buildings# on separate #zoning lots# may not be combined for #uses# in Use Groups 6A. and 6C and or all #uses# with parking categories B or B1.in Use Group 10 with parking categories B or B1.

In addition, in #buildings# not fronting on the above listed #streets# listed in paragraph (a)(3) of this Section, #uses# listed retail facilities in Use Groups 6A and 6C shall be limited to 10,000 square feet of #floor area# on a #zoning lot#, including retail #cellar# space allotted allocated to such #uses#, except as otherwise provided in Section 111-40.

(b) Areas B1 and B2

#Loft dwellings# and #joint living work quarters for artists# shall be permitted in #buildings# where the #lot coverage# is less than 5,000 square feet. #Loft dwellings# and #joint living work quarters for artists# shall be permitted in other #buildings or other structures# only by special permit of the City Planning Commission, pursuant to Section 111 50 (SPECIAL PERMIT FOR CONVERSION TO LOFT DWELLINGS OR JOINT LIVING WORK QUARTERS FOR ARTISTS), or by minor modification of the Chairperson of the City Planning Commission, pursuant to Section 111 20, paragraph (d), or by authorization of the City Planning Commission, pursuant to Section 111 23 (Modification of Location and Additional Use Regulations by Authorization of the City Planning Commission).

Areas A4, A5, A6 and A7

- (1) All #uses# listed in Use Groups 16B, 16C or 16D shall be permitted,
- (2) The following #uses# listed in Use Group 16A shall be permitted:

 $\underline{Carpentry, custom\ woodworking\ or\ custom}}\\ \underline{furniture\ making\ shops}$

Electrical, glazing, heating, painting, paper hanging, plumbing, roofing or ventilating contractors' establishments, open or enclosed, with open storage limited to 5,000 sq. ft.

Household or office equipment or machinery repair

Machinery rental or sales establishments.

(3) All #uses# in Use Group 17 shall be permitted, except that the following #uses# shall be prohibited:

Building materials or contractors' yards, open or

Produce or meat markets, wholesale

 $\frac{Adhesives, including\ manufacture\ of\ basic}{components}$

 ${\bf Food\ products,\,including\ slaughtering\ of\ meat\ or\ preparation\ of\ fish\ for\ packing}$

Laboratories, research, experimental or testing

Leather products, including shoes, machine belting, or similar products

Metal stamping or extrusion, including costume jewelry, pins and needles, razor blades, bottle caps, buttons, kitchen utensils, or similar products

Pharmaceutical products

<u>Plastic products, including tableware, phonograph records, buttons, or similar products</u>

Rubber products, such as washers, gloves, footwear, bathing caps, atomizers, or similar products, including manufacture of natural or synthetic rubber

Shoddy

Soap or detergents.

(4) For establishments with frontage on #wide streets#,
#uses# listed in Use Groups 6A, 6C and 10 shall be
limited to 10,000 square feet of #floor area#. For
establishments that front only upon a #narrow
street#, such #uses# shall be limited to 5,000
square feet of #floor area#. For the purposes of this
Section, #floor area# shall include retail #cellar#
space allocated to such #uses#.

The #floor area# requirements of this paragraph, (b)(4), may be modified only pursuant to Section 111-32 (Special Permit For Certain Large Commercial Establishments).

Eating or drinking establishments with entertainment and a capacity of more than 200 persons, or establishments of any capacity with dancing, as listed in Use Group 12A, in any location within a #building#, shall be permitted only by special permit of the Board of Standards and Appeals as provided in Section 73-244. In Areas A1, A2, A3 and A4, tThe Board of Standards and Appeals shall additionally find for establishments of any capacity with dancing, as listed in Use Group 12A, that primary ingress and egress for such #uses# may only be located on Broadway, Chambers Street, Church Street, Greenwich Street, Hudson Street, Sixth Avenue, Varick Street, West Broadway or West Street, with only fire or emergency egress on other #streets#, and that no portion of such #use# may be located more than 100 feet, measured perpendicularly, from the abovelisted streets. Furthermore, such #uses# are restricted as provided in paragraph (a)(2) of this Section.

(d) Areas A4, A5, A6 and A7

#Transient hotels# shall be allowed, except that #developments#, #enlargements#, #extensions# or changes of #use# that result in a #transient hotel# with greater than 100 sleeping units shall only be allowed pursuant to Section 111-31 (Special Permit For Large Transient Hotels).

- (e) Environmental conditions for Area A2
 - (1) All #developments# or #enlargements# shall be subject to Ambient Noise Quality Zone Regulations*. #Uses# listed in Use Group 11A shall be subject to the performance standards of an M1 District.
 - (2) All new #dwelling units# shall be provided with a minimum 35dB(A) of window wall attenuation in order to maintain an interior noise level of 45dB(A), or less, with windows closed. Therefore, an alternate means of ventilation is required.
 - * Ambient Noise Quality Regulations for an M2 District as set forth in the Noise Control Code for the City of New York, Article VI(B).

111-104 Special provisions for Areas A1, A2, A3, A4 and B2

111-20 SPECIAL BULK PROVISIONS FOR AREAS A1 THROUGH A7

(a) Area A1

The regulations applicable to a C6-2A District shall apply to all new #developments# and #enlargements#, except as set forth herein.

- (1) Maximum #floor area ratio#
 - The maximum #floor area ratio# permitted on a #zoning lot# shall be 5.0.
- (2) Special regulations for narrow #buildings#

A #building# or portion of a #building# may be constructed above the maximum height of a #street wall# permitted pursuant to Section 23-692 (Height limitations for narrow buildings or enlargements), provided the portion of a #building# exceeding such height limitation does not exceed a height of one #story# or 15 feet, whichever is less, and provided such portion is set back at least 10 feet from the #street wall# of the #building# facing a #wide street#, and 15 feet from the #street wall# of the #building# facing a #narrow street#.

(b) Area A2

The regulations applicable to a C6-3 District shall apply to all new #developments# and #enlargements#, except as set forth herein.

- (1) Maximum #floor area ratio#
 - No #floor area# bonuses shall be permitted in Area A2.

The maximum #floor area ratio# permitted shall be 7.52. In no case shall the #floor area ratio# of the #commercial# or #community facility# portion of the #building# be more than 6.0.

(2) #Open space# and #lot coverage# regulations

The #open space# and #lot coverage# regulations of Article II, Chapters 3 and 4, and Article III, Chapter 5, for a #residential building#, or the #residential# portion of a #mixed building#, are not applicable. In lieu thereof, the maximum permitted #lot coverage# on a #zoning lot# shall not exceed 80 percent of the #lot area#. However, any permitted obstruction on a #zoning lot# pursuant to Sections 23-44, 24-12 or 33-23 shall not count as #lot coverage#.

(3) #Yard#, #court# and minimum distance between #buildings# regulations

The #yard# and #court# regulations of a C6-3 District shall apply, except that on a #through lot# the provisions of paragraphs (b) and (c) of Sections 23-533 and 24-382 (Required rear yard equivalents) and 23-71 (Minimum Distance between Buildings on a Single Zoning Lot) shall not apply. On any single #zoning lot# within Area A2, if a #development# or #enlargement# results in two or more #buildings# or portions of #buildings# detached from one another at any level, such #buildings# or portions of #buildings# shall at no point be less than eight feet apart.

(4) #Height factor#, front height and setback regulations

The #height factor#, front height and setback, alternate front setback and tower regulations of a C6-3 District shall not apply. In lieu thereof, for the first two #stories# of any #development# or #enlargement#, the #street wall# shall be located on the #street line# and shall extend the entire width of the #zoning lot# not occupied by existing #buildings# to remain, except that at the intersection of two #street lines# the #street wall# may be located within five feet of the #street line#. Above the ceiling of the second #story# for any #development# or #enlargement#, there shall be mandatory #street walls# extending the entire width of the #zoning lot# not occupied by existing #buildings# to remain, as set forth below in this paragraph, (b)(4). Along #wide streets# and along #narrow streets#, within 75 feet of the intersection with #wide streets#, the #street wall# shall rise for a minimum of 60 feet above #curb level# but shall not exceed a height of 100 feet above #curb level#. Along a #narrow street#, beyond a distance of 75 feet from the intersection of a #wide street# and a #narrow street#, the #street wall# shall rise for a minimum of 60 feet above #curb level# but shall not exceed a height of 85 feet above #curb level#. Notwithstanding the above requirements, for the 25 feet of a #zoning lot# furthest from the intersection of a #wide street#and a #narrow street#, the height of the #street wall# shall be 60 feet or the height of the adjacent #building# fronting on the same #street line#, whichever is greater. Above the ceiling of the second #story#, 75 percent of the aggregate area of the mandatory #street walls# at each #story# shall be within five feet of the #street line#; the mandatory #street wall# shall about the #street line# at least once every 25 feet; and at the intersection of two #street lines# the mandatory #street wall# shall be located within five feet of the #street line#, measured perpendicular to the #street line#. For #residential# and community facility #developments# or #enlargements#, recesses shall comply with the applicable #outer court# provisions of Sections 23-84 and 24-63.

For any #zoning lot# located in a Historic District designated by the Landmarks Preservation Commission, the minimum base height of a #street wall# may vary between the height of the #street wall# of an adjacent #building# before setback, if such height is lower than the minimum base height required, up to the minimum base height requirements of this Chapter.

For any #zoning lot# located in a Historic District designated by the Landmarks Preservation Commission, the location of the #street wall# of any #building# may vary between the #street wall# location requirements of this Chapter and the location of the #street wall# of an adjacent #building# fronting on the same #street line#.

(5) Curb cuts

Curb cuts shall not be permitted on Greenwich Street, Murray Street and Chambers Street.

(c) Area A3

The regulations applicable to a C6-3A District shall apply to all new #developments# and #enlargements#, except as set forth herein.

(1) Height and setback regulations

The height and setback regulations of Section 35-24 (Special Street Wall Location and Height and Setback Regulations in Certain Districts) shall not apply. In lieu thereof, the following height and setback regulations shall apply:

(i) Permitted obstructions

Permitted obstructions for all #buildings or other structures# shall be as set forth in Section 33-42.

(ii) Measurement of height

Heights of all #buildings or other structures# shall be measured from the #base plane#.

(iii) #Street wall# location

The #street wall# of any #development# or #enlargement# shall be located on the #street line# and extend along the entire #street# frontage of the #zoning lot# not occupied by existing #buildings#, and shall rise to at least a height of 60 feet or the height of the #building#, whichever is less. However, to allow articulation of #street walls# at the intersection of two #street lines#, the #street wall# may be located anywhere within an area bounded by the two #street lines# and a line connecting such #street lines#

at points 15 feet from their intersection. Recesses, not to exceed three feet in depth from the #street line#, shall be permitted on the ground floor where required to provide access to the #building#. At any level above the ground floor, but at least 12 feet above the level of the #base plane#, recesses shall be permitted in the #street wall# for #outer courts# or articulation of #street walls# at the intersection of two #street lines# as set forth in this Section. The aggregate width of such recesses shall not exceed 30 percent of the width of the #street wall# at any level.

(iv) Maximum height of #street walls# and required setbacks

> The maximum height of a #street wall# before setback shall be 85 feet or the height of an adjoining #building# fronting on the same #street line# with a height of at least 60 feet, whichever is less. Setbacks are required for all portions of #buildings# that exceed these maximum #street wall# heights. At a height not lower than 60 feet nor higher than 85 feet, or the height of an adjoining #building# fronting on the same #street line# which is less than 85 feet, a setback with a depth of at least 10 feet shall be provided from any #street wall# fronting on a #wide street#, and a setback with a depth of at least 15 feet shall be provided from any #street wall# fronting on a #narrow street#, except that such dimensions may include the depth of any permitted recesses in the #street wall#.

(v) Maximum building height

No #building or other structure# shall exceed a height of 135 feet.

(vi) Vertical #enlargements# of low #buildings#

Existing #buildings# with #street walls# less than 60 feet in height may be vertically #enlarged# by up to one #story# or 15 feet, whichever is less, without regard to the #street wall# location provisions of paragraph (c)(1)(iii) of this

 ${\bf (2)} \hspace{1.5cm} {\bf Special \ regulations \ for \ narrow \ \#buildings\#}$

A #building# or portion of a #building# may be constructed above the maximum height of #street wall# permitted pursuant to Section 23-692 (Height limitations for narrow buildings or enlargements), provided such portion of a #building# exceeding such height limitation does not exceed a height of one #story# or 15 feet, whichever is less, and provided such portion of a #building# is set back at least 10 feet from the #street wall# of the #building# facing a #wide street#, and 15 feet from the #street wall# of a #building# facing a #narrow street#.

(d) Area<u>s</u> A4<u>, A5, A6 and A7</u>

Except as set forth herein, the #bulk# regulations of the underlying district shall apply.

(1) In C6 2A and C6 3A Districts, the hHeight and setback regulations, as set forth in Table A of Section 35-24, shall be modified, as follows:

District <u>Area</u>	Minimum base height (in ft.)	Maximum base height (in ft.)	Maximum building height (in ft.)
C6-2A C6-3A A4	60 60	70 70	110 140
<u>A5</u>	<u>60</u>	<u>70</u>	<u>110</u>
$\frac{A6}{A7}$	<u>60</u> <u>60</u>	<u>85</u> <u>85</u>	$\frac{120}{120}$

In a C6-3A District, Area A4, a penthouse portion of a #building#, not exceeding ten feet in height, may be constructed above the maximum building height, provided that such penthouse portion is set back at least 25 feet from any #narrow street#.

In Area A4, However, the provisions of this paragraph, (d) (1), shall not apply to any #building# located in Historic Districts designated by the Landmarks Preservation Commission.

(2) The provisions of Section 33-42 (Permitted Obstructions) shall apply to all #buildings# within Area A4, except that elevator or stair bulkheads, roof water tanks, cooling towers or other mechanical equipment (including enclosures), may penetrate a maximum height limit provided that either the product, in square feet, of the #aggregate width of street walls# of such obstructions facing

each #street# frontage, times their average height, in feet, shall not exceed a figure equal to eight times the width, in feet, of the #street wall# of the #building# facing such frontage or, the #lot coverage# of all such obstructions does not exceed 20 percent of the #lot coverage# of the #building#, and the height of all such obstructions does not exceed 40 feet. In addition, dormers may penetrate a maximum base height in accordance with the provisions of paragraph (c) of Section 23-621 (Permitted obstructions in certain districts).

(3) In a C6 3A District, tThe maximum #floor area ratio# permitted on a #zoning lot# shall be 6.5-as follows:

<u>Area</u>	Maximum #floor area ratio#
<u>A4</u>	6.5
<u>A5</u>	<u>5.5</u>
<u>A6</u>	5.4
<u>A7</u>	$\underline{5.0}$

(4) In a C6-2A District, the maximum #floor area ratio# permitted on a #zoning lot# shall be 5.5.

Applicability of Inclusionary Housing Program

R8A Districts within Area A6 shall be #Inclusionary Housing designated areas#, pursuant to Section 12-10 (DEFINITIONS), for the purpose of making the Inclusionary Housing Program regulations of Section 23-90 inclusive, applicable as modified within the Special District. The base #floor area ratio# for any #zoning lot# containing #residences# shall be 5.4. Such base #floor area ratio# may be increased to a maximum of 7.2 through the provision of #affordable housing# pursuant to the provisions for #Inclusionary Housing designated areas# in Section 23-90 (INCLUSIONARY HOUSING), except that the height and setback regulations of paragraph (a) of Section 23-954 (Additional requirements for compensated developments) shall not apply. In lieu thereof, the height and setback regulations of this Chapter shall apply.

(e) Area B2

In Area B2, except as modified by the express provisions of this Chapter, the underlying district regulations are superseded and replaced by the regulations applicable in M2 4 Districts.

111-105 Museums or non-commercial art galleries

Areas B1 and B2

In any #building#, a museum or non commercial art gallery is permitted on the ground floor where a #use# in Use Group 6 is permitted pursuant to the provisions of Sections 111 102 and above the ground floor where #joint living work quarters for artists# or #loft dwellings# are permitted pursuant to the provisions of Sections 111 101 or 111 103.

HIF II Bulk Regulations for Buildings Containing Loft Dwellings or Joint Living Work Quarters for Artists

#Joint living work quarters for artists# located within the District shall comply with all the #bulk# regulations of this Section applicable to #loft dwellings#.

111-111 Loft dwelling requirements

a) All #loft dwellings# shall have one or more windows
which open into a #street# or a #yard# of 30 feet
minimum donth

) (1) The minimum #floor area# contained within a #loft dwelling# shall be not less than 2,000 square feet, except that:

(i) where a #loft dwelling# occupies
the entire usable area of a floor,
there shall be no minimum
#floor area#:

(ii) where a #loft dwelling# has a minimum clear width of 14 feet throughout and has windows opening onto both a #street# and a #yard# which has a depth of 10 percent of the depth of the #loft dwelling#, there shall be no minimum #floor area#;

(iii) where the ratio in a #loft
dwelling# of the window area
opening onto a #street# or a
#yard# of 30 feet minimum
depth to the #floor area#
contained within the #loft
dwelling# exceeds 5 percent, the
minimum #floor area#
contained within the #loft
dwelling# may be reduced by
200 square feet for each
additional percent, to a ratio of
10 percent; or

(iv) where the ratio in a #loft
dwelling# of the window area
opening onto a #street# or a
#yard# of 30 feet minimum
depth to the #floor area#
contained within the #loft
dwelling# equals or exceeds 10
percent, there shall be no

minimum #floor area#

(2) The minimum #loft dwelling# size and #yard# requirement, however, may be replaced by the requirements of Section 15-026 (Special bulk regulations for certain pre existing dwelling units, joint living work quarters for artists and loft dwellings) for #loft dwellings#

(i) for which a determination of #residential# occupancy on September 1, 1980 has been

(ii) that are registered Interim
Multiple Dwellings or are found
covered by the New York City
Loft Board pursuant to Article
7C of the New York State
Multiple Dwelling Law; or

(iii) that the Loft Board determines were occupied for #residential use# on September 1, 1980.

#Loft dwellings# existing on September 1, 1980, may not be subsequently divided into dwellings that do not meet the requirements of paragraphs (a), (b)(1) and (e) of this Section, unless required by the Loft Board for the legalization of Interim Multiple Dwelling units in the implementation of Article 7C of the New York State Multiple Dwelling Law.

No #building# that meets the density requirements of paragraph (e) of this Section may subsequently add additional units or quarters except in accordance thereof. No #building# to which the regulations of Section 15 026 have been applied may subsequently add additional units or quarters except in accordance with the requirements of paragraph (e).

(e) The number of #loft dwellings# shall not exceed one per 1,000 square feet of #floor area# devoted to #loft dwellings#, except as a result of the application of paragraph (b)(2) of this Section.

(d) Mezzanines constructed pursuant to Chapter 26 of the Administrative Code shall be allowed within individual #loft dwellings#, provided that the gross #floor area# of each mezzanine does not exceed 33 and 1/3 percent of the #floor area# contained within such #loft dwelling#. Such mezzanines are permitted only in #buildings# with an existing #floor area ratio# of 12 or less and only between floors, or between a floor and a roof, existing on January 22, 1998, that are to remain. Such mezzanines shall not be included as #floor area# for the purpose of calculating the minimum required size of a #loft dwellings# or for calculating #floor area# devoted to #loft dwellings#.

(e) No #building# in Areas B1 and B2 containing #loft dwellings# or #joint living work quarters for artists# shall be #enlarged#, except that such #buildings# containing #loft dwellings# may be #enlarged# by special permit of the City Planning Commission, pursuant to Section 111 51 (Special Permit for Enlargements of Buildings Containing Loft Dwellings). Mezzanines shall be permitted as provided in paragraph (d) of this Section.

Open space equivalent

At least 30 percent of the gross roof area of a #building# containing 15 or more #loft dwellings# shall be #developed# for recreational #use#.

For each additional #loft dwelling#, 100 square feet of additional roof area shall be #developed# for recreational #use# up to a maximum of 50 percent of the gross roof area. This recreational area shall be accessible to all the occupants of said #loft dwellings# and their guests for whom no fees are charged.

111-20 MINOR MODIFICATIONS

On application, the Chairperson of the City Planning Commission may grant minor modifications to the following provisions of this Chapter:

(a) The requirements of Section 111 101 relating to location of #loft dwellings# or #joint living work quarters for artists# below the floor level of the third #story# of a #building# in Areas B1 and B2, and Section 111 102, paragraph (b), relating to #use# restrictions in #floor area# on the ground floor may be modified provided that the Chairperson finds that the owner of the space has made a good faith effort to rent such space to a mandated #use# at fair market restals.

Such efforts shall include but not be limited to:

advertising in local and city wide press;

listing the space with brokers;

notifying the New York City Office of Economic Development; and

informing local and city wide industry groups.

Such efforts shall have been actively pursued for a period of no less than six months for #buildings# under 3,600 square feet and one year for #buildings# over 3,600 square feet prior to the date of the application.

(b) The requirements of Section 111 111 relating to #loft dwellings# may be modified provided that the Chairperson has administratively certified to the Department of Buildings that the design of the #loft dwellings# or #joint living work quarters for artists# provides sufficient light and air to allow minor modifications of these provisions.

(e) The requirements of Section 111-112 relating to roof top #open space# may be modified provided that the Chairperson has administratively certified to the Department of Buildings that the roof either is unsuited for #open space use# or cannot be made suitable for #open space use# at reasonable cost.

(d) The requirements of Section 111 103 (Additional use restrictions), paragraph (b), relating to #loft dwellings# and #joint living work quarters for artists# in #buildings# within Area B1 and B2, where the #lot coverage# is 5,000 square feet or more, may be modified provided that:

1) such #floor area# was occupied on
September 1, 1980, as #loft dwellings# or
#joint living work quarters for artists#, or
consists of registered Interim Multiple
Dwellings, or is found covered by the New
York City Loft Board pursuant to Article
7C of the New York State Multiple
Dwelling Law;

such #building# consisted, on June 21, 1983, of two or more contiguous sections separated structurally by load bearing walls, with independent entrances, independent addresses, and other evidence of the independent functional use of each section of the #building#, which evidence may include but is not limited to separate deeds, separate tax lots, separate certificates of occupancy, or separate utilities or systems for the entirety of each section of the #building#; and

(3) the section within which such #floor area# is located has a #lot coverage# of less than 5,000 square feet of #lot area#.

A developer must send a copy of any request for modification pursuant to this Section to the applicable Community Board at least ten days prior to the next regularly scheduled Community Board meeting. If the Community Board elects to comment on such requests, it must do so within 30 days of such notification.

111-21 Notice of Filing to Create Loft Dwellings or Joint Living-Work Quarters for Artists

A duplicate copy of the application for an alteration permit shall be sent to the City Planning Commission by the applicant for information purposes only. No building permit shall be issued by the Department of Buildings for such #loft dwellings# or #joint living work quarters for artists# without the acknowledged receipt of such notice by the City Planning Commission.

$\frac{111-23}{2}$

Modification of Location and Additional Use Regulations by Authorization of the City Planning Commission

The provisions of Section 111 101 (Location of permitted uses in buildings containing loft dwellings or joint living work quarters for artists), relating to the prohibition of #loft dwellings# or #joint living work quarters for artists# below the level of the third #story# of a #building# in areas B1 and B2, and Section 111 103 (Additional use regulations), paragraph (b), relating to #loft dwellings# and #joint living work quarters for artists# in #buildings# within Areas B1 and B2 where the #lot coverage# is 5,000 square feet or more, may be modified by authorization of the City Planning Commission, provided that:

(a) such #building# is either a landmark or lies within a Historic District designated by the Landmarks
Preservation Commission;

(b) any alterations to the subject #building# required in connection with such conversion to #loft dwellings# or #joint living work quarters for artists# have received a Certificate of Appropriateness or other permit from the Landmarks Preservation Commission; and

(e) a program has been established for continuing maintenance that will result in the preservation of the subject #building# or #buildings# as evidenced by a report from the Landmarks Preservation

In order to grant an authorization, the City Planning Commission shall find that such modification shall have minimal adverse effects on the conforming #uses# located within the #building# and in the surrounding area.

The City Planning Commission may prescribe appropriate additional conditions and safeguards in order to enhance the character of the #development# and to minimize adverse effects on the character of the surrounding area.

111-30 ENVIRONMENTAL CONDITIONS FOR AREA A2-

(a) All #developments# or #enlargements# shall be subject to Ambient Noise Quality Zone Regulations*. #Uses# listed in Use Group 11A shall be subject to the performance standards of an M1 District.

(b) All new #dwelling units# shall be provided with a minimum 35dB(A) of window wall attenuation in order to maintain an interior noise level of 45dB(A), or less, with windows closed. Therefore, an alternate means of ventilation is required.

Ambient Noise Quality Regulations for an M2
District as set forth in the Noise Control Code for
the City of New York, Article VI(B).

SPECIAL PERMITS

<u>111-31</u>

Special Permit for Large Transient Hotels

In Areas A4 through A7, the City Planning Commission may permit #transient hotels# that are comprised of more than

100 sleeping units, provided the Commission shall find that such #transient hotel#, resulting from a #development#, #enlargement#, #extension# or change of #use#, is so located as not to impair the essential residential character of, or the future use or development, of the surrounding area.

The Commission may prescribe additional conditions and safeguards to minimize adverse effects on the character of the surrounding area.

111-4032

Special Permit for Certain Large Commercial Establishments SPECIAL PERMIT FOR CERTAIN LARGE RETAIL FACILITIES

The City Planning Commission may permit the total #floor area# of large commercial establishments retail facilities subject to Section 111–102, paragraph (a)(3) to exceed the underlying limitations #floor area# requirements set forth in Section 111-13, paragraphs (a)(3) and (b)(4) on square feet to exceed 20,000 square feet of #floor area#, including the #floor area# requirements for retail #cellar# space allotted to such #uses#, in #buildings# fronting on Chambers Street, Church Street, Greenwich Street, Hudson Street or West Broadway, and 10,000 square feet of #floor area#, including retail #cellar# space allotted to such #uses#, in #buildings# fronting on other #streets#. , provided

As a condition of granting a special permit for such large #commercial# establishments, the Commission finds that:

- such #development#, #enlargement#, #extension# or change of #use# is so located as not to impair the essential character or the future use of, or development of, the surrounding area; and
- (b) the #streets# providing access to the facility will be adequate to handle the vehicular and pedestrian traffic generated by such #use#.

The Commission may prescribe additional conditions and safeguards to minimize adverse effects on the character of the surrounding area.

111-40 REQUIREMENTS FOR LOFT DWELLINGS CONSTRUCTED PRIOR TO (EFFECTIVE DATE)

The following is applicable to all existing #loft dwellings#, created prior to (effective date), within the #Special Tribeca Mixed Use District#.

- (a) All #loft dwellings# shall have one or more windows which open into a #street# or a #yard# with a minimum depth of 30 feet.
- (b) The minimum #floor area# contained within a #loft dwelling# shall be not less than 2,000 square feet, except that:
 - (i) where a #loft dwelling# occupies
 the entire usable area of a floor,
 there shall be no minimum
 #floor area#;
 - (ii) where a #loft dwelling# has a minimum clear width of 14 feet throughout and has windows opening onto both a #street# and a #yard# which has a depth of 10 percent of the depth of the #loft dwelling#, there shall be no minimum #floor area#;
 - (iii) where the ratio in a #loft dwelling# of the window area opening onto a #street# or a #yard# of 30 feet minimum depth to the #floor area# contained within the #loft dwelling# exceeds five percent, the minimum #floor area# contained within the #loft dwelling# may be reduced by 200 square feet for each additional percent, to a ratio of 10 percent; or
 - (iv) where the ratio in a #loft
 dwelling# of the window area
 opening onto a #street# or a
 #yard# of 30 feet minimum
 depth to the #floor area#
 contained within the #loft
 dwelling# equals or exceeds 10
 percent, there shall be no
 minimum #floor area#.
 - (2) The minimum #loft dwelling# size and #yard# requirementmay be replaced by the requirements of Section 15-026 (Special bulk regulations for certain preexisting dwelling units, joint living-work quarters for artists and loft dwellings) for #loft dwellings#:
 - (i) for which a determination of #residential# occupancy on September 1, 1980 has been made;
 - (ii) that are registered Interim
 Multiple Dwellings or are found
 covered by the New York City
 Loft Board pursuant to Article
 7C of the New York State
 Multiple Dwelling Law; or
 - (iii) that the Loft Board determines were occupied for #residential use# on September 1, 1980.

#Loft dwellings# existing on September 1, 1980, may not be subsequently divided into multiple #loft dwellings# that do not meet the requirements of paragraphs (a), (b)(1) and (c) of this Section, unless required by the Loft Board for the legalization of Interim Multiple Dwelling units in the implementation of Article 7C of the New York State Multiple Dwelling Law.

No #building# that meets the density requirements of this paragraph (c) may subsequently add additional units or quarters except in accordance thereof. No #building# to which the regulations of Section 15-026 have been applied may subsequently add additional units or quarters except in accordance with the requirements of paragraph (c).

The number of #loft dwellings# shall not exceed one <u>(c)</u> per 1,000 square feet of #floor area# devoted to #loft dwellings#, except as a result of the application of paragraph (b)(2) of this Section.

> No #building# that meets the density requirements of paragraph (c) of this Section may subsequently add additional units or quarters except in accordance thereof. No #building# to which the regulations of Section 15-026 have been applied may subsequently add additional units or quarters except in accordance with the requirements of paragraph (c).

- (<u>d</u>) Mezzanines constructed pursuant to Chapter 26 of the Administrative Code shall be allowed within individual #loft dwellings#, provided that the gross $\underline{ t #floor area {t} t of each mezzanine does not exceed 33}$ and 1/3 percent of the #floor area# contained within such #loft dwelling#. Such mezzanines are permitted only in #buildings# with an existing #floor area ratio# of 12 or less and only between floors, or between a floor and a roof, existing on January 22, 1998, that are to remain. Such mezzanines shall not be included as #floor area# for the purpose of calculating the minimum required size of a #loft dwelling# or for calculating #floor area# devoted to #loft dwellings#.
- At least 30 percent of the gross roof area of a <u>(e)</u> #building# containing 15 or more #loft dwellings# shall be provided for recreational #use#. For each additional #loft dwelling#, 100 square feet of additional roof area shall be #developed# for recreational #use# up to a maximum of 50 percent of the gross roof area. This recreational area shall be accessible to all the occupants of said #loft dwellings# and their guests for whom no fees are charged.
- Existing #loft dwellings# may be #extended#, <u>(f)</u> #enlarged#, or subdivided into two or more #loft dwellings# only in accordance with the provisions of $\underline{this\ Section.\ In\ addition,\#floor\ area\#\ added\ to\ an}$ existing #loft dwelling# shall not be subject to the provisions of Section 32-42 (Location within Buildings).

SPECIAL PERMIT FOR CONVERSION TO LOFT **DWELLINGS OR JOINT LIVING WORK QUARTERS** FOR ARTISTS

The City Planning Commission may permit, in Areas B1 and B2, the modification of the #use# provisions of Sections 111 101 (Location of permitted uses in buildings containing loft dwellings or joint living work quarters for artists), Section 111 102 (Ground floor use restrictions), paragraph (b), or 111 103 (Additional use regulations), paragraph (b), to allow #loft dwellings# or #joint living work quarters for artists# on any #story# in any #building#, provided the Comm finds that:

- the conversion will not harm the commercial and manufacturing sectors of the City's economy;
- the conversion will not harm the commercial and manufacturing character of the surrounding ar
- the process of conversion will not unduly burden #commercial# and #manufacturing uses# in the #building#; and
- the neighborhood in which the conversion is taking place will not be excessively burdened by increased #residential# activity.

All #loft dwellings# or #joint living work quarters for artists# permitted by this special permit shall meet the standards of e applicable district for such units or quarters. The City Planning Commission may prescribe appropriate conditions and safeguards to minimize adverse effects on the character of the surrounding area, including requiring the preservation of #floor area# for #commercial# or #r

Special Permit for Enlargements of Buildings **Containing Loft Dwellings**

rea B1, outside of historic districts designated by the Landmarks Preservation Commission, the City Planning Commission may permit:

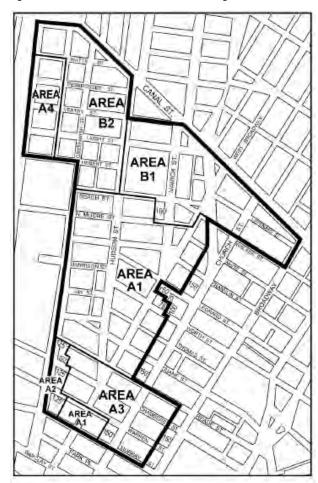
- #loft dwellings# in #buildings# designed for non sidential use# and erected prior to December 15, 1961, that have since been #enlarged#; or
- the #enlargement# of #buildings# designed for non sidential use# and erected prior to December 15, 1961, for #loft dwellings#, provided that:
 - all #loft dwellings# comply with the requirements of Section 111 111 or have received a certification pursuant to Section 111 20, paragraph (b);
 - #bulk# regulations of an M1 5 District shall apply, except that the #enlarged# of the #building# shall comply

(Minimum Required Rear Yards) and 23 86 (Minimum Distance Between Legally Required Windows and Walls or Lot Lines) applicable to R8 Districts; and

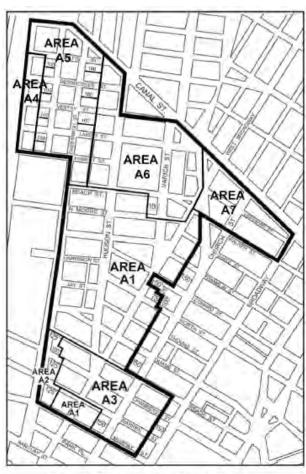
maximum #floor area ratio# for all #loft dwellings# shall not exceed 5.0. order to grant a special permit, the City Planning Commission shall find that the process of #enlargem not unduly burden #commercial# and #manufacturing uses# in the #building# and the neighborhood in which the #enlargement# is taking place will not be exce urdened by increased #residential# activity.

The City Planning Commission may prescribe appropriate conditions and safeguards to minimize adverse effects on the character of the surrounding area, including requiring the preservation of #floor area# for #commercial# or anufacturing uses#.

Appendix A Special Tribeca Mixed Use District Map



 Special Tribeca Mixed Use District Area Boundary



 Special Tribeca Mixed Use District - Area Boundary

Area A1: General Mixed Use Area Area A2: Limited Mixed Use Area Area A3: General Mixed Use Area Area A4: General Mixed Use Area Area B1: Limited Mixed Use Area Area B2: Limited Mixed Use Area Area A5: General Mixed Use Area Area A6: General Mixed Use Area Area A7: General Mixed Use Area

APPENDIX F **Inclusionary Housing Designated Areas**

The boundaries of #Inclusionary Housing designated areas# are shown on the maps listed in this Appendix F. The

#Residence Districts# listed for such areas shall include #Commercial Districts# where #residential buildings# or the #residential# portion of #mixed buildings# are governed by the #bulk# regulations of such #Residence Districts#.

In addition, the following special purpose districts contain #Inclusionary Housing designated areas#, as set forth within such special districts:

#Special 125th Street District# - see Section 97-421 (Inclusionary Housing)

#Special Clinton District# - see Section 96-81 (C6-3X Designated District)

#Special Coney Island District# - see Section 131-321 (Special floor area regulations for residential uses)

#Special Downtown Jamaica District# – see Section 115-211 (Special Inclusionary Housing regulations)

#Special Garment Center District# – see Sections 121-31 (Maximum Permitted Floor Area) and 93-23 (Modifications of Inclusionary Housing Program)

#Special Harlem River Waterfront District# – see Section $87\text{-}20 \ (\text{SPECIAL FLOOR AREA REGULATIONS})$

#Special Hudson Yards District# - see Section 93-23 (Modifications of Inclusionary Housing Program)

#Special Long Island City Mixed Use District# - see Section 117-631 (Floor area ratio and lot coverage modifications)

#Special Southern Hunters Point District# – see Section 125-22 (Newtown Creek Subdistrict)

 $\label{eq:special-problem} \begin{tabular}{ll} \#Special\ Tribeca\ Mixed-Use\ District\#-see\ paragraphs\ (d)(3)\\ and\ (d)(4)\ of\ Section\ 111-20\ (SPECIAL\ BULK\ PROVISIONS\) \\ \end{tabular}$ FOR AREAS A1 THROUGH A7)

#Special West Chelsea District#-see Section 98-26 (Modifications of Inclusionary Housing Program)

* * *

No. 8

N 100370 (A) ZRM IN THE MATTER OF an application submitted by the Department of City Planning pursuant to Section 201 of the New York City Charter, for an amendment of the Zoning Resolution of the City of New York, concerning Article XI, Chapter I (Special Tribeca Mixed Use District)

Matter in <u>underline</u> is new, to be added; Matter in strikeout is to be deleted; Matter with # # is defined in Section 12-10; * indicates where unchanged text appears in the Zoning Resolution

Article I

Chapter 2

Construction of Language and Definitions

12-10

DEFINITIONS

Accessory use, or accessory

An #accessory use# includes:

in C6-2M, C6-4M, M1-5M, M1-6M, M1-5A, and M1-(iv) 5B Districts and the #Special Tribeca Mixed Use District#, no living or sleeping accommodation for caretakers is permitted in any #building# which contains a #residential use# or a #joint living-work quarters for artists#.

* * *

Joint living-work quarters for artists

A "joint living-work quarters for artists" consists of one or more #rooms# in a non-#residential building#, on one or more floors, with lawful cooking space and sanitary facilities meeting the requirements of the Housing Maintenance Code, occupied:

- and arranged and designed for use by, and is used by, not more than four non-related #artists#, or an #artist# and his household, and including adequate working space reserved for the #artist#, or #artists# residing therein;
- (b) by any household residing therein on September 15, 1986, whose members are all unable to meet the #artist# certification qualifications of the Department of Cultural Affairs that registers with the Department of Cultural Affairs prior to nine months from January 8, 1987; or
- by any person who is entitled to occupancy by any (c) other provision of law.

An #artist# is a person so certified by the New York City Department of Cultural Affairs.

Regulations governing #joint living-work quarters for artists# are set forth in Article I, Chapter 5, Sections 42-14, paragraph (D) (Use Group 17 - Special Uses), 42-141 (Modification by certification of the City Planning Commission of uses in M1-5A and M1-5B Districts), 43-17 (Special Provisions for Joint Living-Work Quarters for Artists), and 74-78 (Conversions of Non-Residential Buildings) and Article XI, Chapter 1 (Special Tril

* * *

Loft dwelling

A "loft dwelling" is a #dwelling unit# in the #Special Tribeca

Mixed Use District#, in a #building# designed for non-#residential use# erected prior to December 15, 1961. Regulations governing #loft dwellings# are set forth in Sections 111-11 (Residential use modification) and 111-40 (REQUIREMENTS FOR LOFT DWELLINGS CONSTRUCTED PRIOR TO (EFFECTIVE DATE). Article XI, Chapter 1 (Special Tribeca Mixed Use District).

Chapter 5

Residential Conversion of Existing Non-Residential Buildings

15-011

Applicability within Special Districts

The provisions of this Chapter shall apply in any #Special Mixed Use District# as modified by Article XII, Chapter 3 (Special Mixed Use District).

The provisions of this Chapter shall apply in the #Special Downtown Jamaica District# as modified by Article XI, Chapter 5 (Special Downtown Jamaica District).

The provisions of this Chapter shall apply in the #Special St. George District# as modified by Article XII, Chapter 8 (Special St. George District).

The provisions of this Chapter shall apply in the #Special Coney Island District# as modified by Article XIII, Chapter 1 (Special Coney Island District).

The Preservation Area of the #Special Clinton District# is excluded from the applicability of the provisions of this Chapter.

The provisions of this Chapter shall apply in the #Special Tribeca Mixed Use District# as modified by Article XI, Chapter 1 (Special Tribeca Mixed Use District),

Except as specifically set forth in Sections 15-013 and 15-026, the provisions of this Chapter are not applicable in the #Special Tribeca Mixed Use District#.

15-013

15-013

Building permits and variances issued before the effective date of amendment

(a) Building permits in Manhattan Community Districts 1, 2, 3, 4, 5 and 6

- (2)for all #floor area# for which the Board has made a finding that, as of the date said building permit lapsed, there was substantial construction in compliance with the approved plans pursuant to which said lapsed permit has been granted. A finding of substantial construction shall not be made unless, as of the date said permit lapsed, the #floor area# was either vacant or occupied by #residential# or #joint living-work quarters for artists use#, and unless the expenditures prior to the date said permit lapsed were significant in proportion to the costs of construction of the entire project, not including the costs of acquisition, demolition, professional fees or financing. Notwithstanding anything to the contrary above, the building permit shall only be reinstated pursuant to the provisions of this Section, provided that for any portion of the #building# for which said permit is reinstated:
 - the conversion shall comply with the provisions of Sections 15-12, 15-24, or 42-14, $paragraph\ (D)(1)(e), \, \textcolor{red}{or}\ 111\ 112,$ as appropriate in the zoning district in which the #building# being converted is located, except that the Board may modify the requirements of Sections 15-12, 15-24, or 42-14, paragraph (D)(1)(e), or 111 112, provided that the rooftop open space was not permitted under said building permit and the Board determines that the roof either is unsuited for open space #use# or cannot be made suitable for open space #use# at a reasonable cost;

* * * 15-026

15-026 Special bulk regulations for certain pre-existing dwelling units, joint living-work quarters for artists and loft dwellings

- (a) The minimum size, #yard#, and density requirements of Sections 15-111, 15-22, 43-17 and 111-111 Section 111-40 (REQUIREMENTS FOR LOFT DWELLINGS CONSTRUCTED PRIOR TO (EFFECTIVE DATE)) may be replaced by the requirements of this Section for #dwelling units#, #joint living-work quarters for artists# or #loft dwellings#:
 - (1) existing on September 1, 1980 for which a determination of #residential# or #joint living-work quarters for artists# occupancy has been made pursuant to Sections 15-021_paragraph (c), 15-215, 42-133_paragraph (a), 42-141_paragraph (b); or 74-782, or 111-201 paragraph (a); or

- (2) that are registered Interim Multiple
 Dwellings or are found covered by the
 New York City Loft Board pursuant to
 Article 7C of the New York State Multiple
 Dwelling Law; or
- (3) that the Loft Board determines were occupied for #residential use# or as #joint living-work quarters for artists# on September 1, 1980.
- Unless required by the Loft Board for the legalization of Interim Multiple Dwelling Units in the implementation of Article 7C of the New York State Multiple Dwelling Law, #dwelling units# or #joint living-work quarters for artists# described in paragraph (a) and existing on such dates may not be divided subsequently into units or quarters of less than 1,200 square feet, and #loft dwellings# may not be divided subsequently into dwellings that do not meet the requirements of Section 111-111 paragraphs (a), (b)(1) and (e). Section 111-40.

(b)

No #building# that meets the density requirements of Sections 15-111 or <u>paragraph (c)</u> of <u>Section 111-40 111 111 paragraph (e)</u>, may subsequently add additional units or quarters except in accordance thereof. No #building# to which the regulations of this Section have been applied may subsequently add additional units or quarters except in accordance with the requirements of Sections 15-111-or 111 111 paragraph (e).

- (c) In lieu of the stated minimum size, #yard#, and density requirements of Sections 15-111, 15-22, 43-17 and Section 111-40 111-111, the following regulations shall apply:
 - (1) The minimum size of a #dwelling unit#,
 #joint livingwork quarters for artists#, or
 #loft dwelling# may be no less than 415
 square feet of #floor area#, provided that
 all of the following requirements are met:
 - (i) the unit or quarters shall contain one or more windows that open onto a #street# or thirty foot #yard#;
 - (ii) the area of such required window shall be not less than eight percent of the #floor area# of the unit or quarters and 50 percent of the area of such required window shall be openable; and
 - (iii) the interior dimension of the wall in which such required window is located shall be no less than 12 feet in width; or
 - (2) The minimum size of a #dwelling unit#,
 #joint livingwork quarters for artists#, or
 #loft dwelling# may be no less than 600
 square feet of #floor area#, provided that
 all of the following requirements are met:
 - (i) the unit or quarters shall contain one or more windows that open onto either:
 - (a) a ten foot #yard#,
 where the window sill
 of such required
 window is at least 23
 feet above #curb
 level#; or
 - (b) a 15 foot #yard#,
 where the window sill
 of such required
 window is less than 23
 feet above #curb
 level#; er
 - (c) a #court# with a minimum dimension of 15 feet perpendicular to such required window and 375 square feet or more in area; or
 - (d) a #street#;
 - (ii) the minimum horizontal distance between such required window opening onto a #yard# and any wall opposite such window on the same or another #zoning lot# shall be at least 15 feet;
 - (iii) the area of such required window shall be no less than five percent of the #floor area# of the unit or quarters, and 50 percent of the area of such required window shall be openable;
 - (iv) the interior dimension of the wall in which such required window is located shall be no less than 12 feet in width;
 (v) the average width of such unit or quarters shall be no less than 14 feet; and
 - (vi) not less than two-thirds of the #floor area# of the unit or quarters shall have a floor-to-

ceiling height of nine feet or

32-01

Special Provisions for Adult Establishments

In addition to the applicable regulations for the #uses# listed in a permitted Use Group, #adult establishments# shall be subject to the following provisions:

- (a) #Adult establishments# are not permitted in C1, C2, C3, C4, C5, C6-1, C6-2 or C6-3 Districts.
- In C6-4, C6-5, C6-6, C6-7, C6-8, C6-9, C7 or C8 (b) Districts, no #adult establishment# shall be established less than 500 feet from a house of worship, a #school#, a #Residence District#, a C1, C2, C3, C4, C5-1, C6-1, C6-2 or C6-3 District, or a #Manufacturing District#, other than an M1-6M District, in which new #residences#; or new #joint living-work quarters for artists# or new #loft dwellings# are allowed, under the provisi Zoning Resolution, as-of-right or by special permit or authorization. No provisions or findings of such special permit or authorization which require an assessment of the impact of new #residences#, or new #joint living-work quarters for artists# or new #loft dwellings# on #commercial# or #manufacturing uses# within a #Manufacturing District# shall be construed as a limitation on the scope of this provision. However, on or after October 25, 1995, an #adult establishment# that otherwise complies with the provisions of this paragraph shall not be rendered #non-conforming# if a house of worship or a #school# is established on or after April 10, 1995, within 500 feet of such #adult establishment#.

42-01

Special Provisions for Adult Establishments

In addition to the applicable regulations for the #uses# listed in a permitted Use Group, #adult establishments# shall be subject to the following provisions:

- a) #Adult establishments# are not permitted in a
 #Manufacturing District# in which #residences#, or
 #joint living-work quarters for artists# or #loft
 dwellings# are, under the provisions of the Zoning
 Resolution, allowed as-of-right or by special permit
 or authorization. No provisions or findings of such
 special permit or authorization which require an
 assessment of the impact of new #residences#, or
 new #joint living-work quarters for artists# or new
 #loft dwellings# on #commercial# or #manufacturing
 uses# within a #Manufacturing District# shall be
 construed as a limitation on the scope of this
 provision.
- (b) In all other #Manufacturing Districts#, no #adult establishment# shall be established less than 500 feet from a house of worship, a #school#, a #Residence District#, a C1, C2, C3, C4, C5-1, C6-1, C6-2 or C6-3 District, or a #Manufacturing District#, other than an M1-6M District, in which new #residences#; or new #joint living-work quarters for artists# or new #loft dwellings# are allowed, under the provisions of the Zoning Resolution, as-of-right or by special permit or authorization. No provisions or findings of such special permit or authorization which require an assessment of the impact of new #residences#; or new #joint living-work quarters for artists# or new #loft dwellings# on #commercial# or #manufacturing uses# within a #Manufacturing District# shall be construed as a limitation on the scope of this provision. However, on or after October 25, 1995, an #adult establishment# that otherwise complies with the provisions of this paragraph shall not be rendered #nonconforming# if a house of worship or a #school# is established on or after April 10, 1995, within 500 feet of such #adult establishment#.

42-53

Surface Area and Illumination Provisions

 $\rm M1~M2~M3$

No #illuminated sign# shall have a degree or method of illumination that exceeds standards established by the Department of Buildings by rule pursuant to the City Administrative Procedure Act. Such standards shall ensure that illumination on any #illuminated sign# does not project or reflect on #residences#, #loft dwellings# or #joint livingwork quarters for artists# so as to interfere with the reasonable use and enjoyment thereof. Nothing herein shall be construed to authorize a #sign with indirect illumination# to arrange an external artificial source of illumination so that direct rays of light are projected from such artificial source into #residences#, #loft dwellings# or #joint living-work quarters for artists#.

* * * * **42-532**

Non-illuminated signs

M1 M2 M3

In all districts, as indicated, non-#illuminated signs# with total #surface areas# not exceeding six times the #street# frontage of the #zoning lot#, in feet, but in no event more than 1,200 square feet for each #sign#, are permitted.

However, in any #Manufacturing District# in which #residences#, #loft dwellings# or #joint living-work quarters for artists# are, under the provisions of the Zoning Resolution, allowed as-of-right or by special permit or authorization, the total #surface area# of all such permitted #signs# shall not exceed six times the #street# frontage of the #zoning lot#, in feet, and that the #surface area# of each #sign# shall not exceed 750 square feet.

42-533

Illuminated or flashing signs

M1 M2 M3

However, in any #Manufacturing District# in which #residences#, #loft dwellings# or #joint living-work quarters for artists# are, under the provisions of the Zoning Resolution, allowed as-of-right or by special permit or authorization, the total #surface area# of all such permitted #signs# shall not exceed five times the #street# frontage of the #zoning lot#, in feet, and that the #surface area# of each #sign# shall not exceed 500 square feet.

42-541 Permitted projection M1 M2 M3

In all districts, as indicated, except as otherwise provided in Section 42-542 (Additional regulations for projecting signs), no permitted #sign# shall project across a #street line# more than 18 inches for double- or multi-faceted #signs# or 12 inches for all other #signs#, except that:

(a) In M1-5A, M1-5B, M1-5M and M1-6M Districts and in #Manufacturing Districts# mapped within the #Special Tribeca Mixed Use District#, for each establishment located on the ground floor, non-#illuminated signs# other than #advertising signs# may project no more than 40 inches across a #street line#, provided that along each #street# on which such establishment fronts, the number of such #signs# for each establishment shall not exceed two two-sided #signs# separated at least 25 feet apart, and further provided that any such #sign# shall not exceed a #surface area# of 24 by 36 inches and shall not be located above the level of the first #story# ceiling.

(b) **F**for #zoning lots# occupies . . .

Article VII Administration

* * *

Chapter 4
Special Permits by the City Planning Commission

* * *

Use Groups 3A and 4A Community Facilities and Certain Large Retail Establishments in Manufacturing Districts

74-921 Use Groups 3A and 4A community facilities

(a) Use modifications for Use Groups 3A and 4A in M1 Districts

In M1 Districts, except for houses of worship, the City Planning Commission may permit #uses# listed in Use Group 4A - Community Facilities and, in M1-5 Districts, except in M1-5A, M1-5B and M1-5M Districts, the Commission may permit museums and non-commercial art galleries as listed in Use Group 3A, provided that such community facility is located not more than 400 feet from the boundary of a district where such facility is permitted as-of-right and the Commission finds

(6) such facility will not impair the essential character of the surrounding area.

The provisions of this special permit relating to Use Group 3A museums and non commercial art galleries shall be inapplicable to the #Special Tribeca Mixed Use District#.

Article XI - Special Purpose Districts

Chapter 1 Special Tribeca Mixed Use District

Speciai Tribeca Mixed U

GENERAL PURPOSES

111-00

The "Special Tribeca Mixed Use District" established in this Resolution is designed to promote and protect public health,

among others, the following specific purposes:

(a) to retain adequate wage, job producing, stable industries within the Tribeca neighborhood;

safety, and general welfare. These general goals include,

- (b) to protect light manufacturing and to encourage stability and growth in the Tribeca neighborhood by permitting light manufacturing and controlled residential uses to coexist where such uses are deemed compatible;
- (c) to provide a limited new housing opportunity of a type and at a density appropriate to this mixed use
- (d) to insure the provision of safe and sanitary housing units in converted buildings; and
- (e) to promote the most desirable use of land and building development in accordance with the Plan for Lower Manhattan as adopted by the City Planning Commission.

111-02 General Provisions

The provisions of this Chapter shall apply to all #developments, enlargements, extensions#, alterations, #accessory uses#, open and enclosed, and changes in #uses# within the Special District.

#Loft dwellings# and #joint living work quarters for artists# are permitted #uses# within the Special District and #loft

dwellings# are the only permitted #residential use# in #buildings# designed for non #residential use# and erected prior to December 15, 1961. #Loft dwellings# and #joint living work quarters for artists# converted under the provisions of this Chapter, are not subject to the provisions of Section 32 42 (Location within Buildings).

#Buildings# designed for non #residential use#, and erected prior to December 15, 1961, that have not since been #enlarged# may be converted to #loft dwellings#, subject to the #bulk# regulations of Section 111 11 (Bulk Regulations for Buildings Containing Loft Dwellings or Joint Living Work Quarters for Artists).

#Buildings# designed for non #residential use#, and erected prior to December 15, 1961, that have since been #enlarged# may be converted to #loft dwellings#, and #buildings# designed for non #residential use# and erected prior to December 15, 1961, may be #enlarged# for #loft dwellings#, provided that such conversion or #enlargement# shall be made only by special permit of the City Planning Commission pursuant to Section 111-51 (Special Permit for Enlargements of Buildings Containing Loft Dwellings).

A #home occupation# may occupy a #loft dwelling# as an #accessory use# in excess of the #floor area# limitations of Section 12 10 (DEFINITIONS—Home occupation), and subject to the following:

- (a) Businesses operated as #home occupations# may have up to three non #residential# employees., and
- (b) Notwithstanding the limitation on #uses# listed in Section 12-10, a #home occupation# may include a permitted #commercial# or permitted #manufacturing use#. It shall not include the sale of merchandise produced elsewhere.
- (e) The Commissioner of Buildings may issue rules and regulations setting forth appropriate standards to implement the intent of this Section.

Museums or non commercial art galleries are permitted #uses# within Areas B1 and B2 of the Special District in accordance with the previsions of Section 111 105 (Museums or non commercial art galleries), and are subject to the #bulk# regulations applicable to #manufacturing uses# in Areas B1 and B2.

Except as modified by the express provisions of the District, the regulations of the underlying districts remain in effect.

111-03 District Map

The District Map for the #Special Tribeca Mixed Use District#, in Appendix A, identifies special areas comprising the Special District in which special zoning regulations carry out the general purposes of the #Special Tribeca Mixed Use District#. These areas are as follows:

- Area A1 General Mixed Use Area
- Area A2 Limited Mixed Use Area (Commercial and
- Area A3 General Mixed Use Area
- Area A4 General Mixed Use Area
- Area B1 Limited Mixed Use Area
- Area B2 Limited Mixed Use Area
- Area A5 General Mixed Use Area
- Area A6 General Mixed Use Area
- <u>Area A7 General Mixed Use Area</u>

111-10 SPECIAL USE REGULATIONS

111-101

Location of permitted uses in buildings containing loft dwellings or joint living work quarters for artists

Within Areas B1 and B2, #loft dwellings# and #joint living-work quarters for artists# are not permitted below the floor level of the third #story#, unless modified by the Chairperson of the City Planning Commission pursuant to Section 111-20 (MINOR MODIFICATIONS), paragraph (a), by authorization of the City Planning Commission pursuant to Section 111-23 (Modification of Location and Additional Use Regulations by Authorization of the City Planning Commission) or by special permit of the City Planning Commission pursuant to Section 111-50 (SPECIAL PERMIT FOR CONVERSION TO LOFT DWELLINGS OR JOINT LIVING WORK QUARTERS FOR ARTISTS).

111-11 Residential use modification

<u>Loft dwellings</u>

#Loft dwellings# created prior to (effective date) shall be governed by the provisions for #loft dwellings# in Section 111-40 (REQUIREMENTS FOR LOFT DWELLINGS CONSTRUCTED PRIOR TO (EFFECTIVE DATE)). Such #loft dwellings# may be #extended#, #enlarged#, or subdivided into two or more #loft dwellings# only in accordance with such provisions. No #loft dwellings# may be created after (effective date), except as the result of a subdivision of a #loft dwelling# existing prior to (effective date).

(b) Home occupations

A #home occupation# may occupy a #loft dwelling#, or a #dwelling unit# converted pursuant to Article I, Chapter 5 (Residential Conversion of Existing Non-Residential Buildings), as an #accessory use# pursuant to Section 15-13 (Special Home Occupation Provision), except that:

- (1) businesses operated as #home occupations# may have up to three non-#residential# employees; and
 - notwithstanding the limitation on #uses# listed in Section 12-10, a #home occupation# may include a permitted #commercial# or permitted #manufacturing use#.

111-102 <u>12</u> Ground floor use restrictions

<u>(2)</u>

(a) In all areas except Areas A2,s A1, A3 and A4C ground floor spaces in separate #buildings# may not be combined for #uses# in Use Groups 3, 4, 5 and 6, except in those #buildings# having frontage on Broadway, Chambers Street, Church Street, Greenwich Street, Hudson Street, Sixth Avenue, Varick Street, West Broadway or West Street.

(b) Areas B1 and B2

- 1) Use of the ground floor in #buildings#
 constructed prior to March 10, 1976, shall
 be restricted to #uses# in Use Groups 7, 9,
 11, 16, 17a, 17b, 17e or 17e, except that
 where a #use# other than these occupied
 the ground floor of a #building# prior to
 March 10, 1976, it shall be permitted in
 conformance with the underlying district
 regulations.
- (2) In #buildings# having frontage on Greenwich Street, West Street, Hudson Street, West Broadway or Canal Street, ground floor #uses# shall be permitted in conformance with the underlying districts except as provided in Section 111 103, paragraph (c).

111-103 <u>13</u> Additional use regulations

- (a) Areas A1, and A3 and A4
 - (1) #Uses# in Use Groups 16 and 17 shall be permitted, except the following #uses# are prohibited in all #buildings#:
 - within Use Group 16A:
 crematoriums, poultry or rabbit
 killing establishments,
 unenclosed automobile, boat,
 motorcycle or trailer sales,
 motorcycle rentals;
 - (ii)—all Use Group 16B #uses#, except #automotive service stations# by special permit pursuant to Section 73-21;
 - (iii) —all Use Group 16C #uses#;
 - within Use Group 16D: dry cleaning or cleaning or dyeing establishments, with no limitation on type of operation, solvents, #floor area# or capacity per establishment;
 - within Use Group 17B:
 manufacture of aircraft,
 automobiles, trucks, trailers,
 boats, motorcycles or chemicals;
 and
 - all Use Group 17C #uses#, except agriculture.
 - (2) The following #uses# are prohibited in #buildings# that do not front on Chambers Street, Church Street, Greenwich Street, Hudson Street, or West Broadway or West Street:
 - (i)—all Use Group 8A #uses#;
 - (ii) all Use Group 8D #uses#;
 - (iii)—all Use Group 10A #uses#, except depositories, photographic or motion picture studios, radio or television studios; and
 - (iv)—all Use Group 12A #uses#.
 - (3) In #buildings# fronting on Chambers
 Street, Church Street, Greenwich Street,
 Hudson Street, or West Broadway or
 West Street, the following retail facilities
 #uses# shall be limited to 20,000 square
 feet of #floor area# on a #zoning lot#,
 including retail #cellar# space allotted to
 such #uses#, except as otherwise provided
 in Section 111 40 111-32 (Special Permit
 For Certain Large Commercial
 Establishments):
 - (i)——all #uses# in Use Groups 6A and 6C;
 - (ii)——all #uses# in Use Group 10 with parking categories B or B1; and
 - the above #uses# when listed in other use groups.

Separate #buildings# on separate #zoning lots# may not be combined for #uses# in Use Groups 6A. and 6C and or all #uses# with parking categories B or B1.

in Use Group 10 with parking categories

In addition, in #buildings# not fronting on the above listed #streets# listed in paragraph (a)(3) of this Section, #uses# listed retail facilities in Use Groups 6A and 6C shall be limited to 10,000 square feet of #floor area# on a #zoning lot#, including retail #cellar# space allotted allocated to such #uses#, except as otherwise provided in Section 111-40 32.

(b) Areas B1 and B2

#Loft dwellings# and #joint living work quarters for artists# shall be permitted in #buildings# where the #lot coverage# is less than 5,000 square feet. #Loft dwellings# and #joint living work quarters for artists# shall be permitted in other #buildings other structures# only by special permit of the City Planning Commission, pursuant to Section 111 50 (SPECIAL PERMIT FOR CONVERSION TO LOFT DWELLINGS OR JOINT LIVING WORK QUARTERS FOR ARTISTS), or by minor modification of the Chairperson of the City Planning Commission, pursuant to Section 111 20, paragraph (d), or by authorization of the City Planning Commission, pursuant to Section 111 (Modification of Location and Additional Use Regulations by Authorization of the City Planning mission).

Areas A4, A5, A6 and A7

- (4) All #uses# listed in Use Groups 16B, 16C or 16D shall be permitted,
- (5) The following #uses# listed in Use Group 16A shall be permitted:

Carpentry, custom woodworking or custom furniture making shops

Electrical, glazing, heating, painting, paper hanging, plumbing, roofing or ventilating contractors' establishments, open or enclosed, with open storage limited to 5,000 sq. ft.

 $\frac{Household\ or\ office\ equipment\ or\ }{machinery\ repair\ shops}$

Machinery rental or sales establishments.

(6) All #uses# in Use Group 17 shall be permitted, except that the following #uses# shall be prohibited:

Building materials or contractors' yards, open or enclosed

Produce or meat markets, wholesale

Adhesives, including manufacture of basic components

Food products, including slaughtering of meat or preparation of fish for packing

<u>Laboratories</u>, <u>research</u>, <u>experimental or</u> testing

Leather products, including shoes, machine belting, or similar products

Metal stamping or extrusion, including costume jewelry, pins and needles, razor blades, bottle caps, buttons, kitchen utensils, or similar products

Pharmaceutical products

Plastic products, including tableware, phonograph records, buttons, or similar products

Rubber products, such as washers, gloves, footwear, bathing caps, atomizers, or similar products, including manufacture of natural or synthetic rubber

Shoddy

Soap or detergents.

(4) For establishments with frontage on #wide streets#, #uses# listed in Use Groups 6A, 6C and 10 shall be limited to 10,000 square feet of #floor area#. For establishments that front only upon a #narrow street#, such #uses# shall be limited to 5,000 square feet of #floor area#. For the purposes of this Section, #floor area# shall include retail #cellar# space allocated to such #uses#.

The #floor area# requirements of this paragraph, (b)(4), may be modified only pursuant to Section 111-32 (Special Permit For Certain Large Commercial Establishments).

(c) Eating or drinking establishments with entertainment and a capacity of more than 200 persons, or establishments of any capacity with dancing, as listed in Use Group 12A, in any location within a #building#, shall be permitted only by special permit of the Board of Standards and Appeals as provided in Section 73-244. In Area $\frac{A^2}{A^3}$ and $\frac{A^4}{A^4}$, tThe Board of Standards and Appeals shall additionally find for establishments of any capacity with dancing, as listed in Use Group 12A, that primary ingress and egress for such #uses# may only be located on <u>Broadway</u>, Chambers Street, Church Street, Greenwich Street, Hudson Street, Sixth Avenue, Varick Street, West Broadway or West Street, with only fire or emergency egress on other #streets#, and that no portion of such #use# may be located more than 100 feet, measured perpendicularly, from the abovelisted streets. Furthermore, such #uses# are restricted as provided in paragraph (a)(2) of this Section

(d) Areas A4, A5, A6 and A7

#Transient hotels# shall be allowed, except that #developments#, #enlargements#, #extensions# or changes of #use# that result in a #transient hotel# with greater than 100 sleeping units shall only be allowed pursuant to Section 111-31 (Special Permit For Large Transient Hotels).

However, any #transient hotel# that received a special permit pursuant to Section 74-711, granted prior to (effective date of amendment), may continue under the terms of such approval.

- (e) Environmental conditions for Area A2
 - (1) All #developments# or #enlargements# shall be subject to Ambient Noise Quality Zone Regulations*. #Uses# listed in Use Group 11A shall be subject to the performance standards of an M1 District.
 - (2) All new #dwelling units# shall be provided with a minimum 35dB(A) of window wall attenuation in order to maintain an interior noise level of 45dB(A), or less, with windows closed. Therefore, an alternate means of ventilation is required.
 - Ambient Noise Quality Regulations for an M2 District as set forth in the Noise Control Code for the City of New York, Article VI(B).

111-104 Special provisions for Areas A1, A2, A3, A4 and B2 111-20 SPECIAL BULK PROVISIONS FOR AREAS A1 THROUGH A7

(a) Area A1

The regulations applicable to a C6-2A District shall apply to all new #developments# and #enlargements#, except as set forth herein.

(1) Maximum #floor area ratio#

The maximum #floor area ratio# permitted on a #zoning lot# shall be 5.0.

(2) Special regulations for narrow #buildings#

A #building# or portion of a #building# may be constructed above the maximum height of <u>a</u> *street wall# permitted pursuant to Section 23-692 (Height limitations for narrow buildings or enlargements), provided the portion of a *building# exceeding such height limitation does not exceed a height of one *story# or 15 feet, whichever is less, and provided such portion is set back at least 10 feet from the *street wall# of the *building# facing a *wide street#, and 15 feet from the *street wall# of the *building# facing a *narrow street#.

(b) Area A2

The regulations applicable to a C6-3 District shall apply to all new #developments# and #enlargements#, except as set forth herein.

(1) Maximum #floor area ratio#

No #floor area# bonuses shall be permitted in Area A2.

The maximum #floor area ratio# permitted shall be 7.52. In no case shall the #floor area ratio# of the #commercial# or #community facility# portion of the #building# be more than 6.0.

(2) #Open space# and #lot coverage# regulations

The #open space# and #lot coverage# regulations of Article II, Chapters 3 and 4, and Article III, Chapter 5, for a #residential building#, or the #residential# portion of a #mixed building#, are not applicable. In lieu thereof, the maximum permitted #lot coverage# on a #zoning lot# shall not exceed 80 percent of the #lot area#. However, any permitted obstruction on a #zoning lot# pursuant to Sections 23-44, 24-12 or 33-23 shall not count as #lot coverage#.

(3) #Yard#, #court# and minimum distance between #buildings# regulations

The #yard# and #court# regulations of a C6-3 District shall apply, except that on a #through lot# the provisions of paragraphs (b) and (c) of Sections 23-533 and 24-382 (Required rear yard equivalents) and 23-71 (Minimum Distance between Buildings on a Single

Zoning Lot) shall not apply. On any single #zoning lot# within Area A2, if a #development# or #enlargement# results in two or more #buildings# or portions of #buildings# detached from one another at any level, such #buildings# or portions of #buildings# shall at no point be less than eight feet apart.

(4) #Height factor#, front height and setback regulations

The #height factor#, front height and setback, alternate front setback and tower regulations of a C6-3 District shall not apply. In lieu thereof, for the first two #stories# of any #development# or #enlargement#, the #street wall# shall be located on the #street line# and shall extend the entire width of the #zoning lot# not occupied by existing #buildings# to remain, except that at the intersection of two #street lines# the #street wall# may be located within five feet of the #street line#. Above the ceiling of the second #story# for any #development# or #enlargement#, there shall be mandatory #street walls# extending the entire width of the #zoning lot# not occupied by existing #buildings# to remain, as set forth below in this paragraph, (b)(4). Along #wide streets# and along #narrow streets#, within 75 feet of the intersection with #wide streets#, the #street wall# shall rise for a minimum of 60 feet above #curb level# but shall not exceed a height of 100 feet above #curb level#. Along a #narrow street#, beyond a distance of 75feet from the intersection of a #wide street# and a #narrow street#, the #street wall# shall rise for a minimum of 60 feet above #curb level# but shall not exceed a height of 85 feet above #curb level#. Notwithstanding the above requirements, for the 25 feet of a #zoning lot# furthest from the intersection of a #wide street# and a #narrow street#, the height of the #street wall# shall be 60 feet or the height of the adjacent #building# fronting on the same #street line#, whichever is greater. Above the ceiling of the second #story#, 75 percent of the aggregate area of the mandatory #street walls# at each #story# shall be within five feet of the #street line#; the mandatory #street wall# shall about the #street line# at least once every 25 feet; and at the intersection of two #street lines# the mandatory #street wall# shall be located within five feet of the #street line#, measured perpendicular to the #street line#. For #residential# and community facility #developments# or #enlargements#, recesses shall comply with the applicable #outer court# provisions of Sections 23-84 and 24-63.

For any #zoning lot# located in a Historic District designated by the Landmarks Preservation Commission, the minimum base height of a #street wall# may vary between the height of the #street wall# of an adjacent #building# before setback, if such height is lower than the minimum base height required, up to the minimum base height requirements of this Chapter.

For any #zoning lot# located in a Historic District designated by the Landmarks Preservation Commission, the location of the #street wall# of any #building# may vary between the #street wall# location requirements of this Chapter and the location of the #street wall# of an adjacent #building# fronting on the same #street line#.

(5) Curb cuts

Curb cuts shall not be permitted on Greenwich Street, Murray Street and Chambers Street.

(c) Area A3

The regulations applicable to a C6-3A District shall apply to all new #developments# and #enlargements#, except as set forth herein.

(1) Height and setback regulations

The height and setback regulations of Section 35-24 (Special Street Wall Location and Height and Setback Regulations in Certain Districts) shall not apply. In lieu thereof, the following height and setback regulations shall apply:

- i) Permitted obstructions
 Permitted obstructions for all
 #buildings or other structures#
 shall be as set forth in Section
 33-42.
- (ii) Measurement of height

Heights of all #buildings or other structures# shall be measured from the #base plane#.

(iii) #Street wall# location

The #street wall# of any #development# or #enlargement# shall be located on the #street line# and extend along the entire #street# frontage of the #zoning lot# not occupied by existing #buildings#, and shall rise to at least a height of 60 feet [remove double-space] or the height of the #building#, whichever is less. However, to allow articulation of #street walls# at the intersection of two #street lines#, the #street wall# may be located anywhere within an area bounded by the two #street lines# and a line [remove double-space] connecting such #street lines#at points 15 feet from their intersection. Recesses, not to exceed three feet in depth from the #street line#, shall be permitted on the ground floor where required to provide access to the #building#. At any level above the ground floor, but at least 12 feet above the level of the #base plane#, recesses shall be permitted in the #street wall# for #outer courts# or articulation of #street walls# at the intersection of two #street lines# as set forth in this Section. The aggregate width of such recesses shall not exceed 30 percent of the width of the #street wall# at any level.

(iv) Maximum height of #street walls# and required setbacks

> The maximum height of a #street wall# before setback shall be 85 feet or the height of an adjoining #building# fronting on the same #street line# with a height of at least 60 feet, whichever is less. Setbacks are required for all portions of #buildings# that exceed these maximum #street wall# heights. At a height not lower than 60 feet nor higher than 85 feet, or the height of an adjoining #building# fronting on the same #street line# which is less than 85 feet, a setback with a depth of at least 10 feet shall be provided from any #street wall# fronting on a #wide street#, and a setback with a depth of at least 15 feet shall be provided from any #street wall# fronting on a #narrow street#, except that such dimensions may include the depth of any permitted recesses in the #street wall#.

- (v) Maximum building height
 - No #building or other structure# shall exceed a height of 135 feet.
- (vi) Vertical #enlargements# of low #buildings#

Existing #buildings# with #street walls# less than 60 feet in height may be vertically #enlarged# by up to one #story# or 15 feet, whichever is less, without regard to the #street wall# location provisions of paragraph (c)(1)(iii) of this Section.

(2) Special regulations for narrow #buildings#

A #building# or portion of a #building# may be constructed above the maximum height of #street wall# permitted pursuant to Section 23-692 (Height limitations for narrow buildings or enlargements), provided such portion of a #building# exceeding such height limitation does not exceed a height of one #story# or 15 feet, whichever is less, and provided such portion of a #building# is set back at least 10 feet from the #street wall# of the #building# facing a #wide street#, and 15 feet from the #street wall# of a #building# facing a #narrow street#.

(d) Areas A4, A5, A6 and A7

Except as set forth herein, the #bulk# regulations of the underlying district shall apply.

 $\begin{array}{ll} \text{(1)} & \quad \underline{\text{In C6-2A and C6-3A Districts, the}} \\ & \quad \underline{\text{h}\underline{\text{H}}} \text{eight and setback regulations, as set} \\ & \quad \text{forth in } \underline{\text{Table A of}} \text{ Section 35-24, shall be} \\ & \quad \text{modified, as follows:} \end{array}$

District Area	Minimum base height (in ft.)	Maximum base height (in ft.)	Maximum building height (in ft.)
C6-2A	60	70	110
C6-3A <u>A4</u>	60	70	140
A5	60	70	110

<u>A6</u>	<u>60</u>	<u>85</u>	<u>120</u>
<u>A7</u>	<u>60</u>	<u>85</u>	<u>120</u>

In a C6-3A District, Area A4, a penthouse portion of a #building#, not exceeding ten feet in height, may be constructed above the maximum building height, provided that such penthouse portion is set back at least 25 feet from any #narrow street#.

In Area A4, However, the provisions of this paragraph, (d) (1), shall not apply to any #building# located in Historic Districts designated by the Landmarks Preservation Commission.

- The provisions of Section 33-42 (Permitted Obstructions) shall apply to all #buildings# within Area A4, except that elevator or stair bulkheads, roof water tanks, cooling towers or other mechanical equipment (including enclosures), may penetrate a maximum height limit provided that either the product, in square feet, of the #aggregate width of street walls# of such obstructions facing each #street# frontage, times their average height, in feet, shall not exceed a figure equal to eight times the width, in feet, of the #street wall# of the #building# facing such frontage or, the #lot coverage# of all such obstructions does not exceed 20 percent of the #lot coverage# of the #building#, and the height of all such obstructions does not exceed 40 feet. In addition, dormers may penetrate a maximum base height in accordance with the provisions of paragraph (c) of Section 23-621 (Permitted obstructions in certain
- (3) In a C6 3A District, tThe maximum #floor area ratio# permitted on a #zoning lot# shall be 6.5 as follows:

<u>Area</u>	Maximum #floor area ratio
<u>A4</u>	<u>6.5</u>
$\underline{\mathbf{A5}}$	<u>5.5</u>
<u>A6</u>	<u>5.4</u>
<u>A7</u>	<u>5.0</u>

(4) In a C6-2A District, the maximum #floor area ratio# permitted on a #zoning lot#

> Applicability of Inclusionary Housing Program

R8A Districts within Area A6 shall be #Inclusionary Housing designated areas#, pursuant to Section 12-10 (DEFINITIONS), for the purpose of making the Inclusionary Housing Program regulations of Section 23-90, inclusive, applicable as modified within the Special <u>District. The base #floor area ratio# for</u> any #zoning lot# containing #residences# shall be 5.4. Such base #floor area ratio# may be increased to a maximum of 7.2 through the provision of #affordable housing# pursuant to the provisions for #Inclusionary Housing designated areas# in Section 23-90 (INCLUSIONARY HOUSING), except that the height and setback regulations of paragraph (a) of Section 23-954 (Additional requirements for compensated developments) shall not apply. In lieu thereof, the height and setback regulations of this Chapter shall

- (5) #Buildings# that have received a certification from the Chairperson of the City Planning Commission pursuant to paragraph (c) of the former Section 111-20 (MINOR MODIFICATIONS), prior to (effective date of amendment), to modify the rooftop open space requirements of the former Section 111-112 (Open space equivalent), shall be exempt from the rooftop open space requirements of Section 15-24 (Open Space Equivalent).
- (6) Notwithstanding any of the provisions of Section 11-33 (Building Permits for Minor or Major Development or Other Construction Issued Before Effective Date of Amendment), the #development# of a #building# pursuant to variance granted by the Board of Standards and Appeals under calendar #231-09-BZ to modify #bulk# regulations, may be continued provided that a building permit has been issued, in accordance with the terms of said variance, within two years of the grant of said variance.

(e) Area B2

In Area B2, except as modified by the express provisions of this Chapter, the underlying district regulations are superseded and replaced by the regulations applicable in M2 4 Districts.

111-105 Museums or non-commercial art galleries

Areas B1 and B2

In any "building", a museum or non-commercial art gallery is permitted on the ground floor where a "use" in Use Group 6 is permitted pursuant to the provisions of Sections 111-102 and above the ground floor where "joint living work quarters for artists" or "loft dwellings" are permitted pursuant to the provisions of Sections 111-101 or 111-103.

1-11 ulk Rogulations for Ruildings Conta

Bulk Regulations for Buildings Containing Loft Dwellings or Joint Living Work Quarters for Artists

#Joint living work quarters for artists# located within the District shall comply with all the #bulk# regulations of this Section applicable to #loft dwellings#.

111-111 Loft dwelling requirements

- (a) All #loft dwellings# shall have one or more window which open into a #street# or a #yard# of 30 feet minimum depth.
- (b) (1) The minimum #floor area# contained within a #loft dwelling# shall be not less than 2,000 square feet, except that:
 - (i) where a #loft dwelling# occupies
 the entire usable area of a floor,
 there shall be no minimum
 #floor area#;
 - (ii) where a #loft dwelling# has a minimum clear width of 14 feet throughout and has windows opening onto both a #street# and a #yard# which has a depth of 10 percent of the depth of the #loft dwelling#, there shall be no minimum #floor area#;
 - (iii) where the ratio in a #loft dwelling# of the window area opening onto a #street# or a #yard# of 30 feet minimum depth to the #floor area# contained within the #loft dwelling# execeds 5 percent, the minimum #floor area# contained within the #loft dwelling# may be reduced by 200 square feet for each additional percent, to a ratio of 10 percent; or
 - (iv) where the ratio in a #loft dwelling# of the window area opening onto a #street# or a #yard# of 20 feet minimum depth to the #floor area# contained within the #loft dwelling# equals or exceeds 10 percent, there shall be no minimum #floor area#.
 - (2) The minimum #loft dwelling# size and #yard# requirement, however, may be replaced by the requirements of Section 15 026 (Special bulk regulations for certain pre-existing dwelling units, joint living work quarters for artists and loft dwellings) for #loft dwellings#:
 - (i) for which a determination of #residential# occupancy on September 1, 1980 has been made: or
 - (ii) that are registered Interim
 Multiple Dwellings or are found
 covered by the New York City
 Loft Board pursuant to Article
 7C of the New York State
 Multiple Dwelling Lowe or
 - (iii) that the Loft Board determines were occupied for #residential use# on September 1, 1980.

#Loft dwellings# existing on September 1, 1980, may not be subsequently divided into dwellings that do not meet the requirements of paragraphs (a), (b)(1) and (e) of this Section, unless required by the Loft Board for the legalization of Interim Multiple Dwelling units in the implementation of Article 7C of the New York State Multiple Dwelling

No #building# that meets the density requirements of paragraph (c) of this Section may subsequently add additional units or quarters except in accordance thereof. No #building# to which the regulations of Section 15 026 have been applied may subsequently add additional units or quarters except in accordance with the requirements of paragraph (c).

- The number of #loft dwellings# shall not exceed one per 1,000 square feet of #floor area# devoted to #loft dwellings#, except as a result of the application of paragraph (b)(2) of this Section.
- (d) Mezzanines constructed pursuant to Chapter 26 of the Administrative Code shall be allowed within individual #loft dwellings#, provided that the gross #floor area# of each mezzanine does not exceed 33 and 1/3 percent of the #floor area# contained within such #loft dwelling#. Such mezzanines are permitted only in #buildings# with an existing #floor area ratio# of 12 or less and only between floors, or between a floor and a roof, existing on January 22, 1998, that are to remain. Such mezzanines shall not be included as #floor area# for the purpose of calculating the minimum required size of a #loft dwelling# or for calculating #floor area# devoted to #loft dwellings#.
- e) No #building# in Areas B1 and B2 containing #loft dwellings# or #joint living work quarters for artists# shall be #enlarged#, except that such #buildings# containing #loft dwellings# may be #enlarged# by special permit of the City Planning Commission, pursuant to Section 111 51 (Special Permit for Enlargements of Buildings Containing Loft Dwellings). Mezzanines shall be permitted as provided in paragraph (d) of this Section.

111-112

Open space equivalent

At least 30 percent of the gross roof area of a #building# containing 15 or more #loft dwellings# shall be #developed# for recreational #use#.

For each additional #loft dwelling#, 100 square feet of

additional roof area shall be #developed# for recreational #use# up to a maximum of 50 percent of the gross roof area. This recreational area shall be accessible to all the occupants of said #loft dwellings# and their guests for whom no fe

111 - 20MINOR MODIFICATIONS

On application, the Chairperson of the City Planning mmission may grant minor modifications to the following ns of this Chapter:

The requirements of Section 111 101 relating to location of #loft dwellings# or #joint living work quarters for artists# below the floor level of the third #story# of a #building# in Areas B1 and B2, and Section 111 102, paragraph (b), relating to #use# restrictions in #floor area# on the ground floor may be modified provided that the Chairperson finds that the owner of the space has made a good faith effort to rent such space to a mandated #use# at fair market rentals

Such efforts shall include but not be limited to:

advertising in local and city wide press;

listing the space with brokers;

notifying the New York City Office of Economic Development; and

informing local and city wide industry groups.

Such efforts shall have been actively pursued for a period of no less than six months for #buildings# under 3,600 square feet and one year for #buildings# over 3,600 square feet prior to the date

- The requirements of Section 111 111 relating to #loft dwellings# may be modified provided that the Chairperson has administratively certified to the Department of Buildings that the design of the #loft dwellings# or #joint living work quarters for artists# provides sufficient light and air to allow minor modifications of these provisions.
- The requirements of Section 111 112 relating to roof top #open space# may be modified provided that the Chairperson has administratively certified to the Department of Buildings that the roof either is unsuited for #open space use# or cannot be made suitable for #open space use# at reasonable cos
- The requirements of Section 111 103 (Additional estrictions), paragraph (b), relating to #loft dwellings# and #joint living work quarters for artists# in #buildings# within Area B1 and B2, where the #lot coverage# is 5,000 square feet or more, may be modified provided that:
 - such #floor area# was occupied on September 1, 1980, as #loft dwellings# or #joint living work quarters for artists#, consists of registered Interim Multiple Dwellings, or is found covered by the New York City Loft Board pursuant to Article 7C of the New York State Multiple Dwelling Law;
 - such #building# consisted, on June 21, 1983, of two or more contiguous sections separated structurally by load bearing walls, with independent entra independent addresses, and other evidence of the independent functional use of each section of the #building#, which evidence may include but is not limited to separate deeds, separate tax lots, separate certificates of occupancy, or separate utilities or systems for the entirety of each section of the #building#;
 - the section within which such #floor area# is located has a #lot coverage# of less than 5,000 square feet of #lot area#.

A developer must send a copy of any request for modification uant to this Section to the applicable Community Board t regularly schedul Community Board meeting. If the Community Board elects to comment on such requests, it must do so within 30 days of such notification.

Notice of Filing to Create Loft Dwellings or Joint Living-Work Quarters for Artists

A duplicate copy of the application for an alteration permit shall be sent to the City Planning Commission by the applicant for information purposes only. No building permit shall be issued by the Department of Buildings for such #loft dwellings# or #joint living work quarters for artists# without the acknowledged receipt of such notice by the City Planning

111 - 23

Modification of Location and Additional Use Regulations by Authorization of the City Planning

The provisions of Section 111 101 (Location of permitted uses in buildings containing loft dwellings or joint living work quarters for artists), relating to the prohibition of #loft dwellings# or #joint living work quarters for artists# below the level of the third #story# of a #building# in areas B1 and B2, and Section 111 103 (Additional use regulations), paragraph (b), relating to #loft dwellings# and #joint livingwork quarters for artists# in #buildings# within Areas B1 and B2 where the #lot coverage# is 5,000 square feet or more, may be modified by authorization of the City Planning

Commission, provided that:

- such #building# is either a landmark or lies within a Historic District designated by the Landmarks Preservation Commission;
- any alterations to the subject #building# required in connection with such conversion to #loft dwellings# or #joint living work quarters artists# have received a Certificate of Appropriateness or other permit from the Landmarks Preservation Commission; and
- a program has been established for continuing maintenance that will result in the preservation of the subject #building# or #buildings# as evidenced by a report from the Landmarks Preservation

In order to grant an authorization, the City Planning Commission shall find that such modification shall have minimal adverse effects on the conforming #uses# located within the #building# and in the surrounding area.

The City Planning Commission may prescribe appropriate additional conditions and safeguards in order to enhance the character of the #development# and to minimize adverse effects on the character of the surrounding area.

111 - 30ENVIRONMENTAL CONDITIONS FOR AREA A2

- All #developments# or #enlargements# shall be subject to Ambient Noise Quality Zone Regulations*. #Uses# listed in Use Group 11A shall be subject to the performance standards of an M1
- All new #dwelling units# shall be provided with a minimum 35dB(A) of window wall attenuation in order to maintain an interior noise level of 45dB(A), or less, with windows closed. Therefore, an alternate means of ventilation is required.
- Ambient Noise Quality Regulations for an M2 District as set forth in the Noise Control Code for the City of New York, Article VI(B).

111-30SPECIAL PERMITS

Special Permit for Large Transient Hotels

In Areas A4 through A7, the City Planning Commission may permit #transient hotels# that are comprised of more than 100 sleeping units, provided the Commission shall find that such #transient hotel#, resulting from a #development#, #enlargement#, #extension# or change of #use#, is so located as not to impair the essential #residential# character of, or the future use or development, of the surrounding area. The Commission may prescribe additional conditions and safeguards to minimize adverse effects on the character of the surrounding area.

111-4932

Special Permit for Certain Large Commercial Establishments SPECIAL PERMIT FOR CERTAIN LARGE RETAIL FACILITIES

The City Planning Commission may permit the total #floor area# of large commercial establishments retail facilities subject to Section 111 103, paragraph (a)(3) to exceed the underlying limitations #floor area# requirements set forth in Section 111-13, paragraphs (a)(3) and (b)(4) on square feet t exceed 20,000 square feet of #floor area#, including the #floor area# requirements for retail #cellar# space allotted to such #uses#, in #buildings# fronting on Chambers Street, Church Street, Greenwich Street, Hudson Street or West Broadway, and 10,000 square feet of #floor area#, including retail #eellar# space allotted to such #uses#, in #buildings# fre on other #streets#. , provided

As a condition of granting a special permit for such large rcial#-establishments, the Commission shall finds that:

- such #development#, #enlargement#, #extension# or change of #use# is so located as not to impair the essential character or the future use of, or development of, the surrounding area; and
- the #streets# providing access to the facility will be adequate to handle the vehicular and pedestrian traffic generated by such #use#.

The Commission may prescribe additional conditions and safeguards to minimize adverse effects on the character of the surrounding area.

REQUIREMENTS FOR LOFT DWELLINGS CONSTRUCTED PRIOR TO (EFFECTIVE DATE) The following is applicable to all existing #loft dwellings#, created prior to (effective date), within the #Special Tribeca Mixed Use District#.

- All #loft dwellings# shall have one or more windows which open into a #street# or a #yard# with a minimum depth of 30 feet.
- <u>(b)</u> (1) The minimum #floor area# contained within a #loft dwelling# shall be not less than 2,000 square feet, except that:
 - where a #loft dwelling# occupies the entire usable area of a floor, there shall be no minimum #floor area#;
 - <u>(ii)</u> where a #loft dwelling# has a minimum clear width of 14 feet throughout and has windows opening onto both a #street#

and a #yard# which has a depth of 10 percent of the depth of the #loft dwelling#, there shall be no minimum #floor area#;

- where the ratio in a #loft (iii) dwelling# of the window area opening onto a #street# or a $\underline{\#yard\#\ of\ 30\ feet\ minimum}$ depth to the #floor area# contained within the #loft dwelling# exceeds five percent, the minimum #floor area# contained within the #loft dwelling# may be reduced by 200 square feet for each additional percent, to a ratio of 10 percent; or
 - where the ratio in a #loft dwelling# of the window area opening onto a #street# or a #yard# of 30 feet minimum depth to the #floor area# contained within the #loft dwelling# equals or exceeds 10 percent, there shall be no minimum #floor area#.
- The minimum #loft dwelling# size and <u>(2)</u> #yard# requirement may be replaced by the requirements of Section 15-026 (Special bulk regulations for certain preexisting dwelling units, joint living-work quarters for artists and loft dwellings) for #loft dwellings#:

(iv)

- (i) for which a determination of ${\tt \#residential\#\ occupancy\ on}$ September 1, 1980 has been made;
- that are registered Interim <u>(ii)</u> Multiple Dwellings or are found covered by the New York City Loft Board pursuant to Article 7C of the New York State Multiple Dwelling Law; or
- that the Loft Board determines <u>(iii)</u> were occupied for #residential use# on September 1, 1980.

#Loft dwellings# existing on September 1, 1980, may not be subsequently divided into multiple #loft dwellings# that do not meet the requirements of paragraphs (a), (b)(1) and (c) of this Section, unless required by the Loft Board for the legalization of <u>Interim Multiple Dwelling units in the</u> implementation of Article 7C of the New York State Multiple Dwelling Law.

No #building# that meets the density requirements of this paragraph (c) may subsequently add additional units or quarters except in accordance thereof. No #building# to which the regulations of Section 15-026 have been applied may subsequently add additional units or quarters except in accordance with the requirements of paragraph (c).

- The number of #loft dwellings# shall not exceed one <u>(c)</u> per 1,000 square feet of #floor area# devoted to #loft dwellings#, except as a result of the application of paragraph (b)(2) of this Section.
 - No #building# that meets the density requirements of paragraph (c) of this Section may subsequently add additional units or quarters except in accordance thereof. No #building# to which the regulations of Section 15-026 have been applied may subsequently add additional units or quarters except in accordance with the requirements of paragraph (c).
- <u>(d)</u> Mezzanines constructed pursuant to Chapter 26 of the Administrative Code shall be allowed within individual #loft dwellings#, provided that the gross #floor area# of each mezzanine does not exceed 33 and 1/3 percent of the #floor area# contained within such #loft dwelling#. Such mezzanines are permitted only in #buildings# with an existing #floor area ratio# of 12 or less and only between floors, or between a floor and a roof, existing on January 22, 1998, that are to remain. Such mezzanines shall not be included as #floor area# for the purpose of calculating the minimum required size of a #loft dwelling# or for calculating #floor area# devoted to #loft dwellings#.
- At least 30 percent of the gross roof area of a (e) #building# containing 15 or more #loft dwellings# shall be provided for recreational #use#. For each additional #loft dwelling#, 100 square feet of additional roof area shall be #developed# for recreational #use# up to a maximum of 50 percent of the gross roof area. This recreational area shall be accessible to all the occupants of said #loft dwellings# and their guests for whom no fees are charged.
- Existing #loft dwellings# may be #extended#, #enlarged#, or subdivided into two or more #loft <u>(f)</u> dwellings# only in accordance with the provisions of this Section. In addition, #floor area# added to an existing #loft dwelling# shall not be subject to the provisions of Section 32-42 (Location within Buildings).

SPECIAL PERMIT FOR CONVERSION TO LOFT

DWELLINGS OR JOINT LIVING-WORK QUARTERS FOR ARTISTS

City Planning Commission may permit, in Areas B1 and B2, the modification of the #use# provisions of Sections 111 101 (Location of permitted uses in buildings containing loft dwellings or joint living work quarters for artists), Section 111 102 (Ground floor use restrictions), paragraph (b), or 111 103 (Additional use regulations), paragraph (b), to allow #loft dwellings# or #joint living work quarters for artists# on any #story# in any #building#, provided the Commission finds that:

- the conversion will not harm the commercial and manufacturing sectors of the City's economy;
- the conversion will not harm the commercial and manufacturing character of the surrounding area;
- of conversion will not unduly burden #commercial# and #manufacturing uses# in the #building#; and
- neighborhood in which the conversion is taking place will not be excessively burdened by incre sidential# activity.

All #loft dwellings# or #joint living work quarters for art permitted by this special permit shall meet the standards of e applicable district for such units or quarters. The City Planning Commission may prescribe appropriate conditions and safeguards to minimize adverse effects on the character of the surrounding area, including requiring the preservation of #floor area# for #commercial# or #mai

Special Permit for Enlargements of Buildings Containing Loft Dwellings

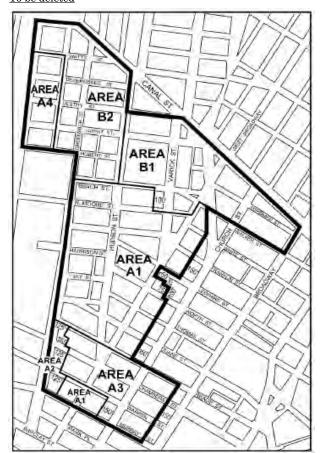
Area B1, outside of historic districts designated by the andmarks Preservation Commission, the City Planning Commission may permit:

- #loft dwellings# in #buildings# designed for non-#residential use# and erected prior to December 15, 1961, that have since been #enlarged#; or
- #enlargement# of #buildings# designed for non #residential use# and erected prior to December 15, 1961, for #loft dwellings#, provided that:
 - all #loft dwellings# comply with the requirements of Section 111 111 or have received a certification pursuant to Section 111 20, paragraph (b);
 - #bulk# regulations of an M1 5 District shall apply, except that the #enlarged# portion of the #building# shall comply with the requirements of Sections 23-47 (Minimum Required Rear Yards) and 23 86 (Minimum Distance Between Legally Required Windows and Walls or Lot s) applicable to R8 Districts; and
 - maximum #floor area ratio# for all #loft dwellings# shall not exceed 5.0.

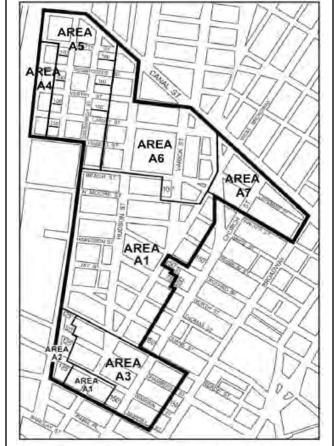
order to grant a special permit, the City Planning Commission shall find that the process of #enlargement# will not unduly burden #commercial# and #manufacturing use in the #building# and the neighborhood in which the #enlargement# is taking place will not be ex idential# activity.

The City Planning Commission may prescribe appropriate conditions and safeguards to minimize adverse effects on the character of the surrounding area, including requiring the ervation of #floor area# for #comm

Appendix A Special Tribeca Mixed Use District Map



Special Tribeca Mixed Use District - Area Boundary



Special Tribeca Mixed Use District

Area Boundary

Area A1: General Mixed Use Area Area A2: Limited Mixed Use Area Area A3: General Mixed Use Area Area A4: General Mixed Use Area Area B1: Limited Mixed Use Area Area B2: Limited Mixed Use Area Area A5: General Mixed Use Area Area A6: General Mixed Use Area Area A7: General Mixed Use Area

APPENDIX F Inclusionary Housing Designated Areas

The boundaries of #Inclusionary Housing designated areas# are shown on the maps listed in this Appendix F. The #Residence Districts# listed for such areas shall include #Commercial Districts# where #residential buildings# or the #residential# portion of #mixed buildings# are governed by the #bulk# regulations of such #Residence Districts#.

In addition, the following special purpose districts contain #Inclusionary Housing designated areas#, as set forth within such special districts:

#Special 125th Street District# – see Section 97-421 (Inclusionary Housing)

#Special Clinton District# – see Section 96-81 (C6-3X Designated District)

#Special Coney Island District# – see Section 131-321 (Special floor area regulations for residential uses)

#Special Downtown Jamaica District# – see Section 115-211 (Special Inclusionary Housing regulations)

#Special Garment Center District# – see Sections 121-31 (Maximum Permitted Floor Area) and 93-23 (Modifications of Inclusionary Housing Program)

#Special Harlem River Waterfront District# - see Section 87-20 (SPECIAL FLOOR AREA REGULATIONS)

#Special Hudson Yards District# - see Section 93-23 (Modifications of Inclusionary Housing Program)

#Special Long Island City Mixed Use District# - see Section 117-631 (Floor area ratio and lot coverage modifications)

#Special Southern Hunters Point District# - see Section #Special Southern Hunters Point District# – see Section 125-22 (Newtown Creek Subdistrict)
#Special Tribeca Mixed-Use District# – see paragraphs (d)(3) and (d)(4) of Section 111-20 (SPECIAL BULK PROVISIONS FOR AREAS A1 THROUGH A7)

#Special West Chelsea District# - see Section 98-26 (Modifications of Inclusionary Housing Program)

No. 9 HUDSON YARDS / WEST CHELSEA FOLLOW-UP

IN THE MATTER OF an application submitted by the New York City Department of City Planning pursuant to Section 201 of the New York City Charter, for an amendment of the Zoning Resolution of the City of New York, concerning Article IX, Chapter 3 (Special Hudson Yards District), Article IX, Chapter 6 (Special Clinton District), Article IX, Chapter 8 (Special West Chelsea District), and Article XII, Chapter 1 (Special Garment Center District) (Special Garment Center District).

Matter in underline is new, to be added; Matter in strikeout is to be deleted: Matter with # # is defined in Section 12-10; * * * indicates where unchanged text appears in the Zoning Resolution

Article IX - Special Purpose Districts

Chapter 3 **Special Hudson Yards District**

93-14 **Ground Floor Level Requirements**

The following provisions shall apply to all Subdistricts in the #Special Hudson Yards District#, except that the provisions of this Section shall not apply along the northern #street# frontage of West 35th through West 39th Streets within 100 feet of Eleventh Avenue, as shown on Map 2 (Mandatory

Ground Floor Retail) in Appendix A of this Chapter. However, any #zoning lot# fronting on such #streets# and partially within 100 feet of Eleventh Avenue may, as an alternative, apply the provisions of this Section to the entire West 35th, West 36th, West 37th, West 38th or West 39th Street frontage of the #zoning lot#.

Retail continuity along designated streets in Subdistricts A, B, C, D and E

> Map 2 in Appendix A of this Chapter specifies locations where the special ground floor #use# and transparency requirements of this Section apply. Such regulations shall apply along either 100 percent or 50 percent of the building's #street# frontage, as indicated on Map 2.

> #Uses# located on the ground floor level or within five feet of #curb level#, and within 50 feet of the #street line# shall be limited to #commercial uses# permitted by the underlying district, but not including #uses# listed in Use Groups 6B, 6E, 7C, 7D, 8C, 8D, 9B, 10B, 11 or 12D.

A building's #street# frontage shall be allocated exclusively to such #uses#, except for lobby space, entryways-or , entrances to subway stations, or other subway-related #uses# as described in Section 93-65 (Transit Easements). In no event shall the length of #street# frontage (exclusive of any portion of such #street# frontage allocated to entrances to subway stations and other subway-related #uses#) occupied by lobby space or entryways exceed, in total, 40 feet or 25 percent of the building's total #street# frontage, whichever is less, except that the width of a lobby need not be less than 20 feet.

For any new #development# or #enlargement# on such designated #streets#, glazing shall be provided in accordance with the provisions set forth in paragraph (c) of this Section.

93-65 **Transit Easements**

Any #development# or #enlargement# on a #zoning lot# that includes the locations listed below southwest corner of West 40th Street and Eighth Avenue shall provide an easement for subway related #use# and public access to the subway mezzanine or station <u>as illustrated on Map 5</u> (Transit Easement for Subway Entrance and Subway-Related Uses) in Appendix A of this Chapter. The easement shall accommodate a relocated subway entrance from the adjoining sidewalk to a location within the development or

> (a) The area bounded by Tenth Avenue, West 41st Street, a line 190 feet east of and parallel to Tenth Avenue, and a line 55 feet south of and parallel to West 41st Street. The entrance shall be ac from Tenth Avenue.

(b) For any #development# or #enlargement# on a #zoning lot# that includes the southwest corner of West 40th Street and Eighth Avenue, the transit easement shall accommodate relocated subway entrance from the adjoining sidewalk to a location within the #development# or #enlarger

s are illustrated on Map 5 (Transit Easements and Subway Entrances) in Appendix A of this Chapter.

The Chairperson of the City Planning Commission shall certify that a plan has been submitted indicating the volume of the easement necessary for future construction of a subway entrance. Such plan shall be developed in consultation with and the approval of the Transit Authority. The Chairperson may alternately certify that a plan has been submitted whereby the applicant agrees to provide the required easement, at the applicant's expense, within two years of request by the Transit Authority or by its designee.

An instrument establishing such transit easement, or agreement to provide one within two years of request by the Transit Authority, once certified, shall be filed and duly recorded in the Borough Office of the City Register of the City York, indexed against the property in the form legal instrument providing notice of such certification. Such filing and recording of the instrument shall be a precondition for the filing for or issuance of any building permit for any #development# or #enlargement# on the #zoning lot#. The recording information shall be included on the certificate of occupancy for any #building#, or portion thereof, on the #zoning lot# issued after the recording date.

Floor space within $\underline{\text{such}}$ any required transit easement shall be excluded from the definition of #floor area#, and may be temporarily used by the owner of the #zoning lot# for any permitted #uses# until such time as required by the Transit Authority or by its designee for subway purposes. Improvements or construction of a temporary nature within the easement volume for such temporary #uses# shall be removed by the owner of the #zoning lot# prior to the time at which public #use# of the easement area is required. A minimum notice of six months in writing shall be given by the Transit Authority to the owner of the #zoning lot# in order to vacate the tenants of such temporary #uses#

- Any #development# or #enlargement# on a #zoning lot# that includes the locations listed below may establish an easement for subway-related #uses#, <u>limited to ventilation facilities and other facilities</u> or services used or required in connection with the operation of a subway line or station:
 - The volume bounded by Eleventh Avenue, a line 52 feet north of and parallel to West 33rd Street, the western boundary of the

#park#, and West 33rd Street, up to a height of 82 feet, as illustrated on Map 5 (Transit Easements for Subway Entrances and Subway-Related Uses) in Appendix A of this Chapter.

- The volume bounded by Eleventh Avenue, West 36th Street, a line 95 feet east of and parallel to Eleventh Avenue, and a line 95 feet south of and parallel to West 36th Street, up to a height of 129 feet, as <u>illustrated on Map 5 (Transit Easements</u> for Subway Entrances and Subway-Related Uses) in Appendix A of this Chapter.
- The volume bounded by West 41st Street, a line 214 feet west of and parallel to Dyer Avenue, a line 67 feet north of and parallel to West 41st Street, and Dyer Avenue, up to a height of 73 feet, as illustrated on the District Map in Appendix A of the #Special Clinton
- The volume bounded by a line 37 feet east of and parallel to Eleventh Avenue, West 26th Street, a line 100 feet east of and parallel to Eleventh Avenue, and a line 95 feet south of and parallel to West 26th Street, up to a height of 60 feet, as illustrated on the District Map in Appendix A of the #Special West Chelsea

If a transit easement for such subway-related #use# is established, an instrument establishing such transit easement shall be filed and duly recorded in the Borough Office of the City Register of the City of New York, indexed against the property in the form of a legal instrument. Floor space within such provided transit easement used exclusively for such subway-related #use# shall be excluded from the definition of #floor area#.

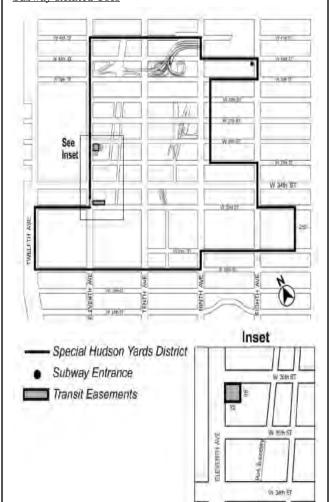
<u>93-91</u> **Demolition**

The Department of Buildings shall not issue a permit for the demolition of a #multiple dwelling#, as defined in Section 93-90(a)(14), located within Subareas D4 or D5 or within <u>Preservation Area P-2 of the #Special Garment Center</u> District#, or an alteration permit for the partial demolition of a #multiple dwelling# located within Subareas D4 and D5 or within Preservation Area P-2 of the #Special Garment Center District#, where such partial demolition would decrease the amount of residential #floor area# in such #multiple dwelling# by 20 percent or more, unless:

- such #multiple dwelling# is an unsafe #building# (a) and demolition is required pursuant to the provisions of Title 28, Chapter 2, Article 216 of the New York City Administrative Code, or
- the Commissioner of the Department of Housing <u>(b)</u> Preservation and Development, after providing sixty days notice and opportunity to comment to the local Community Board, has certified:
 - <u>(1)</u> if such #multiple dwelling# is to be substantially preserved, that an alteration permit is required to allow the removal and replacement of 20 percent or more of the #floor area#;
 - <u>(2)</u> if such #multiple dwelling# is not to be substantially preserved, that the Department of Housing Preservation and Development has determined that the rehabilitation of such #multiple dwelling# is not feasible under any active governmentally-funded program; and
 - <u>(3)</u> that the Department of Housing Preservation and Development has issued $\underline{a \ \# certification \ of \ no \ harassment \#}$ pursuant to Section 93-90(c), or has certified compliance with the cure provisions of Section 93-90(d).
- the following structures shall be exempt from the (c) provisions of this Section:
 - <u>(1)</u> any city-owned #multiple dwellings#;
 - <u>(2)</u> any #multiple dwelling# which is the subject of a program approved by the Department of Housing Preservation and Development for the provision of housing for persons of low or moderate income and has been exempted from the provisions of this Section by written determination of the Department of Housing Preservation and Development;
 - <u>(3)</u> any #multiple dwelling# initially occupied for residential purposes after January 1, 1974, except for #buildings# which are or have been "interim multiple dwellings" pursuant to Article 7C of the Multiple Dwelling Law:
 - any #exempt hotel# as defined in Section <u>(4)</u>
 - any #multiple dwelling# in which <u>(5)</u> $\underline{occupancy\ is\ restricted\ to\ clubhouse\ or}$ school dormitory use and occupancy was $\underline{restricted\ to\ clubhouse\ or\ school}$ dormitory use on June 21, 2004; or
 - any #exempt institutional residence# as <u>(6)</u> defined in Section 93-90.

Appendix A

Map 5. Transit Easements and for Subway Entrances and Subway-Related Uses



Article IX - Special Purpose Districts

Special Clinton District

96-108

Demolition of buildings

No demolition permit or alteration permit for partial demolition involving a decrease of more than 20 percent in the amount of #residential floor area# in a #building# shall be issued by the Department of Buildings for any #building# containing #dwelling units# within the Preservation Area, unless it is an unsafe #building# and demolition is required pursuant to the provisions of Title 28, Chapter 2, Article 216 Title 26, Sub-chapter 3, Article 8 of the New York City Administrative Code.

Special Regulations for 42nd Street Perimeter Area

(b) Floor area regulations

(2)Floor area regulations in Subarea 2

In Subarea 2 of the 42nd Street Perimeter Area, as shown in Appendix A, the basic #floor area ratio# of any #development# or #enlargement# shall be 10.0. However, the #floor area ratio# of any #development# or #enlargement# containing #residential use# may exceed 10.0 to a maximum of 12.0 only in accordance with the provisions of Section 23-90, except that any units for which a #floor area# increase has been earned pursuant to Section 23-90 shall be within the #Special Clinton District#. For #developments# or #enlargements# that have fully utilized the Inclusionary Housing Program, the maximum permitted #floor area ratio# may be increased from 12.0 to 15.0 for new legitimate theater Area Bonus for New Theater Use).

Any #development# or #enlargement# on a #zoning lot# that includes the area bounded by a line 129 feet east of and parallel to Tenth Avenue, West 42nd Street, a line 184 feet east of and parallel to Tenth Avenue, and a line 50 feet south of and parallel to West 42nd Street shall provide an easement for public access to the subway mezzanine or station, as illustrated on the District Map in Appendix A of this Chapter

An instrument establishing such transit easement shall be filed and duly recorded in the Borough Office of the City Register of the City of New York, indexed against the property in the form of a legal instrument.

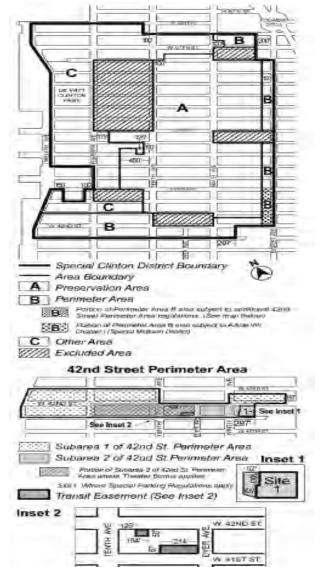
Floor space within such transit easement shall be excluded from the definition of #floor area#, and may be temporarily used by the owner of the #zoning lot# for any permitted #uses# until such time as required by the Transit Authority or by its designee for subway purposes. Improvements or construction of a temporary nature within the easement volume for such temporary #uses# shall be removed by the owner of the #zoning lot# prior to the time at which public #use# of the easement area is required. A minimum notice of six months in writing shall be given by the Transit Authority to the owner of the #zoning lot# in order to vacate the tenants of such temporary #uses#.

The provisions of subsection b of Section 93-65 (Transit Easements) shall apply to any #development# or #enlargement# on a #zoning lot# that includes the volume bounded by West 41st Street, a line 214 feet west of and

parallel to Dyer Avenue, a line 67 feet north of and parallel to West 41st Street, and Dyer Avenue, up to a height of 73 feet, as illustrated on the District Map in Appendix A of this

lot# in Subarea 2, such easement volume may be temporarily used by the owner of the #zoning lot# for any permitted #uses# until such time as required by the Transit Authority or by its designee for subway purposes. Any such floor space occupied by such transit easement volume shall not count as #floor area#. Improvements or construction of a temporary nature within the easement volume for such temporary #uses# shall be removed by the owner of the #zoning lot# prior to the time at which public #use# of the easement are s required. A minimum notice of six months in writing shall be given by the Transit Authority to the owner of the #zoning lot# to vacate the tenants of such temporary #us

Appendix A Special Clinton District Map



Article IX - Special Purpose Districts

Chapter 8

Special West Chelsea District

98-23

Special Floor Area and Lot Coverage Rules for Zoning **Lots Over Which the High Line Passes**

That portion of the #zoning lot# that lies directly beneath the $\hbox{\#High Line\# shall be exempt from \#lot coverage\#}$ requirements below the level of the #High Line bed#. The remaining portion of the #zoning lot# shall be considered a separate #zoning lot# for the purposes of calculating maximum #lot coverage#. Easement volumes provided in accordance with the provisions of Section $98-\hat{60}$ (SPECIAL ACCESS REGULATIONS FOR CERTAIN ZONING LOTS) and access structures constructed therein, as well as any structure required pursuant to Appendix D or E in relation to an increase in the basic maximum #floor area ratio# of a coning lot# pursuant to Section 98-25 (High I Improvement Bonus), shall not be considered #floor area# or #lot coverage#.

98-33

Transfer of Development Rights from the High Line **Transfer Corridor**

(d) Stairway easement requirement

Line Access Easement Volume).

As a condition for the transfer of #floor area#, an easement volume to facilitate pedestrian access to the #High Line# via stairway shall be provided in accordance with the provisions of Sections 98-60 (SPECIAL $\stackrel{\frown}{ACCESS}$ REGULATIONS FOR CERTAIN ZONING LOTS) and 98-63 (Recording of the High

98-60 SPECIAL ACCESS REGULATIONS FOR CERTAIN **ZONING LOTS**

<u>98-65</u>

Transit Easements

The provisions of subsection b of Section 93-65 (Transit $\underline{Easements}) \ shall \ apply \ to \ any \ \#development \# \ or$ #enlargement# on a #zoning lot# that includes the volume bounded by a line 37 feet east of and parallel to Eleventh

Avenue, West 26th Street, a line 100 feet east of and parallel to Eleventh Avenue, and a line 95 feet south of and parallel to West 26th Street, up to a height of 60 feet, as illustrated on the District Map in Appendix A of this Chapter.

<u>98-70</u>

Supplemental Regulations

- (a) In the #Special West Chelsea District#, the provisions of paragraphs (a) through (d), inclusive, of Section 93-90 (HARASSMENT) shall apply as modified in this Section.
- (b) In the #Special West Chelsea District#, the provisions of Section 93-91 (DEMOLITION shall apply.

For the purposes of this Section, the following definitions in Section 93-90 shall be modified:

Appendix A

Special West Chelsea District and Subareas



Article XII - Special Purpose Districts

Chapter 1 Special Garment Center District

* * * * 121-50

Supplemental Regulations in Preservation Area P-2 In Preservation Area P-2, the previous of Section 92 90.

In Preservation Area P-2, the provisions of Section 93-90 (HARASSMENT) and Section 93-91 (DEMOLITION), inclusive, shall apply.

BOROUGH OF QUEENS No. 10 ROSEDALE AVENUE REZONING

Inset

CD 13 C 100436 ZMQ IN THE MATTER of an application submitted by the NYC Department of City Planning pursuant to Sections 197-c and 201 of the New York City Charter for an amendment of the Zoning Map, Section Nos. 19a, 19b, 19c and 19d:

- eliminating from within an existing R3-2 District a C1-1 bounded by147th Drive, a boundary line of the City of New York, 148th Avenue, and Hook Creek Boulevard;
- 2. eliminating from within an existing R3-2 District a C1-2 bounded by:
 - a. Brookville Boulevard, a line 150 feet northeasterly of Francis Lewis Boulevard, a line 150 feet northerly of North Conduit Avenue, 242nd Street, and North Conduit Avenue;

7.

- South Conduit Avenue, Francis Lewis
 Boulevard, 245th Street, a line 150 feet
 northeasterly of Francis Lewis Boulevard,
 247th Street, a line 150 feet southwesterly of
 Francis Lewis Boulevard, 245th Street,

 243rd Street, and 140th Avenue;
- c. Caney Road, a line 150 feet southeasterly of 243rd Street, Mayda Road, and a line 150 feet northwesterly of 243rd Street; and
- d. South Conduit Avenue, Hook Creek Boulevard, 248th Street, a line 100 feet southerly of South Conduit Avenue, and 247th Street;

- 3. eliminating from within an existing R2 District a C2-1 bounded by Brookville Boulevard, a line 150 feet northerly of Merrick Boulevard, 133rd Avenue, 243rd Street, a line 150 feet northerly of Merrick Boulevard, 132nd Road, Hook Creek Boulevard, a line 150 feet southerly of Merrick Boulevard, a line midway between Brookville Boulevard and 241st Street, and 135th Avenue;
- 4. eliminating from within an existing R3-2 District a C2-1 bounded by:
 - a. North Conduit Avenue, Hook Creek Boulevard, the centerline of the Long Island Railroad right-of-way (Montauk Division), and Brookville Boulevard; and
 - b. South Conduit Boulevard, a boundary line of the City of New York, a line 100 feet northerly of 149th Street, and Hook Creek Boulevard:
- 5. changing from an R3-2 District to an R2 District property bounded by:
 - a. a line 150 feet northeasterly of Francis Lewis Boulevard, a line 220 feet southwesterly of 138th Avenue, and a line midway between Brookville Boulevard and 241st Street; and
 - b. a line 150 feet northeasterly of Francis Lewis Boulevard, a line 150 feet northerly of North Conduit Boulevard, 242nd Street, a line 320 feet southwesterly of 138th Avenue, and 241st Street;
- 6. changing from an R3-2 District to an R3A District property bounded by:
 - South Conduit Avenue, 241st Street, a line midway between 140th Avenue and Memphis Avenue, a line 60 feet southeasterly of 214st Street, 142nd Avenue, a line 140 feet northwesterly of 243rd Street, Caney Road, a line 100 feet northwesterly of 243rd Street, Huxley Street, a line perpendicular to the southwesterly street line of Huxley Street distant 120 feet northwesterly (as measured along the street line) from the point of intersection of the southwesterly street line of Huxley Street and the northerly street line of 147th Avenue, a line 130 feet southwesterly of Huxley Street, a line perpendicular to the northeasterly street line of Edgewood Avenue distant 80 feet northwesterly (as measured along the street line) from the point of intersection of the northeasterly street line of Huxley Street and the northerly street line of 147th Avenue, Edgewood Avenue, a line midway between 146th Avenue and 147th Avenue, a line 100 feet easterly of Brookville Boulevard, 147th Avenue, and Brookville Boulevard:
 - b. a line 100 feet northerly of $249 \mathrm{th}$ Street, a boundary line of the City of New York, a line 100 feet southerly of 250th Street, a line perpendicular to the southerly street line of 250th Street distant 110 feet easterly (as measured along the street line) from the point of intersection of the southerly street line of 250th Street and the northeasterly street line of Hook Creek Boulevard, 250th Street, a line perpendicular to the northerly street line of 250th Street distant 60 feet easterly (as measured along the street line) from the point of intersection of the northerly street line of 250th Street and the northeasterly street line of Hook Creek Boulevard, 249th Street, and a line 85 feet easterly of Hook Creek Boulevard;
 - c. a line midway between Caney Road and 144th Avenue, 249th Street, Newhall Avenue, a line 120 feet southeasterly of 245th Street, a line 100 feet southwesterly of Newhall Avenue, a line midway between 243rd Street and 245th Street, Newhall Avenue, a line 140 feet southeasterly of 243rd Street, Mayda Road, and a line 100 feet southeasterly of 243rd Street;
 - changing from an R3-2 District to an R3X District property bounded by 140th Avenue, 243rd Street, a line perpendicular to the southeasterly street line of 243rd Street distant 200 feet southwesterly (as measured along the street line), from the point of intersection of the southeasterly street line of 243rd Street and the southerly street line of South Conduit Avenue, 245th Street, a line 135 feet southwesterly of Francis Lewis Boulevard, 246th Street, a line 85 feet southwesterly of Francis Lewis Boulevard, a line midway between 246th Street and 247th Street, Francis Lewis Boulevard, 247th Street, a line 85 feet northeasterly of Francis Lewis Boulevard, a line 100 feet northwesterly of 246th Street, a line 330 feet northeasterly of Francis Lewis Boulevard, 246th Street, South Conduit Avenue, 247th Street, a line 250 feet northeasterly of 139th Avenue, a line midway between 247th Street and 248th Street, a line perpendicular to the northwesterly street line of 248th Street distant 130 feet southwesterly (as measured along the street line) from the point of intersection of the northwesterly street line of 248th Street and the westerly street line of Hook Creek Boulevard, 248th Street, Hook Creek Boulevard, 249th Street, a line

perpendicular to the northerly street line of 250th Street distant 60 feet easterly (as measured along the street line) from the point of intersection of the northerly street line of 250th Street and the northeasterly street line of Hook Creek Boulevard, 250th Street, a line perpendicular to the southerly street line of 250th Street distant 110 feet easterly (as measured along the street line) from the point of intersection of the southerly street line of 250th Street and the northeasterly street line of Hook Creek Boulevard, a line 100 feet southerly of 250th Street, a boundary line of the City of New York, 145th Avenue, Hook Creek Boulevard, 148th Avenue, a line 100 feet easterly of Hook Creek Boulevard, 148th Road, a boundary line of the City of New York, Hungary Harbor Road, Hook Creek Boulevard, 148th Drive, a line 100 feet westerly of Hook Creek Boulevard, a line midway between 148th Drive and 149th Avenue, a line 320 feet westerly of Hook Creek Boulevard, 149th Avenue, a line 330 feet westerly of 262nd Street, 149th Road, 262nd Street and its southerly centerline prolongation, a boundary line of the City of New York, a line 50 feet westerly of 259th Street and its southerly prolongation, Craft Avenue, 259th Street, 149th Road, 259th Street, a line midway between 148th Drive and 149th Avenue, 257th Street, 148th Drive, a line 200 feet easterly of Weller Lane, a line midway between 148th Road and 148th Drive Weller Lane, 149th Road, Weller lane, 149th Drive, a line midway between 255th Street and Weller Lane, Craft Avenue, a line midway between 254th Street and 255th Street, 149th Drive and its westerly centerline prolongation, a northeasterly and a northerly boundary line of a park and its westerly prolongation, Brookville Boulevard, 149th Avenue, 235th Street, a line midway between 148th Avenue and 148th Road, a line 170 feet southeasterly of 235th Street, 148th Avenue, Brookville Boulevard, a line midway between 147th Drive and $148 \mathrm{th}$ Avenue, a line 80 feet northwesterly of Brookville Boulevard, 147th Drive, 235th Street, a northeasterly boundary line of Brookville Park and its southeasterly prolongation, an easterly boundary line of Brookville Park and its northerly prolongation, 147th Avenue, 235th Street, a line 100 feet northeasterly of 147th Road, a line 75 feet westerly of Brookville Boulevard, 147th Road, a line perpendicular to the southwesterly street line of 147th Road distant 80 feet northwesterly (as measured along the street line) from the point of intersection of the southwesterly street line of 147th Road and the westerly street line of Brookville Boulevard, a line midway between 147th Road and 147th Drive, Brookville Boulevard, a line midway between 147th Road and 147th Drive, a line 90 feet easterly of Brookville Boulevard, a line 100 feet northerly of $147 \mathrm{th}$ Road, a line 100 feet easterly Brookville Boulevard, a line midway between 146th Avenue and 147th Avenue, a line perpendicular to the northeasterly street line of Edgewood Avenue distant 80 feet northwesterly (as measured along the street line) from the point of intersection of the northeasterly street line of Huxley Street and the northerly street line of 147th Avenue, Edgewood Avenue, a line 130 feet southwesterly of Huxley Street, a line perpendicular to the southwesterly street line of Huxley Street distant 120 feet northwesterly (as measured along the street line) from the point of intersection of the southwesterly street line of Huxley Street and the northerly street line of 147th Avenue, Huxley Street, a line 100 feet northwesterly of 243rd Street, Mayda Road, a line 140 feet southeasterly of 243rd Street, Newhall Avenue, a line midway between 243rd Street and 245th Street, a line 100 feet southwesterly of Newhall Avenue, a line 120 feet southeasterly of 245th Street, Newhall Avenue, 249th Street, a line midway between Caney Road and 144th Avenue, a line 100 feet southeasterly of 243rd Street, Caney Road, a line 140 feet northwesterly of 243rd Street, 142nd Avenue, a line 60 feet southeasterly of 241st Street, a line midway between 140th Avenue and Memphis Avenue, and a line 100 feet southeasterly of 241st Street; and

a. 253rd Street, Weller Lane, a line 540 feet northerly of 147th Avenue, a line midway between Weller Lane and 254th Street, 147th avenue, Francis Lewis Boulevard, a line 80 feet northerly of 147th Road, a line 110 feet westerly of Weller Lane, 147th Road, a line 50 feet easterly of 253rd Street, 147th Avenue, Mayda Road, a line 420 feet southeasterly of 249th Street, a line midway between 145th Avenue and Mayda Road, a line 280 feet southeasterly of 249th Street, 145th Avenue, a line 360 feet southeasterly of 249th Street, and 144th Avenue; and

excluding the area bounded by:

147th Road, 253rd Street, a line midway b. between 147th Drive and 148th Avenue, a line 150 feet easterly of 253rd Street, 148th Avenue, line 200 feet easterly of 253rd Street, a line midway between 148th Avenue and 148th Road, 253rd Street, a line midway between 148th Road and 148th Drive, a line perpendicular to the southerly street line of 148th road distant 110 feet easterly (as measured along the street line) from the point of intersection of the southerly street line of 148th Road and the northeasterly street line of Huxley Street, 148th Road, 249th Street, 148th Avenue, a line 230 feet easterly of 149th Street, a line midway between 147th drive and 148th Avenue, a line 100 feet westerly of 253rd Street, a line midway between 147th Road and 147th Drive, and a line 75 feet westerly of 253rd Street:

- changing from an R3-2 District to an R3-1 District property bounded by:
 - a. 147th Drive, a line 80 feet northwesterly of Brookville Boulevard, a line midway between 147th Drive and 148th Avenue, Brookville Boulevard, 148th Avenue, a line 170 feet southeasterly of 235th Street, a line midway between 148th Avenue and 148th Road, and 235th
 - b. 147th Road, 253rd Street, a line midway between 147th Drive and 148th Avenue, a line 150 feet easterly of 253rd Street, 148th Avenue, line 200 feet easterly of 253rd Street, a line midway between 148th Avenue and 148th Road, 253rd Street, a line midway between 148th Road and 148th Drive, a line perpendicular to the southerly street line of 148th road distant 110 feet easterly (as measured along the street line) from the point of intersection of the southerly street line of 148th Road and the northeasterly street line of Huxley Street, 148th Road, 249th Street, 148th Avenue, a line 230 feet easterly of 149th Street, a line midway between 147th drive and 148th Avenue, a line 100 feet westerly of 253rd Street, a line midway between 147th Road and 147th Drive, and a line 75 feet westerly of 253rd
 - c. 253rd Street, Weller Lane, a line 540 feet northerly of 147th Avenue, a line midway between Weller Lane and 254th Street, 147th avenue, Francis Lewis Boulevard, a line 80 feet northerly of 147th Road, a line 110 feet westerly of Weller Lane, 147th Road, a line 50 feet easterly of 253rd Street, 147th Avenue, Mayda Road, a line 420 feet southeasterly of 249th Street, a line midway between 145th Avenue and Mayda Road, a line 280 feet southeasterly of 249th Street, 145th Avenue, a line 360 feet southeasterly of 249th Street, and 144th Avenue;
 - d. 145th Avenue, a boundary line of the City of New York, 147th Drive, and Hook Creek Boulevard;
 - 149th Drive and its westerly centerline prolongation, a line midway between 254th Street and 255th Street, Craft Avenue, a line midway between 255th Street and Weller Lane, 149th Drive, Weller Lane, 149th Road, Weller Lane, a line midway between 148th Road and 148th Drive, a line 200 feet easterly of Weller Lane, 148th Drive, 257th Street, a line midway between 148th Drive and 149th Avenue, 259th Street, 149th Road, 258th Street, a line 60 feet southerly of 149th Road, a line midway between 257th Street and 258th Street, Craft Avenue, a line 50 feet westerly of 259th Street and its southerly centerline prolongation, a boundary line of the City of New York, and a northeasterly boundary line of a park and its southeasterly prolongation;
 - f. 149th Avenue, a line 320 feet westerly of Hook Creek Boulevard, a line midway between 148th Drive and 149th Avenue, a line 100 feet westerly of Hook Creek Boulevard, 148th Drive, Hook Creek Boulevard, Hungary Harbor Road, a boundary line of the City of New York, 262nd Street, and its southerly centerline prolongation, 149th Road, and a line 330 feet westerly of 262nd Street;
- 9. establishing within an existing R3-2 District a C1-2
 District bounded by 147th Avenue, Brookville
 Boulevard, 147th Road, a line 75 feet westerly of
 Brookville Boulevard, a line 100 feet northeasterly
 of 147th Road, and 235th Street;

10.

establishing within an existing R2 District a C1-3 Merrick Boulevard, 133rd Avenue, 243rd Street, a line 125 feet northerly of Merrick Boulevard, 132nd Street, Hook Creek Boulevard, Merrick Boulevard, 245th Street, a line 100 feet southerly of Merrick Boulevard, 244th Street, a line perpendicular to the northwesterly street line of 244th Street distant 100 feet southwesterly (as measured along the street line) from the point of intersection of the northwesterly street line of 244th Street and the southerly street line of Merrick Boulevard, a line midway between 243rd Street and 244th Street, a line 360 feet northeasterly of 134th Avenue, 243rd Street, a line 260 feet northeasterly of 134th Avenue, a line midway between 242nd Street and 243rd Street, a line 120 feet northeasterly of 134th Avenue, 242nd Street, a line perpendicular to the northwesterly street line of 242nd Street distant 175 feet southwesterly (as measured along the street line) from the point of intersection of the northwesterly street line of 242nd Street and the southerly street line of Merrick Boulevard, 241st Street, a line perpendicular to the northwesterly street line of 241st Street distant 115 feet southwesterly (as measured along the street line) from the point of intersection of the northwesterly street line of 241st Street and the southerly street line of Merrick Boulevard, a line 75 feet northwesterly of 241st Street, a line 275 feet northwesterly of 135th Avenue, and Brookville Boulevard;

- 11. establishing within an existing R3-2 District a C1-3 District bounded by:
 - Brookville Boulevard, a line 150 feet northeasterly of Francis Lewis Boulevard, a line midway between Brookville Boulevard and 241st Street, a line 220 feet southwesterly of 138th Avenue, 241st Street, a line 320 feet southwesterly of 138th Avenue, 242nd Street, North Conduit Avenue, a line perpendicular to the southerly street line of North Conduit Avenue distant 230 feet easterly (as measured along the street line) from the point of intersection of the southerly street line of North Conduit Avenue and the northeasterly street line of Francis Lewis Boulevard, Long Island Railroad right-of-way (Montauk Division), Brookville Boulevard, North Conduit Avenue, and a line 95 feet southwesterly of Francis Lewis Boulevard;
 - South Conduit Avenue, 246th Street, a b. line 335 feet northeasterly of Francis Lewis Boulevard, a line 100 feet northwesterly of 246th Street, a line 85 feet northeasterly of Francis Lewis Boulevard, a line 50 feet northwesterly of 247th Street, Francis Lewis Boulevard, a line midway between 246th Street and 247th Street, a line 85 feet southwesterly of Francis Lewis Boulevard, 246th Street, a line 135 feet southwesterly of Francis Lewis Boulevard, 245th Street, a line perpendicular to the southeasterly street line of 243rd Street distant 200 feet southwesterly (as measured along the street line), from the point of intersection of the southeasterly street line of 243rd Street and the southerly street line of South Conduit Avenue, 243rd Street, and 140th Avenue; and
 - c. South Conduit Avenue, Hook Creek
 Boulevard, 248th Street, a line
 perpendicular to the northwesterly street
 line of 248th Street distant 130 feet
 southwesterly (as measured along the
 street line) from the point of intersection
 of the northwesterly street line of 248th
 Street and the westerly street line of
 Hook Creek Boulevard, a line midway
 between 247th Street and 248th Street, a
 line 250 feet northeasterly of 139th
 Avenue, and 247th Street;
- 12. establishing within an existing R2 District a C2-3
 District bounded by Merrick Boulevard, Hook
 Creek Boulevard, a line 150 feet southerly of
 Merrick Boulevard, and 245th Street; and
- 13. establishing within an existing R3-2 District a C2-3
 District bounded by South Conduit Boulevard, a
 boundary line of the City of New York, a line 100
 feet northerly of 249th Street, and Hook Creek
 Boulevard:

as shown on a diagram (for illustrative purposes only) dated June 7, 2010.

Resolution for adoption scheduling August 11, 2010 for a public hearing.

No. 11 AUBURNDALE OAKLAND GARDENS REZONING

CDs 7, 8, 11 C 100409 ZMQ IN THE MATTER OF an application submitted by the Department of City Planning pursuant to Sections 197-c and 201 of the New York City Charter for an amendment of the Zoning Map, Section Nos. 10c, 10d, 11b, & 15a:

- 1. eliminating from within an existing R3-2 District a C1-2 District bounded by:
 - a. a line 150 feet northerly of 46th Avenue, Utopia Parkway, 46th Avenue, 189th Street, a line 150 feet southerly of Hollis Court, Utopia Parkway, Ashby Avenue, and Auburndale Lane;
 - b. a line 150 feet northwesterly of Horace Harding Expressway, 198th Street, 58th Avenue, a line 100 feet northeasterly of 198th Street, a line 100 feet northwesterly of Horace Harding Expressway, 198th Street, Horace Harding Expressway, and 197th Street;
 - a line 220 feet northwesterly of Union Turnpike, a line 150 feet northeasterly of Springfield Boulevard, a line 150 feet northerly of Union Turnpike, a line 150 feet westerly of 226th Street, a line 100 feet northerly of Union Turnpike, and a line 125 feet northeasterly of Springfield Boulevard; and
 - d. a line 100 feet southerly of Union
 Turnpike, Springfield Boulevard, a line
 150 feet southerly of Union Turnpike, and
 222nd Street;
- 2. eliminating from within an existing R3-2 District a C2-2 District bounded by a line 150 feet northwesterly of the Horace Harding Expressway, 183rd Street, Booth Memorial Avenue, a line 100 feet southwesterly of 185th Street, Horace Harding Expressway, and 182nd Street;
- 3. changing from an R1-2 District to an R1-2A District property bounded by the southeasterly service road of Horace Harding Expressway, a line midway between 215th Street and Bell Boulevard, a line

- 175 feet southeasterly of Horace Harding Expressway, Bell Boulevard, 67th Avenue, and 210th Street:
- 4. changing from an R2 District to an R2A District property bounded by:
 - a. Station Road, 168th Street, Station Road, Auburndale Lane, a line 100 feet northeasterly of Northern Boulevard, a line midway between 169th Street and 170th Street, Northern Boulevard, 167th Street, a line 100 feet northeasterly of Northern Boulevard, and 165th Street;
 - b. a line 100 feet southwesterly of Northern Boulevard, 168th Street, 43rd Avenue, 170th Street, a line 100 feet southerly of Northern Boulevard, 171st Street, a line 100 feet southerly of Northern Boulevard, a line midway between Utopia Parkway and 172nd Street, a line perpendicular to the easterly street line of 172nd Street distant 120 feet southerly (as measured along the street line) from the point of intersection of the easterly street line of 172nd Street and the southerly street line of 45th Avenue, 172nd Street, a line 150 feet northerly of 46th Avenue, Auburndale Lane, 46th Avenue, a line $100~{\rm feet}$ westerly of 166th Street, $45{\rm th}$ Avenue, and 166th Street,
 - Laburnum Avenue, 156th Street, a line 100 feet northerly of Oak Avenue, 164th Street, Meadow Road, Auburndale Lane, Bagley Avenue, Utopia Parkway, 48th Avenue, Hollis Court Boulevard, 50th Avenue, Underhill Avenue, 188th Street, Peck Avenue, 192nd Street, the northwesterly service road of Horace Harding Expressway, 185th Street, 56th Avenue, a line midway between 185th Street and 186th Street, 50th Avenue, Utopia Parkway, 56th Avenue, a line midway between 175th Place and 175th Street, Booth Memorial Avenue, Fresh Meadow Lane, a northerly boundary of Kissena Park, a northeasterly boundary of Kissena Park and its northwesterly prolongation, Underhill Avenue and its northeasterly centerline prolongation, 164th Street, Oak Avenue, Rose Avenue, Parsons Boulevard, Quince Avenue, Bowne Street, a line midway between Quince Avenue and Rose Avenue, Robinson Street, a line 95 feet northwesterly of Oak Avenue, Burling Street, Negundo Avenue, and Parsons Boulevard:
 - d. 46th Avenue, 195th Street, a line 100 feet southerly of 45th Avenue, 196th Street, 45th Road, a line 100 feet easterly of 196th Place, 46th Avenue, a line midway between 196th Place and 197th Street, 47th Avenue, 194th Street, a line 100 feet northwesterly of 47th Avenue, and a line midway between 193rd Street and 194th Street:
 - Weeks Lane, 201st Street, a line 250 feet northwesterly of 48th Avenue, 202nd Street, a line 150 feet northwesterly of 48th Avenue, a line midway between 202nd Street and 203rd Street, a line 100 feet northwesterly of 50th Avenue, a line midway between 203rd Street and the Clearview Expressway, 53rd Avenue, the Clearview Expressway, a line 100 feet northwesterly of Horace Harding Expressway and its northeasterly prolongation, 201st Street, a line 150 feet northerly of Horace Harding Expressway, Francis Lewis Boulevard, 53rd Avenue, 201st Street, a line 140 feet northwesterly of 53rd Avenue, a line midway between 201st Street and 202nd Street, a line 100 feet southeasterly of $50\mathrm{th}$ Avenue, $201\mathrm{st}$ Street, 50th Avenue, and Francis Lewis Boulevard; and
 - Cloverdale Boulevard, the northwesterly street line of former Motor Parkway, Springfield Boulevard, a line 220 feet northwesterly of Union Turnpike, a line 100 feet southwesterly of Springfield Boulevard, Union Turnpike, 222nd Street, a line 150 feet southeasterly of Union Turnpike, Springfield Boulevard, a northwesterly service road of Grand Central Parkway, 86th Avenue, Bell Boulevard, 86th Road and its westerly centerline prolongation, the southwesterly street line of 212th Street, Hollis Hills Terrace and its southeasterly centerline prolongation, the southeasterly street line of former Motor Parkway, Oceania Street, the centerline of former Motor Parkway, a line 200 feet northeasterly of Bell Boulevard, 77th Avenue, 217th Street, a line 120 feet northwesterly of 77th Avenue, and Springfield Boulevard;
 - changing from an R3-1 District to an R2A District property bounded by a line 100 feet southeasterly of 64th Avenue, 233rd Street, Lee Goldman Lane, 67th Avenue, and a line 100 feet southwesterly of Cloverdale Boulevard;

5.

6.

- changing from an R3-2 District to an R2A District property bounded by:
 - a. the easterly centerline prolongation of

- Bagley Avenue, 188th Street, 47th Avenue, a line 100 feet southwesterly of 188th Street, 48th Avenue, and Utopia Parkway;
- a line 230 feet southeasterly of 47th
 Avenue, a line midway between 190th
 Street and 189th Street, 48th Avenue,
 and a line midway between 189th Street
 and 188th Street;
- a line 205 feet southeasterly of 56th
 Avenue, 185th Street, Booth Memorial
 Avenue, and a line midway between
 185th Street and 184th Street;
- d. a line 100 feet northerly of 47th Avenue, 194th Street, 47th Avenue, and a line midway between 193rd Street and 194th Street.
- a line 100 feet southeasterly of $47\mathrm{th}$ Avenue, 192nd Street, 47th Avenue, Hollis Court Boulevard, a line perpendicular to the northeasterly street line of Hollis Court Boulevard distant 270 feet northwesterly (as measured along the street line) from the point of intersection of the northeasterly street line of Hollis Court Boulevard and the southwesterly street line of 194th Street, a line 100 feet northeasterly of Hollis Court Boulevard, a line midway between 193rd Street and 194th Street, a line 100 feet southerly of 47th Avenue, 195th Street, 48th Avenue, a line midway between 196th Place and 196th Street, a line 180 feet northwesterly of 48th Avenue, a line midway between 195th Street and 196th Street, 47th Avenue, 197th Street, a line 340 feet northwesterly of 48th Avenue, a line midway between 197th Street and 196th Place, 48th Avenue, 196th Place, a line midway between 48th Avenue and 49th Avenue, Weeks Lane, 49th Avenue, a line 100 feet easterly of Weeks Lane, 48th Avenue, Weeks Lane, Francis Lewis Boulevard, 50th Avenue, a line midway between 199th Street and Francis Lewis Boulevard, 53rd Avenue, Francis Lewis Boulevard, a line 100 feet southeasterly of 58th Avenue, Hollis Court Boulevard, 58th Avenue, a line 100 feet northeasterly of 198th Street, a line 100 feet northwesterly of Horace Harding Boulevard and its southwesterly prolongation, 197th Street, the northwesterly service road of Horace Harding Expressway, 192nd Street, Peck Avenue, 188th Street, Underhill Avenue, 50th Avenue, Hollis Court Boulevard, 48th Avenue, and 190th Street, and excluding the area bounded by Weeks Lane, a line perpendicular to the northwesterly street line of 53rd Avenue distant 140 feet northeasterly (as measured along the street line) from the point of intersection of the northwesterly street line of 53rd Avenue and the northeasterly street line of Hollis Court Boulevard, 53rd Avenue, Hollis Court Boulevard, a line 350 feet northwesterly of 56th Avenue, a line 100 feet southwesterly of Hollis Court Boulevard, a line 220 feet northwesterly of 56th Avenue, 196th Street, a line 100 feet northwesterly of 56th Avenue, 194th Street, 56th Avenue, a line midway between 194th Street and 193rd Street, a line 100 feet southeasterly of 53rd Avenue, 196th Street, and Hollis Court
- f. the northeasterly prolongation of a line 100 feet northwesterly of Horace Harding Expressway, a northwesterly service road of Horace Harding Expressway, and 203rd Street;
- g. 69th Avenue, 230th Street, 73rd Avenue, and a line midway between 223rd Street and 222nd Street; and
- h. a line 100 feet southeasterly of Union Turnpike, Springfield Boulevard, a line 150 feet southeasterly of Union Turnpike, and 222nd Street;
- 7. changing from an R4-1 District to an R2A District property bounded by a line 130 feet northerly of 45th Avenue, 166th Street, 45th Avenue, and a line midway between 165th Street and 166th Street;
- 8. changing from an R2 District to an R3-1 District property bounded by:
 - a. a line 150 feet northwesterly of 48th
 Avenue, 203rd Street, 48th Avenue, a line
 100 feet northwesterly of 50th Avenue,
 and a line midway between 202nd Street
 and 203rd Street; and
 - b. 50th Avenue, 201st Street, a line 100 feet southeasterly of 50th Avenue, a line midway between 201st Street and 202nd Street, a line 140 feet northwesterly of 53rd Avenue, 201st Street, 53rd Avenue, and Francis Lewis Boulevard;
- 9. changing from an R3-2 District to an R3-1 District property bounded by:
 - a. Holly Avenue, Parsons Boulevard, Laburnum Avenue, and Burling Street;
 - b. 50th Avenue, a line midway between

- 185th Street and 186th Street, 56th Avenue, 185th Street, a line 205 feet southeasterly of 56th Avenue, a line midway between 184th Street and 185th Street, a line 295 feet northwesterly of 58th Avenue, a line 100 feet southwesterly of 184th Street, 56th Avenue, and Utopia Parkway;
- c. Booth Memorial Avenue, 185th Street, the northwesterly service road of Horace Harding Expressway, and Utopia Parkway:
- d. 50th Avenue, Francis Lewis Boulevard,
 53rd Avenue, a line midway between
 199th Street and Francis Lewis
 Boulevard;
- Rocky Hill Road, 48th Avenue, a line midway between 207th Street and 208th Street, 53rd Avenue, 207th Street, 56th Avenue, 208th Street, 58th Avenue, a line midway between 207th Street and 208th Street, the northwesterly service road of Horace Harding Expressway, a line midway between 206th Street and 207th Street, 56th Avenue, the Clearview Expressway, 53rd Avenue, a line midway between 203rd Street and Clearview Expressway, 48th Avenue, 203rd Street, a line 150 feet northwesterly of 48th Avenue, 202nd Street, a line 250 feet northwesterly of 48th Avenue, and 201st Street; and
- f. 67th Avenue, Bell Boulevard, 69th Avenue, and 210th Street;
- 10. changing from an R2 District to an R3X District property bounded by:
 - a. a line midway between 172nd Street and Utopia Parkway, a line 150 feet northerly of 48th Avenue, 172nd Street, and a line perpendicular to the to the easterly street line of 172nd Street distant 120 feet southerly (as measured along the street line) from the point of intersection of the easterly street line of 172nd Street and the southerly street line of 45th Avenue; and
 - 45th Avenue, Francis Lewis Boulevard,
 47th Avenue, a line midway between
 196th Place and 197th Street, 46th
 Avenue, a 100 feet easterly of 196th
 Place, 45th Road, 196th Street, a line 100
 feet northerly of 45th Avenue, and 196th
 Street
- 11. changing from an R3-1 District to an R3X District property bounded by Horace Harding Expressway, a service exit of Horace Harding Expressway, 233rd Street, a line 100 feet southeasterly of 64th Avenue, and a line 100 feet southwesterly of Cloverdale
- 12. changing from an R3-2 District to an R3X District property bounded by:
 - a. Station Road, 190th Street, 42nd Avenue, 194th Street, a line 100 feet southerly of Station Road, 196th Street, 42nd Avenue, Francis Lewis Boulevard, a line 140 feet southerly of 42nd Road, 196th Street, a line 100 feet southerly of 42nd Avenue, 194th Street, a line 100 feet northerly of Northern Boulevard, 192nd Street, a line 270 feet southerly of 42nd Avenue, 191st Street, a line 100 feet northerly of Northern Boulevard, and a line 80 feet easterly of 172nd Avenue;
 - b. a line 100 feet southerly of 46th Avenue, a line 100 feet southerly of Hollis Court Boulevard, a line midway between 188th Street and 189th Street, a line 565 feet northwesterly of 47th Avenue, 189th Street, a line 440 feet northwesterly of 47th Avenue, a line midway between 189th Street and 190th Street, a line 340 feet northwesterly of 47th Avenue, 190th Street, a line 100 feet southwesterly of Hollis Court Boulevard, a line 100 feet southwesterly of 192nd Street, 47th Avenue, 188th Street, Bagley Avenue and its easterly centerline prolongation, and Auburndale Lane;
 - a line 100 feet southerly of Northern Boulevard, a line midway between 193rd Street and 194th Street, a line 100 feet northerly of 45th Avenue, 195th Street, a line 280 feet northerly of 45th Avenue, 196th Street, a line 100 feet northwesterly of 44th Avenue, a line 100 feet southwesterly of Francis Lewis Boulevard, 44th Avenue, Francis Lewis Boulevard, 45th Avenue, 195th Street, 46th Avenue, a line midway between 194th Street and 195th Street, a line 370 feet northerly of 46th Avenue, a line midway between 192nd Street and 193rd Street, Hollis Court Boulevard, a line 220 feet westerly of 192nd Street, a line midway between 46th Avenue and 46th Road, a line 100 feet westerly of 192nd Street, a line midway between 45th Drive and 46th Avenue, a line 100 feet easterly of 189th Street, 46th Avenue, Utopia Parkway, a line perpendicular to the westerly street line of Utopia Parkway distant 360 feet southerly (as measured

- along the street line) from the point of intersection of the westerly street line of Utopia Parkway and the southerly street line of 45th Avenue, and a line midway between 172nd Street and Utopia Parkway; and
- d. 57th Avenue, East Hampton Boulevard, West Alley Place, a service exit of Horace Harding Expressway, Horace Harding Expressway, 229th Street and its southerly centerline prolongation, 57th Road, and the westerly boundary line of a park and its northerly and southerly prolongation;
- 13. changing from an R5 District to an R3X District property bounded by:
 - a line 100 feet southerly of Station Road,
 a line midway between 190th Street and
 191st Street, a line 215 feet northerly of
 42nd Avenue, 191st Street, 42nd Avenue,
 and 190th Street; and
 - b. a line 240 feet northerly of 42nd Avenue, 194th Street, 42nd Avenue, and 193rd Street:
- 14. changing from an R5 District to an R4 District property bounded by Station Road, 194th Street, a line 240 feet northerly of 42nd Avenue, 193rd Street, 42nd Avenue, 191st Street, a line 215 feet northerly of 42nd Avenue, a line midway between 191st Street and 190th Street, a line 100 feet southerly of Station Road, and 190th Street;
- 15. changing from an R1-2 District to an R4-1 District property bounded by the southeasterly service road of Horace Harding Expressway, Bell Boulevard, a line 175 feet southeasterly of Horace Harding Expressway, and a line midway between Bell Boulevard and 215th Street;
- 16. changing from an R3-2 District to an R4-1 District property bounded by:
 - a. a line midway between 45th Drive and 46th Avenue, a line 100 feet westerly of 192nd Street, a line midway between 46th Avenue and 46th Road, a line 220 feet westerly of 192nd Street, Hollis Court Boulevard, 190th Street, a line 340 feet northwesterly of 47th Avenue, a line midway between 189th Street and 190th Street, a line 440 feet northwesterly of 47th Avenue, 189th Street, 46th Avenue, and a line 100 feet easterly of 189th Street.
 - b. 64th Avenue, 219th Street, 67th Avenue, and Bell Boulevard; and
 - c. 57th Road, 229th Street, a southeasterly service exit of Horace Harding Expressway, and a line 100 feet southwesterly of 229th Street:
- 17. changing from an R4 District to an R4-1 District property bounded by:
 - a. 56th Avenue, 226th Street, a line 470 feet northwesterly of 57th Road, Cloverdale Boulevard, 57th Avenue, the westerly boundary line of a park and its northerly and southerly prolongations, 57th Road, a line 100 feet southwesterly of 229th Street, a southeasterly service exit of Horace Harding Expressway, Horace Harding Expressway, Springfield Boulevard, 58th Avenue, and 223rd Street; and
 - b. the southeasterly service road of Horace
 Harding Boulevard, a line midway
 between Bell Boulevard and 217th Street,
 a line 100 feet northwesterly of 64th
 Avenue, 218th Street, 64th Avenue, and
 Bell Boulevard;
- 18. changing from an R3-2 District to an R4B District property bounded by:
 - a. Station Road, a line 80 feet easterly of 172nd Street, a line 100 feet northerly of Northern Boulevard, Auburndale Lane, 42nd Avenue, and 172nd Street; and
 - b. Station Road, 195th Street, a line 100 feet southerly of Station Road, and 194th Street;
- 19. changing from an R5 District to an R4B District property bounded by the southerly railroad right-of-way of the Long Island Rail Road (Northside Division), Francis Lewis Boulevard, Station Road, the northerly prolongation of the westerly street line of 193rd Street;
- 20. changing from an R2 District to an R5D District property bounded by 77th Avenue, a line 200 feet northeasterly of Bell Boulevard, the northeasterly centerline prolongation of former Motor Parkway, and Bell Boulevard:
- 21. changing from an R3-2 District to an R5D District property bounded by a line 220 feet northwesterly of Union Turnpike, a line 125 feet northeasterly of Springfield Boulevard, a line 100 feet northwesterly of Union Turnpike, a line 150 feet southwesterly of 226th Street, Union Turnpike, a northwesterly service road of Grand Central Parkway, Springfield

- Boulevard, a line 100 feet southeasterly of Union Turnpike, 222nd Street, Union Turnpike, and a line 100 feet southwesterly of Springfield Boulevard;
- 22. changing from an R4 District to an R5D District property bounded by 73rd Avenue, 217th Street, 77th Avenue, Bell Boulevard, the centerline of former Motor Parkway and its northeasterly prolongation, and 210th Street;
- 23. establishing within a proposed R3-1 District a C1-2
 District bounded by a line 150 feet northwesterly of
 the Long Island Expressway, 183rd Street, Booth
 Memorial Avenue, a line 100 feet southwesterly of
 185th Street, a northwesterly service road of Long
 Island Expressway, and 182nd Street; and
- 24. establishing within an existing R3-2 District a C1-3
 District bounded by a line 150 feet northerly of 46th
 Avenue, Utopia Parkway, 46th Avenue, a line 70
 feet westerly of 189th Street, Hollis Court
 Boulevard, a line midway between 189th Street and
 Utopia Parkway, a line 100 southerly of Hollis
 Court Boulevard, a line 100 feet southerly of 46th
 Avenue, Auburndale Lane, 46th Avenue, and
 Auburndale Lane;

as shown on a diagram (for illustrative purposes only) dated May $24,\,2010$ and subject to the conditions of CEQR Declaration E253.

YVETTE V. GRUEL, Calendar Officer City Planning Commission 22 Reade Street, Room 2E New York, New York 10007 Telephone (212) 720-3370

jy29-a11

CONSUMER AFFAIRS

■ PUBLIC HEARINGS

NOTICE IS HEREBY GIVEN, PURSUANT TO LAW, that the New York City Department of Consumer Affairs will hold a Public Hearing on Wednesday, August 4, 2010, at 2:00 P.M., at 66 John Street, 11th floor, in the Borough of Manhattan, on the following petitions for sidewalk café revocable consent:

- 210 Smith Street Corp.
 210 Smith Street, in the Borough of Brooklyn
 (To establish, maintain, and operate an unenclosed sidewalk café for a term of two years.)
- 211 Ave A Restaurant Inc.
 197 Second Avenue, in the Borough of Manhattan (To continue to, maintain, and operate an unenclosed sidewalk café for a term of two years.)
- 24/7 Eats LLC
 210 Tenth Avenue, in the Borough of Manhattan
 (To establish, maintain, and operate an unenclosed sidewalk café for a term of two years.)
- 4) 41-08 Rest. Corp.
 41-08 23rd Avenue, in the Borough of Queens
 (To continue to, maintain, and operate an
 unenclosed sidewalk café for a term of two years.)
- 5) 429 Amsterdam Avenue, LLC 429 Amsterdam Avenue, in the Borough of Manhattan (To establish, maintain, and operate an unenclosed sidewalk café for a term of two years.)
- 6) 98 Kenmare Restaurant Group LLC 96-98 Kenmare Street, in the Borough of Manhattan (To establish, maintain, and operate an unenclosed sidewalk café for a term of two years.)
- 7) Argo Tea, Inc. 1792 Broadway, in the Borough of Manhattan (To establish, maintain, and operate an unenclosed sidewalk café for a term of two years.)
- 8) Argo Tea, Inc. 949 Broadway, in the Borough of Manhattan (To establish, maintain, and operate an unenclosed sidewalk café for a term of two years.)
- 9) Atrio LLC 604 Tenth Avenue, in the Borough of Manhattan (To establish, maintain, and operate an unenclosed sidewalk café for a term of two years.)
- 10) Big Daddys III, LLC
 2454 Broadway, in the Borough of Manhattan
 (To establish, maintain, and operate an unenclosed sidewalk café for a term of two years.)
- 11) Bonarue Bleu Industries Inc. 185 Sullivan Street, in the Borough of Manhattan (To continue to, maintain, and operate an unenclosed sidewalk café for a term of two years.)
- 12) Colombia Chicken Corp.
 32-25 Steinway Street, in the Borough of Queens
 (To continue to, maintain, and operate an
 unenclosed sidewalk café for a term of two years.)
- 13) First 69th St. Realty Corp.
 2020 Broadway, in the Borough of Manhattan
 (To continue to, maintain, and operate an enclosed sidewalk café for a term of two years.)
- 14) G.D.P. Enterprises, Inc.
 324 Bowery, in the Borough of Manhattan
 (To continue to, maintain, and operate an
 unenclosed sidewalk café for a term of two years.)
- 15) Gramercy Restaurant Inc. 256 Third Avenue, in the Borough of Manhattan

- (To establish, maintain, and operate an unenclosed sidewalk café for a term of two years.)
- 16) Hill Country Chicken NY, LLC
 1123 Broadway, in the Borough of Manhattan
 (To establish, maintain, and operate an unenclosed sidewalk café for a term of two years.)
- 17) HPA Restaurant LLC
 255 Fifth Avenue, in the Borough of Manhattan
 (To establish, maintain, and operate an unenclosed sidewalk café for a term of two years.)
- 18) Ilion Inc.
 131 East Gunhill Road, in the Borough of the Bronx
 (To continue to, maintain, and operate an enclosed sidewalk café for a term of two years.)
- 19) Innovation 2010 Incorporated 15 Greenwich Avenue, in the Borough of Manhattan (To establish, maintain, and operate an enclosed sidewalk café for a term of two years.)
- 20) Jasper Hospitality LLC 1664 First Avenue, in the Borough of Manhattan (To establish, maintain, and operate an unenclosed sidewalk café for a term of two years.)
- 21) Kalamaki Taverna, Inc.
 28-13 23rd Avenue, in the Borough of Manhattan
 (To continue to, maintain, and operate an
 unenclosed sidewalk café for a term of two years.)
- 22) Lupe's East L.A. Kitchen, Inc. 110 Sixth Avenue, in the Borough of Manhattan (To establish, maintain, and operate an unenclosed sidewalk café for a term of two years.)
- 23) Manhattan Island Group LLC
 146 Beekman Street, in the Borough of Manhattan
 (To continue to, maintain, and operate an
 unenclosed sidewalk café for a term of two years.)
- 24) Maracas Greenwich Avenue Partners LLC 33 Greenwich Avenue, in the Borough of Manhattan (To continue to, maintain, and operate an unenclosed sidewalk café for a term of two years.)
- 25) Mendared, LLC 510 La Guardia Place, in the Borough of Manhattan (To establish, maintain, and operate an unenclosed sidewalk café for a term of two years.)
- 26) Niki G. Corp.
 32-02 30th Avenue, in the Borough of Queens
 (To continue to, maintain, and operate an
 unenclosed sidewalk café for a term of two years.)
- 27) Park Central Hotel (De) LLC 870 Seventh Avenue, in the Borough of Manhattan (To establish, maintain, and operate an unenclosed sidewalk café for a term of two years.)
- 28) Piu Bello, Inc.
 70-09 Austin Street, in the Borough of Queens
 (To continue to, maintain, and operate an
 unenclosed sidewalk café for a term of two years.)
- 29) Restaurant 101 Inc. 101B Dyckman Street, in the Borough of Manhattan (To continue to, maintain, and operate an unenclosed sidewalk café for a term of two years.)
- 30) Roll-N-Roaster Corp.
 2901 Emmons Avenue, in the Borough of Brooklyn
 (To continue to, maintain, and operate an enclosed sidewalk café for a term of two years.)
- 31) Romagica Corp.
 502 Amsterdam Avenue, in the Borough of Manhattan
 (To continue to, maintain, and operate an enclosed sidewalk café for a term of two years.)
- 32) Serafina Broadway, LTD.
 210 West 55th Street, in the Borough of Manhattan
 (To continue to, maintain, and operate an
 unenclosed sidewalk café for a term of two years.)
- 33) Sonny Lou Inc.
 253 10th Avenue, in the Borough of Manhattan
 (To establish, maintain, and operate an unenclosed sidewalk café for a term of two years.)
- 34) Starbucks Corporation
 1559 Second Avenue, in the Borough of Manhattan
 (To continue to, maintain, and operate an enclosed sidewalk café for a term of two years.)
- 35) Starbucks Corporation
 112 Montague Street, in the Borough of Brooklyn
 (To establish, maintain, and operate an unenclosed sidewalk café for a term of two years.)
- 36) The Element Restaurant Group, Inc.
 854 West 181st Street, in the Borough of Manhattan
 (To establish, maintain, and operate an unenclosed sidewalk café for a term of two years.)
- 37) Volo Restaurant Corp.
 800 Ninth Avenue, in the Borough of Manhattan
 (To establish, maintain, and operate an unenclosed sidewalk café for a term of two years.)
- 38) Zen Palate Broadway LLC 661-663 9th Avenue, in the Borough of Manhattan (To continue to, maintain, and operate an unenclosed sidewalk café for a term of two years.)

Individuals requesting Sign Language Interpreters should contact the Department of Consumer Affairs, Licensing division, 42 Broadway, 5th Floor, New York, NY 10004, (212) 487-4379, no later than five (5) business days before the hearing.

EDUCATION

NOTICE

Revised Agenda

The Department of Education's (DOE) Committee on Contracts (COC) has been asked for approval to enter into contract negotiations with the following organization(s) for the services described below. Other organizations interested in providing these services to the DOE are invited to indicate their ability to do so by writing to Jay G. Miller at 65 Court Street, Room 1201, Brooklyn, NY 11201. Responses should be received no later than 9:00 A.M., Wednesday, August 4, 2010. Any contract approved by the COC will be contingent upon no expressions of interest in performing services by other parties.

ITEM(S) FOR CONSIDERATION:

1. UPK Providers

Service(s): The Office of Early Childhood Education is seeking an agreement with contracted UPK providers to accommodate the demand for additional full day UPK programs. The City Council allocated \$2.75 million in additional funding to support the expansion of full day UPK providers in areas of high need, of which \$2.42 million will be allocated to 16 existing DOE contracted vendors selected below:

Vendor	Estimated Contract Cost
Vernon Ave Children's School, LLC.	\$182,448
Christina Day Care, Inc./Blake & Milford Day	Care \$71,496
The Family and Life Center of Mt. Ararat	\$121,345
Harlem Children's Zone, Inc./Harlem Gems	\$85,878
Harlem Children's Zone, Inc./Harlem Gems N	orth \$236,466
United Concepts of New York/Round The Clo	ck
Nursery, Inc.	\$61,480
Washington Heights Hellenic Orthodox Comm	nunity,
Saint Spyridon/Spyridon Parochial School	\$198,720
Sesame, Sprout, Inc.	\$45,846
New Milestone, Inc.	\$83,600
Briarwood Center	\$75,024
Big Bird's Play House Corp.	\$278,496
Richmond Hill Children's Center, LLC	\$168,048
Educational Enterprises/The Foresight Schoo	l \$413,440
The Citizens Advice Bureau	\$91,360
Amalgamated Nursery School	\$91,360
Round-The-Clock Nursery, Inc.	\$220,080

Term: 9/1/10-6/30/11 Estimated Contract Cost: \$2,425,087

2. Western Kentucky University

Service(s): The Division of Human Resources seeks to enter into an agreement with Western Kentucky University (WKU) whereby the DOE will pay the tuition for 30 bilingual and monolingual Teachers of Students with Speech and Language Disabilities (TSSLD) through the Jose P. Scholarship program. In conjunction with the DOE and the United Federation of Teachers (UFT), WKU developed a Speech and Language Pathology Distance Learning program which is designed to prepare qualified professionals to address the needs of linguistically diverse students in a variety of multicultural settings.

Approximately 30 candidates will participate in the program in which they will have the opportunity to earn a master's degree, American Speech-Language-Hearing Association (ASHA) certification and New York State initial certification for TSSLD. This program will be offered in a hybrid, distance education format, providing a credential program by which candidates can complete a master's degree online. The online course work is supplemented by weekly online class meetings, face-to-face weekend meetings in New York City, and the support of the UFT Teacher Center Staff.

The scholarship program will provide each candidate with tuition for 24 credits of course work per year at a cost of approximately \$409,395 for the first year.

Term: 9/1/10-6/30/15 Estimated Contract Cost: \$3,476,962

☞ jy30

EQUAL EMPLOYMENT PRACTICES COMMISSION

■ PUBLIC HEARING

The next meeting of the Equal Employment Practices Commission will be held in the Commission's Conference Room/Library at 40 Rector Street (14th floor) on Friday August 6, 2010 at 9:15 AM.

jy29-a5

INFORMATION TECHNOLOGY AND TELECOMMUNICATIONS

PUBLIC HEARINGS

NOTICE OF A FRANCHISE AND CONCESSION REVIEW COMMITTEE ("FCRC") PUBLIC HEARING to be held on Monday August 9, 2010 commencing at 2:30 P.M. at 22 Reade Street, Borough of Manhattan, on the following three items relating to changes in the ownership structure of three franchises currently held by direct and indirect subsidiaries of RCN Corporation ("RCN Corp"): (1) a change of control of RCN New York Communications, LLC ("RCN-NYC"), which is a current franchisee, whereby RCN Corp will replace RCN Telecom Services, Inc. as the immediate parent of RCN-NYC, ABRY Partners VI, L.P. will obtain sole indirect voting control of RCN Corp, and ABRY Partners VI, L.P. and ABRY Senior Equity III, L.P. will hold a majority interest in RCN Corp, thus replacing RCN Corp as the ultimate parent entities of RCN-NYC; (2) an assignment by RCN Telecom Services, Inc. ("RCN-TS"), which is a current franchisee, of its New York City franchise and assets to a newly formed company, RCN Telecom Services of New York, LP ("RCN-TSNY"), and a change of control whereby RCN Telecom Services, LLC ("RCN LLC") will become the general partner of RCN-TSNY and ABRY Partners VI, L.P. will obtain sole indirect voting control of and hold an indirect majority interest in RCN LLC, with ABRY Partners VI, L.P. becoming the ultimate parent entity of RCN LLC; and (3) change of control of NEON Transcom, Inc. ("NEON"), which is a

current franchisee, whereby ABRY Partners VI, L.P. will obtain sole indirect voting control of RCN Corp, and ABRY Partners VI, L.P. and ABRY Senior Equity III, L.P will hold a majority interest in RCN Corp, thus replacing RCN Corp as the ultimate parent entities of NEON.

Regarding item number (1), on March 6, 2006, the FCRC held a public hearing regarding the transfer of control of the parent company of Con Edison Communications, LLC to RCN Corporation and name change, to RCN New York Communications, LLC, of a franchisee originally granted a franchise that was approved by the FCRC on September 22,2000 (Cal. No. 1) and pursuant to which the franchisee is authorized to install, operate and maintain facilities on, over and under the City's inalienable property to provide telecommunications services as defined in the franchise

Regarding item number (2), on December 9, 1998 (Cal. No. 3), the FCRC approved a franchise between the City and RCN Telecom Services of New York, Inc., (which later changed its name to RCN Telecom Services, Inc.), pursuant to which the company is authorized to install, operate and maintain facilities on, over and under the City's inalienable property to provide telecommunications services as defined in the franchise agreement.

Regarding item number (3), on June 4, 2008 (Cal. No. 1), the Regarding item number (3), of June 4, 2008 (Cal. No. 1), the FCRC approved an amendment to Appendix G of the franchise agreement and approved change of control of a franchise held by NEON whereby RCN Corp became the ultimate parent company of NEON. NEON is the current holder, after previous changes approved by the FCRC, of the franchise originally granted to Columbia Transmission Communications Corporation on April 12, 2000. Pursuant to this franchise, NEON is authorized to install, operate and maintain facilities on over and under the City's inalignable maintain facilities on, over and under the City's inalienable property to provide telecommunications services as defined in the franchise agreement.

A copy of the existing franchise agreements and an ownership organization chart reflecting the proposed changes of control ("proposed organizational chart") may be viewed at DoITT, 75 Park Place, 9th Floor, New York, New York 10007, commencing Monday, July 19, 2010 through Monday, August 9, 2010, between the hours of 9:30 A.M. and 3:30 P.M excluding Saturdays, Sundays and holidays. Hard copies of the franchise agreements and the proposed organization chart may be obtained, by appointment, at a cost of \$.25 per page. All payments shall be made at the time of pickup by check or money order made payable to the New York City Department of Finance. The existing franchise agreement in the control of the New York City Department of Finance. and proposed organization chart may also be obtained in PDF form at no cost, by email request. Interested parties should contact Roxanne Chambers at (212) 788-6610 or by email at RChambers@doitt.nyc.gov.

NOTE: Individuals requesting sign language interpreters at the public hearing should contact the Mayor's Office of Contract Services, Public Hearing Unit, 253 Broadway, 9th Floor, New York, New York 10007, (212) 788-7490, no later than SEVEN (7) BUSINESS DAYS PRIOR TO THE PUBLIC HEARING. TDD users should call Verizon relay service.

The Hearing may be cablecast on NYCMedia channels.

jy15-a9

LANDMARKS PRESERVATION COMMISSION

■ PUBLIC HEARINGS

NOTICE IS HEREBY GIVEN THAT PURSUANT to the provisions of 3020 of the New York City Charter and Chapter 3 of Title 24 of the Administrative Code of the City of New York (Sections 25-303 and 25-313) that on Tuesday, August 10, 2010 at 9:30 A.M., at the Landmarks Preservation Commission will conduct a public hearing in the Public Meeting Room of the Landmarks Preservation Commission, located at The Municipal Building, 1 Centre Street, 9th Floor North, City of New York with respect to the following proposed Landmarks and Landmark Sites. Any person requiring reasonable accommodation in order to participate in the hearing should call or write the Landmarks Preservation Commission, [Municipal Building, 1 Centre Street, 9th Floor North, New York, NY 10007, (212) 669-7700] no later than five (5) business days before the hearing. There will also be a public meeting on that day.

ITEMS TO BE HEARD

PUBLIC HEARING ITEM NO. 1

BROOKLYN UNION GAS COMPANY BUILDING, 180 Remsen Street (aka 167-185 Joralemon Street), Brooklyn. Landmark Site: Borough of Brooklyn Tax Map Block 255 Lot 36 in part

PUBLIC HEARING ITEM NO. 2

LP-2416

ROSSVILLE A.M.E. ZION CHURCH, 584 Bloomingdale Road, Staten Island.

Landmark Site: Borough of Staten Island Tax Map Block 7267, Lot 101

PUBLIC HEARING ITEM NO. 3

LP-2415

565 and 569 BLOOMINGDALE ROAD HOUSE, 565 and 569 Bloomingdale Road, Staten Island.

Landmark Site: Borough of Staten Island Tax Map Block 7020, Lot 4

PUBLIC HEARING ITEM NO. 4

LP-2414

REV. ISAAC COLEMAN and REBECCA GRAY COLEMAN HOUSE, 1482 Woodrow Avenue, Staten Island. Landmark Site: Borough of Staten Island Tax Map Block 7020 Lot 123

PUBLIC HEARING ITEM NO. 5

LP-2253

W.T. GARNER MANSION, 355 Bard Avenue (aka 345-355 Bard Avenue), Staten Island.

Landmark Site: Borough of Staten Island Tax Map Block 102 Lot 1 in part

PUBLIC HEARING ITEM NO. 6

ABRAHAM L. MERRILL HOUSE, 29 Cottage Place, Staten

Landmark Site: Borough of Staten Island Tax Map Block 1012, Lot 10

PUBLIC HEARING ITEM NO. 7

LAKEMAN HOUSE, 2286 Richmond Road, Staten Island. Landmark Site: Borough of Staten Island Tax Map Block 3618 Lot 7 in part

NOTICE IS HEREBY GIVEN that pursuant to the provisions of Title 25, chapter 3 of the Administrative Code of the City of New York (Sections 25-307, 25-308, 25,309, 25-313, 25-318, 25-320) (formerly Chapter 8-A, Sections 207-6.0, 207-7.0, 207-12.0, 207-17.0, and 207-19.0), on Tuesday, **August 3, 2010 at 9:30 A.M.** in the morning of that day, a public hearing will be held in the Conference Room at 1 Centre Street, 9th Floor, Borough of Manhattan with respect to the following properties and then followed by a public meeting. Any person requiring reasonable accommodation in order to participate in the hearing or attend the meeting should call or write the Landmarks Commission no later than five (5) business days before the hearing or meeting.

CERTIFICATE OF APPROPRIATENESS BOROUGH OF MANHATTAN 10-5498 - Block 107, lot 26 -40 Dover Street, aka 160 South Street - South Street Seaport Historic District

A four-story brick building built in 1807. Application is to construct a stair bulkhead. Community District 1.

CERTIFICATE OF APPROPRIATENESS

BOROUGH OF MANHATTAN 10-8997 - Block 196, lot 3 -406 Broadway - Tribeca East Historic District A mid-twentieth century commercial style store and office building, designed by Frederic P. Kelley & Arthur Paul Hess and built in 1938. Application to construct a rear addition and install storefront infill. Zoned M1-5. Community District 1.

CERTIFICATE OF APPROPRIATENESS

BOROUGH OF MANHATTAN 10-9241 - Block 228, lot 1 -357 Canal Street - SoHo-Cast Iron Historic District A store and loft building designed by W.T. Beers and built in 1855. Application is to install storefront infill. Community District 2.

CERTIFICATE OF APPROPRIATENESS BOROUGH OF MANHATTAN 10-9792 - Block 574, lot 39 -40 Fifth Avenue - Greenwich Village Historic District

A neo-Georgian style apartment house designed by Van Wart & Wein, and built in 1929. Application is to modify window openings. Community District 2.

CERTIFICATE OF APPROPRIATENESS

BOROUGH OF MANHATTAN 10-4606 - Block 550, lot 13 -7&8 Washington Mews - Greenwich Village Historic District Two houses designed by Scott & Prescott and built in 1939. Application is to alter the entrances. Community District 2.

CERTIFICATE OF APPROPRIATENESS

BOROUGH OF MANHATTAN 10-5632 - Block 550, lot 77 -Washington Mews - Greenwich Village Historic District A private street. Application is to reconstruct the street bed and sidewalks. Community District 2.

CERTIFICATE OF APPROPRIATENESS

BOROUGH OF MANHATTAN 11-0076 - Block 1274, lot 25 -768-770 Fifth Avenue - Plaza Hotel-Individual and Interior Landmark

A French Renaissance style hotel designed by Henry J. Hardenberg and built in 1905-07, with an addition designed by Warren and Wetmore and built in 1921. Application is to alter the rooftop addition. Community District 5.

CERTIFICATE OF APPROPRIATENESS

BOROUGH OF MANHATTAN 10-8591 - Block 1416, lot 7 -211 East 61st Street - Treadwell Farms Historic District A rowhouse built in 1875, and altered in the English Regency style by Harld Sterner between 1940 and 1966. Application is to alter the primary facade. Community District 8.

CERTIFICATE OF APPROPRIATENESS

BOROUGH OF MANHATTAN 11-0430 - Block 1500, lot 1 -1071 Fifth Avenue - The Solomon R.Guggenheim Museum-Individual Landmark, Expanded Carnegie Hill Historic District A Modern style museum building designed by Frank Lloyd Wright and built in 1956-59. Application is to install a free standing food kiosk in front of the building. Community District 8.

CERTIFICATE OF APPROPRIATENESS

BOROUGH OF MANHATTAN 11-0431 - Block 1047, lot 7502 -300 West 57th Street - Hearst Magazine Building-Individual Landmark

An Art-Deco/Viennese Seccionist style office building designed by Joseph Urban and Geroge B. Post and Sons, and built in 1927-1928. Application is to install signage. Zoned C6-6. Community District 5.

jy21-a3

Notice is hereby given that pursuant to the provisions of Title 25, chapter 3 of the Administrative Code of the City of New York (Sections 25-307, 25-308, 25,309, 25-313, 25-318, 25-320) (formerly Chapter 8-A, Sections 207-6.0, 207-7.0, 207-12.0, 207-17.0, and 207-19.0), on Tuesday, **August 10, 2010** at 9:30 A.M. in the morning of that day, a public hearing will be held in the Conference Room at 1 Centre Street, 9th Floor, Borough of Manhattan with respect to the following properties and then followed by a public meeting. Any person requiring reasonable accommodation in order to participate in the hearing or attend the meeting should call or write the Landmarks Commission no later than five (5) business days before the hearing or meeting.

CERTIFICATE OF APPROPRIATENESS

BOROUGH OF BROOKLYN 11-0451 - Block 249, lot 36-

150 Montague Street - Brooklyn Heights Historic District An Anglo-Italianate style rowhouse with commercial ground floor, built c.1861-1879. Application is to install storefront infill and signage. Community District 2.

CERTIFICATE OF APPROPRIATENESS

BOROUGH OF BROOKLYN 10-9869 - Block 386, lot 41 -164 Bond Street - Boerum Hill Historic District An apartment building with neo-Grec and Queen Anne style elements, built c.1880. Application is to construct balconies at the rear. Community District 2.

CERTIFICATE OF APPROPRIATENESS

BOROUGH OF BROOKLYN 10-9480 - Block 2072, lot 4 -174 Washington Place - Fort Greene Historic District An Italianate style rowhouse built c. 1868. Application is to construct rooftop and rear yard additions. Zoned R-6B. Community District 2.

CERTIFICATE OF APPROPRIATENESS

BOROUGH OF BROOKLYN 10-7610 - Block 1961, lot 53-414 Waverly Avenue - Clinton Hill Historic District A Vacant lot. Appliction is to construct new building. Zoned R6B. Community District 2.

CERTIFICATE OF APPROPRIATENESS

BOROUGH OF BROOKLYN 10-8640 - Block 297, lot 5-227 Clinton Street - Cobble Hill Historic District A rowhouse built in 1842-44. Application is to alter the roof and areway, enlarge window openings, and excavate the rear yard for a swimming pool. Community District 6.

CERTIFICATE OF APPROPRIATENESS

BOROUGH OF MANHATTAN 10-6425 - Block 107, lot 50 -277 Water Street - South Street Seaport Historic District A building built in 1881 by Giblin and Lyons. Application is to install storefront infill, signage and a flue. Community

CERTIFICATE OF APPROPRIATENESS

BOROUGH OF MANHATTAN 11-0390 - Block 147, lot 12 -135 West Broadway - Tribeca South Historic District A Federal style house with a commercial base, built in 1810. Application is to install storefront infill and signage. Community District 1.

CERTIFICATE OF APPROPRIATENESS

BOROUGH OF MANHATTAN 10-6942 - Block 486, lot 2-64 Wooster Street - SoHo-Cast Iron Historic District A warehouse building designed by E.H. Kendall and built in 1898-99. Application is to install new storefront infill and alter the building's base. Community District 2.

CERTIFICATE OF APPROPRIATENESS

BOROUGH OF MANHATTAN 10-9808 - Block 592, lot 18 -361 6th Avenue - Greenwich Village Historic District A building originally built in 1827 and altered in the early 20th century. Application is to install new storefront infill and signage. Community District 2.

CERTIFICATE OF APPROPRIATENESS

BOROUGH OF MANHATTAN 109898 - Block 841, lot 49 -452 Fifth Avenue - The Knox Building-Individual Landmark A Beaux-Arts style commercial building designed by John Duncan and built in 1901-1902 with an addition built in 1981. Application is to alter the façade of the adjoined building built in connection with a 74-711 special permit. Community District 5.

CERTIFICATE OF APPROPRIATENESS

BOROUGH OF MANHATTAN 10-3463 - Block 837, lot 48 -390 Fifth Avenue - The Gorham Building-Individual Landmark

A Florentine Renaissance style building designed by Stanford White of Mckim, Mead and White and built in 1904-06. Application is to replace windows. Community District 5.

CERTIFICATE OF APPROPRIATENESS

BOROUGH OF MANHATTAN 10-3999 - Block 1381, lot 7504 -21 East 66th Street - Upper East Side Historic District A neo-Gothic style apartment building designed by Fred F. French Company and built in 1921. Application is to construct a rooftop addition. Zoned C5-1. Community District 8.

CERTIFICATE OF APPROPRIATENESS

BOROUGH OF MANHATTAN 10-9260 - Block 1498, lot 69 -1056 Fifth Avenue - Carnegie Hill Historic District A modern style apartment building designed by George F. Pelham and built in 1948. Application is to create a master plan governing the future replacement of windows and the creation of new window openings. Zoned R10/R8-B. Community District 8.

jy28-a10

TRANSPORTATION

■ PUBLIC HEARINGS

COMMUTER VAN SERVICE AUTHORITY APPLICATION Queens

NOTICE IS HEREBY GIVEN THAT the Department of Transportation is conducting a hearing on the expansion of vans for a van authority currently authorized in the Borough of Queens. The van company requesting this expansion is: L & H (NY) Transportation, Inc. The address is 40-06 Case Street, B1, Elmhurst, NY 11373. The applicant currently utilizes 6 vans daily and is requesting 10 additional vans to provide daily service 16 hours a day.

There will be a public hearing held on Wednesday, August 11, 2010 at the Queens Borough Hall, 120-55 Queens Blvd., Room 213, Part 2, Kew Gardens, New York 11424 from 2:00 P.M. - 4:00 P.M. so that you may have an opportunity to voice your position on this application. In addition, written comments in support or in opposition to this application may be sent to Ms. Dorothy Szorc at the New York City Department of Transportation, Traffic Management Division, Office of Alternative Modes, 55 Water Street, 6th Floor, New

York, NY 10041 no later than August 11, 2010. Any written comments received after this date may not be considered. Those opposing the application must clearly specify why the proposed service will not meet present and/or future public convenience and necessity.

jy26-30

PLEASE TAKE NOTICE, that in accordance with Sections 201-204 (inclusive) of the New York State Eminent Domain Procedure Law (the "EDPL"), a Public Hearing will be held by the New York City Department of Transportation, on behalf of the City of New York in connection with the acquisition of certain properties necessary for the Atlantic Avenue Extension project in Jamaica, Queens. The time and place of the hearing is as follows:

August 17th, 2010 TIME: 9:00 A.M.

LOCATION: Greater Jamaica Development Corporation Marketing Center 93-43 Sutphin Blvd. Jamaica, NY 11432

The purpose of this hearing is to inform the public of the proposed acquisition of certain properties and to review the public use to be served by the Atlantic Avenue Extension and its impact on the local environment and residents. The purpose of this acquisition is to 1) extend Atlantic Avenue one block east from the Van Wyck Expressway Service Road East, and connect it with 95th Avenue, creating a new gateway to Downtown Jamaica and 2) to create a new public park. The project includes improved traffic patterns, streetscape enhancements, landscaping and signage. The project will provide more attractive, efficient access to the Jamaica Station/Air Train terminal by decreasing traffic congestion to and from the Van Wyck Expressway.

The properties affected include the following areas as shown on the Tax Map of the City of New York for the Borough of Queens: Block 9990, Lots 5, 34, 46; and Block 9989, Lot 70.

Any person in attendance at this meeting shall be given a reasonable opportunity to present oral or written statements and to submit other documents concerning the proposed acquisition. Each speaker shall be allotted a maximum of five (5) minutes. In addition, written statements may be submitted to the New York City Department of Transportation at the address below, provided the comments are received by 5:00 P.M. on August 24th (5 working days after the public hearing date).

New York City Department of Transportation Office of Legal Affairs NYC Department of Transportation 55 Water Street, 9th Floor New York, NY 10041 Attn: David Fenichel

Please note: Those property owners who may subsequently wish to challenge condemnation of their property via judicial review may do so only on the basis of issues, facts, and objections raised at the public hearing.

jy27-a2

PLEASE TAKE NOTICE, that in accordance with Sections 201-204 (inclusive) of the New York State Eminent Domain Procedure Law (the "EDPL"), a Public Hearing will be held by the New York City Department of Transportation, on behalf of the City of New York in connection with the acquisition of certain properties necessary for the Archer Avenue Station Plaza project in Jamaica, Queens. The time and place of the hearing is as follows:

DATE: August 17th, 2010 1:00 P.M.

TIME: LOCATION:

Greater Jamaica Development Corporation Marketing Center

93-43 Sutphin Blvd. Jamaica, NY 11432

The purpose of this hearing is to inform the public of the proposed acquisition of certain properties and to review the public use to be served by the Station Plaza project and its impact on the local environment and residents. The purpose of this acquisition is to take property in order to widen and re-align Archer Avenue between 144th Place and 147th Place, to establish Public Places between 144th Place and $147 {\rm th}$ Place, and to adjust grades necessitated thereby in the Jamaica Station area in Downtown Jamaica. The overall project goal is to alleviate vehicular traffic congestion, improve access to mass transit and provide public open space. The project would result in additional traffic lanes, wider The project would result in additional traffic lanes, wider sidewalks, improved bus stops, new medians and publicly accessible open space. Widening Archer Avenue would provide an additional travel lane for a total of four through lanes and a dedicated left-turn lane, improving bus operations and overall traffic conditions. It is anticipated that these Public Places would include seating, landscaping and graphic elements and would allow the relocation of two subway stairs from the sidewalk providing additional space subway stairs from the sidewalk providing additional space for pedestrians.

The properties affected include the following areas as shown on the Tax Map of the City of New York for the Borough of Queens: Block 9986, Lots 20, 70, 73, 75; Block 9994, Lot 38; Block 9988, Lots 37, 38, 40, 42.

Any person in attendance at this meeting shall be given a reasonable opportunity to present oral or written statements and to submit other documents concerning the proposed acquisition. Each speaker shall be allotted a maximum of five (5) minutes. In addition, written statements may be submitted to the New York City Department of Transportation at the address below, provided the comments are received by 5:00 P.M. on August 24th (5 working days after the public hearing date).

New York City Department of Transportation Office of Legal Affairs NYC Department of Transportation 55 Water Street, 9th Floor New York, NY 10041 Attn: David Fenichel

Please note: Those property owners who may subsequently wish to challenge condemnation of their property via judicial review may do so only on the basis of issues, facts, and objections raised at the public hearing. jy27-a2 PROPERTY DISPOSITION

CITYWIDE ADMINISTRATIVE **SERVICES**

DIVISION OF MUNICIPAL SUPPLY SERVICES

■ SALE BY SEALED BID

SALE OF: 1 LOT OF AUTOMOTIVE PARTS, UNUSED.

DUE: August 10, 2010

Use the following address unless otherwise specified in notice, to secure, examine or submit bid/proposal documents, vendor pre-qualification and other forms; specifications/ blueprints; other information; and for opening and reading of bids at date and time specified above.

DCAS, Division of Municipal Supply Services, 18th Floor Bid Room, Municipal Building, New York, NY 10007. For sales proposal contact Gladys Genoves-McCauley (718) 417-2156.

jy28-a10

DIVISION OF REAL ESTATE SERVICES

AUCTION

PUBLIC NOTICE IS HERBY GIVEN THAT the Deputy Commissioner of the Department of Citywide Administrative Services, Division of Real Estate Services, or his/her designee, will conduct a Sealed Bid Public Lease Auction pertaining to Long-Term Leases, Short-Term Leases and Licenses and Request For Bids pertaining to Occupancy Permits on Thursday, September 2, 2010, at 1 Centre Street, 20th Floor North Conference Room, New York, NY 10007. Sealed bids will be accepted from 10:00 A.M. to 11:00 A.M. and opened at 11:00 A.M.

The offerings, including Terms and Conditions and Special Terms and Conditions are set forth in a brochure. For further information, including a brochure and a bid packet, contact Valeria Vines at 1 Centre Street, 19th Floor North, New York, NY 10007, or call (212) 669-2111. This information is also posted on the DCAS website at nyc.gov/auctions.

In accordance with Section 384 of the City Charter, the properties listed below will be offered at Sealed Bid Public Lease Auction. A Public Hearing was held on July 14, 2010 at 22 Reade Street, in the Borough of Manhattan in the matter of the two properties listed below, located in the Borough of Brooklyn. A Public Hearing will be held on August 10, 2010 at 22 Reade Street, in the Borough of Manhattan in the matter of the property listed below, located in the Borough of the Bronx

Brooklyn, Block 6036, Part of Lot 1

Property Description: Ground floor retail store and basement space located at the east side of Fifth Avenue, approximately 60 feet south of 85th Street Minimum <u>Annual</u> Bid: \$91,200 Inspection Dates:

Thursday, August 12, 2010, 9:30 A.M. to 10:30 A.M. Friday, August 20, 2010, 10:30 A.M. to 11:30 A.M.

Brooklyn, Block 6036, Part of Lot 1

Property Description: Ground floor retail store and basement space located at the east side of Fifth Avenue, approximately 18 feet south of 85th Street Minimum Annual Bid: \$106,800 Inspection Dates:

Thursday, August 12, 2010, 10:30 A.M. to 11:30 A.M. Friday, August 20, 2010, 11:30 A.M. to 12:30 P.M.

Bronx, Block 3520, Lot 34

Property Description: Single story building with basement located at the south side of Randall Avenue, 50 feet east of Commonwealth Avenue

Minimum Annual Bid: \$83,000

Inspection Dates: Tuesday, August 10, 2010, 1:30 P.M. to 2:30 P.M.

Tuesday, August 17, 2010, 10:00 A.M. to 11:00 A.M.

In accordance with New York Administrative Code Section 4-203, the properties listed below will be offered at Sealed Bid Public Lease Auction:

Manhattan, Block 1485, Part of Lot 15

Property Description: Unimproved land located at the north side of East 73rd Street, approximately 384 feet east of York Avenue

Minimum Monthly Bid: \$8,850

Inspection Dates:

Thursday, August 12, 2010, 1:30 P.M. to 2:30 P.M. Friday, August 20, 2010, 1:30 P.M. to 2:30 P.M.

Queens, Block 14260, Part of Lot 1

Property Description: Unimproved land located south of the south side of 146th Avenue between 153rd Court and 157th Street, starting at a point approximately 84 feet west and 50 feet south of the northwest corner of 157th Street and 146th Avenue

Minimum Monthly Bid: \$22,500

Inspection Dates:

Friday, August 13, 2010, 9:30 A.M. to 10:30 A.M. Wednesday, August 18, 2010, 1:30 P.M. to 2:30 P.M.

Queens, Block 13432, Lots: Part of Lot 6, Part of Lot 20, Part of Lot 21, Part of Lot 40, Part of Lot 46, Part of Lot 49, Part of Lot 53, Part of Lot 59, Part of Lot 65, Part of Lot 67; and

Block 13433, Lots: Part of Lot 2, 5, 10, 15, 20, Part of Lot 23, Part of Lot 29, Part of Lot 34, Part of Lot 36, Part of Lot 53, Part of Lot 55, Part of Lot 57, 59, 69, Part of Lot 999 (formerly known as 150th Road)

Property Description: Unimproved land located at the east side of 183rd Street, 80 feet north of Rockaway Boulevard Minimum Monthly Bid: \$21,750

Inspection Dates:

Friday, August 13, 2010, 11:30 A.M. to 12:30 P.M. Wednesday, August 18, 2010, 11:30 A.M. to 12:30 P.M.

Queens, Block 13420, Lots: 8 and 999

Property Description: Unimproved land located at the west side of 183rd Street, 200 feet south of the southwest corner of 150th Drive and 183rd Street

Minimum Monthly Bid: \$3,850

Inspection Dates: Friday, August 13, 2010, 1:00 P.M. to 2:00 P.M. Wednesday, August 18, 2010, 10:00 A.M. to 11:00 A.M.

In accordance with New York City Concession Rules (Title 12 of the Rules of the City of New York), the properties listed below will be offered through Request For Bids:

Brooklyn, Block 803, Part of Lot 5
Property Description: Two story building and unimproved land located at the south side of 52nd Street, approximately 865 feet west of 1st Avenue Minimum Monthly Bid: \$4,950 Inspection Dates: Tuesday, August 10, 2010, 9:30 A.M. to 10:30 A.M.

Monday, August 16, 2010, 10:00 A.M. to 11:00 A.M.

Brooklyn, Block 803, Part of Lot 5

Property Description: Unimproved land located at the south side of 52nd Street, approximately 465 feet west of 1st Avenue Minimum Monthly Bid: \$3,150Inspection Dates:

Tuesday, August 10, 2010, 10:30 A.M. to 11:30 A.M. Monday, August 16, 2010, 11:00 A.M. to 12:00 P.M.

NOTE: Individuals requesting Sign Language Interpreters should contact Valeria Vines at 1 Centre Street, 19th Floor North, New York, NY 10007, (212) 669-2111, no later than fourteen (14) days prior to the auction. TDD users should call Verizon relay services.

jy29-s2

POLICE

OWNERS ARE WANTED BY THE PROPERTY CLERK DIVISION OF THE NEW YORK CITY POLICE DEPARTMENT.

The following listed property is in the custody, of the Property Clerk Division without claimants.

Recovered, lost, abandoned property, property obtained from prisoners, emotionally disturbed, intoxicated and deceased persons; and property obtained from persons incapable of caring for themselves.

Motor vehicles, boats, bicycles, business machines, cameras, calculating machines, electrical and optical property, furniture, furs, handbags, hardware, jewelry, photographic equipment, radios, robes, sound systems, surgical and musical instruments, tools, wearing apparel, communications equipment, computers, and other miscellaneous articles.

INQUIRIES

Inquiries relating to such property should be made in the Borough concerned, at the following office of the Property Clerk.

FOR MOTOR VEHICLES

(All Boroughs):

College Auto Pound, 129-01 31 Avenue, College Point, NY 11354, (718) 445-0100 Gowanus Auto Pound, 29th Street and 2nd Avenue, Brooklyn, NY 11212, (718) 832-3852 Erie Basin Auto Pound, 700 Columbia Street, Brooklyn, NY 11231, (718) 246-2029

FOR ALL OTHER PROPERTY

Manhattan - 1 Police Plaza, New York, NY 10038, (212) 374-4925.

Brooklyn - 84th Precinct, 301 Gold Street, Brooklyn, NY 11201, (718) 875-6675. Bronx Property Clerk - 215 East 161 Street, Bronx, NY 10451, (718) 590-2806. Queens Property Clerk - 47-07 Pearson Place, Long Island City, NY 11101, (718) 433-2678.

Staten Island Property Clerk - 1 Edgewater Plaza, Staten Island, NY 10301, (718) 876-8484.

j1-d31

PROCUREMENT

"The City of New York is committed to achieving excellence in the design and construction of its capital program, and building on the tradition of innovation in architecture and engineering that has contributed to the City's prestige as a global destination. The contracting opportunities for constructionlconstruction services and construction-related services that appear in the individual agency listings below reflect that commitment to excellence."

AGING

■ AWARDS

 $Goods \ \& \ Services$

SERVICES FOR SENIOR CITIZENS - NegotiatedAcquisition Senior Citizens League of Flatbush Inc

550 Ocean Parkway, Brooklyn, NY 11218 PIN#: 12511SCNA297 - Contract Amount: \$759,334

Peter Cardella Senior Citizens Center Inc. 68-52 Fresh Pond Road, Ridgewood, NY 11385 PIN#: 12511SCNA428 - Contract Amount: \$480,468

United Senior Citizens of Sunset Park Inc. 475-53rd Street, Brooklyn, NY 11220 PIN#: 12511SCNA20D - Contract Amount: \$477,267

Catholic Charities Neighborhood Services Inc. 191 Joralemon Street, 14th Fl., Brooklyn, NY 11201 PIN#: 12511SCNA228 - Contract Amount: \$469,323

Conselyea St Block Association Inc. 211 Ainslie Street, Brooklyn, NY 11211 PIN#: 12511SCNA20E - Contract Amount: \$290,398

Fort Greene Council, Inc. 966 Fulton Street, Brooklyn, NY 11238 PIN#: 12511SCNA202 - Contract Amount: \$1,150,979

Staten Island Community Services Friendship Club 11 Sampson Avenue, Staten Island, NY 10308 PIN#: 12511SCNA506 - Contract Amount: \$1,572,088

Crown Heights Preservation Corp. 483 Albany Avenue, Brooklyn, NY 11230 PIN#: 12511SCNA20B - Contract Amount: \$273,595

Agudath Israel of America Community Services 42 Broadway, 14th Floor, New York, NY 10004 PIN#: 12511SCNA263 - Contract Amount: \$811,539

One Stop Senior Services 747 Amsterdam Avenue, 3rd Fl., New York, NY 10025 PIN#: 12511VRNA333 - Contract Amount: \$341,613

Washington Heights Community Service Inc. 650 West 187th Street, New York, NY 10033 PIN#: 12511SCNA30L - Contract Amount: \$577,765

St. John St. Matthew Emanuel Lutheran Church 283 Prospect Avenue, Brooklyn, NY 11215 PIN#: 12511SCNA273 - Contract Amount: \$388,581

Find Aid For The Aged 160 West 71st Street, Rm. 2F, New York, NY 10023 PIN#: 12511SCNA379 - Contract Amount: \$267,651

Jewish Community Council of Greater Coney Island 3001 West 37th Street, Brooklyn, NY 11224 PIN#: 12511TRNA246 - Contract Amount: \$162,111

YM YWHA of the Bronx/Riverdale YM YWHA 5625 Arlington Avenue, Bronx, NY 10471 PIN#: 12511SCNA101 - Contract Amount: \$466,999

Young Men's and Young Women's Hebrew Association of

4912 14th Avenue, Brooklyn, NY 11219 PIN#: 12511SCNA218 - Contract Amount: \$230,971

Bethlehem Evangelical Lutheran Church 411 Ovington Avenue, Brooklyn, NY 11209 PIN#: 12511SCNA217 - Contract Amount: \$344,476

Allen AME Neighborhood Preservation and Development 1114-02 Guy R. Brewer Blvd., Jamaica, NY 11434 PIN#: 12511TRNA467 - Contract Amount: \$106,348

Catholic Charities Neighborhood Services Inc. 191 Joralemon Street, 14th Fl., Brooklyn, NY 11201 PIN#: 12511SCNA422 - Contract Amount: \$244,213

Catholic Charities Neighborhood Services Inc. 191 Joralemon Street, 14th Fl., Brooklyn, NY 11201 PIN#: 12511SCNA436 - Contract Amount: \$713,759

Queens Communicty House Inc. 108-25 62nd Drive, Forest Hills, NY 11375 PIN#: 12511SCNA437 - Contract Amount: \$593,735

Association of Black Social Workers Inc. 1969 Madison Avenue, New York, NY 10035 PIN#: 12511SCNA360 - Contract Amount: \$358,302

Jewish Association for Services For The Aged 132 West 31st Street, 10th Fl., New York, NY 10001 PIN#: 12511SCNA627 -Contract Amount: \$1,766,483

United Jewish Council of the East Side Inc. 235 East Broadway, New York, NY 10002 PIN#: 12511SCNA337 - Contract Amount: \$474,457

Senior Action In A Gay Environment Inc. 305 Seventh Avenue-6th Floor, New York, NY 10001 PIN#: 12511VRNA356 - Contract Amount: \$31,603

The Spanish Spanish Elderly Council-RAICES Inc. 460 Atlantic Avenue, Brooklyn, NY 11217 PIN#: 12511VRNA255 - Contract Amount: \$282,997

Regional Aid For Interim Needs Inc. 811 Morris Park Avenue, Bronx, NY 10462 PIN#: 12511SCNA12D - Contract Amount: \$445,562

HomeCrest Community Services Inc. 1413 Avenue T, Brooklyn, NY 11229 PIN#: 12511SDNA23P - Contract Amount: \$99,679

Japanese American Social Services Inc. 100 Gold Street - Lower Level, New York, NY 10038 PIN#: 12511VRNA616 - Contract Amount: \$21,170

Hudson Guild 441 West 26th Street, New York, NY 10001 PIN#: 12511SCNA349 - Contract Amount: \$477,828

Alpha Phi Alpha Senior Citizens Center Inc. 220-01 Linden Boulevard, Cambria Heights, NY 11411 PIN#: 12511SCNA414 - Contract Amount: \$323,459

Seniors Helping Senior 600 West 168th Street, Basement, New York, NY 10032 PIN#: 12511VRNA378 - Contract Amount: \$62,830

Services Now for Older Adult Persons Inc. 80-45 Winchester Blvd., Bldg. 4/CBU 29, Queens Village, NY 11427

PIN#: 12511SCNA445 - Contract Amount: \$914,997

Presbyterian Senior Services 2095 Broadway, Ste. 409, New York, NY 10023 PIN#: 12511SCNA1A6 - Contract Amount: \$225,733

Bedford Park Multi-Service Center for Senior Citizens Inc. 243 East 204th Street, Bronx, NY 10458 PIN#: 12511SCNA128 - Contract Amount: \$308,276

YM YWHA of Washington Heights and Inwood, Inc. 54 Nagel Avenue, New York, NY 10040 PIN#: 12511SCNA30M - Contract Amount: \$467,863

ARC XVI Fort Washington Inc. 4111 Broadway, New York, NY 10033 PIN#: 12511SCNA305 - Contract Amount: \$499,446

Heights and Hill Community Council 57 Willoughby Street, 4th Floor, Brooklyn, NY 11201 PIN#: 12511TRNA219 - Contract Amount: \$262,130

The Negotiated Acquisition Extension contracts

SERVICES FOR SENIOR CITIZENS - Renewal -Catholic Charities Neighborhood Services Inc. 191 Joralemon St., 14th Fl., Brooklyn, NY 11201 PIN#: 12511SC1023L - Contract Amount: \$337,758

Selfhelp Community Services Inc. 520 Eighth Avenue, NY, NY 10018 PIN#: 12511CMA04ME - Contract Amount: \$2,536,554

Hope of Israel Senior Citizens Center Inc. 1068 Gerard Ave., Bronx, NY 10452 PIN#: 12511SC10178 - Contract Amount: \$413,291

Bowery Residents Committee Inc. 324 Lafayette St, 8th Fl., NY, NY 10012 PIN#: 12511SC10350 - Contract Amount: \$202,745

Jewish Association For Services For The Aged 132 West 31st Street, 10th Fl., NY, NY 10001 PIN#: 12511NORCN22 - Contract Amount: \$154,721

The Spanish Speaking Elderly Council-RAICES 460 Atlantic Ave., Brooklyn, NY 11217 PIN#: 12511SC10216 - Contract Amount: \$410,429

NYS Industries for the Disabled 11 Columbia Circle Drive, Albany, NY 112203 PIN#: 12511TEMP000 - Contract Amount: \$3,800,000

New York Foundation for Senior Citizens Inc. 11 Park Place, Suite 1416, NY, NY 10007 PIN#: 12511VAR2638 - Contract Amount: \$279,536

Jewish Association For Services For The Aged 132 West 31st Street, 10th Fl., NY, NY 10001 PIN#: 12511CMA04MH - Contract Amount: \$1,697,832

New York Foundation for Senior Citizens Inc. 11 Park Place, Suite 1416, NY, NY 10007 PIN#: 12511VAR0619 - Contract Amount: \$402,282

Mapleton-Midwood Community Mental Health Board, Inc. 1083 Mc Donald Avenue, Brooklyn, NY 11230 PIN#: 12511VAR022F - Contract Amount: \$39,225

Institute For The Puerto Rican Hispanic Elderly 105 E. 22nd Street, Suite 615, NY, NY 10010 PIN#: 12511SC1032W - Contract Amount: \$288,664

Fort Greene Council 966 Fulton Street, Brooklyn, NY 11238 PIN#: 12511SC2023H - Contract Amount: \$375,865

United Hindu Cultural Council of USA North America 118-09 Sutter Ave., South Ozone Park, NY 11420 PIN#: 12511SC1040L - Contract Amount: \$347,631

Jewish Association For Services For The Aged 132 West 31st Street, 10th Fl., NY, NY 10001 PIN#: 12511SC10463 - Contract Amount: \$390,952

Catholic Charities Neighborhood Services Inc. 191 Joralemon St., 14th Fl., Brooklyn, NY 11201 PIN#: 12511SC1023K - Contract Amount: \$747,175

New York Foundation for Senior Citizens Inc. 11 Park Place, Suite 1416, NY, NY 10007 PIN#: 12511OMBD604 - Contract Amount: \$1,124,008

The Carter Burden Center For The Aging Inc. 1484 First Avenue, NY, NY 10075 PIN#: 12511VAR032G - Contract Amount: \$247,968

New York Foundation for Senior Citizens Inc. 11 Park Place, Suite 1416, NY, NY 10007 PIN#: 12511TRAN367 - Contract Amount: \$827,310

New York Foundation for Senior Citizens Inc. 11 Park Place, Suite 1416, NY, NY 10007 PIN#: 12511CMA03M8 - Contract Amount: \$4,352,043

Dorchester Senior Citizens Center Inc. 1419 Dorchester Road, Brooklyn, NY 11226 PIN#: 12511SC10288 - Contract Amount: \$348,722

Community Agency For Senior Citizens Inc. 56 Bay Street, Staten Island, NY 10301 PIN#: 12511SC10537 - Contract Amount: \$148,120

Community Agency For Senior Citizens Inc. 56 Bay Street, Staten Island, NY 10301 PIN#: 12511TRAN538 - Contract Amount: \$728,931

ewish Community Council of Greater Coney Island 3001 West 37th Street, Brooklyn, NY 11224 PIN#: 12511SC1022T - Contract Amount: \$599,911

Jewish Community Council of Greater Coney Island 3001 West 37th Street, Brooklyn, NY 11224 PIN#: 12511VAR022G - Contract Amount: \$96,891

Beth Abraham Health Services 612 Allerton Avenue, Bronx, NY 10467 PIN#: 12511NORCN13 - Contract Amount: \$243,754

Phipps Community Development Corp. 902 Broadway, 13th Fl., NY, NY 10010 PIN#: 12511NORCN37 - Contract Amount: \$152,281

Jamaica Service Program For Older Adults Inc. 162-04 Jamaica Avenue, 3rd Fl., Jamaica, NY 11432 PIN#: 12511TRAN462 - Contract Amount: \$405,820

Sunnyside Community Services Inc. 43-31 39th Street, Sunnyside, NY 11104 PIN#: 12511SC1040C - Contract Amount: \$687,697

Lenox Hill Neighborhood House Inc. 331 East 70th Street, NY, NY 10021 PIN#: 12511CMA03MA - Contract Amount: \$3,608,640

Greenwich House 224 West 30th Street, Suite 302, NY, NY 10001 PIN#: 12511SC1030W - Contract Amount: \$276,293

Lenox Hill Neighborhood House Inc. 331 East 70th Street, NY, NY 10021 PIN#: 12511TRAN345 - Contract Amount: \$336,800 East Harlem Council For Human Services Inc. 2253 Third Avenue, 3rd Fl., NY, NY 10035 PIN#: 12511SC10323 - Contract Amount: \$547,288

Kips Bay Boys and Girls Club 1930 Randall Avenue, Bronx, NY 10473 PIN#: 12511SC1012N - Contract Amount: \$285,418

Bergen Basin Community Development Corp./DBA Millennium Dev Corp. 2303 Bergen Avenue, Brooklyn, NY 11234 PIN#: 12511SC1022R - Contract Amount: \$301,606

MFY Legal Services Inc. 299 Broadway, NY, NY 10007 PIN#: 12511LEG032V - Contract Amount: \$233,628

Volunteers of America Greater New York Inc. 340 west 85th Street, NY, NY 10024 PIN#: 12511CMA05M2 - Contract Amount: \$1,796,559

West Side Federation For Senior And Supportive Housing, Inc. 2345 Broadway, NY, NY 10024 PIN#: 12511ASGN30F - Contract Amount: \$400,723

Regional Aid For Interim Needs Inc. 811 Morris Park Avenue, Bronx, NY 10462 PIN#: 12511WRAPW02 - Contract Amount: \$144,736

☞ jy30

CITYWIDE ADMINISTRATIVE SERVICES

CONTRACTS

☞ jy30

■ SOLICITATIONS

Services (Other Than Human Services)

SIEBEL CRM ON-DEMAND LICENSES - Sole Source -Available only from a single source - PIN# 85611S0001 - DUE 08-09-10 AT 5:00 P.M. - Oracle's CRM software is used by NYC as the foundation for 311 business solution, and the NYC Department of Citywide Administrative Services Call Center is an extension of NYC's overall 311 solution.

The Department of Citywide Administrative Services intends to enter into a sole source negotiation with Oracle for Oracle CRM On Demand - Multi-Tenant - Enterprise Edition and Oracle Contact On Demand Software license and end user licenses with required annual technical support services and customized license updates.

Any firm which believes that it can also provide the above licenses with required annual technical support services and customized license updates is invited to express an interest by letter to: Erkan Solak, Deputy Agency Contracting Officer, DCAS Office of Contracts, 18th Floor North, One Centre Street, New York, NY 10007, (212) 669-3530, esolak@dcas.nyc.gov

jy26-30

DIVISION OF MUNICIPAL SUPPLY SERVICES

SOLICITATIONS

Goods

LADDER, WOOD, STEP - Competitive Sealed Bids -PIN# 8571000925 – DUE 08-26-10 AT 10:30 A.M.

• METAL POLISH, LIQUID – Competitive Sealed Bids – PIN# 8571000657 – DUE 08-16-10 AT 10:30 A.M.

Use the following address unless otherwise specified in notice, to secure, examine or submit bid/proposal documents, vendor pre-qualification and other forms; specifications/ blueprints; other information; and for opening and reading of bids at date and time specified above.

Department of Citywide Administrative Services
1 Centre Street, Room 1800, New York, NY 10007.

Anna Wong (212) 669-8610, fax: (212) 669-7603
dcasdmssbids@dcas.nyc.gov

EQUIPMENT II, RENTAL OF VARIOUS – Competitive Sealed Bids – PIN# 8571000154 – DUE 08-27-10 AT 10:30 A.M.

Use the following address unless otherwise specified in notice, to secure, examine or submit bid/proposal documents, vendor pre-qualification and other forms; specifications/ blueprints; other information; and for opening and reading of bids at date and time specified above. Department of Citywide Administrative Services 1 Centre Street, Room 1800, New York, NY 10007. Anna Wong (212) 669-8610, fax: (212) 669-7603,

☞ jy30

AWARDS

dcasdmssbids@dcas.nyc.gov

Goods

GROCERIES, MISC. - HRA EFAP – Competitive Sealed Bids - PIN# 85701000679 - AMT: \$39,270.00 -TO: Tony Downs Food Company, 418 Benzel Avenue Southwest, Madelia, MN 56062.

• GROCERIES, MISC. - HRA EFAP - Competitive Sealed Bids - PIN# 85701000679 - AMT: \$243,089.80 -TO: Basic American Inc. Basic American Food Division,

2121 N. California Blvd., Suite 400, Walnut Creek, CA 94596.

• GROCERIES, MISC. - HRA EFAP – Competitive Sealed Bids - PIN# 85701000679 - AMT: \$230,622.00 -TO: Jay Bee Distributors, Inc., P.O. Box 8037, Hicksville, NY 11802.

• GROCERIES, MISC. - HRA EFAP - Competitive Sealed Bids - PIN# 85701000679 - AMT: \$87,726.80 -TO: Regal Trading Inc., 2975 Westchester Avenue, Purchase,

NY 10577 ● GROCERIES, MISC. - HRA EFAP — Competitive

Sealed Bids – PIN# 85701000679 – AMT: \$16,088.80 – TO: WM R. Hill Co., Inc., 505 Falls Way, Woodstock, GA • PESTICIDES, MOSQUITO CONTROL (BRAND

- AMT: \$4,208,550.00 - TO: Clarke Mosquito Control Products Inc., 110 E. Irving Park Road, Roselle, IL 60172.

• VEHICLE, MINI BUS, VARIOUS AND ADA

COMPLIANT - Competitive Sealed Bids - PIN#

8570900716 - AMT: \$1,467,356.00 - TO: Arcola Sales and
Services Corp. DBA Arcola Bus Sales, 51 Kero Road,
Caristadt, NJ 07072.

SPECIFIC) - Competitive Sealed Bids - PIN# 85701000469

☞ jy30

■ VENDOR LISTS

Goods

ACCEPTABLE BRAND LIST – In accordance with PPB Rules, Section 2-05(c)(3), the following is a list of all food items for which an Acceptable Brands List has been

- Mix, Biscuit AB-14-1:92
- Mix, Bran Muffin AB-14-2:91 Mix, Corn Muffin AB-14-5:91 Mix, Pie Crust AB-14-9:91

- Mixes, Cake AB-14-11:92A Mix, Egg Nog AB-14-19:93 Canned Beef Stew AB-14-25:97

- Canned Ham Shanks AB-14-28:91 Canned Corned Beef Hash AB-14-26:94 Canned Boned Chicken AB-14-27:91
- 11. Canned Corned Beef AB-14-30:91 12. Canned Ham, Cured AB-14-29:91 13. Complete Horse Feed Pellets AB-15-1:92
- 14. Canned Soups AB-14-10:92D 15. Infant Formula, Ready to Feed AB-16-1:93 16. Spices AB-14-12:95
- 17. Soy Sauce AB-14-03:94 18. Worcestershire Sauce AB-14-04:94

Application for inclusion on the above enumerated Acceptable Brand Lists for foods shall be made in writing and addressed to: Purchase Director, Food Unit, Department of Citywide Administrative Services, Division of Municipal Supply Services, 1 Centre Street, 18th Floor, New York, NY 10007. (212) 669-4207.

jy17-j4

EQUIPMENT FOR DEPARTMENT OF SANITATION -In accordance with PPB Rules, Section 2.05(c)(3), an acceptable brands list will be established for the following

equipment for the Department of Sanitation:
A. Collection Truck Bodies
B. Collection Truck Cab Chassis

C. Major Component Parts (Engine, Transmission, etc.)

Applications for consideration of equipment products for inclusion on the acceptable brands list are available from: Vendor Relations, Department of Citywide Administrative Services, Division of Municipal Supply Services, 1 Centre Street, 18th Floor, New York, NY 10007. (212) 669-8610.

jy17-j4

OPEN SPACE FURNITURE SYSTEMS - CITYWIDE - In accordance with PPB Rules, Section 2.05(c)(3), an Acceptable Brands List, #AB-17W-1:99, has been established for open space furniture systems.

Application for consideration of product for inclusion on this acceptable brands list shall be made in writing and addressed to: Vendor Relations, Department of Citywide Administrative Services, Division of Municipal Supply Services, 1 Centre Street, 18th Floor, New York, NY 10007, (212) 669-8610.

jy17-j4

DESIGN & CONSTRUCTION

CONTRACT SECTION

SOLICITATIONS

Construction / Construction Services

GRINDING EXISTING ASPHALTIC CONCRETE WEARING COURSE – Competitive Sealed Bids – PIN# 8502010HW0052C – DUE 08-26-10 AT 11:00 A.M. – In

preparation of resurfacing thereon by others at designated locations as required, Queens.

Project No.: HW2CR11C.

Experience Requirements. Bid documents are available at:

http://www.nyc.gov/ddc
This bid solicitation includes M/WBE participation goals for subcontracted work. For the M/WBE goals, please visit our website at www.ddc.nyc.gov/buildnyc see "Bid Opportunities." For more information about M/WBE

certification, please call 311 or go to www.nyc.gov/getcertified. Vendor Source ID#: 69790.

Use the following address unless otherwise specified in notice, to secure, examine or submit bid/proposal documents, vendor pre-qualification and other forms; specifications/ vendor pre-qualification and other forms; specifications/ blueprints; other information; and for opening and reading of bids at date and time specified above. Bid documents deposit - \$35.00 per set. Company check or money order. No cash accepted. Late bids will not be accepted. Department of Design and Construction, 30-30 Thomson Avenue, 1st Floor, Long Island City, NY 11101. Ben Perrone (718) 391-2614, fax: (718) 391-2615.

☞ jy30

☞ jy30

CLEANING TELEVISION INSPECTION AND DIGITAL AUDIO-VISUAL RECORDING OF SEWERS -

Competitive Sealed Bids – PIN# 8502010SE0041C – DUE 08-26-10 AT 11:00 A.M. – At unknown location in the City sewers system on an as needed basis. Project No.: SETVDDC11. Experience Requirements.

Vendor Source ID#: 69837 • BELT PARKWAY REHABILITATION FROM CONEY ISLAND AVENUE TO EAST 26TH STREET, ETC.,

BROOKLYN – Competitive Sealed Bids PIN# 8502010HW0032C – DUE 08-31-10 AT 11:00 A.M. -Project No.: HWK1181. Vendor Source ID#: 69838. This bid solicitation includes M/WBE participation goals for subcontracted work. For the M/WBE goals, please visit our website at www.ddc.nyc.gov/buildnyc See "Bid Opportunities." For more information about M/WBE certification, please call 311 or go to

www.nyc.gov/getcertified. Apprenticeship requirements apply to this contract.

Bid documents are available at: http://www.nyc.gov/ddc

Use the following address unless otherwise specified in notice, to secure, examine or submit bid/proposal documents, vendor pre-qualification and other forms; specifications/ blueprints; other information; and for opening and reading of bids at date and time specified above. Bid documents deposit - \$35.00 per set. Company check or money order. No cash accepted. Late bids will not be accepted. Department of Design and Construction 30-30 Thomson Avenue, 1st Floor, Long Island City, NY 11101. Ben Perrone (718) 391-2614, fax: (718) 391-2615.

FINANCE

CONTRACTS

■ INTENT TO AWARD

Goods & Services

MAINTENANCE OF SHERIFF'S MOBILE DIGITAL SYSTEM (MDT) – Sole Source – Available only from a single source - PIN# 836111211654 – DUE 08-09-10 AT 3:00 P.M. – IXP Corporation, 1249 S. River Road, Suite 100, Cranbury, NJ 08512.

Use the following address unless otherwise specified in notice, to secure, examine or submit bid/proposal documents, vendor pre-qualification and other forms; specifications/ blueprints; other information; and for opening and reading of

bids at date and time specified above.

Department of Finance, 1 Centre Street, New York, NY 10007.

Jean Kressner (212) 669-3896, kressnerj@finance.nyc.gov

jy26-30

HEALTH AND HOSPITALS CORPORATION

The New York City Health and Hospitals Corporation The New York City Health and Hospitals Corporation is regularly soliciting bids for supplies and equipment at its Central Purchasing Offices, 346 Broadway, New York City, Room 516, for its Hospitals and Diagnostic and Treatment Centers. All interested parties are welcome to review the bids that are posted in Room 516 weekdays between 9:00 a.m. and 4:30 p.m. For information regarding bids and the bidding process, please call (212) 442-4018 please call (212) 442-4018.

j1-d31

HOMELESS SERVICES

■ AWARDS

 $Human/Client\ Service$

 $\bf BRONX$ OUTREACH – Renewal – PIN# 071-11R-03-1130 – AMT: \$6,401,947.00 – TO: Bronx Works, Inc., 2054 Morris Avenue, Bronx, NY 10453.

OFFICE OF CONTRACTS AND PROCUREMENT

■ SOLICITATIONS

Human / Client Service

CORRECTION: TRANSITIONAL RESIDENCES FOR HOMELESS/ DROP-IN CENTERS – Competitive Sealed Proposals - Judgment required in evaluating proposals -

PIN# 071-00S-003-262Z - DUE 06-27-11 AT 10:00 A.M. -CORRECTION: The Department of Homeless Services is soliciting proposals from organizations interested in developing and operating transitional residences for homeless adults and families including the Neighborhood Based Cluster Residence and drop-in centers for adults. This is an open-ended solicitation; there is no due date for submission

Use the following address unless otherwise specified in notice, to secure, examine or submit bid/proposal documents, vendor pre-qualification and other forms; specifications/ blueprints; other information; and for opening and reading of bids at date and time specified above.

Department of Homeless Services, 33 Beaver Street, 13th

Floor, New York, NY 10004. Marta Zmoira (212) 361-0888, mzmoira@dhs.nyc.gov

j6-20

HOUSING AUTHORITY

PURCHASING DIVISION

■ SOLICITATIONS

Goods

SCO - FURNISHING JOINT COMPOUND/TAPE -Competitive Sealed Bids – SCO# 27123 AS – DUE 08-11-10 AT 10:30 A.M.

Use the following address unless otherwise specified in notice, to secure, examine or submit bid/proposal documents, vendor pre-qualification and other forms; specifications/ blueprints; other information; and for opening and reading of ids at date and time specified above.

Housing Authority, 23-02 49th Avenue, 5th Floor SCOD Long Island City, NY 11101. Bid documents available via internet ONLY:

http://www.nyc.gov/html/nycha/html/business/goods_materials.shtml Atul Shah (718) 707-5450.

HUMAN RESOURCES ADMINISTRATION

■ INTENT TO AWARD

Human / Client Service

PROTECTIVE SERVICES FOR ADULTS - Renewal -DUE 08-02-10 AT 5:00 P.M. -

PIN# 06911H055301 - Bowery Residents Committee, Inc. PIN# 06911H055302 - Jewish Association for Services for the

Aged (JASA) PIN# 06911H055303 - Village Center for Care

HRA intends to continue doing business with the following vendors: Bowerv Residents Committee Inc., PIN# 06911H055301, 324 Lafayette Street, 8th Floor, New York, NY 10012: Jewish Association for Services for the Aged (JASA), PIN# 06911H055302, 132 West 31st Street, 10th Floor, New York, NY 10001; Village Center for Care, PIN# 06911H055303, 154 Christopher Street, New York, NY 10014, for the provision of Protective Services for adults 18 vears and older.

HRA plans to enter into negotiations with the organizations that currently provide Protective Services to adults 18 years and older. The contract term will be 1/1/11 - 12/31/13.

Use the following address unless otherwise specified in notice, to secure, examine or submit bid/proposal documents, vendor pre-qualification and other forms; specifications/ blueprints; other information; and for opening and reading of bids at date and time specified above.

Human Resources Administration, 330 West 34th Street 2nd Floor, New York, NY 10001.

Mohammed Bhuyian (212) 630-9847, fax: (212) 630-0919, bhuiyan mo@hra.nyc.gov

jv26-30

COMMUNITY GUARDIAN SERVICES - Renewal -DUE 08-02-10 AT 5:00 P.M. -

PIN# 06911H055201 - Community Guardian Services PIN# 06911H055202 - Community Guardian Services PIN# 06911H055203 - Community Guardian Services

HRA intends to continue doing business with the following vendors: Jewish Association for Services for the Aged (JASA), PIN# 06911H055201, 132 West 31st Street, New York, New York 10001; New York Foundation for Senior Citizen Guardian Services, Inc., PIN# 06911H055202, 11 Park Place, Room 1116, New York, New York 10007; Selfhelp Community Services, Inc., PIN# 06911H055203, 520 Eighth Avenue, New York, New York 10018, for the provision of Community Guardian Services for adults 18 years and older.

 $\ensuremath{\mathsf{HRA}}$ plans to enter into negotiations with the organizations that currently provide Community Guardian Services to adults 18 years and older. The contract term will be from 1/1/11 - 12/31/13.

Use the following address unless otherwise specified in notice, to secure, examine or submit bid/proposal documents, vendor pre-qualification and other forms; specifications/ blueprints; other information; and for opening and reading of bids at date and time specified above.

Human Resources Administration, 330 West 34th Street 2nd Floor, New York, NY 10001.

Mohammed Bhuyian (212) 630-9847, fax: (212) 630-0919, bhuiyan mo@hra.nyc.gov

jv26-30

INFORMATION TECHNOLOGY AND **TELECOMMUNICATIONS**

AGENCY CHIEF CONTRACTING OFFICER

■ AWARDS

Goods & Services

NETSCOUT HARDWARE, SOFTWARE AND MAINTENANCE SERVICES – Intergovernmental Purchase – Available only from a single source - PIN# 85810G0003001 – AMT: \$830,173.38 – TO: Immix Technology, Inc., 8444 WestPark Drive, Suite 200, Mclean, VA 22102.

☞ jy30

JUVENILE JUSTICE

SOLICITATIONS

Human / Client Service

PROVISION OF NON-SECURE DETENTION GROUP $\begin{array}{l} \textbf{HOMES} - \text{Negotiated Acquisition} - \text{Judgment required in} \\ \text{evaluating proposals} - \text{PIN\# } 13010 \\ \text{DJJ000} - \text{DUE } 06\text{-}30\text{-}11 \\ \end{array}$ AT 2:00 P.M. - The Department of Juvenile Justice is soliciting applications from organizations interested in operating non-secure detention group homes in New York City. This is an open-ended solicitation; applications will be accepted on a rolling basis until 2:00 P.M. on 6/30/11.

Use the following address unless otherwise specified in notice, to secure, examine or submit bid/proposal documents, vendor pre-qualification and other forms; specifications/blueprints; other information; and for opening and reading of bids at date and time specified above.

Department of Juvenile Justice, 110 William Street
14th Floor, New York, NY 10038. Chuma Uwechia
(212) 442-7716, cuwechia@djj.

jy1-d16

PARKS AND RECREATION

REVENUE AND CONCESSIONS

SOLICITATIONS

Services (Other Than Human Services)

OPERATION OF ONE (1) MOBILE BEVERAGE UNIT, TWO (2) MOBILE FOOD UNITS FOR THE SALE OF SPECIALTY FOOD AND ONE (1) MOBILE FOOD UNIT FOR THE SALE OF ICE CREAM AND DESSERT -

Competitive Sealed Proposals - Judgment required in evaluating proposals - $\hat{\text{PIN}}$ # M10-C $\check{\text{G}}$ – DUE $\hat{0}$ 8-13-10 AT 3:00 P.M. - On the terrace adjacent to Tavern on the Green, 67th Street and Central Park West, Central Park, Manhattan

There will be a recommended site visit on Thursday, July 29, 2010 at $10:\!00$ A.M. We will be meeting on the Tavern on the Green terrace, which is located at 67th Street and Central Park West, in Central Park, Manhattan. If you are considering responding to this RFP, please make every effort to attend this recommended site visit.

TELECOMMUNICATION DEVICE FOR THE DEAF (TDD) 212 - 504 - 4115

Use the following address unless otherwise specified in notice, to secure, examine or submit bid/proposal documents, vendor pre-qualification and other forms; specifications/ blueprints; other information; and for opening and reading of bids at date and time specified above.

Parks and Recreation, The Arsenal-Central Park 830 Fifth Avenue, Room 407, New York, NY 10021. Charlotte Hall (212) 360-1397, fax: (212) 360-3434 charlotte.hall@parks.nyc.gov

SCHOOL CONSTRUCTION AUTHORITY

CONTRACT ADMINISTRATION

SOLICITATIONS

Construction Related Services

ASBESTOS, LEAD, MOLD AND PCB ENVIRONMENTAL SERVICES – Request for Proposals – PIN# 11-00006R – DUE 08-18-10 AT 2:00 P.M. – Please see attachment on City Record online for additional information.

Use the following address unless otherwise specified in notice, to secure, examine or submit bid/proposal documents, vendor pre-qualification and other forms; specifications/ blueprints; other information; and for opening and reading of bids at date and time specified above.
School Construction Authority, 30-30 Thomson Avenue
Long Island City, NY 11101. Sal DeVita (718) 472-8049 fax: (718) 752-8049, sdevita@nycsca.org

☞ jy30-a5

CONTRACT SERVICES

■ SOLICITATIONS

fax: (718) 472-0477.

Goods & Services

SECURITY SERVICES - Competitive Sealed Bids -PIN# SCA-1101P – DUE 08-20-10 AT 11:00 A.M

Use the following address unless otherwise specified in notice, to secure, examine or submit bid/proposal documents, vendor pre-qualification and other forms; specifications/blueprints; other information; and for opening and reading of bids at date and time specified above. School Construction Authority, 30-30 Thompson Avenue, Long Island City, NY 11101. Lily Persaud (718) 752-5852,

jy27-a2

AGENCY RULES

HOUSING PRESERVATION & **DEVELOPMENT**

NOTICE

NOTICE OF OPPORTUNITY TO COMMENT ON PROPOSED RULE PERTAINING TO IN REM FORECLOSURE AFFECTING DISTRESSED PROPERTY AND CERTAIN OTHER PROPERTIES

NOTICE IS HEREBY GIVEN pursuant to the authority vested in the Commissioner of the Department of Housing Preservation and Development ("Department") by Chapter 61 of the New York City Charter and Chapter 4 of Title 11 of the New York City Administrative Code that the Department intends to propose rules concerning in rem foreclosure affecting distressed property and certain other properties. This proposed rulemaking appeared in the Department's regulatory agenda.

Written comment regarding these rules may be sent to Assistant Commissioner Jacqueline Alexander, 100 Gold Street, Room 9V3, New York, N.Y. 10038, and may be submitted electronically through NYCRULES at www.nyc.gov/nycrules, on or before September 9, 2010. A public hearing shall be held at 100 Gold Street, New York, N.Y., Room 5R1, on September 9, 2010 from 10:00 A.M. until 11:00 A.M. Persons seeking to testify are requested to notify Assistant Commissioner Jacqueline Alexander at the foregoing address prior to the date of the hearing. Speakers will be limited to five minutes. Persons who request sign language interpreter or other form of reasonable accommodation for a disability be provided at the hearing are asked to notify Assistant Commissioner Jacqueline Alexander at the foregoing address by August 30, 2010. Written comments and a summary of oral comments received at the hearing will be available for public inspection, within a reasonable time after receipt, between the hours of 9:00 A.M. and 5:00 P.M. at the Division of Property Disposition and Finance, telephone number (212) 863-8590.

Section one. Section 8-01 of chapter 8 of title 28 of the rules of the city of New York is amended by deleting the definition of "Not-for-profit Qualified Developer", as follows:

[Not-for-profit Qualified Developer. "Not-for-profit Qualified Developer" shall mean a not-for-profit entity that has been found eligible by HPD to participate in the Third Party Transfer Process.]

- §2. Subdivision e of section 8-03 of chapter 8 of title 28 of the rules of the city of New York is amended to read as follows:
- § 8-03 Qualification and Selection of a Third Party. (e) In selecting a Third Party, HPD shall consider: (1) residential management experience;

- (2) financial capacity; (3) rehabilitation experience;
- (4) ability to work with government and community organizations;
- (5) neighborhood ties;
- (6) ability to finance or obtain financing for the required
- rehabilitation;
 (7) whether the Third party is a not for profit organization or neighborhood-based-for-profit individual or organization; (8) intent and ability to improve, manage and maintain the
- property to be transferred;
 (9) whether an application has been submitted under sponsorship of a [Not-for-profit Qualified Developer] Third Party on behalf of the Tenants for eventual ownership by the Tenants of a property that is subject to an in rem judgment of
- foreclosure.

 (i) Such an application must be submitted to HPD in such form as HPD shall approve, on or before the date that is specified by HPD in the written notice to Tenants made pursuant to subdivision (c) of § 8-04 of these rules;

 (ii) Such application must be sponsored by a [Not-
- for-profit Qualified Developer] <u>Third Party</u> and accompanied by a letter from such [Not-for-profit Qualified Developer] <u>Third Party</u> indicating that the [Not-for-profit Qualified Developer] Third Party is applying for transfer of the foreclosed property, is prepared to acquire, manage and rehabilitate the foreclosed property, and is sponsoring the

Tenants in their effort to eventually own such property; and (iii) Such application shall only be considered where: (A) the foreclosed property contains at least 10 residential units, (B) such property is at least 50 percent occupied; [and] (C) the application is signed by [60%] 80% of the Tenant households of such property; and (D) such property was not owned by a cooperative corporation formed by a Housing Development Fund Corporation when the

foreclosure proceeding commenced;
(10) any other factors that HPD deems relevant to such selection.

* * * *

§3. Subdivision (c) of §8-04 of chapter 8 of title 28 of the rules of the city of New York is amended to read as follows:

§8-04 Third Party Transfer Process.

(c) HPD will provide a written notice to Tenants of properties that are the subject of an in rem judgment of foreclosure and eligible for the Third Party Transfer Program. Such notice will advise tenants of the foreclosure action, briefly describe the Third Party Transfer Program, and advise Tenants of an opportunity to apply for eventual ownership of such property under the sponsorship of a [Not-for-profit Qualified Developer] Third Party. Such notice shall be provided prior to entry of such judgment for such property and will be posted in a common area of the property, provided, however, that in the case of a property that is subject to a supplemental judgment of foreclosure due to a default in an installment agreement or a property that is subject to a summary judgment of foreclosure due to dismissal of an owner answer, such notice shall be provided prior to entry of such judgment

individual units in such properties. §4. Section 8-06 of chapter 8 of title 28 of the rules of the city of New York is amended to read as follows:

or as soon as practicable thereafter. In addition, HPD will

make an effort to place such notice beneath the doors of

§8-06 Interim Evaluation Period.

(a) A property that has been transferred to a Third Party for which a [Not-for-profit Qualified Developer] Third Party has sponsored a Tenant application pursuant to \$8-03(e)(9) of these rules shall be subject to an interim evaluation period during which progress toward eventual ownership by Tenants will be monitored by HPD.

No later than thirty days after transfer to a Third Party of a property for which a [Not-for-profit Qualified Developer] Third Party has sponsored a Tenant application pursuant to §8-03(e)(9) of these rules, such [Not-for-Profit Qualified Developer] Third Party shall inform the Tenants that the property has entered into an interim evaluation period, and shall provide information to the Tenants about the process toward eventual ownership by the Tenants. Such [Not-for-Profit Qualified Developer] <u>Third Party</u> shall make training available to such Tenants, no later than ninety days after such transfer. The training may include courses in building management, maintenance, and managing building finances. HPD may also provide notice to the Tenants regarding commencement of the interim evaluation period

The interim evaluation period shall include certain milestones for achievement which shall form the basis for HPD to either permit the property to move forward toward eventual ownership by Tenants, or to remove the property from the process toward such ownership. HPD shall evaluate progress toward eventual ownership by Tenants using the following milestones:

(i) whether Tenants have cooperated with the Third Party [and Not-for-Profit Qualified Developer] in renewing leases or establishing new leases where none exists;

(ii) whether at least 80% of the Tenants are actively paying rent;

(iii) whether Tenants have cooperated with relocation plans, where applicable;

(iv) whether Tenants have attended training programs offered by the [Not-for-Profit Qualified Developer] Third Party; and

(v) any additional factors that HPD considers appropriate in evaluating the tenants' progress toward ownership, provided that HPD notifies the Tenants of any such additional factors.

(d) Such interim evaluation period shall commence upon transfer of the property to the Third Party and shall continue upon the transfer of the property to [the Not-for-Profit Qualified Developer] any subsequent Third Party. Such interim evaluation period shall end when any required rehabilitation of the property has been completed and permanent loan conversion has taken place, or at the

conclusion of such longer period as HPD shall determine with notice to the Tenants.

(e) HPD shall evaluate compliance with the milestones listed in subdivision (c) of this section at regular intervals, and shall inform Tenants and the [Not-for-Profit Qualified Developer] Third Party of its findings. HPD may at any time remove a property from the process toward eventual ownership by Tenants based upon its evaluation. If HPD has not removed the property from such process, at the completion of the interim evaluation period it shall make a determination for such property pursuant to §8-07 of these

§5. Section 8-07 of chapter 8 of title 28 of the rules of the city of New York is amended to read as follows:

§8-07 Transfer from [Not-for-Profit Qualified Developer] Third Party to Tenant Ownership.

- (a) Unless a determination has otherwise already been made, HPD shall make a determination whether or not to approve the transfer from a [Not-for-Profit Qualified Developer] Third Party to Tenant ownership upon completion of the interim evaluation period. HPD will consider the following criteria when making such determination:
- (1) That an application was submitted to HPD pursuant to and in accordance with §8-03(e)(9) of these rules;
- (2) The time period that has elapsed since transfer of the property to the [Not-for-profit Qualified Developer] Third Party;
- Whether the property has been rehabilitated and permanent loan conversion has taken place;
- (4) The number of Tenants who have signed a petition affirming that there is a functioning tenant organization, that they wish to own the property, and that they understand the extent of the responsibilities of ownership of the property;
- (5) The amount of time that a Tenant organization has been in existence at the property;
- (6) The number of members of the Tenant organization who have participated in any training offered by HPD, including, but not limited to, courses in building management, maintenance, and managing building finances;
- (7) The number of Tenants who have attended a
- presentation by HPD regarding ownership of the property; (8) The level of Tenant interest in ownership as
- indicated through subscriptions to buy units; (9) The record of payment of all existing loans, status of rent payments, and adequacy of management of the
- property;
 (10) HPD's evaluation of the progress made toward tenant ownership during the interim evaluation period as set forth in §8-06 of these rules; and
- request, including, but not limited to, any information provided to it by the [Not-for-profit Qualified Developer] Third Party. (11) Any other criteria that HPD deems relevant to the

STATEMENT OF BASIS AND PURPOSE

This rulemaking amends the rules pertaining to in rem foreclosure affecting distressed property and certain other properties. Under the Third Party Transfer program, the City forecloses on tax delinquent properties which are in financial and physical distress, and conveys them to new owners who are qualified to repair and maintain them. The amendment modifies the rules relating to submission of applications by tenants and their sponsors, when they are seeking eventual ownership of a Third Party Transfer property as a cooperative. In the past, only not-for-profit entities could sponsor such applications for the tenants. Under the amendment, the sponsors would no longer have to be not-forprofit entities. In addition, 80% of the Tenant households, rather than 60% would have to sign such applications, to ensure adequate interest in and commitment to ownership by the tenants. The amendment would also preclude such tenant applications where the property was previously owned by a cooperative corporation formed by a Housing Development Fund Corporation (HDFC). Since the buildings are generally in severe financial and physical distress, rehabilitation and administration as a rental property by a new owner will better serve the occupants and ensure the building's future viability. The amendments will improve the outcome for buildings that are transferred under the Third Party Transfer Program.

☞ jy30

SPECIAL MATERIALS

CITYWIDE ADMINISTRATIVE SERVICES

DIVISION OF MUNICIPAL SUPPLY SERVICES

OFFICIAL FUEL PRICE SCHEDULE NO. 6509 FUEL OIL AND KEROSENE

ı	CONTRACT	ITEM	FUEL/OIL		VENDOR	CHANGE	PRICE
ı	NO.	NO.	TYPE				EFF. 7/26/2010
l	2887105	2.0	#1DULS	MANH	SPRAGUE ENERGY CORP	+.0093 GAL.	2.5340 GAL.
l	2887105	3.0	#1DULS	BRONX	SPRAGUE ENERGY CORP	+.0093 GAL.	2.5340 GAL.
l	2887105	4.0	#1DULS	BROOKLYN	SPRAGUE ENERGY CORP	+.0093 GAL.	2.5690 GAL.
l	2887105	5.0	#1DULS	QUEENS	SPRAGUE ENERGY CORP	+.0093 GAL.	2.5690 GAL.
l	2887105	6.0	#1DULS	S.I.	SPRAGUE ENERGY CORP	+.0093 GAL.	2.6340 GAL.
l	2887105	7.0	#1DULS	P/U	SPRAGUE ENERGY CORP	+.0093 GAL.	2.4458 GAL.
l	2887086	3.0	#1DULSB20	CITY WIDE BY TW	SPRAGUE ENERGY CORP	+.0179 GAL.	2.5060 GAL.
l	2887086	7.0	#1DULSB20	P/U	SPRAGUE ENERGY CORP	+.0179 GAL.	2.4363 GAL.
l	2887086	1.0	#1DULSB5	CITY WIDE BY TW	SPRAGUE ENERGY CORP	+.0114 GAL.	2.4655 GAL.
l	2887086	5.0	#1DULSB5	P/U	SPRAGUE ENERGY CORP	+.0114 GAL.	2.3835 GAL.
l	3087064	1.0	#1DULSB50	CITY WIDE BY TW	METRO FUEL OIL CORP.	+.0310 GAL.	3.0906 GAL.
l	2887052	1.0	#2	MANH	RAPID PETROLEUM	$+.0053~\mathrm{GAL}.$	2.0768 GAL.
l	2887052	4.0	#2	BRONX	RAPID PETROLEUM	+.0053 GAL.	2.0766 GAL.
l	2887052	7.0	#2	BROOKLYN	RAPID PETROLEUM	+.0053 GAL.	2.0662 GAL.
l	2887052	13.0	#2	S.I.	RAPID PETROLEUM	$+.0053~\mathrm{GAL}.$	2.1097 GAL.
l	2887053	10.0	#2	QUEENS	METRO FUEL OIL CORP.	$+.0053~\mathrm{GAL}.$	2.0995 GAL.
l	2887169	1.0	#2B5	CITY WIDE BY TW	METRO FUEL OIL CORP.	+.0076 GAL.	2.4829 GAL.
۱	2887105	8.0	#2DHS	BARGE M.T.F. 111	SPRAGUE ENERGY CORP	$+.0053~\mathrm{GAL}.$	2.3523 GAL.
۱	2887106	9.0	#2DHS	BARGE WI	METRO FUEL OIL CORP.	$+.0053~\mathrm{GAL}.$	2.2637 GAL.
۱	2887301	1.0	#2DLS	BARGE ST. GEORGE	METRO FUEL OIL CORP.	+.0058 GAL.	2.4014 GAL.

0000001	0.0	"ODI C	D/II	MEMBO EITH OH CORD	OOFO CAT	0.0040.041
		#2DLS	P/U	METRO FUEL OIL CORP.		
			CITY WIDE BY TW	SPRAGUE ENERGY CORP.		2.3859 GAL.
2887105			CITY WIDE BY TW	SPRAGUE ENERGY CORP	+.0078 GAL.	2.2605 GAL.
2887105	1.1	#2DULS	P/U	SPRAGUE ENERGY CORP.	+.0078 GAL.	2.2255 GAL.
2887301	2.0	#2DULS	BARGE ST. GEORGE	METRO FUEL OIL CORP.	+.0078 GAL.	2.3402 GAL.
2887086	4.0	#2DULSB20	CITY WIDE BY TW	SPRAGUE ENERGY CORP	+.0167 GAL.	2.3759 GAL.
2887087	8.0	#2DULSB20	P/U	METRO FUEL OIL CORP.	+.0167 GAL.	2.7267 GAL.
2887086	2.0	#2DULSB5	CITY WIDE BY TW	SPRAGUE ENERGY CORP	+.0100 GAL.	2.3136 GAL.
2887105	0.0	#2DULSB5	BARGE ST. GEORGE	SPRAGUE ENERGY CORP	+.0100 GAL.	2.8489 GAL.
2887159	6.0	#2DULSB5	P/U	METRO FUEL OIL CORP.	+.0100 GAL.	2.3613 GAL.
3087065	2.0	#2DULSB50	CITY WIDE BY TW	SPRAGUE ENERGY CORP.	+.0302 GAL.	2.9155 GAL.
2887274	7.0	#2DULSDISP	DISPENSED	SPRAGUE ENERGY CORP.	+.0078 GAL.	2.5874 GAL.
2887052	2.0	#4	MANH	RAPID PETROLEUM	+.0128 GAL.	1.9192 GAL.
2887052	5.0	#4	BRONX	RAPID PETROLEUM	+.0128 GAL.	1.9226 GAL.
2887052	8.0	#4	BROOKLYN	RAPID PETROLEUM	+.0128 GAL.	1.9334 GAL.
2887052 1		#4	S.I.	RAPID PETROLEUM	+.0128 GAL.	1.9664 GAL.
2887053	1.0	#4	QUEENS	METRO FUEL OIL CORP.	+.0128 GAL.	1.9382 GAL.
2887052		#6	MANH	RAPID PETROLEUM	+.0179 GAL.	1.8298 GAL.
		#6	BRONX	RAPID PETROLEUM	+.0179 GAL.	1.8298 GAL.
			BROOKLYN	RAPID PETROLEUM	+.0179 GAL.	1.8448 GAL.
		#6	S.I.	RAPID PETROLEUM	+.0179 GAL.	1.8808 GAL.
2887054	2.0	#6	QUEENS	CASTLE OIL CORPORATION	+.0179 GAL.	1.8489 GAL.
2787347	1.0	JETA	FLOYD BENNETT	SPRAGUE ENERGY CORP	+.0072 GAL.	2.8347 GAL.
		OFFICIA	I EILEI DDICE C	CHEDIU E NO 6510		

OFFICIAL FUEL PRICE SCHEDULE NO. 6510 **FUEL OIL, PRIME AND START**

CONTRACT	ITEM	FUEL/0	OIL	VENDOR	CHANGE	PRICE
NO.	NO.	TYPE				EFF. 7/26/2010
3087154	1.0	#2	MANH	F & S PETROLEUM CORE	P. +.0053 GAL.	2.1833 GAL.
3087154	79.0	#2	BRONX	F & S PETROLEUM CORE	P. +.0053 GAL.	2.1833 GAL.
3087154	157.0	#2	BKLYN, QUEENS, SI	F & S PETROLEUM CORE	P. +.0053 GAL.	2.2633 GAL.
3087225	1.0	#4	CITY WIDE BY TW	METRO FUEL OIL CORP.	+.0128 GAL.	2.3674 GAL.
3087225	2.0	#6	CITY WIDE BY TW	METRO FUEL OIL CORP.	+.0179 GAL.	2.2348 GAL.

OFFICIAL FUEL PRICE SCHEDULE NO. 6511 FUEL OIL AND REPAIRS

CONTRACT NO.	ITEM NO.	FUEL/C	OIL	VENDOR	CHANGE	PRICE EFF. 7/26/2010
3087115	1.0	#2	MANH & BRONX	PACIFIC ENERGY	+.0053 GAL.	2.0087 GAL.
3087115	80.0	#2	BKLYN, QUEENS, SI	PACIFIC ENERGY	+.0053 GAL.	2.0139 GAL.
3087218	1.0	#4	CITY WIDE BY TW	PACIFIC ENERGY	+.0128 GAL.	2.3087 GAL.
3087218	2.0	#6	CITY WIDE BY TW	PACIFIC ENERGY	+.0179 GAL.	2.2877 GAL.

OFFICIAL FUEL PRICE SCHEDULE NO. 6512 **GASOLINE**

CONTRACT NO.	ITEM NO.	FUEL/C	OIL	VENDOR	CHANGE	PRICE EFF. 7/26/2010
2687312	2.0	E85	CITY WIDE BY TW	SPRAGUE ENERGY CORF	P. +.0084 GAL.	2.1766 GAL.
2787192	7.0	PREM	CITY WIDE BY TW	METRO TERMINALS	+.0359 GAL.	2.3590 GAL.
2887274	6.0	PREM	CITY WIDE BY VEHICLE	SPRAGUE ENERGY CORF	P. +.0359 GAL.	2.5925 GAL.
2787192	1.0	U.L.	CITY WIDE BY TW	METRO TERMINALS	+.0352 GAL.	2.1876 GAL.
2887274	1.0	U.L.	MANH P/U BY VEHICLE	SPRAGUE ENERGY CORF	P. +.0353 GAL.	2.5587 GAL.
2887274	2.0	U.L.	BX P/U BY VEHICLE	SPRAGUE ENERGY CORF	P. +.0353 GAL.	2.4587 GAL.
2887274	3.0	U.L.	BR P/U BY VEHICLE	SPRAGUE ENERGY CORF	P. +.0353 GAL.	2.4587 GAL.
2887274	4.0	U.L.	QNS P/U BY VEHICLE	SPRAGUE ENERGY CORF	P. +.0353 GAL.	2.4587 GAL.
2887274	5.0	U.L.	S.I. P/U BY VEHICLE	SPRAGUE ENERGY CORF	P. +.0353 GAL.	2.4587 GAL.

CITY RECORD

■ NOTICE

MONTHLY INDEX June 2010

PUBLIC HEARINGS & MEETINGS See Also: Procurement Agency Rules

BOARD MEETINGS—7, 14, 21, 28 BOROUGH PRESIDENT

BOROUGH PRESIDENT

Brooklyn —15-21

Staten Island—1-2
Queens—11-17

BUSINESS INTEGRITY COMMISSION—14-17

CITY COUNCIL—1, 4-21
CITY PLANNING COMMISSION—1-9, 10-23, 30
CITY UNIVERSITY—1, 7, 14
CITYWIDE ADMINISTRATIVE SERVICES—10, 25
CIVILIAN COMPLAINT REVIEW BOARD—3-16
COMMUNITY BOARDS—1-15, 16-30
COMPTROLLER—9, 22
CONSUMER AFFAIRS—4, 18
DESIGN COMMISSION—3, 24
DISTRICT ATTORNEY'S OFFICE, BRONX COUNTY—1
EDUCATION—3, 18, 24

EDUCATION—3, 18, 24 EDUCATION CONSTRUCTION FUND—14-16 EDUCATION RETIREMENT SYSTEM—15-21 EMERGENCY MANAGEMENT—10 EMPLOYEES' RETIREMENT SYSTEM—3-9, 18 -3-9, 15-21, 30

ENVIRONMENTAL CONTROL BOARD—14-16 ENVIRONMENTAL PROTECTION – 2, 23 EQUAL EMPLOYMENT PRACTICES COMMISSION—

18-25 FRANCHISE & CONCESSION REVIEW COMMITTEE-

HEALTH & MENTAL HYGIENE—10 HOMELESS SERVICES—11 HOUSING AUTHORITY—18-23 INDEPENDENT BUDGET OFFICE—22-23 INFORMATION TECHNOLOGY & TELECOMMUNICATIONS—17-30 LABOR RELATIONS LANDMARKS PRESERVATION COMMISSION—1, 2-21,

LOFT BOARD—8-10 MAYOR, OFFICE OF THE —4, 17 MAYOR'S OFFICE OF CONTRACT SERVICES—1-7, 9, 22-24

PARKS & RECREATION—25 PORT AUTHORITY OF NY & NJ—11-17 RENT GUIDELINES BOARD—3-16 SMALL BUSINESS SERVICES—10-14, 21, 25 STANDARDS & APPEALS—1, 11-14, 21-22 TAXI & LIMOUSINE COMMISSION—10 TRANSPORTATION—2-30 VOTER ASSISTANCE COMMISSION—22-24 YOUTH & COMMUNITY DEVELOPMENT—10, 29

PROPERTY DISPOSITION *See Also: Public Hearings & Meetings CITYWIDE ADMINISTRATIVE SERVICES

Auction—1-9 Sealed Bids—4-30 HOUSING PRESERVATION & DEVELOPMENT—30 POLICE—Daily

PROCUREMENT

Awards—1, 9, 22 Intent to Award—23, 25

BUILDINGS—9
Intent to Award—28-30
CAMPAIGN FINANCE BOARD—16
CITY UNIVERSITY—10, 14, 15, 21, 30
CITYWIDE ADMINISTRATIVE SERVICES—1, 2, 3, 4, 7, 8, 9, 10, 11, 15, 16, 17, 18, 22, 23, 25
Awards—1, 2, 7, 8, 9, 10, 11, 14, 16, 17, 18, 22, 24, 28, 29, 30

Intent to Award—18-24 COMPTROLLER—24 Awards—1, 11 Intent to Award—22-28

CONSUMER AFFAIRS—11 CORRECTION

Awards

DESIGN & CONSTRUCTION—11, 14, 16

Awards—11, 14, 15 ECONOMIC DEVELOPMENT CORPORATION—2, 7, 14, 16, 21, 23

 $\begin{array}{l} \textbf{EDUCATION} -1,\, 2,\, 10\text{-}16,\, 17,\, 21,\, 22,\, 25,\, 28,\, 29 \\ \textbf{EMERGENCY MANAGEMENT} \end{array}$

Awards—28
EMPLOYEES' RETIREMENT SYSTEM—1-7

Awards—9, 22 Intent to Award—1-8 ENVIRONMENTAL PROTECTION—1, 4, 10-16, 21-22, 25, 29

Intent to Award —9

Award—17, 30

HEALTH & HOSPITALS CORPORATION—Daily

HEALTH & MENTAL HYGIENE— 14, 25

Awards—1, 2, 14, 17, 18, 21, 22, 25, 28, 30

Intent to Award—16-23, 28

HOMELESS SERVICES—Daily

Award—8, 15
HOUSING AUTHORITY—3, 7, 8, 11, 14, 16, 17, 18, 29, 30
HOUSING PRESERVATION & DEVELOPMENT—2
HUMAN RESOURCES ADMINISTRATION

Awards—1, 3, 11, 17, 24
INFORMATION TECHNOLOGY & TELECOMMUNICATIONS—4

Awards —14
Intent to Award—29-30
JUVENILE JUSTICE— Daily
LABOR RELATIONS—14

LAW

Intent to Award—29-30

PARKS & RECREATION—1, 4, 7, 8, 9, 10, 14, 17, 28

Awards—11, 14, 17, 18-27

POLICE—2, 3, 23, 30

Awards—9

SANITATION—1, 8, 10, 29 Intent to Award—10-16 SCHOOL CONSTRUCTION AUTHORITY—1-2, 3-11, 15-

SMALL BUSINESS SERVICES—23-29 TRANSPORTATION—17, 23, 29 TRIBOROUGH BRIDGE & TUNNEL AUTHORITY—1,

AGENCY PUBLIC HEARINGS ON CONTRACT AWARDS

CRIMINAL JUSTICE COORDINATOR—29
CULTURAL AFFAIRS—25
DESIGN & CONSTRUCTION—4
EMERGENCY MANAGEMENT—4
HEALTH & MENTAL HYGIENE—11, 25
HOMELESS SERVICES—3, 25, 29
HUMAN RESOURCES ADMINISTRATION—3, 25
LAW—30
MANAGEMENT & BUDGET—4
SMALL BUSINESS SERVICES—11
TRANSPORTATION—11, 14

AGENCY RULES

BUILDINGS

Notice of Opportunity to Comment on Proposed Amendments to Rule Relating to Special Inspectors and Special Inspection

Notice of Adoption of Rule (the Addition of Chapter 9000 and New Section 9000-01 Regarding Adult Establishments)—9 Notice of Opportunity to Comment on Proposed Amendment

Notice of Opportunity to Comment on Proposed Amendment to Rule 101-03 Relating to Fees—10

Notice of Adoption of Rules, Regarding Construction
Documents Approval Requirements for Compliance with the New York City Energy Code—24

CONSUMER AFFAIRS

Notice of Public Hearing and Opportunity to Comment on Proposed Rules Regarding Signs Required to be Posted about Tenant Screening Reports—17

ENVIRONMENTAL CONTROL BOARD

Notice of Promulgation of Rule. Regarding Buildings Penalty

Notice of Promulgation of Rule, Regarding Buildings Penalty Schedule II—8, 9

Notice of Opportunity to Comment on Proposed Rule Regarding Penalties Schedule for Violation of Law and Rules Governing the Fulton Fish Market and other Public Markets—9

HEALTH & MENTAL HYGIENE

Notice of Intention to Repeal and Recodifying Chapter 23 of Title 24 of the Rules of the City of New York—15 Notice of Adoption of Amendments to Article 81 of the New York City Health Code—21 Notice of Intention to Repeal Article 111 and 117 of the New

York City Health Code—21 Notice of Intention to Amend Article 151 of the New York City Health Code—21

Notice of Intention to Repeal Article 155 of the New York

City Health Code—21 Notice of Adoption of Amendments to Article 11 of the New

York City Health Code—21

HOUSING PRESERVATION & DEVELOPMENT
Notice of Promulgation of Rules Pertaining to Certifications

of No Harassment—4 Notice of Opportunity to Comment on Rules Pertaining to Electronic Submission of Certifications of Corrections—10 Notice of Promulgation of Amendments to Rules Pertaining to Removal of Violations Issued Pursuant to the Housing Maintenance Code—28

MAYOR'S OFFICE OF FILM, THEATRE & BROADCASTING

Notice of Adoption of Rule Relating to Permits Issued by the Mayor's Office Film, Theatre & Broadcasting—11

Mayor's Office Film, Theatre & Broadcasting—11
PARKS & RECREATION
Notice of Adoption Revision of Parks Department Rules

Relating to Vending—18
Notice of Opportunity to Comment on Proposed Rules and Regulations, Regarding the Addition of a New Chapter 5
(Rules Governing Tree Replacement)—25
PROCUREMENT POLICY BOARD

Notice of Adoption of Final Rule, Amendment to Chapter 4 Completion of Contracts Following Default or Termination for Cause of Construction and Construction-Related Service Contracts-1

Notice of Adoption of Final Rule (Amendment to Chapter 2 Vendor Responsibility and Appeal of Determination of Non-Responsibility and Chapter 3 Competitive Sealed Bidding, Competitive Sealed Proposals)—1 **SANITATION**

Proposed Rules Governing the Removal and Disposal of

Derelict Bicycles—18
Proposed Rules Governing the Removal and Disposal of Derelict Bicycles (Amended Notice)—24
TAXI & LIMOUSINE COMMISSION
Proposes Amended Rules Establishing Definitions for the TLC's New Rule Book, Chapter 1—1
Proposed Amended Rules Coverning Contain Aspects of the Proposes Amended Rules Governing Certain Aspects of the

TLĈ, Chapter 2—1 Proposes Amended Rules for Dispatch Service for Persons in

Wheelchairs, Chapter 3—1 Proposes Amended Rules Governing Taxicab Drivers, Chapter 4—2

Proposes Amended Rules Governing Drivers For-Hire

Vehicles, Chapter 5—2 Proposes Amended Rules Governing Drivers of Paratransit

Vehicles, Chapter 6—2 Proposes Amended Rules Governing Commuter Van Drivers, Chapter 7—2

Proposes Amended Rules Governing Medallion Taxicab Service, Chapter 8—2 Proposes Amended Rules Governing For-Hire Vehicles,

Proposes Amended Rules Governing Paratransit Vehicles and Service, Chapter 10

Proposes Amended Rules Governing Commuter Van Owners and Services, Chapter 11 Proposes Amended Rules Governing Taxicab Brokers,

Proposes Amended Rules Governing Taxicab Agents, Chapter

Proposes Amended Rules Governing the Taximeter Business,

Chapter 14—4 Proposes Amended Rules Governing the Sale of Taxicab

Medallions, Chapter 15-4

Proposes Amended Rules Governing Taxicab Vehicles and the "Hack-Up" of Taxicabs, Chapter 17—4 Proposes Amended Rules Governing TLC Adjudications,

Chapter 18—4

Proposes Amended Rules Governing Representatives
Appearing Before the TLC, Chapter 19—4
Proposes Amended Rules Governing Promulgation of New
Rule Books, Chapter 20—4

Notice of Revised Public Hearing Date for Proposed Rules, Providing for a Passenger Bill of Rights for Commuter Van—9 Notice of Revised Public Hearing Date for Proposed Rules,

Governing Various Vehicle Transfer Fees—9 Notice of Revised Public Hearing Date for Proposed Rules, to Implement New State Law Workers' Compensation

Provisions for Livery Drivers—9
TRANSPORTATION

Notice of Adoption of the Rule on Parking Payment via Electronic Device

SPECIAL MATERIALS

CITY RECORD

 $\begin{array}{c} {\rm May\ Monthly\ Index-30} \\ {\bf CITY\ PLANNING-4,\ 11,\ 14,\ 16} \\ {\bf CITY\ PLANNING\ COMMISSION-1} \end{array}$

CITYWIDE ADMINISTRATIVE SERVICES

Fuel Oil Price No. 6477—4 Fuel Oil Price No. 6478—4 Fuel Oil Price No. 6479—4 Fuel Oil Price No. 6480-4 Fuel Oil Price No. 6481-11 Fuel Oil Price No. 6482-11 Fuel Oil Price No. 6483-11 Fuel Oil Price No. 6484—11 Fuel Oil Price No. 6485-18 Fuel Oil Price No. 6486-18 Fuel Oil Price No. 6487-18 Fuel Oil Price No. 6488-18 Fuel Oil Price No. 6489-25 Fuel Oil Price No. 6490-25 Fuel Oil Price No. 6491-25 Fuel Oil Price No. 6492-25

COMPTROLLER—1-16, 22-30

Prevailing Wage July 1, 2010 through June 30,

HOUSING PRESERVATION & DEVELOPMENT -10-18 LABOR RELATIONS

Executed Contract: 2008-2009 Board of Elections Agreement—15

Executed Contract: 2009-2011 Agreement, Assistant Buyer, et al-29

MAYOR, OFFICE OF THE —14-18

MAYOR'S OFFICE OF CONTRACT SERVICES—18 POLICE

> Actuarial Valuation of the New York City Police Pension Fund—11

${\bf TRANSPORTATION} \!\!-\!\! 1\text{-}7$

LATE NOTICES

HEARINGS & MEETINGS

City Council—9 Community Boards—1, 14 Emergency Management—10 Homeless Services—3, 11 Parks & Recreation—25 Standards & Appeals—11 Transportation—18

PROCUREMENT

Health & Hospitals Corporation—4 Housing Authority—7 Parks & Recreation—7, 9, 14, 18 Sanitation—10 School Construction Authority—7

AGENCY PUBLIC HEARINGS ON CONTRACT AWARDS

Criminal Justice Coordinator—29 Emergency Management—4 Health & Mental Hygiene—11 Homeless Services—3, 29 Human Resources Administration—3 Management & Budget—4

AGENCY RULES

Mayor's Office of Film, Theatre & Broadcasting-11

TITLE

SUPPLEMENT TO THE CITY RECORD

City Council

ROMNEY

ROSARIO

ROSARIO

ROSARIO

ROSE MEYER

ROSA

RONDOGIANNIS

NORMA

BELEN

ELBA

IDA

KELLY AN

MARYANNE

50910

50910

06217

50910

06219

D 50910

NICHOLAS L 06790

Stated Meeting of Wednesday, March 3, 2010—3

• iy30

COMPTROLLER

■ NOTICE

NOTICE OF ADVANCE PAYMENT OF AWARDS PURSUANT TO THE STATUTES IN SUCH cases made and provided, notice is hereby given that the Comptroller of the City of New York, will be ready to pay, at 1 Centre St., Rm. 629, New York, NY 10007 on August 6, 2010, to the person or persons legally entitled an amount as certified to the Comptroller by the Corporation Counsel on damage parcels,

Damage Parcel No.	Block	Lot
37 & 38	15960	P/O 39
66	15965	P/O 115
67	15965	P/O 114
69	15965	P/O 111
71	15965	P/O 109
75	15965	P/O 104
79	15965	P/O 99
80	15965	P/O 98

Acquired in the proceeding, entitled: Beach 43,44,& 45 and Conch Drive, et. al. subject to any liens and encumbrances of record on such property. The amount advanced shall cease to bear interest on the specified date above.

> John C. Liu Comptroller

jy23-a6

NOTICE OF ADVANCE PAYMENT OF AWARDS PURSUANT TO THE STATUTES IN SUCH cases made and provided, notice is hereby given that the Comptroller of the City of New York, will be ready to pay, at 1 Centre St., Rm. 629, New York, NY 10007 on August 2, 2010, to the person or persons legally entitled an amount as certified to the Comptroller by the Corporation Counsel on damage parcels, as follows:

<u>Block</u>	$\underline{\mathbf{Lot}}$
15966	P/O 64
15966	P/O 63
15966	P/O 62
15966	P/O 59
15966	P/O 58
15966	P/O 56
15962	P/O 46
15962	P/O 45
	15966 15966 15966 15966 15966 15962

Acquired in the proceeding, entitled: Beach 43,44,&45 and Conch Drive, et.al. subject to any liens and encumbrances of record on such property. The amount advanced shall cease to bear interest on the specified date above.

> John C. Liu Comptroller

jy19-a2

ROBERTA

06217

NOTICE OF ADVANCE PAYMENT OF AWARDS PURSUANT TO THE STATUTES IN SUCH cases made and provided, notice is hereby given that the Comptroller of the City of New York, will be ready to pay, at 1 Centre St., Rm. 629, New York, NY 10007 on August 9, 2010, to the person or persons legally entitled an amount as certified to the Comptroller by the Corporation Counsel on damage parcels, as follows:

06/29/10

06/29/10

06/29/10

06/29/10

06/29/10

06/29/10

06/20/10

YES

YES

YES

YES

YES

YES

YES

ROSEN

ROSEN

Damage Parcel No.	Block	Lot
89	15965	P/O 87
90	15965	P/O 86
118	15965`	P/O 40
149	15967	P/O 18
150	15967	P/O 14
160&161	15968	P/O 108
168	15968	P/O 101

Acquired in the proceeding, entitled: Beach 43,44, & 45 and Conch Drive, et. al. subject to any liens and encumbrances of record on such property. The amount advanced shall cease to bear interest on the specified date above.

> John C. Liu Comptroller

jy26-a9

NOTICE OF ADVANCE PAYMENT OF AWARDS PURSUANT TO THE STATUTES IN SUCH cases made and provided, notice is hereby given that the Comptroller of the City of New York, will be ready to pay, at 1 Centre St., Rm. 629, New York, NY 10007 on August 10, 2010, to the person or persons legally entitled an amount as certified to the Comptroller by the Corporation Counsel on damage parcels,

<u>Damage Parcel No.</u>	<u>Block</u>	<u>Lot</u>
177	15968	P/O 89
180	15968	P/O 86
181	15968	P/O 85
184	15968	P/O 82
189	15968	P/O 75
190	15968	P/O 73
223	15966	P/O 1

Acquired in the proceeding, entitled: Beach 43,44, & 45 and Conch Drive, et. al. subject to any liens and encumbrances of record on such property. The amount advanced shall cease to bear interest on the specified date above.

> John C. Liu Comptroller

jv27-a10

NOTICE OF ADVANCE PAYMENT OF AWARDS PURSUANT TO THE STATUTES IN SUCH cases made and provided, notice is hereby given that the Comptroller of the City of New York, will be ready to pay, at 1 Centre St., Rm. 629, New York, NY 10007 on August 13, 2010, to the person or persons legally entitled an amount as certified to the Comptroller by the Corporation Counsel on damage parcels, as follows:

Damage Parcel No.	Block	$\underline{\mathbf{Lot}}$
257	15963	P/O 46
266	15963	P/O 37
282	15962	P/O 5
316	15962	P/O 49

Acquired in the proceeding, entitled: Beach 43,44, & 45 and Conch Drive, et. al. subject to any liens and encumbrances of record on such property. The amount advanced shall cease to bear interest on the specified date above.

> John C. Liu Comptroller

> > APPOINTED

APPOINTED

\$53.3900

\$50.9500

☞ jy30-a13

06/29/10

06/29/10

YES

CHANGES IN PERSONNEL

DEPARTMENT OF EDUCATION ADMIN FOR PERIOD ENDING 07/09/10

NAME		NUM	SALARY	ACTION	PROV	EFF DATE
RIMASSA	SONG HUI	06217	\$53.9000	APPOINTED	YES	06/29/10
RIMPELL	RALPH	50910	\$50.3800	APPOINTED	YES	06/29/10
RINALDI	NICOLE R	06218	\$47.2800	APPOINTED	YES	06/29/10
RIORDAN	DIANA	50910	\$48.9300	APPOINTED	YES	06/29/10
RIORDAN	ROSALEEN	06217	\$55.9200	APPOINTED	YES	06/29/10
RIOS	LORENA	06219	\$54.9400	APPOINTED	YES	06/29/10
RITTER	JULIA C	50910	\$48.7800	APPOINTED	YES	06/29/10
RITTERBUSCH	SHANNON	06217	\$56.8700	APPOINTED	YES	06/29/10
RIVERA	ARLENE	50910	\$48.8500	APPOINTED	YES	06/29/10
RIVERA	CARMEN	50910	\$51.7000	APPOINTED	YES	06/29/10
RIVERA	JUVY	06219	\$53.9000	APPOINTED	YES	06/29/10
RIVERA	ROSA C	50910	\$51.1300	APPOINTED	YES	06/29/10
RIVERA SUAREZ	EMILY	50910	\$45.9400	APPOINTED	YES	06/29/10
RIVERS	MAMICHEL A	06219	\$53.9000	APPOINTED	YES	06/29/10
RIVIERE	RUTH V	50910	\$50.6800	APPOINTED	YES	06/29/10
RIWKIN	HANNA	06217	\$53.3300	APPOINTED	YES	06/29/10
RIZZO	LORETTA	06217	\$53.3300	APPOINTED	YES	06/29/10
ROBBINS	JANICE J	50910	\$49.7100	APPOINTED	YES	06/29/10
ROBERTO	TODD	06219	\$55.1800	APPOINTED	YES	06/29/10
ROBERTS	KASSANDR	06217	\$50.9900	APPOINTED	YES	06/29/10
ROBERTS	MADELINE	06217	\$53.9000	APPOINTED	YES	06/29/10
ROBERTSON	SUSAN	06216	\$50.9900	APPOINTED	YES	06/29/10
ROBINSON	MARLENE	50910	\$51.9800	APPOINTED	YES	06/29/10
ROBINSON	RIVKA	06219	\$55.9300	APPOINTED	YES	06/29/10
ROCAMORA	HONORATA	06217	\$55.8300	APPOINTED	YES	06/29/10
RODAS	CLAUDIA	06219	\$55.8300	APPOINTED	YES	06/29/10
RODRIGUES	ROBERTA B	06219	\$50.0700	RESIGNED	YES	05/30/10
RODRIGUES	ROBERTA B		\$50.0700	APPOINTED	YES	06/29/10
RODRIGUES	SONIA	06217	\$52.8700	APPOINTED	YES	06/29/10
RODRIGUEZ RODRIGUEZ	CECILIA CLARA	50910 06217	\$48.9300 \$55.6300	APPOINTED APPOINTED	YES YES	06/29/10 06/29/10
RODRIGUEZ	SANDRA	06217	\$47.2800	APPOINTED	YES	06/29/10
ROFFE	ANNE	06217	\$52.8700	APPOINTED	YES	06/29/10
ROHR	JESSICA	06216	\$47.2800	APPOINTED	YES	06/29/10
ROHRS	NADIA	06216	\$48.4000	APPOINTED	YES	06/29/10
ROMAN	CHANTEL C	50910	\$44.7400	APPOINTED	YES	06/29/10
ROMAN	EDWARD	06216	\$49.5100	APPOINTED	YES	06/29/10
ROMAN	STEFANIE	06217	\$53.9100	APPOINTED	YES	06/29/10
ROMANOWICZ	ELZBIETA	06219	\$55.9200	APPOINTED	YES	06/29/10
ROMERO	LENISE N		\$50.0700	APPOINTED	YES	06/29/10
ROMNEY	ILENE	50910	\$53.2500	APPOINTED	YES	06/29/10

\$51.6700

\$54.7700

\$52.8700

\$46.3700

\$46.9600

\$54.9400

\$65000.0000

APPOINTED

APPOINTED

APPOINTED

APPOINTED

APPOINTED

APPOINTED

APPOINTED

	ROSENFELD	KAREN		06217	\$53.9100	APPOINTED	YES	06/29/10
	ROSS SPILLER	PATRICIA		50910	\$47.7800	APPOINTED	YES	06/29/10
-	ROSTON	KAREN	L	06217	\$56.8700	APPOINTED	YES	06/29/10
	ROTH	CYRELLE	_	06217	\$55.9200	APPOINTED	YES	06/29/10
	ROTH	DANIEL		06219	\$52.2200	APPOINTED	YES	06/29/10
	ROTLANDER	BELLA		06217	\$53.9100	APPOINTED	YES	06/29/10
	ROUSSEAU	HOLLY	A	06217	\$55.8300	APPOINTED	YES	06/29/10
	ROZOVSKAYA	LIANA		06219	\$54.9400	APPOINTED	YES	06/29/10
	RUBEN	LAURA		06217	\$56.8700	APPOINTED	YES	06/29/10
	RUGGIERO	MEREDITH	L	06216	\$47.2800	APPOINTED	YES	06/29/10
	RUIZ	CATHERIN		06219	\$53.9000	APPOINTED	YES	06/29/10
	RUIZ DICK	THORA		06216	\$50.0500	APPOINTED	YES	06/29/10
	RULE	RUTH	G	50910	\$52.7800	APPOINTED	YES	06/29/10
	RUMANOV	EUGENIA		06219	\$53.9000	APPOINTED	YES	06/29/10
	RUMORE	VIRGINIA		50910	\$56.9900	APPOINTED	YES	06/29/10
	RUSHING	AVA	J	50910	\$48.4400	APPOINTED	YES	06/29/10
	RUTLAND	HIAWATHA		56057	\$32237.0000	RESIGNED	YES	06/18/10
	RYAN	JENNIFER	E	06217	\$53.9000	APPOINTED	YES	06/29/10
	RYAN	NORA		50910	\$52.5200	APPOINTED	YES	06/29/10
	RYDER	CAROL		06217	\$55.2300	APPOINTED	YES	06/29/10
	SABBAHI	NABIL		06219	\$55.2300	APPOINTED	YES	06/29/10
	SABELLICO	LINDA		06219	\$55.8300	APPOINTED	YES	06/29/10
	SABELLINA	MARI KAR	77	06219	\$53.9000	APPOINTED	YES	06/29/10
	SABIDO	JONELLE	•	06219	\$55.9200	APPOINTED	YES	06/29/10
	SABIN	RENETTE		50910	\$50.0800	APPOINTED	YES	06/29/10
	SABINI	ROBYN		06219	\$52.8700	APPOINTED	YES	06/29/10
	SAFFREN	SHOSHANA		06219	\$52.2200	APPOINTED	YES	06/29/10
	SAFORI	STELLA		50910	\$51.1300	APPOINTED	YES	06/29/10
	SAIE	SOMAIA	A	06219	\$53.9000	APPOINTED	YES	06/29/10
	SALAKO	OLUWAKEM		06219	\$54.1900	APPOINTED	YES	06/29/10
	SALAM	DOMINIQU		06217	\$55.8300	APPOINTED	YES	06/29/10
	SALAZAR	CRISTINA		50910	\$50.8700	APPOINTED	YES	06/29/10
	SALCEDO	NEIDALUZ		06219	\$55.9200	APPOINTED	YES	06/29/10
	SALEM	ABEER		06219	\$54.1900	APPOINTED	YES	06/29/10
	SALGADO	YOLANDA		06217	\$51.9900	APPOINTED	YES	06/29/10
	SALKIN	WILROCHE		06219	\$52.8700	APPOINTED	YES	06/29/10
	SALMAN	JILL		06217	\$55.9300	APPOINTED	YES	06/29/10
	SALO	VIRGINIA		50910	\$46.6200	APPOINTED	YES	06/29/10
	SALVANTE MARTIN			06217	\$51.2400	APPOINTED	YES	06/29/10
	SALWEN	DEBORAH		06217	\$55.8300	APPOINTED	YES	06/29/10
	SALZBERG	DAVID		06219	\$56.8700	APPOINTED	YES	06/29/10
	SAMALEA	RENEN	в	06218	\$47.3600	APPOINTED	YES	06/29/10
	SAMUEL	ANU	_	06217	\$52.2200	APPOINTED	YES	06/29/10
	SAMUELS	SHERRYE		50910	\$49.4500	APPOINTED	YES	06/29/10
	SAMUELS TURNER	MERYL	L	06217	\$56.8700	APPOINTED	YES	06/29/10
	SAN JOSE	LEAH		06219	\$55.9200	APPOINTED	YES	06/29/10
	SANDLER	SVETLANA		06219	\$53.9100	APPOINTED	YES	06/29/10
	SANMOGAN	DEBRA	L	06217	\$52.3500	APPOINTED	YES	06/29/10
	SANTA	KATHRYN		06219	\$51.2400	APPOINTED	YES	06/29/10
	SANTA ANA	JOSEPHIN	A	06217	\$53.9000	APPOINTED	YES	06/29/10
	SANTIAGO	EDWIN		06219	\$54.9400	APPOINTED	YES	06/29/10
	SANTIAGO	HOLLY	P	06219	\$51.1800	APPOINTED	YES	06/29/10
	SANTIKUL	JESSICA		06219	\$55.9200	APPOINTED	YES	06/29/10
	SANTINI	ANNA		50910	\$46.2800	APPOINTED	YES	06/29/10
	SANTOS	ALECIA		06219	\$54.6400	APPOINTED	YES	06/29/10
		-		-		•		, -,

☞ jy30

READER'S GUIDE

The City Record (CR) is, published each business day and includes notices of proposed New York City procurement actions, contract awards, and other procurement-related information. Solicitation notices for most procurements valued at or above \$100,000 for information technology and for construction and construction related services, above \$50,000 for other services, and above \$25,000 for other goods are published for at least one day. Other types of procurements, such as sole source, require notice in the City Record for five consecutive days. Unless otherwise specified, the agencies and offices listed are open for business Mondays thru Fridays from 9:00 A.M. to 5:00 P.M. except legal holidays.

NOTICE TO ALL NEW YORK CITY CONTRACTORS

The New York State Constitution ensures that all laborers. workers or mechanics employed by a contractor or subcontractor doing public work are to be paid the same wage rate that prevails in the trade where the public work is being done. Additionally, New York State Labor Law §§ 220 and 230 provide that a contractor or subcontractor doing public work in construction or building service must pay its employees no less than the prevailing wage. Section 6-109 (the Living Wage Law) of the New York City Administrative Code also provides for a "living wage", as well as prevailing wage, to be paid to workers employed by City contractors in certain occupations. The Comptroller of the City of New York is mandated to enforce prevailing wage. Contact the NYC Comptrollers Office at www.comptroller.nyc.gov, click on Labor Law Schedules to view rates.

New York City's "Burma Law" (Local Law No. 33 of 1997) No Longer to be Enforced. In light of the United States Supreme Court's decision in **Crosby v. National Foreign Trade Council**, 530 U.S. 363 (2000), the City has determined that New York City's Local Law No. 33 of 1997 (codified in Administrative Code Section 6-115 and Charter Section 1524), which restricts City business with banks and companies doing business in Burma, is unconstitutional. This is to advise, therefore, that the language relating to Burma contained in existing New York City contracts may not be enforced

CONSTRUCTION/CONSTRUCTION SERVICES OR CONSTRUCTION RELATED SERVICES

The City of New York is committed to achieving excellence in the design and construction of its capital program, and building on the tradition of innovation in architecture and engineering that has contributed to the City's prestige as a global destination.

VENDOR ENROLLMENT APPLICATION

New York City procures approximately \$7 billion worth of goods, services, construction and construction-related services every year. The NYC Procurement Policy Board Rules require that agencies primarily solicit from established mailing lists called bidder/proposer lists. To register for these lists--free of charge-, prospective suppliers should fill out and submit the NYC-FMS Vendor Enrollment application.

- Online at http://nyc.gov/selltonyc
- To request a hardcopy application, call the Vendor Enrollment Center at (212) 857-1680.

Attention Existing Suppliers:

Even if you already do business with NYC agencies, be sure to fill out an application. We are switching over to citywide, centralized Bidders Lists instead of the agency-specific lists previously used to issue notices about upcoming contract opportunities. To continue receiving notices of New York City contract opportunities, you must fill out and submit a NYC-FMS Vendor Enrollment application.

If you are uncertain whether you have already submitted an application, call us at (212) 857-1680.

SELLING TO GOVERNMENT TRAINING WORKSHOP

New and experienced vendors are encouraged to register for a free training course on how to do business with New York City. "Selling to Government" workshops are conducted by the Department of Small Business Services, 110 William Street, New York, NY 10038. Morning and afternoon sessions are convened on the first Tuesday of each month. For more information, and to register, call (212) 618-8845.

PRE-QUALIFIED LIST

New York City procurement policy permits agencies to develop and solicit from pre-qualified lists of vendors, under prescribed circumstance. When it is decided by an agency to develop a pre-qualified list, criteria for pre-qualification must be clearly explained in the solicitation and notice of the opportunity to pre-qualify for that solicitation must be published in at least five issues of the $\it CR$.

Information and qualification questionnaires for inclusion on such list may be obtained directly from the Agency Chief Contracting Officer at each agency, (see Vendor Information Manual). A completed qualification Questionnaire may be submitted to the Chief Contracting Officer at any time, unless otherwise indicated and action (approval or denial) shall be taken by the agency within 90 days from the date of submission. Any denial or revocation of pre-qualified status can be appealed to the Office of Administrative Trials and Hearings, (OATH), Section 3-11 of the Procurement Policy Board Rules describes the criteria for the general use of pre-qualified lists.

NON-MAYORAL ENTITIES

The following agencies are not subject to Procurement Policy Board rules and do not follow all of the above procedures: City University, Department of Education, Metropolitan Transportation Authority, Health & Hospitals Corporation, Housing Authority. Suppliers interested in applying for inclusion on bidders list should contact these entities directly (see Vendor Information Manual) at the addresses given.

PUBLIC ACCESS CENTER

The Public Access Center is available to suppliers and the public as a central source for supplier-related information through on-line computer access. The Center is located at 253 Broadway, 9th floor, in lower Manhattan, and is open Monday through Friday from 10:00 A.M to 3:00 P.M. For information, contact the Mayor's Office of Contract Services at (212) 788-0010.

ATTENTION: NEW YORK CITY MINORITY AND WOMEN OWNED BUSINESS ENTERPRISES

Join the growing number of Minority and Women Owned Business Enterprises (M/WBEs) that are competing for New York City's business. In order to become certified for the program, your company must substantiate that it: (1) is at least fifty-one percent (51%) owned, operated and controlled by a minority or woman and (2) is either located in New York City or has a significant tie to New York City's business community. To obtain a copy of the certification application and to learn more about the program, contact the New York City Department of Small Business Services, 110 William Street, 2nd Floor, New York, New York 10038 (212) 513-6311.

PROMPT PAYMENT

It is the policy of the City of New York to pay its bills promptly. The Procurement Policy Board Rules generally require that the City pay its bills within 30 days after the receipt of a proper invoice. The City now pays interest on all late invoices. The grace period that formerly existed was eliminated on July 1, 2000. However, there are certain types of payments that are not eligible for interest. These are listed in Section 4-06 of the Procurement Policy Board Rules. The Comptroller and OMB determine the interest rate on late payments twice a year, in January and in July.

PROCUREMENT POLICY BOARD RULES

The Rules may also be accessed on the City Website, $\label{eq:http://nyc.gov/selltonyc} http://nyc.gov/selltonyc$

COMMON ABBREVIATIONS USED IN THE CR

The CR contains many abbreviations. Listed below are simple explanations of some of the most common ones appearing in the CR:

appearing in the CR:
AB Acceptable Brands List
ACAccelerated Procurement
AMTAmount of Contract
BLBidders List
CSBCompetitive Sealed Bidding
(including multi-step)
CB/PQCB from Pre-qualified Vendor List
CPCompetitive Sealed Proposal
(including multi-step)
CP/PQCP from Pre-qualified Vendor List

CRThe City Record newspaper
DADate bid/proposal documents available
DUEBid/Proposal due date; bid opening date
EMEmergency Procurement

IGIntergovernmental Purchasing
LBE.....Locally Based Business Enterprise
M/WBEMinority/Women's Business Enterprise

NA......Negotiated Acquisition
NOTICE....Date Intent to Negotiate Notice was published in CR
OLB......Award to Other Than Lowest Responsible &

Responsive Bidder/Proposer
PIN......Procurement Identification Number

PPBProcurement Policy Board PQPre-qualified Vendors List

RS.....Source required by state/federal law or grant SCE....Service Contract Short-Term Extension

DPDemonstration Project SS.....Sole Source Procurement

 ${\bf ST/FED.....Subject\ to\ State\ \&/or\ Federal\ requirements}$

KEY TO METHODS OF SOURCE SELECTION

The Procurement Policy Board (PPB) of the City of New York has by rule defined the appropriate methods of source selection for City procurement and reasons justifying their use. The CR procurement notices of many agencies include an abbreviated reference to the source selection method utilized. The following is a list of those methods and the abbreviations used:

${\bf CSB}.....{\bf Competitive~Sealed~Bidding}$

(including multi-step)

Special Case Solicitations/Summary of Circumstances:

CPCompetitive Sealed Proposal (including multi-step)

CP/1Specifications not sufficiently definite
CP/2Judgement required in best interest of City
CP/3Testing required to evaluate
CB/PQ/4

${\rm CP/PQ/4} \dots \textbf{CB or CP from Pre-qualified Vendor List/}$

Advance qualification screening needed DP......Demonstration Project

SS.....Sole Source Procurement/only one source
RS....Procurement from a Required Source/ST/FED
NA.....Negotiated Acquisition

For ongoing construction project only: NA/8......Compelling programmatic needs

NA/9.........New contractor needed for changed/additional work

NA/10......Change in scope, essential to solicit one or limited number of contractors

NA/11.....Immediate successor contractor required due to termination/default

For Legal services only:

NA/12......Specialized legal devices needed; CP not advantageous

WASolicitation Based on Waiver/Summary of
Circumstances (Client Services/BSB or CP
only)

WA1Prevent loss of sudden outside funding

 $WA 2 Existing \ contractor \ unavailable/immediate \ need$

WA3Unsuccessful efforts to contract/need continues

IGIntergovernmental Purchasing (award only)

IG/F.....Federal

IG/S.....State

IG/OOther

EMEmergency Procurement (award only) An unforeseen danger to:

EM/A....Life

EM/B.....Safety

EM/C.....Property

EM/D.....A necessary service

ACAccelerated Procurement/markets with significant short-term price fluctuations

SCE.....Service Contract Extension/insufficient time; necessary service; fair price

 $Award\ to\ Other\ Than\ Lowest\ Responsible\ \&\ Responsive$ $Bidder\ or\ Proposer/Reason\ (award\ only)$

OLB/a.....anti-apartheid preference

OLB/b.....local vendor preference

OLB/c.....recycled preference OLB/d......other: (specify)

HOW TO READ CR PROCUREMENT NOTICES

Procurement Notices in the CR are arranged by alphabetically listed Agencies, and within Agency, by Division if any. The notices for each Agency (or Division) are further divided into three subsections: Solicitations, Awards; and Lists & Miscellaneous notices. Each of these subsections separately lists notices pertaining to Goods, Services, or Construction.

Notices of Public Hearings on Contract Awards appear at the end of the Procurement Section. At the end of each Agency (or Division) listing is a paragraph giving the specific address to contact to secure, examine and/or to submit bid or proposal documents, forms, plans, specifications, and other information, as well as where bids will be publicly opened and read. This address should be used for the purpose specified UNLESS a different one is given in the individual notice. In that event, the directions in the individual notice should be followed. The following is a SAMPLE notice and an explanation of the notice format used by the CR.

SAMPLE NOTICE:

POLICE

DEPARTMENT OF YOUTH SERVICES

■ SOLICITATIONS

 $Services\ (Other\ Than\ Human\ Services)$

BUS SERVICES FOR CITY YOUTH PROGRAM – Competitive Sealed Bids – PIN# 056020000293 – DUE 04-21-03 AT 11:00 A.M.

Use the following address unless otherwise specified in notice, to secure, examine or submit bid/proposal documents, vendor pre-qualification and other forms; specifications/blueprints; other information; and for opening and reading of bids at date and time specified above.

NYPD, Contract Administration Unit, 51 Chambers Street, Room 310, New

York, NY 10007. Manuel Cruz (646) 610-5225.

☞ m27-30

ITEM

DEPARTMENT OF YOUTH SERVICES

SOLICITATIONS

POLICE DEPARTMENT

 $Services\ (Other\ Than\ Human\ Services)$

BUS SERVICES FOR CITY YOUTH PROGRAM CSB PIN # 056020000293 DUE 04-21-03 AT 11:00 am

Use the following address unless otherwise specified in notice, to secure, examine-submit bid/proposal documents; etc.

EXPLANATION

Name of contracting division

Type of Procurement action

Category of procurement

Short Title

Method of source selection Procurement identification number Bid submission due 4-21-03 by 11:00 am; bid opening date/time is the same.

Paragraph at the end of Agency Division listing giving contact information, or submit bid/information or and Agency Contact address

NYPD, Contract Administration Unit 51 Chambers Street, Room 310 New York, NY 10007. Manuel Cruz (646) 610-5225.

Indicates New Ad

Date that notice appears in City Record

NUMBERED NOTES

m27-30

Numbered Notes are Footnotes. If a Numbered Note is referenced in a notice, the note so referenced must be read as part of the notice. **1.** All bid deposits must be by company certified check or money order made payable to Agency or Company.