


THE CITY RECOR

Official Journal of The City of New York



VOLUME CXXXVI NUMBER 215

MONDAY, NOVEMBER 9, 2009

| | ICE | |
|--|-----|--|
| | | |
| | | |

| TABLE OF CONTENTS | | | |
|--|--|--|--|
| PUBLIC HEARINGS & MEETINGS | | | |
| Board Meetings | | | |
| Aging | | | |
| City Council | | | |
| City Planning Commission | | | |
| Community Boards | | | |
| Board of Correction | | | |
| Design and Construction | | | |
| Board of Education Retirement System .4062 | | | |
| Employees' Retirement System | | | |
| Franchise and Concession Review | | | |
| Committee | | | |

| Housing Authority |
|--|
| $Landmarks\ Preservation\ Commission\4062$ |
| Loft Board |
| Transportation |
| PROPERTY DISPOSITION |
| Citywide Administrative Services \dots .4063 |
| Division of Municipal Supply Services 4063 |
| Sale by Sealed Bid |
| Police |
| PROCUREMENT |
| Citywide Administrative Services4063 |
| Division of Municipal Supply Services 4063 |
| Vendor Lists |
| Consumer Affairs |
| |

| Design and Construction | | | |
|--|--|--|--|
| Contract Section | | | |
| Health and Hospitals Corporation 4064 | | | |
| Materials Management | | | |
| Homeless Services | | | |
| Office of Contracts and Procurement 4064 | | | |
| Housing Authority | | | |
| Juvenile Justice | | | |
| Parks and Recreation | | | |
| Contract Administration | | | |
| Contracts | | | |
| AGENCY PUBLIC HEARINGS | | | |
| Citywide Administrative Services 4065 | | | |

| Correction |
|---|
| Finance |
| Housing Preservation and Development 4065 |
| Human Resources Administration 4065 |
| Parks and Recreation |
| SPECIAL MATERIALS |
| Citywide Administrative Services4065 |
| City Planning |
| Comptroller |
| Housing Preservation and Development 4067 |
| Changes in Personnel |
| LATE NOTICE |
| Economic Development Corporation4068 |
| |

THE CITY RECORD

MICHAEL R. BLOOMBERG, Mayor

MARTHA K. HIRST, Commissioner, Department of Citywide Administrative Services. ELI BLACHMAN, Editor of The City Record.

Published Monday through Friday, except legal holidays by the Department of Citywide Administrative Services of the City of New York under Authority of Section 1066 of the New York City Charter.

Subscription-\$500 a year; daily, \$4.00 a copy (\$5.00 by mail)

Periodicals Postage Paid at New York, N.Y. POSTMASTER: Send address changes to THE CITY RECORD, 1 Centre Street, Room 2208, New York, N.Y. 10007 - 1602

Editorial Office 1 Centre Street, Room 2208 New York N.Y. 10007-1602 Telephone (212) 669-8252

Subscription Changes/Information 1 Centre Street, Room 2208 New York N.Y. 10007-1602 Telephone (212) 669-8252

The City of New York Home Page provides Internet access via the WORLD WIDE WEB to solicitations and awards http://www.nyc.gov/cityrecord

PUBLIC HEARINGS AND MEETINGS

See Also: Procurement; Agency Rules

BOARD MEETINGS

■ NOTICE OF MEETINGS

City Planning Commission

Meets in Spector Hall, 22 Reade Street, New York, New York 10007, twice monthly on Wednesday, at 10:00 A.M., unless otherwise ordered by the Commission.

City Council

Meets by Charter twice a month in Councilman's Chamber, City Hall, Manhattan, New York 10007, at 1:30 P.M.

Contract Awards Public Hearing

Meets in Spector Hall, 22 Reade Street, Main Floor, Manhattan, weekly, on Thursday, commencing 10:00 A.M., and other days, times and location as warranted.

Design Commission

Meets in City Hall, Third Floor, Manhattan, New York 10007 on the second Monday of the month, except August. For changes in the schedule, copies of monthly agendas, or additional information, please call (212) 788-3071 or visit our web site at nyc.gov/artcommission

Department of Education

Meets in the Hall of the Board for a monthly business meeting on the Third Wednesday, of each month at 6:00 P.M. The Annual Meeting is held on the first Tuesday of July at 10:00

Board of Elections

32 Broadway, 7th floor, New York, NY 10004, on Tuesday, at 1:30 P.M. and at the call of the Commissioner **Environmental Control Board**

Meets at 66 John Street, 10th floor, conference room, New York, NY 10038 at 9:15~A.M., once a month at the call of the

Board of Health

Meets in Room 330, 125 Worth Street, Manhattan, New York 10013, at 10:00 A.M., at the call of the Chairman.

Health Insurance Board

Meets in Room 530, Municipal Building, Manhattan, New York 10007, at call of the Chairman.

Board of Higher Education

Meets at 535 East 80th Street, Manhattan, New York 10021, at 5:30 P.M., on fourth Monday in January, February, March, April, June, September, October, November and December. Annual meeting held on fourth Monday in May.

Citywide Administrative Services

Division Of Citywide Personnel Services will hold hearings as needed in Room 2203, 2 Washington Street, New York, N.Y.

Commission on Human Rights

Meets on 10th floor in the Commission's Central Office, 40 Rector Street, New York, New York 10006, on the fourth Wednesday of each month, at 8:00 A.M.

In Rem Foreclosure Release Board

Meets in Spector Hall, 22 Reade Street, Main Floor, Manhattan, Monthly on Tuesdays, commencing 10:00 A.M., and other days, times and location as warranted.

Franchise And Concession Review Committee Meets in Spector Hall, 22 Reade Street, Main Floor, Manhattan, Monthly on Wednesdays, Commencing 2:30 P.M., and other days, times and location as warranted.

Real Property Acquisition And Disposition

Meets in Spector Hall, 22 Reade Street, Main Floor, Manhattan, bi-weekly, on Wednesdays, Commencing 10:00 A.M., and other days, times and location as warranted.

Landmarks Preservation Commission

Meets in the Hearing Room, Municipal Building, 9th Floor North, 1 Centre Street in Manhattan on approximately three Tuesday's each month, commencing at 9:30 A.M. unless otherwise noticed by the Commission. For current meeting dates, times and agendas, please visit our website at www.nyc.gov/landmarks.

Employees' Retirement System

Meets in the Boardroom, 22nd Floor, 335 Adams Street,
Brooklyn, New York 11201, at 9:30 A.M., on the third
Thursday of each month, at the call of the Chairman.

Housing Authority
Board Meetings will be held every other Wednesday at 10:00
A.M. (unless otherwise noted) in the Board Room on the 12th Floor of 250 Broadway. These meetings are open to the public. Pre-registration of speakers is required. Those who wish to register must do so at least forty-five (45) minutes before the scheduled Board Meeting. Comments are limited to the items on the agenda. Speakers will be heard in the order of registration. Speaking time will be limited to three (3) minutes. The public comment period will conclude upon all speakers being heard or at the expiration of thirty (30) minutes allotted by law for public comment, whichever occurs

For Board Meeting dates and times, and/or additional information, please visit our website at nyc.gov/nycha or contact us at (212) 306-6088. Copies of the agenda can be picked up at the Office of the Secretary at 250 Broadway, 12th floor, New York, New York, no earlier than 3:00 P.M. on the Friday before the upcoming Wednesday Board Meeting. Any person requiring a reasonable accommodation in order to participate in the Board Meeting, should contact the Office of the Secretary at (212) 306-6088 no later than five (5) business days before the Board Meeting.

Parole Commission

Meets at its office, 100 Centre Street, Manhattan, New York 10013, on Thursday, at 10:30 A.M.

Board of Revision of Awards

Building, Manhattan, New York 10007, at the call of the Chairman.

Board of Standards and Appeals Meets at 40 Rector Street, 6th Floor, Hearing Room "E" on Tuesdays at 10:00 A.M. Review Sessions begin at 9:30 A.M. and are customarily held on Mondays preceding a Tuesday public hearing in the BSA conference room on the 9th Floor of 40 Rector Street. For changes in the schedule, or additonal information, please call the Application Desk at (212) 513-4670 or consult the bulletin board at the Board's Offices, at 40 Rector Street, 9th Floor.

Tax Commission

Meets in Room 936, Municipal Building, Manhattan, New York 10007, each month at the call of the President.

AGING

■ PUBLIC HEARINGS

CANCELLATION OF PUBLIC HEARING

NOTICE IS HEREBY GIVEN that a Contract Public Hearing will be held on Tuesday, November 10, 2009 in the Conference Room, 2 Lafayette Street, 4th Floor, Borough of Manhattan commencing at 9:30 A.M. on the following:

IN THE MATTER of three (3) proposed contracts between the Department for the Aging of the City of New York and the Contractors listed below, funds provided for Social Adult Day Care services. The contract term shall each be from July 1, 2009 to June 30, 2010. The contract amounts and the Community Districts in which the programs are located are identified below.

No. Contractor/Address

CABS Nursing Home Company Inc. 270 Nostrand Avenue, Brooklyn, NY 11205

PIN# 12510DISC22X Boro/CD Brooklyn, CDs 1-18

Amount \$181,525

CABS Nursing Home Company Inc. 270 Nostrand Avenue, Brooklyn, NY 11205

Boro/CD Brooklyn, CD 5,9,16,17,18 \$206,080

Jewish Community Center of Staten Island, Inc. 1466 Manor Road, S.I., NY 10314

Boro/CD Staten Island, CD 1,2,3

The proposed contracts are being funded through discretionary funds, pursuant to Section 1-02 (e) of the Procurement Policy Board Rules.

A draft copy of each of the proposed contract is available for public inspection at the office of the Department for the Aging, Contract Procurement and Support Services, 2 Lafayette St., Room 400, New York, New York 10007, on business days, from October 26, 2009 to November 10, 2009, excluding Holidays, from 10:00 A.M. to 4:00 P.M.

Anyone who wishes to speak at this public hearing should request to do so in writing. The written request must be received by the Agency within 5 business days after publication of this notice. Written requests to speak should be sent to Betty Lee, Agency Chief Contracting Officer at the Department for the Aging (DFTA), 2 Lafayette St., 4th Floor, NY, NY 10007. If DFTA receives no written request to speak within the prescribed time, DFTA reserves the right not to conduct the Public Hearing.

CANCELLATION OF PUBLIC HEARING

NOTICE IS HEREBY GIVEN that a Contract Public Hearing will be held on Tuesday, November 10, 2009 in the Conference Room, 2 Lafayette Street, 4th Floor, Borough of Manhattan commencing at 9:30 A.M. on the following:

IN THE MATTER of one (1) proposed contract between the Department for the Aging of the City of New York and the Contractor listed below, for the provision of Senior Services (e.g., education/recreation, friendly visiting, telephone reassurance and transportation) in the borough of Brooklyn. The contract term shall be from July 1, 2009 to June 30, 2010. The contract amount and the Community District in which the program is located are identified below.

No. Contractor/Address

Guardians of the Sick Inc. 5216 11th Avenue, Brooklyn, NY 11219

Boro/CD Brooklyn. CD 12

<u>Amount</u> \$250,000

The proposed contract is being funded through discretionary funds, pursuant to Section 1-02 (e) of the Procurement Policy Board Rules.

A draft copy of the proposed contract is available for public inspection at the office of the Department for the Aging, Contract Procurement and Support Services, 2 Lafayette St., Room 400, New York, New York 10007, on business days, from October 26, 2009 to November 10, 2009, excluding Holidays, from 10:00 A.M. to 4:00 P.M.

Anyone who wishes to speak at this public hearing should request to do so in writing. The written request must be received by the Agency within 5 business days after publication of this notice. Written requests to speak should be sent to Betty Lee, Agency Chief Contracting Officer at the Department for the Aging (DFTA), 2 Lafayette St., 4th Floor, NY, NY 10007. If DFTA receives no written request to speak within the prescribed time, DFTA reserves the right not to conduct the Public Hearing.

CANCELLATION OF PUBLIC HEARING

NOTICE IS HEREBY GIVEN that a Contract Public Hearing will be held on Monday, November 10, 2009 in the Conference Room, 2 Lafayette Street, 4th Floor, Borough of Manhattan commencing at 9:30 A.M. on the following:

IN THE MATTER of two (2) proposed contracts between the Department for the Aging of the City of New York and the Contractors listed below, funds provided for Elder Abuse services. The contract term shall each be from July 1, 2009 to

June 30, 2010. The contract amounts and the Community Districts in which the programs are located are identified

No. Contractor/Address

Jewish Association For Services For The Aged 132 West 31st Street- 10th Floor, New York, NY 10001

PIN# 12510DISC2E1 <u>Amount</u> \$104,510 Boro/CD Brooklyn, CD 1-6 and 8-10

Jewish Association For Services For The Aged 132 West 31st Street – 10th Floor, New York, NY 10001

PIN# 12510DISC2E2 **Amount** \$103,273 Boro/CD Brooklyn, CD 7-15 and 17

The proposed contracts are being funded through discretionary funds, pursuant to Section 1-02 (e) of the Procurement Policy Board Rules.

A draft copy of each of the proposed contract is available for public inspection at the office of the Department for the Aging, Contract Procurement and Support Services 2 Lafayette St., Room 400, New York, New York 10007, on business days, from October 26, 2009 to November 10, 2009, excluding Holidays, from 10:00 A.M. to 4:00 P.M.

Anyone who wishes to speak at this public hearing should request to do so in writing. The written request must be received by the Agency within 5 business days after publication of this notice. Written requests to speak should be sent to Betty Lee, Agency Chief Contracting Officer at the Department for the Aging (DFTA), 2 Lafayette St., 4th Floor, NY, NY 10007. If DFTA receives no written request to speak within the prescribed time, DFTA reserves the right not to conduct the Public Hearing.

CITY COUNCIL

■ PUBLIC HEARINGS

NOTICE IS HEREBY GIVEN THAT the City Council has scheduled the following public hearings on the matters indicated below:

The Subcommittee on Zoning and Franchises will hold a public hearing on the following matters in the Council Committee Room, City Hall, New York City, New York 10007, commencing at 9:30 A.M. on Thursday, November 12, 2009:

KINGSBRIDGE ARMORY
BRONX CB - 7 C 090236 MMX
Application submitted by the New York City Economic
Development Corporation, Related Retail Armory, LLC, and the Department of Parks and Recreation, pursuant to Sections 197-c and 199 of the New York City Charter, and Section 5-430 et seq. of the New York City Administrative Code, for an amendment to the City Map involving:

- the elimination, discontinuance and closing of a portion of Reservoir Avenue at its intersection with West Kingsbridge Road;
- the establishment of a Park (Barnhill Square);
- the adjustment of legal grades necessitated thereby; and
- any acquisition or disposition of real property related thereto,

in accordance with Map No. 13126, dated May 11, 2009, and signed by the Borough President. $\,$

KINGSBRIDGE ARMORY
BRONX CB - 7
C 090237 MMX
Application submitted by the New York City Economic
Development Corporation pursuant to Sections 197-c and 199
of the New York City Charter, and Section 5-430 et seq. of the
New York City Administrative Code, for an amendment to New York City Administrative Code, for an amendment to the City Map involving:

- the elimination, discontinuance and closing of a portion of West 195th Street between Reservoir Avenue and Jerome Avenue;
- the adjustment of legal grades necessitated thereby; and
- any acquisition or disposition of real property related thereto,

in accordance with Map No. 13127, dated May 11, 2009, and signed by the Borough President. $\,$

KINGSBRIDGE ARMORY BRONX CB - 7 C 090437 ZMX

Application submitted by Related Retail Armory, LLC and Application submitted by Related Retail Armory, LLC and the Economic Development Corporation pursuant to Sections 197-c and 201 of the New York City Charter for an amendment of the Zoning Map, Section No. 3c: changing from an R6 district to a C4-4 District property bounded by West 195th Street, Jerome Avenue, West Kingsbridge Road, and Reservoir Avenue, as shown in a diagram (for illustrative purposes only) dated May 18, 2009 purposes only) dated May 18, 2009.

KINGSBRIDGE ARMORY BRONX CB - 7 C 090438 PPX

Application submitted by the Department of Citywide Administrative Services (DCAS), pursuant to Section 197-c of New York City Charter, for the disposition of one city-owned property located at 29 West Kingsbridge Road (Block 3247, Lots 10 and p/o 2), pursuant to zoning.

WESTERN RAIL YARD
MANHATTAN CB - 4 C 090408 MMM
Application, submitted by the Department of City Planning pursuant to Sections 197-c and 199 of the New York City Charter, for an amendment to the City Map involving a change in grade on West 33rd Street, between Eleventh and Twelfth avenues, in accordance with Map No. C.P.C. 090408 MMM (Acc. No. 30230), dated May 18, 2009, and signed by the Director of the Department of City Planning

C 090422 HAM

WESTERN RAIL YARD
MANHATTAN CB - 4 C 09042:
Application submitted by the Department of Housing Preservation and Development (HPD):

- 1) pursuant to Article 16 of the General Municipal Law of New York State for:
 - a) the designation of property located at West 48th and West 49th streets, west of 10th Avenue (Block 1077, part of Lot 29), as an Urban Development Action Area;

- an Urban Development Action Area Project for such area; and
- 2) pursuant to Section 197-c of the New York City Charter for the disposition of such property to a developer to be selected by HPD;

to facilitate the development of a mixed-use building, tentatively known as The Westside Rail Yard/DEP Site, with residential and retail space.

WESTERN RAIL YARD

MANHATTAN CB - 4 C 09042
Application submitted by the Department of Housing
Preservation and Development (HPD): C 090423 HAM

- pursuant to Article 16 of the General Municipal Law of New York State for:
 - the designation of property located at 806 Ninth Avenue (Block 1044, part of Lot a) 3), as an Urban Development Action Area;
 - an Urban Development Action Area b) Project for such area; and
- pursuant to Section 197-c of the New York City Charter for the disposition of such property to a developer to be selected by HPD;

to facilitate the development of a mixed-use building, tentatively known as the Westside Rail Yard/MTA Site, with residential and commercial space.


WESTERN RAIL YARD

MANHATTAN CB - 4 N 090429 ZRM

Application submitted by the Department of City Planning pursuant to Section 201 of the New York City Charter, for an amendment of the Zoning Resolution of the City of New York, concerning Article IX, Chapter 6 (Special Clinton District), Community District 4, Borough of Manhattan.

Appendix A

Special Clinton District Map



C 090430 ZMM **MANHATTAN CB - 4**

Application submitted by the New York City Department of City Planning pursuant to Sections 197-c and 201 of the New York City Charter for an amendment of the Zoning Map, Section No. 8c: establishing within an existing R8 District a C1-5 District bounded by West 54th Street, a line 525 feet easterly of Ninth Avenue, a line midway between West 54th Street and West 53rd Street, and a line 100 feet easterly of Ninth Avenue, as shown on a diagram (for illustrative purposes only) dated May 18, 2009.

WESTERN RAIL YARD

MANHATTAN CB - 4 C 090433 ZMM

Application submitted by RG WRY LLC pursuant to Sections 197-c and 201 of the New York City Charter for an amendment of the Zoning Map, Section No. 8b, by changing from an M2-3 District to a C6-4 District and establishing a Special Hudson Yards District on property bounded by West 33rd Street, Eleventh Avenue, West 30th Street, and Twelfth Avenue, Borough of Manhattan Community District 4, as shown in a diagram (for illustrative purposes only) dated May 18, 2009.

WESTERN RAIL YARD

MANHATTAN CB - 4 N 090434 ZRM Application submitted by RG WRY LLC, pursuant to Section 201 of the New York City Charter, for an amendment of the Zoning Resolution of the City of New York, concerning Article IX, Chapter 3 (Special Hudson Yards District) relating to the addition of Western Rail Yard Subdistrict F and the expansion of the Special Hudson Yards District, Community District 4, Borough of Manhattan.

Matter in <u>underline</u> is new, to be added; Matter in strikeout is old, to be deleted; Matter within # # is defined in Section 12-10; * * indicates where unchanged text appears in the Zoning Resolution

Article IX - Special Purpose Districts

Chapter 3

Special Hudson Yards District

93-00 **General Purposes**

The "Special Hudson Yards District" established in this Resolution is designed to promote and protect public health, safety and general welfare. These general goals include, among others, the following specific purposes:

to provide flexibility of architectural design within (j) limits established to assure adequate access of light and air to the street, and thus to encourage more attractive and economic building forms;

<u>(k)</u> to provide a transition between the Hudson Yards District and the Hudson River to the west;

to facilitate the restoration and reuse of the #High (1) Line# elevated rail line as an accessible, public open space through special height and setback regulations; and

to promote the most desirable use of land and (m)(k)building development in accordance with the District Plan for the Hudson Yards and thus conserve the value of land and buildings and thereby protect the City's tax revenues.

93-01 Definitions

Hudson Yards Redevelopment Area

The "Hudson Yards Redevelopment Area" shall be the areas within the #Special Hudson Yards District#, Area P-2 of the #Special Garment Center District#, the 42nd Street Perimeter Area of the #Special Clinton District#, and the area bounded by the center line of Eleventh Avenue, the northern #street line# of West 43rd Street, the westerly prolongation of the northern #street line# of West 43rd Street to the U.S. Pierhead Line, the U.S. Pierhead Line, the westerly prolongation of the southern #street line# of West 29th Street to the U.S. Pierhead Line, and the southern #street line# of West 29th Street. However, the area bounded by the westerly side of Eleventh Avenue, the southerly side of West 43rd Street, the westerly side of Twelfth Avenue and the northerly side of West 30th Street West 33rd Street shall not be included in the #Hudson Yards Redevelopment Area#, except for any portion of such #blocks# containing a transit easement for subway-related use. Furthermore, the #Hudson Yards Redevelopment Area# shall not include any underground connections from a subway station to any #use# located on such excluded #blocks# or between any such #uses#.

Special Hudson Yards District (repeated from Section 12-10)

The "Special Hudson Yards District" is a Special Purpose District designated by the letters "HY" in which special regulations set forth in Article IX, Chapter 3, apply to all #developments#. The #Special Hudson Yards District# appears on the #zoning maps# superimposed on other districts and its regulations supplement and supersede those of the districts on which it is superimposed.

High Line

For the purposes of this Chapter, the "High Line" shall refer to the elevated rail line structure located between Gansevoort Street and West 34rd Street in the north-south direction, and between Washington Street and Twelfth Avenue in the eastwest direction.

High Line Bed

The "High Line bed" is the highest level of the horizontal surface (platform) of such elevated rail line structure.

District Plan and Maps

The regulations of this Chapter are designed to implement the #Special Hudson Yards District Plan#

The District Plan includes the following four nine maps:

- Special Hudson Yards District, Subdistricts and Map 1 -Subareas
- Mandatory Ground Floor Retail Map 2 -
- Map 3 Mandatory Street Wall Requirements Map 4 -Mandatory Sidewalk Widenings
- Map 5 -Transit Easements and Subway Entrances <u>Map</u>6 -Subdistrict F Site Plan
- Subdistrict F Public Access Area Plan Subdistrict F Mandatory Ground Floor Map 8-
- Requirements
- Subdistrict F Mandatory Street Wall Requirements

The Maps are located within Appendix A of this Chapter and are hereby incorporated and made part of this Resolution. They are incorporated for the purpose of specifying locations where special regulations and requirements set forth in the text of this Chapter apply.

Subdistricts and Subareas

In order to carry out the provisions of this Chapter, six subdistricts are established, as follows: The

> Large-Scale Plan Subdistrict A Farley Corridor Subdistrict B 34th Street Corridor Subdistrict C Hell's Kitchen Subdistrict D South of Port Authority Subdistrict E Western Rail Yard Subdistrict F

In each of these subdistricts, certain special regulations apply which do not apply within the remainder of the #Special Hudson Yards District#. Within certain subdistricts, subareas are established, as follows:

93-052

Applicability of Chapter 3 of Article I

#Public parking lots# authorized pursuant to Section 13-552 (Public parking lots) prior to January 19, 2005, and

#accessory# off-street parking facilities for which a special permit has been granted pursuant to Section 13-561 prior to January 19, 2005, may be renewed subject to the terms of such authorization or special permit.

The provisions of Chapter 3 of Article I in its entirety shall be applied to Subdistrict \mathbf{F} .

Declaration of Restrictions in Subdistrict F

No #building# permit shall be issued for any #development# or #enlargement# within Subdistrict F unless a declaration of Planning Commission pursuant to CEQR No. 09DCP007M and referenced in and made an exhibit to the findings of the Commission pursuant to 6 NYCRR Section 617.11 in connection with its adoption of the regulations of this chapter applicable to Subdistrict F (as such declaration may be revised prior to filing and recordation in accordance with the provisions thereof applicable to amendments made subsequent to filing and recordation) shall have been filed and duly recorded in the Borough Office of the City Register of the City of New York and indexed against all property interests in Subdistrict F proposed for #development# or #enlargement# pursuant to this Chapter.

USE REGULATIONS

The #use# regulations of the underlying districts are modified as set forth in this Section, inclusive.

The only permitted change of #use# for the #High Line# shall be to provide publicly accessible open space in accordance with the provisions of Section 93-75 (Publicly Accessible Open Spaces in Subdistrict F).

93-13 **Special Office Use Regulations**

Certification for office use

The provisions of this Section shall apply to all #developments# or #enlargements# in the #Hudson Yards Redevelopment Area# with the exception of Subdistrict F.

No temporary certificate of occupancy from the Department of Buildings may be issued for any portion of a #development# or #enlargement# in the #Hudson Yards Redevelopment Area# that includes Use Group 6B offices constructed after January 19, 2005, until the Chairperson of the Department of City Planning certifies to the Commissioner of Buildings that:

93-132 Authorization for office use

The provisions of this Section shall apply to all #developments# or #enlargements# in the #Hudson Yards Redevelopment Area# with the exception of Subdistrict F.

Where the amount of Use Group 6B office #floor area# in a #development# or #enlargement# will result in over 25 million square feet of such #use developed# or #enlarged# after January 19, 2005, within the #Hudson Yards Redevelopment Area#, and such #development# or #enlargement# utilizes increased #floor area# pursuant to Sections 23-90 (INCLUSIONARY HOUSING), 93-30 (SPECIAL FLOOR AREA REGULATIONS), inclusive, or 96-25 (Floor Area Bonus for New Legitimate Theater Use), such #development# or #enlargement# shall be permitted only upon authorization of the City Planning Commission that:

Retail Continuity Along Designated Streets Ground Floor Level Requirements

The following provisions shall apply to all Subdistricts in the #Special Hudson Yards District#, except that the provisions of this Section shall not apply along the northern #street# frontage of West 35th through West 39th Streets within 100 feet of Eleventh Avenue, as shown on Map 2 (Mandatory Ground Floor Retail) in Appendix A of this Chapter. However, any #zoning lot# fronting on such #streets# and partially within 100 feet of Eleventh Avenue may, as an alternative, apply the provisions of this Section to the entire West 35th, West 36th, West 37th, West 38th or West 39th Street frontage of the #zoning lot#.

Retail continuity along designated streets in Subdistricts A-E

> $\begin{tabular}{ll} Map 2 & (Mandatory Ground Floor Retail) in \\ Appendix A of this Chapter specifies locations \\ \end{tabular}$ where the special ground floor #use# and transparency requirements of this Section apply. Such regulations shall apply along either 100 percent or 50 percent of the building's #street# frontage, as indicated on Map 2.

#Uses# located on the ground floor level or within five feet of #curb level#, and within 50 feet of the #street line# shall be limited to #commercial uses# permitted by the underlying district, but not including #uses# listed in Use Groups 6B, 6E, 7C, 7D, 8C, 8D, 9B, 10B, 11 or 12D.

A building's #street# frontage shall be allocated exclusively to such #uses#, except for lobby space, entryways or entrances to subway stations. In no event shall the length of #street# frontage occupied by lobby space or entryways exceed, in total, 40 feet or 25 percent of the building's total #street# frontage, whichever is less, except that the width of a lobby need not be less than 20 feet.

For any new #development# or #enlargement# on such designated #streets# glazing shall be provided in accordance with the provisions set forth in paragraph (c) of this Section 93-14.

Retail continuity along designated streets in

Subdistrict F

Map 8 (Subdistrict F Mandatory Ground Floor Requirements) in Appendix A of this Chapter specifies locations where the special ground floor #use# and transparency requirements of this Section 93-14 apply. Such regulations shall apply along either 100 percent or 70 percent of the building's #street# frontage, as indicated on Map 8.

Along Eleventh Avenue

The ground floor retail provisions established in paragraph (a) of this Section 93-14 shall apply to the ground floor #street# frontage of #buildings# along Eleventh Avenue. In addition if a #street# frontage is occupied by a 'Bank' as listed in Use Group 6, such a #street# frontage shall not exceed a #street wall# width, in total, of 25 feet.

<u>(2)</u> Along designated streets other than Eleventh Avenue

> In addition to the #uses# listed in paragraph (a) of this Section 93-14, the following #community facility uses# from Use Groups 3 and 4 as well as the following #commercial use# from Use Group 6B shall be permitted on the ground floor level of a #building# or within five feet of #curb level# for frontages along designated #streets#, as shown in Map 8 (Subdistrict F Mandatory Ground Floor Requirements) other than Eleventh Avenue.

From Use Group 3:

Art galleries (Non-Commercial)

Libraries Museums

Nursery, kindergarten, elementary or secondary #schools# (with no living or sleeping

From Use Group 4:

Ambulatory diagnostic and treatment health care

Community centers

Recreation centers, non-commercial

Houses of worship

From Use Group 6B:

Veterinary medicine, limited to small animals

A minimum of 70 percent of the #aggregate width of street wall# shall be occupied by #uses# permitted in this Section 93-14. A minimum of 50 percent of the #street# frontage of a #building# shall be allocated exclusively to #uses# listed in paragraph (a) of this Section and/or Use Group 3 #uses# listed in this subparagraph (b)(2). In addition, a maximum of 20 percent of the #street# frontage of a #building# shall be permitted to provide the Use Group 4 and 6B #uses# listed in this subparagraph (b)(2). However, if a #street# frontage is occupied by a 'Bank' as listed in Use Group 6, such a #street# frontage shall not exceed a #street wall# width, in total, of 25 feet.

The remaining portion of the #street wall# may be occupied by #uses# listed in this Section 93-14, or by lobby space, mechanical space or entrances to #accessory# parking garages, provided that:

- The maximum width of a single lobby <u>(i)</u> frontage shall be 40 feet, or 25 percent of the #street wall#, whichever is less. A maximum of two such lobbies shall be permitted along a single #street wall# frontage, provided that the minimum distance between such lobbies shall not be less than 120 feet; and
- <u>(ii)</u> The maximum width of a #street wall# occupied by an entrance to #accessory# parking spaces shall not exceed 35 feet.

For any new #development# or #enlargement# on such designated #streets# glazing shall be provided in accordance with the provisions set forth in paragraph (c) of this Section.

Transparency requirements along designated streets in Subdistricts A-F

> Each ground floor level #street wall# of a #commercial# or #community facility use#, as set forth in this Section 93-14, shall be glazed with materials which may include show windows, glazed transoms or glazed portions of doors. Such glazing shall occupy at least 70 percent of the area of each such ground floor level #street wall#, measured to a height of 10 feet above the level of the adjoining sidewalk, or public access area, whichever is higher. Not less than 50 percent of the area of each such ground floor level #street wall# shall be glazed with transparent materials and up to 20 percent of such area may be glazed with translucent materials.

> For any new #de v elopm ent# or #enlargem ent# on such designated #streets#, each ground floor #street wall# shall be glazed with materials which may include show windows, glazed transoms or glazed portions of doors. Such glazed area shall occupy at least 70 percent of the area of each such

ground floor #street wall#, measured to a height of 10 feet above the level of the adjoining sidewalk or area. Not less than 50 percent of such area shall be glazed with transparent materials and up to 20 percent of such area may be glazed with translucent materials.

For #developments# or #enlargements# fronting upon Hudson Boulevard that are adjacent to existing #buildings# located within the Hudson Boulevard #street# bed or #public park#, the Hudson Boulevard #street wall# of such new #development# or #enlargement# shall be designed in a manner that will enable the glazing requirements of this Section to be met upon demolition of the #buildings# within such #street# bed or #public park# and, within six months of such demolition, such glazing requirements shall be complied with.

Non-transparent walls within Subdistrict F (d)

> Within Subdistrict F, any non-transparent area of a new or existing wall with a width in excess of 40 feet and a height in excess of five feet fronting upon a public sidewalk or publicly accessible open space shall be treated with a decorative element or material or shall be screened with planting so as to provide visual relief. Such screening or decorative treatment shall be required to a height of 15 feet above the level of the public sidewalk or publicly accessible open space, or the height of the wall, whichever is less.

The provisions of this Section shall not apply along the northern #street# frontage of West 35th through West 39th Streets within 100 feet of Eleventh Avenue, as shown on Map 2. However, any #zoning lot# fronting on such #streets# and partially within 100 feet of Eleventh Avenue may, as an alternative, apply the provisions of this Section to the entire West 35th, West 36th, West 37th, West 38th or West 39th Street frontage of the #zoning lot#.

93-141 Certification to modify ground floor level requirements in Subdistrict F

Within Subdistrict F, the Chairperson of the City Planning Commission may modify the ground floor level requirements of paragraphs (b), (c) and (d) of Section 93-14 (Ground Floor Level Requirements), provided that the Chairperson certifies to the Commissioner of Buildings that such a change is the minimum necessary to accommodate the ventilation requirements of the below-grade rail operations. Any application for such change shall include a Mechanical Plan that conveys the extent of the needs and required modifications, as well as a letter from the Metropolitan <u>Transportation Authority describing the needs for such</u>

Modification of Sign Regulations

Subdistricts A, B, C, D, and E (a)

> Within Subdistricts A through E, the The underlying #sign# regulations shall apply, except that #flashing signs# shall not be allowed within 100 feet of Hudson Boulevard, its northerly prolongation to West 39th Street and its southerly prolongation to West 33rd Street. Furthermore, #flashing signs# shall not be allowed on any portion of a #building# fronting upon the outdoor plaza required in the Eastern Rail Yards Subarea A1, pursuant to Section 93-71.

<u>(b)</u> Subdistrict F

> For the purposes of calculating the permitted #surface area of a #sign#, each Site set forth on Map 6 (Subdistrict F Site Plan) shall be considered a separate #zoning lot#.

(1) Along the #High Line#

> The #sign# regulations of the underlying districts shall not apply to #signs# located within 50 feet of the #High Line#, except for #signs# located entirely below the level of the #High Line bed# In lieu thereof, the #sign# regulations of a C1 District shall apply, except that #accessory signs# located within the #High Line# frontage may have a maximum height of 20 feet above the level of the #High Line

No #signs# affixed to or resting upon the #High Line# shall be permitted, except as pursuant to a signage plan for the #High Line#, as authorized by the City Planning Commission, provided the Commission finds that such signage plan will:

- <u>(i)</u> Enhance the use of the #High Line# by providing signage that is consistent with the use of the #High Line# as a public open space;
- (ii) Provide, at a minimum, directional, informational and interpretive signage consistent with the use of the #High Line# as a public open space;
- (iii) Be integrated with the design of the #High Line# open space; and
- Not adversely affect #development# (iv) adjacent to the #High Line# and in the surrounding neighborhood.

(2) Other locations

Within Subdistrict F, the underlying #sign# regulations shall apply for #signs# located beyond 50 feet of the #High Line#, and for portions of #signs# located entirely below the level of the #High Line bed# along West 30th Street. However, #flashing signs# shall not be permitted in Subdistrict F, except along frontages within 200 feet of the intersection of the West 33rd Street and 11th Avenue #street line#.

* *

93-20 FLOOR AREA REGULATIONS

93-22

Floor Area Regulations in Subdistricts B, C, D, and E and F

(a) Subdistricts B, C, D, and E

In Subdistricts B, C, D, E the basic maximum #floor area ratio# is determined by the subdistrict and, where applicable, subarea, as specified in the table in this Section. The basic maximum #floor area ratios# for non-#residential buildings# are set forth in Row A, and the basic maximum #floor area ratios# for #buildings# containing #residences# are set forth in Row B. Such basic maximum #floor area ratios# may be increased to the amount specified in Row C only pursuant to Section 93-31 (District Improvement Fund Bonus) or as otherwise specified in Sections 93-22 1 through 93-224.

Notwithstanding the provisions of this Section, the basic maximum permitted #floor area ratio# may be increased on an "adjacent lot" pursuant to Section 74-79 (Transfer of Development Rights from Landmark Sites), provided that the maximum #floor area# transferred from the landmark lot does not exceed the basic maximum permitted #floor area ratio# less the total #floor area# of all #buildings# on the landmark lot.

(b) Subdistrict F

In Subdistrict F, the #floor area ratio# provisions of Section 93-225 (Floor area regulations in Subdistrict F) shall apply.

93-225 Floor area regulations in Subdistrict F

In Subdistrict F, the maximum #floor area ratio# for #residential#, #community facility# and #commercial use# shall be as follows:

- (a) The maximum #floor area ratio# for #residential uses# shall be 8.0;
- (b) The maximum #floor area ratio# for #community facility uses# shall be 2.0. However, any floor space occupied by a public #school# constructed in whole or in part pursuant to agreement with the New York City School Construction Authority and subject to the jurisdiction of the New York City Department of Education shall be exempted from the definition of #floor area# for the purposes of calculating the permitted #floor area ratio# for #community facility uses# and the total maximum #floor area ratio# of the #zoning lot#;
- (c) The maximum #floor area ratio# for #commercial uses# shall be 8.0; and
- (d) The total maximum #floor area ratio# shall be 10.0, except as modified pursuant to Section 93-23 (Modifications of Inclusionary Housing Program).

93-23 Modifications of Inclusionary Housing Program

Subdistrict C (34th Street Corridor) and Subareas D1 and D2 of Subdistrict D (Hell's Kitchen) of the #Special Hudson Yards District# and Area P2 of the #Special Garment Center District#, shall be #Inclusionary Housing designated areas#, pursuant to Section 12-10 (DEFINITIONS) for the purpose of making the Inclusionary Housing Program regulations of Section 23-90 (INCLUSIONARY HOUSING), inclusive, applicable as modified within the Special Districts. The underlying provisions of Section 23-90 shall only be applicable in Subdistrict F as modified by Section 93-233 (Floor area increase for affordable housing in Subdistrict F).

93-232

Floor area increase <u>in Subdistricts B, C, D, and E, and</u> Preservation Area P2

The provisions of Section 23-952 (Floor area compensation in Inclusionary Housing designated areas) shall not apply. In lieu thereof, the #floor area# compensation provisions of this Section shall apply. In accordance with the provisions set forth in Section 93-22 (Floor Area Regulations in Subdistricts B, C, D, and E, and F) or 121-3 1 (Maximum Permitted Floor Area), the maximum permitted #residential floor area ratio# for #developments# or #enlargements# that provide #affordable housing# pursuant to the Inclusionary Housing Program may be increased, as follows:

93-233

80-200 Floor area increase for affordable housing in Subdistrict F

The #floor area# of any #building# containing #residences# in Subdistrict F may be increased by up to five percent, and such increase may be in excess of the maximum #floor area ratio# of 8.0 for #residential use#, and the total maximum #floor area ratio# of 10.0 provided that:

- (a) At least 20 percent of the #residential# units in such #building#, inclusive of any #floor area increase# permitted by this Section, shall be occupied by #lower income households#, as defined in Section 23-911 (General definitions);
- (b) Such #building# shall comply with the provisions
 - (i) Section 23-954 (Additional requirements for compensated developments), paragraphs (b) and (c);

(ii) Section 23-96 (Requirements for Generating Sites), paragraphs (b) through (i): and

(iii) Section 23-96 1 (Additional requirements for rental affordable housing), paragraphs (a) through (d); and

The sum of all #floor area# increases permitted pursuant to this Section does not exceed 0.4 times the total #lot area# of Subdistrict F.

93-30 SPECIAL FLOOR AREA REGULATIONS

93-31 District Improvement Fund Bonus

(c)

Except in Subdistrict F, I in the #Special Hudson Yards District# and Area P-2 of the #Special Garment Center District#, the Chairperson of the City Planning Commission shall allow, by certification, the applicable basic maximum #floor area ratio# to be increased up to the maximum amount specified in Sections 93-21, 93-22 or 121-3 1, as applicable, provided that instruments in a form acceptable to the City are executed and recorded and that, thereafter, a contribution has been deposited in the #Hudson Yards District Improvement Fund#. The execution and recording of such instruments and the payment of such non-refundable contribution shall be a precondition to the filing for or issuing of any building permit allowing more than the basic maximum #floor area# for such #development# or #enlargement#.

93-40 HEIGHT AND SETBACK REGULATIONS

93-41 Rooftop Regulations

- (a) Permitted obstructions
- (1) Subdistricts A through E

The provisions of Section 3 3-42 (Permitted Obstructions) shall apply to all #buildings# within Subdistricts A through E, except that elevator or stair bulkheads, roof water tanks, cooling towers or other mechanical equipment (including enclosures), may penetrate a maximum height limit provided that either the product, in square feet, of the #aggregate width of street walls# of such obstructions facing each #street# frontage, times their average height, in feet, shall not exceed a figure equal to eight times the width, in feet, of the #street wall# of the #building# facing such frontage or, the #lot coverage# of all such obstructions does not exceed 20 percent of the #lot coverage# of the #building#, and the height of all such obstructions does not exceed 40 feet. In addition, dormers may penetrate a maximum base height in accordance with the provisions of paragraph (c) of Section 23-62 1 (Permitted obstructions in certain districts).

(2) Subdistrict F

In Subdistrict F, the provisions of paragraph (c) of Section 3 3-42 (Permitted Obstructions) shall not apply. In lieu thereof, the following shall apply:

(i) #Building# bases and transition heights

For all #building# bases and transition heights, rooftop mechanical structures, including, but not limited to, elevator or stair bulkheads, roof water tanks, cooling towers or other mechanical equipment, and their required enclosures, may penetrate a maximum height limit, provided that either the product, in square feet, of the #aggregate width of street walls# of such obstructions facing each #street# frontage, times their average height, in feet, shall not exceed a figure equal to eight times the width, in feet, of the #street wall# of the #building# facing such frontage or, the #lot coverage# of all such obstructions does not exceed 20 percent of the #lot coverage# of the #building#, and the height of all such obstructions does not exceed 40 feet.

(ii) Towers

For all towers, rooftop mechanical equipment, including, but not limited to, elevator or stair bulkheads, roof water tanks, cooling towers or other mechanical equipment, and their required enclosures, may penetrate a maximum height limit. For towers above a height of 350 feet, such rooftop mechanical structures shall comply with the tower top articulation provisions set forth in Section 93-569 (Tower top articulation).

(b) Screening requirements for mechanical equipment

For all #developments# and #enlargements#, all mechanical equipment located on any roof of a #building or other structure# shall be fully enclosed, except that openings in such enclosure shall be permitted only to the extent necessary for ventilation and exhaust.

93-42 Height and Setback in Subdistricts A through \mathbf{E} F

In Su bdistricts A through E F, the underlying height and setback regulations shall not apply, except as set forth in Section 9 3 542 (Height and setback in Subarcas D4 and D5). In lieu thereof, the provisions of this Section shall apply. These regulations are further modified in certain locations as set forth in Section 93 50 (SPECIAL HEIGHT AND SETBACK REGULATIONS IN SUBDISTRICTS A THROUGH E). The rooftop regulations set forth in Section 93 41 shall apply. The height of all #buildings or other

structures# shall be measured from #curb level#.

In Subareas D4 and D5 of the Hell's Kitchen Subdistrict D, the underlying height and setback regulations shall apply as set forth in Section 93-542 (Height and setback in Subareas D4 and D5), as modified by Section 93-41 (Rooftop Regulations).

In Subdistricts A, B, and C, Subareas D1, D2 and D3 of the Hell's Kitchen Subdistrict D, and Subdistrict E, the underlying height and setback regulations shall not apply. In lieu thereof, the provisions of Section 93-41 (Rooftop Regulations) and paragraphs (a) through (d) of this Section shall apply. These regulations are further modified in certain locations as set forth in Section 93-50 (SPECIAL HEIGHT AND SETBACK REGULATIONS). The height of all #buildings or other structures# shall be measured from #curb level#.

In Subdistrict F, the underlying height and setback regulations shall not apply. In lieu thereof, the provisions of Section 93-41 (Rooftop Regulations) and Section 93-56 (Special Height and Setback Regulations in Subdistrict F) shall apply.

93-50 SPECIAL HEIGHT AND SETBACK REGULATIONS IN SUBDISTRICTS A THROUGH E

In Subdistricts A through E-, B, and C, and Subareas D1, D2 and D3 of the Hell's Kitchen Subdistrict D, and Subdistrict E, the height and setback regulations set forth in paragraphs (a) through (d) of Section 93-42 (Height and Setback in Subdistricts A through F) shall apply, except that such regulations are modified in certain locations as set forth in this Section. Such modifications include the establishment of #street wall# location regulations, minimum base heights and maximum length of building walls for towers, and modifications of maximum base heights, depths of required setbacks, and tower #lot coverage#. Special provisions for recesses and sidewalk widenings are as follows:

(b) Sidewalk Widenings

Where a #street wall# is required to extend along the entire #street# frontage of a #zoning lot#, and such #street# is intersected by a #street# with a mandatory sidewalk widening, no #street wall# shall be required within such sidewalk widening. Where corner articulation rules apply, the inner boundary of any required sidewalk widening may be considered to be the #street line#. The mandatory #street wall# requirements are illustrated on Map 3 (Mandatory Street Wall Requirements) in Appendix A of this Chapter. Where sidewalk widening lines are specified, such lines shall be parallel to and five or ten feet from the #street line#, as required pursuant to Section 93-6 1 and illustrated on Map 4 (Mandatory Sidewalk Widenings) in Appendix A.

In Subdistrict F, the provisions of Section 93-41 (Rooftop Regulations) and Section 93-56 (Special Height and Setback Regulations in Subdistrict F) shall apply.

93-512 Subareas A3, A4 and A5 of the Large-Scale Plan Subdistrict A

(a) Hudson Boulevard

For the purposes of this paragraph, (a), Hudson Boulevard shall be considered to be a #wide street#. The #street wall# of the #development# or #enlargement# shall be located on the Hudson Boulevard sidewalk widening line and extend along at least 70 percent of the length of the Hudson Boulevard frontage of the #zoning lot#, and shall rise without setback to a minimum base height of $90\ feet$ and a maximum base height of $120\ feet.$ On #corner lots#, the maximum base height may apply along intersecting #narrow street lines# for a distance of 100 feet from its intersection with Hudson Boulevard. Above a height of 120 feet, a setback at least 25 feet in depth is required from the Hudson Boulevard #street line#, and setbacks from intersecting #narrow streets# shall comply with the provisions of paragraph (b) of Section 93-42 (Height and Setback in Subdistricts A through EF).

Special Permit for Modification of Height and Setback Regulations Special Height and Setback Regulations in Subdistrict F

The height and setback regulations set forth in this Section 93-56, inclusive, shall apply to specific sites identified as Sites 1 through 6 on Map 6 (Subdistrict F Site Plan) in Appendix A of this Chapter. All #developments# or #enlargements# of a #building or other structure# within Subdistrict F, with the exception of those approved as part of a public access area pursuant to Section 93-78 (Site and Landscape Plans for Public Access Areas in Subdistrict F), shall occur within these designated site locations. However, portions of a #building# located entirely below grade, and exempt from the definition of #floor area# shall be permitted to extend beyond such designated site locations. Furthermore, the boundary of Site 6 may be extended in a westerly direction, by up to 40 feet to accommodate a public #school# in accordance with the provisions of paragraph (b) of Section 93-568 (Site 6).

Map 4 (Mandatory Sidewalk Widenings) in Appendix A of this Chapter identifies the location of a sidewalk widening required along Eleventh Avenue that is referenced in this Section 93-56, inclusive. Regulations governing the design of this sidewalk widening are set forth in Section 93-61 (Sidewalk Widenings).

Public access areas in Subdistrict F shall be comprised of publicly accessible open spaces, private streets and pedestrian ways. Map 7 (Subdistrict F Public Access Area Plan) in Appendix A of this Chapter, identifies the location of publicly accessible open spaces, private streets, and pedestrian ways which are referenced in this Section 93-56.

Publicly accessible open spaces are comprised of the 'Western Open Space', the 'Central Open Space', the 'Southwest Open Space', the 'Northeast Plaza', the 'Midblock Connection', and the '#High Line#'. General rules governing such publicly accessible open spaces are set forth in Section 93-75 (Publicly Accessible Open Spaces in Subdistrict F).

Publicly accessible private streets are comprised of the 'West 32nd Street Extension' (including the allee) and the 'West 31st Street Extension'. Publicly accessible pedestrian ways are comprised of the 'West 30th Street Corridor', and the 'Connector'. General rules governing such private streets and pedestrian ways are set forth in Section 93-76 (Publicly Accessible Private Streets and Pedestrian Ways in Subdistrict F).

93-561 General rules for Subdistrict F

The following regulations shall apply to all #buildings or other structures# within Sites 1 through 6:

(a) #Street wall# location

For the purposes of applying the height and setback regulations of this Section 93-56, inclusive, wherever a #building# fronts upon any publicly accessible open space, private street, or pedestrian way as shown on Map 7 (Subdistrict F Public Access Area Plan), the boundary of such publicly accessible open spaces, private streets, pedestrian ways shall be considered to be a #street line#. Furthermore, for the purposes of applying such height and setback regulations, the sidewalk widening line required along Eleventh Avenue shall be considered the Eleventh Avenue #street line#.

Wherever a #building# on Sites 1, 5 or 6 faces the #High Line#, the #street wall# shall not be located closer than five feet to the edge of the #High Line#, as shown on Map 7. Such five foot separation shall remain unobstructed, from the level of finished grade adjacent a #building# to the sky, except:

- (1) As permitted for that portion of a
 #building# on Site 5 located above a
 height of 50 feet as measured from the
 #High Line bed# pursuant to Section
 93-567 (Site 5);
- (2) As permitted for that portion of a #building# on Site 6 located below the #High Line# pursuant to Section 93-568 (Site 6); and
- (3) As permitted pursuant to paragraph (d) of Section 93-756 (General requirements for the #High Line#).

(b) <u>Measurement of #building# heights</u>

(1) Measurement of #building# base and transition heights

For portions of a #building# that front upon a publicly accessible sidewalk, the maximum #building# base height, and, where applicable, maximum transition height of a #street wall# shall be measured from the mean level of the public sidewalk that such #street wall# fronts upon. For portions of a #building# that front upon publicly accessible open spaces in which no sidewalks are provided adjacent to a #street wall#, the maximum #building# base height, or, where applicable, maximum transition height of a #street wall# shall be measured from the mean level of the final grade of the open space that such #street wall# fronts upon. However, the following #street wall# heights shall be measured from the #High Line bed#:

- (i) On Site 6, the portion of a
 #street wall# above the #High
 Line bed# facing the #High
 Line# beyond 60 feet of
 Eleventh Avenue; and
- (ii) On Site 6 along the Southwest
 Open Space within 60 feet of the
 #High Line#.
- (2) <u>Measurement of tower heights</u>

The height of a tower shall be measured from the highest level of the public sidewalk or finished grade located nearest such tower, to the ceiling of the highest #story# of the tower where #floor area# occupies more than 75 percent of the gross area of such #story#. However, on Site 5, the height of the tower shall be measured from the #High Line bed#.

Where minimum height differences are required between towers, such heights, for each tower, shall be measured from the Manhattan Datum, which is 2.75 feet above Sea Level

(c) Towers

Criteria for towers on Sites 1 through 6 are set forth in this Section 93-56, inclusive. The minimum distance between all such towers shall be 60 feet.

93-562 Street wall regulations for certain streets

The locations of all #street walls# identified in this Section 93-562 are shown on Map 9 (Subdistrict F Mandatory Street Wall Requirements) in Appendix A of this Chapter.

(a) <u>Applicability</u>

The provisions of this Section 93-562 shall apply to:

- (1) All #street walls# of #buildings# on Site 1:
 - (i) That front along the West 32nd Street Extension;
 - (ii) That front along the Western
 Open Space within 60 feet of the
 West 32nd Street Extension; and
 - (iii) That front along the Midblock Connection within 60 feet of the West 32nd Street Extension.
- (2) All #street walls# of #buildings# on Site 2:
 - (i) That front along Eleventh
 Avenue south of the Northeast
 Plaza:
 - (ii) That front along the West 32nd Street Extension; and
 - (iii) That front along the Midblock Connection within 60 feet of the West 32nd Street Extension.
- (3) All #street walls# of a #building# on Site 4:
 - (i) That front along Eleventh Avenue;
 - (ii) That front along the West 32nd Street Extension within 50 feet of Eleventh Avenue; an
 - (iii) That front along the West 31st Street Extension within 50 feet of Eleventh Avenue.
- (4) <u>All #street walls# of a #building# on Site 6:</u>
 - (i) That front along Eleventh
 Avenue five feet north of the
 #High Line#;
 - (ii) That front along the West 31st Street Extension;
 - (iii) That front along the #High Line#, completely above the #High Line bed#;
 - (iv) That front along the Southwest
 Open Space within 60 feet of the
 #High Line#; and
 - (v) That front along the Southwest Open Space within 60 feet of the West 31st Street Extension.

(b) #Street wall# location

All #street walls# of #developments# or #enlargements# identified in paragraph (a) of this Section shall be located on the #street line#.

All such #street walls# shall extend along the entire #street# frontage of the site, or required portion identified in paragraph (a) of this Section. However, such #street wall# location rules may be modified in accordance with the recess provisions of paragraph (c) of this Section.

(c) <u>Recesses</u>

- (1) Ground floor recesses up to three feet deep shall be permitted for access to #building# entrances;
- (2) To allow for corner articulation, the required #street wall# may be located anywhere within an area bounded by intersecting #street lines# and lines 15 feet from and parallel to such lines;
- (3) To ensure variation in the required
 #street wall#, a #building# shall provide
 recesses or ground floor level setbacks in
 accordance with the following provisions.
 - A minimum of 20 percent of the #aggregate width of street walls# shall provide a minimum recess of three feet from the #street wall# above the level of the second #story#, except for the portion of Site 6 which fronts along the High Line, such recess shall be provided above the level of the first #story. However, no portion of such recess shall be located within 30 feet of the intersection of two #street lines#, except where corner articulation is provided in accordance with subparagraph (2) of this paragraph (c).
 - <u>(ii)</u> A maximum of 30 percent (or 50 percent for Site 4) of the #aggregate width of street walls# may provide a recess of up to 15 feet at any level, which may extend to the height of the building base, and, may allow for portions of towers to rise without setback from the ground floor level. However, no such setbacks shall be permitted within 30 feet of the intersection of two #street lines#, except where corner articulation is provided in accordance with subparagraph (2) of this paragraph (c).

93-563 Site 1

In addition to the applicable requirements set forth in Section 93-562 (Street wall regulations for certain streets) the provisions of this Section 93-563 shall apply to #buildings# on Site 1.

(a) <u>Building base</u>

(1) Facing West 33rd Street

The #street wall# of the #development# or #enlargement# facing West 33rd Street may rise without setback to a maximum base height of 120 feet before a setback is required. However, no setbacks shall be required within 150 feet of Twelfth Avenue.

(2) <u>Facing the West 32nd Street Extension</u>

The provisions of this subparagraph (a)(2) shall apply to #street walls# facing the West 32nd Street Extension, the Western Open Space and the Midblock Connection within 60 feet of the West 32nd Street Extension. Such #street walls# shall rise without setback to a minimum base height of 60 feet and a maximum base height of 90 feet.

(3) <u>Facing the Western Open Space</u>

The provisions of this subparagraph (a)(3) shall apply to #street walls# facing the Western Open Space beyond 60 feet of its intersection with the West 32nd Street Extension. The #street wall# of the #development# or #enlargement# may rise without setback to a maximum base height of 90 feet before a setback is required. However, no setbacks shall be required within 150 feet of Twelfth Avenue.

(b) <u>Transition height</u>

All portions of a #building# that exceed the applicable maximum base height specified in paragraph (a) of this Section shall be set back in accordance within the provisions of this paragraph (b), except that where towers are provided directly above a portion of the transition height, such a portion of transition height located directly below a tower shall provide setbacks in accordance with the tower provisions of paragraph (c) of this Section.

Portions of a transition height facing West 33rd Street shall be set back from the West 33rd Street #street line# a minimum of 20 feet. Portions of a transition height facing the Western Open Space that exceed the maximum base height shall be set back from the #street wall# of a #building# facing the Western Open Space a minimum of 30 feet. However, in both cases, no such setback shall be required within 150 feet of Twelfth Avenue.

Above the maximum base height a #street wall# may rise to a maximum transition height equal to one-half the height of the #street wall# of the #building# base facing the Western Open Space. Such a transition height shall not exceed a maximum height of 135 feet.

All portions of a #building# that exceed the maximum transition height shall comply with the tower provisions of paragraph (c) of this Section.

(c) <u>Towers</u>

All #stories# of a #development# or #enlargement# located partially or wholly above the maximum transition height shall be considered a 'tower' and shall comply with the provisions of this paragraph.

(1) <u>Required setbacks</u>

All towers, or portions of a transition height located beneath a tower, shall be set back at least 15 feet from the #street line# of West 33rd Street and from the #street walls# of the #building# facing the West 32nd Street Extension, except that the depth of such set back distance may include the depth of any permitted recesses. However, no setbacks shall be required within 150 feet of Twelfth Avenue, along the Western Open Space, or along the Midblock Connection to allow portions of towers that comply with the provisions of subparagraphs (2) and (3) of this paragraph (c) to rise without setback.

(2) <u>Maximum floor plate</u>

If more than one tower is provided on Site 1, the aggregate gross area of any such tower #stories#, measured at any height, shall not exceed 25,000 square feet.

(3) <u>Maximum length and height</u>

The outermost walls of all #stories# of a tower, when viewed from above, shall be inscribed within a rectangle where the east-west dimension shall not exceed a length of 110 feet and the north-south dimension shall not exceed a length of 160 feet. Where more than one tower is located on Site 1, each tower shall comply independently with such maximum dimensions.

If more than one tower is located on Site 1, the height of the easternmost tower shall be a minimum of 100 feet greater than the height of the westernmost tower.

All towers that exceed a height of 350 feet shall provide articulation in accordance with Section 93-569 (Tower top articulation).

93-564 Site 2

In addition to the applicable requirements set forth in Section 93-562 (Street wall regulations for certain streets), the provisions of this Section 93-564 shall apply to #buildings# on Site 2.

(a) <u>Building base</u>

(1) <u>Facing Eleventh Avenue</u>

The provisions of this subparagraph (a)(1) shall apply to #street walls# facing Eleventh Avenue (exclusive of #street walls# facing the Northeast Plaza, which need not setback), and the West 32nd Street Extension within 60 feet of Eleventh Avenue. Such #street walls# shall rise without setback to a minimum height of 120 feet and a maximum height of 150 feet. Above a height of 150 feet, all portions of such #building# shall be set back from the #street wall# of the #building# at least 15 feet, except such set back distance may include the depth of any permitted recesses. These building base provisions may apply along the West 32nd Street Extension #street line# beyond 60 feet of Eleventh Avenue, up to a maximum distance of 100 feet from Eleventh Avenue.

(2) <u>Facing the West 32nd Street Extension</u>

The provisions of this subparagraph (a)(2) shall apply to #street walls# facing the West 32nd Street Extension beyond 60 feet of Eleventh Avenue (or beyond 100 feet if the optional building base provisions of subparagraph (1) of this paragraph (a) are applied along the West 32nd StreetExtension), and the Midblock Connection within 60 feet of the West 32nd Street Extension. Such #street walls# shall rise without setback to a minimum height of 90 feet and a maximum height of 120 feet. Above a height of 120 feet, all portions of such #buildings# facing the West 32nd Street Extension shall be set back from the #street wall# of the #building# at least 15 feet, except such set back distance may include the depth of any permitted recesses. Portions of #street walls# along the Midblock Connection within 60 feet of the West 32nd Street Extension need not setback after the maximum base height to allow tower portions that comply with the provisions of paragraph (b) of this Section to rise without setback.

(3) Facing West 33rd Street

#Street walls# facing West 33rd Street (exclusive of the Northeast Plaza) may rise without setback to a maximum base height of 150 feet. Above a height of 150 feet, setbacks shall be required as follows:

- (i) Portions of a #building# facing
 West 33rd Street within 150
 feet of the Eleventh Avenue
 #street line# shall provide a 15
 foot setback from the #street
 line# of West 33rd Street;
- (ii) Portions of a #building# beyond
 150 feet of Eleventh Avenue
 that do not exceed an
 #aggregate width of street wall#
 of 150 feet, as measured along
 the West 33rd Street #street
 line# shall be permitted to rise
 without setback; and
- (iii) Portions of a #building# located beyond 150 feet of Eleventh Avenue, which exceed the #aggregate width of street wall# of 150 feet as measured along the West 33rd Street #street line# shall be set back a minimum of 15 feet from the #street line# of West 33rd Street.

All portions of a #building# that exceed a height of 150 feet shall comply with the tower provisions of paragraph (b) of this Section.

(b) Towers

All #stories# of a #development# or #enlargement# located partially or wholly above a height of 150 feet shall be considered a 'tower' and shall comply with the provisions of this paragraph (b). Not more than one tower shall be allowed on Site 2.

(1) <u>Maximum floor plate</u>

The gross area of any tower #story# shall not exceed 40,000 square feet.

(2) <u>Maximum length and height</u>

The outermost walls of all #stories# of a tower, when viewed from above, shall be inscribed within a rectangle where the east-west dimension shall not exceed a length of 250 feet.

All towers that exceed a height of 350 feet shall provide articulation in accordance with Section 93-569 (Tower top articulation).

93-565 Site 3

The regulations of this Section 93-565 shall apply to all #buildings# within Site 3.

All #stories# of a #development# or #enlargement# located wholly or partially above the highest level of the adjoining public sidewalk or finished grade on Site 3 shall be considered a 'tower' and shall comply with the provisions of this Section 93-565. Not more than one tower shall be permitted on Site 3.

(a) <u>Ground floor</u>

A maximum of 6,000 square feet of the ground floor shall be permitted to provide #residential uses#. The remaining portion of the ground floor shall provide an area that is accessible to the surrounding publicly accessible open spaces listed in Section 93-75 (Publicly Accessible Open Spaces in Subdistrict F). Such space may provide ground floor #uses# pursuant to Section 93-14 (Ground Floor Level Requirements), or may be considered part of the Central Open Space and comply with the regulation set for in Section 93-75 (Publicly Accessible Open Spaces in Subdistrict F).

If such remaining ground floor level space provides ground floor #uses# pursuant to the requirements of subparagraph (b)(2) of Section 93-14 (Ground Floor Level Requirements), such #uses# shall adjoin a minimum of 70 percent of the perimeter of the outermost walls of the ground floor of the #building# to a minimum depth of 30 feet. In addition, such outermost wall shall be at least 70 percent glazed with transparent material to a height of 40 feet.

If such remaining ground floor level space is considered part of the Central Open Space, such space may be open or enclosed. An open space provided pursuant to this paragraph (a) shall have a clear height of at least 40 feet measured from the level of an adjoining finished grade or sidewalk. An enclosed publicly accessible space provided pursuant to this paragraph (a) shall adjoin a minimum of 70 percent of the perimeter of the outermost walls of the ground floor of the #building# to a minimum depth of 30 feet. In addition, such outermost wall shall be at least 70 percent glazed with transparent material to a height of 40 feet.

(b) <u>Maximum floor plate</u>

The gross area of any #story# of a tower on Site 3 shall not exceed 12,000 square feet.

(c) <u>Maximum length and height</u>

The maximum horizontal dimension of a tower, measured in any direction, shall not exceed 145 feet. However, if the angle of the tower's maximum horizontal dimension is aligned within 15 degrees of a 45 degree line constructed from either the southwest or northeast corner of the Site 3 rectangle in plan, as shown on Map 6 (Subdistrict F Site Plan), then such maximum horizontal dimension measured in this direction may be increased to 160 feet, provided that the maximum dimension measured perpendicular to such increased dimension does not exceed a length of 120 feet.

The maximum height of a tower within Site 3 shall be a minimum of 100 feet taller than the tower height of Site 5.

All towers that exceed a height of 350 feet shall provide articulation in accordance with Section 93-569 (Tower top articulation).

93-566 Site 4

In addition to the applicable requirements set forth in Section 93-562 (Street wall regulations for certain streets), the provisions of this Section 93-566 shall apply to #buildings# on Site 4.

(a) Street wall location along West 31st and West 32nd Street Extensions

Any portion of a #street wall# facing the West 32nd Street Extension within 100 feet of Eleventh Avenue shall be set back at least 15 feet from the West 32nd Street Extension #street line#, which shall coincide with the northern edge of the Site 4 boundary. Any portion of a #street wall# facing the West 32nd Street Extension that extends beyond 100 feet of Eleventh Avenue as measured along the West 32nd Street Extension #street line# shall be set back at least 30 feet from the West 32nd Street Extension #street wall# facing the West 31st Street Extension that extends beyond 100 feet of Eleventh Avenue as measured along the West 31st Street Extension #street line#. Any portion of a #street wall# facing the West 31st Street Extension #street line# shall be set back at least15 feet from the West 31st Street Extension #street line#.

(b) <u>Building base facing Eleventh Avenue</u>

The provisions of this paragraph (b) shall apply to #street walls# below a height of 120 feet facing Eleventh Avenue and the West 31st and West 32nd Street Extensions within 50 feet of Eleventh Avenue. Such #street walls# shall rise without setback to a minimum height of 90 feet and a maximum height of 120 feet. Above a height of 120 feet, all portions of a #building# facing Eleventh Avenue shall be set back from the #street wall# of the #building# at least 15 feet, except such set back distance may include the depth of any permitted recesses. Portions of #street walls# along the West 31st and West 32nd Street Extensions within 50 of Eleventh Avenue need not setback after the maximum base height to allow tower portions that

comply with the provisions of paragraph (c) below to rise without setback.

All portions of a #building# that exceed the maximum base height of 120 feet shall comply with the tower provisions of paragraph (c) of this Section.

(c) <u>Towers</u>

All #stories# of a #development# or #enlargement# located partially or wholly above the maximum base height of 120 feet shall be considered a 'tower' and shall comply with the provisions of this paragraph. Not more than one tower shall be permitted on Site 4.

(1) <u>Maximum floor plate</u>

The gross area of any such #story# shall not exceed 12,000 square feet.

(2) <u>Maximum length and height</u>

For any portion of a tower above 120 feet, the maximum horizontal dimension, measured in any direction, shall not exceed 145 feet. However, if the angle of the tower's maximum horizontal dimension is aligned within 15 degrees of a 45 degree line constructed from either the southwest or northeast corner of the Site 4 rectangle in plan, as shown on Map 6 (SubdistrictF Site Plan), then such maximum horizontal dimension measured in this direction may be increased to 160 feet, provided that the maximum dimension measured perpendicular to such increased dimension does not exceed a length of 120 feet.

The maximum height of a tower on Site 4 shall be a minimum of 100 feet taller than any tower located on Site 3.

All towers that exceed a height of 350 feet shall provide articulation in accordance with Section 93-569 (Tower top articulation).

93-567 Site 5

All #stories# of a #development# or #enlargement# located wholly or partially above finished grade on Site 5 shall be considered a 'tower' and shall comply with the provisions of this Section 93-567.

On Site 5, a #building or other structure# may be located adjacent to and above the #High Line#, provided no portion of such #building# or an associated structural column is located within five feet of the edge of the #High Line# from the level of finished grade to a level of 50 feet above the level of the #High Line bed#, as shown on Map 7 (Subdistrict F Public Access Area Plan).

(a) <u>Maximum floor plate</u>

The gross area of any #story# within that portion of a #building or other structure# located east of the #High Line# and wholly or partially above the finished grade to a height of 50 feet above the #High Line bed# shall not exceed 5,000 square feet.

The aggregate gross area of any portion of a #building or other structure# located west of the #High Line# and wholly or partially above the finished grade to a height of 50 feet above the #High Line bed# shall not exceed 700 square feet, and the maximum aggregate horizontal dimension of such portions, individually measured in their longest dimension, shall not exceed 30 feet.

The gross area of any #story# within that portion of a tower located above a height of 50 feet above the #High Line bed# shall not exceed 12,000 square feet.

(b) Maximum length and height

At or below a height of 50 feet above the #High Line bed#, if a #building or other structure# is #developed# with portions on both sides of the #High Line#, the minimum horizontal dimension, measured in any direction between such portions shall be 60 feet.

For that portion of a tower located above a height of 50 feet above the #High Line bed#, the maximum horizontal dimension, measured in any direction, shall not exceed 145 feet. However, if the angle of the tower's maximum horizontal dimension is aligned within 15 degrees of a 45 degree line constructed from either the southwest or northeast corner of the Site 5 rectangle in plan, as shown on Map 6 (Subdistrict F Site Plan), then such maximum horizontal dimension measured in this direction may be increased to 160 feet, provided that the maximum dimension measured perpendicular to such increased dimension does not exceed a length of 120 feet. Furthermore, the maximum horizontal dimension for that portion of a tower which spans over the #High Line#, measured in any direction, shall not exceed 120 feet.

The maximum height of a tower on Site 5 shall be 350 feet.

93-568 Site 6

In addition to the applicable requirements set forth in Section 93-562 (Street wall regulations for certain streets), the provisions of this Section 93-568 shall apply to #buildings# on Site 6.

- Height and setback regulations
 - (1) Street wall facing West 30th Street, beneath the #High Line#,

The provisions of this paragraph (a) shall apply to #street walls# on Site 6 beneath the #High Line# that face West 30th Street, Eleventh Avenue and the Southwest Open Space.

All such #street walls# shall extend along the entire #street# frontage of the site, except that along West 30th Street, the #street wall# shall be no closer to the northerly #street line# of West 30th Street than the northerly edge of the southern row of structural columns of the #High Line#, and along the Southwest Open Space and Eleventh Avenue, the #street wall# shall extend to a point five feet north of the #High Line#. Ground floor recesses up to three feet deep shall be permitted for access to #building# entrances.

All such #street walls# shall rise without setback to a maximum height of the underside of the #High Line bed#.

(2) <u>Building base</u>

(i) Facing Eleventh Avenue and the West 31st Street Extension, north of the #High Line#

> The provisions of this subparagraph (a)(2)(i) shall apply north of the #High Line# to #street walls# facing Eleventh Avenue, the West 31st Street Extension, portions of #street walls# facing the #High Line# within 60 feet of Eleventh Avenue, and portions of #street walls# facing the Southwest Open Space within 60 feet of the West 31st Street Extension. Such #street walls# shall rise without setback to a minimum height of 60 feet and a maximum height of 90 feet. Above a height of 90 feet, all portions of a tower, or portions of a transition height located beneath a tower facing Eleventh Avenue, the #High Line# and the West 31st Street Extension shall be set back from the #street wall# of the #building# at least 15 feet, except such set back distance may include the depth of any permitted recesses. Portions of #street walls# along the Southwest Open Space within 60 feet of the West 31st Street Extension need not set back after the maximum base height to allow portions of towers, or portions of a transition height located beneath a tower that comply with the provisions of subparagraph (4) and subparagraph (3), respectively, of this paragraph (a) to rise without setback. These building base provisions may apply along the #High Line# beyond 60 feet of Eleventh Avenue, up to a maximum distance of 100 feet from Eleventh Avenue.

(ii) <u>Facing West 30th Street, north</u> of the #High Line#,

The provisions of this subparagraph (a)(2)(ii) shall apply to #street walls# above the #High Line bed#, facing the #High Line# beyond 60 feet of Eleventh Avenue, and to those portions of #street walls# facing the Southwest Open Space that are within 60 feet of the #High Line#. Such #street walls# shall rise without setback to a minimum height of 50 feet as measured above the level of the #High Line bed#, and a maximum height of 60 feet as measured above the level of the #High Line bed#. Above a height of 60 feet, all portions of a tower, or portions of a transition height located beneath a tower facing the #High Line# shall be set back from the #street wall# of the #building# at least 15 feet, except such set back distance may include the depth of any permitted recesses. Portions of #street walls# along the Southwest Open Space within 60 feet of the #High Line# need not setback after the maximum base height to allow portions of a tower, or portions of a transition height located beneath a tower that comply with the provisions of subparagraph (4) and subparagraph (3), respectively, of this paragraph (a) to rise without setback.

All portions of a #building# that exceed the maximum base height of 90 feet or shall comply with the tower provisions of subparagraph (4) of this paragraph (a), with the exception of a #building# which provides a transition height in accordance with the provisions of subparagraph (3) of this paragraph (a).

(3) <u>Transition height</u>

If the outermost walls of all #stories# of any tower provided in accordance with the tower provisions of subparagraph (4) of this paragraph (a) are individually inscribed within a rectangle where the east-west dimension does not exceed a length of 110 feet, a transition height may be provided above the #building# base in accordance with the provisions of this subparagraph (3).

Above the maximum base height a #street wall# may rise to a maximum transition height equal to two-thirds the height of the #street wall# of the #building# base facing the West 31st Street Extension. Such a transition height shall not exceed a maximum height of 150 feet as measured above the West 31st Street Extension #street line#.

All portions of a transition height shall be set back 30 feet from the #street wall# of the #building# base along the West 31St Street Extension and the #High Line#, except that where towers are provided directly above a portion of the transition height, such a portion of transition height located directly below a tower shall provide setbacks in accordance with the #building# base provisions of subparagraph (2) of this paragraph (a).

All portions of a #building# that exceed the maximum transition height shall comply with the tower provisions of subparagraph (4) of this paragraph (a).

(4) <u>Towers</u>

All #stories# of a #development# or #enlargement# located partially or wholly above a height of 90 feet, or 150 feet if a transition height is provided in accordance with the provisions of subparagraph (3) of this paragraph (a), shall be considered a 'tower' and shall comply with the provisions of this subparagraph (4).

(i) Maximum floor plate

If more than one tower is provided on Site 6, the aggregate gross area of any such tower #stories#, measured at any height, shall not exceed 25,000 square feet.

(ii) <u>Maximum length and height</u>

The outermost walls of all #stories# of a tower, when viewed from above, shall be inscribed within a rectangle where the east-west dimension shall not exceed a length of 160 feet and the north-south dimension shall not exceed a length of 110 feet. Where more than one tower is located on Site 6, each tower shall comply independently with such maximum dimensions.

The #aggregate width of street walls# of all #stories# of a tower facing the West 31st Street Extension or the #High Line# shall not exceed 220 feet within 40 feet of the #street wall# of the #building# base.

If more than one tower is provided on Site 6, such towers shall either be equal in height, or the easternmost tower shall have a height greater than the height of the westernmost tower.

All towers that exceed a height of 350 feet shall provide articulation in accordance with Section 93-569 (Tower top articulation).

(b) Certification to expand Site 6

The area of Site 6, as shown on Map 6 (Subdistrict F Site Plan), may be extended westward by up to 40 feet in order to accommodate a public #school# upon certification of the Chairperson of the City Planning Commission that:

- (1) The Chairperson of the City Planning
 Commission is in receipt of a letter from
 the School Construction Authority that
 describes the need for the additional area;
- (2) The Site and Landscape Plans for the Southwest Open Space have been approved by the Chairperson of the City Planning Commission, pursuant to Section 93-78 (Site and Landscape Plans for Public Access Areas in Subdistrict F);
- (3) No portion of a tower located on Site 6
 extends beyond 395 feet west of the
 Eleventh Avenue #street line#; and
- (4) Any portion of a #building# located beyond 395 feet from the Eleventh Avenue #street line# affects southwesterly view corridors from the Central Open Space towards the Hudson River to the minimum extent necessary to accommodate a public #school#.

93-569 Tower top articulation

All towers that exceed a height of 350 feet shall provide articulation in accordance with this Section.

For the purposes of this Section, a minimum of the uppermost 15 percent of the height of a #building or other structure#, including all rooftop mechanical structures and their required enclosures pursuant to the regulations of paragraph (b) of Section 93-4 1 (Rooftop Regulations), shall henceforth be referred to as the 'Tower Top Zone'. However, chimneys, antennae or decorative spires shall not be considered part of the Tower Top Zone, provided no such structures contain #floor area#.

The height of such #building or other structure# shall be measured from the highest level of the public sidewalk or finished grade located nearest such #building or other structure#.

The Tower Top Zone shall contain an 'Upper Zone' and a 'Lower Zone'. The Lower Zone shall be a minimum of 50 percent of the height of the Tower Top Zone and shall contain tower #stories#. The Upper Zone shall contain the highest tower #story# where #floor area# occupies more than 75 percent of the gross area of such #story#, and any enclosed rooftop mechanical equipment.

For the purposed of this Section 93-569, each tower of a #building or other structure# shall be comprised of four separate tower top elevation views which shall be used to measure compliance with the regulations of this Section. Each elevation view shall have an angle of 90 degrees from another such view.

Each tower top shall provide the following forms of articulation: (a)

 $\underline{\text{Change in the \#building or other structure\# profile}}$

(1) Constructing the profile change boundary

To comply with the provisions of this subparagraph (a)(1), a rectilinear boundary within the Tower Top Zone shall be created in each elevation view to determine the required amount of profile change. In order to construct such boundary, two datum lines shall first be drawn in each elevation view. Such datum lines shall begin at the average outermost edges of those portions of tower floor plates above a height of 350 feet containing #floor area# below the Tower Top Zone, and shall extend upward for the entirety of the height of the #building or other structure#. The rectilinear profile change boundary shall include the portion of these two datum lines within the Tower Top Zone, as well as their intersection with two datum lines indicating the uppermost elevation and the lowermost elevation of the Tower Top Zone. In addition, a datum line shall indicate the boundary between the Upper and Lower Zone, creating a boundary for both the Upper Zone and Lower Zone.

(2) Required profile change

A minimum of 10 percent of the area of the profile change boundary within the Lower Zone shall remain open to the sky in each required elevation view. Such profile change shall begin upward at the lowermost datum line of the Tower Top Zone. In addition, a minimum of 20 percent of the area of the profile change boundary within the Upper Zone shall remain open to the sky in each required elevation view.

However, for portions of a #building or other structure# providing enclosed rooftop mechanical equipment within the Upper Zone, the width (as viewed in elevation) of the lowermost portion of enclosed rooftop mechanical space at that point in elevation which coincides with the uppermost portion of the highest tower #story# shall in no event be reduced beyond 50 percent of the width of such highest tower #story#. Upwards of such a point in elevation, no restriction on maximum width reduction for enclosed rooftops mechanical spaces shall apply.

(b) Change in the #building or other structure lot coverage#

For portions of a #building or other structure# within the Lower Zone, the average #lot coverage # for all tower #stories# within such zone shall not exceed 80 percent of the #lot coverage# of the tower #story# with the largest #lot coverage# below the Tower Top Zone and above a height of 350 feet.

(c) <u>Material continuity</u>

A minimum of ten percent of the surface area of the exterior portion of the facade of the #building or other structure# within the Tower Top Zone, as viewed in elevation, shall be composed of a single material. Such material shall be continuously visible (in each elevation view) from the lowermost datum line of the Tower Top Zone to the uppermost datum line of the Tower Top Zone. However, within each #story# of the Lower Zone, a break in the vertical continuity of the material shall be permitted, provided that the vertical break does not exceed twelve inches.

93-57 Special Permit for Modification of Height and Setback Regulations

Within the #Special Hudson Yards District#, except within C1-7A Districts or C2-5 Districts mapped within R8A Districts, for #developments# or #enlargements# on #zoning lots# with at least 20,000 square feet of #lot area# or #developments# or #enlargements# on any size #zoning lot# that occupy the entire #block# front along a #wide street#, the City Planning Commission may modify the regulations set forth in Sections 93-40 (HEIGHT AND SETBACK REGULATIONS), inclusive, and 93-50 (SPECIAL HEIGHT AND SETBACK REGULATIONS IN SUBDISTRICTS A

THROUGH E), inclusive, provided the Commission finds

MANDATORY IMPROVEMENTS

Sidewalk Widenings

Map 4 (Mandatory Sidewalk Widenings) in Appendix A of this Chapter specifies locations of mandatory sidewalk widenings. The depth of such sidewalk widenings shall be as indicated on Map 4 in Appendix A and shall be measured perpendicular to the #street line#. All sidewalk widenings shall be improved as sidewalks to Department of Transportation standards, at the same level as the adjoining public sidewalks, and shall be accessible to the public at all

PUBLIC ACCESS REQUIREMENTS FOR SPECIAL SITES

93-71

Public Access Areas in the Eastern Rail Yards Subarea A1

(b) Outdoor plaza

Building walls fronting upon the western boundary of the outdoor plaza shall extend along at least 70 percent of the length of the southerly prolongation of the western sidewalk widening line of Hudson Boulevard West and shall rise to a minimum height of 90 feet and a maximum height of 120 feet. Above a height of 120 feet, a setback at least 20 feet in depth is required from such prolongation line. However, such building wall may rise without setback at such prolongation line, provided the aggregate width of such building wall does not exceed 50 percent of the width of such line and provided all other portions of the #building# that exceed a height of 120 feet are set back at least 20 feet from such prolongation line at a height not lower than 90 feet.

The retail and glazing requirements of Section 93-14 (Retail Continuity Along Designated Streets Ground Floor Level Requirements) shall apply to at least 70 percent of the length of all building walls facing each side of the outdoor plaza, except that such retail requirements shall not apply to any #building# containing only #uses# in Use Group 3 or 4 located west of the southerly prolongation of the eastern sidewalk widening line of Hudson Boulevard East and within 220 feet of West 30th Street.

93-75 Publicly Accessible Open Spaces in Subdistrict F

Public access areas in Subdistrict F shall be comprised of publicly accessible open spaces, private streets and pedestrian ways.

Publicly accessible open spaces are listed in this Section 93-75, inclusive. Such publicly accessible open spaces shall be comprised of the Western Open Space, the Central Open Space, the Southwest Open Space, the Northeast Plaza, the Midblock Connection, and the #High Line# as described within this Section 93-75, inclusive. Map 7 (Subdistrict F Public Access Area Plan) in Appendix A of this Chapter identifies the location of publicly accessible open spaces.

General requirements for each publicly accessible open space are set forth within this Section. Design requirements for each publicly accessible open space are set forth in Section 93-77 (Design Criteria for Public Access Areas in Subdistrict F). The phasing and approval process for each publicly accessible open space is set forth in Section 93-78 (Site and Landscape Plans for Public Access Areas in Subdistrict F).

All publicly accessible open spaces listed in this section shall be accessible to the public from the hours of 6:00 am to 1:00am with the exception of the #High Line#, and the Northeast Plaza. The Northeast Plaza shall provide hours of access pursuant to Section 37-727 (Hours of access).

93-751 General requirements for the Western Open Space

A publicly accessible open space, (henceforth referred to as the 'Western Open Space'), shall be provided in Subdistrict F. Such a space shall be open to the sky, except that amenities that are provided in accordance with this Section 93-75, and Section 93-77 (Design Criteria for Public Access Areas in Subdistrict F) shall be permitted to cover a portion of the Western Open Space.

(a) General purpose

The Western Open Space is intended to serve the following purposes:

- (1)To provide a major open space that joins the northern portion of the #High Line# open space network on its west to the open space networks leading to the Hudson Park and Boulevard on its east;
- (2)To provide a large open lawn area overlooking the Hudson River for public use and enjoyment; and
- (3) To provide transition areas that offer shade, supplemental space between the open lawn and surrounding buildings, and connections between surrounding publicly accessible open spaces.

(b) Location and minimum dimensions

The Western Open Space shall be located east of the #High Line#, and encompass the area between Sites 1 and 5 as shown on Map 7 (Subdistrict F Public Access Area Plan). The Western Open Space shall have a minimum easterly boundary of 225 feet as measured from the easterly #street line# of Twelfth Avenue.

(c) Core elements

The Western Open Space shall provide the

following core elements:

(1) Lawn area

An accessible lawn area shall be provided with a minimum area of one acre. Any lawn area located within 40 feet of a #building# wall on Sites 1 or 5 shall not contribute towards this one acre requirement. The required lawn area shall be comprised of the following

- (i) A continuous lawn area shall be provided over a minimum of 75 percent of the required one acre. Such area shall have a maximum slope of three degrees and unobstructed visual access toward the Hudson River.
- (ii) A transitional lawn area may be provided for a maximum of 25 percent of the required one acre of lawn area. Such area need not be continuous, and shall have a maximum slope of 15 degrees. Trees and other plantings shall be permitted in <u>such</u> area.

(2)#High Line# connection

Access to the #High Line# shall be provided along a minimum of 75 feet and a maximum of 150 feet of #High Line# frontage length. Such frontage need not be continuous, however, in order to qualify as unobstructed access that contributes to the minimum 75 foot requirement set forth in this subparagraph (c)(2), a minimum frontage width of five feet is required. Such access need not be opened to the public until the #High Line# is reconstructed as public open space in accordance with the provisions of Section 93-756 (General requirements for the High Line).

(3)Supplemental area

Any space provided in the Western Open Space which does not meet the criteria for lawn area set forth in subparagraph (c)(1) of this Section or the criteria for the #High Line# connection set forth in subparagraph (c)(2) of this Section shall be designated as supplemental area and shall comply with the requirements set forth in this subparagraph (c)(3).

A minimum of 50 percent of the supplemental area shall be landscaped with soft ground cover, and the remaining 50 percent may be paved. At least one tree shall be provided for every 2,000 square feet of supplemental area. Such trees may be distributed anywhere within the supplemental area.

A minimum of two unimpeded paved pedestrian accesses, each with a minimum width of 12 feet, shall be provided in the supplemental area. One such pedestrian access shall link the West 32nd Street Extension's allee to the #High Line#, and the second such pedestrian access shall link the West 31st Street Extension to the #High Line#.

A minimum of one linear foot of seating shall be provided for every 75 square feet of supplemental area. At least 50 percent of such required seating shall provide seatbacks. Such seating may be distributed anywhere within the supplemental area.

Permanent structures such as food or information kiosks, pavilions or public restrooms, may be placed within the supplemental area provided the height of such structures does not exceed 20 feet. The maximum #lot coverage# that all such permanent structures may occupy shall be 400 square feet, and shall be exempt from the definition of #floor area#.

(d) **Transparency**

For portions of #buildings# on Site 1 and Site 5fronting upon the Western Open Space, a minimum of 50 percent of the surface area of the ground floor #street wall# fronting upon the open space shall be treated with clear, un-tinted transparent material.

(e) Permitted encroachments from private streets and

> The Connector and the terminus of the West 32nd Street Extension shall be permitted to encroach upon the supplemental area of the Western Open Space, provided that the Site and Landscape Plans incorporating the private street or pedestrian way are approved in conjunction with the Western Open Space pursuant to Section 93-78 (Site and Landscape Plans for Public Access Areas in Subdistrict F).

93-752 General requirements for the Central Open Space

A publicly accessible open space, (henceforth referred to as the 'Central Open Space'), shall be provided in Subdistrict F. Such a space shall be open to the sky, except that portions of a #building# on Site 3 and amenities that are provided in accordance with this Section 93-75, and Section 93-77 (Design Criteria for Public Access Areas in Subdistrict F),

shall be permitted to cover a portion of the Central Open

General purpose

The Central Open Space is intended to serve the following purposes:

- To serve as a neighborhood open space;
- <u>(2)</u> To provide amenities for area residents, workers, and the general public; and
- <u>(3)</u> To provide areas that offer varied programs, supplemental spaces between amenities and surrounding #buildings# and connections between surrounding publicly accessible open spaces.

(b) Location and dimensions

The Central Open Space shall be located within the area bounded by the West 32nd Street Extension, the West 31st Street Extension, the Connector and Eleventh Avenue, and shall also be comprised of any portion of Sites 3 and 4 which are not covered by #buildings# at the ground level as shown on Map 7 (Subdistrict F Public Access Area Plan).

The Central Open Space shall have a minimum dimension in the north-south direction as measured from the southerly #street line# of the West 32nd Street Extension to the northerly #street line# of the West 31st Street Extension of 175 feet. In addition, the minimum dimension of the Central Open Space in the north-south direction between the northern boundary of Site 3 and the southerly #street line# of the West 32nd Street Extension

The Central Open Space shall have a minimum dimension in the east-west direction as measured from the easterly #street line# of the Connector to the westerly #street line# of Eleventh Avenue of 545 feet. In addition, the minimum dimension of the open space in the east-west direction between the eastern boundary of Site 3 and the western boundary of Site 4 shall be 265 feet.

Within 350 feet of the Eleventh Avenue #street line#, the maximum height of the finished grade of the Central Open Space shall be 45 feet above the Manhattan Datum, which is 2.75 feet above Sea Level. Beyond 350 feet of Eleventh Avenue, the maximum height of the finished grade shall be 47 feet above the Manhattan Datum.

(c) Core elements

The Central Open Space shall provide the following core elements:

(1) Lawn area

An accessible lawn area shall be provided with a minimum aggregate area of 10,000 square feet and a maximum slope of three degrees. Such area need not be continuous. Any lawn area located within 12 feet of a #building# wall on Sites 3 or 4 shall not contribute towards such minimum gross area.

(2)Playground

A playground shall be provided with a minimum area of 10,000 square feet.

(3) $\underline{Supplemental\ area}$

Any space in the Central Open Space other than the required lawn area set forth in subparagraph (c)(1) of this Section or the required playground space set forth in subparagraph (c)(2) of this Section, shall be designated as supplemental area and shall comply with the requirements set forth in this Section.

A minimum of 50 percent of the supplemental area shall be landscaped with soft ground cover, and the remaining 50 percent may be paved. At least one tree shall be provided for every 1,500 square feet of the supplemental area. Such trees may be distributed anywhere <u>within the supplemental area.</u>

A minimum of two unimpeded paved pedestrian accesses, each with a minimum width of 12 feet, shall be provided in the supplemental area. Such pedestrian access shall link the West 31st and West 32nd Street Extensions and be no closer than 150 feet to one another at any point.

A minimum of one linear foot of seating shall be provided for every 75 square feet of supplemental area. At least 50 percent of such required seating shall provide seatbacks. Such seating may be distributed anywhere within the supplemental area.

Within 15 feet of a required sidewalk or pedestrian access, the slope of the supplemental area shall not exceed 7.5 degrees, or a maximum height of two feet. Beyond 15 feet of a required sidewalk or pedestrian access, the slope of the supplemental area shall not exceed 15 degrees.

(d) Permanent structures

Permanent structures, such as food or information kiosks, pavilions or public restrooms may be placed within the Central Open Space, provided the height of such structures does not exceed 20 feet. The maximum #lot coverage# that all such permanent structures may occupy shall be 400 square feet and shall be exempt from the definition of #floor area#.

(e) Transparency

For portions of #buildings# in Site 4 fronting upon the Central Open Space, a minimum of 50 percent of the surface area of the ground floor #street wall# fronting upon the open space shall be treated with clear, un-tinted transparent material.

(f) Permitted encroachments from private streets and pedestrian ways

The Connector and the terminus of the West 31st Street Extension shall be permitted to encroach upon the supplemental area of the Central Open Space, provided that the Site and Landscape Plans incorporating the private street or pedestrian way are approved in conjunction with the Central Open Space pursuant to Section 93-78 (Site and Landscape Plans for Public Access Areas in Subdistrict F).

93-753 General requirements for the Southwest Open Space

A publicly accessible open space, (henceforth referred to as the 'Southwest Open Space'), shall be provided in Subdistrict F. Such accessible open space shall be open to the sky, except that portions of a #building or other structure# on Site 5, the #High Line# and amenities that are provided in accordance with this Section 93-75, and Section 93-77 (Design Criteria for Public Access Areas in Subdistrict F) shall be permitted to cover a portion of the Southwest Open Space.

(a) <u>General purpose</u>

The Southwest Open Space is intended to serve the following purposes:

- (1) To serve as an inviting pedestrian gateway to the Western Rail Yard from open space networks along the Hudson River:
- (2) To provide pedestrian amenities and connections between surrounding public spaces both on and adjacent to the Western Rail Yard; and
- (3) To offer a unique open space experience for pedestrians through the negotiation of the area's grade changes.

(b) <u>Location and minimum dimensions</u>

The Southwest Open Space shall be located within the area bounded by Twelfth Avenue, the Western Open Space, the West 31st Street Extension, Site 6, and West 30th Street, and shall also be comprised of any portion of Site 5 which is not covered by a #building or other structure# at the ground level as shown on Map 7 (Subdistrict F Public Access Area Plan).

The Southwest Open Space shall have a minimum dimension in the east-west direction as measured from the easterly #street line# of Twelfth Avenue to the western boundary of Site 6 of 400 feet. However, if the length of Site 6 is extended to accommodate a public #school# in accordance with the provisions of paragraph (b) of Section 93-568 (Site 6), the minimum dimension of the Southwest Open Space shall be 360 feet.

The Southwest Open Space shall have a minimum dimension in the north-south direction as measured from the northerly #street line# of West 30th Street to the southern boundary of the Western Open Space of 180 feet and a maximum dimension of 200 feet.

(c) <u>Core elements</u>

The Southwest Open Space shall have the following core elements. For the purpose of determining the amount of an amenity to provide in relation to the area of the Southwest Open Space in this paragraph (c), the area of the Southwest Open Space shall exclude the area occupied by a #building or other structure# on Site 5 and the #High Line#.

A minimum of 50 percent of the area of the Southwest Open Space shall be landscaped with soft ground cover, and the remaining 50 percent of the Southwest Open Space may be paved. At least one tree shall be provided for every 1,500 square feet of Southwest Open Space.

An unimpeded paved pedestrian access with a minimum width of 12 feet shall link either Twelfth Avenue or West 30th Street and the West 31st Street Extension. If such pedestrian access contains 'switchbacks' comprised of a series of ascending pedestrian ways, the minimum distance between midpoints of each way, as measured in plan from the northerly edge of one way to the southerly edge of the next ascending way shall be 15 feet.

A second unimpeded paved pedestrian access with a minimum width of 12 feet shall link either Twelfth Avenue or West 30th Street and the #High Line bed# or with an elevator located adjacent to the #High Line# that provides public access to the #High Line bed#. Such access need not be opened to the public until the #High Line# is reconstructed as public open space in accordance with the provisions of Section 93-756.

A minimum of one linear foot of seating shall be provided for every 75 square feet of soft ground cover provided within the Southwest Open Space. At least 50 percent of such required seating shall provide seatbacks.

Permanent structures, such as food or information kiosks, pavilions or public restrooms shall be permitted within the Southwest Open Space provided the height of such structures does not exceed 20 feet. The maximum area #lot coverage# that all such permanent structures may occupy shall be 1,000 square feet, provided that such structures are located entirely west of the #High Line#. Such permanent structures shall be exempt from the definition of #floor area#.

(d) <u>Permitted encroachments from private streets</u>

The terminus of the West 31st Street Extension shall be permitted to encroach upon the Southwestern Open Space, provided that the Site and Landscape Plans for the West 31St Street Extension are approved in conjunction with the Southwestern Open Space pursuant to Section 93-78 (Site and Landscape Plans for Public Access Areas in Subdistrict F).

93-754 General requirements for the Northeast Plaza

A publicly accessible open space, (henceforth referred to as the 'Northeast Plaza'), shall be provided at the intersection of West 33rd Street and Eleventh Avenue, as shown on Map 7 (Subdistrict F Public Access Area Plan). The area of such space shall be at least 2,600 square feet, and shall have a minimum #street# frontage of 40 feet along each #street#. The Northeast Plaza shall be #developed# in accordance with the standards of a #public plaza# as set forth in Section 37-70 (PUBLIC PLAZAS), exclusive of the area dimensions set forth in Section 37-7 12.

93-755 General requirements for the Midblock Connection

A pedestrian way (henceforth referred to as the 'Midblock Connection'), shall be provided between West 33rd Street and the West 32nd Street Extension, (as shown on Map 7 (Subdistrict F Public Access Area Plan).

(a) General purpose

The Midblock Connection is intended to serve the following purposes:

- (1) To provide pedestrian access between
 West 33rd Street and the Western Rail
 Yard Subdistrict F; and
- (2) To provide amenities similar to a through block public plaza.
- (b) <u>Location and dimensions</u>

The entirety of the Midblock Connection shall be located between 335 feet and 455 feet west of the westerly Eleventh Avenue #street line#.

The minimum width of the Midblock Connection, measured in the east-west direction, shall be 60 feet.

(c) <u>Core elements</u>

The Midblock Connection shall provide the following core elements:

- (1) A minimum of one unimpeded pedestrian access, with a minimum width of 12 feet, shall be provided to connect the West 32nd Street Extension with West 33rd Street:
- (2) A minimum of one linear foot of seating shall be provided for every 75 square feet of the Midblock Connection. A minimum of 50 percent of the required seating shall provide seatbacks; and
- (3) A minimum of 20 percent of the gross area of the Midblock Connection shall be landscaped with soft ground cover, and shall provide a minimum of one tree per every 1,500 square feet.

93-756 General requirements for the High Line

For the portion of the #High Line# which is located within the boundary of Subdistrict F, the following provisions shall apply.

(a) <u>General purpose</u>

The #High Line# is intended to serve the following purposes:

- (1) To serve as a continuation of the #High
 Line# public open space to the east and to
 the south of West 30th Street;
- (2) To offer a pedestrian and passive open space experience similar to the #High Line# open space south of West 30th Street, through planting, materials and amenities, while taking into account the nature and character of the Western Rail Yard Subdistrict F; and
- $\begin{array}{c} (3) & \quad & \text{To allow for connections to other public} \\ & \text{areas on the Western Rail Yard} \\ & \text{Subdistrict } F. \end{array}$

(b) <u>Permitted #uses#</u>

Any permitted change of #use# for the #High Line# shall be made pursuant to the provisions of Section 93-10 (USE REGULATIONS).

$(c) \qquad \quad \underline{Core\ Elements}$

The #High Line# open space shall provide amenities including, but not limited to, planting, seating, and lighting designed so as to complement

and be integrated with portions of the #High Line# south of West 30th Street in a manner that provides both visual and pedestrian continuity along the #High Line# open space network. The #High Line# open space shall not be subject to the design criteria for public access areas in Subdistrict F set forth in Section 93-77 (Design Criteria for Public Access Areas in Subdistrict F).

The Site and Landscape Plans for the High Line approved pursuant to Section 93-78 (Site and Landscape Plans for Public Access Areas in Subdistrict F) shall make provision for access points to and from the High Line Open Space, including the public access provided in the Southwest Open Space pursuant to Section 93-753 (General requirements for the Southwest Open Space) and, subject to agreement, shall include support facilities necessary for the operation, maintenance, and public enjoyment of the #High Line# open space located in Subdistrict F, or at other locations north of West 30th Street.

(d) <u>Certification to modify requirements adjacent to the</u> #High Line#

The Chairperson of the City Planning Commission may modify certain regulations on adjacent #development# sites provided that the Chairperson certifies to the Commissioner of Buildings that such a change is necessary in order to provide access to the #High Line# open space, or to accommodate facilities for the #High Line# open space, and that such change is compatible with the character of #developed# portions of the #High Line# south of Word 20th Street

The following regulations may be modified:

- (1) The ground floor level requirements set forth in Section 93-14 (Ground Floor Level Requirements), where applicable;
- (2) The unobstructed five foot separation between the #High Line# and a #street wall# on Sites 1, 5 and 6 required pursuant to paragraph (a) of Section 93-561 (General rules for Subdistrict F) in order to accommodate a pedestrian access way, open to the sky, between the #High Line# and such #building# sites.

 However, the required five foot #street wall# separation from the edge of the #High Line# shall not be modified;
- (3) The #street wall# requirements for Site 6
 set forth in Section 93-562 (Street wall
 regulations for certain streets), only as
 necessary to accommodate pedestrian
 access onto the #High Line#;
- (4) The general requirements for the Western Open Space and the Southwest Open Space set forth in Section 93-75 (Publicly Accessible Open Spaces in Subdistrict F); and
- (5) The general requirements for the 30th Street Corridor set forth in Section 93-76 (Publicly Accessible Private Streets and Pedestrian Ways in Subdistrict F).

Any application for such change shall be included in the application for the Site and Landscape Plans submitted pursuant to the provisions of Section 93-78 (Site and Landscape Plans for Public Access Areas in Subdistrict F) for the #High Line# open space.

93-76 Publicly Accessible Private Streets and Pedestrian Ways in Subdistrict F

Public access areas in Subdistrict F shall be comprised of publicly accessible open spaces, private streets and pedestrian ways.

Publicly accessible private streets and pedestrian ways shall be provided in Subdistrict F in addition to the publicly accessible open spaces required in Section 93-75 (Publicly Accessible Open Spaces in Subdistrict F). Such private streets and pedestrian ways shall be comprised of the West 31st and West 32nd Street Extensions, the West 30th Street Corridor and the Connector. Map 7 (Subdistrict F Public Access Area Plan) in Appendix A of this Chapter identifies the location of these publicly accessible private streets and pedestrian ways.

General requirements for each publicly accessible private street and pedestrian way are set forth within this Section. Design requirements for each publicly accessible private street and pedestrian way are set forth in Section 93-77 (Design Criteria for Public Access Areas in Subdistrict F). The phasing and approval process for each publicly accessible private street and pedestrian way are set forth in Section 93-78 (Site and Landscape Plans for Public Access Areas in Subdistrict F).

Publicly accessible private streets and pedestrian ways listed in this section shall be accessible to the public at all times.

93-761 General requirements for the West 32nd Street Extension

A private street, (henceforth referred to as the 'West 32nd Street Extension'), shall be provided south of and parallel to West 33rd Street

(a) <u>General purpose</u>

The West 32nd Street Extension is intended to serve the following purposes:

(1) To serve as the primary publicly accessible pedestrian and vehicular connection to the Western Rail Yard from Eleventh Avenue;

- (2) To provide an experience substantially similar to active public #streets# in other high- density, mixed-use districts;
- (3) To provide a unique urban park-like experience for an active public street by connecting the Western Open Space and the Eastern Rail Yard plaza with a pedestrian allee; and
- (4) To provide a private street with core elements which are substantially similar to the surrounding public #streets#.

(b) <u>Location and Dimensions</u>

The West 32nd Street Extension shall have its northerly edge located a minimum of 180 feet and a maximum of 200 feet south of the West 33rd Street #street line#, as shown on Map 7 (Subdistrict F Public Access Area Plan), except that a terminus to the West 32nd Street Extension, located west of the Connector shall be permitted to expand beyond the maximum dimensions, provided that such a terminus extends to provide a #building# entrance drive along Site 1, and complies with the provisions set forth in paragraph (e) of Section 93-75 1 (General requirements for the Western Open Space).

(c) <u>Core Elements</u>

The West 32nd Street Extension shall provide the following core elements:

(1) Streets and sidewalk requirements

The West 32nd Street Extension shall be a private street constructed to minimum Department of Transportation and Fire Department standards for public #streets#. Such private street shall consist of a road bed, paved with asphalt, with a minimum width pursuant to the requirements set forth by the Fire Department; a 20 foot minimum sidewalk along its entire northern curb; and a 25 foot minimum sidewalk along its entire southern curb.

(2) <u>Planting and seating requirements for the southern sidewalk and allee</u>

Two trees shall be planted for every 20 feet of southern curb length of the West 32nd Street Extension between Eleventh Avenue and the Connector. Fractions equal to or greater than one-half resulting from this calculation shall be considered to be one tree. Such trees shall be planted at approximately equal intervals along the entire curb length of the West 32nd Street Extension.

Along the southern sidewalk trees shall be planted within five feet of the curb and the southern edge of the sidewalk. One row of trees shall be planted within five feet of the curb and a second row of trees shall be planted within five feet of the southern edge of the sidewalk. This double row of tree planting along the southern sidewalk of the West 32nd Street Extension between Eleventh Avenue and the Connector shall henceforth be referred to as the 'allee', as shown on Map 7 (Subdistrict F Public Access Area Plan). No #development# shall be permitted within 15 feet of the southern edge of the allee.

The allee shall provide a minimum of one linear foot of seating for every 75 square feet of the allee. A minimum of 50 percent of the required seating shall provide seatbacks.

(3) Planting requirements for the northern sidewalk

One tree shall be planted for every 25 feet of curb length of the West 32nd Street Extension along its northern curb between Eleventh Avenue and the Connector. Fractions equal to or greater than one-half resulting from this calculation shall be considered to be one tree. Such trees shall be planted at approximately equal intervals along the entire curb length of the West 32nd Street Extension, until the Connector. Along the northern sidewalk, trees shall be planted within five feet of the curb.

(4) <u>Curb cuts</u>

No curb cuts shall be permitted along the West 32nd Street Extension, except for access to the Connector if required by the Fire Department.

93-762 General requirements for the West 31st Street Extension

A private street, (henceforth referred to as the 'West 31st Street Extension'), shall be provided north of and parallel to West 30th Street.

(a) <u>General purpose</u>

(b)

The West 31st Street Extension is intended to serve the following purposes:

- (1) To serve as a publicly accessible pedestrian and vehicular connection to the Western Rail Yard from Eleventh
- (2) To provide an experience substantially similar to active public #streets# in other high- density, mixed-use districts; and
- (3) To provide a private street with core elements which are substantially similar to the surrounding public #streets#.

Location and Dimensions

The West 31st Street Extension shall have its southerly edge located a minimum of 180 feet and a maximum of 200 feet north of the West 30th Street #street line#, as shown on Map 7 (Subdistrict F Public Access Area Plan), except that a terminus to the West 31st Street Extension, located west of the Connector, shall be permitted to expand beyond the maximum dimensions, provided that such a terminus extends to provide a #building# entrance drive along Site 5, and complies with the provisions set forth in paragraph (d) of Section 93-753 (General requirements for the Southwest Open Space), and/ or paragraph (f) of Section 93-754 (General requirements for the Northeast Plaza) as applicable.

(c) <u>Core Elements</u>

The West 31st Street Extension shall provide the following core elements:

(1) Street and sidewalk requirements

The West 31st Street Extension shall be a private street constructed to minimum Department of Transportation and Fire Department standards for public "streets". Such private street shall consist of a road bed, paved with asphalt, with a minimum width pursuant to requirements set forth by the Fire Department; a 15 foot minimum sidewalk along its entire northern curb; and a 20 foot minimum sidewalk along its entire southern curb.

(2) Planting requirements for sidewalks

One tree shall be planted for every 25 feet of curb length of the West 31st Street Extension between Eleventh Avenue and the Connector. Fractions equal to or greater than one-half resulting from this calculation shall be considered to be one tree. Such trees shall be planted at approximately equal intervals along the entire length of the curb of the private street between Eleventh Avenue and the Connector.

(3) <u>Curb cuts</u>

One curb cut shall be permitted along each side of the West 31st Street Extension. The maximum width of such curb cut shall be 30 feet. A third curb cut accessing the Connector shall be permitted if required by the Fire Department.

93-763 General requirements for the West 30th Street Corridor

A pedestrian way (henceforth referred to as the 'West 30th Street Corridor'), shall be provided along the northerly sidewalk of West 30th Street adjacent to the area below the #High Line#.

(a) <u>General purpose</u>

The West 30th Street Corridor is intended to serve

To serve as a transition space between the #High Line# and the West 30th Street sidewalk;

(2) To allow for active frontages with publicly-accessible open areas for establishments below the #High Line#; and

(3) To provide an overall streetscape design that compliments and provides views of the #High Line# along West 30th Street.

(b) <u>Location and Dimensions</u>

The West 30th Street Corridor shall be located in the area bounded by the #High Line#, Eleventh Avenue, West 30th Street, and the eastern edge of the Southwest Open Space, as shown on Map 7 (Subdistrict F Public Access Area Plan).

In the north-south direction, the West 30th Street Corridor shall extend from the #street wall# of #buildings# beneath the #High Line# facing West 30th Street (which shall coincide with the northerly edge of the southern row of structural columns of the #High Line#) to the northerly #street line# of West 30th Street.

(c) <u>Core Elements</u>

The West 30th Street Corridor shall have the following provisions for its core elements:

- 1) A pedestrian access area at least 10 feet in width shall be provided along the entire length of the West 30th Street Corridor, linking Eleventh Avenue with the sidewalk adjacent to the Southwest Open Space. Such area shall be located a minimum of five feet beyond the northerly curb line of West 30th Street, and shall be free of obstructions;
- (2) Portions between the required pedestrian access area and the #High Line# may be paved or landscaped; and
- (3) Street trees shall be planted within five feet of the northern curb of West 30th
 Street. One tree shall be planted for every 25 feet of curb length. Fractions equal to or greater than one-half resulting from this calculation shall be considered to be one tree. Such trees shall be planted at approximately equal intervals along the entire curb length of the West 30th
 Street.

93-764 General requirements for the Connector

A publicly accessible connection (henceforth referred to as the 'Connector'), shall be provided between the West 32nd Street Extension and the West 31st Street Extension.

(a) <u>General purpose</u>

The Connector is intended to serve the following purposes:

- (1) To serve as a connection between the West 32nd Street Extension and the West 31st Street Extension;
- (2) To provide a space that compliments the surrounding publicly accessible open spaces; and
- (3) To provide an emergency egress connector pursuant to Fire Department standards.

(b) <u>Location and Dimensions</u>

The western #street line# of the Connector shall be located a minimum of 225 feet east of the easterly #street line# of Twelfth Avenue, as shown on Map 7 (Subdistrict F Public Access Area Plan).

(c) <u>Core Elements</u>

The Connector shall provide the following core

- (1) The Connector shall be constructed to minimum Fire Department standards for an emergency egress connection between the West 32nd Street Extension and the West 31st Street Extension, including, but not limited to, the width and materials of paved area, and permitted obstructions within such area; and
- (2) The Connector shall not be located within 15 feet of a #building#.

93-77 Design Criteria for Public Access Areas in Subdistrict F

<u>Public access areas in Subdistrict F shall be comprised of publicly accessible open spaces, private streets and pedestrian ways.</u>

(a) <u>Design Criteria</u>

Where publicly accessible open spaces, with the exception of the #High Line#, private streets and pedestrian ways provide elements listed in this Section 93-77 (Design Criteria for Public Access Areas in Subdistrict F), such elements shall comply with the applicable minimum design standards set forth below as a minimum design standard.

(1) <u>Seating</u>

Seating shall meet the minimum and maximum dimensional standards set forth in paragraphs (1-7) of Section 37-741 (Seating), inclusive.

(2) Planting and trees

Where planting areas are provided, they shall meet the planting bed requirements, and irrigation requirements of Section 37-742 (Planting and trees).

Where trees are provided, they shall meet $\underline{\text{the applicable minimum tree caliper}}$ standards, soil requirements, and irrigation standards set forth in Section $\underline{3\ 7\text{-}742}$ (Planting and trees), except that within the Western Open Space, the Central Open Space, and the Southwest Open Space, the soil requirements for tree planting shall not apply. In lieu thereof, all trees in the Central and Western Open Spaces shall be planted in areas with soil depth of at least five feet. In the Southwest Open Space, all trees shall be planted in continuous planted areas that <u>have a minimum depth of five</u> minimum area of 500 square feet of soil.

(3) <u>Paving</u>

Paving, exclusive of the required asphalt paving of the West 31st and West 32nd Street Extension roadbeds shall meet the minimum standards set forth in Section 37-718 (Paving).

(4) <u>Steps</u>

Steps shall meet the minimum dimensional standards set forth in Section 37-725 (Steps).

(5) <u>Kiosks and open air cafes</u>

Kiosks or open air cafés shall meet the operational and service requirements listed in paragraphs (a) and (b) of Section 37-73 (Kiosks and Open Air Cafes). Seating provided as part of an open air café shall not count towards meeting the seating requirements of a public access area listed in Section 93-75 (Publicly Accessible Open Spaces in Subdistrict F).

(6) Standards of accessibility for persons with

All publicly accessible open spaces, private streets and pedestrian ways shall

be designed pursuant to the standards of accessibility for persons with disabilities set forth in Section 37-728 (Standards of accessibility for persons with disabilities).

(7) <u>Lighting and electrical power</u>

All publicly accessible open spaces, private streets and pedestrian ways shall provide lighting and electrical power pursuant to the standards set forth in Section 37-743 (Lighting and electrical power).

(8) <u>Litter receptacles</u>

All publicly accessible open spaces, private streets and pedestrian ways shall provide litter receptacles pursuant to the standards set forth in Section 37-744 (Litter receptacles).

(9) <u>Bicycle parking</u>

Bicycle racks sufficient to accommodate at least 25 bicycle parking spaces shall be provided in the Southwest Open Space. Bicycle racks sufficient to accommodate at least 30 bicycle parking spaces shall be provided in the Central Open Space, and bicycle racks sufficient to accommodate at least 33 bicycle parking spaces shall be provided in the Western Open Space. Such racks shall be located adjacent to a paved circulation path within the open space or in public sidewalks adjacent to the open space.

(10) Playgrounds and additional amenities

Where playgrounds and additional amenities are provided in publicly accessible open spaces, such amenities shall be designed pursuant to the standards set forth in Section 37-748 (Additional amenities).

(11) Signs

All open spaces within the publicly accessible open spaces shall provide open space signage pursuant to the standards set forth in Section 37-75 1 (Public space signage systems).

(12) <u>Canopies, awnings and marquees</u>

Where #buildings# front onto publicly accessible open spaces, private streets and pedestrian ways, canopies, awnings and marquees shall be permitted pursuant to the standards set forth in paragraph (c) of Section 37-726 (Permitted obstructions).

(13) <u>Gates and fences</u>

Gates, fences or other barriers shall be permitted at the perimeter of any playgrounds, tot lots, or dog runs provided as part of a publicly accessible open space or pedestrian way. Additional gates, fences or other barriers shall be permitted in the Midblock Connection, the Southwest Open Space and the #High Line# only as approved as part of the Site and Landscape Plans submitted pursuant to Section 93-78 (Site and Landscape Plans for Public Access Areas in Subdistrict F).

Such gates, fences or other barriers shall have a maximum height of 48 inches as measured from the adjoining grade level, and shall be at least 70 percent open. However, where gates, fences or other barriers are mounted on a solid curb, such minimum transparency shall not include the surface area of the curb, provided that the height of such curb does not exceed six inches.

<u>Chain link fencing or barbed or razor wire shall not be permitted.</u>

(14) <u>Public restrooms</u>

At least one public restroom shall be provided to serve either the Central Open Space or the Western Open Space, whichever is #developed# first pursuant to the provisions of Section 93-78 (Site and Landscape Plans for Public Access Areas in Subdistrict F). Such public restroom shall provide separate restroom spaces for each gender, and may be located in either the publicly accessible open space or within the ground floor of any adjacent #building#.

(b) <u>Maintenance</u>

The owner of each of Sites 1 through 6 in Subdistrict F shall be responsible for the maintenance of the all publicly accessible open spaces, private streets and pedestrian ways, including, but not limited to, litter control, management of pigeons and rodents, maintenance of required lighting levels, and the care and replacement of furnishings and vegetation within the portion of the Subdistrict associated with such Site in the phased #development# provided in the Site and Landscape Plans required pursuant to Section 93-78 (Site and Landscape Plans for Public Access Areas in Subdistrict F). Notwithstanding the foregoing, maintenance of the #High Line# shall be governed by such agreements as are entered into with respect thereto.

(c) <u>Interim #use#</u>

Open #uses# listed in Use Group 4B, with the exception of 'Cemeteries' and 'Golf courses' shall be permitted as interim #uses# within the designated

boundary of any public access area described in Sections 93-75 (Publicly Accessible Open Spaces in Subdistrict F) or 93-76 (Publicly Accessible Private Streets and Pedestrian Ways in Subdistrict F) with the exception of the #High Line# open space, or within the designated boundary of any #building# site described in Section 93-56 (Special Height and Setback Regulations for Subdistrict F). Such interim #uses# may be #developed# prior to the approval of the Site and Landscape Plans for the public access area in which it is located, and may continue until such time as #development# commences on such public access area pursuant to the approved Site and Landscape Plans. Any such interim #uses# shall be open to and usable by the public, and may include temporary structures, provided that all associated #floor area# is appurtenant to the interim #use#.

93-78 <u>Site and Landscape Plans for Public Access Areas in</u> Subdistrict F

Public access areas in Subdistrict F shall be comprised of publicly accessible open spaces, private streets and pedestrian ways.

All publicly accessible open spaces, or portions thereof listed in Section 93-75 (Publicly Accessible Open Spaces in Subdistrict F), and private streets and pedestrian ways, or portions thereof listed in Section 93-76 (Publicly Accessible Private Streets and Pedestrian Ways in Subdistrict F), shall comply with the following provisions:

- (a) No #building# permit shall be issued for any #development# or #enlargement# within Subdistrict F unless the Chairperson of the City Planning Commission has certified to the Commissioner of Buildings that the Site and Landscape Plans for the Subdistrict F Public Access Area have been approved by the Chairperson pursuant to the provisions of this Section 93-78. Notwithstanding the foregoing, the Chairperson shall allow for the phased #development# of public access areas or portions thereof upon certification to the Commissioner of Buildings that Site and Landscape Plans have been submitted that provide for the completion of public access areas in association with the #development# or #enlargement# of a #building# or #buildings# within each phase.
- (b) An application under this section shall be filed with the Chairperson of the City Planning Commission and such application shall include:
 - (1) A Site Plan indicating the area and dimensions of the public access area or portions thereof and the location of all proposed #buildings# in the phase subject to the application;

(d)

- (2) A Landscape Plan, prepared by a registered landscape architect for the public access area or portions thereof in the phase subject to the application; and
- (3) <u>A report to the Chairperson</u> <u>demonstrating:</u>
 - (i) That the Site and Landscape
 Plans have been presented by
 the applicant to the affected
 Community Board, City Council
 Member and Borough President
 and the Community Board, City
 Council Member and Borough
 President have had at least 60
 days to review; and
 - (ii) That any comments and recommendations of the affected Community Board, City Council Member and Borough President have been considered by the applicant, as set forth in a written response to such comments or recommendations. Where design modifications have been made in response to such recommendations, the report shall identify how the design has been modified.
- (c) The Chairperson of the City Planning Commission shall approve the Site and Landscape Plans within 45 days following filing provided that the following provisions are met:
 - (1) That the Site and Landscape Plans provide for the improvement of the public access area or portions thereof which, taking into account relevant considerations relating to platform construction and engineering:
 - (i) Are of sufficient size to provide a valuable public amenity and promote site access for the benefit of residents and/ or workers in the #buildings# in the phase to which they relate as well as for the general public; and
 - (ii) Are appropriately sited and located in suitable proximity to the #building# locations in the phase to which they relate.
 - (2) That the Site and Landscape Plans are consistent with the general purposes and contain the core elements listed in Section 93-75 (Publicly Accessible Open Spaces in Subdistrict F) and Section 93-76 (Publicly Accessible Private Streets and Pedestrian Ways in Subdistrict F), inclusive;
 - (3) That all elements in the Site and
 Landscape Plans comply with the design
 criteria as set forth in Section 93-77
 (Design Criteria for Open Spaces in
 Subdistrict F), or, in the case of the #High
 Line#, that the elements in the Landscape
 Plan comply with the criteria set forth in
 paragraph (c) of Section 93-756 (General

- requirements for the #High Line#);
 That the Site and Landscape Plans are consistent and appropriate in relation to any previously approved Landscape Plan for other phases and in relation to conceptual plans for future phases, as applicable;
- (5) That the level of public amenity provided in the Landscape Plan is equal to or better than the level of public amenity provided in #public plazas developed# under the standards of Section 37-70 (PUBLIC PLAZAS), or, in the case of the #High Line#, than the level of public amenity provided on #developed# portions of the #High Line# south of West 30th Street. All public amenities that are provided in the Landscape Plan shall take into account the nature and character of the Subdistrict F public access areas; and
- That a maintenance plan including any necessary maintenance facilities for the public access area or portions thereof in the phase has been established that will ensure compliance with the provisions of paragraph (b) of Section 93-77 (Design Criteria for Public Access Areas in Subdistrict F).

Approved Site and Landscape Plans shall be set forth in an instrument in a form acceptable to the City, including such provisions as are necessary to ensure compliance with the provisions of this Section. Such instrument shall be filed and duly recorded in the Borough Office of the City Register of the City of New York and indexed against the property. Such filing and recording of the instrument shall be a precondition for the Chairperson's certification to the Department of Buildings under this Section. The recording information shall be included on the certificate of occupancy for any #building#, or portion thereof, on the #zoning lot# issued after the recording date.

No temporary certificate of occupancy from the Department of Buildings may be issued for any portion of a #development# or #enlargement# within a phase until the Chairperson of the City Planning Commission certifies to the Department of Buildings that the public access area, or portions thereof associated with such phase, is substantially complete and in accordance with the Site and Landscape Plans, and that such public access area, or portions thereof are open to and useable by the public. No permanent certificate of occupancy from the Department of Buildings may be issued for any portion of such #development# or #enlargement# until the Chairperson certifies to the Department of Buildings that the public access areas, or portions thereof are fully complete, and that all requirements of this Section 93-78 have been met in accordance with the Site and Landscape Plans for the public access area, or portions thereof associated with such phase. Notwithstanding the foregoing, in the event that a Temporary Public Access Area Plan is approved pursuant to Section 93-782 (Certification to temporarily modify public access areas for construction staging), no temporary certificate of occupancy from the Department of Buildings may be issued for any portion of a #development# or #enlargement# within the phase until the Chairperson certifies to the Department of Buildings that the public access area, or portions thereof associated with such phase, is substantially complete and in accordance with such Temporary Public Access Area Plan, and the public access area or portions thereof are open and useable by the public. No permanent certificate of occupancy from the Department of Buildings that the public access area, or portions thereof associated with the phase previously improved pursuant to the Temporary Public Access Area Plan has been fully completed in accordance with the Site and Landscape Plans thereof are open to and useable by the public.

(e) Where a phase of #development# results in all #building# sites in Subdistrict F, as shown on Map 6 (Subdistrict F Site Plan), having been #developed# in whole or in part pursuant to the provisions of Section 93-56 (Special Height and Setback Regulations in Subdistrict F), the Department of Buildings shall not issue a certificate of occupancy for the last #building# of such phase unless and until the Chairperson certifies to the Commissioner of Buildings that all public access areas within Subdistrict F are substantially complete, and are open to and useable by the public. However, in the event that the Site and Landscape Plans for the #High Line# open space have not been approved pursuant to paragraph (c) of this Section 93-78 at the time such last #building# is eligible for a certificate of occupancy, the Department of Buildings shall issue such certificate of occupancy upon certification of the Chairperson that all public access areas other than the #High Line# open space are substantially complete.

93-781 Certification to modify general requirements of public access areas for ventilation demands

The Chairperson of the City Planning Commission may modify the general requirements of the publicly accessible open spaces listed in Section 93-75 (Publicly Accessible Open Spaces in Subdistrict F), and private streets and pedestrian ways listed in Section 93-76 (Publicly Accessible Private Streets and Pedestrian Ways in Subdistrict F) provided that the Chairperson certifies to the Commissioner of Buildings that such a change is necessary to accommodate unforeseen ventilation demands within the Western Rail Yard. In addition to the Site and Landscape Plans required pursuant to Section 93-78 (Site and Landscape Plans for Public Access Areas in Subdistrict F), a Mechanical Plan shall be provided demonstrating the need to modify such general requirements.

93-782

Certification to temporarily modify public access areas for construction staging

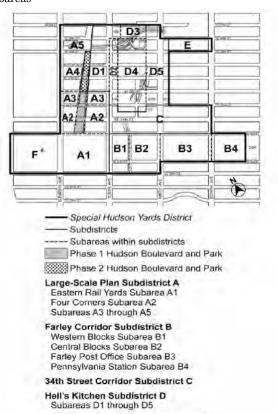
In the event that the applicant demonstrates to the satisfaction of the Chairperson of the City Planning Commission that a public access area will be required for construction staging or similar activities in a future phase of #development# or #enlargement#, the application for the Site and Landscape Plans may be accompanied by a request for approval of a Temporary Public Access Area Plan for the public access area which may include fewer than all core elements required as part of a phase of #development# or #enlargement# of such public access area pursuant to #enlargement# of such public access area pursuant to subparagraph (c)(2) of Section 93-78 (Site and Landscape Plans for Public Access Areas in Subdistrict F), as necessary to accommodate such future construction staging or similar activities. Such Temporary Public Access Area Plan shall be subject to review and approval in the same manner as the Site and Landscape Plans pursuant Section 93-78 (Site and Landscape Plans for Public Access Areas in Subdistrict F), and if approved pursuant thereto, shall be implemented and remain in effect only for the period necessary to accommodate the need for use of the public access area for construction staging or similar activities in a future phase of #development# or #enlargement#. Following the expiration of such period, the Site and Landscape Plans including all core elements for such public access area shall be implemented.

OFF-STREET PARKING REGULATIONS

In Subdistricts A-E, the The regulations governing permitted and required #accessory# off-street parking spaces of Article I, Chapter 3 (Comprehensive Off-Street Parking Regulations in Community Districts 1, 2, 3, 4, 5, 6, 7 and 8 in the Borough of Manhattan and a Portion of Community Districts 1 and 2 in the Borough of Queens) and Article II, Chapter 5; Article III, Chapter 6; and Article IV, Chapter 4 (Accessory Off-Street Parking and Loading Regulations) shall not apply except as set forth in this Section. In lieu thereof, the provisions of this Section inclusive shall apply provisions of this Section, inclusive, shall apply.

In Subdistrict F, the regulations of Article I, Chapter 3 shall

Map 1 Soecial Hudson Yards District, Subdistricts and Subareas



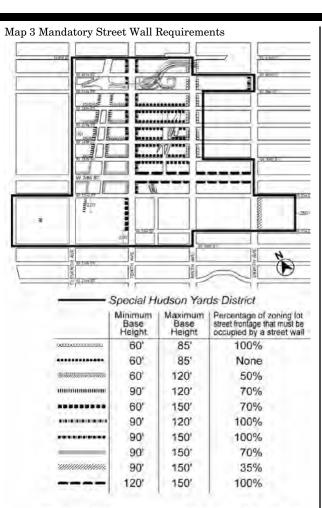
*For Site locations and permitted dimensions within Subdistrict F See Map 6 Map 2 Mandatory Ground Floor Retail

South of Port Authority Subdistrict E

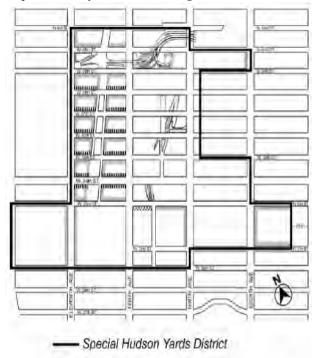
Western Rail Yard Subdistrict F



*For Mandatory Ground Floor requirements of Subdistrict F See Map 8



*For Street Wall requirements of Subdistrict F See Map 9 Map 4 Mandatory Sidewalk Widenings



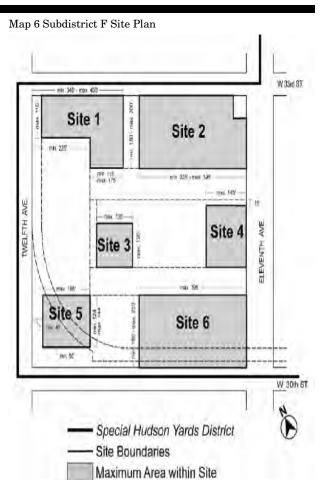
ununun 10' Sidewalk widening

5' Sidewalk widening

5' Sidewalk widening required if more than 75% of the total floor area existing on the zoning lot on January 19, 2005 is demolished

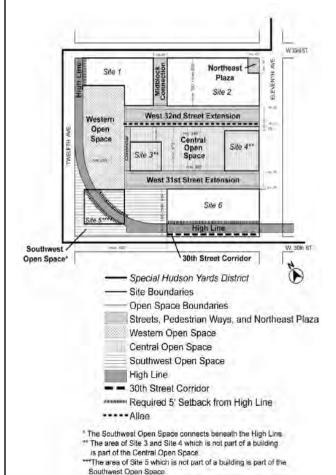
Map 5 Transit Easements and Subway Entrances



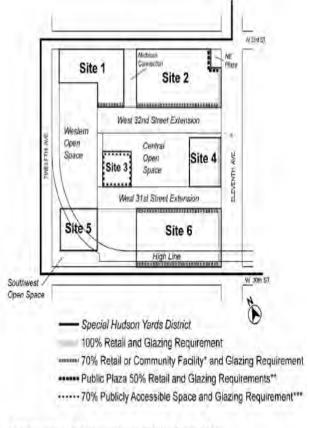


Map 7 Subdistrict F Public Access Area Plan

Open Space Boundaries



Map 8 Subdistrict F Mandatory Ground Floor Requirements

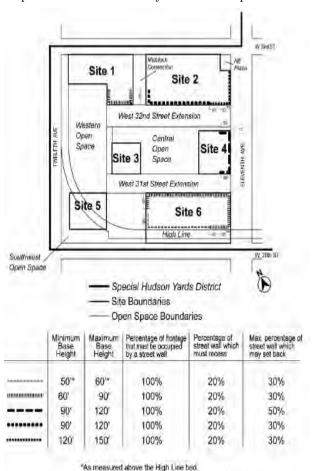


*Additional uses permitted pursuant to paragraph (b)(2) of Section 93-14.

*Retail and glazing requirements pursuant to Section 37-76.

"Publicly accessible space and glazing requirements pursuant to paragraph (a) of Section 93-565.

Map 9 Subdistrict F Mandatory Street Wall Requirements



Street wall must continue within 80 feet of 11th Ave. but may continue to within 100 feet of 11th Ave.

WESTERN RAIL YARD

MANHATTAN CB - 4 C 090435 ZSM

Application submitted by RG WRY LLC pursuant to Sections 197-c and 201 of the New York City Charter for the grant of a special permit pursuant to Sections 93-052 and 13-561 of the Zoning Resolution to allow an attended accessory parking garage (North Parking Garage) with a maximum capacity of 1100 spaces on portions of the ground floor and plaza level of a proposed mixed-use development on property bounded by West 33rd Street, Eleventh Avenue, West 30th Street, and Twelfth Avenue (Block 676, Lot 3), in a C6-4 District, within the Special Hudson Yards District

WESTERN RAIL YARD MANHATTAN CB - 4 C 090436 ZSM

Application submitted by RG WRY LLC pursuant to Sections 197-c and 201 of the New York City Charter for the grant of a special permit pursuant to Sections 93-052 and 13-561 of the Zoning Resolution to allow an attended accessory parking garage (South Parking Garage) with a maximum capacity of 800 spaces on portions of the plaza level, mezzanine 1 level, mezzanine 2 level and cellar level of a proposed mixed-use development on property bounded by West 33rd Street, Eleventh Avenue, West 30th Street, and Twelfth Avenue (Block 676, Lot 3), in a C6-4 District, within the Special Hudson Yards District.

1800 WILLIAMSBRIDGE ROAD **BRONX CB - 11** M 770073 (A) ZMX

Application submitted by FGP West Street LLC for a modification to Restrictive Declaration D-28 (C 770073 ZMX) involving property located at 1800 Williamsbridge Road (Block 4200, Lots 35 and 46), in an R4/C1-2 District.

WEST 129TH STREET ZONING CHANGE

MANHATTAN CB - 9 C 080039 ZMM Application submitted by West 129th Street Realty I LLC

and West 129th Street Realty II LLC pursuant to Sections 197-c and 201 of the New York City Charter for an amendment of the Zoning Map, Section No. 6a:

- changing from an R7-2 District to an R7A District 1. property bounded by:
 - West 130th Street, a line 100 feet easterly a. of Amsterdam Avenue, West 129th Street, and Amsterdam Avenue; and
 - West 130th Street, Convent Avenue, West b. 129th Street, a line 100 feet westerly of Convent Avenue; and
- changing from an M1-1 District to an R7A District 2. property bounded by West 130th Street, a line 100 feet westerly of Convent Avenue, West 129th Street, and a line 100 feet easterly of Amsterdam

as shown on a diagram (for illustrative purposes only) dated June 1, 2009, and subject to the conditions of CEQR Declaration E-239.

131-7 BERRY STREET ZONING CHANGE **BROOKLYN CB - 9** C 090096 ZMK

Application submitted by Tibetan LLC pursuant to Sections 197-c and 201 of the New York City Charter for an amendment of the Zoning Map, Section No. 12c, by establishing within an existing R6B District a C2-4 District bounded by North 7th Street, a line 100 feet southeasterly of Berry Street, a line midway between North 6th Street and North 7th Street, and Berry Street, Borough of, as shown on a diagram (for illustrative purposes only) dated June 1, 2009.

CAFÉ SELECT

MANHATTAN CB - 2 20095546 TCM

Application pursuant to Section 20-226 of the Administrative Code of the City of New York, concerning the petition of 212 Lafayette Associates, LLC, d/b/a Café Select, for a revocable consent to establish, maintain and operate an unenclosed

small sidewalk café at 212 Lafayette Street.

CIVETTA

MANHATTAN CB - 2 20105053 TCM

Application pursuant to Section 20-226 of the Administrative Code of the City of New York, concerning the petition of 98 Kenmare Restaurant Group, LLC, d/b/a Civetta, for a revocable consent to establish, maintain and operate an unenclosed sidewalk café at 98 Kenmare Street

The Subcommittee on Landmarks, Public Siting and Maritime Uses will hold a public hearing in the Council Committee Room, City Hall, New York City, New York 10007, commencing at 11:00 A.M. on Thursday, November 12, 2009.

The Subcommittee on Planning, Dispositions and Concessions will hold a public hearing on the following matters in the Council Committee Room, City Hall, New York City, New York 10007, commencing at 1:00 P.M. on Thursday, November 12,

BROADWAY TRIANGLE URBAN RENEWAL AREA **BROOKLYN CB-1** C 090413 ZMK

Application submitted by the NYC Department of Housing Preservation and Development pursuant to Sections 197-c and 201 of the New York City Charter for an amendment of the Zoning Map, Section No. 13b:

- changing from a C8-2 District to an R6A District 1. property bounded by Lynch Street, Broadway, Middleton Street and its northeasterly centerline prolongation, and Union Avenue;
- changing from an M1-2 District to an R6A District 2. property bounded by Middleton Street, Throop Avenue, Walton Street, Harrison Avenue, and Union Avenue:
- changing from an M3-1 District to an R6A District 3. property bounded by Lorimer Street, Harrison Avenue, the southwesterly centerline prolongation of Walton Street, and Union Avenue;
- changing from an M1-2 District to an R7A District property bounded by Walton Street, Throop Avenue, Whipple Street, Flushing Avenue, and Harrison Avenue;
- changing from an M1-2 District to a C4-3 District property bounded by Whipple Street, Throop Avenue, and Flushing Avenue;
- establishing within a proposed R6A a C2-4 District 6. bounded by Lynch Street, Broadway, the northeasterly centerline prolongation of Middleton Street, Throop Avenue, Lorimer Street, a line 100 feet southwesterly of Throop Avenue, a line midway between Lynch Street and Middleton Street, a line 100 feet northeasterly of Union Avenue, a line 100 feet northeasterly of Harrison Avenue, Lorimer Street, Harrison Avenue, the southwesterly centerline prolongation of Walton Street, and Union
- 7. establishing within a proposed R7A a C2-4 District
 - Walton Street, Throop Avenue, Bartlett Street, and a line 100 feet southwesterly of Throop Avenue; and
 - Walton Street, a line 100 feet b. northeasterly of Harrison Avenue, a line 100 feet northerly of Flushing Avenue, a line perpendicular to the northwesterly street line of Whipple Street distant 50feet northeasterly (as measured along the street line) from the point of intersection of the northwesterly street line of Whipple Street and the northerly street line of Flushing Avenue, Whipple Street, Flushing Avenue, and Harrison Avenue;

Borough of Brooklyn, Community District1, as shown on a diagram (for illustrative purposes only), dated May 18, 2009, and subject to the conditions of CEQR Declaration E-238.

BROADWAY TRIANGLE URBAN RENEWAL AREA N 090414 ZRK **BROOKLYN CB - 1**

Application submitted by the Department of Housing Development pursuant to S New York City Charter, for an amendment of the Zoning Resolution of the City of New York, relating to Article II, Chapter 3 (Bulk regulations for Residential Buildings in Residence Districts), Section 23-90, inclusive, relating to the extension of the Inclusionary Housing Program to proposed R6A and R7A districts, in Community District 1, Borough of Brooklyn.

Matter in <u>underline</u> is new, to be added; Matter in strikeout is old, to be deleted; Mater in # # is defined in Section 12-10; * * indicates where unchanged text appears in the Zoning Resolution

APPENDIX F (7/29/09) INCLUSIONARY HOUSING DESIGNATED AREAS

The boundaries of #Inclusionary Housing designated areas# are shown on the maps listed in this Appendix F. The #Residence Districts# listed for such areas shall include #Commercial Districts# where #residential buildings# or the #residential# portion of #mixed buildings# are governed by #bulk# regulations of such #residence districts#.

* * * **Brooklyn, Community District 1**

In Waterfront Access Plan BK-1, as set forth in Section 62-352, and in the R6, R6A, R6B, R7A and R7-3 Districts PROPOSED NEW MAP

<u>Map 4</u>



Portion of Community District 1, Brooklyn

BROADWAY TRIANGLE URBAN RENEWAL AREA BROOKLYN CB - 1 C 090415 HUK

Application submitted by the Department of Housing Preservation and Development (HPD), pursuant to Section 505 of Article 15 of the General Municipal (Urban Renewal) Law of New York State and Section 197-c of the New York City Charter, for the First Amended Broadway Triangle Urban Renewal Plan for the Broadway Triangle Urban Renewal Area.

The First Amendment updates the land use of existing Sites 4A, 4B, 7A, and 7B from industrial to residential (the remaining industrial sites, 1A, 1B, 2 and 3 are being dedesignated since these sites were not acquired pursuant to the Plan – the plan no longer includes any industrial sites); three privately owned properties, Block 2272, Lots 45, 46 and 147, are being acquired and added to existing Sites 7A and 7B to form a new Site 4; the plan no longer includes a commercial or public/semi-public land use; sites were renumbered to reflect site de-designations and reconfigurations; the boundary of the area has been modified to reflect site de-designations, and the language and format of the Plan have been revised to conform with HPD's current format for urban renewal plans; to facilitate the development of six sites containing residential, commercial and community facility uses within the Broadway Triangle Renewal Area Community District 1, Borough of Brooklyn.

BROADWAY TRIANGLE URBAN RENEWAL AREA BROOKLYN CB - 1 _____ C 090416 HA Application submitted by the Department of Housing Preservation and Development (HPD):

pursuant to Article 16 of the General Municipal 1) Law of New York State for:

the designation of property located at:

| | / | r i g r i r i g |
|-------|-----|--|
| BLOCK | LOT | ADDRESS (UR Site Number and Name) |
| 2269 | 14 | 68 Gerry Street : p/o Site 4 (Broadway Triangle Urban Renewal Area) |
| 2269 | 16 | 72 Gerry Street (p/o Site 4 Broadway Triangle Urban Renewal Area) |
| 2269 | 17 | 74 Gerry Street (p/o Site 4 Broadway Triangle Urban Renewal Area) |
| 2269 | 18 | 76 Gerry Street (p/o Site 4 Broadway Triangle Urban Renewal Area) |
| 2269 | 19 | 78 Gerry Street (p/o Site 4 Broadway Triangle Urban Renewal Area) |
| 2269 | 23 | 86 Gerry Street (p/o Site 4 Broadway Triangle Urban Renewal Area) |
| 2269 | 24 | 88 Gerry Street (p/o Site 4 Broadway Triangle Urban Renewal Area) |
| 2269 | 25 | 90-92 Gerry Street (p/o Site 4 Broadway Triangle Urban Renewal Area) |
| 2269 | 27 | 84 Throop Avenue (p/o Site 4 Broadway Triangle Urban Renewal Area) |
| 2269 | 28 | 86 Throop Avenue (p/o Site 4 Broadway Triangle Urban Renewal Area) |
| 2269 | 29 | 88 Throop Avenue (p/o Site 4 Broadway Triangle Urban Renewal Area) |
| 2269 | 30 | 90 Throop Avenue (p/o Site 4 Broadway Triangle Urban Renewal Area) |
| 2269 | 31 | 92-94 Throop Avenue (p/o Site 4 Broadway Triangle Urban Renewal Area) |
| 2269 | 33 | 69 Bartlett Street (p/o Site 4 Broadway Triangle Urban Renewal Area) |
| 2269 | 35 | 65 Bartlett Street (p/o Site 4 Broadway Triangle Urban Renewal Area) |
| 2269 | 36 | 59-63 Bartlett Street(p/o Site 4 Broadway Triangle Urban Renewal Area) |
| 2269 | 39 | 57 Bartlett Street (p/o Site 4 Broadway Triangle Urban Renewal Area) |
| 2269 | 40 | 55 Bartlett Street (p/o Site 4 Broadway Triangle Urban Renewal Area) |
| 2269 | 41 | 53 Bartlett Street (p/o Site 4 Broadway Triangle Urban Renewal Area) |
| 2269 | 42 | 51 Bartlett Street (p/o Site 4 Broadway Triangle Urban Renewal Area) |
| 2269 | 43 | 47 Bartlett Street (p/o Site 4 Broadway Triangle Urban Renewal Area) |
| 2269 | 45 | 43-45 Bartlett Street (p/o Site 4 Broadway Triangle Urban Renewal Area) |
| 2269 | 47 | 41 Bartlett Street (p/o Site 4 Broadway Triangle Urban Renewal Area) |
| 2269 | 48 | 39 Bartlett Street (p/o Site 4 Broadway Triangle Urban Renewal Area) |
| 2269 | 49 | 37 Bartlett Street (p/o Site 4 Broadway Triangle Urban Renewal Area) |
| 2269 | 50 | 35 Bartlett Street (p/o Site 4 Broadway Triangle Urban Renewal Area) |
| 2272 | 11 | 34-3 6 Bartlett Street (p/o Site 7A Broadway Triangle Urban Renewal Area) |

within the areas shown on the following Maps 1, 2, and 3 and 4:

2272

2272

45

46

11 Whipple Street

9 Whipple Street

| 2272 | 49 | 669 Flushing Avenue (p/o Site 7B Broadway Triangle |
|------|-----|--|
| | | Urban Renewal Area) |
| 2272 | 51 | 667 Flushing Avenue (p/o Site 7B Broadway Triangle |
| | | Urban Renewal Area) |
| 2272 | 52 | 665 Flushing Avenue (p/o Site 7B Broadway Triangle |
| | | Urban Renewal Area |
| 2272 | 53 | 663 Flushing Avenue (p/o Site 7B Broadway Triangle |
| | | Urban Renewal Area |
| 2272 | 108 | 24 Bartlett Avenue (p/o Site 7B Broadway Triangle |
| | | Urban Renewal Area |
| 2272 | 147 | 5 Whipple Street |
| | | |

as an Urban Development Action Area; and

an Urban Development Action Area b) Project for such area; and

2) pursuant to Section 197-c of the New York City Charter for the disposition of such property to a developer to be selected by HPD;

to facilitate the development of six sites, tentatively known as Broadway Triangle, with approximately 488 residential units, commercial and community facility uses.

CYPRESS VILLAGE BROOKLYN CB - 5 Application C 100014 HAK

Application submitted by the Department of Housing Preservation and Development (HPD):

- 1) pursuant to Article 16 of the General Municipal Law of New York State for:
 - the designation of property located at 371 Van Siclen Avenue (Block 4026, Lot 2), as an Urban Development Action Area; and a)
 - b) an Urban Development Action Area Project for such area; and
- pursuant to Section 197-c of the New York City Charter for the disposition of such property to a 2) developer to be selected by HPD;

to facilitate development of a four-story building, tentatively known as Cypress Village, with approximately 8 residential units, to be developed under the Department of Housing Preservation and Development's New Foundations Program.

HEARING BY THE COMMITTEE ON RULES, PRIVILEGES AND ELECTIONS

THE COMMITTEE ON RULES, PRIVILEGES AND ELECTIONS WILL HOLD A HEARING ON MONDAY, NOVEMBER 16, 2009, AT 10:30 A.M. IN THE COUNCIL CHAMBERS, CITY HALL, NEW YORK, NEW YORK 10007 ON THE FOLLOWING MATTER:

Council Recommendation

Pre-considered M, Kimberley A. Hayes, a candidate for recommendation by the Council to the Youth Board, pursuant to § 734 of the New York City Charter. If Ms. Hayes is recommended by the Council and subsequently appointed by the Mayor, she will be eligible to serve for an undefined term.

AND SUCH OTHER BUSINESS AS MAY BE NECESSARY

A Calendar of speakers will be established in advance. Persons interested in being heard should write to the Honorable Christine C. Quinn, Speaker of the City Council, City Hall, New York, New York 10007, setting forth their name, representation and viewpoints.

Michael M. McSweeney City Clerk, Clerk of the Council

CITY PLANNING COMMISSION

■ PUBLIC HEARINGS

NOTICE IS HEREBY GIVEN THAT RESOLUTIONS Have been adopted by the City Planning Commission scheduling public hearings on the following matters to be held at Spector Hall, 22 Reade Street New York, New York, on Wednesday, November 18, 2009, commencing at 10:00 A.M

BOROUGH OF THE BRONX WEBSTER AVENUE REZONING

C 090397 ZMX IN THE MATTER OF an application submitted by Webster

Commons, LLC pursuant to Sections 197-c and 201 of the New York City Charter for an amendment of the Zoning Map, Section No. 1d, by changing from an R6 District to an R7X District property bounded by Webster Avenue, a line 1,910 feet northerly of East Gun Hill Road, the westerly boundary of a railroad right-of-way (New York and Harlem Line), and a line 800 feet northerly of East Gun Hill Road, as shown on a diagram (for illustrative purposes only) dated August 17, 2009, and subject to the conditions of CEQR Declaration

YVETTE V. GRUEL, Calendar Officer City Planning Commission 22 Reade Street, Room 2E New York, New York 10007 Telephone (212) 720-3370

n4-18

COMMUNITY BOARDS

■ PUBLIC HEARINGS

PUBLIC NOTICE IS HEREBY GIVEN THAT the following matters have been scheduled for public hearing by Community Boards:

BOROUGH OF QUEENS

COMMUNITY BOARD NO. 7 - Monday, November 9, 2009 at 7:00 P.M., Union Plaza Care Center, 133-32 Union Street, Flushing, NY

BSA 467-58-BZ

172-11 Northern Boulevard

Application to extend the term of the zoning variance for a gasoline service station located in an R3-2 zoning district for period of ten (10) years.

PUBLIC NOTICE IS HEREBY GIVEN THAT the following matters have been scheduled for public hearing by Community Boards:

BOROUGH OF QUEENS

COMMUNITY BOARD NO. 4 - Tuesday, November 10, 2009 at 7:00 P.M., VFW Post 150, 51-11 108th Street, Corona, New York

BSA# 227-09-BZ 100-14 Roosevelt Avenue, formerly 100-16 Roosevelt Avenue The proposed consists of a new 12-story commercial building (Use Group 6) is not permitted as-of-right in an R6A zoning district. This is contrary to Section 22-10.

BOARD OF CORRECTION

■ MEETING

Please take note that the next meeting of the Board of Correction will be held on November 9, 2009, at 9:00 A.M., in the conference room of the Board of Correction. Located at: 51 Chambers Street, Room 929, New York, NY 10007.

At that time, there will be a discussion of various issues concerning New York City's correctional system.

n2-9

DESIGN & CONSTRUCTION

■ PUBLIC HEARINGS

PLEASE TAKE NOTICE, that in accordance with Section 201-204 (inclusive) of the New York State Eminent Domain Procedure Law ("EDPL"), a public hearing will be held by the New York City Department of Design and Construction, on behalf of the City of New York in connection with the acquisition of certain properties for the reconstruction of roadways, sidewalks and curbs; the installation of new storm sewers and the upgrading of existing water mains at certain portions of Monitor Street from Greenpoint Avenue to approximately 560 feet south of Calyer Street (Capital Project HWK-476B) in the Borough of Brooklyn.

The time and place of the hearing is as follows:

Friday, November 20, 2009 ${\color{red} {\rm LOCATION:}}$ DDC Brooklyn Construction Office 16 Court Street, 14th Floor Conference Room

The purpose of this hearing is to inform the public of the proposed acquisition of certain street beds to review the public use to be served by the project and the impact on the environment and residents. The scope of this Capital Project includes the reconstruction of roadways, sidewalks and curbs; the installation of new storm sewers and the upgrading of existing water mains.

Brooklyn, NY 11241

The properties proposed to be acquired are located in the Borough of Brooklyn as follows:

Monitor Street from Greenpoint Avenue to approximately 560 feet south of Calyer Street, as shown on Damage and Acquisition Map No. Z-2720, dated October 23, 2009.

The properties affected include the following areas as shown on the Tax Map of the City of New York for the Borough of

- Bed of Monitor Street, Adjacent to Blocks 2584 and 2585;
- Bed of Monitor Street, Adjacent to Blocks 2607 and 2608

There are no proposed alternate locations.

Any person in attendance at the meeting shall be given a reasonable opportunity to present oral or written statements and to submit other documents concerning the proposed acquisition. Each speaker shall be allotted a maximum of five (5) minutes. In addition, written statements may be submitted to the General Counsel at the address stated below, provided the comments are received by 5:00 P.M. on Monday, November 30, 2009 (5 working days from public hearing date).

NYC Department of Design and Construction Office of General Counsel, 4th Floor 30-30 Thomson Avenue Long Island City, NY 11101

Please note: Those property owners who may subsequently wish to challenge condemnation of their property via judicial review may do so only on the basis of issues, facts and objections raised at the public hearing.

n2-9

BOARD OF EDUCATION RETIREMENT **SYSTEM**

■ MEETING

The next regular meeting of the Board of Education Retirement System (BERS) of the City of New York Trustees will meet on Thursday, November 12, 2009. This meeting will be held at the Public School 128, 69-10 65th Drive, Queens, New York 11379.

The meeting will convene at $4:30\ P.M.$ An agenda will be distributed to BERS Trustees prior to the meeting.

If you need more information, please contact Noro Healy at $(718)\ 935\text{-}4529$ or email: nhealy@bers.nyc.gov

EMPLOYEES' RETIREMENT SYSTEM

MEETING

Please be advised that the next Regular Meeting of the Board of Trustees of the New York City Employees' Retirement System has been scheduled for Thursday, November 12, 2009 at 9:30 A.M. to be held at the New York City Employees' Retirement System, 335 Adams Street, 22nd Floor Boardroom, Brooklyn, NY 11201-3751.

n4-10

FRANCHISE AND CONCESSION REVIEW COMMITTEE

MEETING

PUBLIC NOTICE IS HEREBY GIVEN THAT the Franchise and Concession Review Committee will hold a Public Meeting at 2:30 P.M., on Tuesday, November 10, 2009 at 22 Reade Street, 2nd Floor Conference Room, Borough of Manhattan.

NOTE: Individuals requesting Sign Language Interpreters should contact the Mayor's Office of Contracts Services, Public Hearings Unit, 253 Broadway, 9th Floor, New York, NY 10007, (212) 788-7490, no later than SEVEN (7) BUSINESS DAYS PRIOR TO THE PUBLIC MEETING. TDD users should call Verizon relay service.

o30-n10

HOUSING AUTHORITY

MEETING

Please be advised that the New York City Housing Authority's Board Meeting regularly scheduled for November 11, 2009 at 10:00 A.M. has been **rescheduled** to **Tuesday, November 10, 2009 at 10:00 A.M.**

LANDMARKS PRESERVATION COMMISSION

■ PUBLIC HEARINGS

perimeter wall.

NOTICE IS HEREBY GIVEN that pursuant to the provisions NOTICE IS HEREBY GIVEN that pursuant to the provisions of Title 25, chapter 3 of the Administrative Code of the City of New York (Sections 25-307, 25-308, 25,309, 25-313, 25-318, 25-320) (formerly Chapter 8-A, Sections 207-6.0, 207-7.0, 207-12.0, 207-17.0, and 207-19.0), on Tuesday, **November 10, 2009 at 9:30 A.M.** in the morning of that day, a public hearing will be held in the Conference Room at 1 Centre Street, 9th Floor, Borough of Manhattan with respect to the following properties and then followed by a public meeting following properties and then followed by a public meeting. Any person requiring reasonable accommodation in order to participate in the hearing or attend the meeting should call or write the Landmarks Commission no later than five (5) business days before the hearing or meeting.

CERTIFICATE OF APPROPRIATENESS BOROUGH OF QUEENS 09-8343 - Block 8023, lot 1 - 300 Knollwood Avenue - Douglaston Historic District A Colonial Revival style ranch house designed by Carl Salminen and built in 1950. Application is to construct additions and redesign the facade. Zoned R1-2.

CERTIFICATE OF APPROPRIATENESS BOROUGH OF QUEENS 10-0430 - Block 8014, lot 22-7 Knollwood Avenue - Douglaston Historic District A Colonial Revival style house designed by Kaitsen Woo and built in 2008. Application is to legalize the construction of a new house in non-compliance with Certificate of Appropriateness 05-2775.

CERTIFICATE OF APPROPRIATENESS BOROUGH OF QUEENS 10-2134 - Block 4975, lot 1-135-32 38th Avenue – St. George's (Episcopal) Church-Individual Landmark A Gothic Revival style church building designed by Wills & Dudley and built in 1853-54. Application is to construct a

CERTIFICATE OF APPROPRIATENESS BOROUGH OF QUEENS 10-1164 - Block 1470, lot 35 - 37-58 83rd Street - Jackson Heights Historic District A neo-Classical style rowhouse designed by Charles Peck and built in 1911. Application is to install an areaway fence.

CERTIFICATE OF APPROPRIATENESS 601 Vanderbilt Avenue – Prospect Heights Historic District An Italianate style store and flats building built in 1878. Application is to install duct work.

CERTIFICATE OF APPROPRIATENESS BOROUGH OF BROOKLYN 09-9067 - Block 2092, lot 64-247 DeKalb Avenue - Fort Greene Historic District An Italianate style rowhouse built c.1867. Application is to legalize the installation of storefront infill, windows and facade alterations completed in non-compliance with Certificate Of No Effect 08-8329.

CERTIFICATE OF APPROPRIATENESS BOROUGH OF MANHATTAN 09-8825 - Block 50, lot 1-115 Broadway - U.S. Realty Building – Individual Landmark A neo-Gothic style office building designed by Francis H. Kimball and built in 1904-07. Application is to install a

CERTIFICATE OF APPROPRIATENESS BOROUGH OF MANHATTAN 09-5327- Block 196, lot 96-416 Broadway - Tribeca East Historic District A Renaissance Revival style store and office building designed by Jordan & Giller and built in 1898-99. Application is to legalize the installation of a rooftop addition without Landmarks Preservation Commission permits and modify storefront infill installed in non-compliance with Certificate of Appropriateness 06-3975.

CERTIFICATE OF APPROPRIATENESS BOROUGH OF MANHATTAN 10-3018 - Block 484, lot 1-515 Broadway - SoHo-Cast Iron Historic District A Queen Anne style commercial building designed by Samuel Warner and built in 1884. Application is to install new storefront infill.

CERTIFICATE OF APPROPRIATENESS BOROUGH OF MANHATTAN 10-0602 - Block 231, lot 17-54 Howard Street - SoHo -Cast Iron Historic District A store and warehouse building built in 1860. Application is to alter the base of the building and install storefront infill.

CERTIFICATE OF APPROPRIATENESS BOROUGH OF MANHATTAN 10-2184 - Block 613, lot 49 - 208 West 11th Street - Greenwich Village Historic District A rowhouse with Italianate-style elements built in 1856. Application is to install a painted wall sign.

CERTIFICATE OF APPROPRIATENESS BOROUGH OF MANHATTAN 10-2016 - Block 615, lot 93-263 West 12th Street - Greenwich Village Historic District A house with a store built in 1868-1869 and a back house built in the century. Application is to modify the facades, construct a rooftop bulkhead and railing, replace windows and install new storefront infill. Zoned R-6.

CERTIFICATE OF APPROPRIATENESS BOROUGH OF MANHATTAN 10-1847- Block 645, lot 44 -21-27 9th Avenue - Gansevoort Market Historic District A row of four Greek Revival style rowhouses built circa 1844-1846 and altered in the 1880's and 1920's. Application is to construct a rooftop addition, alter a canopy, and install new storefront infill and signage. Zoned M1-5.

CERTIFICATE OF APPROPRIATENESS BOROUGH OF MANHATTAN 10-1449 - Block 522, lot 8-628 Broadway - NoHo Historic District An office building designed by H.J. Schwarzmann & Co. and built in 1882-83. Application is to alter storefront infill installed in non-compliance with Certificate of No Effect 06-5427

CERTIFICATE OF APPROPRIATENESS BOROUGH OF MANHATTAN 08-5710 - Block 823, lot 1 - 676 6th Avenue - Ladies' Mile Historic District A neo-Renaissance style store building designed by Samuel B. Ogden, built in 1900 and altered in 1963. Application is to install storefront infill and signage.

CERTIFICATE OF APPROPRIATENESS BOROUGH OF MANHATTAN 10-2964 - Block 822, lot 39-160 Fifth Avenue - Ladies' Mile Historic District A neo-Renaissance style office, store and loft building designed by Robert Henderson Robertson and built in 1891-92. Application is alter the building entrance.

CERTIFICATE OF APPROPRIATENESS BOROUGH OF MANHATTAN 07-3744 - Block 1122, lot 58-56 West 70th Street - Upper West Side/Central Park West Historic District

A Renaissance Revival style rowhouse designed by Thom & Wilson and built in 1891-92. Application is to alter the facade and areaway, and replace windows.

CERTIFICATE OF APPROPRIATENESS BOROUGH OF MANHATTAN 10-2795 - Block 1380, lot 143-58 East 66th Street - Upper East Side Historic District A Beaux-Arts style residence designed by Buchman & Fox and built in 1908-09. Application is to construct a rear yard addition. Zoned R8B.

o27-n10

NOTICE IS HEREBY GIVEN THAT PURSUANT to the provisions of 3020 of the New York City Charter and Chapter 3 of Title 24 of the Administrative Code of the City of New York (Sections 25-303 and 25-313) that on Tuesday, November 17, 2009, the Landmarks Preservation Commission will conduct a public hearing in the Public Meeting Room of the Landmarks Preservation Commission, located at The Municipal Building, 1 Centre Street, 9th Floor North, City of New York with respect to the following proposed Landmarks and Landmark Sites. Any person requiring reasonable accommodation in order to participate in the hearing should call or write the Landmarks Preservation Commission, [Municipal Building, 1 Centre Street, 9th Floor North, New York, NY 10007, (212) 669-7700] no later than five (5) business days before the hearing. There will also be a public meeting on that day.

PUBLIC HEARING ITEM NO.1

LOOK BUILDING, 488 Madison Avenue (aka 484-492 Madison Avenue; 15-23 East 51st Street; 24 East 52nd

Landmark Site: Borough of Manhattan Tax Map Block 1287,

PUBLIC HEARING ITEM NO. 2

(Former) YALE CLUB now PENN CLUB, 30-32 West 44th Street, Manhattan.

Landmark Site: Borough of Manhattan Tax Map Block 1259,

PUBLIC HEARING ITEM NO. 3

SPRING MILLS BUILDING, 104 West 40th Street (aka 104-106 West 40th Street; 107-115 West 39th Street), Manhattan. Landmark Site: Borough of Manhattan Tax Map Block 815,

PUBLIC HEARING ITEM NO. 4 LP-2389

UNION LEAGUE CLUB, 38 East 37th Street aka 34-38 East 37th Street, 48 Park Avenue, Manhattan Landmark Site: Borough of Manhattan Tax Map Block 866,

PUBLIC HEARING ITEM NO. 5

PAUL RUDOLPH HOUSE, 23 Beekman Place, Manhattan. Landmark Site: Borough of Manhattan Tax Map Block 1361, Lot 118

LOFT BOARD

■ PUBLIC MEETING

NOTICE IS HEREBY GIVEN PURSUANT TO ARTICLE 7 OF THE PUBLIC OFFICERS LAW that the New York City Loft Board will have its monthly Board meeting on **Thursday, November 19, 2009.** The meeting will be held atb 2:00 P.M. at **Spector Hall, 22 Reade Street, 1st Floor.** The proposed agenda will include cases and general business.

The general public is invited to attend and observe the

TRANSPORTATION

■ PUBLIC HEARINGS

NOTICE IS HEREBY GIVEN, pursuant to law, that the following proposed revocable consents, have been scheduled for a public hearing by the New York City Department of Transportation. The hearing will be held at 55 Water Street, 9th Floor, Room 945 commencing at 2:00 P.M. on Wednesday, November 18, 2009. Interested parties can obtain copies of proposed agreements or request sign-language interpreters (with at least seven days prior notice) at 55 Water Street, 9th Floor SW, New York, NY 10041, or by calling (212) 839-6550.

#1 In the matter of a proposed modification of revocable consent authorizing New York University to construct, maintain and use additional conduits, together with a manhole, under, along and across Washington Square South east of Thompson Street, and under and along Thompson Street, south of Washington Square South, in the Borough of Manhattan. The proposed revocable consent is for a term of one year from the Date of Approval by the Mayor and provides, among other terms and conditions, for compensation payable to the City according to the following

From the Approval Date to June 30, 2010 - 15,625 +\$11,034/per annum (prorated from the date of Approval by the Mayor)

the maintenance of a security deposit in the sum of \$15,700, and the filing of an insurance policy in the minimum amount of \$250,000/\$1,000,000 for bodily injury and property damage for each occurrence in the aggregate amount of \$100,000.

#2 In the matter of a proposed modification of revocable consent authorizing The Cooper Union for the Advancement of Science and Art to construct, maintain and use additional conduits under, across and along Third Avenue, between Astor Place and Stuyvesant Street, in the Borough of Manhattan. The proposed revocable consent is for a term of four years from the Date of Approval by the Mayor to June 30, 2013, and provides among other terms and conditions, for compensation payable to the City according to the following

For the period July 1, 2009 to June 30, 2010 - \$2,710 + \$5,007/per annum (prorated from the date of Approval by the Mayor)

For the period July 1, 2010 to June 30, 2011 - \$7,925 For the period July 1, 2011 to June 30, 2012 - \$8,140 For the period July 1, 2012 to June 30, 2013 - \$8,355

the maintenance of a security deposit in the sum of \$8,400, and the filing of an insurance policy in the minimum amount of \$250,000/\$1,000,000 for bodily injury and property damage for each occurrence in the aggregate amount of \$100,000.

#3 In the matter of a proposed modification of revocable consent authorizing Mount Sinai Hospital to construct, maintain and use an additional tunnel under and across East 101st Street, west of Madison Avenue, in the Borough of Manhattan. The proposed revocable consent is for a term of seven years from the Date of Approval by the Mayor to June 30, 2016, and provides among other terms and conditions, for compensation payable to the City according to the following

For the period July 1, 2009 to June 30, 2010 - \$17,467 + \$14,448/per annum (prorated from the date of Approval by the Mayor)

For the period July 1, 2010 to June 30, 2011 - \$32,746 For the period July 1, 2011 to June 30, 2012 - \$33,577 For the period July 1, 2012 to June 30, 2013 - \$34,408 For the period July 1, 2013 to June 30, 2014 - \$35,239 For the period July 1, 2014 to June 30, 2015 - \$36,070 For the period July 1, 2015 to June 30, 2016 - \$36,901

the maintenance of a security deposit in the sum of \$37,000, and the filing of an insurance policy in the minimum amount of \$1,250,000/\$5,000,000 for bodily injury and property damage for each occurrence in the aggregate amount of \$1,000,000.

#4 In the matter of a proposed revocable consent authorizing MaxMara Retail, Ltd. to maintain and use a fenced-in area, together with stair on the north sidewalk of East 68th Street, east of Madison Avenue, in the Borough of Manhattan. The proposed revocable consent is for a term of ten years from July 1, 2009 to June 30, 2019 and provides, among other terms and conditions, for compensation payable to the City according to the following schedule:

For the period July 1, 2009 to June 30, 2010 - \$1,500 For the period July 1, 2010 to June 30, 2011 - \$1,545For the period July 1, 2011 to June 30, 2012 - \$1,590 For the period July 1, 2012 to June 30, 2013 - \$1,635 For the period July 1, 2013 to June 30, 2014 - \$1,680 For the period July 1, 2014 to June 30, 2015 - \$1,725 For the period July 1, 2015 to June 30, 2016 - \$1,770 For the period July 1, 2016 to June 30, 2017 - \$1,815 For the period July 1, 2017 to June 30, 2018 - \$1,860 For the period July 1, 2018 to June 30, 2019 - \$1,905

the maintenance of a security deposit in the sum of \$5,000, and the filing of an insurance policy in the minimum amount of \$250,000/\$1,000,000 for bodily injury and property damage for each occurrence in the aggregate amount of \$100,000.

o27-n18

PROPERTY DISPOSITION

CITYWIDE ADMINISTRATIVE **SERVICES**

DIVISION OF MUNICIPAL SUPPLY SERVICES

■ SALE BY SEALED BID

SALE OF: SANITATION COLLECTION TRUCKS, SWEEPERS AND FRONT END LOADERS, USED.

S.P.#: 10007 **DUE:** November 17, 2009

Use the following address unless otherwise specified in notice, to secure, examine or submit bid/proposal documents, vendor pre-qualification and other forms; specifications/ blueprints; other information; and for opening and reading of bids at date and time specified above.

DCAS, Division of Municipal Supply Services, 18th Floor

Bid Room, Municipal Building, New York, NY 10007. For sales proposal contact Gladys Genoves McCauley at (718) 417-2156.

n2-17

SALE OF: 5 LOTS OF MISCELLANEOUS EQUIPMENT, USED.

S.P.# 10005

DUE: November 10, 2009

Use the following address unless otherwise specified in notice, to secure, examine or submit bid/proposal documents, vendor pre-qualification and other forms; specifications/ blueprints; other information; and for opening and reading of bids at date and time specified above.

DCAS, Division of Municipal Supply Services, 18th Floor Bid Room, Municipal Building, New York, NY 10007.

For sales proposals, contact Gladys Genoves-McCauley (718) 417-2156.

o27-n10

POLICE

OWNERS ARE WANTED BY THE PROPERTY CLERK DIVISION OF THE NEW YORK CITY POLICE DEPARTMENT.

The following listed property is in the custody, of the Property Clerk Division without claimants.

Recovered, lost, abandoned property, property obtained from prisoners, emotionally disturbed, intoxicated and deceased persons; and property obtained from persons incapable of caring for themselves

Motor vehicles, boats, bicycles, business machines, cameras, calculating machines, electrical and optical property, furniture, furs, handbags, hardware, jewelry, photographic equipment, radios, robes, sound systems, surgical and musical instruments, tools, wearing apparel, communications equipment, computers, and other miscellaneous articles.

Inquiries relating to such property should be made in the Borough concerned, at the following office of the Property Clerk.

FOR MOTOR VEHICLES

(All Boroughs):

College Auto Pound, 129-01 31 Avenue, College Point, NY 11354, (718) 445-0100 Gowanus Auto Pound, 29th Street and 2nd

Avenue, Brooklyn, NY 11212, (718) 832-3852 Erie Basin Auto Pound, 700 Columbia Street, Brooklyn, NY 11231, (718) 246-2029

FOR ALL OTHER PROPERTY

Manhattan - 1 Police Plaza, New York, NY 10038, (212) 374-4925.

Brooklyn - 84th Precinct, 301 Gold Street, Brooklyn, NY 11201, (718) 875-6675. Bronx Property Clerk - 215 East 161 Street,

Bronx, NY 10451, (718) 590-2806. Queens Property Clerk - 47-07 Pearson Place, Long Island City, NY 11101, (718) 433-2678. Staten Island Property Clerk - 1 Edgewater Plaza, Staten Island, NY 10301, (718) 876-8484.

i1-d31

PROCUREMENT

"The City of New York is committed to achieving excellence in the design and construction of its capital program, and building on the tradition of innovation in architecture and engineering that has contributed to the City's prestige as a global destination. The contracting opportunities for construction/construction services and construction-related services that appear in the individual agency listings below reflect that committment to excellence."

CITYWIDE ADMINISTRATIVE **SERVICES**

DIVISION OF MUNICIPAL SUPPLY SERVICES ■ VENDOR LISTS

Goods

ACCEPTABLE BRAND LIST - In accordance with PPB Rules, Section 2-05(c)(3), the following is a list of all food items for which an Acceptable Brands List has been established.

- Mix, Biscuit AB-14-1:92
- Mix, Bran Muffin AB-14-2:91 Mix, Corn Muffin AB-14-5:91

- Mix, Corn Muffin AB-14-5:91 Mix, Pie Crust AB-14-9:91 Mixes, Cake AB-14-11:92A Mix, Egg Nog AB-14-19:93 Canned Beef Stew AB-14-25:97 Canned Ham Shanks AB-14-28:91 Canned Corned Beef Hash AB-14-26:94
- 10. Canned Boned Chicken AB-14-27:91 11. Canned Corned Beef AB-14-30:91 12. Canned Ham, Cured AB-14-29:91

- 13. Complete Horse Feed Pellets AB-15-1:92
 14. Canned Soups AB-14-10:92D
 15. Infant Formula, Ready to Feed AB-16-1:93
- 16. Spices AB-14-12:95
- 17. Soy Sauce AB-14-03:94 18. Worcestershire Sauce AB-14-04:94

Application for inclusion on the above enumerated Acceptable Brand Lists for foods shall be made in writing and addressed to: Purchase Director, Food Unit, Department of Citywide

Administrative Services, Division of Municipal Supply Services, 1 Centre Street, 18th Floor, New York, NY 10007. (212) 669-4207.

jy17-j4

EQUIPMENT FOR DEPARTMENT OF SANITATION -

In accordance with PPB Rules, Section 2.05(c)(3), an acceptable brands list will be established for the following equipment for the Department of Sanitation:

A. Collection Truck Bodies B. Collection Truck Cab Chassis

B. Collection Truck Cab Chassis
C. Major Component Parts (Engine, Transmission, etc.)

Applications for consideration of equipment products for inclusion on the acceptable brands list are available from: Vendor Relations, Department of Citywide Administrative Services, Division of Municipal Supply Services, 1 Centre Street, 18th Floor, New York, NY 10007. (212) 669-8610.

jy17-j4

OPEN SPACE FURNITURE SYSTEMS - CITYWIDE - In accordance with PPB Rules, Section 2.05(c)(3), an Acceptable Brands List, #AB-17W-1:99, has been established for open

Application for consideration of product for inclusion on this acceptable brands list shall be made in writing and addressed to: Vendor Relations, Department of Citywide Administrative Services, Division of Municipal Supply Services, 1 Centre Street, 18th Floor, New York, NY 10007, (212) 669-8610.

jy17-j4

CONSUMER AFFAIRS

■ INTENT TO AWARD

Goods & Services

NOTICE OF INTENT - PLACEMENT OF ADVERTISEMENTS – Sole Source – Available only from a single source - PIN# 108661024 – DUE 11-19-09 AT 5:00 P.M. – Sole source for advertising on subways and bus

Use the following address unless otherwise specified in notice, to secure, examine or submit bid/proposal documents, vendor pre-qualification and other forms; specifications/ blueprints; other information; and for opening and reading of bids at date and time specified above.

Department of Consumer Affairs, ACCO, 42 Broadway
8th Floor, NYC 10007. Sharon Josephs-Shereff
(212) 487-4383, sjosephs-shereff@dca.nyc.gov

n2-9

DESIGN & CONSTRUCTION

CONTRACT SECTION

SOLICITATIONS

 $Construction \, / \, Construction \, \, Services$

SHOWER/TOILET RECONSTRUCTION AT NORTH INFIRMARY COMMAND-RIKERS ISLAND, THE BRONX - Competitive Sealed Bids - DUE 12-29-09 AT 2:00 P.M. -

PIN# 8502010CR0002C - GC PIN# 8502010CR0004C - HVAC PIN# 8502010CR0005C - PLBG. PIN# 8502010CR0003C - ELEC.

PROJECT NO: C75NICSHW-R. Bid documents are available at: http://www.nyc.gov/buildnyc

Contract documents will not be sold after Thursday, December 10, 2009. There will be a mandatory pre-bid conference on Friday, December 11, 2009 at 10:00 A.M. at the North Infirmary Command, located at 1600 Hazen Street, Rikers Island, Bronx, NY 11370.

Special Experience Requirements for Plumbing. This bid solicitation includes M/WBE participation goal(s) for subcontracted work. For the M/WBE goals, please visit our website at www.nyc.gov/buildnyc see "Bid Opportunities." For more information about M/WBE certification, please call or go to www.nyc.gov/getcertified.

Apprenticeship Participation Requirements for GC and Plumbing

Use the following address unless otherwise specified in notice, to secure, examine or submit bid/proposal documents, vendor pre-qualification and other forms; specifications/ blueprints; other information; and for opening and reading of bids at date and time specified above. Bid documents deposit - \$35.00 per set. Company check or money order only. No cash accepted. Late bids will not be accepted. Department of Design and Construction 30-30 Thomson Avenue, 1st Floor, Long Island City, NY 11101. Ben Perrone (718) 391-2614.

HEALTH AND HOSPITALS CORPORATION

The New York City Health and Hospitals Corporation is regularly soliciting bids for supplies and equipment at its Central Purchasing Offices, 346 Broadway, New York City, Room 516, for its Hospitals and Diagnostic and Treatment Centers. All interested parties are welcome to review the bids that are posted in Room 516 weekdays between 9:00 a.m. and 4:30 p.m. For information regarding bids and the bidding process, please call (212) 442-3863.

SOLICITATIONS

Goods

ADVANCED MEDICAL OPTICS MEDICAL SUPPLIES – Sole Source – Available only from a single source -PIN# 231-10-034SS – DUE 11-17-09 AT 1:00 P.M. – The North Brooklyn Health Network (NBHN) intends to enter into a sole source contract for Flo Phaco tip 20 gauge and vitrectomy cutter with Advanced Medical Optics, 1700 E. St. Andrew Place, Santa Ana, CA 92799.

Any other supplier who is capable of providing this product for the NBHN may express their interest in doing so by writing to Abraham Caban, Procurement Analyst, 100 North Portland Avenue, Room C-32, Brooklyn, NY 11205 or abraham.caban@nychhc.org on or before 1:00 P.M., Tuesday, November 17, 2009.

Use the following address unless otherwise specified in notice, to secure, examine or submit bid/proposal documents, vendor pre-qualification and other forms; specifications/ blueprints; other information; and for opening and reading of bids at date and time specified above. North Brooklyn Health Network, 100 North Portland Avenue,

C-32, Brooklyn, NY 11205. Abraham Caban (718) 260-7593

ESSURE PERMANENT BIRTH CONTROL SYSTEM -

Sole Source – Available only from a single source PIN# 231-10-035SS - DUE 01-04-10 AT 10:00 A.M. - The North Brooklyn Health Network intends to enter into a sole source contract for Essure Permanent Birth Control System with Conceptus Inc., 1021 Howard Avenue, San Carlos, CA 94070.

Any other supplier who is capable of providing this product for the NBHN may express their interest in doing so by writing to Abraham Caban, Procurement Analyst, 100 North Portland Avenue, Room C-32, Brooklyn, NY 11205 or abraham.caban@nychhc.org on or before 10:00 A.M., Tuesday, November 17, 2009.

Use the following address unless otherwise specified in notice, to secure, examine or submit bid/proposal documents, vendor pre-qualification and other forms; specifications/ blueprints; other information; and for opening and reading of bids at date and time specified above.

North Brooklyn Health Network, 100 North Portland Avenue,

☞ n9

Goods & Services

C-32, Brooklyn, NY 11205. Abraham Caban (718) 260-7759

TOPCON IMAGENET TELEMEDICINE SYSTEM W TRC – Competitive Sealed Bids – PIN# 61210001 – DUE 11-16-09 AT 3:00 P.M. – Equal to NW8 retinal camera. For Renaissance.

Use the following address unless otherwise specified in notice, to secure, examine or submit bid/proposal documents, vendor pre-qualification and other forms; specifications/ blueprints; other information; and for opening and reading of bids at date and time specified above.

Lincoln Hospital Center, 234 East 149th Street, Room 2A2, Bronx, New York 10451. Yolanda Johnson,

(718) 579-5867, yolanda.johnson@nychhc.org

MATERIALS MANAGEMENT

SOLICITATIONS

Goods & Services

 $\begin{array}{l} \textbf{LAUNDRY BAGS 2010} - \text{Competitive Sealed Bids} - \\ \text{PIN# } 030\text{-}0011 - \text{DUE } 11\text{-}23\text{-}09 \text{ AT } 10\text{:}00 \text{ A.M.} \end{array}$

Use the following address unless otherwise specified in notice, to secure, examine or submit bid/proposal documents, vendor pre-qualification and other forms; specifications/ blueprints; other information; and for opening and reading of bids at date and time specified above.

Health and Hospitals Corporation, 346 Broadway, 5th Floor, Room 516, New York, NY 10013-3990.

Sherry Lloyd (212) 442-3863, sherry.lloyd@nychhc.org

HOMELESS SERVICES

OFFICE OF CONTRACTS AND PROCUREMENT

■ SOLICITATIONS

Human/Client Service

TRANSITIONAL RESIDENCES FOR HOMELESS/ DROP-IN CENTERS - Competitive Sealed Proposals -Judgment required in evaluating proposals PIN# 071-00S-003-262Z - DUE 06-25-10 AT 10:00 A.M. -The Department of Homeless Services is soliciting proposals from organizations interested in developing and operating transitional residences for homeless adults and families including the Neighborhood Based Cluster Residence and drop-in centers for adults. This is an open-ended solicitation; there is no due date for submission.

Use the following address unless otherwise specified in xamine or submit bid/pro vendor pre-qualification and other forms; specifications/ blueprints; other information; and for opening and reading of bids at date and time specified above.

Department of Homeless Services, 33 Beaver Street, 13th Floor, New York, NY 10004. Marta Zmoira (212) 361-0888, mzmoira@dhs.nyc.gov

■ SOLICITATIONS

HOUSING AUTHORITY

Construction / Construction Services

REPLACEMENT OF UNDERGROUND STEAM DISTRIBUTION SYSTEM AT GRANT HOUSES Competitive Sealed Bids - PIN# HE9011040 - DUE 11-30-09 AT 10:30 A.M. - Bid documents are available Monday through Friday, 9:00 A.M. to 4:00 P.M., for a \$25.00 fee in the form of a money order or certified check made payable to NYCHA

 $\it Use the following address unless otherwise specified in$ notice, to secure, examine or submit bid/proposal documents, vendor pre-qualification and other forms; specifications/ blueprints; other information; and for opening and reading of bids at date and time specified above.

Housing Authority, 90 Church Street, 11th Floor
New York, NY 10007. Gloria Guillo, MPA, CPPO
(212) 306-3121, gloria.guillo@nycha.nyc.gov n6-13 REPLACEMENT OF UNDERGROUND STEAM DISTRIBUTION SYSTEM AT BOSTON SECOR HOUSES - Competitive Sealed Bids - PIN# HE9005844 -

DUE 11-30-09 AT 10:00 A.M. – Bid documents are available Monday through Friday, 9:00 A.M. to 4:00 P.M., for a \$25.00 fee in the form of a money order or certified check made payable to NYCHA.

Use the following address unless otherwise specified in notice, to secure, examine or submit bid/proposal documents, vendor pre-qualification and other forms; specifications/ blueprints; other information; and for opening and reading of bids at date and time specified above. Housing Authority, 90 Church Street, 11th Floor New York, NY 10007. Gloria Guillo, MPA, CPPO

n4-10

ROOFING REPLACEMENT AND ASBESTOS ABATEMENT AT BETANCES II - Competitive Sealed Bids - PIN# RF9016879 - DUE 11-20-09 AT 10:00 A.M. - Bid documents are available Monday through Friday, 9:00 A.M. to 4:00 P.M., for a \$25.00 fee in the form of a money order or certified check made payable to NYCHA.

Use the following address unless otherwise specified in notice, to secure, examine or submit bid/proposal documents, vendor pre-qualification and other forms; specifications/ blueprints; other information; and for opening and reading of bids at date and time specified above.

Housing Authority, 90 Church Street, 11th Floor New York, NY 10007. Gloria Guillo, MPA, CPPO (212) 306-3121, gloria.guillo@nycha.nyc.gov

 $(212)\ 306\text{-}3121,\ gloria.guillo@nycha.nyc.gov$

n6-13

JUVENILE JUSTICE

■ SOLICITATIONS

 $Human/Client\ Service$

PROVISION OF NON-SECURE DETENTION GROUP **HOMES** – Negotiated Acquisition – Judgment required in evaluating proposals - PIN# 13010DJJ000 – DUE 06-30-11 AT 2:00 P.M. – The Department of Juvenile Justice is soliciting applications from organizations interested in operating non-secure detention group homes in New York City. This is an open-ended solicitation; applications will be accepted on a rolling basis until 2:00 P.M. on 6/30/11.

Use the following address unless otherwise specified in notice, to secure, examine or submit bid/proposal documents, vendor pre-qualification and other forms; specifications/ blueprints; other information; and for opening and reading of bids at date and time specified above.

Department of Juvenile Justice, 110 William Street
14th Floor, New York, NY 10038.

Chuma Uwechia (212) 442-7716, cuwechia@djj.nyc.gov

jy1-d16

PARKS AND RECREATION

CONTRACT ADMINISTRATION

■ SOLICITATIONS

 $Construction \, / \, Construction \, \, Services$

RECONSTRUCTION OF ASPHALT BALL FIELDS WITH SYNTHETIC TURF – Competitive Sealed Bids – PIN# 8462010C000C07 – DUE 12-14-09 AT 10:30 A.M. – At Rachel Carson Playground, Callahan-Kelly Playground, Bill Brown Playground, Queens and Brooklyn, known as Contract #CNYG-1208M. Vendor Source ID#: 64642. This procurement is subject to participation goals for MBEs and/or WBEs as required by Local Law 129 of 2005. This contract is subject to Apprenticeship program requirements.

Bid documents are available for a fee of \$25.00 in the Blueprint Room, Room #64, Olmsted Center, from 8:00 A.M. to 3:00 P.M. The fee is payable by company check or money order to the City of NY, Parks and Recreation. A separate check/money order is required for each project. The company name, address, and telephone numbers as well as the project contract number must appear on the check/money order. Bidders should ensure that the correct company name, address, telephone and fax numbers are submitted by your company/messenger service when picking up bid documents.

Use the following address unless otherwise specified in notice, to secure, examine or submit bid/proposal documents, vendor pre-qualification and other forms; specifications/ blueprints; other information; and for opening and reading of bids at date and time specified above.

Parks and Recreation, Olmsted Center, Room 64
Flushing Meadows Corona Park, Flushing, NY 1 ${\it Juan Alban (718)\ 760-6771,\ Juan. Alban@parks.nyc.gov}$

j12-24

CONTRACTS SOLICITATIONS

 $Services\ (Other\ Than\ Human\ Services)$

 $\begin{tabular}{ll} \textbf{DEVELOPMENT FOR GAPS AND MOBILE AM} - Sole \\ \end{tabular}$ Source – Available only from a single source -PIN# 84610C000X11 – DUE 11-13-09 AT 5:00 P.M. -Department of Parks and Recreation intends to enter into a sole source negotiation with Infor Global Solutions (Michigan), Inc. to implement technical development for booking labor both within the base product and mobile devices for Infor EAM Functional Gap Analysis. Any firm that would like to express their interest in providing services for similar projects in the future may do so by joining the City bidders list by filling out the NYC-FMS vendor enrollment application available on-line at "NYC.gov/selltonyc" and in hard copy by calling the Vendor Enrollment Center at (212) 856-1680.

Use the following address unless otherwise specified in notice, to secure, examine or submit bid/proposal documents, vendor pre-qualification and other forms; specifications/ blueprints; other information; and for opening and reading of bids at date and time specified above.

Parks and Recreation, 24 West 61st Street, 3rd Floor New York, NY 10023. Laverne Andrews (212) 830-7968 la verne. and rews@parks.nyc.gov

n2-9

AGENCY PUBLIC HEARINGS ON CONTRACT AWARDS

"These Hearings may be cablecast on NYC TV Channel 74 on Sundays, from 5:00 p.m. to 7:00 p.m. For more information, visit: www.nyc.gov/tv" NOTE: Individuals requesting Sign Language Interpreters should contact the Mayor's Office of Contract Services, Public Hearings Unit, 253 Broadway, 9th Floor, New York, N.Y. 10007, (212) 788-7490, no later than SEVEN (7) BUSINESS DAYS PRIOR TO THE PUBLIC HEARING. TDD users should call Verizon relay services.

CITYWIDE ADMINISTRATIVE SERVICES

■ PUBLIC HEARING

NOTICE IS HEREBY GIVEN that a Contract Public Hearing will be held on Thursday, November 19, 2009, in Spector Hall, 22 Reade Street, Main Floor, Borough of Manhattan, commencing at 10:00 A.M. on the following:

IN THE MATTER of a proposed contract between the IN THE MATTER of a proposed contract between the Department of Citywide Administrative Services of the City of New York and Stanard and Associates, Inc., with principal offices at 309 West Washington Street, Suite 1000, Chicago, Illinois 60606, to conduct Job Analysis, develop valid jobrelated Medical Guidelines, a Pre-Employment Physical Test and Minimum Qualification Requirements for candidates for New York City Correction Officer. The contract amount shall be \$717,200. The contract term shall be for twelve months from the written notice to commence work. from the written notice to commence work. PIN#: 856080000400.

The proposed contractor has been selected by means of the Competitive Sealed Proposal Method, pursuant to Section 3-03 of the Procurement Policy Board Rules.

A draft copy of the proposed contract is available for public In that Copy of the proposed contracts a variable to printing inspection at the Department of Citywide Administrative Services, Office of Contracts, 1 Centre Street, 18th Floor North, New York, NY 10007, from November 9, 2009 to November 19, 2009, Monday to Friday, excluding Holidays, from 10:00 A.M. to 3:00 P.M. Contact Erkan Solak at (212) 669-3530 or email: esolak@dcas.nyc.gov.

CORRECTION

■ PUBLIC HEARING

NOTICE IS HEREBY GIVEN that a Contract Public Hearing will be held on Thursday, November 19, 2009, in Spector Hall, 22 Reade Street, Main Floor, Borough of Manhattan, commencing at 10:00 A.M. on the following:

IN THE MATTER of a proposed contract between the Department of Correction (DOC) of the City of New York and Getting Out and Staying Out, 91 East 116th Street, New York, NY 10029, for the Model Education Program. The contract amount shall be \$350,000.00. The contract term shall be from September 4, 2009 to September 3, 2010. PIN #: 072200771SPP.

The proposed contractor has been selected by means of Negotiated Acquisitions Extension, pursuant to Section 3-04 (b) (2) (iii) of the Procurement Policy Board Rules.

A draft copy of the proposed contract is available for public inspection at the Department of Correction, Central Office of Procurement, 75-20 Astoria Blvd., Suite 160., East Elmhurst, NY 11370, from November 9, 2009 to November 19, 2009, excluding Saturdays, Sundays and Holidays, from 9:00 A.M. to 4:00 P.M.

FINANCE

PUBLIC HEARING

NOTICE IS HEREBY GIVEN that a Contract Public Hearing will be held on Thursday, November 19, 2009, in Spector Hall, 22 Reade Street, Main Floor, Borough of Manhattan, commencing at 10:00 A.M. on the following:

IN THE MATTER of a proposed contract between the New York City Department of Finance and The Bank of New York Mellon, One Wall Street, 19th Floor, New York, New York 10286, for the operation and maintenance of the Sheriff's income execution system. The contract amount is not to exceed \$350,000.00. The contract term shall be from January 1, 2010 to December 31, 2010. PIN#: 83620101211641.

The proposed contractor has been selected by means of Negotiated Acquisition Extension, pursuant to Section 3-04 (b) (2) (iii) of the Procurement Policy Board Rules.

A draft copy of the proposed contract is available for public inspection at the Department of Finance, 1 Centre Street, Room 1040A, New York, NY 10007, on business days, from November 9, 2009 to November 19, 2009, excluding Holidays, from 10:00 A.M. to 4:00 P.M.

HOUSING PRESERVATION AND DEVELOPMENT

■ PUBLIC HEARING

NOTICE IS HEREBY GIVEN that a Contract Public Hearing will be held on Thursday, November 19, 2009, in Spector Hall, 22 Reade Street, Main Floor, Borough of Manhattan, commencing at 10:00 A.M. on the following:

IN THE MATTER of a proposed contract between the Department of Housing Preservation and Development and The Center for New York City Neighborhoods, 74 Trinity Place, Suite 1302, New York, NY 10006, for the provision of Mortgage Foreclosure Prevention Services, Citywide. The contract amount shall be \$3,000,000. The contract term shall be from July 1, 2008 to June 30, 2010. PIN#: 806090100012.

The proposed contractor has been selected by means of Negotiated Acquisition, pursuant to Section 3-04 of the Procurement Policy Board Rules.

A draft copy of the proposed contract is available for public inspection at the Department of Housing Preservation and Development, 100 Gold Street, 8th Floor, Room 8-S6, New York, NY 10038, on business days, from November 9, 2009 to November 19, 2009, excluding Holidays, from 10:00 A.M. to 4:00 P.M. Contact Ms. Angela Blake Fields at Room #8-S6, (212) 863-6655.

HUMAN RESOURCES ADMINISTRATION

■ PUBLIC HEARING

NOTICE IS HEREBY GIVEN that a Contract Public Hearing will be held on Thursday, November 19, 2009, in Spector Hall, 22 Reade Street, Main Floor, Borough of Manhattan, commencing at 10:00 A.M. on the following:

IN THE MATTER of a proposed contract between the Human Resources Administration of the City of New York and the Contractor listed below, for the Provision of Non-Emergency Supportive Congregate Housing for Persons Living with AIDS or Advanced HIV Illness under the NY/NY III Supportive Housing Agreement in the Borough of The Bronx. The contract term shall be from November 1, 2009 to October 31, 2014 and will contain one four-year option to renew from November 1, 2014 to October 31, 2018

Contractor/Address

Common Ground Management Corporation and Citizens Advice Bureau, Inc.

505 Eighth Avenue, 15th Floor (Common Ground) New York, NY 10018

2054 Morris Avenue (Citizens Advice Bureau) Bronx, NY 10453

PIN# 06909H065204 **Amount** \$3,434,940

The proposed contractor has been selected by means of the Competitive Sealed Proposal Method, pursuant to Section 3-03 of the Procurement Policy Board Rules.

A draft copy of the proposed contract is available for public inspection at the Human Resources Administration of the City of New York, 180 Water Street, Room 1420, New York, NY 10038, on business days, from November 9, 2009 to November 19, 2009, excluding Holidays, from 10:00 A.M. to 5:00 P.M.

PARKS AND RECREATION

■ PUBLIC HEARING

NOTICE IS HEREBY GIVEN that a Contract Public Hearing will be held on Thursday, November 19, 2009, in Spector Hall, 22 Reade Street, Main Floor, Borough of Manhattan, commencing at 10:00 A.M. on the following:

IN THE MATTER of four (4) proposed contracts between the City of New York Parks and Recreation and the Consultants listed below, to provide Architectural Design Services to Prepare Documents as needed for the Construction and Reconstruction of Various Park Buildings and Facilities located in the Five Boroughs of the City of New York. The contract amount shall be \$2,000,000.00 for each contractor. The contract term shall be 730 Consecutive Calendar Days from the date of written notice to proceed

Contractor/Address

Handel Architects LLP

New York, NY 10003

☞ n9

PIN#

8462008C000D07

1. Perkins + Will Architects, PC 8462008C000D05 215 Park Avenue South – 4th Floor New York, NY 10003

8462008C000D06 2. Leroy Street Studio, Architecture 113 Hester Street New York, NY 10002

150 Varick Street – 8th Floor New York, NY 10013 Beyer Blinder Belle Architects & Planners LLP, 41 East 11th St 8462008C000D08

The proposed contractors have been selected by the Competitive Sealed Proposal Method, pursuant to Section 3-03 of the Procurement Policy Board Rules.

Draft copies of the proposed contracts are available for public inspection at the Department of Parks and Recreation, Consultant Procurement Unit, Room 61, Olmsted Center, in Flushing Meadows-Corona Park, Queens, New York 11368, from November 9, 2009 to November 19, 2009, excluding Saturdays, Sundays and Holidays, from 9:00 A.M. to 4:00 P.M.

IN THE MATTER of four (4) proposed contracts between the City of New York Parks and Recreation and the Consultants listed below, to provide Architectural Design Services to Prepare Documents as needed for the Construction and Reconstruction of Various Park Buildings and Facilities located in the Five Boroughs of the City of New York. The contract amount shall be \$2,000,000.00 for each contractor. The contract term shall be 730 Consecutive Calendar Days from the date of written notice to proceed.

Contractor/Address PIN#

1. Sage and Coombe Architects LLP 8462008C000D0112-16 Vestry Street New York, NY 10013

2. 1100 Architect 8462008C000D02 475 10th Ave. - 10th Floor New York, NY 10018

3. N Architects 8462004C000D0368 Jay Street - #317Brooklyn, NY 11201

4. Karen Bausman + Associates 8462008C000D04 $200\ Varick\ Street-Suite\ 510$ New York, NY 10014

The proposed contractors have been selected by the Competitive Sealed Proposal Method, pursuant to Section 3-03 of the Procurement Policy Board Rules

Draft copies of the proposed contracts are available for public inspection at the Department of Parks and Recreation, Consultant Procurement Unit, Room 61, Olmsted Center, in Flushing Meadows-Corona Park, Queens, New York 11368, from November 9, 2009 to November 19, 2009, excluding Saturdays, Sundays and Holidays, from 9:00 A.M. to 4:00 P.M.

SPECIAL MATERIALS

CITYWIDE ADMINISTRATIVE SERVICES

DIVISION OF REAL ESTATE SERVICES

NOTICE

☞ n9

NOTICE OF INTENT TO ENTER INTO NEGOTIATIONS

Pursuant to Section 1-14 (f) of the Concession Rules of the City of New York, the Department of Citywide Administrative Services, Division of Real Estate Services (DCAS/DRES) intends to enter into negotiations with Villa Marin GMC, Inc. ("Villa Marin") to utilize approximately 60,800 square feet of waterfront property located approximately 50 feet north and approximately 244 feet west of the south west corner of Housman Avenue and Richmond Terrace, known as block 1109, portion of lots 8, 14, 18, 23. This concession term is for one (1) year with two (2) one year renewal options, exercisable at the City's sole discretion. The property will be utilized pursuant to an occupancy permit issued by DCAS/DRES; no leasehold or other proprietary right is offered. The concession term will commence approximately January 1, 2010. DCAS/DRES projects approximately \$56,400 in annual concession revenue to the

DCAS has determined that it is not in the best interest of the City to award this concession pursuant to a competitive process because of the unique location of the property. The concession agreement will authorize Villa Marin to continue to use this property for storage of trailers and vehicle parking in conjunction with Villa Marin's car dealership business located on the adjacent lot.

Instructions and information for potential concessionaries concerning how they may express interest in the proposed concession and/or how they may obtain additional information concerning the proposed concession should be directed to Margie Harris, Director, Division of Real Estate Services at (212) 669-4241 or via email at mharris@dcas.nyc.gov. To ensure the consideration by DCAS/DRES of any "expressions of interest" resulting from this notification please contact Ms. Harris by November 26, 2009. Ms. Harris may also be contacted with any questions and/or correspondence relating to the potential concession award. DCAS will evaluate any proposals received in response to this solicitation on the basis of the fee offered and the intended use of the concession property by the proposed concessionaire. Where applicable, DCAS/DRES may condition the award of this concession upon the successful completion of VENDEX Questionnaires (Vendor and Principal Questionnaires) and review of that information by the Department of Investigation.

This concession is subject to applicable provisions of Federal, State, and Local laws and executive orders requiring affirmative action and equal employment opportunity. Please note that the New York City Comptroller is charged with the audit of concession agreements in New York City. Any person or entity who believes that there has been unfairness favoritism or impropriety in the proposal process should inform the Comptroller, Office of Contract Administration, 1 Centre Street, New York, New York 10007, telephone number (212) 669-2323.

● n9-16

CITY PLANNING

NOTICE

CONDITIONAL NEGATIVE DECLARATION

Project Identification CEQR No. 08DCP056K ULURP No. 080339 ZMK; 080340 ZSK; N080341 ZAK; N080342 ZCK; and N100056ZRY. SEQRA Classification: Unlisted

Lead Agency City Planning Commission 22 Reade Street New York, NY 10007 Contact: Robert Dobruskin (212) 720-3423

Name, Description and Location of Proposal

Rose Plaza on the River

The applicant, Rose River Plaza, LLC, is proposing several discretionary actions in connection with the redevelopment of the waterfront parcels located at 470-490 Kent Avenue (Block 2134, Lots 1, 150 and part of 126) located in the Williamsburg neighborhood of Brooklyn Community District 1.

The proposed actions consist of the following discretionary approvals:

- A map amendment for Block 2134, Lots 1 and 150 and a portion of Lot 126 to rezone an M3-1 manufacturing district to an R7-3 residential district with a 100-foot C2-4 commercial overlay along Kent and Division avenues. The existing M3-1 zoning district allows for heavy industrial uses and commercial uses at a maximum FAR of 2.0; it does not allow residential use. The proposed R7-3 district allows residential use at a maximum 3.75 FAR. The proposed C2-4 overlay would allow commercial use at a maximum FAR of 2.0.
- A text amendment to Appendix F of the New York City Zoning Resolution (ZR), which would include the Project Site among the Inclusionary Housing designated areas. The text amendment would increase the maximum FAR of the proposed project from 3.75 FAR to 5.0 FAR.
- A special permit pursuant to ZR section 62-736,
 "Bulk modifications on waterfront blocks" to permit the following modifications:
 - ZR Section 62-341(a)(4) to modify the maximum 80 percent permitted footprint coverage for those stories above 185 feet for Buildings A and C. Buildings A and C's footprint coverage at height of 185 feet are 100 percent of the stories below. Building B complies with ZR Section 62-341(a)(4).
 - ZR Section 62-341(c)(2) to modify the maximum permitted building height of 185 feet to 249 feet for Building A and 287 feet for Building C.
 - ZR Section 62-341(c)(4) to modify the maximum permitted floor plate of 8,100 square feet gross floor area above 65 feet maximum base height, to 9,443 square feet (Buildings A and B) and 9,018 square feet (Building C).
 - ZR Section 62-341(c)(5) to modify setback requirements above 150 feet for Buildings A, B and C as Buildings A, B and C are not setback at height of 150 feet.
 - ZR Section 62-341(c)(6) which restricts the maximum length of any story located above the maximum base height and facing a shoreline to 100 feet. The length of the seventh floor of Building A is 119 feet, and the length of the seventh floor of Building C is 160 feet. Building B complies with ZR Section 62-341(c)(6).
- An authorization pursuant to ZR 62-722(b) for the following:
 - ZR Sections 62-62(b)(2), 62-626(a)(2)(i) and 62-626(a)(2)(ii) to permit an obstruction within a portion of the buffer zone to allow for an ancillary pathway, handicap accessible ramp and additional seating.
 - ZR Section 62-632(a) to alter the specific design requirements for Prototype II: Moderate-Intensity Walkway to locate the public walkway more than 10 feet from the seaward edge of the shore public walkway.
 - ZR Section 62-632(b) to modify the specific design requirements for Prototype II: Moderate-Intensity Walkway to allow for less than 60 percent of the total linear seating landward of the shore public walkway. Although less than 60 percent of the total linear seating is located landward of the shore public walkway, the public shore walkway will include more than the total required linear feet of seating.
 - ZR Section 62-632 (c)(1) and (c)(2) to modify the specific design requirements for Prototype II: Moderate-Intensity Walkway relating to minimum plantings within the pedestrian circulation zone.
 - ZR Sections 62-635 (b)(1) and (b)(2) to modify Supplemental Public Access Area -Prototype II: Waterview Park requirements, specifically relating to minimum pedestrian circulation zone requirements, and "major portion" dimensions, to preserve the incorporation of the Urban Beach and Grass Garden, among the other pedestrian friendly waterfront elements.
 - ZR Section 62-636(b) to vary the required linear feet of seating within the Supplemental Public Access Area -Prototype II: Waterview Park.
 - ZR Section 62-636(c)(1) to modify the Supplemental Public Access Area Prototype II: Waterview Park requirement to permit less than 50 percent of planting area within the pedestrian circulation zone.
 - ZR Section 62-636(c)(2) to modify the Supplemental Public Access Area -

Prototype II: Waterview Park requirement to allow least than 35 percent of lawn area with the major portion of the Waterview Park.

- ZR Section 62-642 to allow for obstructions within the required visual corridor to slightly modify the visual corridor's slope to accommodate the below grade parking facility. The authorization would also authorize a single tree within a 15 foot wide area along one side of the centerline of the visual corridor.
- ZR Section 62-672(c) to allow seating to be set back less than three feet from the proposed circulation path.
- ZR Section 62-675(b)(3) to modify tree and shrub spacing requirements.
- ZR Section 62-675 (c)(4) to modify raised planting berm requirements to permit the height from the public shore walkway to the top of the raised planting berm to measure more than 60 inches in height.
- In addition, the following ministerial approvals are being sought:
 - A zoning certification pursuant to ZR section 62-711 "Waterfront public access and visual corridors," that a site plan has been submitted to show compliance with waterfront public access and visual corridor requirements and;
 - A Coastal Zone Consistency Determination.

Construction of the proposed project would also require permits from the Army Corps of Engineers and the New York State Department of Environmental Conservation (NYSDEC) relating to the proposed reconstruction of the platform along the water's edge. Consequently, a coordinated review with NYSDEC is being conducted.

The applicant may also apply for Low Income Housing Tax Credits and/or the Low Income Housing Finance Program from the New York City Department of Housing Preservation and Development (HPD) and the New York City Housing Development Corporation (HDC). These applications would be prepared under a separate undertaking prior to construction on the project site.

The proposed actions would facilitate a proposal by the applicant to develop three mixed-used buildings-Buildings A, B and C - containing approximately 816,065 square feet of residential floor area above grade, including 801 residential units, 160 of which would be affordable units developed pursuant to the city's Inclusionary Housing Program (20% of the proposed project's housing); and 29,000 square feet of commerical floor area. The applicant intends to provide a mix of studio, one-, two-, and three-bedroom apartments. Building A would be located in the southern portion of the project site and front Kent and Division Avenues. It would consist of a 25-story tower (249 feet). Building B would be located on Kent Avenue in the northern portion of the site and would consist of 18-stories (181 feet), including a 6-story base. Building C would be located at the northern portion of the projects site, west of Building B, and would consist of a sixstory base and a 29-story tower. 496 accessory parking spaces would be provided below grade. The accessory parking would be accessed via a proposed curb cut located on Division Avenue at the southern end of the project site. Egress would be provided via a proposed curb cut located on Kent Avenue between South 10th and South 11th Streets. The proposed development would include the construction of 32,200 sf of publicly accessible open space and a publicly accessible waterfront esplanade, as well as 67,000 sf of private open

The project site is currently occupied by two buildings containing a lumber yard and storage and wholesale distribution businesses on Block 2134, Lots 1 and 150. Block 2134, Lot 126 consists of underwater lands. The lot, which is owned by the City of New York, is located within the East River in the area between the Bulkhead Line and the U.S. Pierhead Line. The city has no plans to develop the parcels.

Construction on the proposed project is anticipated to be completed by 2011.

Statement of No Significant Effect:

The Environmental Assessment and Review Division of the Department of City Planning, on behalf of the City Planning Commission, has completed its technical review of the Environmental Assessment Statement, dated October 28, 2009, prepared in connection with the ULURP Application (No. 080339 ZMK, 080340 ZSK, N080341 ZAK, N080342 ZCK and N100056ZRY). The City Planning Commission has determined that the proposed action will have no significant effect on the quality of the environment, once it is modified as follows:

- 1. The applicant has entered into a restrictive declaration with the New York City Landmarks Preservation Commission (LPC to develop and implement an archaeological monitoring program consultation with LPC. The historic resources analysis concluded that land filling features dating to the early 19th century have the potential to yield significant archaeological data. Consequently, construction on the project site could create the potential for a significant adverse impact related to archaeological resources. Pursuant to the restrictive declaration, the applicant, Rose River Plaza, LLC, agrees to develop and implement an archaeological monitoring program in consultation with LPC.
- 2. The applicant, Rose River Plaza, LLC, agrees via a restrictive declaration with the New York City Department of Environmental Protection (DEP) to require that the applicant identify and remediate any hazardous materials found in connection with the development of the project site. The declaration states that the applicant would not undertake grading, excavation, foundation, alteration,

building or other permits for the site until DEP has issued a Notice of Satisfaction.

3. The applicant, Rose River Plaza, LLC, agrees via a restrictive declaration with the New York City Department of Transportation (DOT) to identify the existence of any additional potential traffic impacts, if any, resulting from the development of the property thirty days from the implementation of the Kent Avenue Improvement, a date no later than December 31, 2011, and has agreed to submit to DOT and DCP a traffic study prepared by a qualified traffic consultant, to test and identify whether any potential additional traffic impacts would result, if any. If the analysis identifies any potential impacts, the applicant agrees to coordinate any relevant mitigation measures with the DOT and Department of City Planning.

Furthermore, the applicant agrees to contact the DOT within six months after the completion of this project and to inform them of the need to implement the following traffic mitigation. DOT agrees to investigate the need of implementing this mitigation measure once the project is built and occupied:

- At the intersection of Broadway and Kent Avenue, during the weekday PM peak hour, 2 seconds a 2-second shift in green time from eastbound/westbound phase to the northbound/southbound phase.
- 4. Additionally, the applicant will enter into a restrictive declaration to restrict the fuel type for all HVAC systems to ensure that no significant adverse impacts associated with Air Quality will occur. The restrictive declaration will require that the heating, ventilation, and air conditioning (HVAC) system, serving the Proposed Project, burn natural gas exclusively.
- 5. Furthermore, the applicant will enter into a restrictive declaration to provide window attenuation to ensure that no significant adverse impacts associated with Noise will occur. The restrictive declaration will require that the residential windows bordering Division Avenue, the East River, and the north project site boundary require 30 dBA of composite window attenuation, and the proposed residential/commercial windows at the facades bordering Kent Avenue require 35 dBA and 30 dBA respectively, of composite window attenuation.

Supporting Statement:

The above determination is based on an environmental assessment which finds that:

1. The scope of work for the monitoring program will be submitted to LPC before work of the proposed project begins. The applicant has entered into a restrictive declaration with LPC that requires prior to excavation activities on the project site, the LPC approve a testing protocol and mitigation plan, as necessary. The restrictive declaration requires that the Department of Buildings cannot issue a building permit until LPC either issues 1) a notice to proceed; 2) a notice of no objection; or 3) a notice of satisfaction for the archaeological investigation and potential mitigation of any archaeological resources within the Project Site.

The restrictive declaration was executed September 21, 2009 and submitted for recording on October 28, 2009. Consequently, no significant adverse impacts related to historic resources are expected to occur.

A Phase I Environmental Site Assessment (ESA) 2. was prepared in January 2004, and is available in the proposal's CEQR file, for the properties located in Brooklyn (Block 2134, Lots 1 and 150) for the project site. The Phase I ESA was reviewed by DEP's Office of Environmental Planning and Assessment. Phase II testing was performed in October 2005 and activities were conducted in accordance with Sampling Protocol and site-specific Health and Safety Plan (HASP) dated November 2004, which was reviewed and approved by DEP in December, 2004. The declaration, binding on all successors and assigns of the applicant, requires that the applicant identify and remediate any hazardous materials found in connection with the development of the project site. The Final Notice of Satisfaction would be issued only after the applicant has demonstrated that hazardous materials remediation has been fully completed to the satisfaction of DEP.

The restrictive declaration was executed September 21, 2009 and submitted for recording on October 28, 2009. Consequently, no significant adverse impacts related to hazardous materials are expected to

3. The Restrictive Declaration with DOT (approved August 5th, 2009) requires that prior to execution of a temporary or permanent certificate of ccupancy by the Department of Buildings, the applicant will prepare a traffic study of future conditions with the proposed street changes to identify any additional traffic impacts following the stabilization of the Kent Avenue improvement program and if any additional improvement measures are warranted. NYCDOT must review and approve this traffic study, and the applicant must implement the recommended improvement measures to the written satisfaction of NYCDOT. The restrictive declaration was executed September 21, 2009 and submitted for recording on October 28,

The traffic analysis indicates that project-generated traffic has the potential to generate a significant adverse impact at the following intersection:

Broadway and Kent Avenue

The proposed signal timing modification would fully mitigate the potential impact at this intersection. With this improvement in place, the southbound approach would operate at LOS D compared to an LOS E.

With the restrictive declaration and signal timing modification in place, no significant adverse impacts related to traffic are expected to occur.

- 4. The air quality analysis indicates that the proposed project has the potential to generate significant adverse impacts resulting from project-generated HVAC emissions. Consequently, a restrictive declaration would require the exclusive use of natural gas in all HVAC systems. With this restriction in place, no significant adverse impacts related to air quality are expected to occur.
- 5. The noise analysis indicates that the proposed project has the potential to generate significant adverse impacts related to high levels of existing ambient noise. Consequently, a restrictive declaration would require 30 dBA of window attenuation for the residential windows bordering Division Avenue, the East River, and the north project site, and 35 dBA for residential and 30 dBA for commercial windows at the facades bordering Kent Avenue. With these restrictions in place, no significant adverse impacts related to noise are expected to occur.
- No other significant adverse effects on the environment which would require an Environmental Impact Statement are foreseeable.

It is fully agreed and understood that if the foregoing conditions, modification, and alterations are not fully incorporated into the proposed action, this Conditional Negative Declaration shall become null and void. In such event, the applicant shall be required to prepare a Draft Environmental Impact Statement before proceeding further with said proposal.

This Conditional Negative Declaration has been prepared in accordance with Article 8 of the Environmental Conservation Law 6NYCRR part 617.

REVISED NEGATIVE DECLARATION

Supersedes Negative Declaration Issued On June 29, 2009

Project Description CEQR No. 09DCP037M ULURP No. C090293ZSM, N090294ZRM SEQRA Classification: Type 1 Lead Agency City Planning Commission 22 Reade Street New York, NY 10007 Contact: Robert Dobruskin (212) 720-3423

Name, Description and Location of Proposal:

15 William Street

The applicant, SDS William Street, LLC is applying to the City Planning Commission for a Special Permit pursuant to Zoning Resolution (ZR) §74-52 for a public parking garage and a text amendment to Map 5 in Appendix A of the Special Lower Manhattan District to eliminate the prohibition on curb cuts on the north side of Beaver Street between Broad and William Streets. The proposed actions would facilitate a proposal by the applicant to develop a 195-space, monthly only, public parking garage on the ground floor and three cellar levels of a recently built 44-story mixed-use building located at 15 William Street (Block 25, Lot 35). The project site is located in the Financial District neighborhood of Manhattan Community District 1 within a C5-5 district of the Special Lower Manhattan District.

The project site is also located with the Wall Street Historic District, listed on the State/National Register, and is part of the Street Plan of New Amsterdam and Colonial New York, a designated New York City landmark. The project site's zoning lot includes the Lord's Court building (Block 25, Lot 27) which is also located within the Wall Street Historic District. The project site's zoning lot is contiguous to 25 Broad Street, listed on the State/National Register and a designated NYC landmark, and the Lee-Higginson Bank, located within the Wall Street Historic District, and determined by the New York City Landmarks Preservation Commission to be State/National Register eligible.

The project site is currently occupied by a recently constructed 44 story building which, when fully occupied, is expected to include approximately 320 dwelling units, 6,127 gross square-feet of ground floor retail space, a 65 space accessory garage on part of the ground floor and on the three cellar levels. The project site provides an easement with abutting properties which is used as a driveway to access loading areas at the rear of the building. There are two existing curb cuts: an as-of-right 10 foot wide curb cut for access to the garage and a 15 foot wide curb cut (initially permitted by Department of Buildings and subsequently revoked) constructed for loading access. Both curb cuts are located on Beaver Street.

The proposed action would facilitate the development of a 195 space, monthly-only, attended public garage on part of the ground floor and on portions of cellar levels 1 and 3 and all of cellar level 2. The action would also permit the expansion of both curb cuts to 20 feet, providing each with one lane of entry and one lane of exit. Absent the proposed action, the area of the proposed garage would be occupied by a 65 space accessory garage, and retail storage, accessory to the building's ground floor retail space.

The City Planning Commission is considering modifications to the proposed actions. Under the proposed modifications, the proposed special permit for the public parking garage would not be approved, and the proposed text amendment would be modified to not allow the widening of the existing 10 foot curb cut to facilitate access into the proposed public parking garage. Consequently, the proposed modifications would allow only for a 20 foot curb cut to provide access to the loading areas at the rear of the building.

This application replaces an earlier application for the project site, CEQR No. 05DCP074M, which was withdrawn.

Statement of No Significant Effect:

The Environmental Assessment and Review Division of the Department of City Planning, on behalf of the City Planning Commission, have completed its technical review of the Environmental Assessment Statement, dated June 23, 2009, prepared in connection with the ULURP applications (ULURP Nos. C090293ZSM and N090294ZRM). The City Planning Commission has determined that the proposed action will have no significant effect on the quality of the environment.

Supporting Statement:

The above determination is based on an environmental assessment which finds that:

- On June 29, 2009, a Negative Declaration (see attached) was issued for the original application.
- 2. The modifications under consideration by the City Planning Commission would allow for a 20 foot curb cut providing access to the loading areas at the rear of the building, but would not allow the proposed 195-space, monthly only, public parking garage or the proposed widening of the 10 foot curb cut leading to the existing 65 space accessory garage to 20 feet. These modifications would not result in significant adverse environmental impacts or alter the conclusions of the Negative Declaration issued on June 29, 2009.
- 3. The New York City Landmarks Preservation
 Commission (LPC) previously determined that the
 15 William Street site had potential archaeological
 sensitivity, in part based on a Phase 1A
 Archaeological Assessment of the site prepared by
 Historical Perspectives, Inc., which found that the
 site had potential sensitivity for a well and other
 features associated with a 17th-century brewery, a
 17th-century residence, and subsequent residential
 occupations through the 18th and 19th centuries.
 However, this sensitivity was eliminated by
 excavation activities occurring before the current
 owner purchased the project site.
- 4. No significant effects on the environment which would require an Environmental Impact Statement are foreseeable. This Negative Declaration has been prepared in accordance with Article 8 of the Environmental Conservation Law 6NYCRR part 617.

This Revised Negative Declaration has been prepared in accordance with Article 8 of the Environmental Conservation Law 6NYCRR part 617.

Should you have any questions pertaining to this Negative Declaration, you may contact Sharon Pope at (212) 720-3201.

• ns

COMPTROLLER

NOTICE

NOTICE OF ADVANCE PAYMENT OF AWARDS PURSUANT TO THE STATUTES IN SUCH cases made and provided, notice is hereby given that the Comptroller of the City of New York, will be ready to pay, at 1 Centre St., Rm. 629, New York, NY 10007 on November 19, 2009, to the person or persons legally entitled an amount as certified to the Comptroller by the Corporation Counsel on damage parcels, as follows:

| Damage Parcel No. | Block | Lot |
|---------------------|-------|----------------|
| 170,170A | 3790 | 15 |
| 182,183,184,185,186 | 3723 | 25,31,13,33,10 |
| 187,188,189 | | 35,36,4 |
| 197 | 3722 | 27 |
| 199 | 3722 | 31 |
| 200 | 3722 | 35 |

Acquired in the proceeding, entitled: NEW CREEK BLUEBELT, PHASE 4, subject to any liens and encumbrances of record on such property. The amount shall cease to bear interest on the specified date above.

William C. Thompson, Jr. Comptroller

n4-19

NOTICE OF ADVANCE PAYMENT OF AWARDS PURSUANT TO THE STATUTES IN SUCH cases made and provided, notice is hereby given that the Comptroller of the City of New York, will be ready to pay, at 1 Centre Street, Rm. 629, New York, NY 10007 on November 17, 2009 to the person or persons legally entitled an amount as certified to the Comptroller by the Corporation Counsel on damage parcels, as follows:

Damage Parcel No. Block Lot 12 146 29

Acquired in the proceeding, entitled: FIFTH AMENDED BROOKLYN CENTER URBAN RENEWAL PROJECT, PHASE 2 subject to any liens and encumbrances on such property. The amount advanced shall cease to bear interest on the specified date above.

 $\begin{array}{c} \text{William C. Thompson, Jr.} \\ \text{Comptroller} \end{array}$

n2-17

NOTICE OF ADVANCE PAYMENT OF AWARDS PURSUANT TO THE STATUTES IN SUCH cases made and provided, notice is hereby given that the Comptroller of the City of New York, will be ready to pay, at 1 Centre St., Rm. 629, New York, NY 10007 on November 10, 2009, to the person or persons legally entitled an amount as certified to the Comptroller by the Corporation Counsel on damage parcels, as follows:

| Damage Parcel No. | Block | Lot |
|-------------------|-------|------------|
| 26,27,28,29,31 | 3664 | 8,7,6,5,10 |
| 30 | 3664 | 4 |
| 42 | 3661 | 1 |
| 43 | 3661 | 49 |

Acquired in the proceeding, entitled: NEW CREEK BLUEBELT PHASE 4 subject to any liens and encumbrances of record on such property. The amount advanced shall cease to bear interest on the specified date above.

William C. Thompson, Jr. Comptroller

o27-n10

NOTICE OF ADVANCE PAYMENT OF AWARDS PURSUANT TO THE STATUTES IN SUCH cases made and provided, notice is hereby given that the Comptroller of the City of New York, will be ready to pay, at 1 Centre St., Rm. 629, New York, NY 10007 on November 12, 2009 to the person or persons legally entitled an amount as certified to the Comptroller by the Corporation Counsel on damage parcels, as follows:

| Damage Parcel No. | Block | Lot |
|-------------------|-------|----------------------|
| 132 | 3760 | 27 |
| 131 | 3760 | 40 |
| 135,136 | 3766 | 11,8 |
| 138 | 3766 | 1 |
| 141,142 | 3791 | 34,37 |
| 146,148,149,150 | 3764 | 4,40,39,88 |
| 147 | 3764 | 1 |
| 161,162,163 | 3790 | 23,22,45,21,20,19,18 |
| 164,16 5,166 | | |
| 167 | | |

Acquired in the proceeding, entitled: NEW CREEK BLUEBELT, PHASE 4 subject to any liens and encumbrances of record on such property. The amount advanced shall cease to bear interest on the specified date above.

William C. Thompson, Jr. Comptroller

o28-n12

NOTICE OF ADVANCE PAYMENT OF AWARDS PURSUANT TO THE STATUTES IN SUCH cases made and provided, notice is hereby given that the Comptroller of the City of New York, will be ready to pay, at 1 Centre St., Rm. 629, New York, NY 10007 on November 10, 2009 to the person or persons legally entitled an amount as certified to the Comptroller by the Corporation Counsel on damage parcels, as follows:

| Damage Parcel No. | Block | Lot |
|-------------------|-------|----------------|
| 44,45,46 | 3661 | 46,44,42 |
| 70 | 3714 | 1 |
| 71 | 3714 | 34 |
| 72,74 | 3715 | 9,6 |
| 76,77,78,79 | 3716 | 14,12,16,18,23 |
| 80,81,82 | | 25,27,29,30,32 |
| 92 | 3758 | 8 |
| 96,97,98 | 3759 | 1,3,8 |
| 123,124,125 | 3760 | 18,19,20,21 |

Acquired in the proceeding, entitled: NEW CREEK BLUEBELT, PHASE 4 subject to any liens and encumbrances of record on such property. The amount advanced shall cease to bear interest on the specified date above.

William C. Thompson, Jr. Comptroller

o27-n10

Inquiry Period

HOUSING PRESERVATION & DEVELOPMENT

NOTICE

Address

OFFICE OF PRESERVATION SERVICES CERTIFICATION OF NO HARASSMENT UNIT

REQUEST FOR COMMENT ON APPLICATION FOR CERTIFICATION OF NO HARASSMENT PURSUANT TO LOCAL LAW 19 OF 1983

DATE OF NOTICE: November 9, 2009

TO: OCCUPANTS, FORMER OCCUPANTS AND OTHER INTERESTED PARTIES OF

| 200 Washington Park, Brooklyn | 95/09 | October 16, 2006 to Present |
|----------------------------------|--------|-----------------------------|
| 587 Putnam Avenue, Brooklyn | 96/09 | October 19, 2006 to Present |
| 228 West 132nd Street, Manhattan | 98/09 | October 29, 2006 to Present |
| 356 West 123rd Street, Manhattan | 100/09 | October 30, 2006 to Present |

Application #

The Department of Housing Preservation and Development has received an application for a certification that during the inquiry period noted for the premises above, that <u>no</u> harassment has occurred at such premises in the form of threats, use of physical force, deprivation of essential services such as heat, water, gas or electric, or by any other conduct intended to cause persons to vacate the premises or waive rights related to their occupancy. Upon the issuance of a Certification, an owner can legally convert the premises to non-single room occupancy use.

Comments as to whether harassment has occurred at the premises should be submitted to the Anti-Harassment Unit, 100 Gold Street, 3rd Floor, New York, NY 10038, by letter postmarked not later than 30 days from the date of this notice or by an in-person statement made within the same period. To schedule an appointment for an in-person statement please call (212) 863-8272.

OFFICE OF PRESERVATION SERVICES CERTIFICATION OF NO HARASSMENT UNIT

REQUEST FOR COMMENT ON APPLICATION FOR CERTIFICATION OF NO HARASSMENT PURSUANT TO THE SPECIAL GREENPOINT-WILLIAMSBURG DISTRICT PROVISIONS OF THE ZONING RESOLUTION

DATE OF NOTICE: November 9, 2009

OCCUPANTS, FORMER OCCUPANTS AND OTHER INTERESTED PARTIES OF

| Address | Application # | Inquiry Period | | | | |
|---------------------------|---------------|----------------------------|--|--|--|--|
| 46 Grand Street, Brooklyn | 92/09 | October 4, 2004 to Present | | | | |
| 50 Grand Street, Brooklyn | 93/09 | October 4, 2004 to Present | | | | |

Prior to the issuance of a permit by the Department of Buildings for the alteration or demolition of residential buildings in certain areas of the Special Greenpoint-Williamsburg District, the Department of Housing Preservation and Development is required to certify that: 1) prior to evicting or otherwise terminating the occupancy of any tenant preparatory to alteration or demolition, the owner shall have notified HPD of the owner's intention to alter or demolish the building and 2) the eviction and relocation practices followed by the owner of the building satisfy all applicable legal requirements and that no harassment has

The owner of the building located at the above-referenced address seeks the issuance of an HPD Certification. The owner has represented and certified to HPD of the owner's intention to alter or demolish the building and that the

eviction and relocation practices followed by the owner satisfy all applicable legal requirements and that no harassment has occurred. For your information HPD considers harassment to include, but not be limited to, the threatened or actual use of physical force, deprivation of essential services such as heat, water, gas or electric, or any other conduct intended to cause persons to vacate the premises or waive rights related to their occupancy.

HPD requests that if you have any comments or evidence of unlawful eviction and relocation practices or harassment occurring at the above referenced premises that you notify the Anti-Harassment Unit, 3rd Floor, 100 Gold Street, New York, NY 10038, by letter postmarked not later than 30 days from the date of this notice or by an in-person statement made within the same period. To schedule an appointment for an in-person statement please call (212) 863-8272.

● n9-17

CHRISTOP

BETSY

SHEILA

B0087

06217

56057

60888

\$82500.0000

\$60731.0000

\$39000.0000

\$27349.0000

OFFICE OF PRESERVATION SERVICES CERTIFICATION OF NO HARASSMENT UNIT

REQUEST FOR COMMENT ON APPLICATION FOR CERTIFICATION OF NO HARASSMENT PURSUANT TO THE SPECIAL HUDSON YARD DISTRICT PROVISIONS OF THE ZONING RESOLUTION

DATE OF NOTICE: November 9, 2009

OCCUPANTS, FORMER OCCUPANTS AND TO: OTHER INTERESTED PARTIES OF

Address Application # Inquiry Period

IMPERIOLI

IRIZARRY

JACKSON LOH

506 9th Avenue, Manhattan 97/09 June 21, 2004 to Present

Prior to the issuance of a permit by the Department of Buildings for the alteration or demolition buildings in certain areas of the **Special Hudson Yard District**, the Department of Housing Preservation and Development is required to certify that: 1) prior to evicting or otherwise terminating the occupancy of any tenant preparatory to alteration or demolition, the owner shall have notified HPD of the owner's intention to alter or demolish the building and 2) the eviction and relocation practices followed by the owner of the building satisfy all applicable legal requirements and that no harassment has occurred

The owner of the building located at the above-referenced address seeks the issuance of an HPD Certification. The owner has represented and certified to HPD of the owner's intention to alter or demolish the building and that the eviction and relocation practices followed by the owner satisfy all applicable legal requirements and that no harassment has occurred. For your information HPD considers harassment to include, but not be limited to, the threatened or actual use of physical force, deprivation of essential services such as heat, water, gas or electric, or any other conduct intended to cause persons to vacate the premises or waive rights related to their occupancy.

HPD requests that if you have any comments or evidence of unlawful eviction and relocation practices or harassment occurring at the above referenced premises that you notify the Anti-Harassment Unit, 3rd Floor, 100 Gold Street, New York, NY 10038, by letter postmarked not later than 30 days from the date of this notice or by an in-person statement made within the same period. To schedule an appointment for an in-person statement please call (212) 863-8272.

APPOINTED

APPOINTED

APPOINTED

APPOINTED

YES

YES

YES

● n9-17

09/08/09

09/08/09

09/08/09 09/08/09

CHANGES IN PERSONNEL

| | | | | | | | l ommon | COLLIN | 00000 | Q27313.0000 | III I OINIID | 125 | 03,00,03 |
|-----------------|------------|---------|-------------------|-----------|------|----------|-----------------|------------|-------|--------------|--------------|-----|----------|
| | D | | T OF EDUCATION A | | | | JEAN | PATRICE | 50910 | \$53031.0000 | APPOINTED | YES | 09/08/09 |
| | | FOR PER | IOD ENDING 10/02/ | 09 | | | JOHN | CHARMAIN V | 06217 | \$60731.0000 | APPOINTED | YES | 09/08/09 |
| | | | | | | | JOHN | SONIA | 06217 | \$61441.0000 | RESIGNED | YES | 09/08/09 |
| | | TITLE | | | | | JOHNSON | | 56057 | \$40690.0000 | RESIGNED | YES | 07/01/09 |
| NAME | | NUM | SALARY | ACTION | PROV | EFF DATE | KASSAYE | KUBEE | 54483 | \$35438.0000 | RESIGNED | YES | 09/10/09 |
| DEROGATIS | KATHLEEN A | 06217 | \$60731.0000 | APPOINTED | YES | 09/08/09 | KASSAYE | KUBEE | 54483 | \$35438.0000 | APPOINTED | YES | 09/08/09 |
| DESSALINES | NATALIE | 06216 | \$56094.0000 | APPOINTED | YES | 09/08/09 | KERN | KATHLEEN A | | \$60731.0000 | APPOINTED | YES | 09/08/09 |
| DIAMBOU | LUCILLE | 56057 | \$32237.0000 | APPOINTED | YES | 08/26/09 | | RENEE A | | | | | |
| DIAZ WILLIAMS | LUZ | 60888 | \$31451.0000 | RESIGNED | YES | 09/06/09 | KRUP | | | \$56094.0000 | APPOINTED | YES | 09/08/09 |
| DOWNES | CAROLYN J | 06217 | \$60731.0000 | APPOINTED | YES | 09/08/09 | KU | MEI-MEI | 56056 | \$27351.0000 | APPOINTED | YES | 09/08/09 |
| DUNCAN | DENISE | 50910 | \$53031.0000 | APPOINTED | YES | 09/08/09 | LADIANA | ELIZABET | 56057 | \$32237.0000 | APPOINTED | YES | 09/01/09 |
| DUNKLEY | SEQUAVIA K | 56057 | \$30772.0000 | RESIGNED | YES | 02/01/05 | LASALA | DONALD | 12158 | \$60441.0000 | RETIRED | NO | 09/18/09 |
| DUONG | MINH | 5124A | \$69857.0000 | RESIGNED | YES | 09/06/09 | LAVENBURG | HEATHER | 06217 | \$60731.0000 | APPOINTED | YES | 09/08/09 |
| EKBERG | KENT | 56058 | \$57749.0000 | APPOINTED | YES | 09/08/09 | LAZARUS | TEHILA B | 06218 | \$56094.0000 | RESIGNED | YES | 09/15/09 |
| ELMORE | | 06217 | \$60731.0000 | APPOINTED | YES | 09/08/09 | LEARY | JAMES | 54503 | \$27877.0000 | RETIRED | YES | 08/27/09 |
| ESPAILLAT | MARIA | 56057 | \$39000.0000 | APPOINTED | YES | 08/30/09 | LEE | JULIE | 06216 | \$56094.0000 | APPOINTED | YES | 09/08/09 |
| ESPINOZA | | 56057 | \$32237.0000 | APPOINTED | YES | 09/13/09 | LESSER | ERICA SA | 06216 | \$56094.0000 | APPOINTED | YES | 09/08/09 |
| EUSTACHE | LESLY | 06216 | \$56094.0000 | APPOINTED | YES | 09/13/09 | LEVAS | GEORGIA | 06217 | \$60731.0000 | APPOINTED | YES | 09/08/09 |
| | | | • | | | | LEWIS | ERNEST | 56073 | \$26.5000 | DECEASED | YES | 09/21/08 |
| FALCONES | MICKEY | 60888 | \$27349.0000 | APPOINTED | YES | 09/08/09 | LINERO | EDGARDO L | 56057 | \$32237.0000 | APPOINTED | YES | 09/20/09 |
| FALTISCHEK | ELIZABET R | 06217 | \$60731.0000 | APPOINTED | YES | 09/08/09 | LISTA | JENNIFER | 06216 | \$56094.0000 | APPOINTED | YES | 09/08/09 |
| FAMANILA | JANOVLY | 06216 | \$56094.0000 | RESIGNED | YES | 09/03/09 | LLOYD | CHERELLE | 56058 | \$52322.0000 | APPOINTED | YES | 09/09/09 |
| FERON | THERESA A | 06217 | \$61798.0000 | RESIGNED | YES | 09/09/09 | LORENZ | | 12627 | \$65833.0000 | APPOINTED | YES | 08/09/09 |
| FIDEGNIGBAN | LUBIN C | 56057 | \$37072.0000 | APPOINTED | YES | 09/01/09 | | ESTHER N | 56058 | \$45497.0000 | APPOINTED | YES | |
| FINKELSTEIN | JUNE | 06217 | \$60731.0000 | APPOINTED | YES | 09/08/09 | LORMIL | | | • | | | 08/14/09 |
| FRANCIS | TURQUESS | 06217 | \$61798.0000 | RESIGNED | YES | 09/02/09 | LOZADA | MARIA | 56058 | \$45497.0000 | APPOINTED | YES | 08/30/09 |
| FRANCOIS | JUNE D | 06745 | \$55895.0000 | INCREASE | YES | 09/08/09 | LOZADA | THERESA | 56056 | \$31454.0000 | APPOINTED | YES | 07/01/09 |
| FREELAND | ABIGAIL | 56057 | \$32237.0000 | APPOINTED | YES | 09/01/09 | LUTCHMAN | LESLIE A | | \$27349.0000 | APPOINTED | YES | 09/08/09 |
| GANNON | NANCY | 10062 | \$124000.0000 | RESIGNED | YES | 09/02/09 | MABRY | | 56057 | \$35631.0000 | RESIGNED | YES | 09/08/09 |
| GARCIA | DIMINGO | 56057 | \$32237.0000 | APPOINTED | YES | 08/23/09 | MADISON | ANTHONY | 56056 | \$27351.0000 | APPOINTED | YES | 09/08/09 |
| GARCIA | GEOFFREY | 56057 | \$32237.0000 | APPOINTED | YES | 09/01/09 | MANGUAL | AUDREY M | 56057 | \$32237.0000 | APPOINTED | YES | 08/30/09 |
| GARIEPY | APRIL | 10026 | \$57000.0000 | INCREASE | YES | 08/02/09 | MARKOWITZ | EDYTHE | 56058 | \$52322.0000 | APPOINTED | YES | 09/02/09 |
| GIAIMO | CARL | 10026 | \$105272.0000 | RESIGNED | YES | 09/06/09 | MARNER | MARAGARE | 56057 | \$39000.0000 | APPOINTED | YES | 09/20/09 |
| GILLESPIE | ARLENE | 54512 | \$28431.0000 | RETIRED | YES | 09/15/09 | MARTINEZ | JAVIER | 56058 | \$45497.0000 | APPOINTED | YES | 09/08/09 |
| GOLDBERG | JASON | 56057 | \$32237.0000 | APPOINTED | YES | 07/01/09 | MASTERS | LAUREN | 12633 | \$53083.0000 | APPOINTED | YES | 09/08/09 |
| GOLDBERG | JILL | 10031 | \$85775.0000 | INCREASE | YES | 08/02/09 | MATIAS | NORIS L | 56057 | \$37072.0000 | APPOINTED | YES | 09/09/09 |
| GOMES | HAROLD | 12627 | \$65833.0000 | APPOINTED | YES | 09/16/09 | MATTO | MARIA | 56057 | \$43371.0000 | RESIGNED | YES | 08/13/09 |
| | | | • | | | | MENDOZA | JOEL | 60888 | \$45110.0000 | INCREASE | YES | 08/16/09 |
| GONZALEZ-TAYLOR | | A0087 | \$75000.0000 | APPOINTED | YES | 09/01/09 | MENDOZA-RIVERA | MARITZA | 60888 | \$27349.0000 | APPOINTED | YES | 09/08/09 |
| GRAFALS | ABIGAIL | 56057 | \$37072.0000 | APPOINTED | YES | 09/01/09 | MERCHANT BROOKS | DAWN | 10124 | \$56554.0000 | INCREASE | YES | 08/02/09 |
| GRAFALS | VICTORIA | 56057 | \$32237.0000 | APPOINTED | YES | 09/13/09 | MITTERWAY | KATE | 06217 | \$60731.0000 | APPOINTED | YES | 09/08/09 |
| GREENE | ZARETA | 56057 | \$37072.0000 | APPOINTED | YES | 08/23/09 | MIYOSHI | MARI | 06217 | \$60731.0000 | APPOINTED | YES | 09/08/09 |
| GRISPO | ERIC | 06217 | \$60731.0000 | APPOINTED | YES | 09/08/09 | MOHAPATRA | YASASWIN | 13641 | \$87000.0000 | APPOINTED | YES | 09/13/09 |
| HALLER | NANCY | 06216 | \$56094.0000 | RESIGNED | YES | 08/14/09 | MOJICA | RAY A | 54483 | \$35438.0000 | APPOINTED | YES | 09/13/09 |
| HANTHO | JANNIKA E | 06216 | \$56094.0000 | APPOINTED | YES | 09/08/09 | MONDELLI | LETIZIA | 54503 | \$25653.0000 | APPOINTED | YES | 09/09/09 |
| HAWKINS | JAMEL N | 13615 | \$34563.0000 | RESIGNED | YES | 08/30/09 | MONTAS | LIDIA | 60888 | \$27349.0000 | APPOINTED | YES | 09/08/09 |
| HEEGAN-GORODINS | CHRISTIN | 06217 | \$62155.0000 | RESIGNED | YES | 09/09/09 | MONTES | JASMINE | 56057 | \$32237.0000 | APPOINTED | YES | 09/02/09 |
| HERNDON | LYNNE | 56058 | \$54253.0000 | RESIGNED | YES | 09/06/09 | MONTESINO | AGUSTINA | 56057 | \$32237.0000 | RESIGNED | YES | 09/09/09 |
| HERRING | MICHAEL | 54503 | \$25653.0000 | APPOINTED | YES | 09/03/09 | MONTLOUIS | MARIE A | 06217 | \$60731.0000 | APPOINTED | YES | 09/08/09 |
| HILL | SHIRLEY | 56057 | \$47135.0000 | RETIRED | YES | 08/20/09 | MORALES | GLORIA | 56057 | \$39000.0000 | RESIGNED | YES | 09/24/04 |
| HITCHON | CLARISSA | 06216 | \$56094.0000 | RESIGNED | YES | 09/08/09 | MORALES | SARAMIT | 56057 | \$37072.0000 | APPOINTED | YES | 08/27/09 |
| HOLDER | BRENDA L | 56057 | \$40697.0000 | DECEASED | YES | 08/30/09 | MUCCIO | DEBRA | 54503 | \$25653.0000 | APPOINTED | YES | 09/09/09 |
| | | | | | | 30,00,00 | I | | | | | | |

LATE NOTICE

ECONOMIC DEVELOPMENT CORPORATION

SHU YUAN

ELIZABET F 56058

06217

CONTRACTS

HYNES

HU

■ SOLICITATIONS

Goods & Services

\$60731.0000

\$45498.0000

APPOINTED

RESIGNED

YES

YES

SOUTH SITE PARKING LOT OPERATOR – Request for Proposals – PIN# 37960001 – DUE 12-09-09 AT 4:00 P.M. – Located within the area of Downtown Brooklyn commonly referred to as the BAM Cultural District (the "Cultural District"), is bounded by Lafayette Avenue, Flatbush Avenue and Ashland Place. The Site serves both daily/transient and monthly parking and is expected to continue to meet the parking needs of neighborhood businesses, cultural organizations and residents. NYCEDC anticipates engaging Apple Industrial Development Corporation ("Apple") to manage the Site on its behalf, including entering into a short-

term management contract (the "Management Contract") with the Selected Respondent. Alternatively, NYCEDC, at its discretion, may directly contract with the Selected Respondent and may thereafter assign the Management Contract to Apple. The Management Contract, if awarded, shall commence on or around January 8, 2010, and shall be terminable upon thirty (30) days' written notice, except as otherwise provided in the Management Contract. NYCEDC anticipates that the Management Contract shall be for a minimum of eight (8) months.

MUSA

DIANA

06216

09/08/09

07/17/09

NYCEDC plans to select the Selected Operator on the basis of factors stated in the RFP, which include, but are not limited to: the quality of the proposal, experience and quality of any subcontractors proposed, demonstrated successful experience in performing services similar to those encompassed in the RFP, and the proposed Management Fee.

Companies who have been certified with the New York City Department of Small Business Services as Minority and Women Owned Business Enterprises ("M/WBE") are strongly encouraged to apply. To learn more about M/WBE certification and NYCEDC's M/WBE program, please visit www.nycedc.com/opportunitymwd.

An optional information session/site visit will be held on Friday, November 20, 2009 at 11:00 A.M. at the Site located at 113 Flatbush Avenue, Brooklyn, New York. Those who wish to attend should RSVP by calling (212) 618-5721 on, or before Tuesday, November 17, 2009

APPOINTED

YES

09/20/09

\$56094.0000

Respondents may submit questions and/or request clarifications from NYCEDC no later than $4:00\ P.M.$ on Tuesday, December 1, 2009. Questions regarding the subject matter of this RFP should be directed to southsiteparkingrfp@nycedc.com. For all questions that do not pertain to the subject matter of this RFP please contact NYCEDC's Contracts hotline at (212) 312-3969. Answers to all questions will be posted by Friday, December 4, 2009 to www.nycedc.com/RFP.

To download a copy of the solicitation documents please visit www.nycedc.com/RFP. Please submit six (6) copies of your proposal, identified as "South Site Parking Lot Management Proposal" on the envelope, to NYCEDC.

Use the following address unless otherwise specified in notice, to secure, examine or submit bid/proposal documents, vendor pre-qualification and other forms; specifications/blueprints; other information; and for opening and reading of bids at date

and time specified above.

Economic Development Corp., 110 William Street, 6th Floor,
New York, NY 10038. Maryann Catalano (212) 312-3969, south site parking rfp@nycedc.com