

## **Official Journal of The City of New York**

THE CITY RECORD U.S.P.S.0114-66

Printed on paper containing 40% post-consumer material

#### **VOLUME CXXXVI NUMBER 171**

### **THURSDAY, SEPTEMBER 3, 2009**

#### **PRICE \$4.00**

TABLE OF CONTENTS
PUBLIC HEARINGS & MEETINGS
Brooklyn Borough President
City Council
City Planning Commission
Community Boards
Design and Construction
Educational Construction Fund
Employees' Retirement System
Franchise and Concession Review
Committee
Landmarks Preservation Commission3530

Citywide Administrative Services3531
Division of Municipal Supply Services 3531
Auction
Police
PROCUREMENT
Citywide Administrative Services3531
Division of Municipal Supply Services 3531
Vendor Lists
Design and Construction
Agency Chief Contracting Officer3532
Education
Division of Contracts and Purchasing 3532
Environmental Protection
Bureau of Water Supply

MICHAEL R. BLOOMBERG, Mayor

PROPERTY DISPOSITION

Health and Hospitals Corporation3532	School Construction Authority
Health and Mental Hygiene	Contract Administration
Agency Chief Contracting Officer3532	AGENCY PUBLIC HEARINGS
Homeless Services	Design and Construction
Office of Contracts and Procurement3532	AGENCY RULES
Housing Authority	Consumer Affairs
Purchasing Division	SPECIAL MATERIALS
Juvenile Justice	City Planning
Law	Comptroller
Parks and Recreation	Mayor's Office of Environmental
Contract Administration	Coordination
Sanitation	Changes In Personnel
Agency Chief Contracting Officer3533	<b>READERS GUIDE</b>

#### in Residence Districts

23-011

23-144

### MARTHA K. HIRST, Commissioner, Department of Citywide Administrative Services. ELI BLACHMAN, Editor of The City Record.

Published Monday through Friday, except legal holidays by the Department of Citywide Administrative Services of the City of New York under Authority of Section 1066 of the New York City Charter.

Subscription-\$500 a year; daily, \$4.00 a copy (\$5.00 by mail) Periodicals Postage Paid at New York, N.Y. POSTMASTER: Send address changes to THE CITY RECORD, 1 Centre Street, Room 2208, New York, N.Y. 10007 - 1602

2.

**Editorial Office** 1 Centre Street, Room 2208 New York N.Y. 10007-1602 Telephone (212) 669-8252

THE CITY RECORD

Subscription Changes/Information 1 Centre Street, Room 2208 New York N.Y. 10007-1602 Telephone (212) 669-8252

### PUBLIC HEARINGS AND MEETINGS

See Also: Procurement; Agency Rules

#### **BROOKLYN BOROUGH PRESIDENT**

PUBLIC HEARINGS

#### UNIFORM LAND USE REVIEW PROCEDURE

NOTICE IS HEREBY GIVEN that, pursuant to Sections 82 and 197-C of the New York City Charter, Borough President will hold a public hearing on the following matters in the **BP Conference Room, First Floor, Brooklyn Borough Hall**, 209 Joralemon Street, Brooklyn, New York 11201, commencing at 5:00 P.M. on Tuesday, September 8, 2009.

CALENDAR ITEM CYPRESS VILLAGE 371 VAN SICLEN AVENUE UDAAP - LAND DISPOSITION COMMUNITY DISTRICT 5 100014 HAK

In the matter of an application submitted by the Department of Housing Preservation and Development, pursuant to Article 16 of the General Municipal Law of New York State for the designation of property as an Urban Development Action Area and an Urban Development Action Area Project, and pursuant to Section 197-c of the New York City Charter for the disposition of property to a developer to be selected by the Zoning Map, Section No. 3d by:

eliminating within an R7-1 District a C1-4 District 1. bounded by a line 100 feet northwesterly of Southern Boulevard, a line 70 feet southwesterly of East 176th Street, and a line 80 feet southeasterly of Trafalgar Place; and

The City of New York Home Page

http://www.nyc.gov/cityrecord

provides Internet access via the WORLD WIDE WEB to solicitations and awards

- establishing within an existing R7-1 District a C1-4 District bounded by:
  - Trafalgar Place, East 176th Street, a line 100 feet northwesterly of Southern Boulevard, and a line 70 feet a. southwesterly of East 176th Street; and
  - a line 80 feet southeasterly of Trafalgar Place, a line 100 feet northwesterly of Southern Boulevard, and East 175th b. Street;

as shown on the diagram (for illustrative purposes only) dated April 20, 2009.

#### SOCIAL SECURITY ADMINISTRATION PARKING N 090343 HAX

BRONX CB - 6 N 0903 Application submitted by the Department of Housing eservation and Development (HPD):

- pursuant to Article 16 of the General Municipal Law 1. of New York State for:
  - the designation of property located at 906 and 916 East 176th Street (Block 2958, p/o Lots 106 and 109) and 907 East 175th Street (Block 2958, Lot 120) as an Urban a. Development Action Area; and
  - an Urban Development Action Area b. Project for such an area;

to facilitate accessory parking, in Community District 6.

**161ST STREET REZONING** 

## MAXIMUM LOT COVERAGE AND FLOOR AREA RATIO FOR QUALITY HOUSING BUILDINGS (in percent)

District #Through Lot# Lot# Area Ratio#

Chapter 8, shall apply as set forth in Section 28-01 (Applicability of this Chapter). \* \* \* In designated areas where the Inclusionary Housing **Program is applicable** In #Inclusionary Housing designated areas#, as listed in the

23-011
Quality Housing Program

(a) In R6A, R6B, R7A, R7B, R7D, R7X, R8A, R8B,
R8X, R9A, <u>R9D</u>, R9X, R10A or R10X Districts, any
#development# or #enlargement# shall comply with the applicable district #bulk# regulations as set forth in this Chapter and any #residential development#, #enlargement#, #extension# or convorcion shall also comply with the requirements.

conversion shall also comply with the requirements of Article II, Chapter 8 (Quality Housing Program). In R5D Districts, certain requirements of Article II,

table in this Section, the maximum permitted #floor area ratios# shall be as set forth in Section 23-52 (In Inclusionary Housing designated areas). The locations of such districts are specified in APPENDIX F of this Resolution.

Community District Community District 1, Bronx <u>Community District 4, Bronx</u> Community District 1, Brooklyn Community District 2, Brooklyn Community District 3, Brooklyn Community District 6, Brooklyn Community District 7, Brooklyn Community District 3, Manhattan Community District 6, Manhattan	Zoning District R6A R7-2 R7A R7X R8A <u>R8A R9D</u> R6 R6A R6B R7A R7A R7D R7-2 R8A R7A R8A R9A R10 R9A
Community District 7, Manhattan Community District 2, Queens	R9A R7X

23-145

### For residential buildings developed or enlarged pursuant to the Quality Housing Program R6 R7 R8 R9 R10

In the districts indicated, the maximum #lot coverage# and the maximum #floor area ratio# for any #residential building# on a #zoning lot developed# or #enlarged# pursuant to the Quality Housing Program shall be as set forth in the following table and the maximums for #developments#, or #enlargements# where permitted, located within 100 feet of a #wide street# in R6, R7 or R8 Districts without a letter suffix outside the #Manhattan Core#, shall be as designated by the same district with an asterisk. In an R6 District inside the #Manhattan Core# located within 100 feet of a #wide street#, the maximums shall be indicated by the same district with a double asterisk.

Maximum #Lot Coverage#

#Corner #Interior Lot# or Maximum #Floor

HPD to facilitate the development of a four story residential		District	Hoth	" Through Bot"	In ou mation
HPD to facilitate the development of a four-story residential building, tentatively known as Cypress Village, with	CITYWIDE N 090364 ZRY Application submitted by the Department of City Planning	R6	80	60	2.20
approximately eight condominium units to be developed under the Department of Housing Preservation and	pursuant to Section 201 of the New York City Charter, for an amendment of the Zoning Resolution of the City of New York,	R6**	80	60	2.43
Development's Quality Housing Program. (100014 HAK)	establishing two new zoning districts: C6-3D and R9D and modifying related regulations.	R6* R6A R7B	8 80	65	3.00
Note: To request a sign language interpreter, or to request TTD services, call Mr. Kevin Parris at (718) 802-3856 at least	Matter in <u>underline</u> is new, to be added;	R6B	80	60	2.00
five business days before the day of the hearing. <b>s2-8</b>	Matter in <del>strikeout</del> is to be deleted; Matter with # # is defined in Section 12-10;	R7	80	65	3.44
	* * * indicates where unchanged text appears in the Zoning Resolution	R7* R7A	80	65	4.00
CITY COUNCIL	* * * Article 1	R7D	80	65	4.20
PUBLIC HEARING	General Provisions	R7X	80	70	5.00
	Chapter 1 Title, Establishment of Controls and Interpretation of	R8 R8A R8X	80	70	6.02
NOTICE IS HEREBY GIVEN THAT the Council has scheduled the following public hearings on the matters	Regulations * * *	R8*	80	70	7.20
indicated below:	11-12 Establishment of Districts	R8B	80	70	4.00
The Subcommittee on Zoning and Franchises will hold	* * *	R9 R9A	80	70	7.52
a public hearing on the following matters in the Council Committee Room, City Hall, New York City,	R9 General Residence District R9-1 General Residence District	R9X <u>R9D</u>	80	70	9.00
New York 10007, commencing at 9:30 A.M. on	R9A General Residence District	R10	100	70	10.00
Wednesday, September 9, 2009:	R9D         General Residence District           R9X         General Residence District			* * *	
SOCIAL SECURITY ADMINISTRATION PARKING	* * *	23-532			
	C6-3 General Central Commercial District	Required re	ar yard e	quivalents	
BRONX CB - 6 C 090342 ZMX	C6-3A General Central Commercial District			* * *	
Application submitted by the Department of Housing	<u>C6-3D</u> General Central Commercial District C6-3X General Central Commercial District	However in #	flower den:	sity growth manage	ement areas# and
Preservation and Development, pursuant to Sections 197-c		in R5D, R6A.	R6B, R7A	, R7B, R7D, R7X, R	8A, R8B, R8X,
and 201 of the New York City Charter for an amendment of	ARTICLE II RESIDENCE DISTRICT REGULATIONS	R9A, <u>R9D</u> , R9	)X, R10A a	nd R10X Districts,	and for #buildings
	Chapter 3 Bulk Regulations for Residential Buildings	developed# or	:#enlarged	l# pursuant to the G	Quality Housing

\* \*

#### 23-621

#### Permitted obstructions in certain districts

R6A R6B R7A R7B R7D R7X R8A R8B R8X R9A <u>R9D</u> R9X R10A R10X (c) In

JX In the districts indicated, and for #buildings developed# or #enlarged# pursuant to the Quality Housing Program in other R6, R7, R8, R9 and R10 Districts, the permitted obstructions set forth in Control 82, 620 for the new thought of any thought of the set of t Section 23-62 shall apply to any #building or other structure#. In addition, a dormer may be allowed as a permitted obstruction within a required setback distance. Such dormer may exceed a maximum base height specified for such district provided that on any #street# frontage, the aggregate width of all dormers at the maximum base height does not exceed 60 percent of the length of the #street wall# of the highest #story# entirely below the maximum base height. For each foot of height above the maximum base height, the aggregate width of all dormers shall be decreased by one percent of the #street wall# width of the highest #story# entirely below the maximum base height.

\* \*

#### 23-633

### Street wall location and height and setback

regulations in certain districts R6A R6B R7A R7B R7D R7X R8A R8B R8X R9A <u>R9D</u> R9X R10A R10X

In the districts indicated, #street wall# location and height and setback regulations are set forth in this Section. The height of all #buildings or other structures# shall be measured from the #base plane#. The provisions of Sections 23-64 (Alternate Front Setbacks) and 23-65 (Tower Regulations) shall not apply, except as otherwise set forth for #buildings# in <u>R9D and</u> R10X Districts.

- (a)
- #Street wall# location
  R6A R7A R7D R7X <u>R9D</u>
  (1) In the districts indicated, and for
  #buildings developed# or #enlarged#
  pursuant to the Quality Housing Program
  or #wide streats# in R6 or R7 Districts on #wide streets# in R6 or R7 Districts without a letter suffix, the #street wall# of any #development# or #enlargement# shall be located no closer to the #street line# than the closest #street wall# of an existing #building# to such #street line#, located on the same #block#, and within 150 feet of such #development# or #enlargement#. However, a #street wall# need not be located further from the #street line# than 15 feet. On #corner lots#, these #street wall# location provisions shall apply along only one #street line#. \* \* \*
- (b)

Setback regulations R6A R6B R7A R7B R7D R7X R8A R8B R8X R9A R9D R9X R10A R10X In the districts indicated, and for #buildings developed# or #enlarged# pursuant to the Quality Housing Program in other R6, R7, R8, R9 and R10 Districts, setbacks are required for all portions of #buildings# that exceed the maximum base height specified in the table in this Section. Such setbacks shall be provided in accordance with the following regulations:

- At a height not lower than the minimum base height or higher than the maximum base height (1) specified in the table in this Section, a setback with a depth of at least 10 feet shall be provided from any #street wall# fronting on a #wide street#, and a setback with a depth of at least 15 feet shall be provided from any #street wall# fronting on a #narrow street#, except such dimensions may include the depth of any permitted recesses in the #street wall#
- On #narrow streets#, where a #street wall# is required to be located further than 10 feet from a #street line# in accordance with paragraph (a) of (2)this Section, the depth of the required setback above the minimum base height may be reduced one foot for every foot that the #street wall# is required to be located beyond 10 feet of the #street line#, but in no event shall a setback less than 10 feet in depth be provided above the minimum base height
- (3)These setback provisions are optional for any building wall that is either located beyond 50 feet of a #street line# or oriented so that lines drawn perpendicular to it, in plan, would intersect a #street line# at an angle of 65 degrees or less. In the case of an irregular #street line#, the line connecting the most extreme points of intersection

(Permitted obstructions in certain districts) shall not be included in tower coverage. Such tower or towers may exceed a height limit of 85 feet above the #base plane# provided:

- (1) at all levels, such tower is set back from the #street wall# of a base at least 15 feet along a #narrow street# and at least 10 feet along a #wide street#, except such dimensions may include the depth of any permitted recesses in the #street wall#
- the base of such tower complies with the #street wall# location provisions of paragraph (a) of this (2)Section and the setback provisions of paragraph (b) of this Section; and
- the minimum coverage of such tower above a height of 85 feet above the #base plane# is at least 33 percent of the #lot area# of the #zoning lot#; (3)however, such minimum coverage requirement shall not apply to the highest 40 feet of such tower.

## Dormers permitted within a required setback area pursuant to Section 23 621 (Permitted obstructions n certain districts) shall not be included in tower

- In R9D Districts, the highest four #stories#, or as (4)many #stories# as are located entirely above a height of 165 feet, whichever is less, shall have a #lot coverage# of at least 50 percent of the #story# immediately below such #stories#, and a maximum #lot coverage# of 80 percent of the #story# immediately below such #stories#. Such reduced #lot coverage# shall be achieved by one or more setbacks on each face of the tower, where at least one achieved by one or ache to be a doubt of at one setback on each tower face has a depth of at least four feet, and a width that, individually or in the aggregate, is equal to at least 10 percent of the width of such respective tower face. For the purposes of this paragraph, (c)(4), each tower shall have four tower faces, with each face being the side of a rectangle within which the outermost walls of the highest #story# not subject to the reduced #lot coverage# provisions have been inscribed. The required setbacks shall be measured from the outermost walls of the #building# facing each tower face. Required setback areas may overlap.
- In R9D Districts, for towers fronting on elevated rail lines, the outermost walls of each #story# located entirely above a height of 85 feet shall be (5)inscribed within a rectangle. The maximum length of any side of such rectangle that is parallel or within 45 degrees of being parallel to such elevated rail line shall be 125 feet, or 75 percent of the frontage of the #zoning lot# along such elevated rail line which way is loss line, whichever is less

R6A R6B R7A R7B R7D R7X R8A R8B R8X R9A <u>R9D</u> R9X **R10A R10X** (d)

- Additional regulations In the districts indicated, and for #buildings developed# or #enlarged# pursuant to the Quality Housing Program in other R6, R7, R8, R9 and R10 Districts, the following additional regulations shall apply: \* \* \*
  - In R9D Districts, where a #building# on an adjacent #zoning lot# has #dwelling unit# windows located within 30 feet of a <u>(5)</u> #side lot line# of the #development# or #enlargement#, an open area extending along the entire length of such #side lot line# with a minimum width of 15 feet shall be provided. Such open area may be obstructed only by the permitted obstructions set forth in Section 23-44 (Permitted Obstructions in Required Yards or Rear Yard Equivalents).

## <u>R6A R6B R7A R7B R7D R7X R8A R8B R8X R9A R9D R9X</u> <u>R10A R10X</u>

## MINIMUM BASE HEIGHT, MAXIMUM BASE HEIGHT AND MAXIMUM BUILDING HEIGHT

District		Minimum Base Height	Maximum Base Height	Maximum Building Height
R6B		30	40	50
R6 <u>**</u> [del]	1 <u>2</u>	30	45	55
R6 <u>*</u> [del]1	inside Core <u>***</u> [del] <u>3</u>	40	55	65
R6A				
$R6^{*[del]1}$	outside Core <u>***</u> [del] <u>3</u>	40	60	70
R7B R7 <u>*</u>	<u>*[del]2</u>			
$R7^{\underline{*}}[del]1$	inside Core <u>***</u> [del] <u>3</u>	40	60	75
R7A R7 <u>∗</u> [de	l] <u>1</u> outside Core <u>***</u> [del] <u>3</u>	40	65	80
R7D		60	85	100
R7X		60	85	125
R8B		55	60	75
R8 <u>**</u> [del]2		60	80	105
R8A R8 <u>*</u>	[del] <u>1</u>	60	85	120
R8X		60	85	150
R9A <u>**</u> [de	el] <u>2</u> <sub>R9**</sub> [del] <u>2</u>	60	95	135
R9A R9 <u>*</u> [del] <u>1</u>		60	102	145
<u>R9D</u>		<u>60</u>	<u>85</u>	<u>****</u> [del] <u>4</u>
R9X <u>**</u> [de	el] <u>2</u>	60	120	160
R9X <u>*</u> [del	] <u>1</u>	105	120	170
R10A**[0	lel] <u>2</u> <sub>R10**</sub> [del] <u>2</u>	60	125	185
R10A <u>*</u> [de	el] <u>1</u> R10 <u>*</u> [del] <u>1</u>	125	150	210
R10X		60	85	<u>****</u> [del] <u>4</u>
<u>*[del]1</u> Refers to that portion of a district which is within 100 feet of a #wide street#.				
<u>***</u> [del]2 Refers to that portion of a district on a #narrow street# except within a distance of 100 feet from its intersection with a #wide street#.				
<u>***</u> [del] <u>3</u>	Core refers to #Ma	nhattan C	Core#.	
$\underline{*****}^{[del]\underline{4}}$ #Buildings# may exceed a maximum base height of				

85 feet in accordance with paragraph (c) of this Section.

For #developments# or #enlargements# that front upon an elevated rail line, the maximum base height shall be 25 feet.

\* \* \*

 $\mathbf{5}$ 

#### 23-663 Required rear setbacks for tall buildings in other districts

\* \* \* R6A R6B R7A R7B R7D R7X R8A R8B R8X R9A <u>R9D</u> R9X **R10A R10X** 

(b) In the districts indicated, and for #buildings developed# or #enlarged# pursuant to the Quality Housing Program in other R6 through R10 Districts, no portion of a #building# that exceeds the applicable maximum base height specified in Section 23-633 (Street wall location and height and setback regulations in certain districts) shall be nearer to a #rear yard line# than 10 feet.

> In the case of a #through lot# on which a #rear yard equivalent# is provided as set forth in paragraph (a) of Section 23-533, the requirements of this Section shall apply as if such #rear yard equivalent# were two adjoining #rear yards#. If a #rear yard equivalent# is provided as set forth in paragraph (b) of Section 23-533, the requirements of this Section shall not apply.

> > \*

#### 23-90 **INCLUSIONARY HOUSING**

\* \*

23-952Floor area compensation in Inclusionary Housing designated areas

The provisions of this Section shall apply in #Inclusionary Housing designated areas# set forth in APPENDIX F of this Section.

The #residential floor area# of a #zoning lot# may not exceed the base #floor area ratio# set forth in the following table in this Section, except that such #floor area# may be increased on a #compensated zoning lot# by 1.25 square feet for each square foot of #low income floor area# provided, up to the maximum #floor area ratio# specified in the table. However, the amount of #low income floor area# required to receive such #floor area compensation# need not exceed 20 percent of the total #floor area#, exclusive of ground floor non-#residential floor area#, on the #compensated zoning lot#.

#### Maximum Residential Floor Area Ratio

District	Base #floor area ratio#	Maximum #floor area ratio#
R6B	2.00	2.20
R6*	2.20	2.42
R6** R6A R7-2*	2.70	3.60
R7A R7-2**	3.45	4.60
R7D	4.20	5.60
R7X	3.75	5.00
R8	5.40	7.20
R9	6.00	8.00
R9A	6.50	8.50
<u>R9D</u>	<u>7.5</u>	<u>10.0</u>
R10	9.00	12.00

for #zoning lots#, or portions thereof, beyond 100 feet of a #wide street#

for #zoning lots#, or portions thereof, within 100 feet of a #wide street# \*

#### **Chapter 4**

#### Bulk Regulations for Community Facility Buildings in **Residence Districts** \* \* \*

**Quality Housing Program** In R6A, R6B, R7A, R7B, R7D, R7X, R8A, R8B, R8X, R9A, <u>R9D</u>, R9X, R10A or R10X Districts, any #residential# portion of a #building# shall comply with all of the regulations of Article II, Chapter 8 (Quality Housing Program), and the entire Hbuilding# shall comply with the applicable provisions of Article II, Chapter 8. In R5D Districts, certain provisions of Article II, Chapter 8, shall apply as set forth in Section 28-01 (Applicability of this Chapter).

shall be deemed to be the #street line#. Furthermore, dormers provided in accordance with the provisions of Section 23-621 may penetrate a required setback area.

- In R9D Districts, for #developments# or (4)#enlargements# that front upon an elevated rail line, at a height between grade level and 25 feet, a setback with a depth of at least 20 feet shall be provided from the #street line# fronting on such elevated rail line. The depth of such setback may be reduced by one foot for every foot that the depth of the #zoning lot#, measured perpendicular to the elevated rail line, is less than 110 feet, but in no event shall a setback less than 10 feet in depth be provided.
- (c) Maximum building height

No #building or other structure# shall exceed the maximum building height specified in the table in this Section, except as otherwise provided below:

#### **R9D R10X**

In the districts indicated, any <code>#building#</code> or <code>#buildings#</code> or portions thereof which in the aggregate occupy not more than 40 percent of the #lot area# of a #zoning lot# (or, for #zoning lots# of less than 20,000 square feet, the percentage set forth in the table in Section 23-651), above a height of 85 feet above the #base plane#, is hereinafter referred to as a tower. <u>Dormers permitted within a</u> required setback area pursuant to Section 23-621

24-11 Maximum Coverage	Floor A	Area	Ratio	o ar	ıd	Percentage of L	ot
Coverage			4	*	*		

In R9A, R9D, R9X, R10A and R10X Districts, the bonus provisions of Sections 24-14 (Floor Area Bonus for a Public Plaza) and 24-15 (Floor Area Bonus for Arcades) shall not apply and the maximum #floor area ratio# shall not exceed that set forth in the following table:

#### MAXIMUM FLOOR AREA AND MAXIMUM LOT COVERAGE #Lot coverage# (percent of #lot area#)

del] <u>4</u>	#Floor Area Ratio#	#Corner Lot#	#Interior Lot# or #Through Lot#	District
	1.00	60	55	R1
	1.00	60	55	R2
	1.00	60	55	R3
	2.00	60	55	R4
	2.00	60	55	R5 R5A R5B
del] <u>4</u>	4.80	70	65	R6
vithin	3.00	80	60	R6A
	2.00	80	60	R5D R6B
ow	4.80	70	65	R7-1
rom its	6.50	70	65	R7-2
	4.00	80	65	R7A
	4.20	80	65	R7D
eight of	3.00	80	65	R7B

#### **THURSDAY, SEPTEMBER 3, 2009**

THE	CITY	RECORD
-----	------	--------

5.00	80	70	R7X
6.50	75	65	R8
6.50	80	70	R8A
4.00	80	70	R8B*
6.00	80	70	R8X
10.00	75	65	R9
7.50	80	70	R9A
<u>9.00</u>	<u>80</u>	<u>70</u>	R9D
9.00	80	70	R9X
10.00	75	65	R10
10.00	100	70	R10A R10X
		* * *	

#### 24-111

Maximum floor area ratio for certain community facility uses \* \*

R3 R4 R5 R6 R7 R8 R9

In the districts indicated, for any #zoning lot# containing nursing homes, health-related facilities or domiciliary care facilities for adults, each of which have secured certification by the appropriate overnmental agency, sanitariums or philanthropic or non-profit institutions with sleeping accommodations as listed in Use Group 3, the allowable #floor area ratio# shall not exceed the maximum #floor area ratio# as set forth in the following table, except where the permissible #floor area ratio# is modified pursuant to Section 74-902 (Bulk modifications for certain community facility uses).

The provisions of paragraph (b) of this Section are not applicable in R8B Districts in Community Board 8 in the Borough of Manhattan.

## MAXIMUM FLOOR AREA RATIO FOR CERTAIN COMMUNITY FACILITIES

District	Maximum #Floor Area Ratio# Permitted
R3	0.50
R4	0.75
R5 R5A R5B	1.27
R5D R6B	2.00
R6	2.43
R6A R7B	3.00
R7	3.44
R7D	4.20
R7X	5.00
R7A R8B	4.00
R8 R8A	6.02
R8X	6.00
R9	7.52
R9A	7.5
<u>R9D</u>	<u>9.00</u>
R9X	\$ * * <b>9.00</b>
24-164	

#### Location of open space for residential portion

R6A R6B R7A R7B R7D R7X R8A R8B R8X R9A <u>R9D</u> R9X R10A R10X (b) In the districts indicated, and for #buildings# in

which the #residential# portion is #developed#, or #enlarged# where permitted, pursuant to the Quality Housing Program in other R6, R7, R8, R9 (RECREATION SPACE AND PLANTING AREAS) shall apply.

24-351

such portion is:

#### Special provisions applying along district boundaries R6 R7 R8 R9 R10

In the districts indicated, if the boundary of an adjoining R1, R2, R3, R4 or R5 District coincides with a #side lot line# of a #zoning lot#, a #side yard# at least eight feet wide shall be provided along such boundary within the districts indicated. In addition, the requirements for R6B Districts in Section 23-633 (Street wall location and height and setback regulations in certain districts) shall apply to any portion of a #building# located within 25 feet of the boundary of an R1, R2, R3, R4, R5 or R6B District if the #building# that contains

- within an R6A, R7A, R7B, R7D, R7X, R8A, R8B, R8X, R9A, <u>R9D</u>, R9X, R10A or R10X District; or (a)
- within an R6, R7, R8, R9 or R10 District, without a (b) letter suffix, and any portion of the #zoning lot# is #developed# pursuant to the Quality Housing

(b) In the districts indicated, for any #development# or #enlargement#, the provisions of this Section, Section 24-53 (Alternate Front Setbacks) and Section 24-54 (Tower Regulations) shall not apply. In lieu thereof, the provisions of Section 23-60 (HEIGHT AND SETBACK REGULATIONS) shall apply. \* \* \*

#### 24-552

#### **Required rear setbacks for tall buildings**

R6A R6B R7A R7B R7D R7X R8A R8B R8X R9A <u>R9D</u> R9X R10A R10X

In the districts indicated, for any #development# or #enlargement#, and for #buildings# in which the #residential# portion is #developed# or #enlarged# (b) pursuant to the Quality Housing Program in other R6 through R10 Districts, no portion of a #building# that exceeds the maximum base height specified in the table in Section 23-633 shall be nearer to a #rear yard line# than 10 feet.

## Chapter 8 The Quality Housing Program

\* \* \*

#### 28-01 **Applicability of this Chapter**

The Quality Housing Program is a specific set of standards and requirements for #buildings# containing #residences#. In R6A, R6B, R7A, R7B, R7D, R7X, R8A, R8B, R8X, R9A, <u>R9D</u>, R9X, R10A or R10X Districts, and in the equivalent #Commercial Districts# listed in Sections 34-111 and 34-112, . In some of these standards and requirements are mandatory for the #development#, #enlargement#, #extension# of, or conversion to any #residential use# other than #single-# or #two-family residences#. In R5D Districts, only the requirements set forth in Sections 28-12 (Street Tree Planting), 28-23 (Refuse Storage and Disposal), 28-33 (Planting Areas) and 28-53 (Location of Accessory Parking) chall on play. shall apply.

#### \* \* \*

#### ARTICLE III COMMERCIAL DISTRICT REGULATIONS

#### Chapter 2

Use Regulations \* \* \*

#### 32-656

Height of signs above roof In the districts indicated, no #sign# displayed from the wall of a #building or other structure# shall extend above the except that a vertical #sign#, the horizontal width of which parallel to the wall, does not exceed 28 inches, may extend no higher than 15 feet above the roof level.

#### 32-434

Ground floor use in C4-5D and C6-3D Districts and in **Certain C2 Districts** 

#### C4-5D C6-3D

<u>In all C4 5D Districts</u> the districts indicated and in C2 Districts mapped within R7D or R9D Districts, #uses# on the ground floor or within five feet of #curb level# shall be limited ground noor of whitin hive teet of #curb level# shall be initial to non-#residential uses# which shall extend along the entire width of the #building#, and lobbies, entrances to subway stations and #accessory# parking spaces, provided such lobbies and entrances do not occupy, in total, more than 25 percent of the #street wall# width of the #building# or more than 20 linear feet of #street wall# frontage on a #wide street# or 30 linear feet on a #narrow street#, whichever is less. Such non-#residential uses# shall have a minimum depth of 30 feet from the #street wall# of the #building#. In <u>C6-3D Districts, a vertical circulation core shall be permitted</u> within such minimum 30 foot depth.

Enclosed parking spaces, or parking spaces within a #building#, including such spaces #accessory# to #residences#, shall be permitted to occupy the ground floor provided they are located beyond 30 feet of the #street wall# of the #building#. However, loading berths serving any permitted #use# in the #building# may occupy up to 40 feet of such #street# frontage and, if such #building# fronts on both a #wide street# and a #narrow street#, such loading berth shall be located only on a #narrow street#.

In C6-3D Districts, each ground floor level #street wall# of a #commercial# or #community facility use# shall be glazed with materials which may include show windows, glazed transoms or glazed portions of doors. Such glazing shall occupy at least 70 percent of the area of each such ground floor level #street wall#, measured to a height of 10 feet above the level of the adjoining sidewalk, public access area or #base plane#, whichever is higher. Not less than 50 percent of the area of each such ground floor level #street wall# shall be glazed with transparent materials and up to 20 percent of such area may be glazed with translucent materials. However, where the #street wall# or portion thereof fronts an elevated rail line or is located within 50 feet of a #street wall# that fronts an elevated rail line, the glazing requirement of the area of the ground floor level #street wall# may be reduced from70 percent to 50 percent, and not less than 35 percent of the area of each such ground floor level #street wall# shall be glazed with transparent materials and up to 15 percent of such area may be glazed with translucent materials. Furthermore, all security gates installed after (date of enactment), that are swung, drawn or lowered to secure commercial or community facility premises shall, when closed, permit visibility of at least 75 percent of the area covered by such gate when viewed from the #street#, except that this provision shall not apply to entrances or exits <u>to parking garages.</u>

#### 33-121

## In districts with bulk governed by Residence District

\*

bulk regulations C1-1 C1-2 C1-3 C1-4 C1-5 C2-1 C2-2 C2-3 C2-4 C2-5 In the districts indicated, the maximum #floor area ratio# for a #commercial# or #community facility building# is determined by the #Residence District# within which such #Commercial District# is mapped and shall not exceed the maximum #floor area ratio# set forth in the following table:

#### MAXIMUM FLOOR AREA RATIO

District	For #Commercial Buildings#	For #Community Facility Buildings#	For #Buildings# Used for Both #Commercial# and #Community Facility Uses#
R1 R2	1.00	0.50	1.00
R3-1 R3A R3X	1.00	1.00	1.00
R3-2	1.00	1.60	1.60
R4 R5	1.00	2.00	2.00
R5D R6B	2.00	2.00	2.00
R6A R7B	2.00	3.00	3.00
R7A R8B	2.00	4.00*	4.00
R7D	2.00	4.20	4.20
R6 R7-1	2.00	4.80	4.80
R7X	2.00	5.00	5.00
R7-2 R8	2.00	6.50	6.50
R8X	2.00	6.00	6.00
R9	2.00	10.00	10.00
R9A	2.00	7.5	7.5
<u>R9D</u>	2.00	<u>9.00</u>	<u>9.00</u>
R9X	2.00	9.00	9.00
R10	2.00	10.00	10.00
		* * *	

### 33-122

### **Commercial buildings in all other Commercial**

**Districts** C1-6 C1-7 C1-8 C1-9 C2-6 C2-7 C2-8 C3 C4 C5 C6 C7 C8 In the districts indicated, the maximum #floor area ratio# for a #commercial building# shall not exceed the #floor area ratio# set forth in the following table:

Districts	Maximum #Floor Area Ratio#
C3	0.50
C4-1 C8-1	1.00
C1-6 C1-7 C1-8 C1-9 C2-6 C2-7	C2-8 C7 C8-2 C8-3 2.00
C4-2A C4-3A	3.00
C4-2 C4-2F C4-3 C4-4 C4-4	D C4-5 C4-6 3.40
C4-4A C4-5A C4-5X C5-1	4.00
C4-5D	4.20
C8-4	5.00
C6-1 C6-2 C6-3	6.00
<u>C6-3D</u>	<u>9.00</u>
C4-7 C5-2 C5-4 C6-4 C6-5 C	6-8 10.00
C5-3 C5-5 C6-6 C6-7 C6-9	15.00

#### 33-123

## Community facility buildings or buildings used for both community facility and commercial uses in all other Commercial Districts C1-6 C1-7 C1-8 C1-9 C2-6 C2-7 C2-8 C3 C4 C5 C6 C8

\*

In the districts indicated, the maximum #floor area ratio# for a #community facility building#, or for a #building# used for both #commercial# and #community facility uses#, shall not exceed the #floor area ratio# set forth in the following table:

Districts	Maximum #Floor Area Ratio#
C3	1.00
C4-1	2.00
C8-1	2.40
C4-2A C4-3A	3.00
C1-6A C2-6A C4-4A C4-5A	4.00
C4-5D	4.20
C4-2 C4-3 C8-2	4.80
C4-5X	5.00
C6-1A	6.00
$\begin{array}{c} {\rm C1-6\ C1-7\ C2-6\ C4-2F\ C4-4C} \\ {\rm -4D\ C4-5\ C6-1\ C6-2\ C8-3\ C8-4} \end{array}$	6.50
C1-8A C2-7A C6-3A	7.50

Program.

#### 24 - 381Excepted through lots

### R5D R6A R6B R7A R7B R7D R7X R8A R8B R8X R9A <u>R9D</u> R9X R10A R10X (b) In the districts indicated, and in other R6, R7, R8,

R9 and R10 Districts where the #residential# portion of a #building# is #developed# or #enlarged# pursuant to the Quality Housing Program, no #rear yard# regulations shall apply to any #zoning lot# that includes a #through lot# portion that is contiguous on one side to two #corner lot# portions, and such #zoning lot# occupies the entire #block# frontage of a #street#.

#### 24-382 **Required rear yard equivalents**

\* \* \* However, in R5D, R6A, R6B, R7A, R7B, R7D, R7X, R8A, R8B, R8X, R9A, <u>R9D</u>, R9X, R10A and R10X Districts, and in other R6 through R10 Districts where the #residential# portion of a #building# is #developed# or #enlarged# out to the Quality Housing Program, on any #through lot# at least 180 feet in depth from #street to street#, a #rear yard equivalent# shall be provided only as set forth in paragraph (a) of this Section.

#### \* \*

24-522 Front setbacks in districts where front yards are not required \* \* \*

R6A R6B R7A R7B R7D R7X R8A R8B R8X R9A <u>R9D</u> R9X R10A R10X

\* \* \*

#### Chapter 3 Bulk Regulations for Commercial or Community Facility Buildings in Commercial Districts

33-12 Maximum Floor Area Ratio C1 C2 C3 C4 C5 C6 C7 C8

> \* \*

In addition, the following limitations on maximum permitted #floor area# shall apply: C1-8A C1-8X C1-9A C2-7A C2-7X C2-8A C4-6A C4-7A C5-1A C5-2A C6-2A C6-3A <u>C6-3D</u> C6-3X C6-4A (a) In contextual Commercial Districts

In the districts indicated, and in C1 and C2 Districts mapped within R9A, <u>R9D</u>, R9X, R10A or R10X Districts, no #floor area# bonuses are permitted.

C1-8X C2-7X <u>C6-3D</u> C6-3X	9.00
C1-8 C1-9 C2-7 C2-8 C4-6 C4-7 C5-1 C5-2 C5-4 C6-3 C6-4 C6-5 C6-8	10.00
C5-3 C5-5 C6-6 C6-7 C6-9	15.00
* * *	

#### 33-283

(a)

#### **Required rear yard equivalents** C1 C2 C3 C4-1 C7 C8-1 C8-2 C8-3

In the districts indicated, on any #through lot# 110 feet or more in maximum depth from #street# to #street#, one of the following #rear yard equivalents# shall be provided:

an open area with a minimum depth of 40 feet midway (or within five feet of being midway) between the two #street lines# upon which such #through lot# fronts. In C1-6A, C1-7A, C1-8X, C1-9A, C2-6A, C2-7X, C2-8A and in C1 and C2 Districts mapped within R5D, R6A, R6B, R7A, R7B, R7D, R7X, R8A, R8B, R8X, R9A, <u>R9D</u>, R9X or R10 Districts, a #rear yard equivalent# shall be provided only as set forth in this paragraph; or

\* \* \*

33-294 Other special provisions along certain district boundaries

C1-6A C1-7A C1-8A C1-9A C2-6A C2-7A C2-7X C2-8A C4-2A C4-3A C4-4A C4-4D C4-5A C4-5D C4-5X C4-6A C4-7A C5-1A C5-2A C6-2A C6-3A <u>C6-3D</u> C6-3X C6-4A C6-4X In the districts indicated, and in C1 and C2 Districts mapped within R6A, R7A, R7B, R7D, R7X, R8A, R8B, R8X, R9A, <u>R9D</u>, R9X, R10A or R10X Districts, the #development# or #enlargement# of a #building#, or portions thereof, within 25

feet of an R1, R2, R3, R4, R5 or R6B District shall comply with the requirements for R6B Districts in Section 23-633 (Street wall location and height and setback regulations in certain districts).

\* \* 33-431

#### In C1 or C2 Districts with bulk governed by surrounding Residence District

C1-1 C1-2 C1-3 C1-4 C1-5 C2-1 C2-2 C2-3 C2-4 C2-5

In the districts indicated, when mapped within R6A, R6B, R7A, R7B, R7D, R7X, R8A, R8B, R8X, (b) R9A, R0D, R1A, R7B, R7D, R7A, R0B, R0B, R0A, R9A, <u>R9D</u>, R10A or R10X Districts, the height and setback regulations of Sections 33-43 through 33-457, inclusive, shall not apply. In lieu thereof, the provisions of Section 35-24 (Special Street Wall Location and Height and Setback Regulations in Certain Districts) shall apply.

#### 33-432

#### In other Commercial Districts

C1-6A C1-7A C1-8A C1-8X C1-9A C2-6A C2-7A C2-7X C2-8A C4-2A C4-3A C4-4A C4-4D C4-5A C4-5D C4-5X C4-6A C4-7A C5-1A C5-2A C6-2A C6-3A <u>C6-3D</u> C6-3X C6-4A C6-4X

In the districts indicated, the height and setback regulations of Sections 33-43 through 33-457, inclusive, shall not apply. In lieu thereof, the provisions of Section 35-24 (Special Street Wall (b) Location and Height and Setback Regulations in Certain Districts) shall apply.

\* \*

#### 33-492

#### Height limitations for narrow buildings or enlargements

C1-6 C1-7 C1-8 C1-9 C2-6 C2-7 C2-8 C4-4D C4-5D C4-5X C4-6A C4-7A C5-1A C5-2A C6-2A C6-3A <u>C6-3D</u> C6-3X C6-4A C6-4X

In the districts indicated, and in C1 and C2 Districts mapped within R7-2, R7D, R7X, R8, R9 and R10 Districts, if the width of the #street wall# of a new #building# or the #enlarged# portion of an existing #building# is 45 feet or less, the provisions of Section 23-692 (Height limitations for narrow buildings or enlargements) shall apply to such new or #enlarged building# #enlarged building#. \* \* \*

#### Chapter 4

## Bulk Regulations for Residential Buildings in Commercial Districts

#### 34-011

Quality Housing Program **Quality Housing Program** In C1 and C2 Districts mapped within #Residence Districts# with a letter suffix, and in C1-6A, C1-7A, C1-8A, C1-8X, C1-9A, C2-6A, C2-7A, C2-7X, C2-8A, C4-2A, C4-3A, C4-4A, C4-4D, C4-5A, C4-5D, C4-5X, C4-6A, C4-7A, C5-1A, C5-2A, C6-2A, C6-3A, <u>C6-3D</u>, C6-3X, C6-4A or C6-4X Districts, #residential buildings# shall comply with all of the requirements of Article II, Chapter 8 (Quality Housing Program) Program). \* \* \*

#### 34-112

**Residential bulk regulations in other C1 or C2 Districts or in C3, C4, C5 or C6 Districts** C1-6 C1-7 C1-8 C1-9 C2-6 C2-7 C2-8 C3 C4 C5 C6 In the districts indicated, the applicable #bulk# regulations are the #bulk# regulations for the #Residence Districts# set forth in the following table:

Districts	Applicable #Reside	ence District#
C3		R3-2
C4-1		R5
C4-2 C4-3 C6-1A		R6
C4-2A C4-3A		R6A
C1-6 C2-6 C4-4 C4-5 C6-1		R7
C1-6A C2-6A C4-4A C4-5A		R7A
C4-5D		R7D
C4-5X		R7X
C1-7 C4-2F C6-2		R8
C1-7A C4-4D C6-2A		R8A
C1-8 C2-7 C6-3		R9
C1-8A C2-7A C6-3A		R9A
<u>C6-3D</u>		<u>R9D</u>
C1-8X C2-7X C6-3X		R9X
C1-9 C2-8 C4-6 C4-7 C5 C6-4 C6-	5 C6-6 C6-7 C6-8 C6-9	R10
C1-9A C2-8A C4-6A C4-7A		R10A
C5-1A C5-2A C6-4A		

and setback regulations of Sections 23-60 through 23-65, inclusive, shall not apply. In lieu thereof, Section 35-24 shall apply to such #mixed building#.

Applicable #Residence District#	District
R6A	C4-2A C4-3A
R7A	C1-6A C2-6A C4-4A C4-5A
R7D	C4-5D
R7X	C4-5X
R8A	C1-7A C4-4D C6-2A
R9A	C1-8A C2-7A C6-3A
<u>R9D</u>	<u>C6-3D</u>
R9X	C1-8X C2-7X C6-3X
R10A	C1-9A C2-8A C4-6A C4-7A
	C5-1A C5-2A C6-4A
R10X	C6-4X
	* * *
05 04	

## 35-24 Special Street Wall Location and Height and Setback

**Regulations in Certain Districts** C1-6A C1-7A C1-8A C1-8X C1-9A C2-6A C2-7A C2-7X C2-8A C4-2A C4-3A C4-4A C4-4D C4-5A C4-5D C4-5X C4-6A C4-7A C5-1A C5-2A C6-2A C6-3A <u>C6-3D</u> C6-3X C6-4A C6-4X

In the districts indicated, and in other C1 or C2 Districts when mapped within R6A, R6B, R7A, R7B, R7D, R7X, R8A, R8B, R8X, R9A, <u>R9D</u>, R9X, R10A or R10X Districts, and in other #Commercial Districts# where the #residential# portion of a #mixed building# is #developed# or #enlarged# pursuant to the Quality Housing Program, #street wall# location and height and setback regulations are set forth in this Section. The height of all #buildings or other structures# shall be measured from the #base plane#.

C1-6A C1-7A C1-8A C1-8X C1-9A C2-6A C2-7A C2-7X C2-8A C4-2A C4-3A C4-4A C4-4D C4-5A C4-5D C4-5X C4-6A C4-7A C5-1A C5-2A C6-2A C6-3A  $\underline{C6-3D}$  C6-3X C6-4A C6-4X

#### (a) Permitted obstructions

In the districts indicated, and in other C1 or C2 Districts when mapped within R6A, R6B, R7A, R7B, R7D, R7X, R8A, R8B, R8X, R9A, <u>R9D</u>, R9X, R10A or R10X Districts, and in other #Commercial Districts# where the #residential# portion of a #mixed building# is #developed# or #enlarged# pursuant to the Quality Housing Program, the permitted obstructions set forth in Section 33-42 shall apply to any #building or other structure#. In addition, a dormer may be allowed as a permitted obstruction within a required setback area. Such obstruction within a required setback area. Such dormer may exceed a maximum base height specified for such district provided that, on any #street# frontage, the aggregate width of all dormers at the maximum base height does not exceed 60 percent of the length of the #street wall# of the highest #story# entirely below the maximum base height. For each foot of height above the maximum base height, the aggregate width of all dormers shall be decreased by one percent of the #street wall# width of the highest #story# entirely below the maximum base height.

\* \* (b) #Street wall# location

(i)

C1-7A C1-8A C1-8X C1-9A C2-7A C2-7X C2-8A C4-4D C4-5D

- In the districts indicated, and in C1 or C2 Districts when mapped within R7D, R8A, R8B, R8X, R9A, <u>R9D</u>, R9X, R10A or R10X Districts, and in other C1 or C2 Districts with a #residential# equivalent of an R8, R9 or R10 District where the #residential# portion of a #mixed building# is #developed# or #enlarged# pursuant to the Quality Housing Program, the following #street wall# location provisions shall apply along #wide streets#, and along #narrow streets# within 50 feet of their intersection with a #wide street#: (2)intersection with a #wide street#:
  - The #street wall# shall be located on the #street line# and extend along the entire #street# frontage of the #zoning lot# up to at least the minimum base height specified in Table A of this Section for #buildings# in contextual districts, or Table B for #buildings# in non-contextual districts or the height of the #building#, whichever is less. To allow articulation of #street walls# at the intersection of two #street lines#, the #street wall# may be located anywhere within an area bounded by the two #street lines# and a line connecting such #street lines# at points 15 feet from their intersection.

provide a continuous sidewalk widening along such #street line#, the boundary of the sidewalk widening shall be considered to be the #street line# for the purposes of this Section.

The preceding #street wall# provisions shall not apply along #narrow streets# beyond 50 feet of their intersection with a #wide street#, nor along any #street frontage# of a #zoning lot# occupied by existing #buildings#.

C4-6A C4-7A C5-1A C5-2A C6-2A C6-3A C6-3D C6-3X C6-4A C6-4X

In the districts indicated, and in other C4, C5 or C6 Districts with a #residential# equivalent of an R8, R9 or R10 District where the #residential# portion of a #mixed building# is #developed# or #enlarged# pursuant to the Quality Housing Program, the #street wall# location requirements shall be as set forth in paragraph (b)(2), inclusive, of this Section, except that a #street wall# with a minimum height of 12 feet shall be required on a #narrow street line# beyond 50 feet of its intersection with a #wide street#, and shall extend along such entire #narrow street# frontage of the #zoning lot#.

In C6-4X Districts, #public plazas# are only permitted to front upon a #narrow street line# beyond 50 feet of its intersection with a #wide street line#. The #street wall# location provisions of this Section shall not apply along any such #street line# occupied by a #public plaza#.

In C6-3D Districts, to allow articulation of #street walls# at the intersection of two #street lines#, up to 50 percent of the area bounded by the two #street lines# and lines parallel to and 50 feet from such #street lines# and lines paralel to and 50 feet from such #street lines# may be unoccupied by a #building#. However, where one such #street line# fronts an elevated rail line, a minimum of 25 percent and a maximum of 50 percent of the area bounded by the two #street lines# and lines parallel to and 50 feet from such #street lines# shall be unoccupied by a #building# #building#.

C1-6A C1-7A C1-8A C1-8X C1-9A C2-6A C2-7A C2-7X C2-8A C4-2A C4-3A C4-4A C4-4D C4-5A C4-5D C4-5X C4-6A C4-7A C5-1A C5-2A C6-2A C6-3A  $\underline{\rm C6-3D}$  C6-3X C6-4A C6-4X

(c) Setback regulations

(3)

In the districts indicated, and in C1 or C2 Districts when mapped within R6A, R6B, R7A, R7B, R7D, R7X, R8A, R8B, R8X, R9A, <u>R9D</u>, R9X, R10A or R10X Districts, and in other #Commercial Districts# where the #residential# portion of a #mixed building# is #developed# or #enlarged# pursuant to the Quality Housing Program, all #developmentc# or #enlargementc# shall comply #developments# or #enlargements# shall comply with the following provisions:

- At a height not lower than the minimum base height or higher than the maximum base height specified in Table A of this Section for #buildings# in contextual districts, and Table B for #buildings# in (1)non-contextual districts, a setback with a depth of at least 10 feet shall be provided from any #street wall# fronting on a #wide street#, and a setback with a depth of at least 15 feet shall be provided from any #street wall# fronting on a #narrow throat# evant walk# fronting on a #narrow street#, except such dimensions may include the depth of any permitted recesses in the #street wall#.
- These setback provisions are optional for any building wall that is either located beyond 50 feet of a #street line# or (2)oriented so that lines drawn perpendicular to it in plan would intersect a #street line# at an angle of 65 degrees or less. In the case of an irregular #street line#, the line connecting the most extreme points of intersection shall be deemed to be the #street line#. Furthermore, dormers provided in accordance with the provisions of paragraph (a) of this Section may penetrate a required setback area.

In C6-3D Districts, for #developments# or #enlargements# that front upon an elevated rail line, at a height not lower (3)than 15 feet or higher than 25 feet, a setback with a depth of at least 20 feet shall be provided from any #street wall# fronting on such elevated rail line, except that such dimensions may include the depth of any permitted recesses in the #street wall# and the depth of such setback may be reduced by one foot for every foot that the depth of the #zoning

C6-4X

R10X

Chapter 5 Bulk Regulations for Mixed Buildings in Commercial Districts \* \*

#### 35-01

**35-011 Quality Housing Program** In C1 and C2 Districts mapped within R6 through R10 Districts with a letter suffix, and in C1-6A, C1-7A, C1-8A, C1-8X, C1-9A, C2-6A, C2-7A, C2-7X, C2-8A, C4-2A, C4-3A, C4-4A, C4-4D, C4-5A, C4-5D, C4-5X, C4-6A, C4-7A, C5-1A, C5-2A, C6-2A, C6-3A, <u>C6-3D</u>, C6-3X, C6-4A or C6-4X Districts, any #residential# portion of a #mixed building# shall comply with all of the regulations of Article II, Chapter # (Onality Housing Program) and the entire #building# shall 8 (Quality Housing Program), and the entire #building# shall comply with the applicable provisions of Article II, Chapter 8. In C1 and C2 Districts mapped within R5D Districts, #mixed buildings# shall comply with certain regulations of Article II, Chapter 8, as set forth in Section 28-01 (Applicability of this Chapter). \*

#### 35 - 23

#### **Residential Bulk Regulations in Other C1 or C2** Districts or in C3, C4, C5 or C6 Districts

### C1-6A C1-7A C1-8A C1-8X C1-9A C2-6A C2-7A C2-7X C2-8A C4-2A C4-3A C4-4A C4-4D C4-5A C4-5D C4-5X C4-6A C4-7A C5-1A C5-2A C6-2A C6-3A <u>C6-3D</u> C6-3X C6-4A C6-4X

In the districts indicated, the #bulk# regulations for (b) #residential# portions of #mixed buildings# are the #bulk# regulations for the #Residence Districts# set forth in the following table. However, the height

In C1 or C2 Districts when mapped within R9D Districts, to allow articulation of #street walls# at the intersection of two #street lines#, up to 50 percent of the area bounded by the two #street lines# and <u>lines parallel to and 50 feet from such</u> #street lines# may be unoccupied by a #building#. However, where one such #street line# fronts an elevated rail line, a minimum of 25 percent and a maximum of 50 percent of the area bounded by the two #street lines# and lines parallel to and 50 feet from such #street lines# shall be unoccupied by a #building#.

Recesses, not to exceed three feet in depth from the #street line#, shall be permitted (ii) on the ground floor where required to provide access to the #building#

> Above a height of 12 feet above the #base plane#, up to 30 percent of the #aggregate width of street walls# may be recessed beyond the #street line#, provided any such recesses deeper than 10 feet along a #wide street#, or 15 feet along a #narrow street#, are located within an #outer court#. Furthermore, no recesses shall be permitted within 30 feet of the intersection of two #street lines# except to articulate the #street walls# as set forth in paragraph (b)(2)(i) of this Section.

For #developments# that occupy the entire #block# frontage of a #street# and (iii)

lot#, measured perpendicular to the elevated rail line, is less than 110 feet, but in no event shall a setback less than <u>10 feet in depth be provided above the</u> minimum base height.

(i)

- The setback provisions of paragraph (c) of this Section are optional for such #developments# or #enlargements# where a building wall is within the area bounded by two intersecting #street lines# and lines parallel to and 70 feet from such #street lines#.
- Where such #development# or #enlargement# is adjacent to a #public park#, such setback (ii) may be provided at grade for all portions of #buildings# outside of the area bounded by two intersecting #street lines# and lines parallel to and 70 feet from such #street lines#, provided that any area unoccupied by a #building# shall be improved to Department of Transportation standards for sidewalks, shall be at the same level as the adjoining public sidewalks, and shall be accessible to the public at all times.

Maximum building height No #building or other structure# shall exceed the maximum building height specified in Table A of this Section for #buildings# in contextual districts, or Table B for #buildings# in non-contextual districts, except as provided in this paragraph, (d), inclusive:

#### <u>C6-3D</u> C6-4X

(d)

In the districts indicated, any #building# or #buildings#, or portions thereof, which in the aggregate occupy not more than 40 percent of the #lot area# of a #zoning lot# (or, for #zoning lots# of less than 20,000 square feet, the percentage set forth in the table in Section 33-454) above a height of 85 feet above the #base plane#, is hereinafter referred to as a tower. <u>Dormers permitted within a</u> <u>required setback area pursuant to paragraph (a) of this Section shall not be included in tower #lot coverage#. Such tower or towers may exceed a height limit of 85 feet above the #base plane#, provided:</u>

- at all levels, such tower is set back from the #street wall# of a base at least 15 feet along a #narrow street#, and at least 10 feet along a #wide street#, except such dimensions may include the depth of any permitted recesses in the #street wall#;
- (2) the base of such tower complies with the #street wall# location provisions of paragraph (b) of this Section, and the setback provisions of paragraph (c) of this Section; and
- (3) the minimum coverage of such tower above a height of 85 feet above the #base plane# is at least 33 percent of the #lot area# of the #zoning lot#; however, such minimum coverage requirement shall not apply to the highest 40 feet of such tower.
- (4) In C6-3D Districts, the highest four #stories#, or as many #stories# as are located entirely above a height of 165 feet, whichever is less, shall have a #lot coverage# of at least 50 percent of the #story# immediately below such #stories#, and a maximum #lot coverage# of 80 percent of the #story# immediately below such #stories#. Such reduced #lot coverage# shall be achieved by one or more setbacks on each face of the tower, where at least one setback on each tower face has a depth of at least four feet, and a width that, individually or in the aggregate, is equal to at least 10 percent of the width of such respective tower face. For the purposes of this paragraph, each tower shall have four tower faces, with each face being the side of a rectangle within which the outermost walls of the highest #story# not subject to the reduced #lot coverage# provisions have been inscribed. The required setbacks shall be measured from the outermost walls of the #building# facing each tower face. Required setback areas may overlap.
- (5) In C6-3D Districts, for towers fronting on elevated rail lines, the outermost walls of each #story# located entirely above a height of 85 feet shall be inscribed within a rectangle. The maximum length of any side of such rectangle that is parallel or within 45 degrees of being parallel to such elevated rail line shall be 125 feet, or 75 percent of the frontage of the #zoning lot# along such elevated rail line, whichever is less

#### Dormers permitted within a required setback area pursuant to paragraph (a) of this Section shall not be included in tower #lot coverage#.

C1-6A C1-7A C1-8A C1-8X C1-9A C2-6A C2-7A C2-7X C2-8A C4-2A C4-3A C4-4A C4-4D C4-5A C4-5D C4-5X C4-6A C4-7A C5-1A C5-2A C6-2A C6-3A  $\underline{\rm C6-3D}$  C6-3X C6-4A C6-4X

(e) Additional regulations

In the districts indicated, and in C1 or C2 Districts when mapped within R6A, R6B, R7A, R7B, R7D, R7X, R8A, R8B, R8X, R9A, <u>R9D</u>, R9X, R10A or R10X Districts, and in other #Commercial Districts# where the #residential# portion of a #mixed building# is #developed# or #enlarged# pursuant to the Quality Housing Program, the following additional provisions shall apply to all #developments# or #enlargements#:

(5)	In C6-3D Districts, where a #building# on	Article III
	an adjacent #zening let# has #dwelling	Article III

C1 or C2 mapped in R8A C1-7A C4-4D C6-2A	60	85	120
C1 or C2 mapped in R8X	60	85	150
C1 or C2 mapped in R9A** C1-8A** C2-7A** C6-3A**	60	95	135
C1 or C2 mapped in R9A*			
C1-8A* C2-7A* C6-3A*	60	102	145
<u>C1 or C2 mapped in R9D</u> <u>C6-3D</u>	<u>60</u>	<u>85****</u>	***
C1 or C2 mapped in R9X** C1-8X** C2-7X** C6-3X** C1 or C2 mapped in R9X*	60	120	160
C1-8X* C2-7X* C6-3X* C1 or C2 mapped in R10A** C1-9A** C2-8A** C4-6A** C4-7A** C5-1A** C5-2A**	105	120	170
C6-4A** C1 or C2 mapped in R10A* C1-9A* C2-8A* C4-6A* C4-7A* C5-1A* C5-2A*	60	125	185
C6-4A*	125	150	210
C1 or C2 mapped in R10X C6-4X	60	85	***

- \* Refers to that portion of a district which is within 100 feet of a #wide street#
- \*\* Refers to that portion of a district on a #narrow street#, except within a distance of 100 feet from its intersection with a #wide street#
- \*\*\* #Buildings# may exceed a maximum base height of 85 feet in accordance with paragraph (d) of this Section
- \*\*\*\* For #developments# or #enlargements# that front upon an elevated rail line, the maximum base height shall be 25 feet. \* \* \*

#### **35-31 Maximum Floor Area Ratio for Mixed Buildings** C1 C2 C3 C4 C5 C6

In all districts, except as set forth in Section 35-311, the provisions of this Section shall apply to any #zoning lot# containing a #mixed building#.

The maximum #floor area ratio# permitted for a #commercial# or #community facility use# shall be as set forth in Article III, Chapter 3, and the maximum #floor area ratio# permitted for a #residential use# shall be as set forth in Article II, Chapter 3, provided the total of all such #floor area ratios# does not exceed the greatest #floor area ratio# permitted for any such #use# on the #zoning lot#. However, in C4-7 Districts within Community District 7 in the Borough of Manhattan, such maximum #residential floor area ratio# may be increased pursuant to the provisions of Section 23-90 (INCLUSIONARY HOUSING).

In the designated areas set forth in Section 23 022 (#Inclusionary Housing designated areas#), except within Waterfront Access Plan BK-1, and in Community District 1, Brooklyn, in R6 Districts without a letter suffix, the maximum #floor area ratio# permitted for #zoning lots# containing #residential# and #commercial# or #community facility uses# shall be the base #floor area ratio# set forth in Section 23-942 for the applicable district. <u>However, in</u> #Inclusionary Housing designated areas# mapped within C4-7, C5-4, C6-3D and C6-4 districts, the maximum base #floor area ratio# for #zoning lots# containing #residential# and #commercial# or #community facility uses# shall be either the base #floor area ratio# set forth in Section 23-942 plus an amount equal to 0.25 times the non-#residential floor area ratio# provided on the #zoning lot#, or the maximum #floor area ratio# for #commercial uses# in such district, whichever is lesser.

Such The maximum base #floor area ratio# in #Inclusionary Housing designated areas# may be increased to the maximum #floor area ratio# set forth in such Section 23-942 only through the provision of #lower income housing# pursuant to Section 23-90 (INCLUSIONARY HOUSING).

A non-#residential use# occupying a portion of a #building# that was in existence on December 15, 1961, may be changed to a #residential use# and the regulations on maximum #floor area ratio# shall not apply to such change of #use#.

\* \* \*

#### <u>C6-3D</u>

In the district indicated, and in C1 or C2 districts mapped within an R9D district, for #developments# or #enlargements# on #zoning lots# fronting upon #wide streets#, or fronting upon #narrow streets# that include an elevated rail line, sidewalks, with a minimum depth of 20 feet measured perpendicular to the curb of the #street#, shall be provided along such entire #street# frontages of the #zoning lot#. In locations where the width of the sidewalk within the #street# is less than 20 feet, a sidewalk widening shall be provided on the #zoning lot# so that the combined width of the sidewalk within the #street# and the sidewalk widening equals 20 feet. However, existing #buildings# to remain on the #zoning lot# need not be removed in order to comply with this requirement. All sidewalk widenings shall be improved to Department of Transportation standards for sidewalks, shall be at the same level as the adjoining public sidewalks, and shall be accessible to the public at all times. In addition, the provisions of paragraph (f) of Section 37-53 (Design Standards for Pedestrian Circulation Spaces), subparagraphs (2) through (5) shall apply.

#### 37-40 OFF-STREET RELOCATION OR RENOVATION OF A SUBWAY STAIR

Where a #development# or #enlargement# is constructed on a #zoning lot# of 5,000 square feet or more of #lot area# that fronts on a portion of a sidewalk containing a stairway entrance or entrances into a subway station located within the #Special Midtown District# as listed in Section 81-46, the #Special Lower Manhattan District# as listed in Section 91-43, the #Special Downtown Brooklyn District# as listed in Section 101-43, the #Special Union Square District# as listed in Section 118-60 and those stations listed in the following table, the existing entrance or entrances shall be relocated from the #street# onto the #zoning lot#. The new entrance or entrances\* shall be provided in accordance with the provisions of this Section.

A relocated subway stair or a subway stair that has been renovated in accordance with the provisions of Section 37-50 (REQUIREMENTS FOR PEDESTRIAN CIRCULATION SPACE) may be counted as pedestrian circulation space pursuant to Section 37-50.

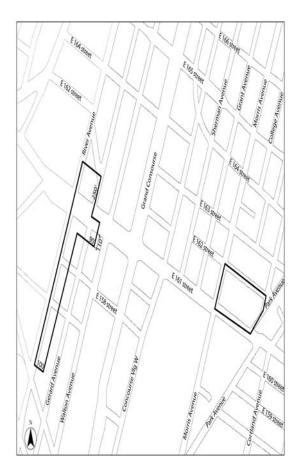
Station	Line
8th Street	BMT-Broadway
23rd Street	BMT-Broadway
23rd Street	IRT-Lexington Ave.
28th Street	IRT-Lexington Ave.
33rd Street	IRT-Lexington Ave.
34th Street	IND-8th Avenue
59th Street	IRT-Lexington Ave.
Lexington Avenue-60th St.	BMT-Broadway
<u>161st Street</u>	IND-6th Avenue

Provision of a new subway entrance or entrances pursuant to the requirements of this Section may also require satisfaction of additional obligations under the Americans for Disabilities Act of 1990 (ADA), including the ADA Accessibility Guidelines. The New York City Transit Authority should be consulted with regard to any such obligations.

#### APPENDIX F INCLUSIONARY HOUSING DESIGNATED AREAS

The boundaries of #Inclusionary Housing designated areas# are shown on the maps listed in this Appendix F. The #Residence Districts# listed for such areas shall include #Commercial Districts# where #residential buildings# or the #residential# portion of #mixed buildings# are governed by #wild # regulations of such #residence districts#.

In the R8A and R9D Districts within the areas shown on the following Map 2:



an adjacent #zoning lot# has #dwennig
unit# windows located within 30 feet of a
<u>#side lot line# of the #development# or</u>
#enlargement#, an open area extending
along the entire length of such #side lot
line# with a minimum width of 15 feet
shall be provided. Such open area may be
obstructed only by the permitted
obstructions set forth in Section 33-23
(Permitted Obstructions in Required
Yards or Rear Yard Equivalents).
•

#### TABLE A HEIGHT AND SETBACK FOR BUILDINGS IN CONTEXTUAL DISTRICTS

District	Minimum Base Height	Maximum Base Height	Maximum Building Height
C1 or C2 mapped in R6 C1 or C2 mapped in R6	SB 30 SA	40	50
C4-2A C4-3A	40	60	70
C1 or C2 mapped in R7	7B 40	60	75
C1 or C2 mapped in R7	ΥA		
C1-6A C2-6A C4-4A C4	4-5A 40	65	80
C1 or C2 mapped in R7 C4-5D	7D 60	85	100
C1 or C2 mapped in R7 C4-5X	7X 60	85	125
C1 or C2 mapped in R8	BB 55	60	75

Chapter 6 Accessory Off-Street Parking and Loading Regulations

#### 36-52

#### Size and Location of Spaces

\* \* \*

C1-6A C1-7A C1-8A C1-8X C1-9A C2-6A C2-7A C2-7X C2-8A C4-2A C4-3A C4-4A C4-4D C4-5A C4-5D C4-5X C4-6A C4-7A C5-1A C5-2A C6-2A C6-3A  $\underline{C6-3D}$  C6-4A C6-4X

#### (b) Location of parking spaces in certain districts

In the districts indicated, and in C1 and C2 Districts mapped within R5D, R6A, R6B, R7A, R7B, R7D, R7X, R8A, R8B, R8X, R9A, <u>R9D</u>, R9X, R10A and R10X Districts, #accessory# off-street parking spaces shall not be located between the #street wall# of a #building# and any #street line# that is coincident with the boundary of a #Commercial District# mapped along an entire blockfront. Where a #zoning lot# is bounded by more than one #street line# that is coincident with the boundary of a #Commercial District# mapped along an entire blockfront, this provision need not apply along more than one #street line#.

\* \* \*

Article III Chapter 7 Special Urban Design Regulations

\* \* \*

<u>37-38</u> Sidewalk Widening in Certain Districts

Portion of Community District 4, The Bronx

#### \* \* \* 161ST STREET REZONING

BRONX CB - 4 C 090365 ZMX Application submitted by the Department of City Planning pursuant to Sections 197-c and 201 of the New York City charter for an amendment of the Zoning Map, Section Nos. 3b and 6a:

amended by changing the Zoning Map. Section Nos.3b and  $\mathbf{6a:}$ 

- 1. eliminating from within an existing R7-1 District a C1-4 District bounded by Morris Avenue a line 100 feet northeasterly of East 161st Street, a line 100 feet southeasterly of Morris Avenue, and East 161st Street;
- 2. eliminating from within an existing R8 District a C1-4 District bounded by River Avenue, a line 250 feet northeasterly of East 161st Street, East 162nd Street, Gerard Avenue, East 161st Street, a line midway between Gerard Avenue and Walton Avenue, a line 100 feet southwesterly of East 161st Street, a line midway between River Avenue and Gerard Avenue, and a line 150 feet northeasterly of East 158th Street;
- 3. changing from an R7-1 District to an R8A District property bounded by East 162nd Street and its southeasterly prolongation, Park Avenue, East 161st Street, and Morris Avenue;
- 4. changing from an R8 District to a C6-2 District property bounded by East 161st Street, Concourse Village West, a line 50 feet northeasterly of East 159th Street, and a line 100 feet northwesterly of Concourse Village West;
- 5. changing from a C4-6 District to a C6-2 District property bounded by a line 140 feet northeasterly of East 161st Street, Sheridan Avenue, East 161st Street, and a line 100 feet northwesterly of Sheridan Avenue;
- 6. changing from a C8-3 District to a C6-2 District property bounded by East 161st Street, Concourse Village East, a line 150 feet southwesterly of East 161st Street, and Concourse Village West;
- changing from an R8 District to a C6-3D District property bounded by River Avenue, a line 250 feet northeasterly of East 161st Street, East 162nd Street, Gerard Avenue, East 161st Street, a line midway between Gerard Avenue and Walton Avenue, a line 110 feet southwesterly of East 161st Street, a line midway between River Avenue and Gerard Avenue, and a line 150 feet northeasterly of East 158th Street
- 8. changing from a C8-3 District to a C6-3D District property bounded by River Avenue, a line 150 feet northeasterly of East 158th Street, a line midway between River Avenue and Gerard Avenue, and a line perpendicular to the southeasterly street line of River Avenue distant 100 feet northeasterly (as measured along the street line) from the point of intersection of the southeasterly street line of River Avenue and the northeasterly street line of East 153rd Street; and
- 9. establishing within the proposed R8A district a C2-4 District bounded by East 162nd Street, a line 100 feet southeasterly of Morris Avenue, a line midway between East 161st Street and East 162nd Street, a line 100 feet northwesterly of Park Avenue, a line 100 feet northeasterly of East 161st Street, a line perpendicular to the northeasterly street line of East 161st Street distant 100 feet northwesterly (as measured along the street line) from the point of intersection of the northwesterly street line of East 161st Street and the northwesterly street line of Park Avenue, East 161st Street, and Morris Avenue;

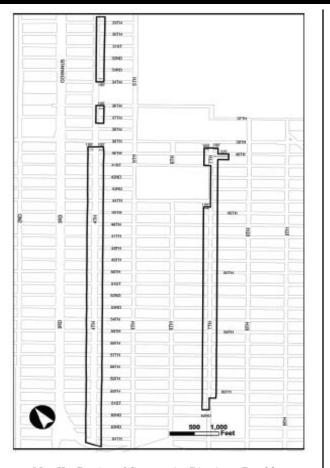
as shown on a diagram (for illustrative purposes only) dated March 30, 2009 and which includes CEQR Designation E-225.

#### SUNSET PARK REZONING

BROOKLYN CB - 7 N 090386 ZRK Application submitted by the Department of City Planning pursuant to Section 201 of the New York City Charter, for an amendment of the Zoning Resolution of the City of New York, relating to Article II, Chapter 3 (Bulk regulations for Residential Buildings in Residence Districts), Section 23-90, inclusive, relating to the extension of the Inclusionary Housing Program to proposed R7A districts.

Matter in <u>underline</u> is new, to be added; Matter in <del>strikeout</del> is old, to be deleted; Mater in # # is defined in Section 12-10; \* \* \* indicates where unchanged text appears in the Zoning Resolution

\* \* \* <del>11/19/08</del> 23-144 In designated areas where the Inclusionary Housing Program is applicable



#### Map X1. Portion of Community District 7, Brooklyn

### \* \* \*

SUNSET PARK REZONING BROOKLYN CB - 7 C 090387 ZMK Application submitted by the Department of City Planning pursuant to Sections 197-c and 201 of the New York City Charter for an amendment of the Zoning Map, Section Nos. 16b, 16d, 22a and 22c:

eliminating from within an existing R6 District a C1-3 District bounded by:

1.

- a. a line 150 feet northwesterly of Fourth Avenue, 41st Street, Fourth Avenue, a line midway between 39th Street and 40th Street, a line 150 feet southeasterly of Fourth Avenue, and 42nd Street;
- b. a line 150 feet northwesterly of Fourth Avenue, 44th Street, a line 150 feet southeasterly of Fourth Avenue, a line midway between 45th Street and 46th Street, Fourth Avenue, and 45th Street;
- c. a line 150 feet northwesterly of Fourth Avenue, 47th Street, Fourth Avenue, 46th Street, a line 150 feet southeasterly of Fourth Avenue, 61st Street, a line 150 feet northwesterly of Fourth Avenue, 58th Street, Fourth Avenue, and 57th Street;
- d. a line 150 feet northwesterly of Fifth Avenue, a line midway between 39th Street and 40th Street, a line 150 feet southeasterly of Fifth Avenue, and 41st Street;
- e. a line 150 feet northwesterly of Fifth Avenue, 43rd Street, Fifth Avenue, 44th Street, a line 150 feet southeasterly of Fifth Avenue and 50th Street;
- f. a line 150 feet northwesterly of Fifth Avenue, 56th Street, a line 150 feet southeasterly of Fifth Avenue, 59th Street, Fifth Avenue, and 60th Street;
- g. a line 150 feet northwesterly of Sixth Avenue, a line midway between 48th Street and Sunset Terrace, a line 150 feet southeasterly of Sixth Avenue, a line midway between 54th Street and 55th Street, Sixth Avenue, a line midway between 52nd Street and 53rd Street, a line 150 feet northwesterly of Sixth Avenue, 51st Street, Sixth Avenue, and 50th Street:
  - a line 150 feet northwesterly of Sixth

h.

i.

j.

a line 150 feet northwesterly of Fifth Avenue, 60th Street, a line 150 feet southeasterly of Fifth Avenue, a line midway between 62nd Street and 63rd Street, a line 100 feet southeasterly of Fifth Avenue, and 63rd Street;

c.

3.

4.

5.

6.

d.

e.

f.

- changing from an R6 District to an R4-1 District property bounded by Gowanus Expressway, a line midway between 61st Street and 62nd Street, a line 100 feet northwesterly of Fourth Avenue, and a line midway between 62nd Street and 63rd Street;
- changing from an R6 District to an R4A District property bounded by the northwesterly street line of Second Avenue, a line midway between 61st Street and 62nd Street and its northwesterly prolongation, a line 380 feet southeasterly of Second Avenue, 62nd Street, a north westerly service road of the Gowanus Expressway, and a line midway between 62nd Street and 63rd Street and its northwesterly prolongation;

changing from an R6 District to an R6A District property bounded by:

- a. Gowanus Expressway, a line midway between 57th Street and 58th Street, a line 100 feet northwesterly of Fourth Avenue, and 60th Street;
- a line 100 feet northwesterly of Gowanus Expressway, 61st Street, a line 100 feet northwesterly of Fourth Avenue, a line midway between 61st Street and 62nd Street, Gowanus Expressway, a line midway between 62nd and 63rd Street, a line 100 feet northwesterly of Fourth Avenue, Gowanus Expressway, 64th Street, Third Avenue (Northwesterly portion), a north westerly service road of the Gowanus Expressway, and 62nd Street;
- c. a line 100 feet southeasterly of Fourth Avenue, a line midway between 60th Street and 61st Street, a line 100 feet northwesterly of Fifth Avenue, 57th Street, a line 100 feet southeasterly of Fifth Avenue, 63rd Street, Fifth Avenue, 64th Street, a line 100 feet northwesterly of Fifth Avenue, and a line midway between 61st Street and 62nd street;
- d. a line 100 feet northwesterly of Fifth Avenue, a line midway between 39th Street and 40th Street, a line 100 feet southeasterly of Fifth Avenue, the northeasterly, northwesterly and southwesterly boundary line of Sunset Park, a line 100 feet southeasterly of Fifth Avenue, and 47th Street;
- e. a line 505 feet northwesterly of Sixth Avenue and its southwesterly prolongation, 40th Street, a line 155 feet northwesterly of Sixth Avenue and its southwesterly prolongation, and the northeasterly boundary line of Sunset Park; and
- f. a line 100 feet northwesterly of Sixth Avenue and its northeasterly prolongation, the southwesterly boundary line of Sunset Park, a line 100 feet southeasterly of Sixth Avenue and its northeasterly prolongation, the northeasterly, northwesterly and southwesterly boundary line of Rainbow Park, a line 100 feet southeasterly of Sixth Avenue, and 61st Street;
- changing from an R6 District to an R6B District property bounded by:
  - a. a line 100 feet southeasterly of Fourth Avenue, a line midway between 28th Street and 29th Street, Fifth Avenue, 35th Street, a line 200 feet northwesterly of Fifth Avenue, a line midway between 37th Street and 38th Street, a line 100 feet southeasterly of Fourth Avenue, 36th Street, Fourth Avenue, and 34th Street;
  - b. Gowanus Expressway, a line midway between 39th Street and 40th Street, a line 100 feet northwesterly of Fourth Avenue, and a line midway between 57th Street and 58th Street;
  - c. the northwesterly street line of Second Avenue, a line midway between 60th Street and 61st Street and its northwesterly prolongation, a line 350 feet southeasterly of Second Avenue, a line midway between 59th Street and 60th Street, a line 100 feet northwesterly of Third Avenue, 60th Street, a line 100 feet northwesterly of Fourth Avenue, 61st Street, a line 100 feet northwesterly of Third Avenue, 62nd Street, a line 380 feet southeasterly of Second Avenue, and a line midway between 61st Street and 62nd Street and its northwesterly prolongation;

In #Inclusionary Housing designated areas#, as listed in the following table, the maximum permitted #floor area ratios# shall be as set forth in Section 23-942 (In Inclusionary Housing designated areas). The locations of such districts are specified in Section 23-922 (Inclusionary Housing designated areas).

Community District	Zoning District
Community District 2, Brooklyn Community District 3, Brooklyn Community District 7, Brooklyn Community District 3, Manhattan Community District 6, Manhattan Community District 7, Manhattan	R6 R6A R6B R7A R7A R7D <u>R7A</u> R8A R7A R8A R9A R10 R9A R7X

23-922

#### Inclusionary housing designated areas

The Inclusionary Housing Program shall apply in the following areas:

\* \*

(x) In Community District 7, in the Borough of Brooklyn, in the R7A Districts within the areas shown on the following Map X1:

Avenue, 56th Street, a line 150 feet southeasterly of Sixth Avenue, and a line midway between 58th Street and 59th Street;

- a line 150 feet northwesterly of Seventh Avenue, 58th Street, a line 150 feet southeasterly of Seventh Avenue, a line midway between 60th Street and 61st Street, Seventh Avenue, and a line midway between 61st Street and 62nd Street; and
- a line 150 feet northwesterly of Eighth Avenue, a line midway between 39th Street and 40th Street/Finlandia Street, a line 150 feet southeasterly of Eighth Avenue, and a line midway between 60th Street and 61st Street;
- 2. eliminating from within an existing R6 District a C2-3 District bounded by:
  - a. Fourth Avenue, 30th Street, a line 150 feet southeasterly of Fourth Avenue, and 34th Street;
  - b. a line 150 feet northwesterly of Fourth Avenue, 61st Street, a line 150 feet southeasterly of Fourth Avenue, the northeasterly service road of the Gowanus Expressway, Fourth Avenue, 64th Street, a southeasterly boundary line of a Park and its southwesterly prolongation, and a northeasterly boundary line of a Park; and
- a line 100 feet southeasterly of Fourth Avenue, a line midway between 39th Street and 40th Street, a line 100 feet northwesterly of Fifth Avenue, 50th Street, a line 150 feet northwesterly of Fifth Avenue, 56th Street, a line 100 feet northwesterly of Fifth Avenue, and a line midway between 60th Street and 61st Street;
- a line 100 feet southeasterly of Fourth Avenue, a line midway between 61st Street and 62nd Street, a line 100 feet northwesterly of Fifth Avenue, 64th Street, Fifth Avenue, and the northeasterly service road of Gowanus Expressway;

a line 100 feet southeasterly of Fifth Avenue, a line midway between 39th Street and 40th Street, a line 100 feet northwesterly of Seventh Avenue, the northeasterly boundary line of Sunset

Park, a line 155 feet northwesterly of Sixth Avenue and its southwesterly prolongation, 40<sup>th</sup> Street, a line 505 feet northwesterly of Sixth Avenue and its southwesterly prolongation, and the northeasterly boundary line of Sunset Park;

- a line 100 feet southeasterly of Fifth g. Avenue, the southwesterly boundary line of Sunset Park, a line 100 feet northwesterly of Sixth Avenue and its northeasterly prolongation, 61st Street, a line 100 feet southeasterly of Sixth Avenue, the southwesterly, northwesterly and northeasterly boundary line of Rainbow Park, a line 100 feet southeasterly of Sixth Avenue and its northeasterly prolongation, the southwesterly boundary line of Sunset Park and its southeasterly prolongation, Seventh Avenue, a line midway between 44th Street and 45th Street, a line 100 feet northwesterly of Seventh Avenue, a line midway between 61st Street and 62nd Street, a line 100 feet northwesterly of Sixth Avenue, a line midway between 62nd Street and 63rd Street, a line 100 feet southeasterly of Fifth Avenue, 56th Street, a line 150 feet southeasterly of Fifth Avenue, and 50th Street; and
- h. a line 100 feet southeasterly of Seventh Avenue, a line midway between 39th Street and 40th Street/Finlandia Street, a line 100 feet northwesterly of Eighth Avenue, a line midway between 60th Street and 61st Street, a line 100 feet southeasterly of Seventh Avenue, a line midway between 40th Street/ Finlandia Street and 41st Street, a line 325 feet southeasterly of Seventh Avenue, and 40th Street/ Finlandia Street;
- 7. changing from a C4-3 District to an R6B District property bounded by:
  - a line 150 feet northwesterly of Fifth a. Avenue, 50th Street, a line 100 feet northwesterly of Fifth Avenue, and 56th Street; and
  - a line 100 feet southeasterly of Fifth Avenue, 50th Street, a line 150 feet b. southeasterly of Fifth Avenue, and 56th Street:
- changing from an R6 District to an R7A District 8. property bounded by:
  - Fourth Avenue, a line midway between a. 28th Street and 29th Street, a line 100 feet southeasterly of Fourth Avenue, and 34th Street;
  - b. Fourth Avenue, 36th Street, a line 100 feet southeasterly of Fourth Avenue, and a line midway between 37th Street and 38th Street;
  - a line 100 feet northwesterly of Fourth c. Avenue, a line midway between 39th Street and 40th Street, a line 100 feet southeasterly of Fourth Avenue, and the north easterly service road of Gowanus Expressway, Fourth Avenue, and Gowanus Expressway; and
  - d. a line 100 feet northwesterly of Seventh Avenue, a line midway between 39th Street and 40th Street, a line 100 feet southeasterly of Seventh Avenue, 40th Street/Finlandia Street, a line 325 feet southeasterly of Seventh Avenue, a line midway between 40th Street/ Finlandia Street and 41st Street, a line 100 feet southeasterly of Seventh Avenue, a line midway between 60th Street and 61st Street, Seventh Avenue, a line midway between 61st Street and 62nd Street, a line 100 feet northwesterly of Seventh Avenue, a line midway between 44th Street and 45th Street, Seventh Avenue, the southeasterly prolongation of the southwesterly boundary line of Sunset Park, and the southeasterly and northeasterly boundary line of Sunset Park;
  - changing from an R6 District to a C4-3A District property bounded by:

9.

a. a line 100 feet northwesterly of Fifth Avenue, 47th Street, a line 100 feet southeasterly of Fifth Avenue, and 50th Street; and

- a line 100 feet northwesterly of Fifth c. Avenue, 57th Street, a line 100 feet southeasterly of Fifth Avenue, 59th Street, Fifth Avenue, 60th Street, a line 100 feet southeasterly of Fifth Avenue, 63rd Street, Fifth Avenue, and 64th Street:
- Sixth Avenue, 50th Street, a line 100 feet d. southeasterly of Sixth Avenue and 51st Street:
- e. a line 100 feet northwesterly of Sixth Avenue, 51st Street, Sixth Åvenue, 52nd Street, a line 100 feet southeasterly of Sixth Avenue, 53rd Street, Sixth Avenue, and a line midway between 52nd Street and 53rd Street;
- a line 100 feet northwesterly of Sixth Avenue, 56th Street, Sixth Avenue, and f. 57th Street;
- Sixth Avenue, 57th Street, a line 100 feet g. southeasterly of Sixth Avenue, and 58th Street; and
- h. a line 100 feet northwesterly of Sixth Avenue, 58th Street, Sixth Avenue, and a line midway between 58th Street and 59th Street
- establishing within a proposed R7A a C2-4 District 13. bounded by
  - Fourth Avenue, a line midway between 28th Street and 29th Street, a line 100 feet southeasterly of Fourth Avenue, and a. 34th Street:
  - Fourth Avenue, 36th Street, a line 100 b. feet southeasterly of Fourth Avenue, and 37th Street:
  - a line 100 feet northwesterly of Fourth c. Avenue, a line midway between 39th Street and 40th Street, a line 100 feet southeasterly of Fourth Avenue, the northeasterly service road of Gowanus Expressway, Fourth Avenue, and 64th Street; and
  - a line 100 feet northwesterly of Seventh d. Avenue, a line midway between 45th Street and 46th Street, Seventh Avenue, Sunset Terrace, a line 100 feet southeasterly of Seventh Avenue, a line midway between 60th Street and 61st Street, Seventh Avenue, and a line midway between 61st Street and 62nd Street

as shown on a diagram (for illustrative purposes only) dated April 20, 2009, and which includes CEQR Designation E-236.

#### THE GREEK KITCHEN

 THE GREEK KITCHEN

 20095133 TCM

 Application pursuant to Section 20-225 of the Administrative

 Code of the City of New York, concerning the petition of the

 Greek Kitchen, Inc., d/b/a The Greek Kitchen, for a revocable

 consent to construct, maintain and operate an enclosed

 sidewalk café at 885-889 Tenth Avenue.

#### HARBOUR

MANHATTAN CB-2 20095598 TCM Application pursuant to Section 20-226 of the Administrative Code of the City of New York, concerning the petition of RRBV Associates, LLC, d/b/a Harbour, for a revocable consent to establish, maintain and operate an unenclosed sidewalk café at 290 Hudson Street.

AGED BAR & GRILL QUEENS CB - 6 20095695 TCQ Application pursuant to Section 20-226 of the Administrative Code of the City of New York, concerning the petition of A & A Food Enterprises, LLC, d/b/a Aged Bar & Grill, for a revocable consent to establish, maintain and operate an unenclosed sidewalk café at 107-02 70th Road.

The Subcommittee on Landmarks, Public Siting and Maritime Uses will hold a public hearing on the following matters in the Council Committee Room, City Hall, New York City, New York 10007, commencing at 11:00 A.M. on Wednesday, September 9,

#### JOHN PEIRCE RESIDENCE

MANHATTAN CB - 5 20105018 HKM (N 100003 HKM) Designation (List No. 414/LP- 2327) by the Landmarks Preservation Commission pursuant to Section 3020 of the New York City Charter of the landmark designation of the John Peirce Residence located at 11 East 51st Street (Block 1287, Lot 10), as an historic landmark.

MOUNT OLIVE FIRE BAPTIZED HOLINESS CHURCH MANHATTAN CB - 10 20105019 HKM (N 100004 HKM) Designation (List No. 414/LP- 2320) by the Landmarks Preservation Commission pursuant to Section 3020 of the New York City Charter of the landmark designation of the Mount Olive Fire Baptized Holiness Church located at 308 West 122nd Street (aka 304-308 West 122nd Street), as an historic landmark.

its southern curbline, easterly along said curbline to a point formed by its intersection with a line extending northerly from the eastern property line of 426 Park Place, southerly along said property line, easterly along the northern property lines of 423 to 429 Sterling Place, southerly along a portion of the eastern property line of 429 Sterling Place, easterly along the northern property line of 431 Sterling Place, southerly along the eastern property line of 431 Sterling Place, across Sterling Place to its southern curbline, easterly along said curbline to a point formed by its intersection with a line extending northerly from the eastern property line of 446 Sterling Place, southerly along said property line, westerly along the southern property lines of 446 to 364 Sterling Place, northerly along a portion of the western property line of 364 Sterling Place, westerly along the southern property line of 346 Sterling Place, aka 185 Underhill Avenue and across Underhill Avenue to its western curbline, southerly along said curbline to the northwest corner of Underhill Avenue and St. John's Place, westerly along the northern curbline of St. John's Place to a point formed by its intersection with a line extending southerly from the western property line of 323 St. John's Place, aka 200 Underhill Avenue, northerly along the angled property lines of 323 St. John's Place, aka 200 Underhill Avenue, and 198 to 188 Underhill Avenue, easterly along a portion of the northern property line of 188 Underhill Avenue, northerly along the western property lines of 186 Underhill Avenue (aka 186A Underhill Avenue) to 176 Underhill Avenue, aka 340-344 Sterling Place, and across Sterling Place to its northern curbline, westerly along said curbline to a point formed by its intersection with a line extending northerly across Sterling Place from a portion of the eastern property line of 288 Sterling Place, aka 29 Butler Place, southerly across Sterling Place and said property line, following its eastward angle to the northern curbline of Butler Place, westerly along said curbline to a point formed by its intersection with a line extending southerly from a portion of the western property line of 286 Sterling Place, aka 27 Butler Place, northerly along said property line, westerly along the angled southern property lines of 284 and 282 Sterling Place, continuing westerly along the southern property lines of 280 to 276 Sterling Place, southerly along a portion of the eastern property line of 274 Sterling Place, westerly along the southern property line of 274 Sterling Place, northerly along a portion of the western property line of 274 Sterling Place, westerly along the southern property line of 274 Sterling Place, esterly along the southern property line of 272 Sterling Place and the angled southern property lines of 270 and 268 Sterling Place, northerly along the western property line of 268 Sterling Place and across Sterling Place to its northern surpline, westerly along acid surpline to the method. curbline, westerly along said curbline to the northeast corner of Sterling Place and Vanderbilt Avenue, northerly along the eastern curbline of Vanderbilt Avenue and across Park Place to a point in said curbline formed by its intersection with a line extending eastward from the southern property line of 630A Vanderbilt Avenue, westerly across Vanderbilt Avenue and along said property line, southerly along a portion of the eastern property line of 210A-220 Prospect Place and the eastern property line of 233-235 Park Place, across Park Place and continuing southerly along the eastern property line of 248 Park Place, westerly along the southern property line of 248 Park Place, southerly along a portion of the eastern property line of 226-246 Park Place, westerly along the southern property line of 226-246 Park Place, southerly along the eastern property line of 213 Sterling Place to the northern curbline of Sterling Place, westerly along said curbline northerly along the eastern curbline of Flatbush Avenue, easterly along the northern property line of 375 Flatbush Avenue, easterly along the northern property lines of 375 Flatbush Avenue and 183 to 187 Sterling Place, northerly along portions of the western property lines of 189-191 Sterling Place and 200 Park Place, westerly along a portion of the southern property line of 200 Park Place and the southern property lines of 196 to 188 Park Place and the angled southern property lines of 186 to 180 Park Place, northerly along the western property line of 180 Park Place and across Park Place to its northern curbline, westerly along said curbline, northerly along the eastern curbline of Carlton Avenue to a point in said curbline formed by its intersection with a line extending easterly from the southern property line of 632A Carlton Avenue, westerly across Carlton Avenue and along said property line to a point formed by its intersection with a line extending southerly from the western property line of 632 Carlton Avenue, northerly along said line and the western property line of 632 Carlton Avenue, easterly along a portion of the northern property line of 632 Carlton Avenue, northerly along the western property lines of 628-630 and 626 Carlton Avenue, westerly along the angled southern property lines of 140 and 138 Prospect Place, northerly along a portion of the western property line of 138 Prospect Place, westerly along the southern property line of 321 Flatbush Avenue to the eastern curbline of Flatbush Avenue, northerly along the eastern curbline of Flatbush Avenue to the northern curbline of Prospect Place, westerly along said curbline to a point formed by its intersection with a line extending southward from the western property line of 115 Prospect Place, northerly along said property line and the angled western property lines of 112 to 102 St. Mark's Avenue, westerly along the southern property line of 283 Flatbush Avenue to the eastern curbline of Flatbush Avenue, northerly along said curbline to the northern curbline of St. Mark's Avenue, westerly along the northern curbline of Saint Mark's Avenue to a point formed by its intersection with a line extending southward from the western property line of

- b. a line 100 feet northwesterly of Fifth Avenue, 56th Street, a line 100 feet southeasterly of Fifth Avenue and 57th Street:
- changing from a C4-3 District to an C4-3A District 10. property bounded by a line 100 feet northwesterly of Fifth Avenue, 50th Street, a line 100 feet southeasterly of Fifth Avenue, and 56th Street;
- 11. establishing within an existing R6 District a C2-4 District bounded by a line 100 feet northwesterly of Eighth Avenue, a line midway between 39th Street and 40th Street/Finlandia Street, Eighth Avenue, and a line midway between 60th Street and 61st Street:
- 12.
  - a line 100 feet northwesterly of Third a. Avenue, 61st Street, Third Avenue, and 62nd Street;
  - b. a line 100 feet northwesterly of Fifth Avenue, a line midway between 39th Street and 40th Street, a line 100 feet southeasterly of Fifth Avenue, the northeasterly, northwesterly and southwesterly boundary line of Sunset Park, a line 100 feet southeasterly of Fifth Avenue, and 47th Street;

94 GREENWICH STREET HOUSE MANHATTAN CB - 1 20105020 HKM (N 100001 Designation (List No. 414/LP- 2218) by the Landmarks 20105020 HKM (N 100001 HKM) Preservation Commission pursuant to Section 3020 of the New York City Charter of the landmark designation of 94 Greenwich Street (aka 14-18 Rector Street) (Block 53, Lot 41), as an historic landmark.

PROSPECT HEIGHTS HISTORIC DISTRICT BROOKLYN CB - 8 20105021 HKK (N 100002 HKK) Designation (List No. 414/LP- 2314) by the Landmarks Preservation Commission pursuant to Section 3020 of the BROOKLYN CB - 8 New York City Charter of the landmark designation of Prospect Heights Historic District. The district boundaries are: property bounded by a line beginning at the southwest corner of Underhill Avenue and Prospect Place, extending southerly along the western curbline of Underhill Avenue to a point in said curbline formed by its intersection with a line extending westerly from the northern property line of 349-351 Park Place, aka 147-151 Underhill Avenue (Block 1160, Lot 1), easterly across Underhill Avenue and along said property line, northerly along the western property line of 369 Park Place, easterly along the northern Property lines of 369 to 411 Park Place and a portion of the northern property line of 413 Park Place, easterly along the angled northern property lines of 413 to 421 Park Place, southerly along the eastern property line of 421 Park Place across Park Place to

75 St. Mark's Avenue, northerly along said property line, easterly along the northern property line of 75 St. Mark's Avenue, northerly along a portion of the western property line of 77 St. Mark's Avenue, easterly along the northern property lines of 77 to 107 St. Mark's Avenue and a portion of the northern property line of 109 St. Mark's Avenue, northerly along the western property line of Block 1143, Lot 140 (an interior lot), westerly along a portion of the southern property line of 538 Bergen Street and the southern property lines of 536 and 534 Bergen Street, northerly along the western property line of 534 Bergen Street and across Bergen Street to the northern curbline of Bergen Street, westerly along said curbline to a point formed by its intersection with a line extending southward from the western property line of 521 Barrow Grief States and St 531 Bergen Street, northerly along said property line, easterly along the northern property lines of 531 to 535 Bergen Street and a portion of the northern property line of 537 Bergen Street, northerly along the western property line of 546 Dean Street to the southern curbline of Dean Street, easterly along the southern curbline of Dean Street to a point formed by its intersection with a line extending southerly from the western property line of 536 Carlton Avenue, aka 561-565 Dean Street, northerly across Dean Street and along the western property lines of 536 to 522 Carlton Avenue, easterly along a portion of the northern property line of 522 Carlton Avenue, northerly along the western property lines of 520 to 516 Carlton Avenue, aka 734-738 Pacific Street, to the southern curbline of Pacific Street, easterly along said curbline to the southwest corner of Pacific Street and Carlton Avenue, southerly along the western curbline of Carlton Avenue and across Dean Street to the southwest corner of Dean Street and Carlton Avenue, easterly across Carlton Avenue and along the southern curbline of Dean Street to a point formed by its intersection with a line extending northerly from the eastern property line of 555 Carlton Avenue, aka 574 Dean Street, southerly along the eastern

property lines of 555 to 565A Carlton Avenue and a portion of the eastern property line of 567 Carlton Avenue, easterly along the northern property lines of 573 to 585 Bergen Street, Southerly along the eastern property line of 585 bergen Street and across Bergen Street to the southern curbline of Bergen Street, easterly along said curbline to a point formed by its intersection with a line extending southward and across Bergen Street from the western property line of 570 Vanderbilt Avenue, aka 635 Bergen Street, northerly across Bergen Street and along the western property lines of 570 to 566 Vanderbilt Avenue and a portion of the western property line of 564 Vanderbilt Avenue, westerly along a portion of the southern property line of 564 Vanderbilt Avenue, northerly southern property line of 564 Vanderbilt Avenue, northerly along portions of the western property lines of 564 and 560 Vanderbilt Avenue, easterly along a portion of the northern property line of 560 Vanderbilt Avenue, northerly along a portion of the western property line of 560 Vanderbilt Avenue and the western property lines of 558 to 552 Vanderbilt Avenue, aka 662 Dean Street to the southern curbline of Dean Street, easterly along said curbline and across Vanderbilt Avenue to the southerst corner of Vanderbilt Avenue and Dean Street, northerly across Dean Street and Avenue and Dean Street, northerly across Dean Street and along the eastern curbline of Vanderbilt Avenue to the southeast corner of Vanderbilt Avenue and Pacific Street, easterly along the southern curbline of Pacific Street to a point formed by its intersection with a line extending northward from the eastern property line of 565 Vanderbilt Avenue, aka 820-826 Pacific Street, southerly along the eastern property lines of 565 to 583 Vanderbilt Avenue and across Dean Street to its southern curbline, easterly along said curbline to a point formed by its intersection with a line extending northward from the eastern property line of 680 Dean Street, southerly along the eastern property line of 680 Dean Street and the angled eastern property line of 589 Vanderbilt Avenue, easterly along a portion of the northern property line of 591 Vanderbilt Avenue, southerly along the eastern property line of 591 Vanderbilt Avenue and a portion of the eastern property line of 593 Vanderbilt Avenue, easterly along a portion of the northern property line of 593 Vanderbilt Avenue, southerly along a portion of the eastern property line of 593 Vanderbilt Avenue and the eastern property lines of 593<sup>1</sup>/<sub>2</sub> to 601 Vanderbilt Avenue, aka 651 Bergen Street, continuing southerly across Bergen Street to its southern curbline, westerly along said curbline to a point formed by its intersection with a line extending northerly from the eastern property line of 603 Vanderbilt Avenue, aka 640 Bergen Street, southerly along the eastern property lines of 603 to 623 Vanderbilt Avenue to the northern curbline of St. Mark's Avenue, westerly along said curbline to a point formed by its intersection with a line extending northerly and across St. Mark's Avenue from the eastern property line of 625 Vanderbilt Avenue, aka 236 St. Mark's Avenue, southerly across St. Mark's Avenue and along the eastern property lines of 625 to 633 Vanderbilt Avenue and a portion property lines of 625 to 633 Vanderbilt Avenue and a portion of the eastern property line of 635 Vanderbilt Avenue, easterly along the northern property lines of 239 to 277 Prospect Place, northerly along a portion of the western property line of 281 Prospect Place, easterly along a portion of the northern property line of 281 Prospect Place, southerly along a portion of the eastern property line of 281 Prospect Place, easterly along a portion of the northern property lines of 281 Prospect Place and the northern property lines of 287 of 281 Prospect Place and the northern property lines of 287 and 289 Prospect Place, southerly along the angled portion of the eastern property lines of 289 and 291 Prospect Place, easterly along the angled northern property lines of 293 to 297 Prospect Place, southerly along a portion of the eastern property line of 297 Prospect Place, easterly along the northern property lines of 299 to 307 Prospect Place, southerly along a portion of the eastern property line of 307 Prospect Place Prospect Place, easterly along the northern property line of 309 Prospect Place, southerly along the eastern property line of 309 Prospect Place and across Prospect Place to its southern curbline, and easterly along said curbline to the point of the beginning.

The Subcommittee on Planning, Dispositions and Concessions will hold a public hearing in the Council Committee Room, City Hall, New York City, New York 10007, commencing at 1:00 P.M. on Wednesday, September 9, 2009.

s2-9

#### **CITY PLANNING COMMISSION**

PUBLIC HEARINGS

NOTICE IS HEREBY GIVEN THAT RESOLUTIONS Have been adopted by the City Planning Commission scheduling public hearings on the following matters to be held at Spector Hall, 22 Reade Street New York, New York, on Wednesday, September 9, 2009, commencing at 9:00 A.M.

BOROUGH OF BROOKLYN Nos. 1, 2, 3 & 4 BROADWAY TRIANGLE URBAN RENEWAL AREA No. 1 C 090413 ZMK **CD 1** MATTER OF an application subm Department of Housing Preservation and Development pursuant to Sections 197-c and 201 of the New York City Charter for an amendment of the Zoning Map, Section No. 13b:

feet southwesterly of Throop Avenue, a line midway between Lynch Street and Middleton Street, a line 100 feet northeasterly of Union Avenue, a line 100 feet northeasterly of Harrison Avenue, Lorimer Street, Harrison Avenue, the southwesterly centerline prolongation of Walton Street, and Union Avenue; and

- establishing within a proposed R7A a C2-4 District bounded by
  - Walton Street, Throop Avenue, Bartlett Street, and a line 100 feet southwesterly (a) of Throop Avenue; and

2)

(b) Walton Street, a line 100 feet northeasterly of Harrison Avenue, a line 100 feet northerly of Flushing Avenue, a line perpendicular to the northwesterly street line of Whipple Street distant 50 feet northeasterly (as measured along the street line) from the point of intersection of the northwesterly street line of Whipple Street and the northerly street line of Flushing Avenue, Whipple Street, Flushing Avenue, and Harrison Avenue,;

as shown on a diagram (for illustrative purposes only) dated May 18, 2009 and subject to the conditions of CEQR Declaration E-238.

#### No. 2

N 090414 ZRK CD1 IN THE MATTER OF an application submitted by the Department of Housing Preservation and Development pursuant to Section 201 of the New York City Charter, for an amendment of the Zoning Resolution of the Čity of New York, relating to Article II, Chapter 3 (Bulk regulations for Residential Buildings in Residence Districts), Section 23-90, inclusive, relating to the extension of the Inclusionary Housing Program to proposed R6A and R7A Districts.

Underlined matter is new, to be added.

Matter in strikeout or crossed out is old, to be deleted. \* \* indicates where unchanged text appears in the Zoning Resolution. \* \* \*

#### APPENDIX F (7/29/09)

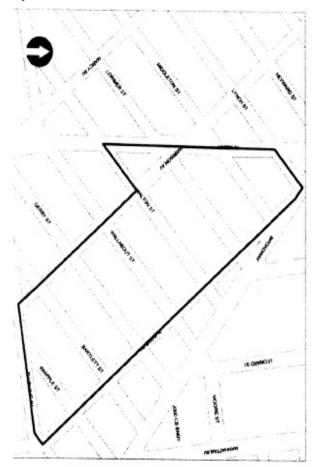
7.

INCLUSIONARY HOUSING DESIGNATED AREAS The boundaries of #Inclusionary Housing designated areas# are shown on the maps listed in this Appendix F. The #Residence Districts# listed for such areas shall include #Commercial Districts# where #residential buildings# or the #residential# portion of #mixed buildings# are governed by #bulk# regulations of such #residence districts#.

#### **Brooklyn, Community District 1**

In Waterfront Access Plan BK-1, as set forth in Section 62-352, and in the R6, R6A, R6B, R7A and R7-3 Districts within the areas shown on the following Maps 1, 2, and 3 and 4:

PROPOSED NEW MAP <u>Map 4</u>



No. 4 CD1 C 090416 HAK IN THE MATTER OF an application submitted by the Department of Housing Preservation and Development (HPD):										
(HPD): 1)		it to Article 16 of the General Municipal New York State for:								
	a)	the designation of property located at :								
PLOCK	,									
<u>BLOCK</u> 2269	<u>LOT</u> 14	<u>ADDRESS (UR Site Number and Name)</u> 68 Gerry Street : p/o Site 4 (Broadway Triangle Urban Renewal Area)								
2269	16	72 Gerry Street (p/o Site 4 Broadway Triangle Urban Renewal Area)								
2269	17	74 Gerry Street (p/o Site 4 Broadway Triangle Urban Renewal Area)								
2269	18	76 Gerry Street (p/o Site 4 Broadway Triangle Urban Renewal Area)								
2269	19	78 Gerry Street (p/o Site 4 Broadway Triangle Urban Renewal Area)								
2269	23	86 Gerry Street (p/o Site 4 Broadway Triangle								
2269	24	Urban Renewal Area) 88 Gerry Street (p/o Site 4 Broadway Triangle								
2269	25	Urban Renewal Area) 90-92 Gerry Street (p/o Site 4 Broadway Triangle								
2269	27	Urban Renewal Area) 84 Throop Avenue (p/o Site 4 Broadway Triangle								
2269	28	Urban Renewal Area) 86 Throop Avenue (p/o Site 4 Broadway Triangle								
2269	29	Urban Renewal Area) 88 Throop Avenue (p/o Site 4 Broadway Triangle								
2269	30	Urban Renewal Area) 90 Throop Avenue (p/o Site 4 Broadway Triangle								
2269	31	Urban Renewal Area) 92-94 Throop Avenue (p/o Site 4 Broadway								
2269	33	Triangle Urban Renewal Area) 69 Bartlett Street (p/o Site 4 Broadway Triangle								
2269	35	Urban Renewal Area) 65 Bartlett Street (p/o Site 4 Broadway Triangle								
2269	36	Urban Renewal Area) 59-63 Bartlett Street(p/o Site 4 Broadway Triangle								
2269	39	Urban Renewal Area) 57 Bartlett Street (p/o Site 4 Broadway Triangle								
2269	40	Urban Renewal Area) 55 Bartlett Street (p/o Site 4 Broadway Triangle Urban Renewal Area)								
2269	41	53 Bartlett Street (p/o Site 4 Broadway Triangle Urban Renewal Area)								
2269	42	51 Bartlett Street (p/o Site 4 Broadway Triangle Urban Renewal Area)								
2269	43	47 Bartlett Street (p/o Site 4 Broadway Triangle Urban Renewal Area)								
2269	45	43-45 Bartlett Street (p/o Site 4 Broadway Triangle Urban Renewal Area)								
2269	47	41 Bartlett Street (p/o Site 4 Broadway Triangle Urban Renewal Area)								
2269	48	39 Bartlett Street (p/o Site 4 Broadway Triangle Urban Renewal Area)								
2269	49	37 Bartlett Street (p/o Site 4 Broadway Triangle Urban Renewal Area)								
2269	50	35 Bartlett Street (p/o Site 4 Broadway Triangle Urban Renewal Area)								
2272	11	34-36 Bartlett Street (p/o Site 7A Broadway Triangle Urban Renewal Area)								
$2272 \\ 2272$	$\begin{array}{c} 45 \\ 46 \end{array}$	11 Whipple Street 9 Whipple Street								
2272	49	669 Flushing Avenue (p/o Site 7B Broadway Triangle Urban Renewal Area)								
2272	51	667 Flushing Avenue (p/o Site 7B Broadway Triangle Urban Renewal Area)								
2272	52	665 Flushing Avenue (p/o Site 7B Broadway Triangle Urban Renewal Area								
2272	53	663 Flushing Avenue (p/o Site 7B Broadway Triangle Urban Renewal Area								
2272	108	24 Bartlett Avenue (p/o Site 7B Broadway Triangle Urban Renewal Area								
2272	147	5 Whipple Street as an Urban Development Action Area; and								
	b)	an Urban Development Action Area Project for such area; and								

pursuant to Section 197-c of the New York City Charter for the disposition of such property to a developer to be selected by HPD;

to facilitate the development of a six sites, tentatively known as Broadway Triangle, with approximately 488 residential units, commercial and community facility uses.

#### NOTICE

On Wednesday, September 9, 2009, at 9:00 a.m., in Spector Hall, at the Department of City Planning, 22 Reade Street, in lower Manhattan, a public hearing is being held by the Department of Housing Preservation and Development in conjunction with the above ULURP hearings to receive comments related to a Draft Environmental Impact Statement (DEIS) concerning applications for amendments of the Zoning Map, the Zoning Resolution and for the UDAAP designation and disposition of city-owned property related to the Broadway Triangle Urban Renewal Area.

- changing from a C8-2 District to an R6A District 1. property bounded by Lynch Street, Broadway, Middleton Street and its northeasterly centerline prolongation, and Union Avenue;
- changing from an M1-2 District to an R6A District 2. property bounded by Middleton Street, Throop Avenue, Walton Street, Harrison Avenue, and Union Avenue;
- changing from an M3-1 District to an R6A District 3. property bounded by Lorimer Street, Harrison Avenue, the southwesterly centerline prolongation of Walton Street, and Union Avenue;
- changing from an M1-2 District to an R7A District 4. property bounded by Walton Street, Throop Avenue, Whipple Street, Flushing Avenue, and Harrison Avenue;
- changing from an M1-2 District to a C4-3 District property bounded by Whipple Street, Throop 5. Avenue, and Flushing Avenue;
- 6. establishing within a proposed R6A a C2-4 District bounded by Lynch Street, Broadway, the northeasterly centerline prolongation of Middleton Street, Throop Avenue, Lorimer Street, a line 100

Portion of Community District 1, Brooklyn

#### No. 3

C 090415 HUK

CD 1 C 090415 IN THE MATTER OF an application submitted by the Department of Housing Preservation and Development (HPD), pursuant to Section 505 of Article 15 of the General Municipal (Urban Renewal) Law of New York State and Section 197-c of the New York City Charter, for the First Amended Broadway Triangle Urban Renewal Plan for the Broadway Triangle Urban Renewal Area.

The First Amendment updates the land use of existing Sites 4A, 4B, 7A, and 7B from industrial to residential (the remaining industrial sites, 1A, 1B, 2 and 3 are being dedesignated since these sites were not acquired pursuant to the Plan—the plan no longer includes any industrial sites); three privately owned properties, Block 2272, Lots 45, 46 and 147, are being acquired and added to existing Sites 7A and 7B to form a new Site 4; the plan no longer includes a commercial or public/semi-public land use; sites were renumbered to reflect site de-designations and reconfigurations; the boundary of the area has been modified to reflect site de-designations, and the language and format of the Plan have been revised to conform with HPD's current format for urban renewal plans; to facilitate the development of six sites containing residential, commercial and community facility uses within the Broadway Triangle Urban Renewal Area.

This hearing is being held pursuant to the State Environmental Quality Review Act (SEQRA) and City Environmental Quality Review (CEQR), CEQR No. 09HPD019K.

#### BOROUGH OF THE BRONX Nos. 5, 6, 7 & 8 KINGSBRIDGE ARMORY No. 5

٠

•

CD 7

#### C 090236 MMX

CD 7 C 090236 IN THE MATTER OF an application submitted by the Economic Development Corporation and Related Retail Armory, LLC pursuant to Sections 197-c and 199 of the New York City Charter, and Section 5-430 *et seq.* of the New York City Administrative Code, for an amendment to the City Map involving:

- the elimination, discontinuance and closing of a . bortion of Reservoir Avenue at its intersection with West Kingsbridge Road; the establishment of a Park (Barnhill Square);

  - the adjustment of legal grades necessitated thereby; and
- any acquisition or disposition of real property related thereto,

in accordance with Map No. 13126, dated May 11, 2009, and signed by the Borough President.

#### No. 6

#### C 090237 MMX

IN THE MATTER OF an application submitted by the Economic Development Corporation pursuant to Sections 197-c and 199 of the New York City Charter, and Section 5-430 et seq. of the New York City Administrative Code, for an

amendment to the City Map involving:

- the elimination, discontinuance and closing of a portion of West  $195^{\hbox{th}}$  Street between Reservoir Avenue and Jerome Avenue;
- the adjustment of legal grades necessitated thereby; and
- any acquisition or disposition of real property related thereto,

in accordance with Map No. 13127, dated May 11, 2009, and signed by the Borough President.

No. 7 C 090437 ZMX CD 7 **IN THE MATTER OF** an application submitted by Related Retail Armory, LLC and the Economic Development Corporation pursuant to Sections 197-c and 201 of the New York City Charter for an amendment of the Zoning Map, Section No. 3c: changing from an R6 District to a C4-4 District property bounded by West 195th Street\*, Jerome Avenue, West Kingsbridge Road, and Reservoir Avenue\*, as shown in a diagram (for illustrative purposes only) dated May 18, 2009.

\*Note: West 195th Street and Reservoir Avenue are proposed to be narrowed under related concurrent applications C 090236 MMX and C 090237 MMX for changes to the City Map.

#### No. 8

#### C 090438 PPX

**CD 7** IN THE MATTER OF an application submitted by the Department of Citywide Administrative Services (DCAS), pursuant to Section 197-c of New York City Charter, for the disposition of one city-owned property located at 29 West Kingsbridge Road (Block 3247, Lots 10 and p/o 2), pursuant to zoning.

#### NOTICE

On Wednesday, September 9, 2009, at 9:00 a.m., in Spector Hall, at the Department of City Planning, 22 Reade Street, in lower Manhattan, a public hearing is being held by the Office of the Deputy Mayor for Economic Development in conjunction with the above ULURP hearings to receive comments related to a Draft Environmental Impact Statement (DEIS) concerning applications for amendments of the City Map, the Zoning Map and for the disposition of cityowned property related to the Kingsbridge Armory.

This hearing is being held pursuant to the State Environmental Quality Review Act (SEQRA) and City Environmental Quality Review (CEQR), CEQR No. 08DME004X.

#### **BOROUGH OF MANHATTAN** Nos. 9-17 WESTERN RAIL YARD No. 9

#### C 090408 MMM

CD 4 IN THE MATTER OF an application, submitted by the Department of City Planning pursuant to Sections 197-c and 199 of the New York City Charter, for an amendment to the City Map involving:

A change in grade on West 33rd Street, between Eleventh and Twelfth avenues, in accordance with Map No. C.P.C. 090408 MMM (Acc. No. 30230), dated May 18, 2009, and signed by the Director of the Department of City Planning.

#### No. 10

**C 090422 IN THE MATTER OF** an application submitted by the Department of Housing Preservation and Development (HPD): C 090422 HAM

- pursuant to Article 16 of the General Municipal 1) Law of New York State for:
  - the designation of property located at West 48th and West 49th streets, west of 10th Avenue (Block 1077, part of Lot 29), as an Urban Development Action Area; a) and
  - b) an Urban Development Action Area Project for such area; and

pursuant to Section 197-c of the New York City

Charter for the disposition of such property to a developer to be selected by HPD; to facilitate the development of a mixed-use building.

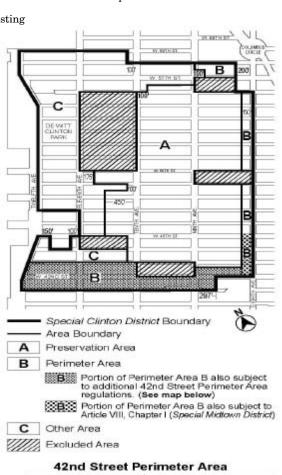
2)

<u>Underlined</u> matter is new, to be added. Matter in strikeout or crossed out is old, to be deleted. \* \* \* indicates where unchanged text appears in the Zoning Resolution. Article IX - Special Purpose Districts Chapter 6

Special Clinton District Appendix A

Special Clinton District Map

Existing



<u>in an de</u>		estate contractor
		E 2974
222 0. 4	1 of 42nd St. Peri	H3. 12

Subarea 2 of 42nd St. Perimeter Area

Portion of Subarea 2 of 42nd St. Perimeter Area where Theater Bonus applies



No. 13 **CD 4 C 090430 ZMM IN THE MATTER OF** an application submitted by New York City Department of City Planning pursuant to Sections 197-c and 201 of the New York City Charter for an amendment of the Zoning Map, Section No. 8c: establishing within an avisting R8 District a C1-5 District bounded by C 090430 ZMM Within an existing R8 District a C1-5 District bounded by West 54th Street, a line 525 feet easterly of Ninth Avenue, a line midway between West 54th Street and West 53rd Street, and a line 100 feet easterly of Ninth Avenue, as shown in a diagram (for illustrative purposes only) dated May 18, 2009.

### No. 14

C 090433 ZMM

CD 4 C 090433 ZMM IN THE MATTER OF an application submitted by RG WRY LLC pursuant to Sections 197-c and 201 of the New York City Charter for an amendment of the Zoning Map, Section No. 8b:

- changing from an M2-3 District to a C6-4 District property bounded by West 33rd Street, Eleventh Avenue, West 30th Street, and Twelfth Avenue; 1. and
- establishing a Special Hudson Yards District bounded by West 33rd Street, Eleventh Avenue, West 30th Street, and Twelfth Avenue; 2.

as shown in a diagram (for illustrative purposes only) dated May 18, 2009. No. 15



CD 4 N 090434 ZRM IN THE MATTER OF an application submitted by RG WRY LLC, pursuant to Section 201 of the New York City Charter, for an amendment of the Zoning Resolution of the City of New York, concerning Article IX, Chapter 3 (Special Hudson Yards District) relating to the addition of Western Rail Yard Subdistrict F and the expansion of the Special Hudson Yards District, Community District 4, Borough of Manhattan.

Matter in <u>underline</u> is new, to be added;

Matter in strikeout is old, to be deleted; Matter within # # is defined in Section 12-10; \* \* indicates where unchanged text appears in the Zoning Resolution

#### **Article IX - Special Purpose Districts**

Chapter 3

**Special Hudson Yards District** 

#### 93-00 **General Purposes**

The "Special Hudson Yards District" established in this Resolution is designed to promote and protect public health, safety and general welfare. These general goals include, among others, the following specific purposes:

- to provide flexibility of architectural design within limits established to assure adequate access of light (j) and air to the street, and thus to encourage more attractive and economic building forms;
- to provide a transition between the Hudson Yards District and the Hudson River to the west: (k)
- to facilitate the restoration and reuse of the #High Line# elevated rail line as an accessible, public (1)open space through special height and setback regulations; and
- (k) to promote the most desirable use of land and building development in accordance with the (m) District Plan for the Hudson Yards and thus conserve the value of land and buildings and thereby protect the City's tax revenues.

#### 93-01 Definitions

Hudson Yards Redevelopment Area The "Hudson Yards Redevelopment Area" shall be the areas within the #Special Hudson Yards District#, Area P-2 of the #Special Garment Center District#, the 42nd Street Perimeter Area of the #Special Clinton District#, and the area bounded by the center line of Eleventh Avenue, the northern #street line# of West 43<sup>rd</sup> Street, the westerly prolongation of the northern #street line# of West 43<sup>rd</sup> Street to the US Pierbead Line the US Pierbead Line the prolongation of the northern #street line# of West 43rd Street to the U.S. Pierhead Line, the U.S. Pierhead Line, the westerly prolongation of the southern #street line# of West 29th Street to the U.S. Pierhead Line, and the southern #street line# of West 29th Street. However, the area bounded by the westerly side of Eleventh Avenue, the southerly side of West 43rd Street, the westerly side of Twelfth Ayenue and the northerly side of West 20th Street-West 33<sup>rd</sup> Street shall not be included in the #Hudson Yards Redevelopment Area#, except for any portion of such #blocks# containing a transit easement for subway-related use. Furthermore, the #Hudson Yards Redevelopment Area# shall not include any underground connections from a subway station to any #use# located on such excluded #blocks# or between any such #uses#. #uses#.

tentatively known as The Westside Rail Yards/DEP Site. with residential and retail space.

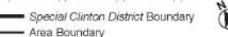
No. 11 **CD 4** C 090423 HAM IN THE MATTER OF an application submitted by the Department of Housing Preservation and Development (HPD):

- 1) pursuant to Article 16 of the General Municipal Law of New York State for:
  - the designation of property located at 806 Ninth Avenue (Block 1044, p/o Lot 3); as an Urban Development Action Area; and a)
  - b) an Urban Development Action Area Project for such area; and
- pursuant to Section 197-c of the New York City Charter for the disposition of such property to a developer to be selected by HPD; 2)

to facilitate the development of a mixed-use building, tentatively known as the Westside Rail Yard/MTA Site, with residential and commercial space.

#### No. 12

CD 4 N 090429 ZRM IN THE MATTER OF an application submitted by the Department of City Planning pursuant to Section 201 of the New York City Charter, for an amendment of the Zoning Resolution of the City of New York, concerning Article IX Chapter 6 (Special Clinton District), Borough of Manhattan, Community District 4.



A Preservation Area

B Perimeter Area

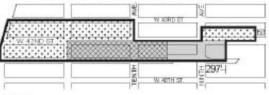
Portion of Perimeter Area B also subject to additional 42rd Street Perimeter Area regulations. (See map below)

Portion of Perimeter Area B also subject to Article VIII, Chapter I (Special Midlown District)



Excluded Area

#### 42nd Street Perimeter Area



State a 1 of 42nd St. Perimeter Area

Subarea 2 of 42nd St. Perimeter Area

Portion of Subarea 2 of 42nd St. Perimeter Area where Theater Bonus applies

Special Hudson Yards District (repeated from Section 12-10)

The "Special Hudson Yards District" is a Special Purpose District designated by the letters "HY" in which special regulations set forth in Article IX, Chapter 3, apply to all #developments#. The #Special Hudson Yards District# appears on the #zoning maps# superimposed on other districts and its regulations supplement and supersede those of the districts on which it is superimposed. High Line

For the purposes of this Chapter, the "High Line" shall refer to the elevated rail line structure located between West 30th Street and West 33rd Street and between Eleventh and Twelfth Avenues.

#### High Line Bed

The "High Line bed" is the highest level of the horizontal surface (platform) of such elevated rail line structure.

#### 93-03 **District Plan and Maps**

The regulations of this Chapter are designed to implement the #Special Hudson Yards District Plan#.

The District Plan includes the following four-nine maps:

- Special Hudson Yards District, Subdistricts and Map 1 -Subareas
- Map 2 Mandatory Ground Floor Retail
- Map 3 Mandatory Street Wall Requirements
- Map 4 Mandatory Sidewalk Widenings
- Map 5 Transit Easements and Subway Entrances

#### Map 6 - Subdistrict F Site Plan

Map 7- Subdistrict F Public Access Area Plan

<u>Map 8-</u> Subdistrict F Mandatory Ground Floor Requirements

Map 9- Subdistrict F Mandatory Street Wall Requirements

The Maps are located within Appendix A of this Chapter and are hereby incorporated and made part of this Resolution. They are incorporated for the purpose of specifying locations where special regulations and requirements set forth in the text of this Chapter apply.

#### 93-04 Subdistricts and Subareas

In order to carry out the provisions of this Chapter, six subdistricts are established, as follows:

The Large-Scale Plan Subdistrict A Farley Corridor Subdistrict B 34th Street Corridor Subdistrict C Hell's Kitchen Subdistrict D South of Port Authority Subdistrict E Western Rail Yard Subdistrict F

93-052

**Applicability of Chapter 3 of Article I** 

#Public parking lots# authorized pursuant to Section 13-552 (Public parking lots) prior to January 19, 2005, and #accessory# off-street parking facilities for which a special permit has been granted pursuant to Section 13-561 prior to January 19, 2005, may be renewed subject to the terms of such authorization or special permit.

The provisions of Chapter 3 of Article I in its entirety shall be applied to Subdistrict F.

## 93-10

USE REGULATIONS The #use# regulations of the underlying districts are modified as set forth in this Section, inclusive. The only permitted change of #use# for the #High Line# shall be to provide publicly accessible open space in accordance with Section 93-75 (Publicly Accessible Open Spaces in Subdistrict F).

93-13 **Special Office Use Regulations** 

#### 93-131 **Certification for office use**

The provisions of this Section shall apply to all #development# or #enlargement# in the #Hudson Yards Redevelopment Area# with the exception of Subdistrict F.

No temporary certificate of occupancy from the Department of Buildings may be issued for any portion of a #development# or #enlargement# in the #Hudson Yards Redevelopment Area# that includes (a) Use Group 6B offices constructed after January 19, 2005, until the Chairperson of the Department of City Planning certifies to the Commissioner of Buildings that:

93-132 Authorization for office use

The provisions of this Section shall apply to all #development# or #enlargement# in the #Hudson Yards Redevelopment Area# with the exception of Subdistrict F.

Where the amount of Use Group 6B office #floor area# in a #development# or #enlargement# will result in over 25 million square feet of such #use developed# or #enlarged# after January 19, 2005, within the #Hudson Yards Redevelopment Area#, and such #development# or #enlargement# utilizes increased #floor area# pursuant to Sections 23-90 (INCLUSIONARY HOUSING), 93-30 (SPECIAL FLOOR AREA REGULATIONS), inclusive, or 96-25 (Floor Area Bonus for New Legitimate Theater Úse), such #development# or #enlargement# shall be permitted only upon authorization of the City Planning Commission that:

\*

93-14 Retail Continuity Along Designated Streets The following provisions shall apply to all Subdistricts in the #Special Hudson Yards District#, except that the provisions of this Section shall not apply along the northern #street# frontage of West 35th through West 39th Streets within 100 feet of Eleventh Avenue, as shown on Map 2. However, any #zoning lot# fronting on such #streets# and partially within 100 feet of Eleventh Avenue may, as an alternative, apply the provisions of this Section to the entire West 35th, West 36th, West 37th, West 38th or West 39th Street frontage of the #raging lot# Subdistrict F

Map 8 (Subdistrict F Mandatory Ground Floor Requirements) in Appendix A of this Chapter specifies locations where the special ground floor #use# and transparency requirements of this Section 93-14 apply. Such regulations shall apply close of the 100 percent or 70 percent of the along either 100 percent or 70 percent of the building's #street# frontage, as indicated on Map 8.

(1)Along Eleventh Avenue

> The ground floor retail provisions established in paragraph (a) of this Section 93-14 shall apply to the ground floor #street# frontage of #buildings# along Eleventh Avenue. In addition if a #street# frontage is occupied by a 'Bank' as listed in Use Group 6, such a #street# frontage shall not exceed a #street wall# width, in total, of 25 feet.

(2)Along designated streets other than Eleventh

> In addition to the #uses# listed in paragraph (a) of this Section 93-14, the following #community facility uses# from Use Groups 3 and 4 as well as the following #commercial use# from Use Group 6B shall be permitted on the ground floor level of a #building# or within five feet of #curb level# for frontages along designated #streets# (as shown in Map 8) other than Eleventh Avenue.

From Use Group 3: Art galleries (Non-Commercial) Libraries Museums

Nursery, kindergarten, elementary or secondary #schools# (with no living or sleeping accommodations)

From Use Group 4: Ambulatory diagnostic and treatment health care facilities <u>Community centers</u> Recreation centers, non-commercial Houses of worship

From Use Group 6B: Veterinary medicine, limited to small <u>animals</u>

A minimum of 70 percent of the #aggregate width of street wall# shall be occupied by #uses# permitted in this Section 93-14. A minimum of 50 percent of the #street# frontage of a #building# shall be allocated exclusively to #uses# listed in paragraph (a) of this Section and/or Use Group 3 #uses# listed in this paragraph (b) (2). In addition, a maximum of 20 percent of the #street# frontage of a #building# shall be permitted to provide the Use Group 4 and 6B #uses# listed in this paragraph (b) (2). However, if a #street# frontage is occupied by a Bank' as listed in Use Group 6, such a #street# frontage shall not exceed a #street wall# width, in total, of 25 feet.

The remaining portion of the #street wall# may be occupied by #uses# listed in this Section 93-14, or by lobby space, mechanical space or entrances to #accessory# parking garages, provided that:

- The maximum width of a lobby shall be 40 feet, or 25 percent of the #street wall#, (i) whichever is less. However, if more than one lobby is provided, the #aggregate width of street wall# occupied by such lobbies shall not exceed 60 feet; and
- (ii)The maximum width of a #street wall# occupied by an entrance to #accessory# parking spaces shall not exceed 35 feet.

For any new #development# or #enlargement# on such designated #streets# glazing shall be provided in accordance with the provisions set forth in paragraph (c) of this Section.

(c) **Transparency** 

> Each ground floor level #street wall# of a #commercial# or #community facility use#, as set forth in this Section 93-14, shall be glazed with materials which may include show windows, glazed materials which have include show which we grazed transoms or glazed portions of doors. Such glazing shall occupy at least 70 percent of the area of each such ground floor level #street wall#, measured to a height of 10 feet above the level of the adjoining sidewalk, or public access area, whichever is higher. Not less than 50 percent of the area of each way ground floor level #street woll# challe be glazed with transparent materials and up to 20 percent of such area may be glazed with translucent materials.

#### 93-17 Modification of Sign Regulations

Subdistricts A, B, C, D, and E (a)

Within Subdistricts A through E, the The underlying #sign# regulations shall apply, except that #flashing signs# shall not be allowed within 100 feet of Hudson Boulevard, its northerly prolongation to West 39th Street and its southerly prolongation to West 33rd Street. Furthermore, #flashing signs# shall not be allowed on any portion of a #building# fronting upon the outdoor plaza required in the Eastern Rail Yards Subarea A1, pursuant to Section 93-71.

Subdistrict F

(b)

(1)

For the purposes of calculating the permitted #surface area of a #sign#, each Site set forth on Map 6 (Subdistrict F Site Plan) shall be considered a separate #zoning lot#.

Along the #High Line#

The #sign# regulations of the underlying districts shall not apply to #signs# located within 50 feet of the #High Line#, except for #signs# located entirely below the level of the #High Line bed# In lieu thereof, the #sign# regulations of a C1 District shall apply, except that #accessory signs# located within the #High Line# frontage may have a maximum height of 20 feet above the level of the #High Line

No #signs# affixed to or resting upon the #High Line# shall be permitted, except as pursuant to a signage plan for the #High Line#, as authorized by the City Planning Commission, provided the Commission finds that such signage plan will:

- Enhance the use of the #High Line# by providing signage that is consistent with the use of the #High Line# as a public (i) open space;
- Provide, at a minimum, directional, informational and interpretive signage consistent with the use of the #High (ii) Line# as a public open space;
- Be integrated with the design of the (iii)#High Line# open space; and
- Not adversely affect #development# (iv) adjacent to the #High Line# and in the surrounding neighborhood.

Other locations

Within Subdistrict F, the underlying #sign# regulations shall apply for #signs# located beyond 50 feet of the #High Line#, and for portions of #signs# located entirely below the level of the #High Line bed# along West 30th Street, except that #flashing signs# shall not be permitted in Subdistrict F.

\* \* \*

(2)

### FLOOR AREA REGULATIONS

\*

Floor Area Regulations in Subdistricts B, C, D, E and F (a) Subdistricts B, C, D, and E

> In Subdistricts B, C, D, E the basic maximum #floor area ratio# is determined by the subdistrict and, where applicable, subarea, as specified in the table in this Section. The basic maximum #floor area ratios# for non-#residential buildings# are set forth in Row A, and the basic maximum #floor area ratios# for #buildings# containing #residences# are set forth in Row B. Such basic maximum #floor area ratios# may be increased to the amount specified in Row C only pursuant to Section 93-31 (District Improvement Fund Bonus) or as otherwise specified in Sections 93-221 through 93-224.

Notwithstanding the provisions of this Section, the Advise the provisions of this Section, the basic maximum permitted #floor area ratio# may be increased on an "adjacent lot" pursuant to Section 74-79 (Transfer of Development Rights from Landmark Sites), provided that the maximum #floor area# transferred from the landmark lot does not exceed the basic maximum permitted #floor once area# the tate! #floor proce at all area ratio# less the total #floor area# of all #buildings# on the landmark lot.

(b) Subdistrict F

#### In Subdistrict F, the #floor area ratio# provisions of Section 93-225 shall apply.

## 93-20

93-22

#### #zoning lot#.

#### (a) Retail continuity along designated streets in Subdistricts A-E

Map 2 (Mandatory Ground Floor Retail) in Appendix A of this Chapter specifies locations where the special ground floor #use# and transparency requirements of this Section apply. Such regulations shall apply along either 100 percent or 50 percent of the building's #street# frontage, as indicated on Map 2.

#Uses# located on the ground floor level or within five feet of #curb level#, and within 50 feet of the #street line# shall be limited to #commercial uses# permitted by the underlying district, but not including #uses# listed in Use Groups 6B, 6E, 7C, 7D, 8C, 8D, 9B, 10B, 11 or 12D.

A building's #street# frontage shall be allocated exclusively to such #uses#, except for lobby space, entryways or entrances to subway stations. In no event shall the length of #street# frontage occupied by lobby space or entryways exceed, in total, 40 feet or 25 percent of the building's total #street# frontage, whichever is less, except that the width of a lobby need not be less than 20 feet.

For any new #development# or #enlargement# on such designated #streets# glazing shall be provided in accordance with the provisions set forth in paragraph (c) of this Section 93-14.

(b) Retail continuity along designated streets in

For any new #development# or #enlargement# on such designated #streets#, each ground floor #street wall# shall be glazed with materials which may include show windows, glazed transoms or glazed <del>portions of doors. Such glazed area shall occupy at</del> east 70 percent of the area of each such ground floor #street wall#, measured to a height of 10 feet above the level of the adjoining sidewalk or public area. Not less than 50 percent of such area shall be glazed with transparent materials and up to 20 percent of such area may be glazed with transfucent materials

For #developments# or #enlargements# fronting upon Hudson Boulevard that are adjacent to existing #buildings# located within the Hudson Boulevard #street# bed or #public park#, the Hudson Boulevard #street wall# of such new #development# or #enlargement# shall be designed in a manner that will enable the glazing requirements of this Section to be met upon demolition of the #buildings# within such #street# bed or #public park# and, within six months of such demolition, such glazing requirements shall be complied with.

The provisions of this Section shall not apply along the northern #street# frontage of West 35th through West 30th Streets within 100 feet of Eleventh Avenue, as shown on Map 2. However, any #zoning lot# fronting on such #streets# and partially within 100 feet of Eleventh Avenue may, as an Mitary within 100 feet of this Section to the entire Mest 35th, West 36th, West 37th, West 38th or West 39th Street frontage of the #zoning lot#.

\*

(b)

(c)

<u>93-225</u> **Floor Area Regulations in Subdistrict F** In Subdistrict F, the maximum #floor area ratio# for #residential#, #community facility# and #commercial use# shall be as follows:

- (a) The maximum #residential floor area ratio# shall be 8.0;
  - The maximum #community facility floor area ratio# shall be 2.0. However, any floor space occupied by a public #school# constructed in whole or in part pursuant to agreement with the New York City School Construction Authority and subject to the jurisdiction of the New York City Department of Education may be exempted from the definition of #floor area# for the purposes of calculating the permitted #community facility floor area ratio# and the total maximum #floor area ratio# of the #zoning lo<u>t#;</u>
    - The maximum #commercial floor area ratio# shall be 8.0; and
- (d) The total maximum #floor area ratio# shall be 10.0, except as modified pursuant to Section 93-23 (Modifications of Inclusionary Housing Program).

#### 93-23

**Modifications of Inclusionary Housing Program** The provisions of Section 23-90 (INCLUSIONARY HOUSING) shall be applicable within the #Special Hudson Yards District# and Area P2 of the #Special Garment Center District#, except as modified in this Section. However, the modifications set forth in this Section shall not be applicable

in the area bounded by West 35th Street, Eighth Avenue, West 33<sup>rd</sup> Street, and a line 100 feet east of and parallel to Ninth Avenue, where the underlying provisions of Section 23-90 shall apply, and shall only be applicable in Subdistrict F as modified by Section 93-233.

### 93-232

#### Floor area increase in Subdistricts B, C, D, and E, and Preservation Area P2

The provisions of Section 23-94 (Floor Area Compensation) shall not apply. In lieu thereof, the #floor area# compensation provisions of this Section shall apply. In accordance with the provisions set forth in Section 93-22 (Floor Area Regulations in Subdistricts B, C, D and E,) or 121-31 (Maximum Permitted Floor Área), the maximum permitted #residential floor area ratio# for #developments# or #enlargements# that provide Inclusionary Housing may be increased, as follows:

#### \* <u>93-233</u>

### ower income housing requirements Floor area increase for affordable housing in Subdistrict F

The #floor area# of any #building# containing #residences# in Subdistrict F may be increased by up to five percent, and such increase may be in excess of the maximum #floor area ratio# of 8.0 for #residential use#, and the total maximum #floor area ratio# of 10.0 provided that:

- At least 20 percent of the #residential floor area# in such #building#, inclusive of any #floor area increase# permitted by this Section, shall be (a) occupied by #lower income households#, as defined in Section 23-93;
- Such #building# shall comply with the provisions of Section 93-234 (Lower Income Housing Requirements) for onsite new construction; and (b)
- The sum of all #floor area# increases permitted pursuant to this Section does not exceed 0.4 times (c) the total #lot area# of Subdistrict F.

#### <u>93-234</u>

#### Lower income housing requirements

#Developments# that increase #floor area# in accordance with the provisions of this Section shall comply with the lower income housing requirements of Section 23-95, except as modified in this Section.

#### \* 93-30

#### SPECIAL FLOOR AREA REGULATIONS

#### 93-31

**District Improvement Fund Bonus** Except in Subdistrict F, Hin the #Special Hudson Yards District# and Area P-2 of the #Special Garment Center District# and Area P-2 of the #Special Garment Center District#, the Chairperson of the City Planning Commission shall allow, by certification, the applicable basic maximum #floor area ratio# to be increased up to the maximum amount specified in Sections 93-21, 93-22 or 121-31, as applicable, provided that instruments in a form acceptable to the City are executed and recorded and that, thereafter, a contribution has been deposited in the #Hudson Yards District Improvement Fund#. The execution and recording of such instruments and the payment of such non-refundable contribution shall be a precondition to the filing for or issuing of any building permit allowing more than the basic of any building permit allowing more than the basic maximum #floor area# for such #development# or #enlargement#.

93-40 HEIGHT AND SETBACK REGULATIONS

#### \*

93-42

Height and Setback in Subdistricts A through  $\mathbf{E} \mathbf{F}$ In Subdistricts A through E F, the underlying height and setback regulations shall not apply, except as set forth in Section 93 542 (Height and setback in Subarcas D4 and D5). In lieu thereof, the provisions of this Section shall apply. These regulations are further modified in certain loca set forth in Section 93 50 (SPECIAL HEIGHT AND SETBACK REGULATIONS IN SUBDISTRICTS A 08 41 shall apply. The rooftop regulations set forth in Section 98 41 shall apply. The height of all #buildings or other structures# shall be measured from #eurb level#.

In Subareas D4 and D5 of the Hells Kitchen Subdistrict, the underlying height and setback regulations shall apply as set forth in Section 93-542 (Height and setback in Subareas D4 and D5), as modified by Section 93-41 (Rooftop Regulations).

In Subdistricts A, B, and C, Subareas D1, D2 and D3 of the Hells Kitchen Subdistrict, and Subdistrict E, the underlying height and setback regulations shall not apply. In lieu thereof, the provisions of Section 93-41 (Rooftop Regulations) and paragraphs (a) through (d) of this Section shall apply. These regulations are further modified in certain locations as set forth in Section 93-50 (SPECIAL HEIGHT AND SETBACK REGULATIONS). The height of all #buildings or other structures# shall be measured from #curb level#.

boundary of any required sidewalk widening may be considered to be the #street line#. The mandatory #street wall# requirements are illustrated on Map 3 in Appendix A of this Chapter. Where sidewalk widening lines are specified, such lines shall be parallel to and five or ten feet from the #street line#, as required pursuant to Section 93-61 and illustrated on Map 4 (Mandatory Sidewalk Widenings) in Appendix A.

In Subdistrict F, the provisions of Section 93-41 (Rooftop Regulations) and Section 93-56 (Special Height and Setback Regulations in Subdistrict F) shall apply.

## Special Permit for Modification of Height and Setback Regulations Special Height and Setback Regulations in Subdistrict F

The height and setback regulations set forth in this Section 93-56, inclusive, shall apply to specific sites identified as Sites 1 through 6 on Map 6 (Subdistrict F Site Plan) in Appendix A of this Chapter. Portions of a #building# located entirely below grade, and exempt from the definition of #floor prof the ball be are memitted to output dependence of the set of the se area# shall be permitted to extend beyond such designated site locations. However, Site 6 may be extended in a westerly direction, by up to 40 feet to accommodate a public #school# in accordance with the provisions of paragraph (b) of Section 93-568 (Site 6).

<u>Map 4 (Mandatory Sidewalk Widenings) in Appendix A of</u> this Chapter identifies the location of a sidewalk widening required along Eleventh Avenue that is referenced in this Section 93-56, inclusive. Regulations governing the design of this sidewalk widening are set forth in Section 93-61 (Sidewalk Widenings).

Public Access Areas in Subdistrict F shall be comprised of publicly accessible open spaces, private streets and pedestrian ways. Map 7 (Subdistrict F Public Access Area Plan) in Appendix A of this Chapter, identifies the location of publicly accessible open spaces, private streets, and pedestrian ways which are referenced in this Section 93-56.

Publicly accessible open spaces are comprised of the 'Western Open Space', the 'Central Open Space', the 'Southwest Open Space', the 'Northeast Plaza', the 'Midblock Connection', and the '#High Line#'. General rules governing such publicly accessible open spaces are set forth in Section 93-75 (Publicly Accessible Open Spaces in Subdistrict F).

Publicly accessible private streets are comprised of the 'Northern Street' (including the allee) and the 'Southern Street'. Publicly accessible pedestrian ways are comprised of the West 30th Street Corridor, and the Connector. General rules governing such private streets and pedestrian ways are set forth in Section 93-76 (Publicly Accessible Private Streets and Pedestrian Ways in Subdistrict F).

The chairperson of the City Planning Commission may modify the height and setback regulations set forth in this Section provided that the Chairperson certifies to the Commissioner of Buildings that such a change is the minimum necessary to accommodate the ventilation requirements of the below-grade rail operations. Any application for such change shall include a Mechanical Plan that conveys the extent of the needs and required modifications, as well as a letter from the Metropolitan Transit Authority describing the needs for such modifications.

#### <u>93-561</u>

### General rules for Subdistrict F

The following regulations shall apply to all #buildings or other structures# within Sites 1 through 6:

(c) #Street wall# location

> For the purposes of applying the height and setback regulations of this Section 93-56, inclusive, wherever a #building# fronts upon any publicly accessible open space, private street, or pedestrian way as shown on Map 7, the boundary of such publicly accessible open space, private street publicly accessible open spaces, private streets, pedestrian ways shall be considered to be a #street line#. Furthermore, for the purposes of applying such height and setback regulations, the sidewalk widening line required along Eleventh Avenue shall be considered the Eleventh Avenue #street line#.

Wherever a #building# on Sites 1, 5 or 6 faces the #High Line#, the #street wall# shall not be located closer than five feet to the edge of the #High Line# (as shown on Map 7).

- (b) Measurement of #building# heights
- (1) Measurement of #street wall# heights

For portions of a #building# that front upon a publicly accessible sidewalk, the maximum base height, and, where applicable, transition height of a #street wall# shall be measured from the mean level of the public sidewalk that such #street wall# fronts upon. For portions of a #building# that front upon publicly accessible open spaces in which no sidewalks are provided adjacent to a #street wall#, the maximum base height, or, where applicable, transition height of a #street wall# shall be measured from the mean level of the final grade of the open space that such #street wall# fronts upon. However, the following #street wall# heights shall be measured from the #High Line bed#:

forth in this Section 93-56, inclusive. The minimum <u>distance between all such towers shall be 60 feet.</u>

#### <u>93-562</u>

(1)

(2)

(3)

(4)

(b)

Street wall regulations for certain streets The locations of all #street walls# identified in this Section 93-562 are shown on Map 9 (Subdistrict F Mandatory Street Wall Requirements) in Appendix A of this Chapter.

#### **Applicability**

The provisions of this Section 93-562 shall apply to:

0100	ISIONS OF L	ms Section 95-562 snan apply to:									
	All #street walls# of #buildings# on Site 1:										
	(i)	That front along the Northern Street;									
	(ii)	<u>That front along the Western Open Space</u> within 60 feet of the Northern Street; and									
	(iii)	<u>That front along the Midblock Connection</u> within 60 feet of the Northern Street.									
	<u>All #street walls# of #buildings# on Site 2:</u>										
	(i) (ii)	That front along Eleventh Avenue south of the Northeast Plaza; That front along the Northern Street; and									
	(iii)	That front along the Midblock Connection within 60 feet of the Northern Street.									
	<u>All #stre</u>	et walls# of a #building# on Site 4:									
	(i)	That front along Eleventh Avenue;									
	(ii)	<u>That front along the Northern Street</u> within 50 feet of Eleventh Avenue; and									
	(iii)	<u>That front along the Southern Street</u> within 50 feet of Eleventh Avenue.									
	<u>All #stre</u>	et walls# of a #building# on Site 6:									
	(i)	That front along Eleventh Avenue five feet north of the #High Line#;									
	(ii)	That front along the Southern Street;									
	(iii)	That front along the #High Line#, completely above the #High Line bed#;									
	(iv)	<u>That front along the Southwest Open</u> <u>Space within 60 feet of the #High Line#;</u> <u>and</u>									
	( <b>v</b> )	<u>That front along the Southwest Open</u> <u>Space within 60 feet of the Southern</u> <u>Street.</u>									
	<u>#Street</u> v	vall# location_									

All #street walls# of #developments# or #enlargements# identified in paragraph (a) of this Section shall be located on the #street line#. All such #street walls# shall extend along the entire #street# frontage of the site, or required portion identified in paragraph (a) of this Section. However, such #street wall# location rules may be modified in concordence with the recess provisions of paragraph accordance with the recess provisions of paragraph (c) of this Section.

- (c) <u>Recesses</u>
  - Ground floor recesses up to three feet deep shall be permitted for access to (1) #building# entrances;
  - (2)To allow for corner articulation, the required #street wall# may be located anywhere within an area bounded by intersecting #street lines# and lines 15 feet from and parallel to such lines;
  - (3)To ensure variation in the required <u>#street wall#, a #building# shall provide</u> recesses or ground floor level setbacks in accordance with the following provisions.
    - A minimum of 20 percent of the #aggregate width of street walls# shall provide a minimum recess of three feet from the #street wall# above the level of the sceend #stow# organized for (i) #street wall# above the level of the second #story#, except for the portion of Site 6 which fronts along the High Line, such recess shall be provided above the level of the first #story. However, no portion of such recess shall be located within 30 feet of the intersection of two #street lines#, except where

In Subdistrict F, the underlying height and setback regulations shall not apply. In lieu thereof, the provisions of Section 93-41 (Rooftop Regulations) and Section 93-56 (Special Height and Setback Regulations in Subdistrict F) <u>shall apply.</u>

#### 93-50 SPECIAL HEIGHT AND SETBACK REGULATIONS IN SUBDISTRICTS A THROUGH E

In Subdistricts A through E, B, and C, and Subareas D1, D2 and D3 of the Hells Kitchen Subdistrict, and Subdistrict E, the height and setback regulations set forth in <u>paragraphs (a)</u> through (d) of Section 93-42 shall apply, except that such regulations are modified in certain locations as set forth in this Section. Such modifications include the establishment of #street wall# location regulations, minimum base heights and maximum length of building walls for towers, and modifications of maximum base heights, depths of required setbacks, and tower #lot coverage#. Special provisions for recesses and sidewalk widenings are as follows:

#### (b) Sidewalk Widenings

Where a #street wall# is required to extend along the entire #street# frontage of a #zoning lot#, and such #street# is intersected by a #street# with a mandatory sidewalk widening, no #street wall# shall be required within such sidewalk widening. Where corner articulation rules apply, the inner

- On Site 6, the portion of a #street wall# above the #High Line bed# facing the #High Line# beyond 60 feet of Eleventh (i) Avenue; and
- <u>On Site 6 along the Southwest Open</u> <u>Space within 60 feet of the #High Line#.</u> (ii)
- (2)Measurement of tower heights

The height of a tower of a #building# shall be measured from the highest level of the adjoining public sidewalk or finished grade adjoining such #building# on its respective site, except that on Site 5 the height of the tower shall be measured from the #High Line bed#. Where minimum height differences are required between towers, such heights, for each tower, shall be measured from the Manhattan Datum, which is 2.75 feet above Sea Level.

#### Towers (c)

Criteria for towers on Sites 1 through 6 are set

### corner articulation is provided in accordance with paragraph (2) of this paragraph.

A maximum of 30 percent (or 50 percent for Site 4) of the #aggregate width of street walls# may provide a recess of up to 15 feet at any level, which may extend to the height of the building base, and, may allow for portions of towers to rise without setback from the ground floor level. However, no such setbacks shall be permitted within 30 feet of the intersection of two #street lines#, except where corner articulation is provided in accordance with paragraph (2) of this paragraph.

## <u>93-563</u> <u>Site 1</u>

In addition to the applicable requirements set forth in Section 93-562, the provisions of this Section 93-563 shall apply to #buildings# on Site 1.

**Building base** (a)

> (1)Facing West 33rd Street

<u>(ii)</u>

The #street wall# of the #development# or #enlargement# facing West 33rd Street may rise without setback to a maximum base height of 120 feet before a setback is

required. However, no setbacks shall be required within 150 feet of Twelfth Avenue.

- (2) Facing the Northern Street The provisions of this paragraph (2) shall apply to #street walls# facing the Northern Street, the Western Open Space and the Midblock Connection within 60 feet of the Northern Street. Such #street walls# shall rise without setback to a minimum base height of 60 feet and a maximum base height of 90 feet.
- (3) <u>Facing the Western Open Space</u>

The provisions of this paragraph (3) shall apply to #street walls# facing the Western Open Space beyond 60 feet of its intersection with the Northern Street. The #street wall# of the #development# or #enlargement# may rise without setback to a maximum base height of 90 feet before a setback is required. However, no setbacks shall be required within 150 feet of Twelfth Avenue.

(b) <u>Transition height</u>

All portions of a #building# that exceed the applicable maximum base height specified in paragraph (a) of this Section shall be set back in accordance within the provisions of this paragraph (b), except that where towers are provided directly above a portion of the transition height, such a portion of transition height located directly below a tower shall provide setbacks in accordance with the tower provisions of paragraph (c) of this Section.

Portions of a #building# facing West 33rd Street that exceed the maximum base height shall be set back from the West 33rd Street #street line# a minimum of 20 feet. Portions of a #building# facing the Western Open Space that exceed the maximum base height shall be set back from the #street wall# of a #building# facing the Western Open Space a minimum of 30 feet. However, in both cases, no such setback shall be required within 150 feet of Twelfth Avenue.

Above the maximum base height a #street wall# may rise to a maximum transition height equal to one-half the height of the #street wall# of the #building# base facing the Western Open Space. Such a transition height shall not exceed a maximum height of 135 feet.

<u>All portions of a #building# that exceed the</u> maximum transition height shall comply with the tower provisions of paragraph (c) of this Section.

(c) <u>Towers</u>

All #stories# of a #development# or #enlargement# located partially or wholly above the maximum transition height shall be considered a 'tower' and shall comply with the provisions of this paragraph.

(1) <u>Required setbacks</u>

All towers, or portions of a transition height located beneath a tower, shall be set back at least 15 feet from the #street line# of West 33rd Street and from the #street walls# of the #building# facing the Northern Street, except that the depth of such set back distance may include the depth of any permitted recesses. However, no setbacks shall be required within 150 feet of Twelfth Avenue, along the Western Open Space, or along the Midblock Connection to allow portions of towers that comply with the provisions of subparagraphs (2) and (3) of this paragraph (c) to rise without setback.

(2) <u>Maximum floor plate</u>

If more than one tower is provided on Site 1, the aggregate gross area of any such tower #stories#, measured at any height, shall not exceed 24,000 square feet.

(3) Maximum length and height

The outermost walls of all #stories# of a tower, when viewed from above, shall be inscribed within a rectangle where the east-west dimension shall not exceed a length of 110 feet and the north-south dimension shall not exceed a length of 160 feet. Where more than one tower is located on Site 1, each tower shall comply independently with such maximum recesses. These building base provisions may apply along the Northern Street #street line# beyond 60 feet of Eleventh Avenue, up to a maximum distance of 100 feet from Eleventh Avenue.

(2) Facing the Northern Street

The provisions of this paragraph (2) shall apply to #street walls# facing the Northern Street beyond 60 feet of Eleventh Avenue (or beyond 100 feet if the optional building base provisions of sub-paragraph (1) of this paragraph (a) are applied along the Northern Street), and the Midblock Connection within 60 feet of the Northern Street. Such #street walls# shall rise without setback to a minimum height of 90 feet and a maximum height of 120 feet. Above a height of 120 feet, all portions of such #buildings# facing the Northern Street shall be set back from the #street wall# of the #building# at least 15 feet, except such set back distance may include the depth of any permitted recesses. Portions of #street walls# along the Midblock Connection within 60 feet of the Northern Street need not setback after the maximum base height to allow tower portions that comply with the provisions of paragraph (b) of this Section to rise without setback.

(3) Facing West 33rd Street

(i)

<u>#Street walls# facing West 33rd Street</u> (exclusive of the Northeast Plaza) may rise without setback to a maximum base height of 150 feet. Above a height of 150 feet, setbacks shall be required as follows:

- Portions of a #building# facing West 33rd Street within 150 feet of the Eleventh Avenue #street line# shall provide a 15 foot setback from the #street line# of West 33rd Street;
- (ii) Portions of a #building# beyond 150 feet of Eleventh Avenue that do not exceed an #aggregate width of street wall# of 150 feet, as measured along the West 33rd Street #street line# shall be permitted to rise without setback; and
- (iii) Portions of a #building# located beyond 150 feet of Eleventh <u>Avenue, which exceed the</u> #aggregate width of street wall# of 150 feet as measured along the West 33rd Street #street line# shall be set back a minimum of 15 feet from the #street line# of West 33rd Street.

All portions of a #building# that exceed a height of 150 feet shall comply with the tower provisions of paragraph (b) of this Section.

(b) Towers

All #stories# of a #development# or #enlargement# located partially or wholly above a height of 150 feet shall be considered a 'tower' and shall comply with the provisions of this paragraph (b). Not more than one tower shall be allowed on Site 2.

(1) <u>Maximum floor plate</u>

The gross area of any tower #story# shall not exceed 40,000 square feet. However, if a tower complies with the provisions of sub-paragraph (2) (i)–(ii) of this paragraph (b), such 40,000 square foot limitation shall not apply to any #story# located entirely below a height of 250 feet.

(2) <u>Maximum length and height</u>

The outermost walls of all #stories# of a tower, when viewed from above, shall be inscribed within a rectangle where the east-west dimension shall not exceed a length of 250 feet below a height of 400 feet. Above a height of 400 feet, such rectangle shall not exceed a length of 225 feet. However if setbacks are provided as follows, such lengths shall not apply to the portion of a #building# below a height of 250 feet provided:

<u>All tower #stories# are set back at least 50 feet from the Eleventh Avenue</u>

Central Open Space and comply with the regulations set forth in 93-75. If enclosed, such space shall provide ground floor #uses# pursuant to Section 93-14, and shall adjoin a minimum of 70 percent of the perimeter of the outermost walls of the ground floor of the #building# to a minimum depth of 30 feet. Such outermost wall shall be at least 70 percent glazed with transparent material to a height of 40 feet.

<u>Maximum floor plate</u>

The gross area of any #story# of a #building# on Site 3 shall not exceed 12,000 square feet.

Maximum length and height

The maximum horizontal dimension of the tower, measured in any direction, shall not exceed 145 feet. However, if the angle of the tower's maximum horizontal dimension is aligned within 15 degrees of a diagonal line bisecting the Site 3 rectangle in plan (as shown on Map 6) from its southwest corner to its northeast corner, then the maximum horizontal dimension measured in this direction may be increased to 160 feet, provided that the maximum dimension measured perpendicular to such increased dimension does not exceed a length of 120 feet.

The maximum height of a #building# within Site 3 shall be a minimum of 100 feet taller than the #building# height of Site 5.

All #buildings# that exceed a height of 300 feet shall provide articulation in accordance with Section 93-569 (Tower Top Articulation).

<u>93-566</u> Site 4

(b)

(b)

(c)

In addition to the applicable requirements set forth in Section 93-562, the provisions of this Section 93-566 shall apply to #buildings# on Site 4. Not more than one tower shall be permitted on Site 4.

(a) <u>Street wall location along Northern and Southern</u> <u>Streets</u>

Any portion of a #street wall# facing the Northern Street within 100 feet of Eleventh Avenue shall be set back at least 15 feet from the Northern Street #street line#, which shall coincide with the northern edge of the Site 4 boundary. Any portion of a #street wall# facing the Northern Street that extends beyond 100 feet of Eleventh Avenue as measured along the Northern Street #street line# shall be set back at least 30 feet from the Northern Street #street line#. Any portion of a #street wall# facing the Southern Street that extends beyond 100 feet of Eleventh Avenue as measured along the Southern Street #street line# shall be set back at least 15 feet from the Southern Street #street line#.

Building base facing Eleventh Avenue

The provisions of this paragraph (b) shall apply to #street walls# below a height of 120 feet facing Eleventh Avenue and the Northern and Southern Streets within 50 feet of Eleventh Avenue. Such #street walls# shall rise without setback to a minimum height of 90 feet and a maximum height of 120 feet. Above a height of 120 feet, all portions of a #building# facing Eleventh Avenue shall be set back from the #street wall# of the #building# at least 15 feet, except such set back distance may include the depth of any permitted recesses. Portions of #street walls# along the Northern and the Southern Streets within 50 of Eleventh Avenue need not setback after the maximum base height to allow tower portions that comply with the provisions of paragraph (c) below to rise without setback.

<u>All portions of a #building# that exceed the</u> maximum base height of 120 feet shall comply with the tower provisions of paragraph (c) of this <u>Section.</u>

(c) Towers

All #stories# of a #development# or #enlargement# located partially or wholly above the maximum base height of 120 feet shall be considered a 'tower' and shall comply with the provisions of this paragraph. Not more than one tower shall be permitted on Site 4.

(1) <u>Maximum floor plate</u>

<u>The gross area of any such #story# shall</u> not exceed 12,000 square feet.

#### <u>dimensions.</u>

If more than one tower is located on Site 1, the height of the easternmost tower shall be a minimum of 100 feet greater than the height of the westernmost tower.

All #buildings# that exceed a height of 300 feet shall provide articulation in accordance with Section 93-569 (Tower Top Articulation).

#### <u>93-564</u> <u>Site 2</u>

#### In addition to the applicable requirements set forth in Section 93-562, the provisions of this Section 93-564 shall apply to #buildings# on Site 2.

- (a) <u>Building base</u>
  - (1) Facing Eleventh Avenue

The provisions of this paragraph (1) shall apply to #street walls# facing Eleventh Avenue (exclusive of #street walls# facing the Northeast Plaza), and the Northern Street within 60 feet of Eleventh Avenue. Such #street walls# shall rise without setback to a minimum height of 120 feet and a maximum height of 150 feet. Above a height of 150 feet, all portions of such #building# shall be set back from the #street wall# of the #building# at least 15 feet, except such set back distance may include the depth of any permitted

#### <u>#street line#; and</u>

(ii) All tower #stories# are set back at least 15 feet from the Midblock Connection #street line#.

All #buildings# that exceed a height of 300 feet shall provide articulation in accordance with Section 93-569 (Tower Top Articulation).

#### <u>93-565</u> <u>Site 3</u>

The regulations of this Section 93-565 shall apply to all #buildings# within Site 3.

All #stories# of a #development# or #enlargement# located wholly or partially above the highest level of the adjoining public sidewalk or finished grade on Site 3 shall be considered a 'tower' and shall comply with the provisions of this Section 93-565. Not more than one tower shall be permitted on Site 3.

(a) <u>Ground floor</u>

(i)

A maximum of 6,000 square feet of the ground floor shall be permitted to provide #residential uses#. <u>The remaining portion of the ground floor shall</u> provide an area that is accessible to the surrounding publicly accessible open spaces listed in Section 93-75. Such space may be open or enclosed, but shall have height of at least 40 feet measured from the level of an adjoining finished grade or sidewalk.

If open, such space shall be considered part of the

## (2) <u>Maximum length and height</u>

For any portion of a #building# above 120 feet, the maximum horizontal dimension, measured in any direction, shall not exceed 145 feet. However, if the angle of the tower's maximum horizontal dimension is aligned within 15 degrees of a diagonal line bisecting the Site 4 rectangle in plan (as shown on Map 6) from its southwest corner to its northeast corner, then the maximum horizontal dimension measured in this direction may be increased to 160 feet, provided that the maximum dimension measured perpendicular to such increased dimension does not exceed 120 feet.

The maximum height of a #building# on Site 4 shall be a minimum of 100 feet taller than any #building# located on Site 3.

<u>All #buildings# that exceed a height of 300 feet</u> shall provide articulation in accordance with <u>Section 93-569 (Tower Top Articulation).</u>

#### <u>93-567</u> <u>Site 5</u>

All #stories# of a #development# or #enlargement# located wholly or partially above finished grade on Site 5 shall be considered a 'tower' and shall comply with the provisions of this Section 93-567.

On Site 5, a #building or other structure# may be located adjacent to and above the #High Line#, provided no portion of such #building or other structure# is located within five feet of the edge of the #High Line# from the level of finished grade to a level of 60 feet above the level of the #High Line <u>bed# (as shown on Map 7).</u>

(a) Maximum floor plate

> The gross area of any #story# within that portion of a #building or other structure# located wholly or partially above the finished grade to a height of 60 feet above the #High Line bed# shall not exceed 5,000 square feet. However, such maximum floor plate shell arealude participan of a thuilding on other plate shall exclude portions of a #building or other structure# that are west of the #High Line# below a height of 60 feet above the #High Line bed#. provided that the maximum horizontal dimension of such portion, measured in any direction, shall be 30 feet.

> The gross area of any #story# within that portion of a #building# located above a height of 60 feet above the #High Line bed# shall not exceed 12,000 square feet.

Maximum length and height (b)

> At or below a height of 60 feet above the #High Line bed#, if a #building or other structure# is #developed# with portions on both sides of the #High Line#, the minimum horizontal dimension, measured in any direction between such portions shall be 60 feet.

For that portion of a #building# located above a height of 60 feet above the #High Line bed#, the maximum horizontal dimension, measured in any direction, shall not exceed 145 feet. However, if the angle of such maximum horizontal dimension is aligned within 15 degrees of a diagonal line historia the site 5 rectangle in plan (as shown on Map 6) from its south-west corner to its north-east corner, then the maximum horizontal dimension measured in this direction may be increased to 160 feet, provided that the maximum dimension measured perpendicular to such increased dimension does not exceed 120 feet. The maximum horizontal dimension for that portion of a #building# which spans over the #High Line#. measured in any direction, shall not exceed 120 feet.

The maximum height of a #building# on Site 5 shall be 450 feet.

All #buildings# that exceed a height of 300 feet shall provide articulation in accordance with Section 93-569 (Tower Top Articulation).

#### <u>93-568</u> Site 6

In addition to the applicable requirements set forth in Section 93-562, the provisions of this Section 93-568 shall apply to #buildings# on Site 6.

(a) Height and setback regulations

> <u>Street wall facing West 30th Street,</u> <u>beneath the #High Line#,</u> (1)

> > The provisions of this paragraph (a) shall apply to #street walls# on Site 6 beneath the #High Line# that face West 30th Street, Eleventh Avenue and the Southwest Open Space.

All such #street walls# shall extend along the entire #street# frontage of the site, except that along West 30th Street, the #street wall# shall be no closer to the northerly #street line# of West 30th Street than the northerly edge of the southern row of structural columns of the #High Line#, and along the Southwest Open Space and Eleventh Avenue, the #street wall# shall extend to a point five feet north of the #High Line#. Ground floor recesses up to three feet deep shall he approximated for agrees a thuilding# be permitted for access to #building# entrances.

All such #street walls# shall rise without setback to a maximum height of the underside of the #High Line bed#.

#### (2)**Building base**

Facing Eleventh Avenue and the Southern Street, north of the #High Line# (i) The provisions of this paragraph (i) shall apply north of the #High Line# to #street walls# facing Eleventh Avenue, the Southern Street portions of hern Street, portions of

Facing West 30th Street, north (ii) of the #High Line#,

> The provisions of this paragraph (ii) shall apply to #street walls# above the #High Line bed#, facing the #High Line# beyond 60 feet of Eleventh Avenue, and to those portions of #street walls# facing the Southwest Open Space that are within 60 feet of the #High Line#. Such #street walls# shall rise without setback to a minimum height of 50 feet as measured above the level of the #High Line bed#. and a maximum height of 60 feet as measured above the level of the #High Line bed#. Above a height of 60 feet, all portions of such #buildings# facing the #High Line# shall be set back from the #street wall# of the #building# at least 15 feet, except such set back distance may include the depth of any permitted recesses. Portions of #street walls# along the Southwest Open Space within 60 feet of Eleventh Avenue need not setback after the maximum base height to allow tower portions that comply with the provisions of sub-paragraph (3) of this paragraph (a) to rise without setback.

All portions of a #building# that exceed the maximum base height of 90 feet shall comply with the tower provisions of sub-paragraph (3) of this paragraph (a).

(3)**Towers** 

All #stories# of a #development# or #enlargement# located partially or wholly above a height of 90 feet shall be considered a 'tower' and shall comply with the provisions of this sub-paragraph (3).

(i) Maximum floor plate

> If more than one tower is provided on Site 6, the aggregate gross area of any such tower #stories#, measured at any height, shall not exceed 24,000 square feet.

(ii) Maximum length and height

> The outermost walls of all #stories# of a tower, when viewed from above, shall be inscribed within a rectangle where the eastwest dimension shall not exceed a length of 160 feet and the north-south dimension shall not exceed a length of 110 feet. Where more than one tower is located on Site 6, each tower shall comply independently with such maximum dimensions.

The #aggregate width of street walls# of all #stories# of a tower facing the Southern Street or the #High Line# shall not exceed 220 feet within 40 feet of the #street wall# of the #building# base.

If more than one tower is provided on Site 6, such towers shall either be equal in height, or the easternmost tower shall have a height greater than the height of the westernmost tower

All #buildings# that exceed a height of 300 feet shall provide articulation in accordance with Section 93-569 (Tower Top <u>Articulation).</u>

(b) Certification to expand Site 6

The area of Site 6, as shown on Map 6, may be extended westward by up to 40 feet in order to accommodate a public #school# upon certification of the Chairperson of the City Planning Commission

- The Chairperson of the City Planning Commission is in receipt of a letter from (1) the School Construction Authority that describes the need for the additional area;
- A Site Plan and Landscape Plan for the Southwest Open Space have been approved by the Chairperson of the City (2)Planning Commission;

outermost walls of the #building# facing each tower face. Required setback areas may overlap.

#### <u>93-57</u>

Special Permit for Modification of Height and Setback Regulations

Within the #Special Hudson Yards District#, except within C1-7A Districts or C2-5 Districts mapped within R8A Districts, for #developments# or #enlargements# on #zoning lots# with at least 20,000 square feet of #lot area# or #developments# or #enlargements# on any size #zoning lot# that occupy the entire #block# front along a #wide street#, the City Planning Commission may modify the regulations set forth in Sections 93-40 (HEIGHT AND SETBACK REGULATIONS), inclusive, and 93-50 (SPECIAL HEIGHT AND SETBACK REGULATIONS IN SUBDISTRICTS A THROUGH E), inclusive, provided the Commission finds that:

\* 93-60

#### MANDATORY IMPROVEMENTS

#### 93-61 Sidewalk Widenings

Map 4 (Mandatory Sidewalk Widenings) in Appendix A of this Chapter specifies locations of mandatory sidewalk widenings. The depth of such sidewalk widenings shall be as indicated on Map 4 in Appendix A and shall be measured perpendicular to the #street line#. All sidewalk widenings shall be improved as sidewalks to Department of Transportation standards, at the same level as the adjoining public sidewalks, and shall be accessible to the public at all times.

\*

93-70 PUBLIC ACCESS REQUIREMENTS FOR SPECIAL SITES

93-75 Publicly Accessible Open Spaces in Subdistrict F

Public access areas in Subdistrict F shall be comprised of publicly accessible open spaces, private streets and pedestrian ways.

Publicly accessible open spaces are listed in this Section 93-75, inclusive. Such publicly accessible open spaces shall be comprised of the Western Open Space, the Central Open Space, the Southwest Open Space, the Northeast Plaza, the Midblock Connection, and the #High Line# as described within this Section 93-75, inclusive. Map 7 (Subdistrict F Public Access Area Plan) in Appendix A of this Chapter identifies the location of publicly accessible open spaces.

General requirements for each publicly accessible open space are set forth within this Section. Design requirements for each publicly accessible open space are set forth in Section 93-77 (Design Criteria for Public Access Areas in Subdistrict 93-77 (Design Criteria for Public Access Areas in Subdistrict F). The phasing and approval process for each publicly accessible open space is set forth in Section 93-78 (Site and Landscape Plan for Public Access Areas in Subdistrict F). All publicly accessible open spaces listed in this section shall be accessible to the public from the hours of 6:00 am to 1:00 am with the exception of the #High Line#, and the Northeast Plaza, which shall provide hours of access pursuant to Section 37-727 Section 37-727.

<u>93-751</u> General Requirements for the Western Open Space

A publicly accessible open space, (henceforth referred to as the 'Western Open Space'), shall be provided in Subdistrict F. Such a space shall be open to the sky, except that amenities that are provided in accordance with this Section 93-75, and Section 93-77 shall be permitted to cover a portion of the Western Open Space.

General purpose

(a)

The Western Open Space is intended to serve the following purposes:

- To provide a major open space that joins the northern portion of the #High Line# (1)open space network on its west to the open space networks leading to the Hudson Park and Boulevard on its east
- <u>To provide a large open lawn area</u> overlooking the Hudson River for public (2)use and enjoyment; and
- (3)To provide transition areas that offer shade, supplemental space between the open lawn and surrounding buildings, and connections between surrounding publicly accessible open spaces.
- (b) Lo

#street walls# facing the #High Line# within 60 feet of Eleventh Avenue, and portions of #street walls# facing the Southwest Open Space within 60 feet of the Southern Street. Such #street walls# shall rise without setback to a minimum height of 60 feet and a maximum height of 90 feet. Above a height of 90 feet. all next feet, all portions of such #buildings# facing Eleventh Avenue, the #High Line# and the Southern Street shall be set back from the #street wall# of the #building# at least 15 feet, except such set back distance may include the depth of any permitted recesses. Portions of #street walls# along the Southwest Open Space within 60 feet of the Southern Street need not set back after the maximum base height to allow portions of towers that comply with the provisions of sub-paragraph (3) of this paragraph (a) to rise without setback. These building base provisions may apply along the #High Line# beyond 60 feet of <u>Eleventh Avenue, up to a</u> maximum distance of 100 feet from Eleventh Avenue.

- No portion of a tower located on Site 6 (3)extends beyond 395 feet west of the Eleventh Avenue #street line#; and
- Any portion of a #building# located beyond 395 feet from the Eleventh <u>(4)</u> Avenue #street line# affects southwesterly view corridors from the Central Open Space towards the Hudson River to the minimum extent necessary to accommodate a public #school#.

#### <u>93-569</u> **Tower Top Articulation**

All #buildings# that exceed a height of 300 feet and are required to comply with the tower top articulation provisions of this Section shall provide articulation in accordance with the following:

The uppermost 40 feet of the #building# shall have a #lot coverage # of at least 50 percent of the #story# immediately below such 40 feet, and a maximum #lot coverage # of 80 percent of the #story# immediately below such 40 feet. Such reduced #lot coverage# shall be achieved by one or more setbacks on each face of the tower, where at least one setback on each tower face has a depth of at least four feet, and a width that, individually or in the aggregate, is equal to at least 10 percent of the width of such respective tower face least 10 percent of the width of such respective tower face. For the purposes of this Section, each tower shall have four tower faces, with each face being the side of a rectangle within which the outermost walls of the highest #story# not subject to the reduced #lot coverage# provisions have been inscribed. The required setbacks shall be measured from the

ation and minimum dim

The Western Open Space shall be located east of the #High Line#, and encompass the area between Sites 1 and 5 as shown on Map 7. The Western Open Space shall have a minimum easterly boundary of 225 feet as measured from the easterly <u>#street line# of Twelfth Avenue.</u>

Core elements

(c)

(1)

The Western Open Space shall provide the following core elements:

Lawn area

(ii)

An accessible lawn area shall be provided with a minimum area of one acre. Any lawn area located within 40 feet of a #building# wall on Sites 1 or 5 shall not contribute towards this one acre requirement. The required lawn area shall be comprised of the following amenities:

- A continuous lawn area shall be provided over a minimum of 75 percent of the (i) required one acre. Such area shall have a maximum slope of three degrees and unobstructed visual access toward the Hudson River.
  - <u>A transitional lawn area may be provided</u> for a maximum of 25 percent of the required one acre of lawn area. Such area need not be continuous, and shall have a maximum slope of 15 degrees. Trees and other plantings shall be permitted in such area.

#### (2) <u>#High Line# connection</u>

Access to the #High Line# shall be provided along a minimum of 75 feet and a maximum of 150 feet of #High Line# frontage length. Such frontage need not be continuous, however, in order to qualify as unobstructed access that contributes to the minimum 75 foot requirement set forth in this paragraph, a minimum frontage width of five feet is required. Such access need not be opened to the public until the #High Line# is reconstructed as public open space in accordance with the provisions of Section 93-756.

#### (3) <u>Supplemental area</u>

Any space provided in the Western Open Space which does not meet the criteria for lawn area set forth in paragraph (c) (1) of this Section or the criteria for the #High Line# connection set forth in paragraph (c) (2) of this Section shall be designated as supplemental area and shall comply with the requirements set forth in this paragraph (c) (3).

A minimum of 50 percent of the supplemental area shall be landscaped with soft ground cover, and the remaining 50 percent may be paved. At least one tree shall be provided for every 2,000 square feet of supplemental area. Such trees may be distributed anywhere within the supplemental area.

A minimum of two unimpeded paved pedestrian accesses, each with a minimum width of 12 feet, shall be provided in the supplemental area. One such pedestrian access shall link the Northern Street's allee to the #High Line#, and the second such pedestrian access shall link the Southern Street to the #High Line#.

A minimum of one linear foot of seating shall be provided for every 75 square feet of supplemental area. At least 50 percent of such required seating shall provide seatbacks. Such seating may be distributed anywhere within the supplemental area.

Permanent structures such as food or information kiosks, pavilions or public restrooms, may be placed within the supplemental area provided the height of such structures does not exceed 20 feet. The maximum #lot coverage# that all such permanent structures may occupy shall be 400 square feet, and shall be exempt from the definition of #floor area#.

#### (d) <u>Transparency</u>

For portions of #buildings# on Site 1 and Site 5 fronting upon the Western Open Space, a minimum of 50 percent of the surface area of the ground floor #street wall# fronting upon the open space shall be treated with clear, un-tinted transparent material.

(e) <u>Permitted encroachments from private streets and</u> <u>pedestrian ways</u>

The Connector and the terminus of the Northern Street shall be permitted to encroach upon the supplemental area of the Western Open Space, provided that a Site Plan incorporating the private street or pedestrian way is approved in conjunction with the Western Open Space pursuant to Section 93-78.

#### <u>93-752</u> <u>General Requirements for the Central Open Space</u>

A publicly accessible open space, (henceforth referred to as the 'Central Open Space'), shall be provided in Subdistrict F. Such a space shall be open to the sky, except that portions of a #building# on Site 3 and amenities that are provided in accordance with this Section 93-75, and Section 93-77, shall be permitted to cover a portion of the Central Open Space.

(a) <u>General purpose</u>

The Central Open Space is intended to serve the following purposes:

- (1) <u>To serve as a neighborhood open space;</u>
- (2) <u>To provide amenities for area residents,</u> workers, and the general public; and
- (3) <u>To provide areas that offer varied</u> programs, supplemental spaces between amenities and surrounding #buildings# and connections between surrounding publicly accessible open spaces.
- (b) Location and dimensions

The Central Open Space shall be located within the area bounded by the Northern Street, the Southern Street, the Connector and Eleventh Avenue, and shall also be comprised of any portion of Sites 3 and 4 which are not covered by #buildings# at the ground level as shown on Map 7.

#### (1) <u>Lawn area</u>

An accessible lawn area shall be provided with a minimum aggregate area of 10,000 square feet and a maximum slope of three degrees. Such area need not be continuous. Any lawn area located within 12 feet of a #building# wall on Sites 3 or 4 shall not contribute towards such minimum gross area.

(2) <u>Playground</u>

A playground shall be provided with a minimum area of 10,000 square feet.

(3) <u>Supplemental area</u>

Any space in the Central Open Space other than the required lawn area set forth in paragraph (c) (1) of this Section or the required playground space set forth in paragraph (c) (2) of this Section, shall be designated as supplemental area and shall comply with the requirements set forth in this Section. A minimum of 50 percent of the supplemental area shall be landscaped with soft ground cover, and the remaining 50 percent may be paved. At least one tree shall be provided for every 1,500 square feet of the supplemental area. Such trees may be distributed anywhere within the supplemental area.

A minimum of two unimpeded paved pedestrian accesses, each with a minimum width of 12 feet, shall be provided in the supplemental area. Such pedestrian access shall link the Northern and Southern Streets and be no closer than 150 feet to one another at any point.

A minimum of one linear foot of seating shall be provided for every 75 square feet of supplemental area. At least 50 percent of such required seating shall provide seatbacks. Such seating may be distributed anywhere within the supplemental area.

Within 15 feet of a required sidewalk or pedestrian access, the slope of the supplemental area shall not exceed 7.5 degrees, or a maximum height of two feet. Beyond 15 feet of a required sidewalk or pedestrian access, the slope of the supplemental area shall not exceed 15 degrees.

(d) Permanent structures

Permanent structures, such as food or information kiosks, pavilions or public restrooms may be placed within the Central Open Space, provided the height of such structures does not exceed 20 feet. The maximum #lot coverage# that all such permanent structures may occupy shall be 400 square feet and shall be exempt from the definition of #floor area#.

(e) Transparency

For portions of #buildings# in Site 4 fronting upon the Central Open Space, a minimum of 50 percent of the surface area of the ground floor #street wall# fronting upon the open space shall be treated with clear, un-tinted transparent material.

(f) <u>Permitted encroachments from private streets and</u> <u>pedestrian ways</u>

> The Connector and the terminus of the Southern Street shall be permitted to encroach upon the supplemental area of the Central Open Space, provided that a Site Plan incorporating the private street or pedestrian way is approved in conjunction with the Central Open Space pursuant to Section 93-78.

#### <u>93-753</u>

### General Requirements for the Southwest Open Space

30th Street, and shall also be comprised of any portion of Site 5 which is not covered by a #building or other structure# at the ground level as shown on Map 7.

The Southwest Open Space shall have a minimum dimension in the east-west direction as measured from the easterly #street line# of Twelfth Avenue to the western boundary of Site 6 of 400 feet. However, if the length of Site 6 is extended to accommodate a public #school# in accordance with the provisions of paragraph (b) of Section 93-568, the minimum dimension shall be 360 feet.

The Southwest Open Space shall have a minimum dimension in the north-south direction as measured from the northerly #street line# of West 30th Street to the southern boundary of the Western Open Space of 180 feet and a maximum dimension of 200 feet.

#### <u>Core elements</u>

(c)

The Southwest Open Space shall have the following core elements. For the purpose of determining the amount of an amenity to provide in relation to the area of the Southwest Open Space in this paragraph (c), the area of the Southwest Open Space shall exclude the area occupied by a #building or other structure# on Site 5 and the #High Line#.

A minimum of 50 percent of the area of the Southwest Open Space shall be landscaped with soft ground cover, and the remaining 50 percent of the Southwest Open Space may be paved. At least one tree shall be provided for every 1,500 square feet of Southwest Open Space.

An unimpeded paved pedestrian access with a minimum width of 12 feet shall link either Twelfth Avenue or West 30th Street and the Southern Street. If such pedestrian access contains 'switchbacks' comprised of a series of ascending pedestrian ways, the minimum distance between midpoints of each way, as measured in plan from the northerly edge of one way to the southerly edge of the next ascending way shall be 15 feet.

A second unimpeded paved pedestrian access with a minimum width of 12 feet shall link either Twelfth Avenue or West 30th Street and the #High Line bed# or with an elevator located adjacent to the #High Line# that provides public access to the #High Line bed#. Such access need not be opened to the public until the #High Line# is reconstructed as public open space in accordance with the provisions of Section 93-756.

A minimum of one linear foot of seating shall be provided for every 75 square feet of Southwest Open Space. At least 50 percent of such required seating shall provide seatbacks.

Permanent structures, such as food or information kiosks, pavilions or public restrooms shall be permitted within the Southwest Open Space provided the height of such structures does not exceed 20 feet. The maximum area #lot coverage# that all such permanent structures may occupy shall be 1,000 square feet, provided that such structures are located entirely west of the #High Line#. Such permanent structures shall be exempt from the definition of #floor area#.

<u>Permitted encroachments from private streets</u>

The terminus of the Southern Street shall be permitted to encroach upon the Southwestern Open Space, provided that a Site Plan for the Southern Street is approved in conjunction with the Southwestern Open Space pursuant to Section 93-78.

#### <u>93-754</u>

(d)

**General Requirements for the Northeast Plaza** 

A publicly accessible open space, (henceforth referred to as the 'Northeast Plaza'), shall be provided at the intersection of West 33rd Street and Eleventh Avenue (as shown on Map 7). The area of such space shall be at least 2,600 square feet, and shall have a minimum #street# frontage of 40 feet along each #street#. The Northeast Plaza shall be #developed# in accordance with the standards of a #public plaza# as set forth in Section 37-70 (PUBLIC PLAZAS), exclusive of the area dimensions set forth in Section 37-712.

The Central Open Space shall have a minimum dimension in the north-south direction as measured from the southerly #street line# of the Northern Street to the northerly #street line# of the Southern Street of 175 feet. In addition, the minimum dimension of the Central Open Space in the northsouth direction between the northern boundary of Site 3 and the southerly #street line# of the Northern Street shall be 55 feet.

The Central Open Space shall have a minimum dimension in the east-west direction as measured from the easterly #street line# of the Connector to the westerly #street line# of Eleventh Avenue of 545 feet. In addition, the minimum dimension of the open space in the east-west direction between the eastern boundary of Site 3 and the western boundary of Site 4 shall be 265 feet.

Within 350 feet of the Eleventh Avenue #street line#, the maximum height of the finished grade of the Central Open Space shall be 45 feet above the Manhattan Datum, which is 2.75 feet above Sea Level. Beyond 350 feet of Eleventh Avenue, the maximum height of the finished grade shall be 47 feet above the Manhattan Datum.

<u>Core elements</u>

(c)

The Central Open Space shall provide the following core elements:

A publicly accessible open space, (henceforth referred to as the 'Southwest Open Space'), shall be provided in Subdistrict F. Such accessible open space shall be open to the sky, except that portions of a #building or other structure# on Site 5, the #High Line# and amenities that are provided in accordance with this Section 93-75, and Section 93-77 shall be permitted to cover a portion of the Southwest Open Space.

(a) <u>General purpose</u>

<u>The Southwest Open Space is intended to serve the</u> <u>following purposes:</u>

- (1) <u>To serve as an inviting pedestrian</u> gateway to the Western Rail Yard from open space networks along the Hudson River;
- (2) <u>To provide pedestrian amenities and</u> connections between surrounding public spaces both on and adjacent to the Western Rail Yard; and
- (3) <u>To offer a unique open space experience</u> for pedestrians through the negotiation of the area's grade changes.
- (b) <u>Location and minimum dimensions</u>

The Southwest Open Space shall be located within the area bounded by Twelfth Avenue, the Western Open Space, the Southern Street, Site 6, and West

#### 93-755 General Requirements for the Midblock Connection

A pedestrian way (henceforth referred to as the 'Midblock Connection'), shall be provided between West 33rd Street and the Northern Street (as shown on Map 7).

(a) <u>General purpose</u>

The Midblock Connection is intended to serve the following purposes:

- (1) <u>To provide pedestrian access between</u> <u>West 33rd Street and the Western Rail</u> <u>Yard Subdistrict F; and</u>
- (2) To provide amenities similar to a through block public plaza.
- (b) Location and dimensions

The entirety of the Midblock Connection shall be located between 335 feet and 455 feet west of the westerly Eleventh Avenue #street line#. The minimum width of the Midblock Connection, measured in the east-west direction, shall be 60 feet.

(c) Core elements

> The Midblock Connection shall provide the following core elements:

- (1)A minimum of one unimpeded pedestrian access, with a minimum width of 12 feet, shall be provided to connect the Northern Street with West 33rd Street;
- A minimum of one linear foot of seating (2)shall be provided for every 75 square feet of the Midblock Connection. A minimum of 50 percent of the required seating shall provide seatbacks; and
- A minimum of 20 percent of the gross area of the Midblock Connection shall be landscaped with soft ground cover, and (3)shall provide a minimum of one tree per every 1,500 square feet.

#### <u>93-756</u> <u>General Requirements for the #High Line#</u>

For the portion of the #High Line# which is located within the boundary of Subdistrict F the following provisions shall apply.

(a) General purpose

> The #High Line# is intended to serve the following purposes:

- To serve as a continuation of the #High <u>(1)</u> Line# public open space to the east and to the south of West 30th Street;
- To offer a pedestrian and passive open space experience similar to the #High Line# open space south of West 30th <u>(2)</u> Street, through planting, materials and amenities, while taking into account the nature and character of the Western Rail Yard site plan; and
- <u>To allow for connections to other public</u> areas on the Western Rail Yard <u>(3)</u> Subdistrict F.
- (b) Permitted #uses#

Any permitted change of #use# for the #High Line# shall be made pursuant to the provisions of 93-10 (USE REGULATIONS).

#### 93-76

#### **Publicly Accessible Private Streets and Pedestrian** Ways in Subdistrict F

Public access areas in Subdistrict F shall be comprised of publicly accessible open spaces, private streets and pedestrian ways.

Publicly accessible private streets and pedestrian ways shall be provided in Subdistrict F in addition to the publicly accessible open spaces required in Section 93-75. Such private streets and pedestrian ways shall be comprised of the Northern and Southern Streets, the West 30th Street Corridor and the Connector. Map 7 (Subdistrict F Public Access Area Plan) in Appendix A of this Chapter identifies the location of these publicly accessible private streets and pedestrian ways.

General requirements for each publicly accessible private street and pedestrian way are set forth within this Section. Design requirements for each publicly accessible private street and pedestrian way are set forth in Section 93-77 (Design Criteria for Public Access Areas in Subdistrict F). The phasing and approval process for each publicly accessible private street and pedestrian way are set forth in Section 93-78 (Site and Landscape Plan for Public Access Areas in Subdistrict F).

Publicly accessible private streets and pedestrian ways listed in this section shall be accessible to the public at all times.

#### 93-761 General Requirements for the Northern Street

dimensions, provided that such a terminus extends to provide a #building# entrance drive along Site 1, and complies with the provisions set forth in paragraph (e) of Section 93-751.

(c) **Core Elements** 

> The Northern Street shall provide the following core elements:

(1)Streets and sidewalk requirements

> The Northern Street shall be a private street constructed to minimum Department of Transportation and Fire Department standards for public #streets#, including curbs and curb drops. Such private street shall consist of a road bed, paved with asphalt, with a minimum width pursuant to the requirements set forth by the Fire Department; a 20 foot minimum sidewalk along its entire northern curb; and a 25 foot minimum sidewalk along its entire southern curb.

(2)<u>Planting and seating requirements for the</u> <u>southern sidewalk and allee</u>

> Two trees shall be planted for every 20 feet of southern curb length of the Northern Street between Eleventh Avenue and the Connector. Fractions equal to or greater than one-half resulting from this calculation shall be considered to be one tree. Such trees shall be planted at approximately equal intervals along the entire curb length of the Northern Street.

> Along the southern sidewalk trees shall be planted within five feet of the curb and the southern edge of the sidewalk. One row of trees shall be planted within five feet of the curb and a second row of trees shall be planted within five feet of the southern edge of the sidewalk. This double row of tree planting along the southern sidewalk of the Northern Street between Eleventh Avenue and the Connector shall henceforth be referred to as the 'allee'(as shown on Map 7). No #development# shall be permitted within <u>15 feet of the southern edge of the allee.</u>

> The allee shall provide a minimum of one linear foot of seating for every 75 square feet of the allee. A minimum of 50 percent of the required seating shall provide seatbacks.

(3)Planting requirements for the northern sidewalk

> One tree shall be planted for every 25 feet of curb length of the Northern Street along its northern curb between Eleventh Avenue and the Connector. Fractions equal to or greater than one-half resulting from this calculation shall be considered to be one tree. Such trees shall be planted at approximately equal intervals along the entire curb length of the Northern Street, until the Connector. Along the northern sidewalk, trees shall be planted within five feet of the curb.

(4)Curb cuts

> No curb cuts shall be permitted along the Northern Street, except for access to the Connector if required by the Fire Department.

#### <u>93-762</u> **General Requirements for the Southern Street**

A private street, (henceforth referred to as the 'Southern Street'), shall be provided north of and parallel to West 30th Street.

(a) General purpose

> The Southern Street is intended to serve the following purposes:

- To serve as a publicly accessible pedestrian and vehicular connection to the Western Rail Yard from Eleventh (1)Avenue; and
- (2)To provide an experience substantially similar to active public #streets# in other high-density, mixed-use districts;

One tree shall be planted for every 25 feet of curb length of the Southern Street between Eleventh Avenue and the Connector. Fractions equal to or greater than one-half resulting from this calculation shall be considered to be one tree. Such trees shall be planted at approximately equal intervals along the entire length of equal intervals along the entire length of the curb of the private street between Eleventh Avenue and the Connector; and

Curb cuts

(3)

One curb cut shall be permitted along each side of the Southern Street. The maximum width of such curb cut shall be 30 feet. A third curb cut accessing the Connector shall be permitted if required by the Fire Department.

(b)

(c)

### 93-763 General Requirements for the West 30th Street **Corridor**

A pedestrian way (henceforth referred to as the 'West 30th Street Corridor'), shall be provided along the northerly sidewalk of West 30th Street adjacent to the area below the #High Line#.

(a) General purpose

The West 30th Street Corridor is intended to serve the following purposes:

- To serve as a transition space between the #High Line# and the West 30th Street (1) <u>sidewalk;</u>
- To allow for active frontages with publicly-accessible open areas for (2)establishments below the #High Line#;
- <u>To provide an overall streetscape design</u> (3)that compliments and provides views of the #High Line# along West 30th Street.
- Location and Dimensions

The West 30th Street Corridor shall be located in the area bounded by the #High Line#, Eleventh Avenue, West 30th Street, and the eastern edge of the Southwest Open Space as shown on Map 7.

In the north-south direction, the West 30th Street Corridor shall extend from the #street wall# of #buildings# beneath the #High Line# facing West 30th Street (which shall coincide with the northerly edge of the southern row of structural columns of the #High Line#) to the northerly #street line# of West 30th Street.

Core Elements

The West 30th Street Corridor shall have the following provisions for its core elements:

- <u>A pedestrian access area at least 10 feet</u> <u>in width shall be provided along the</u> <u>entire length of the West 30th Street</u> <u>Corridor, linking Eleventh Avenue with</u> <u>the sidewalk adjacent to the Southwest</u> <u>Open Space</u> Sub area shall be leasted a (1)Open Space. Such area shall be located a minimum of five feet beyond the northerly curb line of West 30th Street, and shall be free of obstructions;
- Portions between the required pedestrian access area and the #High Line# may be paved or landscaped; and (2)
- <u>Street trees shall be planted within five</u> feet of the northern curb of West 30th Street. One tree shall be planted for every (3)25 feet of curb length. Fractions equal to or greater than one-half resulting from this calculation shall be considered to be one tree. Such trees shall be planted at approximately equal intervals along the entire curb length of the West 30th Street.

#### <u>93-764</u>

#### **General Requirements for the Connector**

A publicly accessible connection (henceforth referred to as the 'Connector'), shall be provided between the Northern Street and the Southern Street.

(a) General purpose

> The Connector is intended to serve the following purposes:

A private street, (henceforth referred to as the 'Northern Street'), shall be provided south of and parallel to West 33rd Street.

(a) General purpose

> The Northern Street is intended to serve the following purposes:

- (1)To serve as the primary publicly accessible pedestrian and vehicular connection to the Western Rail Yard from Eleventh Avenue;
- (2)To provide an experience substantially similar to active public #streets# in other high-density, mixed-use districts on its north sidewalk; and
- To provide a unique urban park-like experience for an active public street by connecting the Western Open Space and the Eastern Rail Yard plaza with a nedestring alloa (3)pedestrian allee.
- (b) Location and Dimensions

The Northern Street shall have its northerly edge located a minimum of 180 feet and a maximum of 200 feet south of the West 33rd Street #street line# (as shown on Map 7), except that a terminus to the Northern Street, located west of the Connector shall be permitted to expand beyond the maximum Location and Dimensions

(b)

The Southern Street shall have its southerly edge located a minimum of 180 feet and a maximum of 200 feet north of the West 30th Street #street line# as shown on Map 7, except that a terminus to the Southern Street, located west of the Connector, shall be permitted to expand beyond the maximum dimensions, provided that such a terminus extends to provide a #building# entrance drive along Site 5, and complies with the provisions set forth in paragraph (d) of Section 93-753, and/ or paragraph (f) of Section 93-754 as applicable.

(c) Core Elements

> The Southern Street shall provide the following core elements:

(1)Street and sidewalk requirements

> The Southern Street shall be a private street constructed to minimum Department of Transportation and Fire Department standards for public #streets#, including curbs and curb drops. Such private street shall consist of a road bed, paved with asphalt, with a minimum width pursuant to requirements set forth by the Fire Department; a 15 foot minimum sidewalk along its entire northern curb; and a 20 foot minimum sidewalk along its entire southern curb;

(2)Planting requirements for sidewalks

- (1)To serve as a connection between the Northern Street and the Southern Street;
- (2)To provide a space that compliments the surrounding publicly accessible open spaces; and
- <u>To provide an emergency egress connector</u> pursuant to Fire Department standards. (3)
- Location and Dimensions

The western #street line# of the Connector shall be located a minimum of 225 feet east of the easterly #street line# of Twelfth Avenue(as shown on Map 7).

**Core Elements** 

The Connector shall provide the following core elements:

- The Connector shall be constructed to (1)minimum Fire Department standards for an emergency egress connection between the Northern Street and the Southern Street, including, but not limited to, the width and materials of paved area, and permitted obstructions within such area; and
- (2)

The Connector shall not be located within <u>15 feet of a #building#.</u>

<u>93-77</u>

(b)

(c)

 $\underline{\textbf{Design Criteria for Public Access Areas in Subdistrict F}}$ 

Public access areas in Subdistrict F shall be comprised of publicly accessible open spaces, private streets and pedestrian ways.

(a)

Design Criteria Where publicly accessible open spaces, private streets and pedestrian ways provide elements listed in this Section 93-77, such elements shall comply with the applicable minimum design standards set forth below as a minimum design standard.

(1)Seating

Seating shall meet the minimum and maximum dimensional standards set forth in Section 37-741 (1-7), inclusive.

Planting and trees (2)

> Where planting areas are provided, they shall meet the planting bed requirements, and irrigation requirements of Section

Where trees are provided, they shall meet the applicable minimum tree caliper standards, soil requirements, and irrigation standards set forth in Section 37-742, except that within the Western Open Space, the Central Open Space, and the Southwest Open Space, the soil requirements for tree planting shall not apply. In lieu thereof, all trees in the Central and Western Open Spaces shall be planted in areas with soil depth of at least five feet. In the Southwest Open Space shall be planted in Space, all trees shall be planted in continuous planted areas that have a minimum depth of five feet and a minimum area of 500 square feet of soil.

(3)Paving

> Paving, exclusive of required asphalt paving in the Northern and Southern Street beds shall meet the minimum standards set forth in Section 37-718.

(4)<u>Steps</u>

> Steps shall meet the minimum dimensional standards set forth in Section 37-725.

(5)Kiosks and open air cafes

> Kiosks or open air cafés shall meet the operational and service requirements listed in Section 37-73(a) and (b). Seating provided as part of an open air café shall not count towards meeting the seating requirements of a public access area listed in Section 93-75.

(6) Standards of accessibility for persons with <u>disabilities</u>

> All publicly accessible open spaces, private streets and pedestrian ways shall be designed pursuant to the standards of accessibility for persons with disabilities set forth in Section 37-728.

(7)Lighting and electrical power

> All publicly accessible open spaces, private streets and pedestrian ways shall provide lighting and electrical power pursuant to the standards set forth in Section 37-743.

(8)Litter receptacles

> All publicly accessible open spaces, private streets and pedestrian ways shall provide litter receptacles pursuant to the standards set forth in Section 37-744.

(9) **Bicycle parking** 

> Bicycle racks sufficient to accommodate at least 25 bicycle parking spaces shall be provided in the Southwest Open Space. Bicycle racks sufficient to accommodate at least 30 bicycle parking spaces shall be provided in the Central Open Space, and bicycle racks sufficient to accommodate at least 33 bicycle parking spaces shall be provided in the Western Open Space. Such racks shall be located adjacent to a paved circulation path within the open space or in public sidewalks adjacent to the open space.

maintenance of the all publicly accessible open spaces, private streets and pedestrian ways, including, but not limited to, litter control, management of pigeons and rodents, maintenance of required lighting levels, and the care and replacement of furnishings and vegetation within the portion of the Subdistrict associated with such Site in the phased #development# provided in the Site Plan and Landscape Plan required pursuant to Section 93-78.

#### 93-78 Site and Landscape Plans for Public Access Areas in Subdistrict F

Public access areas in Subdistrict F shall be comprised of publicly accessible open spaces, private streets and pedestrian ways.

All publicly accessible open spaces, or portions thereof listed in Section 93-75, and private streets and pedestrian ways, or portions thereof listed in Section 93-76, shall comply with the following provisions:

- No #building# permit shall be issued for any (a) How building a permit share be issued for any #development# or #enlargement# within Subdistrict F unless the Chairperson of the City Planning Commission has certified to the Commissioner of Buildings that a Site Plan and Landscape Plan for the Subdistrict F Public Access Area has been approved by the Chairperson of the City Planning Commission pursuant to the Area has been approved by the Chairperson of the City Planning Commission pursuant to the provisions of this Section. Notwithstanding the foregoing, the Chairperson of the City Planning Commission shall allow for the phased #development# of public access areas or portions thereof upon certification to the Commissioner of Buildings that Site and Landscape Plans have been submitted that provide for the completion of public access areas in association with the #development# or #enlargement# of a #building# or a #buildings# within each phase.
- An application under this section shall be filed with the Chairperson and such application shall include: (b)
  - A Site Plan indicating the area and dimensions of the public access area or portions thereof and the location of all (1)proposed #buildings# in the phase subject to the application;
  - A Landscape Plan, prepared by a registered landscape architect for the public access area or portions thereof in the phase subject to the application; and (2)
  - (3)A report to the Chairperson of the City <u>Planning Commission demonstrating:</u>
    - (i) That the Landscape Plan has been presented by the applicant to the affected Community Board, City Council Member and Borough President and the Community Board, City Council Member and Borough President have bed at least 45 days to have had at least 45 days to review; and
    - That any comments and recommendations of the affected Community Board, City Council (ii) Member and Borough President have been considered by the applicant, as set forth in a written response to such comments or recommendations. Where design modifications have been made in response to such recommendations, the report shall identify how the design has been modified.
- (c) The Chairperson of the City Planning shall approve the Site Plan and Landscape Plan within 45 days following filing provided that the following provisions are met:
  - <u>That the Site Plan and Landscape Plan</u> provide for the improvement of the public (1)access area or portions thereof which, taking into account relevant considerations relating to platform construction and engineering:
    - (i) Are of sufficient size to provide a valuable public amenity and promote site access for the benefit of residents and/ or workers in the #buildings# in the phase to which they relate as well as for the general public; <u>and</u>

- (6)That a maintenance plan for the public access area or portions thereof in the phase has been established that will ensure compliance with the provisions of Approved Site and Landscape Plans shall be set forth in an instrument in a form acceptable to the City, including such provisions as are necessary to ensure compliance with the provisions of this Section. Such instrument shall be filed Section. Such instrument shall be filed and duly recorded in the Borough Office of the City Register of the City of New York and indexed against the property. Such filing and recording of the instrument shall be a precondition for the Chairperson's certification to the Chairperson's certification to the Department of Buildings under this Section. The recording information shall be included on the certificate of occupancy for any #building#, or portion thereof, on the #zoning lot# issued after the recording date.
- No temporary certificate of occupancy from the Department of Buildings may be issued for any portion of a #development# or #enlargement# within a phase until the Chairperson certifies to the Department of Buildings that the public access area or portions thereof associated with such phase is substantially complete, and the public access area or portions thereof are open to and useable by the public. No permanent certificate of occupancy from the Department of Buildings may be issued for any portion of such # development # or #enlargement# until the Chairperson certifies to the Department of Buildings that the public access areas or portions thereof are complete and that all requirements of this Section have been met in accordance with the Site and Landscape Plans for the public access <u>area.</u>

In addition to the Site Plan and Landscape Plan required In addition to the Site Plan and Landscape Plan redured pursuant to paragraph (a) of this Section, the Chairperson may also modify the general requirements of the publicly accessible open spaces listed in Section 93-75, and private streets and pedestrian ways listed in Section 93-76 provided that the Chairperson certifies to the Commissioner of Buildings that such a change is necessary to accommodate unforeseen ventilation demands within the Western Rail Yard. A Mechanical Plan shall be provided demonstrating the need to modify the general requirements listed in Section need to modify the general requirements listed in Section <u>93-75 and 93-76.</u>

### 93-80 **OFF-STREET PARKING REGULATIONS**

(d)

\* \*

In Subdistricts A-E, the The- regulations governing permitted and required #accessory# off-street parking spaces of Article I, Chapter 3 (Comprehensive Off-Street Parking Regulations in Community Districts 1, 2, 3, 4, 5, 6, 7 and 8 in the Borough of Manhattan and a Portion of Community Districts  $1 \mbox{ and } 2$ in the Borough of Queens) and Article II, Chapter 5; Article III, Chapter 6; and Article IV, Chapter 4 (Accessory Off-Street Parking and Loading Regulations) shall not apply except as set forth in this Section. In lieu thereof, the provisions of this Section, inclusive, shall apply.

In Subdistrict F, the regulations of Article I, Chapter 3 shall <u>apply.</u>

Map 1 Special Hudson Yards District, Subdistricts and Subareas



(10)Playgrounds and additional amenities

> Where playgrounds and additional amenities are provided in the open spaces of publicly accessible open spaces, such amenities shall be designed pursuant to the standards set forth in Section 37-748.

(11)Signs

> All open spaces within the publicly accessible open spaces shall provide open space signage pursuant to the standards set forth in Section 37-751.

Canopies, awnings and marquees (12)

> Where #buildings# front onto publicly access areas, private streets and pedestrian ways, canopies, awnings and marquees shall be permitted pursuant to the standards set forth in paragraph (c) of Section 37-726.

(13)Gates and fences

> <u>No gates, fences or other barriers shall be</u> permitted within any publicly accessible open spaces, private streets or pedestrian ways, except where playgrounds are provided.

(b) Maintenance

<u>The owner of each of Sites 1 through 6 in</u> <u>Subdistrict F shall be responsible for the</u>

- (ii)Are appropriately sited and located in suitable proximity to the #building# locations in the phase to which they relate.
- (2)That the Site Plan and Landscape Plan are consistent with the general purposes and contain the core elements listed in Section 93-75 and Section 93-76, inclusive;
- (3)That all elements in the Landscape Plan comply with the design criteria as set forth in Section 93-77 (Design Criteria for Open Spaces in Subdistrict F);
- (4)That the Landscape Plan is consistent and appropriate in relation to any previously approved Landscape Plan for other phases and in relation to conceptual plans for future phases, as applicable;
- (5)That the level of public amenity provided in the Landscape Plan is equal to or better than the level of public amenity provided in public plazas built under the standards of Section 37-70 (PUBLIC PLAZAS), taking into account the nature and character of the Subdistrict F Public Access Areas; and

- Special Hudson Yards District
- Subdistricts

--- Subareas within subdistricts Phase 1 Hudson Boulevard and Park Phase 2 Hudson Boulevard and Park

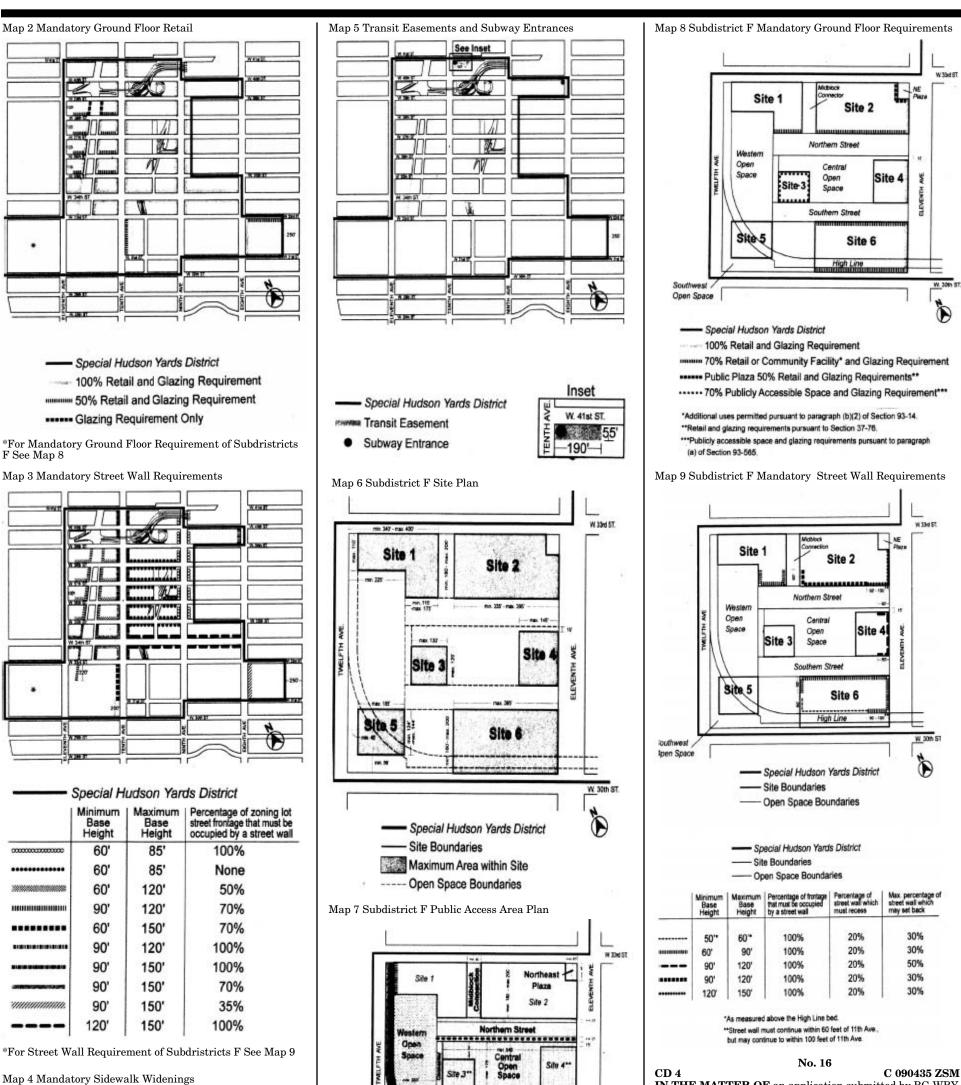
- Large-Scale Plan Subdistrict A Eastern Rail Yards Subarea A1 Four Corners Subarea A2 Subareas A3 through A5
- Farley Corridor Subdistrict B Western Blocks Subarea B1 Central Blocks Subarea B2 Farley Post Office Subarea B3 Pennsylvania Station Subarea B4
- 34th Street Corridor Subdistrict C

Hell's Kitchen Subdistrict D Subareas D1 through D5

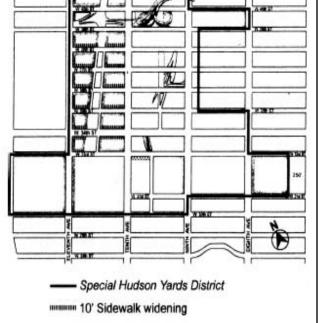
South of Port Authority Subdistrict E

Western Rail Yard Subdistrict F

\*For Site Locations and permitted dimensions within Subdristrict F See Map 6




IN THE MATTER OF an application submitted by RG WRY LLC pursuant to Sections 197-c and 201 of the New York City Charter for the grant of a special permit pursuant to Sections 93-052\* and 13-561 of the Zoning Resolution to



5' Sidewalk widening

5' Sidewalk widening required if more than 75% of the total floor area existing on the zoning lot on January 19, 2005 is demolished



Southern Street

allow an attended accessory parking garage (North Parking Garage) with a maximum capacity of 1100 spaces on portions of the ground floor and plaza level of a proposed mixed-use development on property bounded by West 33rd Street, Eleventh Avenue, West 30<sup>th</sup> Street, and Twelfth Avenue (Block 676, Lot 3), in a C6-4 District\*\*, within the Special Hudson Yards District\*\*.

\*Section 93-052 of the Zoning Resolution is Note: proposed to be changed under a concurrent related application N 090434 ZRM

> \*\*The site is proposed to be rezoned from an M2-3 District to a C6-4 District and a Special Hudson Yards District established under a concurrent related application C 090433 ZMM.

Plans for this proposal are on file with the City Planning Commission and may be seen in Room 3N, 22 Reade Street, New York, N.Y. 10007.

#### No. 17

C 090436 ZSM

CD 4 IN THE MATTER OF an application submitted by RG WRY LLC pursuant to Sections 197-c and 201 of the New York City Charter for the grant of a special permit pursuant to Sections 93-052\* and 13-561 of the Zoning Resolution to allow an attended accessory parking garage (South Parking Garage) with a maximum capacity of 800 spaces on portions of the plaza level, mezzanine 1 level, mezzanine 2 level, and cellar level of a proposed mixed-use development on property bounded by West 33rd Street, Eleventh Avenue, West 30th Street, and Twelfth Avenue (Block 676, Lot 3), in a C6-4 District\*\*, within the Special Hudson Yards District\*\*.

Note:

\*Section 93-052 of the Zoning Resolution is proposed to be changed under a concurrent related application N 090434 ZRM

\*\*The site is proposed to be rezoned from an M2-3 District to a C6-4 District and a Special Hudson Yards District established under a concurrent related application C 090433 ZMM.

Plans for this proposal are on file with the City Planning Commission and may be seen in Room 3N, 22 Reade Street, New York, N.Y. 10007.

#### NOTICE

On Wednesday, September 9, 2009, at 9:00 A.M., in Spector Hall, at the Department of City Planning, 22 Reade Street, in lower Manhattan, a public hearing is being held by the City Planning Commission and the Metropolitan Transportation Authority in conjunction with the above ULURP hearings to receive comments related to a Draft Environmental Impact Statement (DEIS) concerning applications for amendments of the City Map, the Zoning Map, the Zoning Resolution and for the UDAAP designation and disposition of city-owned property related to the Western Rail Yard.

This hearing is being held pursuant to the State Environmental Quality Review Act (SEQRA) and City Environmental Quality Review (CEQR), CEQR No. 09DCP007M.

YVETTE V. GRUEL, Calendar Officer City Planning Commission 22 Reade Street, Room 2E New York, New York 10007 Telephone (212) 720-3370

a25-s9

#### **COMMUNITY BOARDS**

PUBLIC HEARINGS

PUBLIC NOTICE IS HEREBY GIVEN THAT the following matters have been scheduled for public hearing by Community Boards:

#### **BOROUGH OF BRONX**

COMMUNITY BOARD NO. 11 - Wednesday, September 9, 2009, 7:30 P.M., P.S. 97 - Auditorium, 1375 Mace Avenue, Bronx, NY

#### BSA# 214-09BX

1464 Astor Avenue

Fo discuss a request from the L.A.L. Astor Management Co. LLC to permit in an R4-1 zoning district a 2-story treatment health care facility containing 9,966 square feet of floor space.

🖝 s3-9

PUBLIC NOTICE IS HEREBY GIVEN THAT the following matters have been scheduled for public hearing by Community Boards:

#### BOROUGH OF STATEN ISLAND

COMMUNITY BOARD NO. 1 - Tuesday, September 8, 2009 at 7:30 P.M., All Saints Episcopal Church, 2329 Victory Boulevard, Staten Island, NY

Agendas BSA# 189-09-BZ and 190-09-A Applications submitted to permit the legalization of the existing five-story mosque located at 2067 and 2075 Richmond Terrace.

s2-8

#### **DESIGN AND CONSTRUCTION**

PUBLIC HEARINGS

PLEASE TAKE NOTICE, that in accordance with Section 201-204 (inclusive) of the New York State Eminent Domain Procedure Law ("EDPL"), a public hearing will be held by the New York City Department of Design and Construction, on behalf of the City of New York in connection with the acquisition of certain properties for the reconstruction of roadways, sidewalks and curbs; the installation of new storm sewers; the upgrading of existing sanitary sewers and the upgrading of existing water mains at certain portions of Beach 46th St., Beach 47th St., Beach 48th St., Beach 49th St., Norton Ave., and Rockaway Beach Boulevard (Capital Project HD-153C2) in the Borough of Queens.

The time and place of the hearing is as follows:

- **THURSDAY, SEPTEMBER 3, 2009**
- 37, 39, 41, 43, 45, 47, 48, 49, 51, 53, 55, 57, 59, 61, 63, 67, 70, 72, 74, 76; Block 15839, Part of Lots 1, 3, 5, 6, 8, 9,
- 13, 15, 17, 19, 21, 22, 24, 25, 26, 34, 36, 38, 40, 42, 43, 44, 46, 47, 49, 58, 60, 61, 63, 64, 67, 68, 70, 72, 75;

- 63, 64, 67, 68, 70, 72, 75; Block 15840 part of Lots 6, 64 65; Block 15964 part of Lots 61, 63, 65; Block 15968 part of Lots 3, 5, 6, 7, 8, 9, 10, 12, 14, 19, 24, 26, 27, 29, 31, 32, 33, 35, 36, 38, 39, 41, 42, 44; Block 15969 part of Lots 42, 43, 44, 45, 46, 51, 52, 53, 55, 56, 58, 61, 63, 64, 65, 67, 68, 69, 71, 73, 74, 76; Block 15972 part of Lots 1, 3, 5, 6, 7, 8, 9, 10, 11, 12, 13, 14, 15, 16, 17, 18, 19, 20, 28, 33; 28.33
- Block 15973 part of Lots 38, 39, 40, 41; And the bed of street for Beach 46th St, Beach 47th St., Beach 48th St., Beach 49th St., Norton Avenue and Rockaway Beach Blvd.

There are no proposed alternate locations.

Any person in attendance at this meeting shall be given a reasonable opportunity to present oral or written statements and to submit other documents concerning the proposed acquisition. Each speaker shall be allotted a maximum of five (5) minutes. In addition, written statements may be submitted to the General Counsel at the address stated below, provided the comments are received by 5:00 p.m. on September 25, 2009 (5 working days from public hearing date).

NYC Department of Design and Construction Office of General Counsel, 4th Floor 30 - 30 Thomson Avenue Long Island City, NY 11101

Please note: Those property owners who may subsequently wish to challenge condemnation of their property via judicial review may do so only on the basis of issues, facts and objections raised at the public hearing.

a31-s4

## EDUCATIONAL CONSTRUCTION FUND

#### MEETING

The Trustees and Executive Director of the New York City Educational Construction Fund (ECF) hereby provide notice of its Meeting to be held on Friday, September 18, 2009. This meeting will take place at the offices of the New York City Office of Management and Budget (OMB), 75 Park Place, New York, NY, in Conference Room 6M-4. The meeting time is 10:00 A.M.

Please note: this meeting is a re-schedule date for the Trustee Meeting previously scheduled to take place on July 2, 2009.

For information contact Juanita Rosillo at (718) 472-8285.

#### **EMPLOYEES' RETIREMENT SYSTEM**

#### MEETING

Please be advised that the next Regular Meeting of the Board of Trustees of the New York City Employees' Retirement System has been scheduled for Thursday, September 10, 2009 at 9:30 A.M. to be held at the New York City Employees' Retirement System, 335 Adams Street, 22nd Floor Boardroom, Brooklyn, NY 11201-3751.

s2-9

s2-9

#### FRANCHISE AND CONCESSION **REVIEW COMMITTEE**

**MEETING** 

PUBLIC NOTICE IS HEREBY GIVEN THAT the Franchise and Concession Review Committee will hold a Public Meeting at 2:30 P.M., on Wednesday, September 9, 2009 at 22 Reade Street, 2nd Floor Conference Room, Borough of Manhattan.

NOTE: Individuals requesting Sign Language Interpreters should contact the Mayor's Office of Contracts Services, Public Hearings Unit, 253 Broadway, 9th Floor, New York, NY 10007, (212) 788-7490, no later than SEVEN (7) BUSINESS DAYS PRIOR TO THE PUBLIC MEETING. TDD users should call Verizon relay service.

CERTIFICATE OF APPROPRIATENESS BOROUGH OF QUEENS 10-1632 - Block 8037, lot 40-378 Beverly Road, aka 240-82 32nd Avenue - Douglaston Historic District

An English Cottage style freestanding house designed by Alfred Scheffer and built in 1926. Application is construct a dormer and modify masonry openings and windows.

CERTIFICATE OF APPROPRIATENESS BOROUGH OF QUEENS 10-0430 - Block 8014, lot 22-7 Knollwood Avenue - Douglaston Historic District A Colonial Revival style house designed by Kaitsen Woo and built in 2008. Application is to legalize construction of a new house in non-compliance with Certificate of Appropriateness 05-2775.

## CERTIFICATE OF APPROPRIATENESS BOROUGH OF BROOKLYN 10-1991 - Block 1159, lot 52-

136 Underhill Avenue - Prospect Heights Historic District A Romanesque/Renaissance Revival style rowhouse designed by William H. Reynolds and built circa 1896. Application is to remove a rear bay window.

CERTIFICATE OF APPROPRIATENESS BOROUGH OF BROOKLYN 09-8223 - Block 6694, lot 35-757 East 19th Street - Fiske Terrace- Midwood Park Historic District A Colonial Revival style house designed by Slee & Bryson

and built in 1906. Application is to demolish a garage.

CERTIFICATE OF APPROPRIATENESS BOROUGH OF BROOKLYN 09-9415 - Block 1067, lot 45-118 8th Avenue - Park Slope Historic District An apartment house designed by M.E. Ungarleider and built 1936. Application is to establish a master plan governing the future replacement of windows.

CERTIFICATE OF APPROPRIATENESS BOROUGH OF BROOKLYN 09-4578 - Block 296, lot 47-147 Congress Street - Cobble Hill Historic District A Queen Anne style house built circa 1900. Application is to construct a rooftop addition. Zoned R6/LH-1.

#### CERTIFICATE OF APPROPRIATENESS

BOROUGH OF THE BRONX 10-1881 - Block 2301, lot 53-262 Alexander Avenue - Mott Haven Historic District A Queen Anne style apartment building designed by Carl A. Millner and built in 1892-93. Application is to install storefront infill.

CERTIFICATE OF APPROPRIATENESS BOROUGH OF MANHATTAN 09-8921 - Block 47, lot 7501-120 Broadway - The Equitable Building-Individual Landmark

A Beaux-Arts style office building designed by E.R. Graham and built in 1913-15. Application is to legalize the installation of rooftop mechanical equipment without Landmarks Preservation Commission permits.

CERTIFICATE OF APPROPRIATENESS BOROUGH OF MANHATTAN 09-9129 - Block 195, lot 14-87 Walker Street - Tribeca East Historic District An Italianate/Second Empire style store and loft building built in 1868-1869. Application is to remove the fire escape.

CERTIFICATE OF APPROPRIATENESS BOROUGH OF MANHATTAN 08-8333 - Block 218, lot 6-415-423 Washington Street, aka 51-55 Vestry Street - Tribeca North Historic District

A new building under construction in 2008. Application is to legalize and modify the construction of a new building in non-compliance with Certificate of Appropriateness 07-1441. Zoned M1-5.

#### ADVISORY REPORT

BOROUGH OF MANHATTAN 10-1727 - Block 7777, lot 77-Broadway - SoHo-Cast Iron Historic District A commercial thoroughfare laid out around 1775 and first paved in 1809. Application is to alter bus stop islands.

#### CERTIFICATE OF APPROPRIATENESS

BOROUGH OF MANHATTAN 09-8705 - Block 498, lot 5-565 Broadway, aka 86 Prince Street - SoHo-Cast Iron Historic District

An Italianate style store and dwelling building designed by John Kellum and built in 1859-60. Application is to install signage.

#### CERTIFICATE OF APPROPRIATENESS

BOROUGH OF MANHATTAN 10-1649 - Block 483, lot 1-488-490 Broadway - E.V. Houghwout Building-Individual Landmark, SoHo-Cast Iron Historic District An Anglo-Italianate style store and loft building designed by J.P. Gaynor and built in 1857. Application is to paint the building and to install signage.

#### CERTIFICATE OF APPROPRIATENESS

BOROUGH OF MANHATTAN 10-2036 - Block 483, lot 1-488-490 Broadway - E.V. Houghwout Building-Individual Landmark, SoHo-Cast Iron Historic District An Anglo-Italianate style store and loft building designed by J.P. Gaynor and built in 1857. Application is to install a canopy.



Friday, September 18, 2009 10:00 am NYC Department of Design and Construction 30-30 Thomson Avenue, 3rd Floor Training Room Long Island City, NY 11101

The purpose of this hearing is to inform the public of the proposed acquisition of certain street beds and adjacent properties and to review the public use to be served by the project and the review the public use to be served by the project and the impact on the environment and residents. The scope of this Capital Project includes the reconstruction of roadways, sidewalks and curbs; the installation of new storm sewers; the upgrading of existing sanitary sewers and the upgrading of existing water mains.

The properties proposed to be acquired are located in the Borough of Queens as follows:

Beach 46th St. from Rockaway Beach Blvd. to Norton Avenue, Beach 47th St. from Rockaway Beach Blvd. to Joseph H. May Drive, Beach 48th St. from Rockaway Beach Blvd. to Norton Ave., Beach 49th St. from Rockaway Beach Blvd. to Joseph H. May Drive, Norton Ave. from Beach 49th St. to Beach 45th St., Rockaway Beach Blvd. from Beach 49th St. to Beach 46th St. as shown on Damage and Acquisition Map No. 5856, dated July 31, 2009.

The properties affected include the following areas as shown on the Tax Map of the City of New York for the Borough of Queens:

- Block 15837, part of Lots 1, 5, 7,
- 13, 15, 17, 19, 23, 25, 27, 29; Block 15838 part of Lots 3, 5, 6, 9, 11, 12, 13, 15, 17, 19, 20, 21, 22, 24, 25, 27, 34, .

a31-s9

#### LANDMARKS PRESERVATION COMMISSION

PUBLIC HEARINGS

NOTICE IS HEREBY GIVEN that pursuant to the provisions of Title 25, chapter 3 of the Administrative Code of the City of New York (Sections 25-307, 25-308, 25,309, 25-313, 25-318, 25-320) (formerly Chapter 8-A, Sections 207-6.0, 207-7.0, 207-12.0, 207-17.0, and 207-19.0), on Tuesday, September 8, 2009 at 9:30 A.M. in the morning of that day, a public hearing will be held in the Conference Room at 1 Centre Street, 9th Floor, Borough of Manhattan with respect to the following properties and then followed by a public meeting. Any person requiring reasonable accommodation in order to participate in the hearing or attend the meeting should call or write the Landmarks Commission no later than five (5) business days before the hearing or meeting.

#### CERTIFICATE OF APPROPRIATENESS

BOROUGH OF QUEENS 09-8983 - Block 8066, lot 63-211 Hillside Avenue, aka 211 38th Road - Douglaston Historic District

A Contemporary Colonial style freestanding house built in 1961. Application is to alter facades and construct an addition and a portico. Zoned R1-2.

CERTIFICATE OF APPROPRIATENESS BOROUGH OF MANHATTAN 10-0301 - Block 530, lot 56-24 Bond Street - NoHo Historic District Extension A Renaissance Revival style store and loft building designed by Buchman & Deisler and built in 1893. Application is to legalize the installation of sculpture and painting the storefront and facade without Landmarks Preservation Commission permits.

#### CERTIFICATE OF APPROPRIATENESS

BOROUGH OF MANHATTAN 09-0240 - Block 535, lot 7501-1-9 West 3rd Street, aka 2-14 West 4th Street, 248-256 Mercer Street, 683-697 Broadway - NoHo Historic DistrictA Georgian Revival style store building designed by W. Wheeler Smith and built in 1899-1901. Application is to legalize the replacement of shopfront infill and the installation of awnings, menu boxes, signage, light fixtures, and flagpoles without Landmarks Preservation Commission permits.

#### CERTIFICATE OF APPROPRIATENESS

BOROUGH OF MANHATTAN 10-1952 - Block 566, lot 2-11 Fifth Avenue - Greenwich Village Historic District A brick apartment building built in 1956. Application is to establish a master plan governing the future installation of terrace enclosures.

#### CERTIFICATE OF APPROPRIATENESS

BOROUGH OF MANHATTAN 09-7363 - Block 609, lot 71-151 West 13th Street - Greenwich Village Historic District A Greek Revival style house built in 1847-48. Application is to excavate and construct rear yard and rooftop additions. Zoned R6.

#### CERTIFICATE OF APPROPRIATENESS

BOROUGH OF MANHATTAN 08-5574 - Block 712, lot 11-439-445 West 14th Street, aka 438-440 West 15th Street -Gansevoort Market Historic District

A Romanesque Revival style stables building designed by Thomas R. Jackson and built in 1892-93. Application is to construct a rooftop addition, install new storefront infill, modify window openings, and replace windows. Zoned M1-5.

#### CERTIFICATE OF APPROPRIATENESS

BOROUGH OF MANHATTAN 10-1595 - Block 717, lot 62-436 West 20th Street - Chelsea Historic District Extension A Greek revival style townhouse built in 1835. Application is to construct a rooftop addition and roof deck, remove decorative a fire escape, build a parapet wall, and gild ornament. Zoned R7-B.

#### CERTIFICATE OF APPROPRIATENESS

BOROUGH OF MANHATTAN 10-1478 - Block 847, lot 16-873 Broadway - Ladies' Mile Historic District A Second Empire Commercial style store and loft building designed by Griffith Thomas and built in 1868 and 1888. Application is to install entrance infill.

CERTIFICATE OF APPROPRIATENESS BOROUGH OF MANHATTAN 09-8756 - Block 1383, lot 1-781 Fifth Avenue - The Sherry Netherland Hotel-Individual Landmark

A hotel designed by Schultze & Weaver and built in 1926-27. Application is to amend Certificate of Appropriateness 90-0014 for a master plan governing the future installation of windows

CERTIFICATE OF APPROPRIATENESS BOROUGH OF MANHATTAN 10-1111 - Block 1382, lot 15-21 East 67th Street - Upper East Side Historic District A residence originally built in 1879-80, and altered in the neo-French Classic style by Philip Aehne in 1919. Application is to legalize the installation of a display window and door while permit was pending.

#### CERTIFICATE OF APPROPRIATENESS

BOROUGH OF MANHATTAN 09-8147 - Block 1382, lot 15-21 East 67th Street - Upper East Side Historic District A residence originally built in 1879-80, and altered in the neo-French Classic style by Philip Aehne in 1919. Application is to construct rooftop and rear yard additions. Zoned C-51.

CERTIFICATE OF APPROPRIATENESS BOROUGH OF MANHATTAN 10-0474 - Block 1392, lot 34-77 East 77th Street - Upper East Side Historic District A Beaux-Arts style carriage house designed by A.M. Welch and built in 1897-98. Application is to legalize the construction of a rooftop addition in non-compliance with Certificate of Appropriateness 06-1798.

#### CERTIFICATE OF APPROPRIATENESS

BOROUGH OF MANHATTAN 10-1312 - Block 1389, lot 1-930 Fifth Avenue - Upper East Side Historic District A Classicizing Modern style apartment building designed by Emery Roth & Sons and built in 1940. Application is to amend Certificate of Appropriateness 85-0080 for a master plan governing the future replacement of windows.

#### ADVISORY REPORT

BOROUGH OF MANHATTAN 10-1306 - Block 1897, lot 191-Riverside Park and the Henry Hudson Parkway, near West 95th Street - Riverside Park and Riverside Drive- Scenic Landmark

An English Romantic style park built in 1873-75 and designed by Frederick Law Olmsted, with modifications and additions built in 1934-37 and designed by Clifton Lloyd and Gilmore Clarke. Application is to replace a parkway entrance ramp with landscaping.

CERTIFICATE OF APPROPRIATENESS BOROUGH OF MANHATTAN 09-9406 - Block 1208, lot 52-46 West 95th Street - Upper West Side/Central Park West Historic District

A neo-Georgian style apartment building designed by Carrere and Hastings and built in 1922-23. Application is to install a canopy.

#### CERTIFICATE OF APPROPRIATENESS

BOROUGH OF MANHATTAN 10-1853 - Block 1120, lot 48-40 West 68th Street - Upper West Side/ Central Park West Historic District

A neo-Medieval/neo-Gothic style seminary building designed by Bloch and Hesse and built in 1948-49. Application is to construct a rear yard addition. Zoned R8.

### CERTIFICATE OF APPROPRIATENESS

BOROUGH OF MANHATTAN 10-1117 - Block 1147, lot 7501-161 West 75th Street - Upper West Side/Central Park West Historic District

A neo-Renaissance style apartment building designed by Rosario Candela and built in 1924. Application is to create new lot line window openings.

### CERTIFICATE OF APPROPRIATENESS

#### **Boundary Description**

The proposed Ridgewood South Historic District consists of the property bounded by a line beginning at the southwest corner of Woodward and Catalpa Avenues, extending south along the western curbline of Catalpa Avenue across Onderdonk Avenue to the southern curbline of Onderdonk Avenue, easterly across Catalpa Avenue and the southern curbline of Onderdonk Avenue to a line extending northerly from the eastern (rear) property line of 57-34 Catalpa Avenue, southerly along said line and the eastern (rear) property lines of 57-34 through 57-14 Catalpa Avenue, westerly along the southern property line of 57-14 Catalpa Avenue to the eastern curbline of Catalpa Avenue, northerly along said eastern curbline of Catalpa Avenue, not interry extending easterly across Catalpa Avenue from the southern property line of 57-15 Catalpa Avenue, westerly along said line and the southern property lines of 57-15 Catalpa Avenue and 18-18 Cornelia Street to the western curbline of Cornelia Catalpa Avenue along acid matter are bling of Cornelia Street, southerly along said western curbline of Cornelia Street to a line extending easterly from the southern property line of 18-11 Cornelia Street, westerly along said line and the southern property line of 18-11 Cornelia Street to the western (rear) property line of 18-11 Cornelia Street, northerly along said western (rear) property line of 18-11 Cornelia Street and the western (rear) property lines of 18-11 through 18-15 Cornelia Street to the southern property line of 18-20 Putnam Avenue, western along said southern property line of 18-20 Putnam Avenue and the southern property lines of 18-19 Putnam Avenue, 18-20 and 18-19 Madison Street, and 18-20 Woodbine Street to the western curbline of Woodbine Street, southerly along said western curbline of Woodbine Street to a line extending easterly from the southern property line of 18-13 Woodbine Street, westerly along said line and the southern property line of 18-13 Woodbine Street, northerly along the western (rear) property line of 18-13 Woodbine Street and the western (rear) property lines 18-15 through 18-29 Woodbine Street to the southern curbline of Onderdonk Avenue, easterly along said southern curbline of Onderdonk Avenue to the eastern curbline of Woodbine Street, northerly across Onderdonk Avenue and along the eastern curbline of Woodbine Street to a line extending westerly from the northern property line of 18-66 Woodbine Street, easterly along said line and the northern property line of 18-66 Woodbine Street to the western (rear) property line of 18-6 Madison Street, northerly along said western (rear) property line of 18-67 Madison Street and the western (rear) property lines of 18-69 through 18-77 Madison Street, northeasterly along the western property lines of 18-79 through 18-85 Madison Street (aka 768 Woodward Avenue) to the southern curbline of Woodward Avenue, and easterly along the southern curblines of Woodward Avenue, to the point or place of beginning.

#### **BOROUGH OF QUEENS**

Public Hearing Item No. 2 LP-2386 JAMAICA CHAMBER OF COMMERCE, 89-31

161st Street, Queens Landmark Site: Borough of Queens Tax Map Block 9760, Lot 27

a26-s14

## PROPERTY DISPOSITION

### **CITYWIDE ADMINISTRATIVE** SERVICES

DIVISION OF MUNICIPAL SUPPLY SERVICES **AUCTION** 

#### PUBLIC AUCTION SALE NUMBER 10001-F

NOTICE IS HEREBY GIVEN of a bi-weekly public auction of City fleet vehicles consisting of cars, vans, light duty vehicles, trucks, heavy equipment and miscellaneous automotive equipment to be held on Wednesday, September 16, 2009 (SALE NUMBER 10001-F). This auction is held every other Wednesday unless otherwise notified. Viewing is on auction day only from 8:30 A.M. until 9:00 A.M. The auction begins at 9:00 A.M.

LOCATION: 570 Kent Avenue, Brooklyn, NY (in the Brookyn Navy Yard between Taylor and Clymer Streets).

A listing of vehicles to be offered for sale in the next auction can be viewed on our website on the Friday prior to the sale date at: http://www.nyc.gov/auctions

#### FOR MOTOR VEHICLES

- (All Boroughs): College Auto Pound, 129-01 31 Avenue,

- \*
- College Point, NY 11354, (718) 445-0100 Gowanus Auto Pound, 29th Street and 2nd Avenue, Brooklyn, NY 11212, (718) 832-3852 Erie Basin Auto Pound, 700 Columbia Street, Brooklyn, NY 11231, (718) 246-2029

### FOR ALL OTHER PROPERTY

- Manhattan 1 Police Plaza, New York, NY 10038, (212) 374-4925.
- Brooklyn 84th Precinct, 301 Gold Street, Brooklyn, NY 11201, (718) 875-6675. Bronx Property Clerk 215 East 161 Street, \*
- Bronx, NY 10451, (718) 590-2806. Queens Property Clerk 47-07 Pearson Place, Long Island City, NY 11101, (718) 433-2678. Staten Island Property Clerk 1 Edgewater Plaza, Staten Island, NY 10301, (718) 876-8484.

j1-d31

### PROCUREMENT

## "The City of New York is committed to achieving excellence in the design and construction of its capital program, and building on the tradition of innovation in architecture and engineering that has contributed to the City's prestige as a global destination. The contracting opportunities for construction/construction services and construction-related services that appear in the individual agence lightings helow reflect that in the individual agency listings below reflect that committment to excellence.

#### **CITYWIDE ADMINISTRATIVE** SERVICES

DIVISION OF MUNICIPAL SUPPLY SERVICES ■ SOLICITATIONS

#### Goods

DISPENSER: TOILET PAPER – Competitive Sealed Bid – PIN# 8571000007 – DUE 09-29-09 AT 10:30 A.M. ● DUCTILE IRON MODIFIED SLEEVES – Competitive Sealed Bids – PIN# 8571000090 – DUE 09-29-09 AT 10:30

DUCTILE IRON PIPE – Competitive Sealed Bids – PIN# 8571000081 – DUE 09-28-09 AT 10:30 A.M.

Use the following address unless otherwise specified in notice, to secure, examine or submit bid/proposal documents, vendor pre-qualification and other forms; specifications, blueprints; other information; and for opening and reading of bids at date and time specified above.

Department of Citywide Administrative Services I Centre Street, Room 1800, New York, NY 10007. Anna Wong (212) 669-8610.

#### 🖝 s3

PAINTS, INDUSTRIAL (RE-AD) - Competitive Sealed Bids – PIN# 8570901142 – DUE 09-18-09 ÅT 10:30 A.M.

Use the following address unless otherwise specified in notice, to secure, examine or submit bid/proposal documents, vendor pre-qualification and other forms; specifications/ blueprints; other information; and for opening and reading of bids at date and time specified above. Department of Citywide Administrative Services 1 Centre Street, Room 1800, New York, NY 10007. Anna Wong (212) 669-8610. 🖝 s3

#### AWARDS

GoodsEQUIPMENT, RENTAL OF VARIOUS, DOT - Competitive Sealed Bids – PIN# 857900378 –
 AMT: \$1,957,962.00 – TO: Hertz Equipment Rental Corp., 206 Route 109 East, Farmingdale, NY 11735.
 ENTREES, FRESH AND FROZEN, "GENERAL POPULATION"/DOC – Competitive Sealed Bids – PIN# 857901078 – AMT: \$174,900.00 – TO: Chef's Choice Coab and Coarry Eacd Distributes Inc. 1051 Litics Avenue Cash and Carry Food Distributors Inc., 1051 Utica Avenue, Brooklyn, NY 12203. 🖝 s3

BOROUGH OF MANHATTAN 09-5612 - Block 1874, lot 52-2689-2693 Broadway, aka 230 West 103rd Street - Hotel Marseilles-Individual Landmark

A Beaux-Arts style apartment hotel designed by Harry Allen Jacobs and built in 1902-05. Application is to replace windows.

a25-s8

NOTICE IS HEREBY GIVEN THAT PURSUANT to the provisions of 3020 of the New York City Charter and Chapter 3 of Title 24 of the Administrative Code of the City of New York (Sections 25-303 and 25-313) that on Tuesday, September 15, 2009 at 9:00 A.M., at the Landmarks Preservation Commission will conduct a public hearing in the Public Meeting Room of the Landmarks Preservation Commission, located at The Municipal Building, 1 Centre Street, 9th Floor North, City of New York with respect to the following proposed Landmark, Landmark Site and Historic District. Any person requiring reasonable accommodation in order to participate in the hearing should call or write the Landmarks Preservation Commission, [Municipal Building, 1 Centre Street, 9th Floor North, New York, NY 10007, (212) 669-7700] no later than five (5) business days before the hearing. There will also be a public meeting on that day.

#### **ITEMS TO BE HEARD BOROUGH OF QUEENS**

Public Hearing Item No. 1 LP-2348 PROPOSED RIDGEWOOD SOUTH HISTORIC DISTRICT, Borough of Queens

Terms and Conditions of Sale can also be viewed at this site. For further information, please call (718) 417-2155 or (718) 625 - 1313.s2-16

#### POLICE

### OWNERS ARE WANTED BY THE PROPERTY CLERK DIVISION OF THE NEW YORK CITY POLICE DEPARTMENT.

The following listed property is in the custody, of the Property Clerk Division without claimants.

Recovered, lost, abandoned property, property obtained from prisoners, emotionally disturbed, intoxicated and deceased persons; and property obtained from persons incapable of caring for themselves.

Motor vehicles, boats, bicycles, business machines, cameras, calculating machines, electrical and optical property, furniture, furs, handbags, hardware, jewelry, photographic equipment, radios, robes, sound systems, surgical and musical instruments, tools, wearing apparel, communications equipment, computers, and other miscellaneous articles.

#### INQUIRIES

Inquiries relating to such property should be made in the Borough concerned, at the following office of the Property Člerk.

Goods

ACCEPTABLE BRAND LIST - In accordance with PPB Rules, Section 2-05(c)(3), the following is a list of all food items for which an Acceptable Brands List has been established.

- Mix, Biscuit AB-14-1:92
- Mix, Bran Muffin AB-14-2:91 Mix, Corn Muffin AB-14-5:91  $\frac{2}{3}$ .
- Mix, Pie Crust AB-14-9:91 Mixes, Cake AB-14-11:92A Mix, Egg Nog AB-14-19:93 4.
- 5. 6.

- 8. 9.
- Canned Beef Stew AB-14-25:97 Canned Ham Shanks AB-14-28:91 Canned Corned Beef Hash AB-14-26:94
- 10. Canned Boned Chicken AB-14-27:91
- 11. Canned Corned Beef AB-14-30:91
- 12. Canned Ham, Cured AB-14-29:91
- 13. Complete Horse Feed Pellets AB-15-1:92
- 14. Canned Soups AB-14-10:92D
- 15. Infant Formula, Ready to Feed AB-16-1:93
- 16. Spices AB-14-12:95
- 17. Soy Sauce AB-14-03:94
- 18. Worcestershire Sauce AB-14-04:94

Application for inclusion on the above enumerated Acceptable Brand Lists for foods shall be made in writing and addressed to: Purchase Director, Food Unit, Department of Citywide Administrative Services, Division of Municipal Supply Services, 1 Centre Street, 18th Floor, New York, NY 10007. (212) 669-4207. jy17-j4 EQUIPMENT FOR DEPARTMENT OF SANITATION -

In accordance with PPB Rules, Section 2.05(c)(3), an acceptable brands list will be established for the following equipment for the Department of Sanitation: A. Collection Truck Bodies B. Collection Truck Cab Chassis C. Major Component Parts (Engine, Transmission, etc.)

Applications for consideration of equipment products for inclusion on the acceptable brands list are available from: Vendor Relations, Department of Citywide Administrative Services, Division of Municipal Supply Services, 1 Centre Street, 18th Floor, New York, NY 10007. (212) 669-8610.

jy17-j4

**OPEN SPACE FURNITURE SYSTEMS - CITYWIDE** - In accordance with PPB Rules, Section 2.05(c)(3), an Acceptable Brands List, #AB-17W-1:99, has been established for open space furniture systems.

Application for consideration of product for inclusion on this acceptable brands list shall be made in writing and addressed to: Vendor Relations, Department of Citywide Administrative Services, Division of Municipal Supply Services, 1 Centre Street, 18th Floor, New York, NY 10007, (212) 669-8610.

jy17-j4

#### **DESIGN & CONSTRUCTION**

AGENCY CHIEF CONTRACTING OFFICER AWARDS

Construction / Construction Services

HW2CR08C, RESIDENT ENGINEERING INSPECTION SERVICES FOR CITYWIDE MILLING PROJECT INVOLVING GRINDING EXISTING ASPHALTIC CONCRETE WEARING COURSES FOR QUEENS Competitive Sealed Proposals – Judgment required in evaluating proposals - PIN# 8502008HW0054P -AMT: \$1,986,246.00 – TO: AECOM USA Inc., 605 Third Avenue, New York, NY 10158. 🖝 s3

**EDUCATION** 

DIVISION OF CONTRACTS AND PURCHASING SOLICITATIONS

Goods

STORYVALUES EDUCATIONAL SOFTWARE – Competitive Sealed Bids – PIN# Z1221040 – DUE 09-16-09 AT 5:00 P.M. – Bid opening: Thursday, September 17th, 2009 at 11:00 A.M

• PASSKEY EDUCATIONAL SOFTWARE Competitive Sealed Bids – PIN# Z1224040 – DUE 09-21-09 AT 5:00 P.M. - Bid opening: Tuesday, September 22nd, 2009 at 11:00 A.M.

If you cannot download these bids please send an e-mail to VendorHotline@schools.nyc.gov with the bid number and title in the subject line of your e-mail. For all questions related to this bid, please send an e-mail to DPontrelli@schools.nyc.gov with the bid number and title in the subject line of your email.

Use the following address unless otherwise specified in notice, to secure, examine or submit bid/proposal documents, vendor pre-qualification and other forms; specifications/ blueprints; other information; and for opening and reading of bids at date and time specified above. Department of Education, 65 Court Street, Room 1201 Brooklyn, NY 11201. Vendor Hotline (718) 935-2300 vendorhotline@schools.nyc.gov

🖝 s3

🖝 s3

**RAISED RAIL REFRIGERATORS** – Competitive Sealed Bids – PIN# Z1236040 – DUE 09-14-09 AT 5:00 P.M. – The Department of Education is seeking a responsible vendor to provide and deliver "Raised Rail Refrigerators" as outlined in the item specification. Delivery of the items will be to the individual schools per the terms of the bid document. If you cannot download this bid, please send an e-mail to VendorHotline@schools.nyc.gov with the bid number and title in the subject line of your e-mail. For all questions related to this bid, please send an e-mail to EGinsberg@schools.nyc.gov with the bid number and title in the subject line of your e mail.

Bid opening: Tuesday, September 15th, 2009 at 11:00 A.M.

Use the following address unless otherwise specified in notice, to secure, examine or submit bid/proposal documents, vendor pre-qualification and other forms; specifications/ blueprints; other information; and for opening and reading of bids at date and time specified above.

#### **HEALTH AND HOSPITALS CORPORATION**

The New York City Health and Hospitals Corporation is regularly soliciting bids for supplies and equipment at its Central Purchasing Offices, 346 Broadway, New York City, Room 516, for its Hospitals and Diagnostic and Treatment Centers. All interested parties are welcome to review the bids that are posted in Room 516 weekdays between 9:00 a.m. and 4:30 p.m. For information regarding bids and the bidding process, please call (212) 442-3863.

j1-d31

### Goods & Services

■ SOLICITATIONS

**EXTERIOR WAYFINDING SIGNAGE** – Competitive Sealed Bids – KCB# 01/10 – DUE 09-24-09 AT 3:00 P.M. – Vendor to furnish all labor, material and equipment necessary and required for installation of signage

There will be two pre-bid meetings on 9/15/09 and 9/16/09 at 10:00 A.M. at the Facilities Management Conference Room, 2nd Floor, Room# 2236 (MANDATORY). A fee of \$25.00 shall be required to secure a complete set of bid documents. Payment to be made by money-order or cashier's check, made payable to KCHC Comptroller's Office. Payment shall be non-refundable. Prospective bidders are advised that information only from the NY City Record should be followed. Request for bid package should be e-mailed to Rup.bhowmick@nychhc.org or you may call him at (718) 245-2122

Use the following address unless otherwise specified in notice, to secure, examine or submit bid/proposal documents, vendor pre-qualification and other forms; specifications/ blueprints; other information; and for opening and reading of bids at date and time specified above. Kings County Hospital Center, 451 Clarkson Avenue, Brooklyn, NY 11203. Kofi Mansoh (718) 245-2120. Support Office Building, 591 Kingston Avenue, Room 251, Brooklyn, NY 11203. 🖝 s3

Services (Other Than Human Services)

**CEMS MAINTENANCE SERVICE** – Sole Source -Available only from a single source - PIN# 231-10-011SS -DUE 09-10-09 AT 9:30 A.M. - The North Brooklyn Health Network intends to enter into a sole source contract for Cemtek Continuous Emissions Monitoring CEM Systems, service, repairs and parts with Cemtek Systems 2013S, Wood Avenue, Linden, NJ 07036.

Any other supplier who is capable of providing this service to the North Brooklyn Health Network may express their interest in doing so by writing to Abraham Caban, Procurement Analyst, 100 North Portland Avenue, Rm. C-32, Brooklyn, NY 11205, (718) 260-7593 or Abraham.Caban@nychhc.org

s2-9

### HEALTH AND MENTAL HYGIENE

AWARDS

Human / Client Service

SCHOOL BASED CLINIC - Renewal -PIN# 06SH048104R1X00 - AMT: \$185,880.00 -TO: Research Foundation/SUNY, 35 State Street, Albany, NY 12207. In accordance with Section 4-4 of the Procurement Policy Board Rules, the Department of Health and Mental Hygiene intends to exercise the option to renew the contract with the not-for-profit organization noted for the provision of Administering Primary and Preventive Care to Adolescents at High School Campuses in Brooklyn, contract term will be 7/1/09 to 6/30/2010.

• SCHOOL BASED CLINIC - Renewal -PIN# 06SH048106R1X00 - AMT: \$95,324.00 - TO: New York Presbyterian Hospital, 622 West 168th Street, New York, NY 10032. In accordance with Section 4-4 of the Procurement Policy Board Rules, the Department of Health and Mental Hygiene intends to exercise the option to renew the contract with the not-for-profit organization noted for the provision of Administering Primary and Preventive Care to Adolescents at High School Campuses in Manhattan, contract term will be 7/1/09 to 6/30/2010.

• SCHOOL BASED CLINIC - Renewal -PIN# 06SH048105R1X00 – AMT: 185,880.00 - TO: Staten

Island University Hospital, 475 Seaview Avenue, Staten

AGENCY CHIEF CONTRACTING OFFICER AWARDS

**MENTAL HEALTH** – Renewal – PIN# 07PO031201R1X00 – AMT: \$1,232,616.00 – TO: Visiting Nurse Service of New York Home Care, Inc., 107 East 70th Street, New York, NY 10021.

• MENTAL HEALTH SERVICES – Required Method (including Preferred Source) – PIN# 10AZ019901R0X00 – AMT: \$109,076.00 – TO: Woodycrest Center for Human

 Development, Inc., 79 West 166th Street, Bronx, NY 10452.
 MENTAL HEALTH SERVICES – Renewal – PIN# 07HH119200R1X00 – AMT: \$851,859.00 – TO: Mental Health Providers of Western Queens, Inc., 74-09 37th Avenue, Suite 315, Jackson Heights, NY 11372.
 MENTAL HEALTH SERVICES - ADVOCACY

SERVICES – Renewal – PIN# 07PO022401R1X00 – AMT: \$229,929.00 – TO: Community Association of Progressive Dominicans, Inc., 3940 Broadway, 2nd Floor, York, NY 10032

● MENTAL HEALTH SERVICES – Renewal – PIN# 07PO027301R1X00 – AMT: \$1,774,518.00 – TO: On Your Mark, Inc., 645 Forest Avenue, Suite 2A, Staten Island, NY 10310.

🖝 s3

#### **HOMELESS SERVICES**

OFFICE OF CONTRACTS AND PROCUREMENT SOLICITATIONS

Human/Client Service

TRANSITIONAL RESIDENCES FOR HOMELESS/ **DROP-IN CENTERS** – Competitive Sealed Proposals – Judgment required in evaluating proposals -PIN# 071-00S-003-262Z – DUE 06-25-10 AT 10:00 A.M. – The Department of Homeless Services is soliciting proposals from organizations interested in developing and operating transitional residences for homeless adults and families including the Neighborhood Based Cluster Residence and drop-in centers for adults. This is an open-ended solicitation; there is no due date for submission.

Use the following address unless otherwise specified in notice, to secure, examine or submit bid/proposal documents, vendor pre-qualification and other forms; specifications/ blueprints; other information; and for opening and reading of bids at date and time specified above. Department of Homeless Services, 33 Beaver Street 13th Floor, New York, NY 10004. Marta Zmoira (212) 361-0888, mzmoira@dhs.nyc.gov

j12-24

#### HOUSING AUTHORITY

SOLICITATIONS

Construction / Construction Services

**BRICK REPAIR / ASBESTOS ABATEMENT AT 2125** GLEBE AVENUE - Competitive Sealed Bids PIN# BW6019893 - DUE 09-22-09 AT 11:00 A.M.
 ROOFING REPLACEMENT AND ASBESTOS
 ABATEMENT AT CHELSEA ADDITION HOUSES Competitive Sealed Bids - PIN# RF7007753 - DUE 09-22-09
 AT 10:30 A.M.
 PROFENCE REPLACEMENT AND ASPECTOS

• ROOFING REPLACEMENT AND ASBESTOS

ABATEMENT – Competitive Sealed Bids – PIN# RF7009685 – DUE 09-22-09 AT 10:00 A.M.

Bid documents are available Monday through Friday, 9:00 A.M. to 4:00 P.M. for a \$25.00 fee in the form of a money order or certified check made payable to NYCHA.

Use the following address unless otherwise specified in notice, to secure, examine or submit bid/proposal documents, vendor pre-qualification and other forms; specifications/ blueprints; other information; and for opening and reading of bids at date and time specified above. Housing Authority, 90 Church Street, 11th Floor New York, NY 10007. Gloria Guillo, MPA, CPPO (212) 306-3121, gloria.guillo@nycha.nyc.gov

s1-8

#### PURCHASING DIVISION ■ SOLICITATIONS

Goods & Services

PLUMBING SUPPLIES – Competitive Sealed Bids – RFQ #6824 HS – DUE 09-22-09 AT 10:35 A.M.

Use the following address unless otherwise specified in notice, to secure, examine or submit bid/proposal documents, vendor pre-qualification and other forms; specifications/ blueprints; other information; and for opening and reading of bids at date and time specified above. Housing Authority, 23-02 49th Avenue, 5th Floor SCOD Long Island City, NY 11101. Bid documents available via internet ONLY: http://www.nyc.gov/html/nycha/html/business/goods\_materials. shtml Harvey Shenkman (718) 707-5466.

Department of Education, 65 Court Street, Room 1201 Brooklyn, NY 11201. Vendor Hotline (718) 935-2300 vendorhotline@schools.nyc.gov

#### **ENVIRONMENTAL PROTECTION**

#### BUREAU OF WATER SUPPLY

#### SOLICITATIONS

Services (Other Than Human Services)

USGSO AND MSFIO: OPERATION AND MAINTENANCE AGREEMENT FOR THE HYDROLOGIC MONITORING NETWORK - Government to Government - PIN# 82610WS00017 - DUE 09-17-09 AT 4:00 P.M. - DEP, Bureau of Water Supply intends to enter into a Government to Government procurement Agreement with the US Geological Survey for USGSO and MSF10: for the Operation and Maintenance Agreement for the Hydrologic Monitoring Network. The contract is for the measurement of the stage and discharge of water at Gage sites throughout the Watershed of New York City's Croton, Catskill, Delaware and Hudson Systems. Any firm which believes it can also provide the required service is invited to so, indicated by letter which must be received no later than September 17, 2009 at: Department of Environmental Protection, Agency Chief Contracting Officer, 59-17 Junction Blvd., 17th Floor, Flushing, New York 11373, attn: Ms. Debra Butlien, (718) 595-3423, email: Dbutlien@dep.nyc.gov

Island, NY 10305. In accordance with Section 4-4 of the Procurement Policy Board Rules, the Department of Health and Mental Hygiene intends to exercise the option to renew the contract with the not-for-profit organization noted for the provision of Administering Primary and Preventive Care to Adolescents at High School Campuses in Staten Island, contract term will be 7/1/09 to 6/30/2010.

• SCHOOL BASED CLINIC - Renewal -PIN# 06SH048103R1X00 - AMT: \$185,880.00 -

TO: Montefiore Medical Center, 111 East 20th Street, Bronx, NY 10467. In accordance with Section 4-4 of the Procurement Policy Board Rules, the Department of Health and Mental Hygiene intends to exercise the option to renew the contract with the not-for-profit organization noted for the provision of Administering Primary and Preventive Care to Adolescents at High School Campuses in The Bronx, contract term will be 7/1/09 to 6/30/2010.

• SCHOOL BASED CLINIC – Renewal – PIN# 06SH048102R1X00 - AMT: \$185,880.00 - TO: Long Island Jewish Medical Center, 270-05 76th Avenue, New Hyde Park, NY 11040. In accordance with Section 4-4 of the Procurement Policy Board Rules, the Department of Health and Mental Hygiene intends to exercise the option to renew the contract with the not-for-profit organization noted for the provision of Administering Primary and Preventive Care to Adolescents at High School Campuses in Queens, contract term will be 7/1/09 to 6/30/2010.

Any questions regarding the Renewal of these contracts, please contact Elaine Armstrong, Director of Contract Management at (212) 442-1645.

#### JUVENILE JUSTICE

#### SOLICITATIONS

Human/Client Service

PROVISION OF NON-SECURE DETENTION GROUP **HOMES** – Negotiated Acquisition – Judgment required in evaluating proposals - PIN# 13010DJJ000 – DUE 06-30-11 AT 2:00 P.M. - The Department of Juvenile Justice is soliciting appliations from oganizations interested in operating non-secure detention group homes in New York City. This is an open-ended solicitation; applications will be accepted on a rolling basis until 2:00 P.M. on 6/30/11.

Use the following address unless otherwise specified in notice, to secure, examine or submit bid/proposal documents, vendor pre-qualification and other forms; specifications/ blueprints; other information; and for opening and reading of bids at date and time specified above Department of Juvenile Justice, 110 William Street 14th Floor, New York, NY 10038. Chuma Uwechia (212) 442-7716, cuwechia@djj.nyc.gov

s1-8

## LAW AWARDS

Services (Other Than Human Services)

INDEPENDENT MEDICAL EXAMINATIONS, MEDICAL RECORD REVIEWS AND RELATED SERVICES – Negotiated Acquisition – Judgment required in evaluating proposals - PIN# 02509X100E17 –
 AMT: \$1,050,000.00 – TO: Support Claim Services, Inc., 125 Bayliss Road, Melville, New York 11747.
 INDEPENDENT MEDICAL EXAMINATIONS, MEDICAL RECORD REVIEWS AND RELATED **SERVICES** – Negotiated Acquisition – Judgment required in evaluating proposals - PIN# 02509X100B17 – AMT: \$1,050,000.00 – TO: AmeriMed Independent Examinations, Nassau Plaza, One Fulton Ave., Ste. 120, Hempstead, NY 11550. 🖝 s3

#### PARKS AND RECREATION

#### CONTRACT ADMINISTRATION

SOLICITATIONS

#### Construction / Construction Services

**RECONSTRUCTION OF THE TREMONT PORTION OF** CROTONA PARK – Competitive Sealed Bids – PIN# 8462010X010C01 – DUE 10-05-09 AT 10:30 A.M. –

 PIN# 8462010X010C01 - DUE 10-05-09 AT 10:30 A.M. -Bounded by the Cross Bronx Expressway, Arthur, East Tremont and 3rd Avenues, The Bronx, known as Contract #X010-806M. Vendor Source ID#: 62833.
 CONSTRUCTION AND RECONSTRUCTION OF SCHOOL YARDS IN PLAYGROUNDS -RECONSTURCTION OF BUILT-UP FIBERGLASS, CEDAR ROOFING - Competitive Sealed Bids -PIN# 8462009C000C27 - Reconstruction of roofings in Brooklyn and S I Brooklyn and S.I.

Brooklyn and S.I. PIN# 8462010B000C02 - Reconstruction of Playgrounds. At various Parks and Recreation facilities, Brooklyn and Staten Island, known as Contract #CNYG-3109M. At PS 119K and PS 116K, Brooklyn, known as Contract #BG-2509M. Vendor Source ID#: 62835, 62865.

These procurements are subject to participation goals for MBEs and/or WBEs as required by Local Law 129 of 2005. Bid documents are available for a fee of \$25.00 in the Blueprint Room, Room #64, Olmsted Center, from 8:00 A.M. to 3:00 P.M. The fee is payable by company check or money order to the City of NY, Parks and Recreation. A separate check/money order is required for each project. The Company name, address and telephone number as well as the project contract number must appear on the check/money order. contract number must appear on the check/money order. Bidders should ensure that the correct company name, address, telephone and fax numbers are submitted by your company/messenger service when picking up bid documents.

Use the following address unless otherwise specified in notice, to secure, examine or submit bid/proposal documents, yendor pre-qualification and other forms; specifications/ blueprints; other information; and for opening and reading of bids at date and time specified above. Parks and Recreation, Olmsted Center, Room 64 Flushing Meadows Corona Park, Flushing, NY 11368. Juan Alban (718) 760-6771, Juan.Alban@parks.nyc.gov

🖝 s3

#### SANITATION

#### AGENCY CHIEF CONTRACTING OFFICER

SOLICITATIONS

#### Goods & Services

BRONX AUTO BODY REPAIRS – Competitive Sealed Bids – PIN# 82709ME00016 – DUE 10-06-09 AT 11:00 A.M. – Bid Estimate is \$375,000. Bid Range is \$325,000 -\$425,000. Refundable deposit for documents is \$40.00 certified checks or postal money orders are only accepted, make payable to the Comptroller, City of New York.

Performance and payment bonds are not required. Submit Notification of conflicts, errors and omission in bid document before 4:00 P.M., September 15, 2009, to agency contact person Michael Russell (718) 334-9369 or mail to Bureau of Motor Equipment, 52-35 58th Street, Woodside, NY 11377 or fax to (718) 334-9032. VSID#: 63007.

Use the following address unless otherwise specified in vendor pre-qualification and other forms; specifications/ blueprints; other information; and for opening and reading of bids at date and time specified above. Department of Sanitation, 51 Chambers Street, Room 806, New York, NY 10007. ACCO (917) 237-5357, (917) 237-536

Consultants, PC; Mondana Rezania Architect; Nelligan White; Pagnamenta Torriani; Prendergast Laurel Architects; PS&S, LLC; RA German Architects PC; Raman and PS&S, LLC; RA German Architects PC; Raman and Oundjlan; Rosenbaum Design Group; Rothzeid, Kaiserman, Thomson and Bee; RSD Engineering, PC; SBLM Architects, PC; Sears Tambasco Architects; SEN; Stantec Consulting Services, Inc.; Superstructures Eng. and Arch.; Susan Doban; Terrence O'Neal Architect LLC; Thornton Tomasetti; Ting and Li Architects, PC; Urbahn Associates, Inc.; Urbitran Associates, Inc. (AECOM); URS Arch. and Eng. - New York, PC; USA Architects; WSP Cantor Seinuk; Ysrael A. Seinuk, P.C.; Amman and Whitney; Montoya-Rodriguez Work Architecture; Spacesmith; Clifford Dias PE PC; Bahary Architecture. Architecture.

Use the following address unless otherwise specified in notice, to secure, examine or submit bid/proposal documents, vendor pre-qualification and other forms; specifications/ blueprints; other information; and for opening and reading of bids at date and time specified above.

School Construction Authority, 30-30 Thomson Avenue Long Island City, NY 11101. Sal DeVita (718) 472-8049 sdevita@nycsca.org

a28-s3

#### **Construction Related Services**

A&E SVCS FOR TOPOGRAPHIC AND UTILITY SURVEYING – Competitive Sealed Proposals – PIN# 10-00006R-1 – DUE 09-18-09 AT 2:00 P.M. – At various Schools throughout New York City. Proposals will be accepted from the following firms: Bartlett, Ludlam and Dill Associates; DeBruin Geomatics, LS, PE, PC; Erlandson-Crowell and Shaw; Earl B. Lovell - SP Belcher; Garden State Engineering, Surveying and Planning; Harwood Surveying, P.C.; Haubenreich, Hess and Shaw; KS Engineers, PC (KSE); Langan Engineering and Engineeris, FC (KSE), Langan Engineering and Environmental Services; Leonard J. Stranberg and Assoc. Engrs. and Land Surveyors, P.C.; Mercator Land Surveying, LLC; Montrose Surveying Co., LLP; Munoz Engineering, PC; The RBA Group; Paulus, Sokolowski and Sartor (PS&S): Tectonic Engineering; Wohl and O'Mara.

Use the following address unless otherwise specified in notice, to secure, examine or submit bid/proposal documents, vendor pre-qualification and other forms; specifications/ blueprints; other information; and for opening and reading of bids at date and time specified above. School Construction Authority, 30-30 Thomson Avenue 1st Floor, Long Island City, NY 11101. Seema Menon (718) 472-8284, smenon@nycsca.org

a31-s4

#### AGENCY PUBLIC HEARINGS ON **CONTRACT AWARDS**

"These Hearings may be cablecast on NYC TV Channel 74 on Sundays, from 5:00 p.m. to 7:00 p.m. For more information, visit: www.nyc.gov/tv" NOTE: Individuals requesting Sign Language Interpreters should contact the **Mayor's Office of Contract Services, Public** Hearings Unit, 253 Broadway, 9th Floor, New York, N.Y. 10007, (212) 788-7490, no later than SEVEN (7) BUSINESS DAYS PRIOR TO THE PUBLIC HEARING. TDD users should call Verizon relay services.

### **DESIGN & CONSTRUCTION**

PUBLIC HEARINGS

NOTICE IS HEREBY GIVEN that a Contract Public Hearing will be held on Thursday, September 10, 2009, in Spector Hall, 22 Reade Street, Main Floor, Borough of Manhattan, commencing at 10:00 A.M. on the following:

**IN THE MATTER** of a proposed contract between the Department of Design and Construction of the City of New York and Michael Van Valkenburgh Associates, Inc., Landscape Architects, P.C., 16 Court Street, 11th Flor, Brooklyn, NY 11241, for HWM1683A, Hudson Yards Park and Boulevard and Streetscape for Hudson Yards Area, Borough of Manhattan. The contract amount shall be \$5,570,361. The contract term shall be 1,305 Consecutive Calendar Days from the date of written notice to proceed. PIN#: 8502008HW0045P.

The proposed consultant has been selected by means of the Competitive Sealed Proposal Method, pursuant to Section 3-03 of the Procurement Policy Board Rules.

A draft copy of the proposed contract is available for public ne Department of D and Construction, Professional Contracts Section, 30-30 Thomson Avenue, Fourth Floor, Long Island City, New York 11101, from September 3, 2009 to September 10, 2009, excluding Saturdays, Sundays and Holidays, from 9:00 A.M. to 4:00 P.M. Contact Carlo Di Fava at (718) 391-1541. 🖝 s3 NOTICE IS HEREBY GIVEN PURSUANT TO THE AUTHORITY VESTED IN the Commissioner of the Department of Consumer Affairs by Section 20-104(b) of Chapter 1, Title 20 of the Administrative Code of the City of New York and in accordance with the requirements of Section 1043 of the New York City Charter that the Department intends to adopt a new rule relating to the purchase or use of badges and the return of identification documents by licensees.

Written comments regarding this amendment may be sent to the office of Andrew Eiler, Office of the Commissioner, Department of Consumer Affairs, 42 Broadway, 8th floor, New York, N.Y. 10004 on or before October 6, 2009. A public Hearing shall be held on October 6, 2009 at 10:00 A.M., 66 John Street, 11th floor hearing room, New York, N.Y. 10007. Persons seeking to testify are requested to notify the Director of Legislative Affairs at the foregoing address. Persons who request that a sign language interpreter or other form of reasonable accommodation for a disability be provided are asked to notify the Director of Legislative Affairs at the foregoing address by September 24, 2009. Written comments and a summary of oral comments received at the hearing will be available for public inspection, within a reasonable time after receipt, between the hours of 9:00 A.M. and 5:00 P.M. at the office of Andrew Eiler, Office of the Commissioner, Department of Consumer Affairs, 42 Broadway, 8th floor, New York, N.Y. 10004.

The proposed the Rule was not included in the Regulatory Agenda because at the time the Regulatory Agenda was prepared, the Department had not decided to adopt the rule.

All the material is underlined because the entire rule is new.

RULE

Section 1. Chapter 1 of Title 6 of the Rules of the City of New York is amended by adding new sections 1-17 and 1-18 to read as follows:

§1-17 Wearing of Badge Prohibited. No licensee or employee or agent of such licensee shall purchase, procure, or have made, or shall wear, display, carry, possess or exhibit any badge, insignia, shield, medal, decoration or facsimile thereof that in any way denotes, suggests, implies or could lead anyone to believe it confers or represents its wearer has an official or governmental status, except when required to do so by law or rule, nor shall a licensee in any way permit, authorize, encourage, acquiesce or consent to, any employee or agent doing so.

**<u>§1-18 Surrender of Identification Documents Issued by</u> the Department.** Whenever any licensee has not renewed a license upon its expiration, such former licensee shall, within not later than 10 business days after the expiration of such license, destroy all license and identification documents that have been issued to such licensee and to any of its employees or agents.

**Statement of Basis and Purpose:** Section 20-104 (b) of the Administrative Code of the City of New York authorizes the Commissioner to adopt such rules as he or she deems necessary to carry out the powers and duties of the Department; to prevent and remedy fraud, misrepresentation, deceit and unconscionable dealing; and to promote fair trade practices by those engaged in licensed activities.

The practice of using false identification badges and insignia is becoming widespread among licensees who use such identification to represent that they are acting in official capacities and have official approval for actions they undertake as licensee activities.

The use of such unauthorized forms of identification, resembling official identification and easily be mistaken as genuine, is fraudulent. It uses the official status the identification confers to discourage consumers from disputing the demands licensees make as a condition for performing services. The use of such false identification also tends to discredit government agencies which are represented as having issued it.

To remedy and prevent the fraud and misrepresentation that result from the use of false badges and insignia, the Department proposes to adopt a rule that will prohibit licensees from using any form of identification other than the official documents the Department issues to licensees and to their employees. These documents are to be used to identify licensees to the public when they engage in the licensed activity for which the identification documents are issued. These documents are clearly labeled to identify their purpose and to prevent them from being used to confer official governmental status on the user.

To further prevent the misuse of the official identification

#### SCHOOL CONSTRUCTION AUTHORITY

#### CONTRACT ADMINISTRATION

#### SOLICITATIONS

Construction / Construction Services

A&E SERVICES FOR CAPITAL IMPROVEMENT PROJECTS (CIP) – Request for Proposals – PIN# 10-00004R – DUE 09-17-09 AT 2:00 P.M. – Proposals will be accepted from the following firms: Abel Bainnson Butz, LLP; Amie Gross Architects; Anderson LaRocca; Bermello Ajamil and Partners; BJLJ Engineering and Architects, P.C.; Body Lawson Associates; Bostwick Purcell Architects, P.C.; BSA plus A; Chapman Architect; David Smotrich DeArch; Di Domenico and Partners; Chapman Architect; David Smotrich; DeArch; Di Domenico and Partners; Diaz Architects; Donald Blair and Partners Architect L D. Drinke and Partlers Architects LLP; Dvirka and Bartilucci Consult. Engs. Ehrenkrantz Eckstut and Khun; Fletcher Thompson; Folt Albert; FPM Engineering Group, PC; GACE Consulting Engineers; Gandhi Engineering; Gannett Fleming Engineers and Architects; Gerner Kornick plus Valcarcel Architects, PC; Goshow Architects LLP; Gran Kriegel Associates, Arch. and Plan LLC: Greenberg Energy: Guyton Sonton Architects Plan, LLC; Greenberg Farrow; Gruzen Samton Architects LIP; Hall Architects Henningson, Durham and Richardson PC; Jack L. Gordon Architects; James McCullar and Associates; JCA-Ciardullo; JRS Architect, P.C.; Kenny and Khan Architects, P.C.; LaFazia Architecture PC; Lee Harris Pomeroy Architects; Medhat Salam, Architect; Medina

## AGENCY RULES

#### **CONSUMER AFFAIRS**

■ NOTICE

#### NOTICE OF PUBLIC HEARING AND OPPORTUNITY TO COMMENT

Notice of Public Hearing and Opportunity to Comment on Proposed Rule Relating to the Purchase or Use of Badges or Other Insignia and the Destruction of Identification Documents by Former Licensees.

documents that are issued to licensees, the Department's proposed rule would require licensees to destroy such documentation promptly after the expiration of the license under which the documents were issued. The expiration of the license also invalidates the identification documents.

#### 🖝 s3

### SPECIAL MATERIALS

#### **CITY PLANNING**

NOTICE

#### THE CITY OF NEW YORK THE DEPARTMENT OF CITY PLANNING OFFICE OF MANAGEMENT AND BUDGET

NOTICE OF PROPOSED SUBSTANTIAL AMENDMENT TO THE 2009 CONSOLIDATED PLAN

#### (FOR THE COMMUNITY DEVELOPMENT BLOCK GRANT PROGRAM) AND THEPROPOSED CHANGES TO THE 2008 CONSOLIDATED PLAN ADDENDUM: COMMUNITY DEVELOPMENT BLOCK GRANT-**RECOVERY PROGRAM.**

The City of New York announces the public comment period for the substantial amendment to its 2009 Consolidated Plan's Community Development Block Grant (CDBG) Program and the public comment period for the substantial amendment to the 2008 Consolidated Plan Addendum: Community Development Block Grant-Recovery Act (CDBG-R) Program

#### Amended 2009 Consolidated Plan

The amended 2009 Consolidated Plan public comment period will begin on August 25, 2009 and extend thirty (30) days to September 23, 2009.

Copies of the amended 2009 Consolidated Plan will be made available on August 25, 2009 and can be obtained at the Department of City Planning Bookstore, 22 Reade Street, New York, New York 10007 (Monday 12:00 P.M. to 4:00 P.M., Tuesday through Friday 10:00 A.M. to 1:00 P.M.). In addition, the amended Plan can be downloaded through the internet via the Department's website at www.nyc.gov/planning

Written comments regarding the amended 2009 Consolidated Plan should be sent by close of business September 23, 2009 to: Charles V. Sorrentino, Consolidated Plan Coordinator, 22 Reade Street 4N, New York, N.Y. 10007, FAX: 212-720-3495.

2008 Consolidated Plan Addendum: Community Development Block Grant-Recovery Act (CDBG-R) Program On 6/5/09, the City submitted its plan for the expenditure of CDGBG-Recovery funds under the American Recovery and Reinvestment Act of 2009 (ARRA or Recovery Act). The City stated that three programs, the Emergency Repair Program, the Emergency Demolition Program, and the HPD Neighborhood Preservation Offices, will be partially-funded by both the Community Development Block Grant and ARRA funds. ARRA funds will support DHS Single Adult Services and CD Block Grant funds will support both DHS' Single Adult Services and Family Support. The programs that were to be solely funded by ARRA were Graffiti-Free NYC, Code Violation Removal in Schools, DHS Single Adult Services, Graffiti Removal in Parks and Playgrounds, Neighborhood Improvement Program, and Charlton Garden Retaining Wall Restoration. (Please note that these programs may also receive non-CD/ARRA funds.) The City has now decided that the \$2.89 million originally allocated to Graffiti-Free NYC will be re-programmed to the Emergency Repair Program. After 7/1/09, City Tax Levy funds will support the Graffiti-

The CDBG-Recovery is a grant under HUD's CDBG entitlement program. It is therefore bound to HUD's Consolidated Plan regulations. Under existing Consolidated Plan citizen participation regulations, substantial amendments to an approved Plan are required to undergo a 30-day comment period. However, in order to expedite localities receiving the Recovery Act funds, Congress has waived this regulation and requires the Program to undergo only a seven (7) day public review period instead. Therefore, the 2008 Consolidated Plan Addendum: Community Development Block Grant-Recovery Act's public comment period will begin on August 25, 2009 and end August 31, 2009.

On August 25, 2009, an Adobe PDF version of the Addendum will be available for free downloading from the internet via the Department of City Planning's website at: http://www.nyc.gov/html/dcp/html/resource/consol.shtml#cp

Written comments should be sent by close of business September 1, 2009 to: Charles V. Sorrentino, Consolidated Plan Coordinator, 22 Reade Street 4N, New York, N.Y. 10007, FAX: 212-720-3495, email: csorren@planning.nyc.gov.

City of New York:

free NYC Program.

Amanda M. Burden, FAICP, Director, Department of City Planning Mark Page, Director, Office of Management and Budget

a24-s4

## **COMPTROLLER**

**NOTICE** 

NOTICE OF ADVANCE DAVMENT OF AWADDS

subject to any liens and encumbrances of record on such property. The amount advanced shall cease to bear interest on the specified date above.

> William C. Thompson, Jr. Comptroller

NOTICE OF ADVANCE PAYMENT OF AWARDS PURSUANT TO THE STATUTES IN SUCH cases made and provided, notice is hereby given that the Comptroller of the City of New York, will be ready to pay, at 1 Centre St., Rm. 629, New York, NY 10007 on November 4, 2009, to the person or persons legally entitled an amount as certified to the Comptroller by the Corporation Counsel on damage parcels, as follows:

Damage Parcel No.	Block	Lot
12	146	29

Acquired in the proceeding, entitled: FIFTH AMENDED BROOKLYN CENTER URBAN RENEWAL PLAN, PHASE 2 subject to any liens and encumbrances of record on such property. The amount advanced shall cease to bear interest on the specified date above.

William C. Thompson, Jr. Comptroller

a21-s3

a25-s10

#### FINANCE

**NOTICE** 

## NOTICE OF INTEREST RATES ON NEW YORK CITY INCOME AND EXCISE TAXES AND ANNUAL VAULT CHARGE

Pursuant to the power vested in the Commissioner of Finance by 11-537(f)(1), 11-687(5)a, 11-715(h)(1), 11-817(g)(1), §11-905(g)(1), §11-1114(g) (1), §11-1213(g) (1), §11-1317(d)(2),  $11-1413\ (g)(1),\ 11-1515(g)(1),\ 11-2114(g)(1),\ 11-214(g)(1),\ 11-214($  $2414(g)(1),\,\$11\mathchar`12515(g)(1),\,and\,\$11\mathchar`12714(g)(1)$  of the Administrative Code of the City of New York, notice is hereby given of the interest rates to be set for the period October 1, 2009 through December 31, 2009 for underpayments and, where applicable, overpayments of New York City income and excise taxes and the Annual Vault Charge.

Interest on overpayments of the following taxes that remain or become overpaid on or after October 1, 2009 is to be paid at the rate of 3%:

City Business Taxes (General Corporation Tax and Banking Corporation Tax)

(Chapter 6 of Title 11 of the Administrative Code of the City of New York)

City Unincorporated Business Income Tax (Chapter 5 of Title 11 of the Administrative Code of the City of New York)

Tax upon Foreign and Alien Insurers (Chapter 9 of Title 11 of the Administrative Code of the City of New York)

Interest on underpayments of the following taxes and charges that remain or become underpaid on or after October 1, 2009 is to be paid at the rate of 8%

City Unincorporated Business Income Tax (Chapter 5 of Title 11 of the Administrative Code of the City of New York)

City Business Taxes (General Corporation Tax and Banking Corporation Tax) (Chapter 6 of Title 11 of the Administrative Code of the City of New York)

Commercial Rent or Occupancy Tax (Chapter 7 of Title 11 of the Administrative Code of the City of New York)

Tax on Commercial Motor Vehicles and Motor Vehicles for Transportation of Passengers (Chapter 8 of Title 11 of the Administrative Code of the City of New York)

Tax Upon Foreign and Alien Insurers (Chapter 9 of Title 11 of the Ad -trative Code of the City of New York)

Annual Vault Charge (Chapter 27 of Title 11 of the Administrative Code of the City of New York)

Questions regarding this notice may be directed to the New York City Department of Finance, Legal Affairs Division, 345 Adams Street, 3rd Floor, Brooklyn, New York, 11201 (718) 403-3600.

🖝 s3

#### **MAYOR'S OFFICE OF ENVIRONMENTAL COORDINATION** NOTICE

#### NOTICE OF CEQR COMMENCEMENT

	NOTICE OF CEQR COMME	NCEMENT	
CEQR NO.	Project Name	Borough	CD
08BSA011M	8-12 Bond Street	Manhattan	MN02
09BSA031X	St Barnabas Hosptial Costanzo's Martial Arts	Bronx Staten Island	BX06 SI03
09BSA045R 09BSA048Q	13-61 Beach Channel Drive	Queens	QN14
09BSA049X	3857-3867 Third Avenue	Bronx	BX03
09BSA052M	MonQi Fitness	Manhattan	MN08
09BSA058Q	New York Sports Club	Queens	QN02
09BSA059X	Special Permit for a School in an	Bronx	BX01
09BSA062M	M1-1 District 125 Fulton Street	Manhattan	MN01
09BSA064M	Astor Place David Barton Gym	Manhattan	MN01 MN02
09BSA065M	Yogaworks Soho	Manhattan	MN02
09BSA072M	Champion Fitness LLC	Manhattan	MN02
09BSA076R	Chabad Israeli Center	Staten Island	SI02
09BSA109X	188 Saint George's Crescent	Bronx	BX07
09CLA004K	Brooklyn Academy of Music Annex Project	Brooklyn	BK02
07DCP076M	West 129th Street Rezoning	Manhattan	MN07
09DCP008X	Blondell Avenue Rezoning	Bronx	BX11
09DCP011R	Sandy Ground Rezoning	Staten Island	SI03
09DCP033K	2636 East 14th Street	Brooklyn	BK15
09DCP038R 09DCP049R	Albourne Avenue Demapping 49-57 Willis Avenue	Staten Island Staten Island	SI03 SI01
09DCP049R 09DCP055R	Barb Street Mixed-Use	Staten Island	SI01 SI03
002010001	Development	biuton ibiunu	5100
09DCP059M	48-50 Walker Street	Manhattan	MN01
09DCP060Q	J & H Management	Queens	QN12
	Development	0	01105
09DCP063Q	72-75 Woodhaven Boulevard Middle Village Clondele Magneth	Queens	QN05 ON05
09DCP064Q	Middle Village Glendale Maspeth Rezoning	Queens	QN05
09DCP067M	332 West 44th Street Parking	Manhattan	MN04
	Garage		
09DCP070X	The Crossings at Southern	Bronx	BX02
09DCP071K	Demapping of East 29th Street	Brooklyn	BK15
09DCP074R	NYCWiN-645 Rossville Avenue	Staten Island	SI03
09DCP075K	(Site SI-013B) Sunset Park Rezoning	Brooklyn	BK07
09DCP076M	Claremont Stables	Manhattan	MN07
09DCP077Q	Springfield Boulevard Rezoning	Queens	QN13
09DCP079M	46-48 Lispenard Street	Manhattan	MN01
09DCP080M	12-18 East 62nd Street	Manhattan	MN08
09DCP081K	470 Vanderbilt Avenue Rezoning	Brooklyn	BK02
09DCP082M 09DCP083K	1182 Broadway Carroll Gardens / Columbia	Manhattan Brooklyn	MN05 BK06
05001 00512	Street Contextual Rezoning	DIOOKIYII	DIGO
07DEP029R	Port Richmond Water Pollution Control Plant Efficiency	Staten Island	SI01
09DEP040Q	Beach 42nd Street Outfall Project (Capital Project SEQ-	Queens	QN14
09DEP044U	Oorah Catskill Retreat WTP	Upstate	
09DEP049U	Expansion and State Pollutant Shoreline Stabilization at the	Upstate	
09DHS011K	Catskill Upper Effluent Chamber The Hegeman Safe Haven	Brooklyn	BK05
10DOS005M	Export of Municipal Solid Waste	Manhattan	MN08
	from the Borough of Manhattan		
			MN09
			MN10
			MN11
			MN01 MN02
			MN02 MN03
			MN05
			MN06
09DOT004M	Rehabilitation of the Wards	Manhattan	MN11
00UDD010M	Island Pedestrian Bridge over	Manhattan	MN111
09HPD010M 09HPD028X	East Harlem Veterans Initiative Crossroads Plaza	Manhattan Bronx	MN11 BX01
09HPD032K	Mother Gaston Boulevard	Brooklyn	BK16
	Residences		
10HPD002M	Clinton Commons	Manhattan	MN04
10HPD003K 10HPD004X	Providence House 151 East Tremont Avenue	Brooklyn Bronx	BK03 BX05
10HPD004X 10HPD005X	Odd Fellows Senior Housing	Bronx Bronx	BX05 BX09
10HPD008M	True Colors Residence	Manhattan	MN10
09TLC028M	Lincoln Limo Service Inc	Manhattan	MN03
09TLC031K	La Morenita Car & Limosusine	Brooklyn	BK13
0071 009717	Service Inc Safe Car Service	Brooklaw	DI210
09TLC037K 09TLC047K	Sale Car Service Munkacs Car Service Ltd	Brooklyn Brooklyn	BK10 BK12
09TLC050Q	Discount Car Service	Queens	QN13
09CCO002Y	A local law to amend (Intro 506A)	-	
	the administrative code of the		
09OOM002Y	A local law to (Intro 21A) amend the City Charter to create the	Citywide	
	TION OF SIGNIFICANCE		
Negative Decl 09CCO002Y		Citamide	
0000002Y	A local law to amend (Intro 506A) the administrative code of the	Unywide	
06DCP084X	On the Sound at City Island	Bronx	BX10
06DCP110Q	Briarwood Plaza	Queens	QN11
08DCP072K	Berry Street and North 7th	Brooklyn	BK01
000000000	Street Zoning Map Amendment	Q4-4 T 1 1	CTCC.
09DCP006R	Presentation Circle (aka Woodrow Road Residential)	Staten Island	SI03
09DCP009R	Montgomery Avenue Residential	Staten Island	SI01
09DCP017R	97 Victory Boulevard	Staten Island	SI01 SI01
09DCP027K	Robert Venable Park Residential	Brooklyn	BK05
			CTO1
09DCP050R 09DCP059M	SEA Center Expansion 48-50 Walker Street Manhattan	Staten Island	SI01

NOTICE OF ADVANCE P PURSUANT TO THE STA	City of New Yor			
provided, notice is hereby City of New York, will be r 629, New York, NY 10007 person or persons legally e the Comptroller by the Con	Utility Tax (Chapter 11 of T City of New Yor			
parcels, as follows:	-	-	Horse Race Adm	
Damage Parcel No. 1	Block 2448	lot 60	(Chapter 12 of T City of New Yor	
Acquired in the proceeding TUNNEL SHAFT 18B sub of record on such property to bear interest on the spe	Cigarette Tax (Chapter 13 of T City of New Yor			
	C. Thompson, Jr. omptroller	s2-17	Tax on Transfer (Chapter 14 of T City of New Yor	
NOTICE OF ADVANCE P PURSUANT TO THE STA provided, notice is hereby City of New York, will be r	TUTES IN SUCH given that the Com	cases made and ptroller of the	Tax on Coin Ope (Chapter 15 of T City of New Yor	
629, New York, NY 10007 person or persons legally e the Comptroller by the Com parcels, as follows:	Real Property T (Chapter 21 of T City of New Yor			
Damage Parcel No. 1	Block 1116	Lot p/o lot 30	Tax on Retail Li (Chapter 24 of T City of New Yor	
Acquired in the proceeding BETWEEN JOHN STREE			Tax on Occupan (Chapter 25 of T	

apter 9 of Title 11 of the Administrative Code of the y of New York)	09HPD032K
	10HPD $002$ M
lity Tax	10HPD003K
apter 11 of Title 11 of the Administrative Code of the	10HPD004X
y of New York)	10HPD005X
	10HPD008M
rse Race Admissions Tax	09TLC028M
apter 12 of Title 11 of the Administrative Code of the v of New York)	09TLC031K
	09TLC037K
arette Tax	09TLC047K
apter 13 of Title 11 of the Administrative Code of the	09TLC050Q
v of New York)	09CCO002Y
on Transfer of Taxicab Licenses	09OOM002Y
apter 14 of Title 11 of the Administrative Code of the	
v of New York)	
	DETERMINAT
on Coin Operated Amusement Devices	DETERMINAT <u>Negative Decla</u>
a on Coin Operated Amusement Devices apter 15 of Title 11 of the Administrative Code of the	
	<b>Negative Decla</b>
apter 15 of Title 11 of the Administrative Code of the	<b>Negative Decla</b>
apter 15 of Title 11 of the Administrative Code of the	Negative Decla 09CCO002Y
apter 15 of Title 11 of the Administrative Code of the y of New York)	Negative Decla 09CCO002Y 06DCP084X
apter 15 of Title 11 of the Administrative Code of the y of New York) al Property Transfer Tax	Negative Decla 09CC0002Y 06DCP084X 06DCP110Q
apter 15 of Title 11 of the Administrative Code of the y of New York) al Property Transfer Tax apter 21 of Title 11 of the Administrative Code of the	Negative Decla 09CC0002Y 06DCP084X 06DCP110Q
apter 15 of Title 11 of the Administrative Code of the y of New York) al Property Transfer Tax apter 21 of Title 11 of the Administrative Code of the	Negative Decla 09CCO002Y 06DCP084X 06DCP110Q 08DCP072K
apter 15 of Title 11 of the Administrative Code of the y of New York) al Property Transfer Tax apter 21 of Title 11 of the Administrative Code of the y of New York)	Negative Decla 09CCO002Y 06DCP084X 06DCP110Q 08DCP072K
apter 15 of Title 11 of the Administrative Code of the y of New York) al Property Transfer Tax apter 21 of Title 11 of the Administrative Code of the y of New York) a on Retail Licensees of the State Liquor Authority	Negative Decla 09CCO002Y 06DCP084X 06DCP110Q 08DCP072K 09DCP006R
apter 15 of Title 11 of the Administrative Code of the y of New York) al Property Transfer Tax apter 21 of Title 11 of the Administrative Code of the y of New York) a on Retail Licensees of the State Liquor Authority apter 24 of Title 11 of the Administrative Code of the	Negative Decla09CC0002Y06DCP084X06DCP110Q08DCP072K09DCP006R09DCP009R09DCP017R09DCP027K
apter 15 of Title 11 of the Administrative Code of the y of New York) al Property Transfer Tax apter 21 of Title 11 of the Administrative Code of the y of New York) a on Retail Licensees of the State Liquor Authority apter 24 of Title 11 of the Administrative Code of the y of New York) a on Occupancy of Hotel Rooms	Negative Decla09CC0002Y06DCP084X06DCP110Q08DCP072K09DCP006R09DCP009R09DCP017R09DCP027K09DCP050R
apter 15 of Title 11 of the Administrative Code of the y of New York) al Property Transfer Tax apter 21 of Title 11 of the Administrative Code of the y of New York) c on Retail Licensees of the State Liquor Authority apter 24 of Title 11 of the Administrative Code of the y of New York)	Negative Decla09CC0002Y06DCP084X06DCP110Q08DCP072K09DCP006R09DCP009R09DCP017R09DCP027K
apter 15 of Title 11 of the Administrative Code of the y of New York) al Property Transfer Tax apter 21 of Title 11 of the Administrative Code of the y of New York) a on Retail Licensees of the State Liquor Authority apter 24 of Title 11 of the Administrative Code of the y of New York) a on Occupancy of Hotel Rooms	Negative Decla09CC0002Y06DCP084X06DCP110Q08DCP072K09DCP006R09DCP009R09DCP017R09DCP027K09DCP050R

#### **THURSDAY, SEPTEMBER 3, 2009**

### THE CITY RECORD

		-											
	8 Broadway Public Parking	Manhattan	MN07	09HPD002K		iclen/Warwick Pro	•	BK05	Final Scor		<b>a</b>		
09DCP064Q Mid	rage Idle Village Glendale Masper	h Queens	QN05	09HPD007K	Apart		-	BK05	09DCP0041 09DCP0071			Manhattan Manhattan	MN05 MN04
09DCP065K New	coning w Connections / New	Brooklyn	BK07	09HPD031K 09OOM002Y	A loca		amend Citywide	BK16	09HPD0191 09HPD0221	5	angle eet and Eleventh	Brooklyn Manhattan	BK01 MN04
	portunies Sunset Park 197-a Eldert Lane Modification of	Brooklyn	BK05	09TLC028M		ty Charter to creat n Limo Service Inc		MN03	05111 D0221	Avenue Rezon		Mannattan	1011004
Res	strictive Declaration nset Park Rezoning	Brooklyn	BK07	09TLC031K	La Mo	orenita Car & Limo		BK13	07NYP0030	Police Academ	ıy - College Point	Queens	QN07
09DCP079M 46-4	48 Lispenard Street	Manhattan	MN01	09TLC037K	Servic Safe C	e Inc Car Service	Brooklyn	BK10		ENVIRONM	ENTAL IMPACT	STATEMENT	
Pro	uisition & Disposition of operty between the City of	Staten Island	SI03	09TLC047K		acs Car Service Lt	d Brooklyn	BK12	Draft EIS	and NOC			
	endments to Chapter 20 of le 15 of the Rules of the City	Citywide		09TLC050Q	Discou	unt Car Service	Queens	QN13	09DCP0041	1 53 West 53rd \$		Manhattan	MN05
09DEP040Q Bea	ach 42nd Street Outfall ject (Capital Project SEQ-	Queens	QN14	Modified No	-			10/00	09DCP007N 08DME004		-	Manhattan Bronx	MN04 BX07
09DEP044U Oor	rah Catskill Retreat WTP	Upstate		08DCP057M		harles Street Publi ng Garage	c Manhattan	MN02	07NYP0030		y - College Point	Queens	QN07
	pansion and State Pollutant e Hegeman Safe Haven	Brooklyn	BK05	09DCP050R		Center Expansion	Staten Island	SI01	Final EIS	und NOC			
	port of Municipal Solid Wast m the Borough of Manhattan		MN08	09DEP047U	-	sed Expansion of E nnonsville Reservo			05DCP0201		•	Manhattan	MN07
1101	in the Dorough of Manhattan		MN09	08DOT005Q		stion of an Existing (Grace Asphalt Pla	g Asphalt Queens	QN07	08DME004	Center Master K Kingsbridge A		Bronx	BX07
			MN10 MN11	07HPD003X		Grace Asphalt Pla cil Towers V	Bronx	BX10			MISCELLANEOL	TC .	
			MN01 MN02	Positive De	elaration				Technical	Memorandum	MISCELLANEOU	6	
			MN03	08DME004X		bridge Armory	Bronx	BX07	02DME006		r Housing	Staten Island	SI02
			MN05 MN06			SCO	PING		08DME007	Community Coney Island I	Rezoning	Brooklyn	BK13
	ean Breeze Park levelopment	Staten Island	SI02	Draft Scope			P	DYOT	08DME007	Coney Island	Rezoning	Brooklyn	BK13
	unsmitter Park Redevelopme	nt Brooklyn	BK01	08DME004X	Kings	bridge Armory	Bronx	BX07					a31-s4
				ı			HARRIS	MALIKA J		\$45497.0000	APPOINTED	YES	07/01/09
CHANCES	S IN PERSON	JET.					HARRIS JACOB	MICHAEL A MANOJ	10026 \$	\$66500.0000 L30000.0000	RESIGNED APPOINTED	YES YES	07/08/09 07/05/09
							JIJON LABOZZETTA	LISSETTE J CAROL	10031	\$55895.0000 \$85134.0000	APPOINTED RETIRED	YES YES	07/01/09 07/05/09
	COMM	UNITY COLLEGE	(HOSTOS)				LABOZZETTA LEVINSON	CAROL LYNNE M	10124	71925.0000 59433.0000	RETIRED RETIRED	NO NO	07/05/09 07/01/09
		PERIOD ENDING					LUSTIG MAPLE	FRANCINE V WILLIE	54513	\$42248.0000 \$35723.0000	RETIRED RETIRED	YES YES	06/30/09 07/15/09
NAME	TITL NUM	E SALARY	АСТ	ION	PROV	<u>EFF DATE</u>	MCGOVERN MINER	JENNIFER JOHNETTA		\$46968.0000 \$36122.0000	RESIGNED RESIGNED	YES YES	04/01/03 01/01/00
ALASSAN BARBOZA	CAMIL 1010 BARIKA L 0409	2 \$12.5	000 APP	OINTED	YES YES	07/16/09 07/01/09	MORALES MURPHY	ISABEL MARTHA		36874.0000 39099.0000	RETIRED RETIRED	NO NO	07/01/09 07/01/09
BONILLA BRENNAN	ALDRIN R 0409 SARAH A 0407	7 \$88846.0	000 INC	REASE	YES YES	07/01/09 07/01/09	NUNEZ-ROSARIO OPIUM	IVONNE TIM		67943.0000 78000.0000	RESIGNED INCREASE	YES YES	07/05/09 06/21/09
CRUZ ROMERO DUMANCELAESTRA	LUIS A 1010	2 \$9.8	500 APP	OINTED	YES YES	07/06/09 07/01/09	PANZARINO PEARCE	MONICA ROSE	56058 54512	\$30.5700 \$32689.0000	RESIGNED RETIRED	YES YES	07/12/09 07/01/09
GALLANT GRANGER	STANLEY J 0484 JACQUELI M 1010	4 \$26830.0	000 TER	MINATED	YES YES	07/19/09 07/19/09 07/08/09	PIMENTEL POPPE	CHAD B MARYROSE	B0087	85000.0000 42248.0000	APPOINTED RETIRED	YES YES	06/28/09 06/30/09
GUZMAN HASAN	FRANCIA 0484 KHALIF 0462	4 \$32491.0	000 RES	IGNED	NO YES	07/15/09 06/23/09	RAYE RIES	KATHERIN G ALICIA A	10026	82542.0000 38939.0000	RESIGNED APPOINTED	YES YES	07/09/09 07/01/09
LACKAYE	THOMAS J 0480 DENNIS 9165	0 \$42060.0	000 RES	IGNED	NO YES	04/01/09 07/01/09	ROSARIO ROUGHLEY	VALLI JOHN T		40280.0000 L08000.0000	RESIGNED APPOINTED	YES YES	07/01/09 07/01/09
MALINOVSKI MCFARLANE	DIAHANN D 0409	7 \$74703.0	000 INC	REASE	YES	07/01/09	SCOCOZZA SHAYS	ANGELA T FELICE		\$48412.0000 \$51.8500	RETIRED RESIGNED	NO YES	06/28/09 05/31/09
MITCHELL OBREGON	EMANI M 1010 IVAN P 0462	5 \$36.2	700 APF	OINTED	YES YES	07/14/09 07/01/09	SHEILDS SHRAER	CYNTHIA OLGA	56057	38365.0000 56205.0000	RESIGNED	YES	06/30/09 09/06/06
PANDEY SEVERINO	BESHRAJ 1010 YUDEISY M 1010	2 \$9.8	500 APP	OINTED	YES YES	07/07/09 06/16/09	SMITH STEIN	BARBARA	54503	\$26000.0000 \$32237.0000	RETIRED	YES	07/17/06 07/01/09
VALLE	VICTOR 9069			OINTED	NO	07/01/09	TAN TEJADA	JOHN ZENAIDA L	13642 \$	L06500.0000 L04715.0000	APPOINTED RETIRED	YES	07/05/09
		ITY COLLEGE ( PERIOD ENDING					TEJADA TROTMAN	ZENAIDA L SHANNA	10124	\$50783.0000 \$48604.0000	RETIRED	NO YES	07/05/09 06/28/09
	TITL						TYLER JOHNSON	ANDREA V	56073	34699.0000 32237.0000	RESIGNED	YES	04/15/01 07/01/09
<u>NAME</u> ACOSTA	JAVIER A 0429	4 \$62.9	500 APP	OINTED	<u>PROV</u> YES	<u>EFF DATE</u> 06/20/09	VASQUEZ VENETS ANAKOS	ANA GEORGE	56057	32237.0000	APPOINTED RESIGNED	YES	06/12/09
ADAMS BARNES	BARBARA A 0429 MERCY 1010	2 \$10.0	000 APF	OINTED	YES YES	06/20/09 07/01/09	WATSON	TERRY	13615	\$30.1000	APPOINTED	YES	05/05/09
CABRAL CALDERON	DILCIA 1010 CESAR A 0462	5 \$32.2	500 APP		YES YES	05/01/09 07/01/09				OF PROBATION ENDING 07/2			
CHEBANOV CLARK	DMITRIY 0460 NIKEA K 1010	2 \$10.0	000 APF	OINTED	YES YES	06/20/09 07/01/09			TITLE		1 (117.0)		
DIEME FANAS	SERGE A 1010 IVELISSE 0462				YES YES	07/01/09 05/16/09	NAME CONCEPCION	NORMA	10124	3ALARY 344410.0000	ACTION RETIRED	PROV NO	EFF DATE 07/07/09
FEIKER FOY	ASHLEY B 1010 RUTH A 0429				YES YES	06/15/09 07/06/09	FIELD-MURRELL ORTEGA	HEATHER L JARED A	90644	55854.0000 33515.0000	APPOINTED RESIGNED	NO YES	07/12/09 07/03/09
GAJDA GEE	WOJCIECH M 1010 ANGELA L 0429	2 \$15.4	500 APP	OINTED	YES YES	07/01/09 06/20/09	PARRIMAN SANFORD	ASHLEY E AARON		58000.0000 31414.0000	DECREASE TRANSFER	YES NO	07/17/09 05/17/09
GONZALEZ GONZALEZ	EDMUNDO 0429 SYLVIA M 0468	4 \$62.9	500 APP	OINTED	YES	06/20/09 07/01/09				OF BUSINESS			
GOOSMANN HABER	CATHERIN M 0468 GORDON B 0429	8 \$39.2	700 APF	OINTED	YES YES	07/01/09 06/20/09			FOR PERIO	D ENDING 07/2	4/09		
IBARRA LINSENBARD	PATRICIA 0462 GAIL E 0429	5 \$33.5	500 APP	OINTED	YES YES	07/01/09 06/20/09	NAME BARNESMORHERSON		NUM	SALARY	ACTION	PROV	<u>EFF DATE</u>
MARIANO MAZZELLA-LAZII	EDWIN A 0462	5 \$38.0	000 APF	OINTED	YES YES	07/14/09 07/01/09	JENSEN	GEORGETT B KEVIN	60861	\$60000.0000 \$31.2000	INCREASE APPOINTED	YES YES YEC	07/05/09 07/07/09
MILON O'HARE	MILLAD A 1010 KIERAN M 0462	2 \$9.7	200 APF	OINTED	YES YES	07/01/09 07/01/09 05/31/09	MAXWELL PAYAWAL	WALTER E MARISCEL A		74500.0000 45000.0000	INCREASE APPOINTED	YES YES	07/05/09 06/18/09
PENALOZA PINHO	CARLOS G 0462 STEPHANI B 0468	4 \$62.9	500 APP	OINTED	YES YES YES	06/20/09 06/22/09		н		SERVATION & D			
POWELL	SHERRELL 0468	5 \$55.4	100 APF	OINTED	YES	06/20/09				D ENDING 07/2	4/09		
PUJOL RICHARDSON	JOSE A 0429 SHEILA 1010	2 \$11.0	000 APF	OINTED	YES YES	02/02/09 06/22/09	NAME			SALARY	ACTION	PROV	EFF DATE
ROBERTSON RODRIGUEZ	KATHERIN 0468 JIMMY S 0462	5 \$38.0	000 APF	OINTED	YES YES	06/03/09 07/11/09	GONZALEZ PARKER	LISA CALVIN L	95570 \$	52457.0000 111236.0000	RESIGNED RESIGNED	YES YES	06/28/09 05/27/09
RUNDLE SANT-BARKET	HALLIE G 1010 SINEAD M 0468	8 \$37.7	700 APP	OINTED	YES YES	06/08/09 06/22/09	WASHINGTON ZISSER	CLINT DAVID B	56056 12627	\$17.7500 \$57246.0000	RESIGNED RESIGNED	YES YES	06/07/09 07/08/09
SANT-BARKET SEBASTIAN	SINEAD M 0429 LATHELL A 0468	8 \$37.7	700 APF	OINTED	YES YES	06/20/09 06/22/09				T OF BUILDIN			
SHRIER SUGIURA	ELEANOR M 0462 NORIKO 1010	2 \$10.1	.500 APP	OINTED	YES YES	07/01/09 07/01/09				ENDING 07/2			
TACON VELEZ	DEBORAH P 0468 YASMIN M 1010	2 \$10.0	000 APF	OINTED	YES YES	06/19/09 06/18/09	NAME	T 3 M3117 -	NUM	SALARY	ACTION	PROV	EFF DATE
WALKER WILLIAMS-EYNOI		2 \$17.4	000 APF	OINTED	YES YES	06/20/09 07/01/09	ALEXANDER BARNES	LANNY R KELVIN M	31624	L05000.0000 \$49779.0000	APPOINTED RESIGNED	YES YES	07/05/09 07/16/09
ZHENG	XIYIN 1010			OINTED	YES	07/01/09	BUCCA CRUZ	LORENZO F MARTHA		\$22.0000 \$80164.0000	APPOINTED APPOINTED	YES YES	07/05/09 07/06/09
		ER COLLEGE HI PERIOD ENDING					DURBIN FENSTERMACHER	RONALD E WILLIAM G	31624	\$61718.0000 \$49779.0000	RESIGNED RESIGNED	YES YES	06/26/09 07/17/09
	TITL						GARCIA GEORGE	MIDIANES HOWARD	1002A	32000.0000 72400.0000	APPOINTED RESIGNED	YES YES	07/05/09 07/12/09
<u>NAME</u> ANDERSON	DANEEN A 0401	SALARY			<u>PROV</u> YES	<u>EFF DATE</u> 07/01/09	GLOVER HARRIS	MICHAEL A ANDREA D		49779.0000 31534.0000	RESIGNED APPOINTED	YES YES	07/10/09 07/05/09

3535

ZHENG	XIIIN 10102	\$10.1300	AFFOINIED	160	07701703	CRUZ	MARTHA 9500	5 \$80164.0000	APPOINTED	YES	07/06/09
		COLLEGE HIGH SC				DURBIN	RONALD E 3164		RESIGNED	YES	06/26/09
						FENSTERMACHER	WILLIAM G 3162		RESIGNED	YES	07/17/09
	FOR PI	ERIOD ENDING 07/2	4/09			GARCIA	MIDIANES 5605		APPOINTED	YES	07/05/09
						GEORGE	HOWARD 1002		RESIGNED	YES	07/12/09
	TITLE					GLOVER	MICHAEL A 3162		RESIGNED	YES	07/10/09
NAME	<u>NUM</u>	SALARY	ACTION	PROV	EFF DATE	HARRIS	ANDREA D 5605		APPOINTED	YES	07/05/09
ANDERSON	DANEEN A 04017	\$35888.0000	APPOINTED	YES	07/01/09	JOSEPH	FLOYD 0 2242		APPOINTED	YES	04/15/09
CHAN	DAVID C 10102	\$20.0000	APPOINTED	YES	06/07/09	KAGANOVICH	LEONID 2021		RETIRED	NO	07/10/09
DRVOSTEP	LILLIAN A 04140	\$74796.0000	RESIGNED	YES	07/06/09	MILLER	BEVERLEY R 5605		APPOINTED	YES	07/05/09
						NICOLAS	EDITH 5605		APPOINTED	YES	07/05/09
		IN COMMUNITY BOAR								YES	07/05/09
	FOR PI	ERIOD ENDING 07/2	4/09			SANDLER	RINA 1025		APPOINTED		
						SCHIMENTI	FRANK J 2121		APPOINTED	NO	12/21/08
	TITLE					SHEPHERD	MICHELLE A 5605		APPOINTED	YES	07/05/09
NAME	NUM	SALARY	ACTION	PROV	EFF DATE	VELEZ	MIGDALIA 5605	7 \$49689.0000	APPOINTED	YES	07/05/09
GEORGE	MICHELLE T 56086	\$70000.0000	INCREASE	YES	07/07/09			/	~~~~		
								F HEALTH/MENTAL HY			
	STATEN 1	SLAND COMMUNITY	BD #3				FOR	PERIOD ENDING 07/2	4/09		
	FOR PI	ERIOD ENDING 07/2	4/09				TITL	8			
			•						1 (77 - 0)1	55011	
	TITLE					NAME	<u>NUM</u> TOYIN B 1006		ACTION	PROV YES	EFF DATE
NAME	NUM	SALARY	ACTION	PROV	EFF DATE	ADEKOYA			INCREASE		07/05/09
SALAZAR	JESSICA 56057	\$37169.0000	INCREASE	YES	07/01/09	ALLMAN	FRANCINE Y 5230		RESIGNED	NO	07/05/09
WAGNER	CHARLENE 56086	\$69611.0000	INCREASE	YES	07/01/09	BROCK	QUYNN A 1020		APPOINTED	YES	07/12/09
MIGHER		Ç09011.0000	Include	110	0,,01,05	BUCK	MICHAEL D 2174		APPOINTED	YES	07/05/09
	DEPARTM	INT OF EDUCATION	ΔΠΜΤΝ			CANADY	STEPHON M 8180		APPOINTED	YES	07/12/09
		RIOD ENDING 07/2				CASTRO	SARA L 2184		RESIGNED	YES	06/21/09
	FOR T	KIOD ENDING 0772	1/05			CHAN	STEPHANI S 1023		APPOINTED	YES	07/10/09
	TITLE					CHANG	CHRISTIN C 1002		INCREASE	YES	07/05/09
NAME	NUM	SALARY	ACTION	PROV	EFF DATE	CLARKE	AMANDA J 1020		APPOINTED	YES	07/12/09
BATISTA	JOY 40510	\$32437.0000	RESIGNED	NO	01/01/00	CUCU	VALENTIN 1020		INCREASE	YES	07/05/09
BERKOWITZ	ANDREW B 13642	\$107000.0000	APPOINTED	YES	07/05/09	D' SOUZA	MELISSA 2174		APPOINTED	YES	07/05/09
BEVAN	JEFFREY T 91830	\$245.0000	DECEASED	NO	06/28/09	D'UVA	ASHLEY S 1020		RESIGNED	YES	05/17/09
BLACKWELL	LASHIL 10252	\$38801.0000	RESIGNED	NO	07/12/09	DAWOOD	MAHER E 3121	5 \$38435.0000	TERMINATED	NO	07/12/09
BURGOS	AMERICA 56057	\$37072.0000	RESIGNED	YES	06/26/09	DEAN	CHARNEE S 1020	9 \$10.2600	RESIGNED	YES	07/12/09
BURGOS	WILLIAM 90702	\$189.6000	RETIRED	YES	07/13/09	DIAZ	HIPOLITO 8180	3 \$29184.0000	APPOINTED	YES	07/05/09
CACCAVALE	THOMAS J 91915	\$322.0700	APPOINTED	NO	06/28/09	DREPAUL	SHARON N 5100	B \$29.1900	RESIGNED	YES	07/05/09
CARSON	BENJAMIN B 40610	\$44048.0000	APPOINTED	YES	06/24/09	DRESSER	MICHELLE G 2174	4 \$73212.0000	INCREASE	YES	07/12/09
COLON	ELVIA 12832	\$41687.0000	RESIGNED	YES	07/01/07	EL-FISHAWY	MONA 2151	4 \$70293.0000	RETIRED	NO	07/07/09
CONTRERA	ROSEMARI 10251	\$41087.0000	RETIRED	NO	07/01/09	ENGLISH	DACHELE V 2151	2 \$19.4700	APPOINTED	YES	07/05/09
	MARGARET V 10251		RETIRED		06/01/09	EVANS	SHANA D 1020		APPOINTED	YES	07/12/09
CORBIN		\$43956.0000		NO		FRECKLETON	ODETTE A 3122		INCREASE	YES	07/05/09
CORREA		\$32237.0000	APPOINTED	YES	07/01/09	GARBER	WILLIANN 1020		APPOINTED	YES	07/09/09
DREYER	ROBERT J 82901	\$114222.0000	RETIRED	YES	07/04/09	GEORGE	HOWARD 1002		APPOINTED	YES	07/12/09
FIGLIUOLO	BRIGID K 56057	\$40624.0000	RESIGNED	YES	07/09/09		1002	Ç,2000.0000		140	.,
GARRETT	SAUNA 12832	\$39197.0000	RESIGNED	YES	12/04/04						
HARRIES	GARTH 10062	\$162000.0000	RESIGNED	YES	07/05/09	I					🖝 s3

## **READER'S GUIDE**

The City Record (CR) is, published each business day and includes notices of proposed New York City procurement actions, contract awards, and other procurement-related information. Solicitation notices for most procurements valued at or above \$100,000 for information technology and for construction and construction related services, above \$50,000 for other services, and above \$25,000 for other goods are published for at least one day. Other types of procurements, such as sole source, require notice in the City Record for five consecutive days. Unless otherwise specified, the agencies and offices listed are open for business Mondays thru Fridays from 9:00 A.M. to 5:00 P.M. except legal holidays.

#### NOTICE TO ALL NEW YORK CITY CONTRACTORS

The New York State Constitution ensures that all laborers. workers or mechanics employed by a contractor or subcontractor doing public work are to be paid the same wage rate that prevails in the trade where the public work is being done. Additionally, New York State Labor Law §§ 220 and 230 provide that a contractor or subcontractor doing public work in construction or building service must pay its employees no less than the prevailing wage. Section 6-109 (the Living Wage Law) of the New York City Administrative Code also provides for a "living wage", as well as prevailing wage, to be paid to workers employed by City contractors in certain occupations. The Comptroller of the City of New York is mandated to enforce prevailing wage. Contact the NYC Comptrollers Office at www.comptroller.nyc.gov, click on Labor Law Schedules to view rates.

New York City's "Burma Law" (Local Law No. 33 of 1997) No Longer to be Enforced. In light of the United States Supreme Court's decision in <u>Crosby v. National Foreign</u> <u>Trade Council</u>, 530 U.S. 363 (2000), the City has determined that New York City's Local Law No. 33 of 1997 (codified in Administrative Code Section 6-115 and Charter Section 1524), which restricts City business with banks and companies doing business in Burma, is unconstitutional. This is to advise, therefore, that the language relating to Burma contained in existing New York City contracts may not be enforced.

## CONSTRUCTION/CONSTRUCTION SERVICES OR CONSTRUCTION RELATED SERVICES

The City of New York is committed to achieving excellence in the design and construction of its capital program, and building on the tradition of innovation in architecture and engineering that has contributed to the City's prestige as a global destination.

#### VENDOR ENROLLMENT APPLICATION

New York City procures approximately \$7 billion worth of goods, services, construction and construction-related services every year. The NYC Procurement Policy Board Rules require that agencies primarily solicit from established mailing lists called bidder/proposer lists. To register for these lists--free of charge-, prospective suppliers should fill out and submit the NYC-FMS Vendor Enrollment application.

- Online at http://nyc.gov/selltonyc
- To request a hardcopy application, call the Vendor Enrollment Center at (212) 857-1680.

Attention Existing Suppliers: Even if you already do business with NYC agencies, be sure to fill out an application. We are switching over to citywide, centralized Bidders Lists instead of the agency-specific lists previously used to issue notices about upcoming contract opportunities. To continue receiving notices of New York City contract opportunities, you must fill out and submit a NYC-FMS Vendor Enrollment application.

If you are uncertain whether you have already submitted an application, call us at  $\left(212\right)$  857-1680.

#### SELLING TO GOVERNMENT TRAINING WORKSHOP New and experienced vendors are encouraged to register for

#### NON-MAYORAL ENTITIES

The following agencies are not subject to Procurement Policy Board rules and do not follow all of the above procedures: City University, Department of Education, Metropolitan Transportation Authority, Health & Hospitals Corporation, Housing Authority. Suppliers interested in applying for inclusion on bidders list should contact these entities directly (see Vendor Information Manual) at the addresses given.

#### PUBLIC ACCESS CENTER

The Public Access Center is available to suppliers and the public as a central source for supplier-related information through on-line computer access. The Center is located at 253 Broadway, 9th floor, in lower Manhattan, and is open Monday through Friday from 10:00 A.M to 3:00 P.M. For information, contact the Mayor's Office of Contract Services

#### ATTENTION: NEW YORK CITY MINORITY AND WOMEN OWNED BUSINESS ENTERPRISES

Join the growing number of Minority and Women Owned Business Enterprises (M/WBEs) that are competing for New York City's business. In order to become certified for the program, your company must substantiate that it: (1) is at least fifty-one percent (51%) owned, operated and controlled by a minority or woman and (2) is either located in New York City or has a significant tie to New York City's business community. To obtain a copy of the certification application and to learn more about the program, contact the New York City Department of Small Business Services, 110 William Street, 2nd Floor, New York, New York 10038 (212) 513-6311.

#### PROMPT PAYMENT

at (212) 788-0010.

It is the policy of the City of New York to pay its bills promptly. The Procurement Policy Board Rules generally require that the City pay its bills within 30 days after the receipt of a proper invoice. The City now pays interest on all late invoices. The grace period that formerly existed was eliminated on July 1, 2000. However, there are certain types of payments that are not eligible for interest. These are listed in Section 4-06 of the Procurement Policy Board Rules. The Comptroller and OMB determine the interest rate on late payments twice a year, in January and in July.

#### PROCUREMENT POLICY BOARD RULES

The Rules may also be accessed on the City Website, http://nyc.gov/selltonyc

#### COMMON ABBREVIATIONS USED IN THE CR

The CR contains many abbreviations. Listed below are simple explanations of some of the most common ones appearing in the CR:

- AB ..... Acceptable Brands List
- AC .....Accelerated Procurement
- AMT .....Amount of Contract
- BL .....Bidders List CSB.....Competitive Sealed Bidding
  - (including multi-step)
- CB/PQ......CB from Pre-qualified Vendor List CP .....Competitive Sealed Proposal
- (including multi-step)
- CP/PQ ......CP from Pre-qualified Vendor List
- CR .....The City Record newspaper
- DA.....Date bid/proposal documents available DUE......Bid/Proposal due date; bid opening date
- EM .....Emergency Procurement
- IG .....Intergovernmental Purchasing
- LBE.....Locally Based Business Enterprise
- M/WBE .....Minority/Women's Business Enterprise
- NA.....Negotiated Acquisition
- NOTICE....Date Intent to Negotiate Notice was published in CR
- OLB.....Award to Other Than Lowest Responsible & Responsive Bidder/Proposer
- PIN.....Procurement Identification Number
- PPB .....Procurement Policy Board
- PQ.....Pre-qualified Vendors List
- RS.....Source required by state/federal law or grant
- SCE ......Service Contract Short-Term Extension DP ......Demonstration Project
- SS.....Sole Source Procurement
- ST/FED.....Subject to State &/or Federal requirements

NA/9New contractor needed for changed/additional
work
NA/10Change in scope, essential to solicit one or
limited number of contractors
NA/11Immediate successor contractor required due to
termination/default
For Legal services only:
NA/12Specialized legal devices needed; CP not
advantageous
WASolicitation Based on Waiver/Summary of
<b>Circumstances</b> (Client Services/BSB or CP
only)
WA1Prevent loss of sudden outside funding
WA2Existing contractor unavailable/immediate need
WA3Unsuccessful efforts to contract/need continues
IG <b>Intergovernmental Purchasing</b> (award only)
IG/FFederal
IG/SState
IG/OOther
EMEmergency Procurement (award only) An
unforeseen danger to:
EM/ALife
EM/BSafety
EM/CProperty
EM/DA necessary service
ACAccelerated Procurement/markets with
significant short-term price fluctuations
SCEService Contract Extension/insufficient time;
necessary service; fair price
Award to Other Than Lowest Responsible & Responsive
Bidder or Proposer/Reason (award only)
OLB/aanti-apartheid preference
OLB/blocal vendor preference
OLB/crecycled preference
OLB/dother: (specify)
HOW TO READ CR PROCUREMENT NOTICES
Procurement Notices in the CR are arranged by
alphabetically listed Agencies, and within Agency, by Division if any. The notices for each Agency (or Division)
are further divided into three subsections: Solicitations,

## SAMPLE NOTICE:

Awards; and Lists & Miscellaneous notices. Each of these

Notices of Public Hearings on Contract Awards appear at

the end of the Procurement Section. At the end of each

specific address to contact to secure, examine and/or to

specifications, and other information, as well as where bids

will be publicly opened and read. This address should be

used for the purpose specified UNLESS a different one is

given in the individual notice. In that event, the directions

in the individual notice should be followed. The following is

a SAMPLE notice and an explanation of the notice format

Agency (or Division) listing is a paragraph giving the

submit bid or proposal documents, forms, plans,

subsections separately lists notices pertaining to Goods,

#### POLICE

used by the CR.

#### DEPARTMENT OF YOUTH SERVICES

**SOLICITATIONS** 

Services, or Construction.

Services (Other Than Human Services)

**BUS SERVICES FOR CITY YOUTH PROGRAM** – Competitive Sealed Bids – PIN# 056020000293 – DUE 04-21-03 AT 11:00 A.M.

Use the following address unless otherwise specified in notice, to secure, examine or submit bid/proposal documents, vendor pre-qualification and other forms; specifications/blueprints; other information; and for opening and reading of bids at date and time specified above.

NYPD, Contract Administration Unit, 51 Chambers Street, Room 310, New York, NY 10007. Manuel Cruz (646) 610-5225.

EXPLANATION

a free training course on how to do business with New York City. "Selling to Government" workshops are conducted by the Department of Small Business Services, 110 William Street, New York, NY 10038. Morning and afternoon sessions are convened on the first Tuesday of each month. For more information, and to register, call (212) 618-8845.

#### PRE-QUALIFIED LIST

New York City procurement policy permits agencies to develop and solicit from pre-qualified lists of vendors, under prescribed circumstance. When it is decided by an agency to develop a pre-qualified list, criteria for pre-qualification must be clearly explained in the solicitation and notice of the opportunity to pre-qualify for that solicitation must be published in at least five issues of the *CR*.

Information and qualification questionnaires for inclusion on such list may be obtained directly from the Agency Chief Contracting Officer at each agency, (see Vendor Information Manual). A completed qualification Questionnaire may be submitted to the Chief Contracting Officer at any time, unless otherwise indicated and action (approval or denial) shall be taken by the agency within 90 days from the date of submission. Any denial or revocation of pre-qualified status can be appealed to the Office of Administrative Trials and Hearings, (OATH), Section 3-11 of the Procurement Policy Board Rules describes the criteria for the general use of prequalified lists.

#### **KEY TO METHODS OF SOURCE SELECTION**

The Procurement Policy Board (PPB) of the City of New York has by rule defined the appropriate methods of source selection for City procurement and reasons justifying their use. The CR procurement notices of many agencies include an abbreviated reference to the source selection method utilized. The following is a list of those methods and the abbreviations used:

#### CSB.....Competitive Sealed Bidding (including multi-step)

Special Case Solicitations/Summary of Circumstances:

CP.....Competitive Sealed Proposal (including multi-step)

CP/1 .....Specifications not sufficiently definite

CP/2 .....Judgement required in best interest of City

CP/3 .....Testing required to evaluate

#### CB/PQ/4 ....

### $CP/PQ/4\ldots CB$ or CP from Pre-qualified Vendor List/

Advance qualification screening needed

DP.....Demonstration Project

SS.....Sole Source Procurement/only one source

RS.....Procurement from a Required Source/ST/FED

NA.....Negotiated Acquisition

For ongoing construction project only:

NA/8.....Compelling programmatic needs

P	υ	ы	ιU	Ŀ	D	Ŀ	P.	A	τ.	I I	VL	21	N	T

#### DEPARTMENT OF YOUTH SERVICES ■ SOLICITATIONS

ITEM

Services (Other Than Human Services)

BUS SERVICES FOR CITY YOUTH PROGRAM CSB PIN # 056020000293 DUE 04-21-03 AT 11:00 am

Use the following address unless otherwise specified in notice, to secure, examinesubmit bid/proposal documents; etc. Name of contracting agency

Name of contracting division

Type of Procurement action

Category of procurement

Short Title

Method of source selection Procurement identification number Bid submission due 4-21-03 by 11:00 am; bid opening date/time is the same.

Paragraph at the end of Agency Division listing giving contact information, or submit bid/information or and Agency Contact address

NYPD, Contract Administration Unit 51 Chambers Street, Room 310 New York, NY 10007. Manuel Cruz (646) 610-5225.

Indicates New Ad

Date that notice appears in City Record

#### NUMBERED NOTES

m27-30

**Numbered Notes are Footnotes.** If a Numbered Note is referenced in a notice, the note so referenced must be read as part of the notice. **1.** All bid deposits must be by company certified check or money order made payable to Agency or Company.