

THE CITY RECOR

Official Journal of The City of New York

THE CITY RECORD U.S.P.S.0114-66

Printed on paper containing 40% post-consumer material

VOLUME CXXXVI NUMBER 101

WEDNESDAY, MAY 27, 2009

PRICE \$4.00

	Citywide Administrative Services2257	Financial Information Services Agency .2258	Contract Services		
TABLE OF CONTENTS	Division of Municipal Supply Services 2257	Health and Hospitals Corporation2258	Small Business Services		
PUBLIC HEARINGS & MEETINGS	Sale by Sealed Bid2257	Health and Mental Hygiene	<i>Procurement</i>		
Staten Island Borough President	Police	Agency Chief Contracting Officer2258	Transportation		
City Council	PROCUREMENT	Homeless Services	Bridges		
City Planning Commission	Administration for Children's Services .2257	Office of Contracts and Procurement2258	AGENCY PUBLIC HEARINGS		
Comptroller	Citywide Administrative Services2257	Housing Authority	Parks and Recreation		
Community Boards	Division of Municipal Supply Services 2257	Housing Preservation and Development 2258	Parks and Recreation		
Landmarks Preservation Commission2256		Division of Maintenance	SPECIAL MATERIALS		
Mayor's Office of Contract Services2256	Vendor Lists	Information Technology and	City Planning Commission		
Transportation	Economic Development Corporation2257	Telecommunications	City Planning		
Voter Assistance Commission	Contracts	Revenue and Concessions	Comptroller		
PROPERTY DISPOSITION	Environmental Protection	School Construction Authority	Water Board		
	Bureau of Water and Sewer	Contract Administration	READERS GUIDE		
City University	<i>Operations</i> 2258	Contract Administration2258	READERS GUIDE		
THE CITY RECORD	MICHAEL R. BLOOMBERG, A	Aavor 36-593	g criteria for cross access connections		
		Every potenti	al cross access connections meeting the criteria		
MARTHA K. HIRST, Commissioner, Dep	es. <u>of this Section</u> pursuant to S	n shall be shown on the site plan required ection 36-58 (Parking Lot Maneuverability and			
ELI BLACHMAN, Editor of The City Re	<u>Čurb Cut Reg</u>	rulations).			
Published Monday through Friday, except legal of the City of New York under Authority of Sect	wid	<u>connection shall be a minimum of 22 feet in</u> th as measured along a #lot line# or boundary			
Subscription-\$500 a year: daily, \$4.00 a copy (\$	bety	veen separate properties when located on the			

Subscription-\$500 a year; daily, \$4.00 a copy (\$5.00 by mail) Periodicals Postage Paid at New York, N.Y. POSTMASTER: Send address changes to THE CITY RECORD, 1 Centre Street, Room 2208, New York, N.Y. 10007 - 1602

Editorial Office 1 Centre Street, Room 2208 New York N.Y. 10007-1602 Telephone (212) 669-8252

	Subscription Changes/Information 1 Centre Street, Room 2208 New York N.Y. 10007-1602 Telephone (212) 669-8252	The City of New York Home Page provides Internet access via the WORLD WIDE WEB to solicitations and awards http://www.nyc.gov/cityrecord			
Accessory Off-Street Parking and Loading Regulations					

PUBLIC HEARINGS AND MEETINGS

See Also: Procurement; Agency Rules

STATEN ISLAND BOROUGH PRESIDENT

PUBLIC MEETING

The Staten Island Borough Board will meet at 5:30 P.M. on Wednesday, June 3, 2009 at Borough Hall - Stuyvesant Place, Staten Island, New York 10301. m26-i3

CITY	COUNCIL
------	---------

PUBLIC HEARING

NOTICE IS HEREBY GIVEN THAT the Council has scheduled the following public hearing on the matters indicated below:

The Subcommittee on Zoning and Franchises will hold a public hearing on the following matters in the Council Committee Room, City Hall, New York City, New York 10007, commencing at 9:30 A.M. on Tuesday, June 2, 2009:

36-50 ADDITIONAL REGULATIONS FOR PERMITTED OR REQUIRED ACCESSORY OFF-STREET PARKING

SPACES 36-58

Parking Lot Maneuverability and Curb Cut Regulations C1 C2 C3 C4 C5 C6 C7 C8

(b) Parking Lot Maneuverability All open parking areas shall comply with the maneuverability standards set forth in the following

Angle of Park	A Minimum length	B Minimum Width	C Minimum Aislo Travel Land	D Minimum Turnaround 2
0*	8'-6"	20'-0"	13'-2"	NA
0**	8'-6"	20'-0"	23'-3"	NA
45	17'-1"	8'-6"	12'-10"	18'-0"
50	17'-8"	8'-6"	13'-2"	17'-6"
50 55	18'-1"	8'-6"	13'-7"	17'-3"
60	18'-5"	8'-6"	14'-6"	17'-0"
65	18'-7"	8'-6"	15'-4"	17'-3"
70	18'-8"	8'-6"	16'-5"	17'-6"
75	18'-7"	8'-6"	17'-10"	18'-0"
90	18'-0"	8'-6"	22'-0"	22'-0"

Figures given are for one-way traffic ** Figures given are for two-way traffic

36-59

Cross Access Connections in the Borough of Staten <u>Island</u> C4-1 C8

In the Borough of Staten Island, in the districts indicated, existing or new open parking lots adjacent to one another on the same or separate #zoning lots# shall be required to provide vehicular passageways between such open parking lots. Such vehicular passageways are hereinafter referred to as "cross access connections", and shall be provided in accordance with the requirements of this Section. same #zoning lot#, and at least 23 feet from any #street line#;

the connection shall be an extension of a travel lane <u>(b)</u> of the subject open parking lot and align to the maximum extent practicable with a travel lane on any adjacent open parking lot;

- the connection shall have a grade not greater than 15 percent;
- the connection be placed in an area that is not blocked by an existing #building or other structure# that is within 50 feet of the #lot line# or other boundary of the subject property; and <u>(d)</u>
- the connection shall be placed in an area that will not require the removal of significant natural (e) features such as wetlands or trees with a caliper of six inches or more, on the same or adjacent #zoning lots#

No screening or landscaping along a #lot line# shall be required in the connection area.

36-594

<u>(c)</u>

Establishment of Location of Required Cross Access <u>Connection</u>

One cross access connection shall be provided on the subject property at each #zoning lot line# or other boundary on the same #zoning lot#, where the properties divided by such lot line or boundary are contiguous by at least 60 feet, and where the adjacent properties are located in C4-1, C8 or Manufacturing Districts. The location of the required cross access connection shall be established as follows:

- where an easement has not been previously (a) recorded against any adjacent property in accordance with Section 36-595, an easement shall be recorded against the subject property documenting the locations of all potential cross access connections identified pursuant to Section 36-593. The easement shall provide for at least one future cross access connection to each adjacent property, at any of the locations identified.
- where an easement has been previously recorded against an adjacent property in accordance with (b) Section 36-595, an easement providing for at least one cross access connection meeting the criteria set forth in Section 36-593 shall be recorded against the subject property. Such cross access connection shall also align with one of the locations identified in the previously recorded easement against an

amend the New York city charter, in rela to authorizing the department of transportation to extend the expiration date of the operating authority of certain unsubsidized private bus services.

111 UNION STREET REZONING C 070504 ZMK

BROOKLYN CB - 6 C 070504 ZM Application submitted by Columbia Street Commercial Enterprises LLC pursuant to Sections 197-c and 201 of the New York City Charter for an amendment of the Zoning Map, Section 16a, by establishing within an existing R6 District a C2-3 District bounded by a line 100 feet northeasterly of Union Street, a line 100 feet northwesterly of Columbia Street, Union Street, and a line 150 feet northwesterly of Columbia Street, as shown on a diagram (for illustrative purposes only) dated December 15, 2008.

CROSS ACCESS TEXT AMENDMENT

STATEN ISLAND CBs - 1, 2, 3 N 090185 ZRR Application submitted by the Department of City Planning pursuant to Section 201 of the New York City Charter, for an amendment to the Zoning Resolution of the City of New York, relating to Article III, Chapter 6, (Cross Access Connections in the Borough of Staten Island), Article IV, Chapter 4 (Cross Access Connections in the Borough of Staten Island), Article X, Chapter 7 (Planting and screening for open parking areas) concerning establishment of Cross Access Connections in the Borough of Staten Island.

Matter in <u>underline</u> is new, to be added; Matter in strikeout is to be deleted; Matter with # # is defined in Section 12-10;

* indicates where unchanged text appears in the Zoning Resolution

Article III **Chapter 6**

36-591 **Applicability**

Cross access connections shall be required for: #developments# where at least 70 percent or more of the #floor area# on the #zoning lot# is occupied by a #commercial# or #community facility use# with an open parking lot that has 36 or more #accessory# parking spaces or is greater than 12,000 square feet in area;

- <u>#enlargements# on a #zoning lot# with an open</u> parking lot that has 36 or more #accessory# parking (a) spaces or is greater than 12,000 square feet in area; or
 - #zoning lots# where the number of parking spaces #accessory# to #commercial# or #community facility uses# is increased and such increase results in at least 36 parking spaces or more than 12,000 square feet of open parking lot area.

Such #developments#, #enlargements# or #zoning lots# shall locate cross access connections in accordance with the requirements of Sections 36-593 and 36-594.

36-592

<u>(b)</u>

Certification of cross access connections

No excavation, foundation or building permit shall be issued for any #development# or #enlargement# requiring a cross access connection, and no certificate of occupancy shall be amended for any increase in the number of parking spaces requiring a cross access connection until the Chairperson of the City Planning Commission certifies to the Department of Buildings that the requirements of this Section 36-59, inclusive, have been met.

adjacent property. If the previously recorded easement has identified more than one location for a cross access connection along such #lot line# or other boundary, the owner of the subject property shall select one of these locations for the cross access connection.

Each property owner shall construct its portion of the cross access connection in accordance with the requirements of Section 36-593 and 36-595. If such cross access connection has been established in a location that contained parking spaces, upon the effective date of the easement, as set forth in Section 36-595, the following provisions shall apply:

- (1)such connection shall be counted as four required parking spaces; and
- (2)such connection shall be separated from any adjacent parking spaces by a planting island at least four feet wide and densely planted with shrubs maintained at a maximum height of three feet. Such planting islands shall not be subject to the landscaping provisions of Section 37-922 (Interior landscaping).

36-595

Recordation and Notice Requirements

An easement through all required cross access connections for vehicular passage between and among adjacent parking lots, in a form acceptable to the Department of City Planning, shall be recorded in the Office of the Richmond County Clerk. An easement so recorded shall not become effective unless and until a corresponding easement has been recorded against an adjacent property, whether on the same or adjacent #zoning lot#, pursuant to this Section. Nothing

herein shall be construed to limit the ability of a property owner or lessee to prohibit parking by non-customers.

If an easement pursuant to this Section has previously been recorded against any adjacent property, the owner of the subject property shall notify the owner of the adjacent property of the easement location he has selected by sending such owner a copy of the recorded easement. Proof of notification shall be a condition of certification under this Section. Prior to issuance of a temporary certificate of occupancy or permit sign-off, as applicable, the subject property owner shall further notify the adjacent property owner that the cross access connection must be constructed on the adjacent property within six months of the date of such notice. No temporary certificate of occupancy for any #development#, #enlargement# or increase in the number of parking spaces on the subject property, or permit sign off, if applicable, shall be issued until the applicant has demonstrated to the Department of Buildings that such owner of the adjacent property has been duly notified. Failure to provide the cross access connection in accordance with the requirements of this Section and to allow for vehicular passage between and among the adjacent parking lots within six months of the date of the notice shall constitute a violation of this Zoning Resolution by the adjacent property owner. Failure to provide the cross access connection in accordance with the requirements of this section and to allow for vehicular passage between and among the adjacent parking lots at the time of the aforementioned temporary certificate of occupancy or permit sign-off, if applicable, shall constitute a violation of this Zoning Resolution by the owner of the subject property.

<u>36-596</u>

Certification that no connection is required; relocation and voluntary connection

- <u>Certification that no connection is required</u> The Chairperson shall certify to the Department of <u>Buildings that no cross access connection is</u> <u>(a)</u> required along a #lot line#, or other boundary between separate parking lots when located on the same #zoning lot#, due to the presence of:
 - (1)grade changes greater than 15 percent;
 - <u>(2)</u> existing #buildings or other structures# to remain that are located within 50 feet of the subject #zoning lot# or property, or
 - wetlands or trees with a caliper of six inches or more, and no alternate location along such #lot line# or other boundary <u>(3)</u> between properties exists.
- Relocation of previously certified connection <u>(b)</u> The Chairperson may relocate a previously-certified cross access connection where such new location is acceptable to the owners of both properties and such connection complies with all requirements of this Section. The Chairperson may also certify a non-required cross access connection provided such connection complies with all requirements of this Section 36-59, inclusive.

<u>36-597</u> Authorizations for waivers or modifications of cross access connections

The City Planning Commission may authorize modifications or waivers of the requirements of Section 36-59, inclusive, provided the Commission finds that:

- due to the irregular shape of the #zoning lot# or the location of connections along other #lot lines# or boundaries between properties on the same #zoning lot#, it is not possible to design a complying parking <u>(a)</u> lot with a complying cross access connection; or
- site planning constraints necessitate the placement of a new or enlarged #building# against a #lot line# or other boundary between properties that (b) precludes a cross access connection along such #lot line# or boundary, and no other site plan is feasible.

The Commission may request reports from licensed engineers or landscape architects in considering such modifications or <u>waivers.</u> * * *

Article IV

Chapter 4

Accessory Off-Street Parking and Loading Regulations

ADDITIONAL REGULATIONS FOR PERMITTED OR REQUIRED OFF-STREET PARKING SPACES

44-49

Cross Access Connections in Manufacturing Districts in the Borough of Staten Island <u>M1 M2 M3</u>

In the Borough of Staten Island, in the districts indicated, existing or new open parking lots adjacent to one another on the same or separate #zoning lots# shall be required to provide vehicular passageways between such open parking lots in accordance with the provisions of Section 36-59 (Cross

All screening areas shall comply with the of paragraphs (a), (b) and (c) of Section 37-921 (Perimeter landscaping), except that the numb landscaping), ex shall be as set forth in this Se In addition, such screening shall be maintained in good condition at all times and may be interrupted by normal entrances and exits.

PRIVATELY OWNED PUBLIC PLAZAS TEXT AMENDMENT

CITYWIDE N 090317 ZRY Application submitted by the Department of City Planning pursuant to Section 201 of the New York City Charter for an amendment of the Zoning Resolution of the City of New York relating to Article III, Chapter 7 (Special Urban Design regulations) concerning provisions related to privately owned public plazas. Matter in <u>underline</u> is new, to be added;

Matter in strikeout is old, to be deleted; Matter within # # is defined in Section 12-10; * * * indicates where unchanged text appears in the Zoning Resolution

ARTICLE III COMMERCIAL DISTRICT REGULATIONS

Chapter 7 **Special Urban Design Regulations**

PUBLICLY ACCESSIBLE OPEN AREAS EXISTING PRIOR TO OCTOBER 17, 2007

37-62 **Changes to Existing Publicly Accessible Open Areas** * * *

37-625

Design changes

Design changes to existing #plazas#, #residential plazas# or #urban plazas# may be made only upon certification by the Chairperson of the City Planning Commission that such changes would result in a #plaza#, #residential plaza# or #urban plaza# that is in greater accordance with the standards set forth in Section 37-70 (PUBLIC PLAZAS), inclusive. The provisions of Section 37-78 (Compliance), other than paragraph (e) (Special regulations for an urban plaza in the Special Lower Manhattan District), shall be made applicable to such #plaza#, #residential plaza# or #urban <u>plaza#.</u>

37-70 PUBLIC PLAZAS * * * 37-71

Basic Design Criteria * * *

37-712 Area dimensions

A #public plaza# shall contain an area of not less than 2,000 square feet. In no case shall spaces between existing #buildings# remaining on the #zoning lot# qualify as #public plazas#. In addition, in order to preserve the provisions relating to the boundaries, proportions and obstructions of #public plazas#, on any one #zoning lot#, an open area which does not qualify for bonus #floor area# may not be located between two #public plazas#, or between a #public plaza# and a #building# wall or #arcade#. of the #development#. Any non-bonused open area located adjacent to a #public plaza#, <u>other than an open area bounding a #street line#</u> <u>used for pedestrian access</u>, must either:

- be separated from the #public plaza# by a buffer, such as a wall, decorative fence, or opaque (a) plantings at least six feet in height; or
- (b) meet all requirements for minor portions of #public plazas# related to size, configuration, orientation, as specified in Section 37-716.

37-713

Locational restrictions Io #public plaza#, or portion thereof, shall be located within 175 feet of an existing "publicly accessible open area" or "public park". The distance of 175 feet shall be measured street# on which the existing amenity fronts No #public plaza#, or portion thereof, shall be located within feet of an existing #publicly accessible open area# or #public park# as measured along the #street line# on which the existing amenity fronts if the #public plaza# is to be located on the same side of the #street#, or as measured along the directly opposite #street line# if the #public plaza# is to be located on the other side of the #street#. Such distance shall include the width of any #street# that intersects the #street# on which the amenity fronts.

However, such location restriction may be waived if the #public plaza# is located directly across the #street# from the existing #publicly accessible open area# or #public park# and if the Chairperson of the City Planning Commission finds that the location of the #public plaza# at such location would create or contribute to a pedestrian circulation network connecting the two or more open areas. *

following rules shall apply to the area of the #public plaza# located within 15 feet of a #street line# or sidewalk widening line:

- At least 50 percent of such area shall be free of obstructions and comply with the following provisions:
 - At least 50 percent of the #public plaza# frontage along each #street line# or sidewalk widening line shall be free of obstructions; and <u>(1)</u>
 - Such unobstructed access area shall extend to a depth of 15 feet measured perpendicular to the #street line#. Th <u>(2)</u> The width of such access area need not be contiguous provided that no portion of such area shall have a width of less than five feet measured parallel to the #street line#, and at least one portion of such area shall have a width of at least eight feet measured parallel to the #street line#.
- In the remaining 50 percent of such area, only those obstructions listed in Section 37-726 (Permitted Obstructions) shall be allowed, provided <u>(b)</u> such obstructions are not higher than two feet above the level of the public sidewalk fronting the #public plaza#, except for light stanchions, public space signage, railings for steps, trash receptacles, trees and fixed or moveable seating and tables. Furthermore, planting walls or trellises, water features and artwork may exceed a height of two feet when located within three feet of a wall bounding the #public plaza#.

For #corner public plazas#, the requirements of this Section shall apply separately to each #street# frontage, and the area within 15 feet of the intersection of any two or more #streets# on which the #public plaza# fronts shall be at the same elevation as the adjoining public sidewalk and shall be free of <u>obstructions</u>. * * *

37-724

<u>(a)</u>

Subway entrances Where an entry to a subway station exists in the sidewalk area of a #street# on which a #public plaza# fronts and such entry is not replaced within the #public plaza# itself, the #public plaza# shall be #developed# at the same elevation as the adjacent sidewalk for a distance of at least 15 feet in all directions from the entry superstructure. Such #public plaza# area around a subway entry shall be free of all obstructions and may count towards the required clear area requirements as specified in Section 37-721 (Sidewalk frontage).

37-726

Permitted obstructions

- (d) Prohibition of garage entrances, driveways, parking spaces, loading berths, exhaust vents, mechanical equipment and building trash storage facilities
 - * * No exhaust vents or mechanical equipment are permitted on any #public plaza# or on the any building wall of the #development# fronting upon the #public plaza#, except that unless such exhaust vents on the building wall that are more than 15 feet above the level of the adjacent #public plaza# shall be permitted. All exhaust vents and machine a griggement bested adjacent to a #public mechanical equipment located adjacent to a #public plaza# shall be separated from it by a barrier sufficient to substantially, visually and audibly conceal their presence and operation. Air intake vents or shafts shall be permitted within a #public plaza# provided that such vents are concealed from public view by planting or other design features and that such vents do not impair visibility within the #public plaza# area.

37-728

Standards of accessibility for persons with disabilities All #public plazas# shall conform with applicable laws pertaining to access for persons with disabilities regardless of whether the #building# associated with the #public plaza# is existing or is a new. #development#.

* *

37-73

Kiosks and Open Air Cafes Kiosks and open air cafes may be placed within a #publicly accessible open area# upon certification, pursuant to this Section. Such features shall be treated as permitted obstructions. Only #uses# permitted by the applicable district regulations may occupy #publicly accessible open areas# or front on #publicly accessible open areas#.

(a) Kiosks

Where a kiosk is provided, it shall be a one-story temporary or permanent structure that is substantially open and transparent as approved by the Department of Buildings in conformance with the Building Code. Kiosks, including roofed areas,

<u>Access Connections in the Borough of Staten Island).</u>

Chapter 7 Special South Richmond Development District

107-40 SPECIAL USE, BULK AND PARKING REGULATIONS

107-483 Planting and screening for open parking areas

Tree planting requirements (a)

For open parking areas with at least 36 parking spaces, the total number of trees required required pursuant to Section 37-922 (Interior landscaping) shall be superceded by the number of trees required pursuant to this Section.

(b)

Screening requirements

The parking area shall be screened from all adjoining #zoning lots# or #streets# by a perimete landscaped area at least seven <u>four</u> feet in width, densely planted with shrubs maintained at a maximum height of three feet. Such parking area shall also be screened from all adjoining #streets# by a perimeter landscaped area at least seven feet in width. Such perimeter landscaped areas may be interrupted only by vehicular entrances and exits. Sidewalks that provide a direct connection between the public sidewalk and a pedestrian circulation route within the parking area may also interrupt a perimeter landscaped area.

37-72 Access and Circulation

37-721

Sidewalk frontage

'o facilitate to a #public plaza#, the area within 15 feet of a #street line# or sidewalk widening, along at least 50 percent of each aggregate #street# frontage of the major and minor portions, shall be free of obstructions to public access #public plaza# from the adjacent sidewalk or sidewalk to the widening, except for those obstructions listed in this Section. For #corner public plazas#, the area within 15 feet of the rsection of any two or more #streets# on which the #public plaza# fronts shall be at the same elevation as the adjoining public sidewalk and shall be free of obstructions, those listed in this Section. Only areas with at except for least five feet of clear, unobstructed area when measured parallel to the street line shall be considered to be free of obstructions. For the remaining 50 percent of the frontage and within 15 feet of the #street line#, no walls or other obstructions, except for permitted obstructions listed in this tion and fixed and moveable seating and tables, shall be higher than two feet above the #eurb level# of the #street line# in front of the #public plaza#.

The following shall be considered permitted obstructions within the sidewalk frontage: Light stanchions; Public space signage; Railings for steps; Trash receptacles; Trees planted flush to grade.

To facilitate pedestrian access to a #public plaza#, the

shall not occupy an area in excess of 100 square feet per kiosk. One kiosk is permitted for every 5,000 square feet of #publicly accessible open area#, exclusive of areas occupied by other approved kiosks or open air cafes. Kiosk placement shall not impede or be located within any pedestrian circulation path. Any area occupied by a kiosk shall be excluded from the calculation of #floor area#. Kiosks may be occupied only by #uses# permitted by the applicable district regulations such as news, book or magazine stands, food or drink service, flower stands, information booths, or other activities that promote the public use and enjoyment of the #publicly accessible open area#. Any kitchen equipment shall be stored entirely within the kiosk.

Kiosks must be in operation and provide service a minimum of 225 days per year. However, kiosks may operate for fewer days in <u>accordance with</u> conditions set forth in paragraph (c) of this Section. if they are completely removed from the *#publicly* accessible open area# when not in operation and if the area previously occupied by the kiosk is returned to public use and such area is in compliance with the #public plaza# design standards.

Notwithstanding the provisions of Section 32-41 (Enclosure Within Buildings), outdoor eating services or #uses# occupying kiosks may serve customers in a #publicly accessible open area# through open windows.

(b)

Open air cafes Where an open air cafe is provided, it shall be a permanently unenclosed restaurant or eating or drinking place, permitted by applicable district regulations, which may have waiter or table service, and shall be open to the sky except that it may have umbrellas, temporary fabric roofs with no vertical supports in conformance with the Building Code, and removable heating lamps. Open air cafes shall occupy an aggregate area not more than 20 percent of the total area of the #publicly accessible open area#. #Publicly accessible open areas# less than 10 feet in width that are located between separate sections of the same open air cafe or between sections of an open air cafe and a kiosk that provides service for such cafe must be included in the calculation of the maximum aggregate area of the open air cafe. Open air cafes shall be located along the edge of the #publicly accessible open area#, except for open air cafes located within #publicly accessible open areas# greater than 30,000 square feet in area. Open air cafes may not occupy more than one third of any #street# frontage in a major portion of the #publicly accessible open area# and may not contain any required circulation paths. An open air cafe must be accessible from all sides where there is a boundary with the remainder sides where there is a boundary with the remainder of the #publicly accessible open area#, <u>except where</u> <u>there are planters or walls approved pursuant to a</u> <u>prior certification for an open air café. Subject to</u> <u>the foregoing exception, Ff</u>ences, planters, <u>walls</u>, fabric dividers or other barriers that separate open air cafe areas from the <u>#public plaza#</u> <u>#publicly</u> <u>accessible area pare#</u> and idea to an original to an open biblic d accessible open area# or sidewalk are prohibited. Open air cafes shall be located at the same elevation as the adjoining #public plaza# and sidewalk areas, except for platforms that shall not exceed six inches in height. All furnishings of an open air cafe, including tables, chairs, bussing stations, and heating lamps, shall be completely removed from the #publicly accessible open area# when the open air cafe is not in active use, except that tables and chairs may remain in the #publicly accessible open area# if they are unsecured and may <u>be</u> used by the public without restriction. No kitchen equipment shall be installed within an open air cafe; kitchen equipment, however, may be contained in a kiosk adjoining an open air cafe. An shall be excluded from the definition of #floor area#

The exterior corners of the border of the space to be occupied by an open air cafe shall be marked on the ground by a line painted with white latex traffic or zone marking paint. The line shall be one inch wide and three inches in length on each side of the cafe border from the point where the borders intersect at an angled corner. In addition, a line one inch wide and three inches long shall be marked on the ground at intervals of no more than five feet starting from the end point of the line marking the cafe corners

Open air cafes must be in operation and provide service a minimum of 225 days per year.

Open air cafes shall be located at the same elevation as an adjoining #public plaza# and sidewalk area, except for platforms that shall not exceed six inches in height.

(c) Certification

Kiosks and open air cafes that comply with the his Section may be placed within the area of a #publicly accessible open area# upon certification by the Chairperson of the City Planning Commission to the Commissioner of Buildings, that:

- (1)such #use# promotes public use and enjoyment of the #publicly accessible open area#;
- (2)such #use# complements desirable #uses# in the surrounding area;
- (4)(3)the owners of such #use# or the building owner will maintain such #use# in accordance with the provisions of \$ 77 (Maintenance) shall be responsible for the maintenance of such kiosk or open air café, which shall be located within areas designated on building plans as available for occupancy by such #uses# and no encroachment by a kiosk or open air café outside an area so designated shall be permitted;
- (5)(4)such #use# does not adversely impact visual and physical access to and throughout the #publicly accessible open

Community Board at the earliest possible stage. The Chairperson will give due consideration to the Community Board's opinion as to the appropriateness of such a facility in the area and shall respond to such application for certification within 60 days of the application's receipt.

The Chairperson shall file any such certification with the City Council. The Council, within 20 days of such filing, may resolve by majority vote to review such certification. If the Council so resolves, within 50 days of the filing of the Chairperson's certification, the Council shall hold a public hearing and may approve or disapprove such certification. If, within the time periods provided for in this Section, the Council fails to act on the Chairperson's certification, the Council shall be deemed to have approved such certification.

Such certification shall be effective for a period of three years

All applications for the placement of kiosks or open air cafes within a *#publicly accessible open area#* filed with the Chairperson of the City Planning Commission shall include a detailed site plan or plans indicating compliance with the provisions of this Section, including the layout and number of tables, chairs, restaurant equipment and heating lamps, as well as the storage location for periods when the kiosk or open air cafe is closed. Where a kiosk or open air cafe is to be located within an existing #publicly accessible open area# each kiosk or open air cafe application must be accompanied by a compliance report in accordance with the requirements of Section 37-78, paragraph (b)(c), except that date of inspection shall be within 15 days of the date that the application is filed. Where design changes to #publicly accessible open areas# are necessary in order to accommodate such kiosk or open air café, or to comply with paragraph (c)(6) of this Section, a certification pursuant to Section 37-625 (Design Changes) shall be required.

All such plans for kiosks or open air cafes, once certified, shall be filed and duly recorded in the Borough Office of the City Register of the City of New York, indexed against the property in the form of a legal instrument providing notice of the certification for the kiosk or open air cafe, pursuant to this Section. The form and contents of the legal instrument shall be satisfactory to the Chairperson, and the filing and recording of such instrument shall be a precondition for the placement of the kiosk or open air cafe within the #publicly accessible open area#.

37-741 Seating

* * * The following standards shall be met for all required seating:

* *

- At least 50 percent of the linear feet of fixed seating (3)shall have backs at least 14 inches high <u>and a</u> <u>maximum seat depth of 20 inches</u>. Walls located adjacent to a seating surface shall not count as seat backs. All seat backs must either be contoured in form for comfort or shall be reclined from vertical between 10 to 15 degrees.
- Moveable seating or chairs, excluding seating for open air cafes, may be credited as 24 inches of (4)linear seating per chair. Moveable seating provided as a required amenity shall be provided in the amount of one chair per 200 square feet of #public plaza# area. One table shall be provided for every four such moveable chairs.

All moveable seats must have backs and a maximum seat depth of 20 inches. Moveable chairs shall not be chained, fixed, or otherwise secured while the #public plaza# is open to the public; moveable chairs, however, may be removed during the nighttime hours of 9:00 P.M. to 7:00 A.M.

37-742 **Planting and trees**

The provisions of this Section are intended to facilitate a combination of landscaping elements in order to provide comfort, shade and textural variety.

* * *

At least 20 percent of the area of a #public plaza# shall be comprised of planting beds with a minimum dimension of two feet, exclusive of any bounding walls.

All #public plazas# shall provide a minimum of four trees. For a #public plaza# greater than 6,000 square feet in area, an additional four caliper inches in additional trees or multistemmed equivalents must be provided for each additional 1,000 square feet of #public plaza# area, rounded to the nearest 1,000 square feet.

planted in at least 200 cubic feet of soil with a depth of soil of at least 3 feet, 6 inches.

n pPlanting beds are provided, they shall have a soil depth of at least eighteen inches for grass or other ground cover, three feet for shrubs and 3 feet, 6 inches for trees. No planters or planting beds shall have bounding walls that exceed 18 inches in height above any <u>an</u> adjacent walking surfaces, or the highest adjacent surface where the bounding wall adjoins two or more walking surfaces with different wan aujous two or more walking surfaces with different elevations. Any planting bed containing required trees shall have a continuous area of at least 75 square feet for each tree exclusive of bounding walls. Furthermore, each tree located within a planting bed shall be surrounded by a continuous permeable surface measuring at least five feet square. Any lawns or turf grass planting beds shall not exceed six inches above any adjacent walking surface. above any adjacent walking surfaces.

37-747 Public space signage

Entry and information plaques shall be provided, as described in Section 37-751 (Public space signage systems).

37-75

Signs 37-751

(b)

Public space signage systems The following public space signage systems shall be required for all #public plazas#:

Entry plaque (a) * * *

The entry plaque shall be mounted on a wall or a permanent free-standing post within five feet of the sidewalk with its center five feet above the elevation of the nearest walkable pavement. The maximum height of such free-standing post shall be is feet with a maximum width and donth of 16 six feet, with a maximum width and depth of 16 inches. It shall be in a position that clearly identifies the entry into the #public plaza#, and and directly visible, without any obstruction, along every line of sight from all paths of pedestrian access to the #public plaza#

Information plaque

An information plaque, constructed from the same permanent materials as the entry plaque or combined with one or more of the required entry plaques shall be provided. Information plaques shall be located within five feet of a sidewalk and shall have all required lettering located above height of three feet. The information plaque shall st of:

An information plaque, constructed from the same permanent materials as the entry plaque or combined with one or more of the required entry plaques shall be provided. Information plaques shall be mounted on a wall or a permanent free-standing post within five feet of the sidewalk and shall have all required lettering located three feet above the elevation of the nearest walkable pavement. The maximum height of such freestanding post shall be six feet, with a maximum width and depth of 16 inches. The information plaque shall consist of:

37-753

 (\mathbf{b})

(d)

(e)

(f)

<u>(a)</u>

<u>(c)</u>

<u>(d)</u>

<u>(e)</u>

Accessory signs shall be treated as a #street# for the purposes of the applicable #sign# regulations. #Signs#, except for the plaque required by Section 37-751, are permitted only as #accessory# to #uses# permitted within the #public plaza# d within the #public plaza# and #uses# adjoining the #public plaza#, and are otherwise regulated by the applicable district regulations set forth in Section 32 60 (SIGN REGULATIONS).

* *

*

#Signs accessory# to the #building# or tenants of retail es fronting on the #public plaza# are po rmitted within the #public plaza# area, provided that:

- (a) than three such #signs# are provided no more within the #public plaza#, but in no event shall more than one of these #signs# be freestanding, as ibed in paragraph (c) of this Section;
 - all such #signs# shall be non-illuminated;
- #signs# shall contain only the building or (e) establishment name and address:
 - any #signs# affixed to the building walls may exceed two feet square in size;
 - any freestanding #signs# shall not exceed two feet in horizontal dimension and, if associated with a #building# used for office uses, may contain the s of principal building tenant content permitted, as described in this Section

- such #use#, when located within a #public (3)(5) plaza#, is provided in accordance with <u>all</u> the requirements set forth in this Section;
- (6)for kiosks and open air cafes located within an existing #publicly accessible open area# such #use#, is proposed as part of a general improvement of the #publicly accessible open area# where necessary, including as much landscaping and public seating as is feasible, in accordance with the standards for #public plazas#;_
- a #sign# shall be provided in public view within the cafe area indicating the days (7)and hours of operation of such café; and
- for kiosks that are in operation less than 225 days per year, an off-season plan has <u>(8)</u> been submitted to the Chairperson showing that such kiosks will be completely removed from the #publicly accessible open area# when not in operation, that the area previously occupied by the kiosk is returned to public use and such area is in compliance with the applicable #publicly accessible open area# design standards.
- (d)

Process An application for certification shall be filed with the Chairperson of the City Planning Commission, and the Chairperson shall furnish a copy of the application for such certification to the affected

All #public plazas# shall also provide one of the following additional planting types: additional trees, planters, planting beds. or accessible lawns. Trees provided to satisfy this requirement shall be provided at the rate of one tree for every 2,000 square feet of #public plaza# area. Planters, planting beds, and accessible lawns provided to satisfy this requirement shall be provided at the rate of 150 square feet for every 1,000 square feet of #public plaza# area. Plantings contained in hanging containers shall not satisfy this planting requirement.

For all #public plazas#, at least 50 percent of the required #public plaza# trees shall be planted flush-to-grade <u>or</u> planted at grade within planting beds with no raised curbs or railings. Trees planted flush-to-grade shall be surrounded by a porous surface (such as grating or open-joint paving) that allows water to penetrate into the soil for a minimum radius of two feet, six inches. Such porous surface shall be of sufficient strength and density to accommodate pedestrian circulation, including all requirements related to accessibility for the disabled, and shall be of a design that allows for tree growth. Installed fixtures such as lighting stanchions, electrical outlets or conduits shall not be located within the required porous area of any tree planted flush-to-grade

Where trees are planted within a #public plaza#, they shall measure at least four inches in caliper at the time of planting, unless alternative, multi-stemmed equivalents are specified in the approved planting plans. Each tree shall be

and shall also contain the public space symbol as described in Section 37 751 and the words "Open Publie" in lettering at least two inches in height; and

any #sign# located on permitted canopies or awnings within the #public plaza# shall contain only the building or establishment name and must not exceed a height of one foot.

<u>A #public plaza# shall be treated as a #street# for the</u> purposes of the applicable #sign# regulations. #Signs#, except for the plaque required by Section 37-751, are permitted only as #accessory# to #uses# permitted within the #public plaza# and #uses# adjoining the #public plaza#, and are otherwise regulated by the applicable district regulations set forth in Section 32-60 (SIGN REGULATIONS), except as provided <u>below</u>:

- each establishment fronting on the #public plaza# shall be permitted to have not more than one #sign# affixed to the building wall fronting on the #public plaza#;
- all #signs# shall be non-#illuminated#; <u>(b)</u>
 - all #signs# shall contain only the building or establishment name and address;
 - all #signs accessory# to retail #uses# affixed to building walls may not exceed four square feet in
 - not more than three #accessory signs# may be located within the #public plaza#, of which one may

be freestanding. All such #signs#, including structures to which they are affixed, shall not be higher than three feet above the level of the adjoining public access area. Such #signs# shall not exceed an area of two square feet. In addition, no portion of such #sign#, including structures to which they are affixed, shall exceed a width of 16 inches facing a #street#, and 24 inches when not facing a #street#. For corner #public plazas#, such limitations shall apply to only one #street# frontage. If such #sign# is associated with a #building# used for office #use#, such #sign# shall contain only the names of principal building tenants and shall also contain the public space symbol as described in Section 37-751 and the words "Open to Public" in lettering at least two inches in height; and

<u>(f)</u> all #signs# located on permitted canopies or awnings within the #public plaza# shall contain only the building or establishment name and shall not exceed a height of one foot.

37-76

Mandatory Allocation of Frontages for Permitted Uses <u>Ground floor level uses</u> A<u>t</u> least 50 percent of the total frontage of <u>all new</u> (a)

#public plaza#, or fronting on an #arcade# adjoining a #public plaza#, exclusive of such frontage occupied by building lobbies and frontage used for subway access, shall be allocated for occupancy at the ground floor level by retail or service establishments permitted by the applicable district regulations but not including uses in Use Groups 6B, 6E, 7C, 8C, 9B, 10B, 11 and 12D, or banks, automobile showrooms or plumbing, heating or ventilating equipment showrooms. In addition, libraries, museums and art galleries shall be permitted. All such #uses# shall:

- <u>(1)</u> be directly accessible from the major portion of the #public plaza#, an adjoining #arcade#, or a #street# frontage shared by the retail establishment and the #public plaza#:
- Such retail spaces shall have a minimum depth of 15 feet, measured perpendicular to the wall adjoining the #public plaza#; <u>(2)</u> and
- occupy such frontage for the life of the increased #floor area# of the bonused <u>(3)</u> #development#

The remaining frontage may be occupied by other #uses#, lobby entrances or vertical circulation elements, in accordance with the district regulations.

As an alternative, where retail or service establishments located in an existing #building# front upon a #public plaza# or an #arcade# adjoining a #public plaza#, at least 50 percent of the total frontage of all building walls fronting on the #public plaza#, or fronting on an #arcade# adjoining a #public plaza#, exclusive of such frontage occupied by building lobbies and frontage $\underline{used \ for \ subway \ access, \ shall \ be \ allocated \ for}$ occupancy at the ground floor level by retail or service establishments permitted by the applicable district regulations but not including uses in Use Groups 6B, 6E, 7C, 8C, 9B, 10B, 11 and 12D, or banks, automobile showrooms or plumbing, heating or ventilating equipment showrooms. In addition, libraries, museums and art galleries shall be permitted. All such #uses# shall comply with the provisions of subparagraphs (1), (2) and (3) above.

<u>(b)</u>

Public entrances Principal entrances to #buildings# A public entrance to the principal use of the #building# associated with the <code>#public plaza#</code> shall be located within 10 feet of the major portion of the #public plaza#. Frontage on the #public plaza# that is occupied by a building entrance or lobby shall not exceed 60 feet or 40 percent of the total aggregate frontage of the <code>#development's#</code> $\underline{\text{new}}$ building walls on the major and minor portions of the #public plaza#, whichever is less, but in no case shall building entrances or lobbies occupy less than 20 feet of frontage on the #public plaza#.

<u>(c)</u>

Transparency <u>The building frontage</u> <u>All new building walls</u> <u>fronting</u> on the major and minor portions of the #public plaza# shall be treated with clear, untinted transparent material for 50 percent of its surface area below 14 feet above the #public plaza# level, or the ceiling level of the ground floor of the Houlding#, whichever is lower. Any non-transparent area of a new or existing building wall fronting on the major or minor portion of a #public plaza# shall be treated with a decorative element or material or shall be screened with planting planted to a minimum height of 15 feet above the #public plaza#.

seating exclusive of any seating for and the litter-free maintenance of the #publie plaza# including the replacement of such and noveable furniture during the life of the #development#.

In the event of a failure in the required Commission shall notify the building owner in writing of such failure and shall stipulate the period of time in which the building owner has to correct the failure. If the failure is not corrected in stipulated time, the Chairperson may declare the building owner in default in the required performance and the City may enforce the obligation by whatever means may be appropr to the situation, including letting contracts for doing any required planting, installation or maintenance and paying all labor, material and other costs connected with such work from the bond or City securities that the building owner is required to provide.

In the event that the City enforces the aforementioned obligation as provided for in this paragraph, (c), the building owner shall, within 90 days of such enforcement, provide the City with an additional bond or City securities in an amount not ess than that which was expended to cure the default.

The value of the bond or City securities if tendered prior to January 1, 1998, shall be at a rate of \$750 per required tree, \$100 per moveable chair and \$200 per 1,000 square feet of #urban plaza# for litter removal, as set forth in this Section.

Effective January 1, 1989, and at five year intervals thereafter, the City Planning Commission shall establish new rates for the mandatory tree planting, moveable seating and litter free maintenance of the #public plaza#.

37-78 Compliance

(a)

Building permits No foundation permit shall be issued by the Department of Buildings for any #development# or <u>#enlargement#</u> that includes a #public plaza#, nor shall any permit be issued by the Department of Buildings for any change to a #plaza#, #residential plaza# or #urban plaza# without certification by the Chairperson of the City Planning Commission of compliance with the provisions of Section 37-70 or Section 37-625, as applicable.

An application for such certification shall be filed with the Chairperson showing the plan of the #zoning lot#; a site plan indicating the area and dimensions of the proposed #public plaza# and the location of the proposed #development# or #enlargement# and all existing #buildings# temporarily or permanently occupying the #zoning lot#; computations of proposed #floor area#, including bonus #floor area#; and a detailed plan or plans prepared by a registered landscape architect, including but not limited to a furnishing plan, a planting plan, a signage plan, a lighting/ photometric plan and sections and elevations, as necessary to demonstrate compliance with the provisions of Section 37-70 or Section 37-625, as applicable.

All plans for #public plazas# or other #publicly accessible open areas# that are the subject of a certification pursuant to Section 37-625 shall be filed and duly recorded in the Borough Office of the City Register of the City of New York, indexed against the property in the form of a legal instrument, in a form satisfactory to the Chairperson, providing notice of the certification of the #public plaza#, pursuant to this Section. Such filing and recording of such instrument shall be a precondition to certification. The recording information shall be included on the certificate of occupancy for any #building#, or portion thereof, on the #zoning lot# issued after the recording date. No temporary or final certificate of occupancy shall be issued for any bonus #floor area# generated by a #public plaza# unless and until the #public plaza# has been substantially completed in accordance with the approved plans, as verified by the Department of City Planning and certified to the Department of Buildings.

Notwithstanding any of the provisions of Section 11-33 (Building Permits for Minor or Major Development or Other Construction Issued Before Effective Date of Amendment), any #residential plaza# or #urban plaza# for which a certification was granted pursuant to Article II, Chapter 3, or Article III, Chapter 7, between June 4, 2005 and June 4, 2007, and any #public plaza# for which a certification was granted prior to (effective date of amendment) may be #developed# in accordance with the regulations in effect on the date of such certification.

<u>#publicly accessible open area</u> has been inspected by such registered architect, landscape architect or professional engineer and that the #public plaza# such open area is in full compliance with the regulations under which the #public plaza# it was approved as well as the approved plans pertaining to such #publie plaza# open area and, if applicable, the requirements of any other authorization or certification pursuant to this Chapter, or non-compliance with such regulations and plans;

an inventory list of amenities required under the regulations under which the #public plaza# #publicly accessible open area# was approved and the approved plans pertaining to such #public open area and, if applicable, the requirements of any other authorization or certification pursuant to Section 37-70, together with an identification of any amenity on such inventory list for which inspection did not show compliance, including whether such amenities are in working order, and a description of the non-compliance;

(3)

(c)

(4)photographs documenting the condition of the *#public plaza# #publicly accessible* open area# at the time of inspection, sufficient to indicate the presence or absence, either full or partial, of the amenities on the inventory list of amenities.

The report submitted to the Director of the Department of City Planning shall be accompanied by documentation demonstrating that such report has also been provided to the affected Community Board.

Compliance reporting pursuant to this paragraph, (b), shall be a condition of all certifications granted pursuant to Section 37-70.

Compliance reports at time of application **Lin a**Any application for a new certification or authorization for <u>involving an existing</u> #public plaze#, <u>#publicly accessible open area</u># where s юh #public plaza# was the subject of a previously granted certification or authorization granted pursuant to Section 37-70, the applicant shall provide include a compliance report in the format required under paragraph (b) of this Section, based upon an inspection of the #public plaza# #publicly accessible open area# by a registered architect, landscape architect or professional engineer conducted no more than 45 days prior to the filing

of such application.

The following conditions may constitute grounds to disapprove the application for certification or authorization:

- such report shows non-compliance with the regulations under which the **#public** plaza# #publicly accessible open area# (1)was approved, conditions or restrictions of a previously granted certification or authorization, or with the approved plans pertaining to such #public plaza# #publicly accessible open area#; or
- the **#public plaza# #publicly accessible** <u>open area#</u> has been the subject of one or more enforcement proceedings for which (2)there have been final adjudications of a violation with respect to any of the foregoing.

In the case of a certification, the Chairperson, or in the case of an authorization, the Commission, may, in lieu of disapproval, accept a compliance plan for the *#public plaza# <u>#publicly accessible open area#</u>,* which plan shall set forth the means by which future compliance will be ensured.

Failure to comply

(d)

Failure to comply with a condition or restriction in an authorization or certification granted pursuant to Section 37-70 or with approved plans related thereto, or failure to submit a required compliance report shall constitute a violation of this Resolution and may constitute the basis for denial or revocation of a building permit or certificate of occupancy, or for a revocation or such authorization or certification, and for all other applicable remedies.

37-77

Maintenance (a)

- The building owner shall be responsible for the maintenance of the #public plaza# including, but obstructions pursuant to Section 37-726, litter control, management of pigeons and rodents, maintenance of required lighting levels, and the care and replacement of furnishings and vegetation within the #zoning lot# and in the #street# 11- area adi cent to the #zoning lot#.
- Kiosks and open air cafes #developed# in accordance with the provisions of Section 37-73 shall be located within areas designated on building plans as available for occupancy by such #uses# and k or open air cafe outside no eneroachment by a kies an area so designated shall be permitted.
- (e)

(b)

Performance bond

Trior to obtaining any certificate of occupancy from the Department of Buildings, the building owner ost with the Comptroller of the City of New shall i York, a performance bond, City securities or fixed securities, at the Comptroller's discretion, meome ire the mandatory tree planting, moveable

(b)

Periodic compliance reporting No later than June 30 of the year, beginning in the third calendar year following the calendar year in which certification was made and at three year intervals thereafter, the Director of the Department of City Planning and the affected Community Board shall be provided with a report regarding compliance of the *#public plaza# #publicly* <u>accessible open area#</u> with the regulations of Section 37-70 or Section 37-625, as applicable, as of a date of inspection which shall be no earlier than May 15 of the year in which the report is filed. Such report shall be provided by a registered architect, landscape architect or professional engineer, in a format acceptable to the Director and shall include, without limitation:

- (1)a copy of the original #public plaza# or design change certification letter, and if applicable, any approval letter pertaining to any other authorization or certification pursuant to this Chapter;
- (2)a statement that the *#public plaza#*

The Subcommittee on Landmarks, Public Siting and Maritime Uses will hold a public hearing on the following matter in the Council Committee Room, City Hall, New York City, New York 10007, commencing at 11:00 A.M. on Tuesday, June 2, 2009:

GRACE ASPHALT PLANT

QUEENS CB-7

C 090366 PCQ

Application submitted by the Department of Transportation and the Department of Citywide Administrative Services, pursuant to Section 197-c of the New York City Charter for the site selection and acquisition of property located at 130-31 Northern Boulevard (Block 1791, Lots 52 and 68), for use as an asphalt plant.

The Subcommittee on Planning, Dispositions and Concessions will hold a public hearing on the following matters in the Council Committee Room, City Hall, New York City, New York 10007, commencing at 1:00 P.M. on Tuesday, June 2, 2009:

NORTH ZEREGA INDUSTRIAL SITE Application submitted by the Department of Citywide Administrative Services (DCAS)

New York City Charter, for the disposition of one (1) cityowned property located on Block 3838, p/o Lot 60, pursuant to zoning

Proposals subject to Council review and action pursuant to the Urban Development Action Area Act, Article 16 of the New York General Municipal Law, at the request of the Department of Housing Preservation and Development ("HPD"), which requests that the Council:

- 1. Find that the present status of the listed areas tends to impair or arrest the sound growth and development of the municipality and that the proposed Urban Development Action Area Project is consistent with the policy and purposes of Section 691 of the General Municipal Law;
- 2. Waive the area designation requirements of Section 693 of the General Municipal Law pursuant to said Section:
- Waive the requirements of Sections 197-c and 197-d 3. of the New York City Charter pursuant to Section 694 of the General Municipal Law;
- Approve the projects as Urban Development Action 4. Area Projects pursuant to Section 694 of the General Municipal Law; and
- 5. Approve an exemption of the project from real property taxes pursuant to Section 577 of the Private Housing Finance Law for Non-ULURP No. 20095594 HAM.

		COM	MUNITY			
<u>NO.</u>	ADDRESS	BLOCK/ LOT	BORO	PROGRAM	BOARD	Ō
20095572 HAM	63 Thompson Street	489/35	Manhattan	Substantial Rehabilitation	02	
20095594 HAM	152 East 116th Street	1643/51	Manhattan	Tenant Interim Lease	11	

🖝 m27-j2

CITY PLANNING COMMISSION

PUBLIC HEARINGS

NOTICE IS HEREBY GIVEN THAT RESOLUTIONS have been adopted by the City Planning Commission scheduling public hearings on the following matters to be held at Spector Hall, 22 Reade Street New York, New York, on Wednesday, June 3, 2009, commencing at 10:00 A.M.

BOROUGH OF MANHATTAN No. 1 NYPD STABLES

C 080012 PCM CD 4 IN THE MATTER OF an application submitted by the Police Department and the Department of Citywide Administrative Services, pursuant to Section 197-c of the New York City Charter for the site selection and acquisition of property located at 770 Eleventh Avenue (Block 1082, p/o Lot 1) for use as a police mounted unit facility and stables.

No. 2 4-8 EAST 94TH STREET

C 090003 ZSM **CD 8 IN THE MATTER OF** an application submitted by the RJM /EM 4 East 94th Street, LLC pursuant to Sections 197-c and 201 of the New York City Charter for the grant of a special permit pursuant to Section 74-711 of the Zoning Resolution to modify the requirements of Sections 23-691 (*Limited Height Districts*) 23-633 (h) and 23-633(d) (Streat wall location and Districts), 23-633 (b) and 23-633(d) (Street wall location and height and setback regulations), and 23-663 (Required rear setbacks for tall buildings in other districts) to allow the renovation of two buildings located at 4 and 6-8 East 94th Street (Block 1505, Lot 66) in an R8B/LH1A and R10 Districts, within the Special Park Improvement District (PI). Plans for this proposal are on file with the City Planning Commission and may be seen in Room 3N, 22 Reade Street, New York, N.Y. 10007.

No. 3 150 CHARLES STREET PUBLIC GARAGE

CD 2 CD 2 C 090036 ZSM IN THE MATTER OF an application submitted by 150 Charles Street Holdings, LLC pursuant to Sections 197-c and 201 of the New York City Charter for the grant of a special permit pursuant to Sections 13-562 and 74-52 of the Zoning Resolution to allow an attended public parking garage with a maximum capacity of 110 spaces on portions of the grant d maximum capacity of 110 spaces on portions of the ground floor and cellar of a residential development on property located at 303 West 10th Street (Block 636, Lot 70), in a C1-7 District

Plans for this proposal are on file with the City Planning New York, N.Y. 10007.

the applicable district #bulk# regulations as set forth in this Chapter and any #residential development#, #enlargement#, #extension# or conversion shall also comply with the requirements of Article II, Chapter 8 (Quality Housing Program). In R5D Districts, certain requirements of Article II, Chapter 8, shall apply as set forth in Section 28-01 (Applicability of this Chapter).

* * *

In the Borough of Brooklyn

Ocean Parkwav Area The area bounded by Church Avenue, Stratford Road, Beverley Road, Ocean Avenue, Fe and Coney Island Avenue.

Midwood Area

The area bounded by Avenue M, Ocean Avenue, Quentin Road, and a line midway between East <u>Joth Street and Concy Island Avenue.</u> <u>The area</u> <u>bounded by Avenue M, Concy Island Avenue,</u> <u>Avenue P, Ocean Avenue, Quentin Road, and a line</u> <u>midway between East 10th Street and Concy Island</u> Avenue.

* 23-144

In designated areas where the Inclusionary Housing Program is applicable. In #Inclusionary Housing designated areas#, as listed in the following table, the maximum permitted #floor area ratios# shall be as set forth in Section 23-942 (In Inclusionary Housing designated areas). The locations of such districts are specified in Section 23-922 (Inclusionary Housing designated areas).

Community District	Zoning District
Community District 1, Community District 2, Community District 3, Community District 7, <u>Community District 14,</u> Community District 3, Community District 6, Community District 7, Community District 2,	Brooklyn R6 R6A R6B R7A Brooklyn R7A Brooklyn R7D Brooklyn R8A <u>Brooklyn R7A</u> Manhattan R7A R8A R9A Manhattan R10 Manhattan R9A Queens R7X

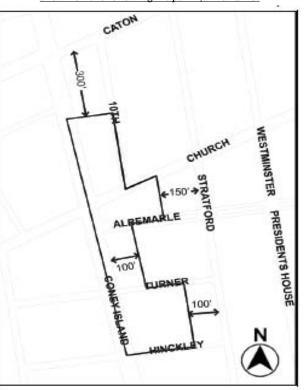
* * * 23-922

*

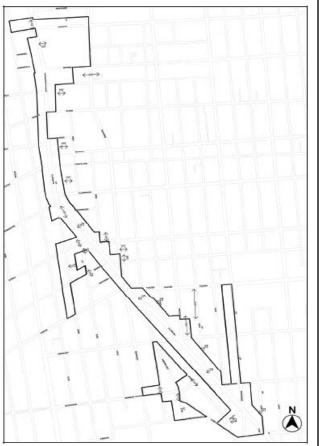
(x)

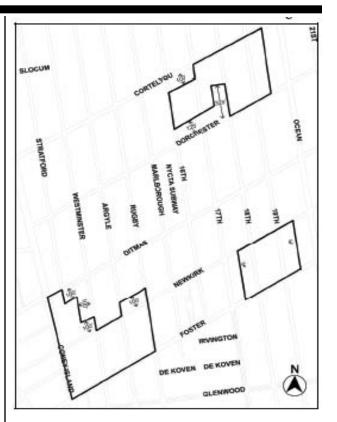
Inclusionary housing designated areas The Inclusionary Housing Program shall apply in the following areas:

In Community District 14, in the Borough of Brooklyn, in the R7A Districts within the areas shown on the following Maps X1, X2 and X3:



Map X1. Portion of Community District 14, Brooklyn





Map X3. Portion of Community District 14, Brooklyn

No. 5 C 090336 ZMK

CD 14 IN THE MATTER OF an application submitted by the Department of City Planning pursuant to Sections 197-c and 201 of the New York City Charter for an amendment of the Zoning Map, Section Nos. 16d, 17b, 22c, & 23a:

1.

2.

c.

d.

e.

- eliminating from within an existing R3-1 District a C1-3 District bounded by a line 150 feet northerly of Church Avenue, a line midway between East 16th Street- Buckingham Road and East 17th Street, Church Avenue, and East 16th Street-Buckingham Road;
- eliminating from within an existing R6 District a C1-3 District bounded by:
 - Parkside Avenue, a line 150 feet easterly a. of Flatbush Avenue, a line midway between Parkside Avenue and Clarkson Avenue, and a line 100 feet easterly of Flatbush Avenue;
 - a line 150 feet northerly of Church b. Avenue, a line 100 feet westerly Rugby Road, Church Avenue, and East 10th Street;
 - Cortelyou Road, Flatbush Avenue, Cortelyou Road, a line 100 feet easterly of Flatbush Avenue, Clarendon Road, a line 190 feet westerly of East 23rd Street, a line midway between Clarendon Road and Vanderveer Place, a line 250 feet westerly of East 23rd Street, a line 100 feet northeasterly of Flatbush Avenue, East 23rd Street, Ditmas Avenue, Bedford Avenue, Newkirk Avenue, a line 100 feet southwesterly of Flatbush Avenue, East 22nd Street, a line 150 feet southerly of Dorchester Road, and a line midway between East 21st Street and East 22nd Street:
 - a line 150 feet northerly of Cortelyou Road, East 17th Street, a line 150 feet southerly of Cortelyou Road, Stratford Road, Cortelyou Road, and a line midway between Rugby Road and Marlborough Road:
 - a line 120 feet northerly of Newkirk Avenue, East 16th Street, Newkirk Avenue, East 17th Street, a line 150 feet southerly of Newkirk Avenue, East 16th Street, a line 100 feet northerly of Foster Avenue, East 18th Street, Foster Avenue, Westchester Road, a line 100 feet northerly of Foster Avenue, Marlborough Road, a line 120 feet southerly of Newkirk Avenue, and Rugby Road; and
 - f.

a.

3.

Foster Avenue, Nostrand Avenue, Glenwood Road, and a line midway between East 29th Street and Nostrand Avenue;

BOROUGH OF BROOKLYN Nos. 4 & 5 FLATBUSH REZONING

N 090335 ZRK

CD 14 IN THE MATTER OF an application submitted by the Department of City Planning pursuant to Section 201 of the New York City Charter, for an amendment of the Zoning Resolution of the City of New York, relating to Article II, Chapter 3 (Bulk regulations for Residential Buildings in Residence Districts), Section 23-90, inclusive, relating to the application of the Inclusionary Housing Program to proposed PZA divisity in the Borney of Brachlym Computing R7A districts, in the Borough of Brooklyn, Community District 14.

Matter in underline is new, to be added; Matter in strikeout is old, to be deleted; Matter within # # is defined in Section 12-10; indicates where unchanged text appears in the Zoning Resolution

Article II: Residence District Regulations Chapter 3 Bulk Regulations for Residential Buildings in Residence Districts

23-011

Quality Housing Program
 (a) In R6A, R6B, R7A, R7B, R7D, R7X, R8A, R8B, R8X, R9A, R9X,R10A or R10X Districts, any #development# or #enlargement# shall comply with

Map X2. Portion of Community District 14, Brooklyn

- eliminating from within an existing R7-1 District a C1-3 District bounded by:
 - Parkside Avenue, a line 100 feet easterly of Flatbush Avenue, a line midway between Parkside Avenue and Clarkson Avenue, a line 150 feet easterly of Flatbush Avenue, a line midway between Martense Street and Church Avenue, Flatbush Avenue, a line 150 feet northerly of Church Avenue, a line 100 feet westerly of Flatbush Avenue, a line perpendicular to the northerly street line of Caton Avenue, distant 140 feet westerly (as measured along the street line) from the point of intersection of the northerly street line of Caton Avenue and the westerly street line of Flatbush Avenue, a line 150 feet northerly of Caton Avenue, a line 140 feet westerly of Flatbush Avenue, a line perpendicular to the westerly street line of Flatbush Avenue, distant 200 feet northerly (as measured along the street line) from the point of intersection of the westerly street line of Flatbush Avenue and the northerly street line of Caton Avenue, and a line 100 feet westerly of Flatbush Avenue;

b.

a line 150 feet northerly of Church Avenue, East 21st Street, a line 150 feet southerly of Church Avenue, and the

southerly prolongation of a line midway between East 16th Street- Buckingham Road and East 17th Street; and

- a line midway between Beverley Road and Cortelyou Road, a line midway c. between Flatbush Avenue and East 21st Street, a line 150 feet southerly of Cortelyou Road, and East 21st Street;
- eliminating from within an existing R5 District a C2-3 District bounded by Foster Avenue, a line 100 4. feet easterly of Coney Island Avenue, Glenwood Avenue, a line midway between Westminster Road and Coney Island Avenue, Avenue H, and Coney Island Avenue:
- 5. eliminating from within an existing R6 District a C2-3 District bounded by:
 - a line perpendicular to the easterly street line of Coney Island Avenue distant 300 a. feet southerly (as measured along the street line) from the point of intersection of the easterly street line of Coney Island Avenue and the southerly street line of Caton Avenue, East 10th Street, Church Avenue, and Carony Island Avenue; Avenue, and Coney Island Avenue;
 - b. Albemarle Road, a line 150 feet easterly of Coney Island Avenue, a line 150 feet northerly of Cortelyou Ávenue, Stratford Road, Dorchester Road, and Coney Island Avenue;
 - Ditmas Avenue, a line 150 feet easterly of c. Coney Island Avenue, Newkirk Avenue, and Čoney Island Avenue; and
 - Newkirk Avenue, Flatbush Avenue, d. Foster Avenue, East 26th Street, a line 250 feet southerly of Foster Avenue, Rogers Avenue, a line 500 feet southerly of Foster Avenue, a line midway between Rogers Avenue and East 28th Street, Farragut Road, East 28th Street, a line 100 feet northeasterly of Flatbush Avenue, East 29th Street, a line 150 feet northerly of Glenwood Road, a line midway between East 29th Street and Nostrand Avenue, Glenwood Road, a line perpendicular to the southwesterly street line of Flatbush Avenue distant 400 feet northwesterly (as measured along the street line) from the point of intersection of the southwesterly street line of Flatbush Avenue and the northwesterly street line of Hillel Place, a line 100 feet southwesterly of Flatbush Avenue, Farragut Road, East 26th Street, a line 100 feet southwesterly of Flatbush Avenue, Bedford Avenue, Foster Avenue, and a line 100 feet southwesterly of Flatbush Avenue;
- changing from an R6 District to an R1-2 District 6. property bounded by:
 - Church Avenue, a line 100 feet westerly of Stratford Road, Turner Place, and a a. line 100 feet easterly of Coney Island Avenue, Albemarle Road, and a line 150 feet westerly of Stratford Road;
 - Hinckley Place, a line 100 feet westerly of Stratford Road, Beverley Road, a line 100 feet easterly of Coney Island Avenue; and b.
 - a line 120 feet northerly of Newkirk c. Avenue, a line midway between East 19th Street and Ocean Avenue, Newkirk Avenue, and East 17th Street;
 - changing from an R7-1 District to an R1-2 District property bounded by:

7.

- a line 150 feet southerly of Church a. Avenue, the northwesterly burden y line of the MTA New York City Transit right-of-way, and the southerly prolongation of a line midway between East 16th Street-Buckingham Road and East 17th Street;
- b. Dorchester Road, a line midway between Ocean Avenue and East 21st Street, Ditmas Avenue, and Ocean Avenue; and
- a line 120 feet northerly of Newkirk Avenue, Ocean Avenue, Newkirk Avenue, c. and a line midway between East 19th Street and Ocean Avenue;
- changing from an R3-1 District to an R3X District 8. property bounded by Caton Avenue, a line midway between East 16th Street- Buckingham Road and East 17th Street, Church Avenue, and a line 100 feet westerly of Rugby Road;

- Beverley Road, Stratford Road, a line 150 a. feet northerly of Cortelyou Road, a line midway between East 19th Street and Ocean Avenue, Cortelyou Road, East 17th Street, a line 75 feet northerly of Cortelyou Road, East 16th Street, a line 100 feet northerly of Cortelyou Road, a line midway between Rugby Road and Marlborough Road, Cortelyou Road, a line perpendicular to the northerly street line of Cortelyou Road distant 100 feet westerly (as measured along the street westerly (as measured along the street line) from the point of intersection of the westerly street line of Westminster Road and the northerly street line of Cortelyou Road, a line 100 feet northerly of Cortelyou Road, Stratford Road, a line perpendicular to the westerly street line of Stratford Road distant 50 feet northerly of Stratford Road distant 50 feet northerly (as measured along the street line) from the point of intersection of the northerly street line of Cortelyou Road and the westerly street line of Stratford Road, and a line 100 feet easterly of Coney Island Avenue;
- a line perpendicular to the westerly street line of Stratford Road distant 225 b. feet southerly (as measured along the street line) from the point of intersection of the westerly street line of Stratford Road and the southerly street line of Dorchester Road, Stratford Road, Ditmas Avenue, a line midway between Coney Island Avenue and Westminster Road, a line 100 feet southerly of Ditmas Avenue, a line 100 feet easterly of Coney Island Avenue, Ditmas Avenue, and Coney Island Avenue; and
- a line 100 feet southwesterly of Flatbush Avenue, a line midway between East c. 26th Street and Bedford Avenue, Farragut Road, and Bedford Avenue;
- changing from an R7-1 District to an R3X District 11. property bounded by Beverley Road, East 16th Street, a line 100 feet southerly of Beverley Road, and the westerly boundary line of the MTA New York City Transit right-of-way;
- changing from an R3-2 District to an R4A District 12. property bounded by:
 - Farragut Road, Bedford Avenue, a line a. 300 feet southerly of Farragut Road, and a line midway between East 24th Street and Bedford Avenue; and
 - a line 300 feet northerly of Glenwood Road, Bedford Avenue, a line 100 feet northerly of Glenwood Road, and a line midway between East 24th Street and b. Bedford Avenue;
- 13. changing from an R4 District to an R4A District property bounded by:
 - Glenwood Road, Bedford Avenue, Campus a. Road, and East 23rd Street; and
 - Avenue H, East 19th Street, the southerly b. boundary line of the Long Island Rail Road right-of-way (Bay Ridge Division), and East 17th Street;
- changing from an R6 District to an R4A District property bounded by: 14.
 - a line 100 feet southerly of Cortelyou Road, Westminster Road, a line 200 feet a. southerly of Cortelyou Road, Stratford Road, a line 150 feet northerly of Dorchester Road, Rugby Road, a line 100 For the set of the set point of intersection of the westerly street line of Marlborough Road and the northerly street line of Dorchester Road, Marlborough Road, a line perpendicular to the easterly street line of Marlborough Road distant 200 feet southerly (as measured along the street line) from the point of intersection of the easterly street line of Marlborough Road and the southerly street line of Cortelyou Road, a line midway between Marlborough Road and East 16th Street, a line

perpendicular to the westerly street line of East 16th Street distant 200 feet northerly (as measured along the street line) from the point of intersection of the westerly street line of East 16th Street and the northerly street line of Dorchester Road, East 16th Street, a line 125 feet northerly of Dorchester Road, a line midway between East 17th Street and East 18th Street, a line perpendicular to the westerly street line of East 18th Street distant 325 feet northerly (as measured along the street line) from the point of intersection of the westerly street line of East 18th Street and the northerly street line of Dorchester Road, Dorchester Road, and a line 80 feet westerly of Stratford Road;

property bounded by a line 300 feet southerly of Farragut Road, Bedford Avenue, a line 300 feet northerly of Glenwood Road, and a line midway between East 24th Street and Bedford Avenue;

- 16. changing from a R5 District to an R5B District Avenue H, East 17th Street, the southerly of Avenue H, East 17th Street, the southerly boundary line of the Long Island Rail Road right-of-way (Bay Ridge Division), and a line midway between Coney Island Avenue and East 12th Street. Street;
 - changing from a R6 District to an R5B District property bounded by:

17.

18.

21.

- a line 100 feet southerly of Cortelyou Road, a line midway between Bedford Avenue and East 23rd Street, a line 100 a. feet northerly of Clarendon Road, and a line 100 feet easterly of Flatbush Avenue;
- a line 100 feet southerly of Clarendon Road, a line midway between East 23rd b. Street and Bedford Avenue, a line 125 feet northerly of Avenue D, and a line 100 feet northeasterly of Flatbush Avenue;
- a line 100 feet southerly of Ditmas Avenue, a line 100 feet southwesterly of c. Flatbush Avenue, Foster Avenue, East 22nd Street, Newkirk Avenue, East 23rd Street, a line 100 feet northerly of Newkirk Avenue, and a line midway between East 22nd Street and East 23rd Street;
- a line 100 feet northerly of Newkirk Avenue, Argyle Road, Newkirk Avenue, d. and Westminster Road;
- Foster Avenue, a line midway between e. East 29th Street and Nostrand Avenue, Glenwood Road, East 29th Street, a line 100 feet northeasterly of Flatbush Avenue, a line midway between Rogers Avenue and East 28th Street, a line 500 feet southerly of Foster Avenue, Rogers Avenue, a line perpendicular to the westerly street line of Rogers Avenue distant 300 feet northerly (as measured along the street line) of the point of intersection of the westerly street line of Rogers Avenue and the northeasterly street line of Flatbush Avenue, and a line 100 feet northeasterly of Flatbush Avenue:
- a line 250 feet southerly of Farragut Road, a line midway between Bedford f. Avenue and East 26th Street, a line 350 feet northerly of Glenwood Road, and Bedford Avenue; and
- a line 100 feet southwesterly of Flatbush Avenue, a line 60 feet northwesterly of Hillel Place, Campus Road, Amersfort Place, a line 150 feet northwesterly of Glenwood Road, Kenilworth Place, g. Farragut Road, East 26th Street, a line 100 feet northerly of Farragut Road, and a line midway between Bedford Avenue and East 26th Street;
- changing from an R7-1 District to an R5B District property bounded by Kenmare Terrace and its easterly centerline prolongation, a line 100 feet westerly of Flatbush Avenue, a line 100 feet southerly of Albemarle Terrace, and East 21st Street;
- changing from an R5 District to an R5D District property bounded by Avenue H, East 17th Street, a line 100 feet southerly of Avenue H, and line 19. midway between Coney Island Avenue and East 12th Street;
- 20. changing from an R5 District to an R6A District property bounded by Foster Avenue, a line 100 feet easterly of Coney Island Avenue, Glenwood Road, a line midway between Coney Island Avenue and Westminster Road, Avenue H, and Coney Island Avenue:
 - changing from an R6 District to an R6A District property bounded by:
 - Caton Avenue, a line midway between Argyle Road and Rugby Road, Church a. Avenue, a line 100 feet easterly of East 10th Street, a line 100 feet northerly of Church Avenue, and Stratford Road;
 - b.

- 9. changing from an R3-2 District to an R3X District property bounded by:
 - Beverley Road, a line midway between Marlborough Road and East 16th Street, a line 100 feet southerly of Beverley Road, a line midway between East 19th Street and Ocean Avenue, a line 150 feet northerly of Cortelyou Road, and Stratford Road;
 - b. Dorchester Road, the centerline of the MTA New York Ćity Transit right-of-way, a line 120 feet northerly of Newkirk Avenue, Rugby Road, a line 100 feet northerly of Newkirk Avenue, a line 100 feet westerly of Westminster Road, a line100 feet southerly of Ditmas Avenue, a line midway between Coney Island Avenue and Westminster Road, Ditmas Avenue, and Stratford Road; and
 - Foster Avenue, Bedford Avenue, Farragut c. Road, a line midway between East 24th Street and Bedford Avenue, a line 100 feet northerly of Glenwood Road, Bedford Avenue, East 23rd Street, Campus Road, Avenue H, a line midway between Ocean Avenue and East 21st Street, Farragut Road, and East 21st Street;
- changing from an R6 District to an R3X District 10. property bounded by:

a line 100 feet northerly of Farragut Road, East 26th Street, a line 100 feet b. northerly of Glenwood Road, Bedford Avenue, a line 350 feet northerly of Glenwood Road, a line midway between Bedford Avenue and East 26th Street, a line 250 feet southerly of Farragut Road, Bedford Avenue, Farragut Road, and a line midway between Bedford Avenue and East 26th Street: and

- c. Glenwood Road, East 26th Street, a line 100 feet southerly of Glenwood Road, a line midway between East 26th Street and East 27th Street, Campus Road, and Bedford Avenue;
- 15.changing from an R3-2 District to an R5B District

Hinckley Place, a line 100 feet easterly of Coney Island Avenue, a line perpendicular to the westerly street line of Stratford Road distant 50 feet northerly (as measured along the street line) of the point of intersection of the westerly street line of Stratford Road and the northerly street line of Cortelyou Road, Stratford Road, a line 100 feet northerly of Cortelyou Road, a line perpendicular to the northerly street line of Cortelyou Road distant 100 feet westerly (as measured along the street line) from the point of intersection of the westerly street line of Westminster Road and the northerly street line of Cortelyou Road, Cortelyou Road, a line midway between Rugby Road and Marlborough Road, a line 100 feet northerly of Cortelyou Road, East 16th Street, a line 75 feet northerly of Cortelyou Road, East 17th Street, a line 100 feet southerly of Cortelyou Road, East 16th Street, a line perpendicular to the westerly street line of East 16th Street distant 200 feet northerly (as measured along the street line) from the point of intersection of the westerly street line of East 16th Street and the northerly street line of Dorchester Road, a line midway between East 16th street and Marlborough Road, a line perpendicular to the southerly street line of Cortelyou Road distant 200 feet southerly (as measured along the street line) from the point of intersection of the southerly street line of Cortelyou Road and the

easterly street line of Marlborough Road, Marlborough Road, a line perpendicular to the westerly street line of Marlborough Road distant 200 feet northerly (as measured along the street line) from the point of intersection of the westerly street line of Marlborough Road and the northerly street line of Dorchester Road, a line midway between Rugby Road and Marlborough Road, a line 100 feet southerly of Cortelyou Road, Rugby Road, a line 150 feet northerly of Dorchester Road, Stratford Road, a line 200 feet southerly of Cortelyou Road, Westminster Road, a line 100 feet southerly of Cortelyou Road, a line 80 feet westerly of Stratford Road, Dorchester Road, Stratford Road, a line perpendicular to the westerly street line of Stratford Road distant 225 feet southerly (as measured along the street line) from the point of intersection of the westerly street line of Stratford Road and the southerly street line of Dorchester Road, and Coney Island Avenue;

- Cortelyou Road, Bedford Avenue, a line c. 100 feet northerly of Newkirk Avenue, a 100 feet westerly of Bedford Avenue, Avenue D, East 23rd Street, a line 125 feet northerly of Avenue D, a line midway between Bedford Avenue and East 23rd Street, a line 100 feet southerly of Clarendon Road, a line 100 feet northeasterly and easterly of Flatbush Avenue, a line 100 feet northerly of Clarendon Road, a line midway between Bedford Avenue and East 23rd Street, a line 100 feet southerly of Cortelyou Road, and a line 100 feet easterly of Flatbush Avenue;
- a line 150 feet southerly of Dorchester d. Road, a line 100 feet southwesterly of Flatbush Avenue, a line 100 feet northerly of Ditmas Avenue, and a line midway between East 22nd Street and East 21st Street;
- a line 120 feet northerly of Newkirk Avenue, East 17th Street, Newkirk e. Avenue, a line midway between East 17th Street and East 18th Street, Foster Avenue, and Rugby Road; and
- Glenwood Road, East 32nd Street, Avenue H, East 31st Street, a line 100 f. feet northeasterly of Flatbush Avenue, and a line midway between East 31st Street and Nostrand Avenue;
- changing from an R7-1 District to an R6A District property bounded by a line 100 feet northerly of 22. Regent Place, a line 100 feet westerly of Flatbush Avenue, Beverley Road, a line midway between Flatbush Avenue and East 21st Street, Dorchester Road, East 21st Street, a line perpendicular to the easterly street line of Ocean Avenue distant 100 feet southerly (as measured along the street line) from the point of intersection of the easterly street line of Ocean Avenue and the southerly street line of Cortelyou Road, Ocean Avenue, Cortelyou Road, a line midway between Ocean Avenue and East 21st Street, a line 200 feet southerly of Beverley Road, and East 21st Street;
- changing from a C4-2 District to an R6A District property bounded by: 23.
 - Albemarle Road, Bedford Avenue, Tilden Avenue, and a line 100 feet westerly of a. Bedford Avenue; and
 - b. a line 75 feet southerly of Beverley Road, Bedford Avenue, Cortelyou Road, and a line 100 feet easterly of Flatbush Avenue;
- changing from an R6 District to an R6B District 24.property bounded by Caton Avenue, Stratford Road, a line 100 feet northerly of Church Avenue, a line 100 feet easterly of East 10th Street, Church Avenue, East 10th Street, a line perpendicular to the easterly street line of Coney Island Avenue distant 300 feet southerly (as measured along the street line) from the point of intersection of the easterly street line of Coney Island Avenue and the southerly street line of Caton Avenue, and Coney Island Avenue:
- changing from an R7-1 District to an R6B District 25.property bounded by:
 - Woodruff Avenue, a line perpendicular to the southerly street line of Woodruff Avenue distant 225 feet easterly (as a.

easterly of Flatbush Avenue, Caton Avenue, a line 100 feet easterly of Flatbush Avenue; and

- a line midway between Caton Avenue and Linden Boulevard, a line 350 feet d. westerly of Caton Avenue, Linden Boulevard, a line 425 feet westerly of Bedford Avenue, Martense Street, a line 250 feet westerly of Bedford Avenue, a line midway between Martense Street and Church Avenue, a line 475 feet westerly of Bedford Avenue, Martense Street, and a line 100 feet easterly of Flatbush Avenue;
- changing from a C4-2 District to an R6B District property bounded by Duryea Place, East 22nd 26.Street, Beverley Road, Bedford Avenue, a line 75 feet southerly of Beverley Road, a line 100 feet easterly of Flatbush Avenue;
- changing from an R3-2 District to an R7A District property bounded by: 27.
 - a line 100 feet southerly of Ditmas Avenue, a line 100 feet westerly of a. Westminster Road, a line 100 feet northerly of Newkirk Avenue, and a line 150 feet easterly of Coney Island Avenue;
 - Foster Avenue, East 21st Street, Farragut b. Road, and a line midway between Ocean Avenue and East 21st Street;
- 28.changing from an R4 District to an R7A District property bounded by Avenue H, a line midway between East 19th Street and Ocean Avenue; the southerly boundary line of the Long Island Rail Road right-of-way (Bay Ridge Division), and East 19th Street;
- changing from an R6 District to an R7A District property bounded by: 29.
 - a line perpendicular to the easterly street line of Coney Island Avenue distant 300 a. feet southerly (as measured along the street line) from the point of intersection of the easterly street line of Coney Island Avenue and the southerly street line of Caton Avenue, East 10th Street, Church Avenue, a line 150 feet westerly of Stratford Road, Albemarle Road, a line 100 feet easterly of Coney Island Avenue, Turner Place, a line 100 feet westerly of Stratford Road, Hinckley Place, and Coney Island Avenue;
 - Cortelyou Road, Flatbush Avenue, b. Cortelyou Road, a line 100 feet easterly and northeasterly of Flatbush Avenue, a line 125 feet northerly of Avenue D, East 23rd Street, Avenue D, a line 100 feet westerly of Bedford Avenue, a line 100 feet northerly of Newkirk Avenue, Bedford Avenue, Flatbush Avenue, Foster Avenue, a line 100 feet northeasterly of Flatbush Avenue, a line perpendicular to the westerly street line of Rogers Avenue distant 300 feet northerly (as measured along the street line) from the point of intersection of the westerly street line of Rogers Avenue and the northeasterly street line of Flatbush Avenue, Rogers Avenue, a line 500 feet southerly of Foster Avenue, a line midway between Rogers Avenue and East 28th Street, a line 100 feet northeasterly of Flatbush Avenue, East 29th Street, a line perpendicular to the southwesterly street line of Flatbush Avenue distant 400 feet northwesterly (as measured along the street line) from the point of intersection of the southwesterly street line of Flatbush Avenue and the northwesterly street line of Hillel Place, a line midway between Flatbush Avenue and Kenilworth Place, Farragut Road, a line 100 feet southwesterly of Flatbush Avenue, Bedford Avenue, Foster Avenue, a line 100 feet southwesterly of Flatbush Avenue, a line 100 feet southerly of Ditmas Avenue, a line midway between East 22nd Street and East 23rd Street, a line 100 feet northerly of Newkirk Avenue, East 23rd Street, Newkirk Avenue, East 22nd Street, Foster Avenue, a line midway between East 22nd Street and East 21st Street, a line 100 feet northerly of Ditmas Avenue, a line 100 feet southwesterly of Flatbush Avenue, East 22nd Street, a line 150 feet southerly of Dorchester Road, a line midway between East 21st Street and East 22nd

Farragut Road, Kenilworth Place, a line 150 feet northwesterly of Glenwood Road, Amersfort Place, Campus Road, a line midway between East 27th Street and East 26th Street, a line 100 feet southerly of Glenwood Road, East 26th Street, Glenwood Road, Bedford Avenue, a line 100 feet northerly of Glenwood Road, and East 26th Street; and

f.

g.

30.

Foster Avenue, Nostrand Avenue, Glenwood Road, and a line midway between Nostrand Avenue and East 29th Street:

changing from an R7-1 District to an R7A District property bounded by Parkside Avenue, Flatbush Avenue, Clarkson Avenue, a line 100 feet easterly of Flatbush Avenue, Caton Avenue, a line 225 feet easterly of Flatbush Avenue, Lenox Road, a line 375 feet easterly of Flatbush Avenue, a line midway between Clarkson Avenue and Lenox Road, a line 250 feet easterly of Flatbush Avenue, Clarkson Avenue, Bedford Avenue, a line midway between Martense Street and Church Avenue, a line 250 feet westerly of Bedford Avenue, Martense Street, a line 425 feet westerly of Bedford Avenue, Linden Boulevard, a line 350 feet westerly of Caton Avenue, a line midway between Caton Avenue and Linden Boulevard, a line 100 feet easterly of Flatbush Avenue, Martense Street, a line 475 feet westerly of Bedford Avenue, a line midway between Martense Street and Church Avenue, Flatbush Avenue, a line 150 feet northerly of Church Avenue, East 21st Street, Church Avenue, Flatbush Avenue, a line 100 feet southerly of Church Avenue, a line 100 feet westerly of Flatbush Avenue, Kenmare Terrace and its easterly centerline prolongation, East 21st Street, a line 100 feet southerly of Albemarle Terrace, a line 100 feet westerly of Flatbush Avenue, a line 100 feet northerly of Regents Place, East 21st Street, a line 200 feet Southerly of Beverley Road, a line midway between Ocean Avenue and East 21st Street, Cortelyou Road, Ocean Avenue, a line perpendicular to the easterly street line of Ocean Avenue distant 100 feet southerly (as measured along the street line) from the point of intersection of the easterly street line of Ocean Avenue and the southerly street line of Cortelyou Road, East 21st Street, Dorchester Road, a line midway between East 21st Street and East 22nd Street, Foster Avenue, a line midway between Ocean Avenue and East 21st Street, Campus Road, Avenue H, a line midway between Ocean Avenue and East 19th Street, Newkirk Avenue, Ocean Avenue, Ditmas Avenue, a line midway between Ocean Avenue and East 21st Street, Dorchester Road, a line midway betweer East 19th Street and Ocean Avenue, a line 100 feet southerly of Beverley Road, East 16th Street, Beverley Road, the westerly boundary line of MTA New York City Transit right-of-way, a line 150 feet southerly of Church Avenue, a line perpendicular to the southerly street line of Church Avenue distant 80 feet easterly (as measured along the street line) from the point of intersection of the southerly street line of Church Avenue and the easterly street line of Buckingham Road, Church Avenue, a line midway between East 16th Street- Buckingham Road and East 17th Street, Caton Avenue, and Parade Place, and excluding the areas bounded by:

- a. Woodruff Avenue, Ocean Avenue, Crooke Avenue, the northwesterly boundary line of the MTA New York City Transit rightof-way, a line 100 feet southerly of Crooke Avenue, a line 100 feet easterly of St. Paul Place, Crooke Avenue, and St. Paul Place;
 - a line midway between Parkside Avenue and Woodruff Avenue, a line perpendicular to the northerly street line of Woodruff Avenue distant 95 feet westerly (as measured along the street line) from the point of intersection of the northerly street line of Woodruff Avenue and the westerly street line of Flatbush Avenue, Woodruff Avenue, East 21st Street, a line perpendicular to the westerly street line of East 21st Street distant 125 feet southerly (as measured along the street line) from the point of intersection of the westerly street line of East 21st Street and the southerly street line of Woodruff Avenue, and a line midway between East 21st Street and Ocean Avenue and its northerly prolongation;
- 31.

32.

b.

2251

changing from a C4-2 District to a C4-4A District property bounded by a line 150 feet northerly of Church Avenue, Flatbush Avenue, a line midway between Martense Street and Church Avenue, Bedford Avenue, Snyder Avenue, a line 200 feet westerly of Bedford Avenue, Albemarle Road, a line 100 feet easterly of Flatbush Avenue, Tilden Avenue, Flatbush Avenue, Duryea Place, a line 100 feet easterly of Flatbush Avenue, Cortelyou Road, Flatbush Avenue, Cortelyou Road, a line midway between East 21st Street and Flatbush Avenue, Beverley Road, a line 100 feet westerly of Flatbush Avenue, a line 100 feet southerly of Church Avenue, Flatbush Avenue, Church Avenue, and East 21st Street;

- measured along the street line) from the point of intersection of the southerly street line of Woodruff Avenue and the easterly street line of St. Paul Place, Crooke Avenue, the northwesterly boundary line of the MTA New York City Transit right-of-way, a line 100 feet southerly of Crooke Avenue, a line 100 feet easterly of St. Paul Place, and Crooke Avenue, and St. Paul Place;
- a line midway between Parkside Avenue and Woodruff Avenue, a line perpendicular b. to the northerly street line of Woodruff Avenue distant 95 feet westerly (as measured along the street line) from the point of intersection of the northerly street line of Woodruff Avenue and the westerly street line of Flatbush Avenue, Woodruff Avenue, East 21st Street, a line perpendicular to the westerly street line of East 21st Street distant 125 feet southerly (as measured along the street line) from the point of intersection of the westerly street line of East 21st Street and the southerly street line of Woodruff Avenue, and a line midway between East 21st Street and Ocean Avenue and its northerly prolongation;
- Clarkson Avenue, a line 250 feet easterly c. of Flatbush Avenue, a line midway between Clarkson Avenue and Lenox Road, a line 375 feet easterly of Flatbush Avenue, Lenox Road, a line 225 feet

Street, Dorchester Road, and a line midway between East 21st Street and Flatbush Avenue;

Cortelyou Road, a line midway between East 19th Street and Ocean Avenue, Dorchester Road, East 18th Street, a line perpendicular to the westerly street line of East 18th Street distant 325 feet northerly (as measured along the street line) from the point of intersection of the westerly street line of East 18th Street and the northerly street line of Dorchester Road, a line midway between East 17th Street and East 18th Street, a line 125 feet northerly of Dorchester Road, East 16th Street, a line 100 feet southerly of Cortelyou Road, and East 17th Street;

c.

- d. Ditmas Avenue, a line 100 feet easterly of Coney Island Avenue, a line 100 feet southerly of Ditmas Avenue, a line midway between Coney Island Avenue and Westminster Road, a line 100 feet northerly of Newkirk Avenue, Westminster Road, Newkirk Avenue, Argyle Road, a line 100 feet northerly of Newkirk Avenue, Rugby Road, Foster Avenue, and Coney Island Avenue; Newkirk Avenue, a line midway between e. East 19th Street and Ocean Avenue, Foster Avenue, a line midway between East 17th Street and East 18th Street;
- changing from a C4-3 District to a C4-4A District property bounded by Glenwood Road, a line midway between East 31st Štreet and Nostrand Avenue, a line 100 feet northeasterly of Flatbush Avenue, East 31st Street, Avenue H, Campus Road, a line 60 feet northwesterly of Hillel Place, a line midway between Flatbush Avenue and Kenilworth Place, and a line perpendicular to the southwesterly street line of Flatbush Avenue distant 400 feet northeasterly (as measured along the street line) from the point of intersection of the southwesterly street line of Flatbush Avenue and the northwesterly street line of Hillel Place;
- establishing within a proposed R3X District a C2-4 District bounded by a line 100 feet northerly of 33. Church Avenue, a line midway between East 16th Street- Buckingham Road and East 17th Street, Church Avenue, and East 16th Street;

establishing within a proposed R5B District a C2-4 District bounded by a line 100 feet northerly of 34. Glenwood Road, a line midway between Nostrand

Avenue and East 29th Street, Glenwood Road, and East 29th Street;

- 35.establishing within a proposed R5D District a C2-4 District bounded by:
 - Avenue H, East 14th Street, a line 100 a. feet southerly of Avenue H, and East 13th Street, and
 - Avenue H, East 17th Street, a line 100 b. feet southerly of Avenue H, and East 15th Street:
- establishing within a proposed R6A District a C2-4 36. District bounded by:
 - a line 100 feet northerly of Church Avenue, a line midway between Argyle Road and Rugby Road, Church Avenue, a. and a line 100 feet easterly of East 10th Street;
 - Hinckley Place, a line 100 feet easterly of Coney Island Avenue, a line b. perpendicular to the westerly street line of Stratford Road, distant 50 feet northerly (as measured along the street line) from the point of intersection of the westerly street line of Stratford Road and the northerly street line of Cortelyou Road, Stratford Road, a line 100 feet northerly of Cortelyou Road, a line perpendicular to the northerly street line of Cortelyou Road, distant 100 feet westerly (as measured along the street line) from the point of intersection of the northerly street line of Cortelyou Road and the westerly street line of Westminster Road, Cortelyou Road, a line midway between Rugby Road and Marlborough Road, a line 100 feet northerly of Cortelyou Road, East 16th street, a line 75 feet northerly of Cortelyou Road, East 17th Street, a line 100 feet southerly of Cortelyou Road, a line 80 feet westerly of Stratford Road, Dorchester Road, and Coney Island Avenue:
 - a line 100 feet northerly of Cortelyou Road, a line midway between Flatbush c. Avenue and East 21st Street, a line 100 feet southerly of Cortelyou Road, and East 21st Street;
 - Clarendon Road, a line 190 feet westerly of East 23rd Street, a line 100 feet d. southerly of Clarendon Road, and a line 100 feet northeasterly of Flatbush Avenue:
 - a line 120 feet northerly of Newkirk e. Avenue, East 16th Street, Newkirk Avenue, East 17th Street, a line 100 feet southerly of Newkirk Avenue, a line midway between East 17th Street and East 16th Street, a line 150 feet southerly of Newkirk Avenue, East 16th Street, Foster Avenue, Rugby Road, a line 100 feet northerly of Foster Avenue, Marlborough Road, a line 100 feet southerly of Newkirk Avenue, and Rugby Road;
 - f. a line 100 feet northerly of Foster Avenue, a line midway between East 18th Street and East 17th Street, Foster Avenue, and East 17th Street;
 - Foster Avenue, a line 100 feet easterly of Coney Island Avenue, Glenwood Road, a g. line midway between Coney Island Avenue and Westminster Road, Avenue H, and Coney Island Avenue; and
 - a line 100 feet northerly of Avenue H, a line midway between East 31st Street and East 32nd Street, Avenue H, and East h. 31st Street;
- establishing within a proposed R6B District a C2-4 District bounded by a line 100 feet northerly of Church Avenue, a line 100 feet easterly of East 37.10th Street, Church Avenue, and East 10th Street; and
- 38. establishing within a proposed R7A District a C2-4 District bounded by:

b.

Parkside Avenue, Flatbush Avenue, a. Clarkson Avenue, a line 100 feet easterly of Flatbush Avenue, a line midway

Avenue and the southerly street line of Caton Avenue, East 10th Street, Church Avenue, a line 100 feet easterly of Coney Island Avenue, Hinckley Place, and Coney Island Avenue;

- d. Ditmas Avenue, a line 100 feet easterly of Coney Island Avenue, Newkirk Avenue, and Coney Island Avenue;
- a line perpendicular to the easterly street line of Coney Island Avenue distant 200 e. feet northerly (as measured along the street line) from the point of intersection of the easterly street line of Coney Island Avenue and the northerly street line of Foster Avenue, a line 100 feet easterly of Coney Island Avenue, Foster Avenue, and Coney Island Avenue;
- a line 100 feet northerly of Foster Avenue, Rugby Road, Foster Avenue, and f. Westminster Road;
- a line 100 feet northerly of Foster Avenue, g. East 18th Street, Foster Avenue, and a line midway between East 17th Street and East 18th Street;

h.

- Cortelyou Road, Flatbush Avenue, Cortelyou Road, a line 100 feet easterly and northeasterly of Flatbush Avenue, a line 125 feet northerly of Ditmas Avenue, East 23rd Street, Ditmas Avenue, a line 100 feet westerly of Bedford Avenue, a line 100 feet northerly of Newkirk Avenue, Bedford Avenue, Flatbush Avenue, Foster Avenue, a line 100 feet northeasterly of Flatbush Avenue, a line perpendicular to the westerly street line of Rogers Avenue distant 300 feet northerly (as measured along the street line) from the point of intersection of the westerly street line of Rogers Avenue and the northeasterly street line of Flatbush Avenue, Rogers Avenue, a line 500 feet southerly of Foster Avenue, a line midway between Rogers Avenue and East 28th Street, a line 100 feet northeasterly of Flatbush Avenue, East 29th Street, a line perpendicular to the southwesterly street line of Flatbush Avenue distant 400 feet northwesterly (as measured along the street line) from the point of intersection of the southwesterly street line of Flatbush Avenue and the northwesterly street line of Hillel Place, a line midway between Flatbush Avenue and Kenilworth Place, Farragut Road, a line 100 feet southwesterly of Flatbush Avenue, Bedford Avenue, Foster Avenue, a line 100 feet southwesterly of Flatbush Avenue, East 22nd Street, Dorchester Road, and a line midway between Flatbush Avenue and East 21st Street; and
- Foster Avenue, Nostrand Avenue, Glenwood Road, and a line midway i. between Nostrand Avenue and East 29th Street:

Borough of Brooklyn, Community District 14, as shown on a diagram (for illustrative purposes only) dated March 2, 2009, and subject to the conditions of CEQR Declaration E-233.

Nos. 6 & 7 GREENPOINT/ WILLIAMSBURG CONTEXTUAL REZONING No. 6

N 090333 ZRK

CD1 IN THE MATTER OF an application submitted by the Department of City Planning pursuant to Section 201 of the New York City Charter, for an amendment of the Zoning Resolution of the City of New York, relating to Article II, Chapter 3 (Bulk regulations for Residential Buildings in Residence Districts), Section 23-90, inclusive, relating to the extension of the Inclusionary Housing Program to proposed R7A districts, in the Borough of Brooklyn, Community District 1.

Matter in underline is new, to be added;

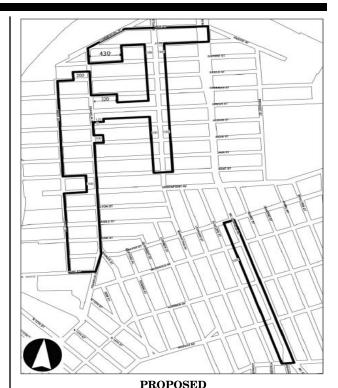
Matter in strikeout is old, to be deleted; Matter within # # is defined in Section 12-10;

* indicates where unchanged text appears in the Zoning Resolution

23-922

Inclusionary housing designated areas The Inclusionary Housing Program shall apply in the following areas

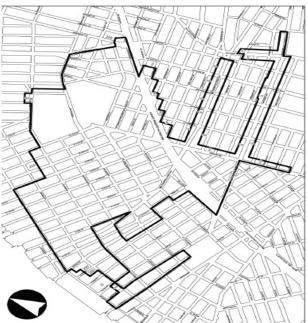
In Community District 1, in the Borough of Brooklyn, in Waterfront Access Plan BK-1, as set (a) forth in Section 62-352, and in the R6, R6A, R6B and R7A Districts within the areas shown on the



Map 1



EXISTING



Map 2 Portion of Community District 1. Brooklyn

between Martense Street and Church Avenue, Flatbush Avenue, a line 150 feet northerly of Church Avenue, a line 100 feet westerly of Flatbush Avenue Woodruff Avenue, a line perpendicular to the northerly street line of Woodruff Avenue distant 95 feet westerly (as measured along the street line) from the point of intersection of the northerly street line of Woodruff Avenue and the westerly street line of Flatbush Avenue, a line midway between Parkside Avenue and Woodruff Avenue, and Ocean Avenue;

- a line 100 feet northerly of Church Avenue, East 21st Street, a line 100 feet southerly of Church Avenue, the westerly boundary line of the MTA New York City Transit right-of-way, a line 150 feet southerly of Church Avenue, a line perpendicular to the southerly street line of Church Avenue distant 80 feet easterly (as measured along the street line) from the point of intersection of the southerly street line of Church Avenue and the easterly street line of Buckingham Road, Church Avenue, and a line midway between East 16th Street-Buckingham Road and East 17th Street;
- a line perpendicular to the easterly street c. line of Coney Island Avenue distant 300 feet southerly (as measured along the street line) from the point of intersection of easterly street line of Coney Island

following Maps 1 and 2:



PROPOSED

* * *

No. 7 C 090334 ZMK **CD** 1 IN THE MATTER OF an application submitted by the Department of City Planning pursuant to Sections 197-c and 201 of the New York City Charter for an amendment of the Zoning Map, Section Nos. 12c, 13a, 13b:

- eliminating from within an existing R6 District a C1-3 District bounded by: 1.
 - Clay Street, a line 150 feet easterly of Manhattan Avenue, Eagle Street, and a a. line 150 feet westerly of Manhattan Avenue;
 - b. India Street, a line 150 feet easterly of Manhattan Avenue, Kent Street, and a line 150 feet westerly of Manhattan Avenue;
 - c.

Norman Avenue, Manhattan Avenue, a line 100 feet southeasterly of Norman Avenue, a line midway between Manhattan Avenue and Leonard Street, a line 150 feet northwesterly and northerly of Nassau Avenue, a line 150 feet northerly of Nassau Avenue, North Henry Street, Nassau Avenue, Russell Street, a line 150 feet southerly of Nassau Avenue, a line 150 feet southeasterly of Nassau Avenue, a line midway between Leonard

Street and Manhattan Avenue, a line 100 feet southeasterly of Nassau Avenue, a line midway between Lorimer Street and Manhattan Avenue, Nassau Avenue, Manhattan Avenue, Bedford Avenue, Lorimer Street, a line 150 feet northwesterly of Bedford Avenue, and a line midway between Lorimer Street and Manhattan Avenue;

- d. a line 150 feet northerly of Driggs Avenue, Russell Street, Driggs Avenue, Monitor Street, a line 150 feet southerly of Driggs Avenue, and Humboldt Street;
- e. a line 150 feet northerly of Driggs Avenue, a line 150 feet northwesterly of Meeker Avenue, Hausman Street, Meeker Avenue (northwesterly portion), Driggs Avenue, and Sutton Street;
- f. Richardson Street, Kingsland Avenue-Grandparents Avenue, Jackson Street, a line 100 feet westerly of Kingsland Avenue- Grandparents Avenue, Withers Street, Woodpoint Road, Frost Street, a line 100 feet northwesterly of Woodpoint Road, and a line 100 feet westerly of Kingsland Avenue- Grandparents Avenue:
- g. Skillman Avenue, a line 150 feet easterly of Graham Avenue- Via Vespucci, a line midway between Conselyea Street and Metropolitan Avenue, a line 100 feet easterly of Graham Avenue- Via Vespucci (Graham Avenue/ Avenue of Puerto Rico), a line midway between Metropolitan Avenue and Devoe Street, a line 150 feet easterly of Graham Avenue- Via Vespucci (Graham Avenue/ Avenue of Puerto Rico), Devoe Street, and a line 150 feet westerly of Graham Avenue- Via Vespucci (Graham Avenue/ Avenue of Puerto Rico);
- h. a line midway between Powers Street and Grand Street, Lorimer Street, a line midway between Grand Street and Maujer Street, a line 150 feet easterly of Union Avenue, Ten Eyck Street, and Union Avenue;
- i. Powers Street, Humboldt Street, a line midway between Powers Street and Grand Street, Bushwick Avenue, Grand Street, a line 100 feet easterly of Graham Avenue- Via Vespucci (Graham Avenue/ Avenue of Puerto Rico), a line midway between Grand Street and Maujer Street, a line 150 feet easterly of Graham Avenue- Via Vespucci (Graham Avenue/ Avenue of Puerto Rico), Maujer Street, and Graham Avenue- Via Vespucci (Graham Avenue/ Avenue of Puerto Rico); and
- j. a line midway between Grand Street and Maujer Street, Bushwick Avenue, Maujer Street, and a line 150 feet westerly of Bushwick Avenue;
- eliminating from within an existing R6 District a C2-2 District bounded by a line midway between Powers Street and Grand Street, Olive Street, Grand Street, and Bushwick Avenue;

 $\mathbf{2}$

3.

- eliminating from within an existing R6 District a C2-3 District bounded by:
 - a. Eagle Street, a line 150 feet easterly of Manhattan Avenue, India Street, a line 150 feet westerly of Manhattan Avenue, a line midway between Green Street and Huron Street, a line 100 feet westerly of Manhattan Avenue, a line midway between Freeman Street and Green Street, and a line 150 feet westerly of Manhattan Avenue;
 - b. a line 150 feet northwesterly of Norman Avenue, Eckford Street, a line 150 feet southeasterly of Norman Avenue, a line midway between Leonard Street and Manhattan Avenue, a line 100 feet southeasterly of Norman Avenue, Manhattan Avenue, Norman Avenue, and Leonard Street;
 - c. a line 100 feet southeasterly of Nassau Avenue, a line midway between Leonard Street and Manhattan Avenue, Driggs Avenue, and a line midway between Manhattan Avenue and Lorimer Street;

easterly of Bushwick Avenue, Metropolitan Avenue, and the easterly boundary line of Cooper Gore Park and its northerly and southerly prolongations; and

- i. Grand Street, Bushwick Avenue, a line midway between Grand Street and Maujer Street, and a line 100 feet easterly of Graham Avenue- Via Vespucci (Graham Avenue/ Avenue of Puerto Rico);
- 4. changing from an R6 District to an R6A District property bounded by:
 - a. Clay Street, Pulaski Bridge, McGuinness Boulevard, Greenpoint Avenue, and a line 100 feet westerly of McGuinness Boulevard;
 - b. a line midway between Kent Street and Greenpoint Avenue, a line 150 feet westerly of Manhattan Avenue, a line perpendicular to the southerly street line of Greenpoint Avenue distant 150 feet westerly (as measured along the street line) from the point of intersection of the southerly street line of Greenpoint Avenue and the southwesterly street line of Manhattan Avenue, a line midway between Greenpoint Avenue and Milton Street, and Franklin Street;
 - c. Norman Avenue, a line midway between Leonard Street and Manhattan Avenue, a line 100 feet northwesterly of Nassau Avenue, a line midway between McGuinness Boulevard and Eckford Street, Nassau Avenue, a line 100 feet northeasterly of Eckford Street, a line 100 feet southeasterly of Nassau Avenue, a line midway between Leonard Street and Manhattan Avenue, Driggs Avenue, and a line midway between Manhattan Avenue and Lorimer Street;
 - d. Richardson Street, a line 100 feet easterly of Graham Avenue- Via Vespucci (Graham Avenue/ Avenue of Puerto Rico), a line 100 feet southerly of Conselyea Street, and a line 100 feet westerly of Graham Avenue – Via Vespucci (Graham Avenue/ Avenue of Puerto Rico);
 - e. a line midway between Metropolitan Avenue and Devoe Street, a line 100 feet easterly of Graham Avenue- Via Vespucci (Graham Avenue/ Avenue of Puerto Rico), a line 125 feet northerly of Grand Street, Graham Avenue- Via Vespucci (Graham Avenue/ Avenue of Puerto Rico), Powers Street, and a line 100 feet westerly of Graham Avenue- Via Vespucci (Graham Avenue/ Avenue of Puerto Rico);
 - f. Skillman Avenue, Kingsland Avenue-Grandparents Avenue, Maspeth Avenue, Olive Street, a line midway between Maspeth Avenue and Orient Avenue, a line 150 feet easterly of Bushwick Avenue and its northerly prolongation, Conselyea Street, and Woodpoint Road; and
 - g. a line midway between Grand Street and Maujer Street, a line 100 feet easterly of Graham Avenue- Via Vespucci (Graham Avenue/ Avenue of Puerto Rico), Maujer Street, and Graham Avenue- Via Vespucci (Graham Avenue/ Avenue of Puerto Rico);
 - changing from a C4-3 District to an R6A District property bounded by:

5.

c.

- a. a line midway between Kent Street and Greenpoint Avenue, a line 100 feet westerly of Manhattan Avenue, Greenpoint Avenue, a line perpendicular to the southerly street line of Greenpoint Avenue distant 150 feet westerly (as measured along the street line) from the point of intersection of the southerly street line of Greenpoint Avenue and the southwesterly street line of Manhattan Avenue, and a line 150 feet southwesterly and westerly of Manhattan Avenue;
- b. Powers Street, Graham Avenue- Via Vespucci (Graham Avenue/ Avenue of Puerto Rico), a line 125 feet northerly of Grand Street, and a line 100 feet westerly of Graham Avenue- Via Vespucci (Graham Avenue/ Avenue of Puerto Rico); and

Manhattan Avenue, Kent Street, a line 150 feet westerly of Manhattan Avenue, a line midway between Kent Street and Greenpoint Avenue, Franklin Street, a line 50 feet northerly of Huron Street, and a line 125 feet easterly of Franklin Street;

a line midway between Greenpoint Avenue and Milton Street, a line 150 feet westerly of Manhattan Avenue, Noble Street, Lorimer Street, Norman Avenue, a line midway between Lorimer Street and Manhattan Avenue, Nassau Avenue, Lorimer Street, a line 100 feet northwesterly of Nassau Avenue, Guernsey Street, Norman Avenue, a line midway between Guernsey Street and Dobbin Street, a line 100 feet northwesterly of Meserole Avenue, a line 100 feet southwesterly of Clifford Place, Calyer Street, Banker Street, and Franklin Street;

d.

f.

e. a line 100 feet southeasterly of Nassau Avenue, a line 100 feet northeasterly of Eckford Street, Driggs Avenue, and a line midway between Manhattan Avenue and Leonard Street;

> a line 100 feet northwesterly of Meserole Avenue, Diamond Street, Meserole Avenue, Jewel Street, a line 200 feet southeasterly of Meserole Avenue, a line midway between Jewel Street and Moultrie Street, a line 100 feet northwesterly of Norman Avenue, Moultrie Street, Norman Avenue, Monitor Street, a line 80 feet southerly of Norman Avenue, a line midway between Monitor Street and Kingsland Avenue, a line 200 feet southerly of Norman Avenue, Kingsland Avenue, a line 170 feet northerly of Nassau Avenue, a line midway between Kingsland Avenue and Sutton Street, a line 100 feet northerly of Nassau Avenue, Morgan Avenue, Nassau Avenue, Apollo Street, a line 250 feet southerly of Nassau Avenue, a line midway between Apollo Street and Van Dam Street, a line 130 feet southerly of Nassau Avenue, Van Dam Street, a line perpendicular to the westerly street line of Van Dam Street distant 50 feet northerly (as measured along the street line) from the point of intersection of the westerly street line of Van Dam Street and the northwesterly street line of Meeker Avenue, a line 100 feet northwesterly of Meeker Avenue, Hausman Street, a line perpendicular to the westerly street line of Hausman Street distant 60 feet northerly (as measured along the street line) from the point of intersection of the westerly street line of Hausman Street and the northwesterly street line of Meeker Avenue, a line 85 feet easterly of Morgan Avenue, Meeker Avenue (northwesterly portion), Driggs Avenue, Sutton Street, a line 120 feet southerly of Driggs Avenue, Kingsland Avenue, a line perpendicular to the westerly street line of Kingsland Avenue distant 50 feet northerly (as measured along the street line) from the point of intersection of the westerly street line of Kingsland Avenue and the northwesterly street line of Meeker Avenue (northwesterly portion), Monitor Street, Engert Avenue, North Henry Street, a line 100 feet northwesterly of Meeker Avenue (northwesterly portion), Dursell Street - Line 200 feet - thesh Russell Street, a line 250 feet southerly of Engert Avenue, Humboldt Street, McGuinness Boulevard South, Driggs Avenue, and McGuinness Boulevard;

- Brooklyn Queens Expressway, Kingsland Avenue- Grandparents Avenue, Skillman Avenue, Woodpoint Road, Conselyea Street, Humboldt Street, a line 100 feet southerly of Conselyea Street, a line 100 feet easterly of Graham Avenue- Via Vespucci (Graham Avenue/ Avenue of Puerto Rico), Richardson Street, Humboldt Street, Herbert Street, and North Henry Street;
- h.

i.

j.

g.

Richardson Street, a line 100 feet westerly of Graham Avenue- Via Vespucci (Graham Avenue/ Avenue of Puerto Rico), a line 100 feet southerly of Conselyea Street, Leonard Street, a line 100 feet northerly of Metropolitan Avenue, Lorimer Street, a line 75 feet southerly of Conselyea Street, a line 100 feet easterly

- d. Meeker Avenue (southeasterly portion), a line 125 feet northeasterly of Humboldt Street, Herbert Street, and Humboldt Street;
- e. Meeker Avenue (southeasterly portion), Graham Avenue- Via Vespucci, Herbert Street, Humboldt Street, Richardson Street, a line 150 feet easterly of Graham Avenue- Via Vespucci (Graham Avenue/ Avenue of Puerto Rico), Skillman Avenue, a line 150 feet westerly of Graham Avenue- Via Vespucci (Graham Avenue/ Avenue of Puerto Rico), and Richardson Street;
- f. Jackson Street, a line 100 feet easterly of Lorimer Street, Skillman Avenue, and a line 100 feet westerly of Lorimer Street;
- g. Skillman Avenue, a line 150 feet easterly of Union Avenue, a line midway between Conselyea Street and Metropolitan Avenue, Leonard Street, a line midway between Metropolitan Avenue and Devoe Street, Union Avenue, and a southeasterly service road of Brooklyn Queens Expressway;
- h. Orient Avenue, Olive Street, a line midway between Sharon Street and Metropolitan Avenue, Catherine Street and its northerly centerline prolongation, a line midway between Metropolitan Avenue and Devoe Street, a line 150 feet

- a line midway between Grand Street and Maujer Street, Graham Avenue- Via Vespucci (Graham Avenue/ Avenue of Puerto Rico), Maujer Street, and a line 100 feet westerly of Graham Avenue- Via Vespucci (Graham Avenue/ Avenue of Puerto Rico):
- 6. changing from an R6 District to an R6B District property bounded by:
 - a. Clay Street, a line 100 feet westerly of Manhattan Avenue, a line midway between Freeman Street and Green Street, a line 320 feet easterly of Franklin Street, Freeman Street, Franklin Street, Dupont Street, and a line 430 feet easterly of Franklin Street;
 - b. Clay Street, a line 100 feet westerly of McGuinness Boulevard (westerly portion), a line 100 feet westerly of McGuinness Boulevard, Greenpoint Avenue, a line midway between Eckford Street and McGuinness Boulevard, a line 100 feet northwesterly of Nassau Avenue, a line midway between Leonard Street and Manhattan Avenue, Norman Avenue, Leonard Street, Greenpoint Avenue, a line 150 feet easterly of Manhattan Avenue, Kent Street, and a line 100 feet easterly of Manhattan Avenue;
 - c. a line midway between Green Street and Huron Street, a line 100 feet westerly of

- Conselyea Street, a line 100 feet easterly of Union Avenue, Skillman Avenue, a line 100 feet westerly of Lorimer Street, Jackson Street, a line 150 feet easterly of Lorimer Street, a line midway between Withers Street and Jackson Street, Leonard Street, Withers Street, a line midway between Withers Street, a line midway between Withers Street and Frost Street, Manhattan Avenue, Frost Street and a line 150 feet westerly of Graham Avenue- Via Vespucci (Graham Avenue/ Avenue of Puerto Rico);
- a line 100 feet northerly of Devoe Street, Lorimer Street, a line midway between Metropolitan Avenue and Devoe Street, a line 100 feet westerly of Graham Avenue-Via Vespucci (Graham Avenue/ Avenue of Puerto Rico), Powers Street, Lorimer Street, a line midway between Powers Street and Grand Street, and a line 100 feet easterly of Union Avenue;
- a line midway between Metropolitan Avenue and Devoe Street, Humboldt Street, Devoe Street, a line 100 feet southwesterly of Bushwick Avenue, a line midway between Powers Street and Grand Street, a line 200 feet westerly of Humboldt Street, a line 125 feet northerly of Grand Street, and a line 100 feet easterly of Graham Avenue- Via Vespucci (Graham Avenue/ Avenue of Puerto Rico);

- k. a line midway between Maspeth Avenue and Orient Avenue, Olive Street, Maspeth Avenue, Debevoise Avenue, a line 70 feet northwesterly of Maspeth Avenue, Morgan Avenue, a line midway between Sharon Street and Metropolitan Avenue, Catherine Street and its northerly centerline prolongation, Powers Street, Olive Street, a line midway between Powers Street and Grand Street, a line 100 feet northeasterly of Bushwick Avenue, a line midway between Metropolitan Avenue and Devoe Street, and a line 150 feet northeasterly of Bushwick Avenue;
- 1. a line midway between Grand Street and Maujer Street, Lorimer Street, Maujer Street, Leonard Street, Scholes Street, and a line 100 feet easterly of Union Avenue; and
- m. a line midway between Grand Street and Maujer Street, Bushwick Avenue, Maujer Street, and a line 100 feet easterly of Graham Avenue- Via Vespucci (Graham Avenue/ Avenue of Puerto Rico);
- 7. changing from a C4-3 District to an R6B District property bounded by:
 - a. Kent Street, a line 100 feet westerly of Manhattan Avenue, a line midway between Kent Street and Greenpoint Avenue, and a line 150 feet westerly of Manhattan Avenue;
 - b. Kent Street, a line 150 feet easterly of Manhattan Avenue, Greenpoint Avenue, and a line 100 feet easterly of Manhattan Avenue;
 - c. a line midway between Greenpoint Avenue and Milton Street, a line perpendicular to the northerly street line of Milton Street distant 125 feet westerly (as measured along the street line) from the point of intersection of the northerly street line of Milton Street and the southwesterly street line of Manhattan Avenue, Milton Street, a line perpendicular to the southerly street line of Milton Street distant 100 feet westerly (as measured along the street line) from the point of intersection of the southerly street line of Milton Street and the southwesterly street line of Manhattan Avenue, Noble Street, and a line 150 feet southwesterly of Manhattan Avenue;
 - d. Calyer Street, Leonard Street, Norman Avenue, and a line midway between Leonard Street and Manhattan Avenue;
 - e. Meserole Avenue, a line midway between Lorimer Street and Manhattan Avenue, Norman Avenue, and Lorimer Street;
 - f. Powers Street, a line 100 feet westerly of Graham Avenue- Via Vespucci (Graham Avenue/ Avenue of Puerto Rico), a line 125 feet northerly of Grand Street, a line 100 feet easterly of Manhattan Avenue, a line midway between Grand Street and Powers Street, and Lorimer Street; and
 - g. a line midway between Grand Street and Maujer Street, a line 100 feet westerly of Graham Avenue- Via Vespucci (Graham Avenue/ Avenue of Puerto Rico), Maujer Street, and Lorimer Street;
 - changing from a C8-2 District to an R6B District property bounded by a line midway between Conselyea Street and Metropolitan Avenue, Humboldt Street, a line 100 feet southerly of Conselyea Street, and a line 100 feet easterly of Graham Avenue- Via Vespucci (Graham Avenue/ Avenue of Puerto Rico);
 - changing from an R6 District to an R7A District property bounded by:
 - a. Clay Street, a line 100 feet easterly of Manhattan Avenue, Kent Street, and a line 100 feet westerly of Manhattan Avenue;
 - b. Calyer Street, McGuinness Boulevard, Driggs Avenue, a line 100 feet northeasterly of Eckford Street, Nassau Avenue, and a line midway between Eckford Street and McGuiness Boulevard;

between Metropolitan Avenue and Devoe Street, and a line 100 feet easterly of Graham Avenue- Via Vespucci (Graham Avenue/ Avenue of Puerto Rico);

- 11. changing from an R6 District to a C4-3A District property bounded by a line 150 feet southwesterly of Manhattan Avenue, a line midway between Greenpoint Avenue and Milton Street, and a line perpendicular to the southerly street line of Greenpoint Avenue distant 150 feet westerly (as measured along the street line) from the point of intersection of the southerly street line of Greenpoint Avenue and the southwesterly street line of Manhattan Avenue;
- 12. changing from a C4-3 District to a C4-3A District property bounded by Kent Street, a line 100 feet easterly of Manhattan Avenue, Greenpoint Avenue, Leonard Street, Calyer Street, a line midway between Leonard Street and Manhattan Avenue, Norman Avenue, a line midway between Manhattan Avenue and Lorimer Street, Meserole Avenue, Lorimer Street, Noble Street, a line perpendicular to the southerly street line of Milton Street distant 100 feet westerly (as measured along the street line) from the point of intersection of the southerly street line of Milton Street and the southwesterly street line of Manhattan Avenue, Milton Street, a line perpendicular to the northerly street line of Milton Street distant 125 feet westerly (as measured along the street line) from the point of intersection of the northerly street line of Milton Street and the southwesterly street line of Manhattan Avenue, a line midway between Greenpoint Avenue and Milton Street, and a line perpendicular to the southerly street line of Greenpoint Avenue distant 150 feet westerly (as measured along the street line) from the point of intersection of the southerly street line of Greenpoint Avenue and the southwesterly street line of Greenpoint Avenue and the southwesterly street line of Greenpoint Avenue and the southwesterly street line of Manhattan Avenue;
- 13. changing from an R6 District to a C4-4A District property bounded by a line 125 feet northerly of Grand Street, a line 200 feet westerly of Humboldt Street, a line midway between Powers Street and Grand Street, Bushwick Avenue, a line midway between Grand Street and Maujer Street, and Graham Avenue- Via Vespucci (Graham Avenue/ Avenue of Puerto Rico);
- 14. changing from a C4-3 District to a C4-4A District property bounded by a line midway between Powers Street and Grand Street, a line 100 feet easterly of Manhattan Avenue, a line 125 feet northerly of Grand Street, Graham Avenue- Via Vespucci (Graham Avenue/ Avenue of Puerto Rico), a line midway between Grand Street and Maujer Street, and Lorimer Street;
- 15. establishing within an existing R6 District a C2-4 District bounded by
 - a. a line perpendicular to the westerly street line of Hausman Street distant 60 feet northerly (as measured along the street line) from the point of intersection of the westerly street line of Hausman Street and the northwesterly street line of Meeker Avenue (northwesterly portion), Hausman Street, Meeker Avenue, and a line 85 feet easterly of Morgan Avenue;
 - b. Meeker Avenue (southeasterly portion), a line 125 feet northeasterly of Humboldt Street, Herbert Street, and Humboldt Street; and
 - c. Meeker Avenue (southeasterly portion), Graham Avenue- Via Vespucci, Herbert Street, Humboldt Street, Richardson Street, a line 150 feet easterly of Graham Avenue- Via Vespucci (Graham Avenue/ Avenue of Puerto Rico), Skillman Avenue, a line 150 feet westerly of Graham Avenue- Via Vespucci (Graham Avenue/ Avenue of Puerto Rico), and Richardson Street;
- 16. establishing within a proposed R6A District a C2-4 District bounded by:
 - a. a line midway between Kent Street and Greenpoint Avenue, a line 100 feet westerly of Manhattan Avenue, Greenpoint Avenue, a line perpendicular to the southerly street line of Greenpoint Avenue distant 150 feet westerly from the point of intersection of the southerly street line of Greenpoint Avenue and the northwesterly street line of Manhattan Avenue, a line midway between Greenpoint Avenue and Milton Street, and Franklin Street;

Avenue of Puerto Rico); and

- f. a line midway between Grand Street and Maujer Street, a line 100 feet easterly of Graham Avenue- Via Vespucci (Graham Avenue/ Avenue of Puerto Rico), Maujer Street, and a line 100 feet westerly of Graham Avenue- Via Vespucci (Graham Avenue/ Avenue of Puerto Rico);
- establishing within a proposed R6B District a C2-4 District bounded by:

17.

- a. Dupont Street, a line 75 feet easterly of Franklin Street, Freeman Street, and Franklin Street;
- b. a line 50 feet northerly of Huron Street, a line 75 feet easterly of Franklin Street, a line midway between Kent Street and Greenpoint Avenue, and Franklin Street;
- c. a line midway between Greenpoint Avenue and Milton Street, a line 75 feet easterly of Franklin Street and its southerly prolongation, Calyer Street, Banker Street, and Franklin Street;
- d. a line midway between Greenpoint Avenue and Kent Street, a line 100 feet westerly of McGuinness Boulevard, Greenpoint Avenue, a line midway between Eckford Street and McGuinness Boulevard, a line 100 feet southerly of Greenpoint Avenue, Leonard Street, Greenpoint Avenue, and a line 100 feet easterly of Manhattan Avenue;
- e. a line 100 feet northerly of Norman Avenue, Eckford Street, a line 100 feet southerly of Norman Avenue, and a line midway between Leonard Street and Manhattan Avenue;
- f. a line perpendicular to the northeasterly street line of Lorimer Street distant 75 feet northerly (as measured along the street line) from the point of intersection of the northwesterly street line of Bedford Avenue and the northeasterly street line of Lorimer Street, a line midway between Manhattan Avenue and Lorimer Street, Bedford Avenue, and Lorimer Street;
- g. a line 100 feet northerly of Driggs Avenue, a line 100 feet northeasterly of Eckford Street, Driggs Avenue, and Leonard Street;
- h. a line 100 feet northwesterly of Nassau Avenue, Newel Street, a line 75 feet northwesterly of Nassau Avenue, Humboldt Street, a line 100 feet northerly of Nassau Avenue, Russell Street, a line 75 feet northerly of Nassau Avenue, Monitor Street, Nassau Avenue, Russell Street, a line 100 feet southerly and southeasterly of Nassau Avenue, Diamond Street, a line 75 feet southeasterly of Nassau Avenue, Newel Street, a line 100 feet southeasterly of Nassau Avenue, and McGuinness Boulevard;
 - a line 100 feet northerly of Driggs Avenue, Russell Street, Driggs Avenue, Monitor Street, a line 100 feet southerly of Driggs Avenue, Humboldt Street, Driggs Avenue, and McGuinness Boulevard;

i.

j.

n.

о.

b.

18.

- a line 80 feet northerly of Driggs Avenue, Morgan Avenue, a line 100 feet northerly of Driggs Avenue, a line 85 feet easterly of Morgan Avenue, Meeker Avenue (northerly portion), Driggs Avenue, and Sutton Street;
- k. Richardson Street, Kingsland Avenue-Grandparents Avenue, Jackson Street, a line 100 feet westerly of Kingsland Avenue- Grandparents Avenue, Withers Street, Woodpoint Road, Frost Street, a line 100 feet northwesterly of Woodpoint Road, and a line 100 feet westerly of Kingsland Avenue- Grandparents Avenue;
- l. Jackson Avenue, a line 100 feet easterly of Lorimer Street, Skillman Avenue, and a line 100 feet westerly of Lorimer Street;
- m. a line midway between Orient Avenue and Metropolitan Avenue, Olive Street, a line midway between Sharon Street and Metropolitan Avenue, Catherine Street and its northerly centerline prolongation, a line midway between Metropolitan Avenue and Devoe Street, a line 150 feet easterly of Bushwick Avenue, Metropolitan Avenue, and the easterly boundary line of Cooper Gore Park;

c.

8.

9.

- a line midway between Metropolitan Avenue and Devoe Street, a line midway between Judge Street and Bushwick Avenue, a line midway between Powers Street and Grand Street, Olive Street, Grand Street, Bushwick Avenue, a line midway between Grand Street and Powers Street, a line 100 feet southwesterly of Bushwick Avenue, Devoe Street, and Bushwick Avenue; and
- d. Skillman Avenue and its westerly centerline prolongation, a line 100 feet easterly of Union Avenue, a line 75 feet southerly of Conselyea Street, Lorimer Street, a line 100 feet northerly of Metropolitan Avenue, Leonard Street, a line 100 feet southerly of Conselyea Street, a line 100 feet easterly of Graham Avenue- Via Vespucci (Graham Avenue/ Avenue of Puerto Rico), a line midway between Metropolitan Avenue and Devoe Street, Lorimer Street, a line 100 feet easterly of Devoe Street, a line 100 feet easterly of Union Avenue, a line midway between Powers Street and Grand Street, Lorimer Street, a line midway between Grand Street and Maujer Street, a line 100 feet easterly of Union Avenue, Scholes Street, Union Avenue, and Brooklyn Queens Expressway;
- 10. changing from a C8-2 District to an R7A District property bounded by a line 100 feet southerly of Conselyea Street, Humboldt Street, a line midway

b. a line midway between Kent Street and Greenpoint Avenue, McGuinness Boulevard, Greenpoint Avenue, and a line 100 feet westerly of McGuinness Boulevard;

c.

- Norman Street, a line midway between Manhattan Avenue and Leonard Street, a line 100 feet northwesterly of Nassau Avenue, a line midway between McGuinness Boulevard and Eckford Street, Nassau Avenue, a line 100 feet northeasterly of Eckford Street, a line 100 feet southeasterly of Nassau Avenue, a line midway between Manhattan Avenue and Leonard Street, Driggs Avenue, and a line midway between Lorimer Street and Manhattan Avenue;
- d. Richardson Street, a line 100 feet easterly of Graham Avenue- Via Vespucci (Graham Avenue/ Avenue of Puerto Rico), a line 100 feet southerly of Conselyea Street, and a line 100 feet westerly of Graham Avenue- Via Vespucci (Graham Avenue/ Avenue of Puerto Rico);
- e. a line midway between Metropolitan Avenue and Devoe Street, a line 100 feet easterly of Graham Avenue- Via Vespucci (Graham Avenue/ Avenue of Puerto Rico), a line 125 feet northerly of Grand Street, and a line 100 feet westerly of Graham Avenue- Via Vespucci (Graham Avenue/

- a line midway between Grand Street and Maujer Street, a line 100 feet easterly of Manhattan Avenue, Maujer Street, and a line 100 feet westerly of Manhattan Avenue; and
- a line midway between Grand Street and Maujer Street, Bushwick Avenue, Maujer Street, and a line 100 feet westerly of Bushwick Avenue; and
- establishing within a proposed R7A District a C2-4 District bounded by:
 - a. Clay Street, a line 100 feet easterly of Manhattan Avenue, Kent Street, and a line 100 feet westerly of Manhattan Avenue;
 - a line 100 feet northwesterly of Nassau Avenue, McGuinness Boulevard, a line 100 feet southeasterly of Nassau Avenue, a line 100 feet northeasterly of Eckford Street, Nassau Avenue, and a line midway between McGuinness Boulevard and Eckford Street;

- Skillman Avenue and its westerly In lieu thereof, all #residential buildings#, regardless of c. centerline prolongation, a line 100 feet easterly of Union Avenue, a line 75 feet whether they are required to be #developed# or #enlarged# pursuant to the Quality Housing Program, shall comply with southerly of Conselyea Street, Lorimer Street, a line 100 feet northerly of Metropolitan Avenue, Leonard Street, a the maximum #floor area ratio# and #lot coverage# requirements set forth for the designated district in Section 23-145, or paragraph (b) of Section 23-147 for #non-profit residences for the elderly#. For purposes of this Section, #non-profit residences for the elderly# in R6 and R7 Districts without a letter suffix, shall comply with the provisions for line 100 feet southerly of Conselyea Street, Humboldt Street, a line midway between Metropolitan Avenue and Devoe 1. Street, Lorimer Street, a line 100 feet R6A or R7A Districts, respectively, as set forth in paragraph northerly of Devoe Street, a line 100 feet easterly of Union Avenue, a line midway (b) of Section 23-147. Where the designated district is an R7-3 District, the 2. between Powers Street and Grand Street, maximum #floor area ratio# shall be 5.0 and the maximum Lorimer Street, a line midway between Grand Street and Maujer Street, a line #lot coverage# shall be 70 percent on an #interior# or #through lot# and 80 percent on a #corner lot#. 100 feet easterly of Union Avenue, Ten Eyck Street, and Union Avenue; and Where the designated district is an R9-1 District, the maximum #floor area ratio# shall be 9.0, and the maximum #lot coverage# shall be 70 percent on an #interior# or 3. "However, in #Inclusionary Housing designated areas#, as listed in the following table, the maximum permitted #floor d. a line midway between Powers Street and Grand Street, Olive Street, Grand Street, and Bushwick Avenue; 4. area ratio# shall be as set forth in Section 23-942 (In as shown on a diagram (for illustrative purposes only) dated March 2, 2009, and subject to the conditions of CEQR Inclusionary Housing designated areas). The locations of such districts are specified in Section 23-922 (Inclusionary 5. Housing designated areas). Declaration E-232. Nos. 8 & 9 DUMBO REZONING Special Mixed Use District Designated Residence District MX 8-Community District 1, R6 R6A R6B R7A No. 8 6. **CD 2** N 090309 ZRK Brooklyn IN THE MATTER OF an application submitted by the Department of City Planning pursuant to Section 201 of the New York City Charter, for an amendment of the Zoning MX 2-Community District 2, R7A R8A Brooklyn 7. Resolution of the City of New York, Section 23-90, inclusive, relating to the application of the Inclusionary Housing Program to proposed R7A and R8A districts, and Section 123-* * * 123-90 90, relating to the establishment of Special Mixed Use District #2 in DUMBO in the Borough of Brooklyn, Community District 2. The #Special Mixed Use District# is mapped in the following areas: 8. #Special Mixed Use District# - 1: Port Morris, The Bronx The #Special Mixed Use District# - 1 is established in Port Morris in The Bronx as indicated on the #zoning maps#. Matter in underline is new, to be added; Matter in strikeout is old, to be deleted; #Special Mixed Use District# - 2: <u>Fulton FerryDUMBO</u>, Brooklyn The #Special Mixed Use District# - 2 is established in <u>DUMBO Fulton Ferry</u> in Brooklyn as indicated on the 9. Matter within # # is defined in Section 12-10; * indicates where unchanged text appears in the Zoning Resolution Article II: Residence District Regulations 10. #zoning maps#. * * * Chapter 3 No. 9 C 090310 ZMK 11. IN THE MATTER OF an application submitted by the Department of City Planning pursuant to Sections 197-c and 201 of the New York City Charter for an amendment of the Zoning Map, Section No. 12d: 12.changing from an M1-2 District to an M1-4/R7A 1. District property bounded by Plymouth Street, Bridge Street, a line midway between Plymouth Street and Water Street, a line 200 feet easterly of In Community District 2, in the Borough of Bridge Street, Water Street, a line 125 feet easterly 13. *** of Bridge Street, a line midway between Water Street and Front Street, a line 75 feet easterly of Bridge Street, Front Street, and a line 150 feet easterly of Jay Street; 2. changing from an M3-1 District to an M1-4/R7A District property bounded by: John Street, Bridge Street, Plymouth Street, and a line 150 feet easterly of Jay Street; and a. JOHN STREET Plymouth Street, a line 100 feet easterly of Bridge Street, a line midway between b. Plymouth Street and Water Street, and PUBLIC HEARINGS Bridge Street; PLYMOLITH STREET 3. changing from an M1-2 District to an M1-4/R8A District property bounded by Plymouth Street, a line 150 feet easterly of Jay Street, Front Street, and Adams Street; changing from an M3-1 District to an M1-4/R8A 4.
 - District property bounded by John Street, the northerly centerline prolongation of Pearl Street, a line 100 feet northerly of John Street, the northerly centerline prolongation of Jay Street, John Street, a line 150 feet easterly of Jay Street, Plymouth Street, and Adams Street; and
 - establishing a Special Mixed Use District (MX-2) bounded by John Street, the northerly centerline prolongation of Pearl Street, a line 100 feet northerly of John Street, the northerly centerline prolongation Jay Street, John Street, Bridge Street, Plymouth Street, a line 100 feet easterly of Bridge Street, a line midway between Plymouth Street and Water Street, a line 200 feet easterly of Bridge Street, Water Street, a line 125 feet easterly of Bridge Street, a line midway between Water Street and Front Street, a line 75 feet easterly of Bridge Street, Front Street, Adams Street, Plymouth Street, and Adams Street;

will remain in effect for a period of three years with optional renewals limited to a cumulative six year period for each agreement. The cost of the contracts will be paid from the corpus of the city pension funds. The recommended investment firms and three year amount for each contract with corresponding PIN follow.

- Barrow, Hanley, Mewhinney & Strauss, Inc., 2200 Ross Avenue, Dallas, TX 75201, in an amount not to exceed \$3,375,000, PIN: 015-08811701 FI
- BlackRock Financial Management, Inc., 40 East 52nd Street, New York, NY 10022, in an amount not to exceed \$8,480,000, PIN: 015-08811702 FI
- Fischer Francis Trees & Watts, Inc., 200 Park Avenue, New York, NY 10166, in an amount not to exceed \$1,315,000, PIN: 015-08811703 FI
- Goldman Sachs Asset Management, L.P., 32 Old Slip, New York, NY 10005, in an amount not to exceed \$5,920,000, PIN: 015-08811704 FI
- Pacific Investment Management Company, LLC, 1345 Avenue of the Americas, New York, NY 10105, in an amount not to exceed \$28,290,000, PIN: 015-08811705 FI
- Prudential Investment Management, Inc., Two Gateway Center, Newark, NJ 07102, in an amount not to exceed \$2,320,000, PIN: 015-08811706 FI
- Pyramis Global Advisors Trust Company, 82 Devonshire Street, Boston, MA 02109, in an amount not to exceed \$690,000, PIN: 015-08811707 FI
- Smith Breeden Associates, Inc., 280 South Mangum Street, Durham, NC 27701, in an amount not to exceed \$1,845,000, PIN: 015-08811708 FI
- State Street Global Advisors, One Lincoln Street, Boston, MA 02111, in an amount not to exceed \$1,590,000, PIN: 015-08811709 FI
- Taplin, Canida & Habacht, LLC, 1001 Brickell Bay Drive, Miami, FL 33131, in an amount not to exceed \$3,800,000, PIN: 015-088117010 FI
- T. Rowe Price Associates, Inc., 100 East Pratt Street, Baltimore, MD 21202, in an amount not to exceed \$8,280,000, PIN: 015-088117011 FI
- TCW Asset Management Company, 865 South Figueroa Street, Los Angeles, CA 90017, in an amount not to exceed \$6,135,000, PIN: 015-088117012 FI
- Wellington Management Company, LLP, 75 State Street, Boston, MA 02109, in an amount not to exceed \$3,000,000, PIN: 015-088117013 FI

A copy of the contracts, or excerpts thereof, can be seen at the Office of the Comptroller, One Centre Street, Room 650, New York, New York 10007, Monday through Friday excluding holidays commencing May 27, 2009 through June 5, 2009 between 10:00 A.M. - Noon and 1:30 - 4:30 P.M.

🖝 m27

COMMUNITY BOARDS

PUBLIC NOTICE IS HEREBY GIVEN THAT the following matters have been scheduled for public hearing by Community Boards:

BOROUGH OF QUEENS

COMMUNITY BOARD NO. 8 - Wednesday, May 27, 2009 at 7:30 P.M., Hillside Manor, 188-11 Hillside Avenue, Jamaica Estates, NY

BSA #194-97-BZ 84-12 164th Street - Auto Service Management Corporation The application seeks to extend the term of a previously granted variance for the continued operation of the automotive repair establishment, the application also requests a waiver of the Board's Rules of Practice and Procedure since the application was not filed within thirty days of the variance term expiration.

BSA #8-96-BZ

175-22 Horace Harding Expressway - Shell Service Station Proposal to extend the term of the special permit granted by the BSA under Cal. #8-96-BZ for a period of ten (10) years past July 16, 2006 and to slightly modify the building shape and interior is contrary to the latest resolution and drawings adopted under Cal. #8-96-BZ and contrary to C.O. #172343.

Bulk Regulations for Residential Buildings in Residence Districts 23-922 Inclusionary housing designated areas The Inclusionary Housing Program shall apply in the following areas: Brooklyn, in the R7A and R8A Districts within the areas shown on the following Maps 7, 8, and 9 and 10: MATER STREET 125 FRONT STREET ۲

<u>Map 10</u>

Portion of Community District 2, Brooklyn

In Community District 7, in the Borough of Manhattan, in the R9A Districts within the areas shown on the following Map 10 <u>11</u>:

Portion of Community District 7, Manhattan In Community District 3, in the Borough of Brooklyn, in the R7D Districts within the areas shown on the following Maps 11 and 12 and 13:

MAP <u>1112</u> Portion of Community District 3, Brooklyn

MAP <u>1213</u> Portion of Community District 3, Brooklyn

(h) In Community District 6, in the Borough of Manhattan, in the R10 Districts within the areas shown on the following Map 13<u>14</u>:

MAP <u>1314</u> Portion of Community District 6, Manhattan

In Community District 3, in the Borough of Manhattan, in the R7A, R8A and R9A Districts within the areas shown on the following Map 1415:

Map 1415: portion of Community District 3, Manhattan

Article XII - Special Purpose Districts Chapter 3 Special Mixed Use District

123-63

Maximum Floor Area Ratio and Lot Coverage Requirements for Residential Buildings in R6, R7, R8 and R9 Districts Where the designated #Residence District# is an R6, R7, R8 or R9 District, the minimum required #open space ratio# and maximum #floor area ratio# provisions of Sections 23-142, 23-143 and paragraph (a) of Section 23-147 shall not apply.

as shown in a diagram (for illustrative purposes only) dated February 17, 2009, and subject to the conditions of CEQR Declaration E-231.

VETTE V. GRUEL, Calendar Officer City Planning Commission 22 Reade Street, Room 2E New York, New York 10007 Telephone (212) 720-3370

m19-j3

COMPTROLLER

PUBLIC HEARINGS

5.

NOTICE IS HEREBY GIVEN that a Public Hearing will be held in the Municipal Building, One Centre Street, Room 650 - conference room, on Friday, June 5, 2009 at Noro on the matter of 13 proposed contracts between the Office of the Comptroller and the investment firms identified below for the provision of U.S. fixed income investment management services for the New York City Retirement Systems, acting on behalf of said SYSTEMS and such other additional Systems, funds and accounts as may be designated in writing from time to time by the Comptroller. The proposed contractors were selected pursuant to a competitive sealed proposal process in accordance with §3-03 of the PPB Rules. Procurement Identification Number (PIN) of the RFP is 015-08811700 FI.

The term of each contract will commence July 1, 2009 and

m21-27

PUBLIC NOTICE IS HEREBY GIVEN THAT the following matters have been scheduled for public hearing by Community Boards:

BOROUGH OF THE BRONX

COMMUNITY BOARD NO. 10 - Tuesday, June 2, 2009 at 7:30 P.M., NY Public Library - City Island Branch, Auditorium, Bronx, NY

#C 060288ZMX

IN THE MATTER OF an application submitted by City Island Estates, LLC, pursuant to Sections 107-c and 201 of the New York City Charter for an amendment of the Zoning Map, by changing from an M1-1 district to an R3A district property bounded by Fordham Street, the shoreline of Long Island Sound, the northeasterly prolongation of a line 100 feet northwesterly of Caroll Street and Fordham Place.

PUBLIC NOTICE IS HEREBY GIVEN THAT the following matters have been scheduled for public hearing by Community Boards:

BOROUGH OF STATEN ISLAND

COMMUNITY BOARD NO. 1 - Monday, June 1, 2009, 8:00 P.M., 1 Edgewater Plaza, Suite 217, Staten Island, NY

BSA# 165-09-A

Application requested for common law vesting of building permit to obtain Certificate of Occupancy for 150 Hendricks Avenue.

C 080192MMR

Application submitted by the NYC Department of Parks and Recreation for the establishment of Goodhue Park in an area generally bounded by Prospect Avenue to the north, Lafayette Avenue to the east, Brighton Avenue to the south and North Randall Avenue and Allison Park to the west; the delineation of a sewer easement/corridor; the extinguishment of various record streets and any acquisition of real property related thereto.

🖝 m27-j1

LANDMARKS PRESERVATION COMMISSION

PUBLIC HEARINGS

NOTICE IS HEREBY GIVEN that pursuant to the provisions of Title 25, chapter 3 of the Administrative Code of the City of New York (Sections 25-307, 25-308, 25,309, 25-313, 25-318, 25-320) (formerly Chapter 8-A, Sections 207-6.0, 207-7.0, 207-12.0, 207-17.0, and 207-19.0), on Tuesday, June 02, 2009 at 9:30 A.M. in the morning of that day, a public hearing will be held in the Conference Room at 1 Centre Street, 9th Floor, Borough of Manhattan with respect to the following properties and then followed by a public meeting. Any person requiring reasonable accommodation in order to participate in the hearing or attend the meeting should call or write the Landmarks Commission no later than five (5) business days before the hearing or meeting.

CERTIFICATE OF APPROPRIATENESS

BOROUGH OF THE BRONX 09-3008 - Block VARIOUS, lot VARIOUS-

Various Addresses - Fieldston Historic District A Romantic style planned suburb laid out in 1914 by engineer Albert Wheeler based on recommendations made by Frederick Law Olmsted and James R. Croe. The Historic District is characterized by an eclectic variety of residential buildings and styles including variants of the Colonial Revival, Craftsman, variouw picturesque revivals styles including Medieval, Tudor, and Mediterranean, as well as formal modernist houses. Application is to establish a Master Plan to govern certain types of alterations to buildings, other improvements and landscape improvements within the Fieldston Historic District, authorizing the staff to approve such work if it meets the requirements of the Master Plan.

BOROUGH OF THE BRONX

09-6620 - Block VARIOUS, lot VARIOUS-Various Addresses - Fieldston Historic District A Romantic style planned suburb laid out in 1914 by engineer Albert Wheeler based on recommendations made by Frederick Law Olmsted and James R. Croe. The Historic District is characterized by an eclectic variety of residential buildings and styles including variants of the Colonial Revival, Craftsman, and various picturesque revival styles including Medivial, Tudor, and Mediterranean, as well as formal modernist houses. Application is to adopt the Fieldston Historic District Implementation Rules for a proposed master plan for certain alterations to improvements in the Fieldston Historic District pursuant to the City Administrative Procedures Act.

CERTIFICATE OF APPROPRIATENESS

BOROUGH OF QUEENS 09-7269 - Block 133, lot 60-39-87 48th Street - Sunnyside Gardens Historic District A brick rowhouse with Colonial Revival style details designed by Clarence Stein, Henry Wright and Frederick Ackerman and built in 1927. Application is to install a fence.

CERTIFICATE OF APPROPRIATENESS

BOROUGH OF QUEENS 09-8343 - Block 8023, lot 1-300 Knollwood Ave. - Douglaston Historic District A Colonial Revival style ranch house designed by Carl Salminen and built in 1950. Application is to demolish the house and construct a new house. Zoned R1-2.

CERTIFICATE OF APPROPRIATENESS

BOROUGH OF QUEENS 09-8893 - Block 9273, lot 89-86-15 Lefferts Boulevard - Richmond Hill Republican Club -Individual Landmark

A Colonial Revival style civic building designed by Henry E. Haugaard and built in 1908. Application is to construct a rooftop addition, alter the balustrades, and install storefront infill. Zoned C2-4/R4-1.

CERTIFICATE OF APPROPRIATENESS

BOROUGH OF MANHATTAN 09-6531 - Block 145, lot 12-125-131 Chambers Street, aka 95-99 West Broadway; and 101-107 West Broadway, aka 113 Reade Street - Tribeca South Historic District

A Gothic Revival/Italianate style hotel building built in 1844-1845, with additions built in 1852-53, 1867-1868 and 1869, and altered in 1987-1989, and a two story building constructed in 1967-1968. Application is to modify the entrance and construct a rooftop bulkhead on 125 Chambers Street, and to demolish 101West Broadway and construct a six story building. Zoned C6-3A.

CERTIFICATE OF APPROPRIATENESS BOROUGH OF MANHATTAN 09-8164 - Block 175, lot 18-39 White Street - Tribeca East Historic District A Greek Revival style converted dwelling with Italianate style additions, built in 1831-32 and 1860-61. Application is to construct a rooftop addition. Zoned C6-2A.

CERTIFICATE OF APPROPRIATENESS

BOROUGH OF MANHATTAN 09-6420 - Block 499, lot 7-110 Greene Street - SoHo-Cast Iron Historic District A store and office building with Classical style details, designed by William Dilthy and built in 1908. Application is to legalize the installation of a rooftop railing without Landmarks Preservation Commission permits.

CERTIFICATE OF APPROPRIATENESS

BOROUGH OF MANHATTAN 09-7508 - Block 619, lot 22-226 West 10th Street - Greenwich Village Historic District A Greek Revival style rowhouse built in 1847-48. Application is to construct a rear yard addition and alter the rear facade. Zoned R6.

CERTIFICATE OF APPROPRIATENESS

BOROUGH OF MANHATTAN 09-3179 - Block 828, lot 41-230 Fifth Avenue - Madison Square North Historic District A Beaux Arts style office building designed by Schwartz & Gross, and built in 1912-15. Application is to install two flagpoles.

CERTIFICATE OF APPROPRIATENESS

BOROUGH OF MANHATTAN 09-7587 - Block 1121, lot 25-15 West 68th Street - Upper West Side/Central Park West Historic District

A Beaux Arts style rowhouse designed by Buchman & Fox and built in 1909-10. Application is to modify a window opening to accommodate an at-grade entrance.

MODIFICATION OF USE AND BULK

BOROUGH OF MANHATTAN 09-3804 - Block 1121, lot 25-15 West 68th Street - Upper West Side/Central Park West Historic District

A Beaux Arts style rowhouse designed by Buchman & Fox and built in 1909-10. Application is to request that the Landmarks Preservation Commission issue a report to the City Planning Commission relating to an application for a Modification of Use pursuant to Section 74-711 of the Zoning Resolution

CERTIFICATE OF APPROPRIATENESS

BOROUGH OF MANHATTAN 09-7925 - Block 1382, lot 15-21 East 67th Street - Upper East Side A residence originally built in 1879-80, and altered in the neo-French Classic style by Philip Aehne in 1919. Application is to enlarge a window and replace doors.

CERTIFICATE OF APPROPRIATENESS

BOROUGH OF MANHATTAN 09-8132 - Block 1387, lot 14-19 East 72nd Street - Upper East Side Historic District A Modern/neo-Classical style apartment building designed by Rosario Candela and built in 1936-37. Application is to replace windows and a door, and install awnings and signage.

CERTIFICATE OF APPROPRIATENESS

BOROUGH OF MANHATTAN 07-7900 - Block 1906, lot 28-101 West 121st Street - Mount Morris Park Historic District A rowhouse designed by John Burne and built in 1890. Application is to alter the areaway and rear yard, construct a rooftop bulkhead, replace the entrance door, and legalize the removal of stained glass transoms without Landmarks Preservation Commission permits.

m19-j2

MAYOR'S OFFICE OF CONTRACT SERVICES

FRANCHISE AND CONCESSION REVIEW COMMITTEE **NOTICE**

Interested parties may obtain a copy of the Plans by contacting Adam Buchanan by phone at (212) 788-0023 or via email at abuchanan@cityhall.nyc.gov. Hard copies will be made payable to the NYC Department of Finance. Upon request, a PDF version of the Agency Annual Plans is available free of cost. The FCRC shall consider the issues raised at the Public Hearing in accordance with the procedures set forth in the Charter under the City Administrative Procedure Act.

m22-j8

TRANSPORTATION

PUBLIC HEARINGS

NOTICE IS HEREBY GIVEN, pursuant to law, that the following proposed revocable consents, have been scheduled for a public hearing by the New York City Department of Transportation. The hearing will be held at 55 Water Street, 9th Floor commencing at 2:00 P.M. on Wednesday, June 10, 2009. Interested parties can obtain copies of proposed agreements or request sign-language interpreters (with at least seven days prior notice) at 55 Water Street, 9th Floor, New York, NY 10013, or by calling (212) 839-6550.

#1 In the matter of a proposed revocable consent authorizing 46-43 193rd Street, LLC to continue to maintain and use a retaining wall and a stoop on the east sidewalk of 193rd Street, north of 47th Avenue, in the Borough of Queens. The proposed revocable consent is for a term of ten years from the date of Approval by the Mayor and provides, among other terms and conditions, for compensation payable to the City according to the following schedule:

From the Date of Approval to June 30, 2019 - \$25/annum

the maintenance of a security deposit in the sum of \$1,500, and the filing of an insurance policy in the minimum amount of \$250,000/\$1,000,000 for bodily injury and property damage for each occurrence in the aggregate amount of \$100,000.

#2 In the matter of a proposed revocable consent authorizing 46-43 193rd Street, LLC to continue to maintain and use a retaining wall and a stoop on the east sidewalk of 193rd Street, north of 47th Avenue, in the Borough of Queens. The proposed revocable consent is for a term of ten years from the date of Approval by the Mayor and provides, among other terms and conditions, for compensation payable to the City according to the following schedule:

From the Date of Approval to June 30, 2019 - \$25/annum

the maintenance of a security deposit in the sum of \$1,500, and the filing of an insurance policy in the minimum amount of \$250,000/\$1,000,000 for bodily injury and property damage for each occurrence in the aggregate amount of \$100,000.

#3 In the matter of a proposed revocable consent authorizing 980 Madison LLC to continue to maintain and use a sculptural group on the face of the building on the west sidewalk of Madison Avenue, between East 76th Street and 77th Street, in the Borough of Manhattan. The proposed revocable consent is for a term of ten years from July 1, 2009 to June 30, 2019 and provides, among other terms and conditions, for compensation payable to the City according to the following schedule:

For the period July 1, 2009 to June 30, 2010 - \$3,540 For the period July 1, 2010 to June 30, 2011 - \$3,643 For the period July 1, 2011 to June 30, 2012 - \$3,746 For the period July 1, 2012 to June 30, 2013 - \$3,849 For the period July 1, 2013 to June 30, 2014 - \$3,952 For the period July 1, 2014 to June 30, 2015 - \$4,055 For the period July 1, 2015 to June 30, 2016 - \$4,158 For the period July 1, 2016 to June 30, 2017 - \$4,261 For the period July 1, 2017 to June 30, 2018 - \$4,364 For the period July 1, 2018 to June 30, 2019 - \$4,467

the maintenance of a security deposit in the sum of 4,500, and the filing of an insurance policy in the minimum amount of 250,000/1,000,000 for bodily injury and property damage for each occurrence in the aggregate amount of 100,000.

#4 In the matter of a proposed revocable consent authorizing Times Square Studios Limited to continue to maintain and use a building projection over the sidewalk on the east sidewalk of Broadway, between West 43rd Street and West 44th Street, in the Borough of Manhattan. The proposed revocable consent is for a term of ten years from July 1, 2009 to June 30, 2019 and provides, among other terms and conditions, for compensation payable to the City according to the following schedule:

For the period July 1, 2009 to June 30, 2010 - \$141,439 For the period July 1, 2010 to June 30, 2011 - \$145,682 For the period July 1, 2011 to June 30, 2012 - \$149,925 For the period July 1, 2012 to June 30, 2013 - \$154,168 For the period July 1, 2013 to June 30, 2014 - \$158,411 For the period July 1, 2014 to June 30, 2015 - \$162,654 For the period July 1, 2015 to June 30, 2016 - \$166,897 For the period July 1, 2016 to June 30, 2017 - \$171,140 For the period July 1, 2017 to June 30, 2018 - \$175,383 For the period July 1, 2018 to June 30, 2019 - \$179,626

CERTIFICATE OF APPROPRIATENESS BOROUGH OF BROOKLYN 07-7542 - Block 1965, lot 9-51 Cambridge Place - Clinton Hill Historic District An Italianate style rowhouse built c.1856. Application is to construct a rear yard addition. Zoned R-6.

BINDING REPORT

BOROUGH OF BROOKLYN 09-7317 - Block 147. lot 2-365 Jay Street - Brooklyn Fire Headquarters - Individual Landmark

A Romanesque Revival style civic building designed by Frank Freeman and built in 1892. Application is to replace doors.

CERTIFICATE OF APPROPRIATENESS

BOROUGH OF BROOKLYN 09-7176 - Block 249, lot 28-134 Montague Street - Brooklyn Heights Historic District An Anglo-Italiante style residence built in the 19th century. Application is to construct a rooftop addition and alter the rear facade. Zoned R7-1.

CERTIFICATE OF APPROPRIATENESS BOROUGH OF BROOKLYN 09-8624 - Block 263, lot 16-281A Henry Street - Brooklyn Heights Historic District An Eclectic style rowhouse built in 1861-79. Application is to alter the areaway and entrance.

CERTIFICATE OF APPROPRIATENESS BOROUGH OF BROOKLYN 09-8385 - Block 311. lot 21-194 Baltic Street - Cobble Hill Historic District A brick rowhouse built c.1846. Application is to install dormers and skylight.

NOTICE OF FRANCHISE AND CONCESSION REVIEW COMMITTEE PUBLIC HEARING ON AGENCY CONCESSION PLANS

Notice of a Franchise and Concession Review Committee (FCRC) Public Hearing on Agency Concession Plans pursuant to Section 1-10 of the Concession Rules of the City of New York, to be held on June 8, 2009, commencing at 2:30 P.M., and located at 22 Reade Street, Spector Hall, Manhattan.

Agencies that submitted an Annual Plan include the Department of Parks and Recreation, the Department of Citywide Administration Services, the Department of Transportation, the Department of Corrections, the Department of Probation, the New York Police Department, the Department of Housing Preservation and Development, the Department of Homeless Services, the New York City Economic Development Corporation (acting through the Department of Small Business Services) and NYC and Company (acting through the Department of Small Business Services).

The Agency Annual Plans list significant and non-significant concessions expiring in Fiscal Year 2010, continuing through Fiscal Year 2010 as well as a non-exclusive list of significant and non-significant concessions that are anticipated for initial solicitation, extension or renewal in Fiscal Year 2010. The expiring concessions, existing concessions and those specified concessions anticipated for solicitation, extension or renewal in Fiscal Year 2010 include the following solicitation methods: competitive sealed bids, competitive sealed proposals, negotiated concessions and concessions solicited through different procedures.

the maintenance of a security deposit in the sum of \$200,000, and the filing of an insurance policy in the minimum amount of \$250,000/\$1,000,000 for bodily injury and property damage for each occurrence in the aggregate amount of \$100,000.

m20-j10

VOTER ASSISTANCE COMMISSION

MEETING

VAC Bi-Monthly Open Meeting HOSTED BY: Mayor's Office of Veteran's Affairs will take place on Thursday, May 28th, 2009, 1:00 P.M. - 3:00 P.M. at the Mayor's Office of Veteran's Affairs, 346 Broadway, 8 West (across Federal Plaza), Conference Room 801.

Anyone who wishes to testify, please call Ms. Bibi Yusuf at (212) 788-8384. Please note that, due to the expected volume of testimony, we asked that one person per organization testify and testimonies must be kept less than four (4) minutes.

m26-28

2257

PROPERTY DISPOSITION

CITY UNIVERSITY

SOLICITATIONS

SALE 1994 FORD F250 PICKUP V8 (AT), TOMMY LIFT GATE, MEYER-8 SNOW PLOW – Competitive Sealed Bids – PIN# JJ000109 – DUE 06-01-09 AT 4:00 P.M. – VIN #1FTHF26H7RNB36913, automatic transmission, 33,000 miles, full size truck bed and hydraulic lift gate, Meyer heavy duty snow plow 8 ft. wide with full hydraulic operation and remote interior controls, raised headlight and quick disconnect, Minor dents scratches, little rust, Good condition, well maintained.

Goods

Use the following address unless otherwise specified in notice, to secure, examine or submit bid/proposal documents, vendor pre-qualification and other forms; specifications/ blueprints; other information; and for opening and reading of bids at date and time specified above. John Jay College, Purchasing Department, 555 West 57th St., Rm. 606, New York, NY 10019. Hazel Stewart (212) 237-8510,

fax (212) 237-8922, hstewart@jjay.cuny.edu

m20-27

CITYWIDE ADMINISTRATIVE SERVICES

DIVISION OF MUNICIPAL SUPPLY SERVICES AUCTION

PUBLIC AUCTION SALE NUMBER 09001-X

NOTICE IS HEREBY GIVEN of a bi-weekly public auction of City fleet vehicles consisting of cars, vans, and light duty vehicles to be held on Wednesday, May 27, 2009 (Sale Number 09001-X). This auction is held every other Wednesday unless otherwise notified. Viewing is on auction day only from 8:30 A.M. until 9:00 A.M. This auction begins at 9:00 A.M.

LOCATION: 570 Kent Avenue, Brooklyn, NY (in the Brooklyn Navy Yard between Taylor and Clymer Streets).

A listing of vehicles to be offered for sale in the next auction can be viewed on our website, on the Friday prior to the sale date at: http://www.nyc.gov/auctions Terms and conditions of sale can also be viewed at this site.

For further information, please call (718) 417-2155 or (718) 625-1313.

m19-27

SALE BY SEALED BID

SALE OF: 1 LOT OF OFFICE SUPPLIES AND 2 LOTS OF COMPUER MONITORS, UNUSED AND USED.

S.P.#: 09022

DUE: June 2, 2009

Use the following address unless otherwise specified in notice, to secure, examine or submit bid/proposal documents, vendor pre-qualification and other forms; specifications/ blueprints; other information; and for opening and reading of bids at date and time specified above.

DCAS, Division of Municipal Supply Services, 18th Floor, Bid Room, Municipal Building, New York, NY 10007. For sales proposal contact Gladys Genoves-McCauley (718) 417-2156 for information.

m19-j2

SALE OF: BI-ANNUAL SCRAP METAL REMOVAL **CONTRACT** from DEP Remsen Avenue Brooklyn site from July 1, 2009 to June 30, 2011.

S.P.#: 09017

DUE: May 28, 2009

Use the following address unless otherwise specified in notice, to secure, examine or submit bid/proposal documents, vendor pre-qualification and other forms; specifications/ blueprints; other information; and for opening and reading of

bids at date and time specified above.

FOR MOTOR VEHICLES

(All Boroughs): * College Auto Pound, 129-01 31 Avenue College Point, NY 11354, (718) 445-0100 Gowanus Auto Pound, 29th Street and 2nd

Avenue, Brooklyn, NY 11212, (718) 832-3852 Erie Basin Auto Pound, 700 Columbia Street, Brooklyn, NY 11231, (718) 246-2029

FOR ALL OTHER PROPERTY

- Manhattan 1 Police Plaza, New York, NY 10038, (212) 374-4925.
- Brooklyn 84th Precinct, 301 Gold Street, Brooklyn, NY 11201, (718) 875-6675. Bronx Property Clerk 215 East 161 Street,
- Bronx, NY 10451, (718) 590-2806. Queens Property Clerk 47-07 Pearson Place, Long Island City, NY 11101, (718) 433-2678.
- Staten Island Property Clerk 1 Edgewater Plaza, Staten Island, NY 10301, (718) 876-8484.

j1-d31

PROCUREMENT

"The City of New York is committed to achieving excellence in the design and construction of its capital program, and building on the tradition of innovation in architecture and engineering that has contributed to the City's prestige as a global destination. The contracting opportunities for construction/construction services and construction-related services that appear in the individual agence lighting below reflect that in the individual agency listings below reflect that committment to excellence."

ADMINISTRATION FOR CHILDREN'S SERVICES

AWARDS

Goods & Services

FOOD SERVICES - Negotiated Acquisition - Specifications cannot be made sufficiently definite - PIN# 068-09-NEX-0002 AMT: \$450,000.00 - TO: Ambassador Food Services, 5-30 54th Avenue, Long Island City, NY 11101.

• COURIER SERVICES - Competitive Sealed Bids -PIN# 068-08-ADM-0023 - AMT: \$362,880.00 - TO: Deluxe Delivery Systems, Inc., 777 8th Ave., 2nd Fl., New York, NY 10036.

• CHILD COUNSELORS/CHILD ESCORTS Negotiated Acquisition – Specifications cannot be made sufficiently definite - PIN# 068-08-NEX-0015 – AMT: \$2,054,537.00 – TO: Temposition Healthcare Inc., 420 Lexington Avenue, New York, NY 10170.

CITYWIDE ADMINISTRATIVE SERVICES

AWARDS

Goods

DRY ICE – Competitive Sealed Bids – PIN# 857900766 – AMT: \$99,360.00 – TO: Natuzzi Bros. Ice Company, Inc., 121-60 Farmers Boulevard, Springfield Gardens, NY 11413. ● LABORATORY TESTING - COATINGS AND RELATED PRODS - RE-AD – Competitive Sealed Bids – PIN# 857900512 – AMT: \$370,600.00 – TO: Kta-Tator Engineering Sorvinger PC, 115 Techenlery Drive, Bittehurgh Engineering Services PC, 115 Technology Drive, Pittsburgh, PA 15275-1085.

• m27

VENDOR LISTS

ACCEPTABLE BRAND LIST - In accordance with PPB Rules, Section 2-05(c)(3), the following is a list of all food items for which an Acceptable Brands List has been established.

1. Mix, Biscuit - AB-14-1:92

2. Mix, Bran Muffin - AB-14-2:91

3. Mix. Corn Muffin - AB-14-5:91

🖝 m27

DIVISION OF MUNICIPAL SUPPLY SERVICES

Goods

Services, Division of Municipal Supply Services, 1 Centre Street, 18th Floor, New York, NY 10007. (212) 669-8610. j4-jy17

Applications for consideration of equipment products for

inclusion on the acceptable brands list are available from: Vendor Relations, Department of Citywide Administrative

OPEN SPACE FURNITURE SYSTEMS - CITYWIDE – In accordance with PPB Rules, Section 2.05(c)(3), an Acceptable Brands List, #AB-17W-1:99, has been established for open space furniture systems.

Application for consideration of product for inclusion on this acceptable brands list shall be made in writing and addressed to: Vendor Relations, Department of Citywide Administrative Services, Division of Municipal Supply Services, 1 Centre Street, 18th Floor, New York, NY 10007, (212) 669-8610.

j4-jy17

ECONOMIC DEVELOPMENT CORPORATION

CONTRACTS

SOLICITATIONS

Goods & Services

EXCURSION BOAT OPERATOR, WEST HARLEM **PIERS PARK RFP** – Request for Proposals – PIN# 28840001 – DUE 06-26-09 AT 4:00 P.M. – The City of New York (the "City"), acting through the New York City Department of Small Business Services ("DSBS"), is Department of Small Business Services (DSBS), is requesting proposals for a concession for excursion boat operations at a newly built pier (the "Excursion Pier") located within West Harlem Piers Park ("WHPP"), a waterfront park that opened to the public in the Fall 2008. WHPP is on the West Side of Manhattan, along the Hudson River, between St. Clair Pl./W. 125th St. and W. 135th St. Interested excursion boat operators should propose financially feasible proposals that achieve the following objectives for the Excursion Pier:

- Attract a diverse group of users, including tourists and local residents
- Activate and enliven WHPP, both during the day and in the evening
- Integrate excursion boat operations into the surrounding community while serving a local and regional audience

The concessionaire, at its sole cost and expense, shall be responsible for the operation of excursion boat services at the Excursion Pier for the use and enjoyment of the general public. The scope of such operations shall be in accordance with an operational plan that describes and identifies: the services (including ancillary services) to be provided by the concessionaire, the integration of the proposed services with any other services currently provided by the proposer either on its own or in conjunction with other boat operators, daily docking schedules and plans for docking non-operating vessels, hours of operation, operating routes and schedules, and other aspects further described in the Request For Proposals ("RFP").

The selected concessionaire will enter into concession agreement with the City for a term of three (3) years. The concession agreement shall be administered by the New York City Economic Development Corporation ("NYCEDC") who shall act as the City's representative for all purposes with respect to this RFP and the concession agreement.

The concessionaire shall be selected on the basis of factors stated in the RFP, which include: the proposed concession fee, proposed operations, the proposer's relevant experience, and the proposer's plans for ongoing interaction with WHPP and the neighboring West Harlem community.

Companies who have been certified with DSBS as Minority and Women Owned Business Enterprises ("M/WBE") are strongly encouraged to apply. To find out more about M/WBE certification, please call 311 or go to www.nyc.gov/getcertified.

Detailed submission guidelines and requirements are outlined in the RFP, available as of Monday, May 18th, 2009. The RFP includes additional information on WHPP, The RFP includes additional information on WHFF, Excursion Pier specifications, and area demographics, and is available for in-person pick up between 9:30 A.M. and 4:30 P.M., Monday through Friday, from the offices of NYCEDC (110 William Street, between Fulton Street and John Street, 6th floor). To download a copy of the solicitation documents please visit www.nycedc.com/RFP.

A file containing further background information on the Excursion Pier is also available for viewing or pick-up in compact disk or hard copy format at NYCEDC's offices, as of Monday, May 18th, Monday through Friday, 9:30 A.M. to 4:30 P.M.

CAS, Division of Municipal Supply Services, 18th Floor, Bid Room, Municipal Building, New York, NY 10007. For sales proposal contact Gladys Genoves-McCauley (718) 417-2156 for information.

m14-28

POLICE

OWNERS ARE WANTED BY THE PROPERTY CLERK DIVISION OF THE NEW YORK CITY POLICE DEPARTMENT.

The following listed property is in the custody, of the Property Clerk Division without claimants

Recovered, lost, abandoned property, property obtained from prisoners, emotionally disturbed, intoxicated and deceased persons; and property obtained from persons incapable of caring for themselves

Motor vehicles, boats, bicycles, business machines, cameras, calculating machines, electrical and optical property, furniture, furs, handbags, hardware, jewelry, photographic equipment, radios, robes, sound systems, surgical and musical instruments, tools, wearing apparel, communications equipment, computers, and other miscellaneous articles.

INQUIRIES

Inquiries relating to such property should be made in the Borough concerned, at the following office of the Property Člerk.

4. Mix, Pie Crust - AB-14-9:91 Mixes, Cake - AB-14-11:92A 5. Mix, Egg Nog - AB-14-19:93 6. Canned Beef Stew - AB-14-25:97 Canned Ham Shanks - AB-14-28:91 8. 9. Canned Corned Beef Hash - AB-14-26:94 10. Canned Boned Chicken - AB-14-27:91 11. Canned Corned Beef - AB-14-30:91 12. Canned Ham, Cured - AB-14-29:91 13. Complete Horse Feed Pellets - AB-15-1:92 14. Canned Soups - AB-14-10:92D 15. Infant Formula, Ready to Feed - AB-16-1:93 16. Spices - AB-14-12:95 17. Soy Sauce - AB-14-03:94 18. Worcestershire Sauce - AB-14-04:94

Application for inclusion on the above enumerated Acceptable Brand Lists for foods shall be made in writing and addressed to: Purchase Director, Food Unit, Department of Citywide Administrative Services, Division of Municipal Supply Services, 1 Centre Street, 18th Floor, New York, NY 10007. (212) 669-4207.

j4-jy17

EQUIPMENT FOR DEPARTMENT OF SANITATION -

In accordance with PPB Rules, Section 2.05(c)(3), an acceptable brands list will be established for the following equipment for the Department of Sanitation: A. Collection Truck Bodies B. Collection Truck Cab Chassis

C. Major Component Parts (Engine, Transmission, etc.)

Proposers interested in viewing or picking up the File at NYCEDC's offices should e-mail or phone the Project Manager two (2) days in advance of the viewing or pick-up date. Proposers should specify whether or not a CD or hard copy of the File is required. The person viewing or picking up the File at NYCEDC's offices should bring appropriate identification.

PROPOSALS IN RESPONSE TO THIS RFP ARE DUE NO LATER THAN 4:00 P.M., except as provided for in section 1-13(j)(2)(I) of the Concession Rules on Friday, June 26th, 2009. Proposers shall submit six (6) sets of the proposal (including six sets of all required attachments) to: NYCEDC, 110 William Street, 6th Floor, New York, NY 10038, Attention: Maryann Catalano, Senior Vice President, Contracts.

PRE-PROPOSAL MEETING AND SITE TOUR

There will be a pre-proposal meeting and site tour at the Excursion Pier (entrance located at the Hudson River Excursion Pier (entrance located at the Hudson River terminus of W. 125th St., just west of the Henry Hudson Parkway, in Manhattan, New York, NY 10027) that will be held at 9:00 A.M. on Wednesday, May 27th, 2009. The pre-proposal meeting and site tour will start at the Excursion Pier. Although the pre-proposal meeting and site tour is not mandatory, it is recommended, and if you are considering responding to this RFP, you should make every attempt to attend.

Respondents may submit questions and/or requests for clarifications to NYCEDC no later than 4:00 P.M. on Friday, June 5th, 2009. Questions regarding the subject matter of this RFP may be asked at the pre-proposal meeting or must be submitted in writing to the Project Manager, Alejandro Baquero, either at the following NYCEDC mailing address:

NYCEDC, 110 William Street, 6th Floor, New York, NY, 10038 or via e-mail: westharlempiersrfp@nycedc.com. For all questions that do not pertain to the subject matter of this RFP please contact NYCEDC's Contracts Hotline at (212) 312-3969.

Answers to all questions/requests for clarifications will be available for in-person pick up from the offices of NYCEDC and will be posted, to NYCEDC's website at www.nycedc.com/RFP by Friday, June 12th, 2009. Any proposer may request a printed copy by sending a written request to the Project Manager at the above address.

Use the following address unless otherwise specified in notice, to secure, examine or submit bid/proposal documents, vendor pre-qualification and other forms; specifications/ blueprints; other information; and for opening and reading of bids at date and time specified above. Economic Development Corp., 110 William Street, 6th Floor New York, NY 10038. Maryann Catalano (212) 312-3969

m18-j1

ENVIRONMENTAL PROTECTION

we stharl empiers rfp @nycedc.com

BUREAU OF WATER AND SEWER OPERATIONS SOLICITATIONS

Services (Other Than Human Services) HANDLING, REMOVAL AND DISPOSAL OF HAZARDOUS MATERIALS, CITYWIDE – Competitive Sealed Bids – PIN# 82610HMHDC10 – DUE 06-23-09 AT 11:30 A.M. - Project HHMD-2010. Document Fee: \$80.00. There will be a mandatory pre-bid conference on 6/15/09 at 11:00 A.M. at 96-05 Horace Harding Expressway, 3rd Floor Conference Room #1. Matthew Dominick, Project Manager, (718) 595-7243. Vendor ID#: HHMD-2010-60253.

Use the following address unless otherwise specified in notice, to secure, examine or submit bid/proposal documents, vendor pre-qualification and other forms; specifications/ blueprints; other information; and for opening and reading of bids at date and time specified above.

Department of Environmental Protection 59-17 Junction Blvd., 17th Floor, Flushing, NY 11373. Greg Hall (718) 595-3236, ghall@dep.nyc.gov

🖝 m27

FINANCIAL INFORMATION SERVICES AGENCY

INTENT TO AWARD

Services (Other Than Human Services)

SOFTWARE MAINTENANCE - Sole Source - Available only from a single source - PIN# 12710EX00014 – DUE 06-02-09 AT 10:00 A.M.

Use the following address unless otherwise specified in notice, to secure, examine or submit bid/proposal documents, vendor pre-qualification and other forms; specifications/ blueprints; other information; and for opening and reading of bids at date and time specified above. Financial Information Services Agency, 450 West 33rd Street, 4th Floor, New York, NY 10001-2603. Susan Chee (212) 857-1112, schee@fisa.nyc.gov

m26-j1

HEALTH AND HOSPITALS CORPORATION

The New York City Health and Hospitals Corporation is regularly soliciting bids for supplies and equipment at its Central Purchasing Offices, 346 Broadway, New York City, Room 516, for its Hospitals and Diagnostic and Treatment Centers. All interested parties are welcome to review the bids that are posted in Room 516 weekdays between 9:00 a.m. and 4:30 p.m. For information regarding bids and the bidding process, please call (212) 442-3863.

j1-d31

SOLICITATIONS

Goods

ESSURE PERMANENT BIRTH CONTROL SYSTEM -Competitive Sealed Bids - PIN# 11109135 - DUE 06-10-09 AT 3:00 P.M. – Same as or equal to Conceptus.

HOMELESS SERVICES

OFFICE OF CONTRACTS AND PROCUREMENT

SOLICITATIONS

Human / Client Service TRANSITIONAL RESIDENCES FOR HOMELESS/ DROP-IN CENTERS – Competitive Sealed Proposals – Judgment required in evaluating proposals -PIN# 071-00S-003-262Z – DUE 06-25-10 AT 10:00 A.M. -The Department of Homeless Services is soliciting proposals from organizations interested in developing and operating

transitional residences for homeless adults and families including the Neighborhood Based Cluster Residence and drop-in centers for adults. This is an open-ended solicitation; there is no due date for submission.

Use the following address unless otherwise specified in notice, to secure, examine or submit bid/proposal documents, vendor pre-qualification and other forms; specifications/ blueprints; other information; and for opening and reading of bids at date and time specified above. Department of Homeless Services, 33 Beaver Street 13th Floor, New York, NY 10004. Marta Zmoira (212) 361-0888, mzmoira@dhs.nyc.gov

j12-24

HOUSING AUTHORITY

SOLICITATIONS

Construction / Construction Services ELEVATOR REHABILITATION, MAINTENANCE AND SERVICE – Competitive Sealed Bids – PIN# EV9007370 – DUE 06-16-09 AT 10:00 A.M. – For fourteen (14) elevators at Jackson Houses and two (2) elevators at Union Avenue - East 163rd Street.

Bid documents are available Monday through Friday, 9:00 A.M. to 4:00 P.M., for a \$25.00 fee in the form of a money order or certified check made payable to NYCHA.

Use the following address unless otherwise specified in notice, to secure, examine or submit bid/proposal documents, vendor pre-qualification and other forms; specifications/ blueprints; other information; and for opening and reading of bids at date and time specified above. Housing Authority, 90 Church Street, 11th Floor New York, NY 10007. Gloria Guillo, MPA, CPPO (212) 306-3121, gloria.guillo@nycha.nyc.gov

m26-j1

HOUSING PRESERVATION & DEVELOPMENT

DIVISION OF MAINTENANCE

AWARDS

 $Construction\,/\,Construction\,\,Services$

EMERGENCY DEMOLITION OF ONE (1) BUILDING -Emergency Purchase - Available only from a single source -PIN# 80609D900492 - AMT: \$228,869.00 - TO: Gateway Demolition Corp., 134-22 32nd Avenue, Flushing, NY 11354.

🖝 m27

INFORMATION TECHNOLOGY AND TELECOMMUNICATIONS

SOLICITATIONS

Services (Other Than Human Services) DIAGNOSIS AND REPAIR SERVICES FOR TV AND RADIO EQUIPMENT – Competitive Sealed Bids -PIN# 85809CSB0017 – DUE 06-30-09 AT 3:00 P.M.

Use the following address unless otherwise specified in notice, to secure, examine or submit bid/proposal documents, vendor pre-qualification and other forms; specifications/ blueprints; other information; and for opening and reading of bids at date and time specified above.

Department of Information Technology and Telecommunications, 75 Park Place, 9th Floor, New York, NY 10007. Latanya Ferguson (212) 788-6691, acco@doitt.nyc.gov

🖝 m27

PARKS AND RECREATION

REVENUE AND CONCESSIONS

\$1,330,000.00 to \$1,410,000.00. Non-refundable bid document charge: \$100.00, certified check or money order only. Make payable to the New York City School Construction Authority. Bidders must be pre-qualified by the SCA.

Use the following address unless otherwise specified in notice, to secure, examine or submit bid/proposal documents, vendor pre-qualification and other forms; specifications/ blueprints; other information; and for opening and reading of bids at date and time specified above. School Construction Authority, 30-30 Thomson Avenue Long Island City, NY 11101. Stephanie Lyle (718) 752-5854 slyle@nycsca.org

NEW PARKING LOT – Competitive Sealed Bids – PIN# SCA09-07618D-2 – DUE 06-10-09 AT 11:00 A.M. PIN# SCA09-07618D-2 – DUE 06-10-09 AT 11:00 A.M. School Safety Division Parking Lot (Queens). Project Range: \$3,310,000.00 to \$3,485,000.00. NYC School Construction Authority, Plans Room Window, Room #1046, 30-30 Thomsn Avenue, 1st Floor, Long Island City, New York 11101. Non-refundable bid document charge: \$100.00, certified check or money order only. Make payable to the New York City School Construction Authority. Bidders must be pre-cualified by the SCA must be pre-qualified by the SCA.

Use the following address unless otherwise specified in notice, to secure, examine or submit bid/proposal documents, vendor pre-qualification and other forms; specifications/ blueprints; other information; and for opening and reading of bids at date and time specified above. School Construction Authority, 30-30 Thomson Avenue Long Island City, NY 11101. Kevantae Idlett (718) 472-8360 kidlett@nycsca.org

m21-28

SCIENCE LAB UPGRADE – Competitive Sealed Bids – PIN# SCA09-11804D-1 – DUE 06-12-09 AT 3:30 P.M. Washington Irving H.S. (Manhattan). Project Range: \$1,380,000.00 - \$1,455,000.00.

Use the following address unless otherwise specified in notice, to secure, examine or submit bid/proposal documents, vendor pre-qualification and other forms; specifications/ blueprints; other information; and for opening and reading of bids at date and time specified above. School Construction Authority, 30-30 Thomson Avenue 1st Floor, Long Island City, NY 11101. Seema Menon (718) 472-8284, smenon@nycsca.org

🖝 m27-j2

CONTRACT SERVICES SOLICITATIONS

Construction / Construction Services

ELECTRICAL SYSTEMS UPGRADE – Competitive Sealed Bids – PIN# SCA09-12653D-1 – DUE 06-15-09 AT 11:00 A.M. – PS 203 (Queens). Project Range: \$1,500,000.00 to \$1,584,000.00. Non-refundable bid document charge: \$100.00, certified check or money order only. Make payable to the New York City School Construction Authority. Bidders must be pre-qualified by the SCA.

Use the following address unless otherwise specified in notice, to secure, examine or submit bid/proposal documents, yendor pre-qualification and other forms; specifications/ blueprints; other information; and for opening and reading of bids at date and time specified above. School Construction Authority, 30-30 Thomson Avenue Long Island City, NY 11101. Lily Persaud (718) 752-5852 lpersaud@nycsca.org

🖝 m27-j2

CERTIFICATE OF OCCUPANCY WORK – Competitive Sealed Bids – PIN# SCA09-11981D-1 – DUE 06-10-09 AT 10:30 A.M. – PS 152 (Manhattan). Project Range: 1,910,000.00 to \$2,010,000.00. Non-refundable document fee \$100.00

Use the following address unless otherwise specified in notice, to secure, examine or submit bid/proposal documents, vendor pre-qualification and other forms; specifications/ blueprints; other information; and for opening and reading of bids at date and time specified above. School Construction Authority, 30-30 Thomson Avenue First Floor, Long Island City, NY 11101. Ricardo Forde (718) 752-5288, rforde@nycsca.org

m21-28

REMOVE AND INSTALL FLOORS – Competitive Sealed Bids – PIN# SCA09-12590D-1 – DUE 06-10-09 AT 2:30 P.M. – Madison High School (Brooklyn). Project Range: \$1,350,000.00 to \$1,424,000.00. Non-refundable bid document charge: \$100.00, certified check or money order only. Make payable to the New York City School Construction Authority. Bidders must be pre-qualified by the SCA.

Use the following address unless otherwise specified in notice, to secure, examine or submit bid/proposal documents, vendor pre-qualification and other forms; specifications/ blueprints; other information; and for opening and reading of bids at date and time specified above. School Construction Authority, 30-30 Thomson Avenue Long Island City, NY 11101. Lily Persaud (718) 752-5852 lpersaud@nycsca.org

Use the following address unless otherwise specified in notice, to secure, examine or submit bid/proposal documents, vendor pre-qualification and other forms; specifications/ blueprints; other information; and for opening and reading of bids at date and time specified above. Bellevue Hospital Center, Purchasing, Room #12 East 32 New York, NY 10016. Matthew Gaumer (212) 562-2887 matthew.gaumer@bellevue.nychhc.org

🖝 m27

🖝 m27

HEALTH AND MENTAL HYGIENE

AGENCY CHIEF CONTRACTING OFFICER

AWARDS

FILING OF PETITIONS, SERVICE OF LEGAL

PROCESS AND LEGAL PAPERS – Request for Proposals – PIN# 09PO189201R0X00 – AMT: \$611,270.00 – PIN# 09PO189201R0X00 - AMT: \$611,270.00 -TO: Gallagher and Co. Adjusters, Inc., 211 Olympia Boulevard, Staten Island, NY 10305.
EDRS MAINTENANCE - Sole Source - Available only from a single source - PIN# 09VR107001R0X00 -AMT: \$990,000.00 - TO: Vital Chek Network, Inc., 6 Cadillac Drive, Brentwood, TN 37207.
RYAN WHITE CARE SERVICES - Government to Government - PIN# 08AE206100R0X00 -AMT: \$39,000,000.00 - TO: County of Westchester, 148 Maritine Avenue, White Plains, NY 10601.

Maritine Avenue, White Plains, NY 10601.

SOLICITATIONS

SALE OF SPECIALTY FOOD FROM MOBILE FOOD **UNITS** – Competitive Sealed Proposals – Judgment required in evaluating proposals - PIN# CWP-2009-A – DUE 06-26-09 AT 3:00 P.M. – At various locations, Citywide. TELECOMMUNICATION DEVICÉ FOR THE DEAF (TDD) 212-504-4115

Services (Other Than Human Services)

Use the following address unless otherwise specified in vendor pre-qualification and other forms; specifications/ blueprints; other information; and for opening and reading of bids at date and time specified above. Parks and Recreation, The Arsenal-Central Park 830 Fifth Avenue, Room 407, New York, NY 10021. Gabrielle Ohayon (212) 360-1397, gabrielle.ohayon@parks.nyc.gov

m22-j5

SCHOOL CONSTRUCTION AUTHORITY

CONTRACT ADMINISTRATION

SOLICITATIONS

Construction / Construction Services

SCIENCE LAB UPGRADE - Competitive Sealed Bids -PIN# SCA09-12521D-1 – DUE 06-15-09 AT 2:30 P.M. – Foundations Academy (Brooklyn). Project Range:

m21-28

SMALL BUSINESS SERVICES

PROCUREMENT

SOLICITATIONS

Services (Other Than Human Services)

CITY-WIDE ECONOMIC DEVELOPMENT SERVICES **IN THE BROOKLYN NAVY YARD** – Sole Source Available only from a single source - PIN# 801SBS90116 -DUE 06-08-09 AT 3:00 P.M. - The New York City Department of Small Business Services intends to enter into sole source negotiations to purchase the above services from the Brooklyn Navy Yard Development Corporation, with experience and in-house expertise in a wide variety of economic development services. Any firm that believes it is qualified and has the in-house expertise to provide such services or would like to provide such services in the future is invited to do so. Please indicate your interest by letter to: Department of Small Business Šervices, 110 William Street, 7th Floor, New York, New York 10038. Daryl Williams, Agency Chief Contracting Officer, (212) 618-8731, dwilliams@sbs.nyc.gov

m26-j1

TRANSPORTATION

BRIDGES

SOLICITATIONS

Construction / Construction Services

CORRECTION: REHABILITATION OF BROOKLYN BRIDGE – Competitive Sealed Bids – PIN# 84108BKBR344 – DUE 06-12-09 AT 11:00 A.M. – CORRECTION: Contract documents available during the hours of 9:00 A.M. - 3:00 P.M. ONLY. Brooklyn Bridge Rehabilitation of Approach Spans and ramps and painting of the entire Bridge in the Boroughs of Manhattan and Brooklyn. Contract No. BRC270 C/P. Together with all work incidental theoret. This project C/P. Together with all work, incidental thereto. This project is Federally Aided and is subject to the provision of Title 23, U.S. code, as amended, and applicable New York State Statutes. In compliance with these provisions the minimum wages to be paid laborers and mechanics are included in wage schedules that are set out in the bid proposal.

Disadvantaged Business Enterprises (DBE) will be afforded full opportunity to submit bids and the City of New York hereby notifies all bidders that it will affirmatively insure that any contract entered into pursuant to this advertisement will be awarded to the lowest responsible bidder without discrimination on the basis of race, color, sex, sexual orientation, national origin, age or place of residence. Prospective bidder's attention is also directed to the requirements of schedule "H" in the proposal concerning DBE participation in the contract. The schedule of proposed DBE participation is to be submitted by the apparent low bidder within 10 business days after the date of opening of bids.

Non-compliance with the 10 day submittal requirement, the stipulations of Schedule "H" or submittal of bids in which any of the prices for lump sum or unit items are significantly unbalanced to the potential detriment of the Department may be cause for a determination of non-responsiveness and the rejection of the bid. The award of this contract is subject to the approval of the New York State Department of Transportation and the Federal Highway Administration.

This Contract is subjected to Apprenticeship Program Requirement as described in the Solicitation Materials.

A deposit of \$100.00 in the form of a certified check or money order made payable to New York City Department of Transportation is required to obtain Contract Bid/Proposal Documents. NO CASH ACCEPTED. Refund will be made only for Contract Bid/Proposal Documents that are returned in its original condition within 10 days after bid opening. Any persons delivering bid documents must enter the building located on the south side of the Building facing the Vietnam Veterans Memorial. All visitors must go through the building's security screening process. Bidders should allow extra time and ensure that proper government issued photo identification (i.e. Drivers License, Passport, Identification card) is available upon request. Please ensure that your company's address, telephone and fax numbers are submitted by your company (or messenger service) when picking up by your company (or messenger service) when picking up contract documents. For additional information please contact Walter Kulczycki P.E. at (212) 788-1928. B.I.N. 2-24001-9 and 2-26786-0 NYSDOT P.I.N. No. X751-06. Fed. Aid Project No. L1C0/L050-X751-063.

Vendor Source ID#: 58265.

Use the following address unless otherwise specified in notice, to secure, examine or submit bid/proposal documents, vendor pre-qualification and other forms; specifications/ blueprints; other information; and for opening and reading of bids at date and time specified above. Department of Transportation, Contract Management Unit, Office of the Agency Chief Contracting Officer 55 Water Street, Ground Floor, New York, NY 10041. Bid Window (212) 839-9435.

🖝 m27

AGENCY PUBLIC HEARINGS ON CONTRACT AWARDS

"These Hearings may be cablecast on NYC TV Channel 74 on Sundays, from 5:00 p.m. to 7:00 p.m. For more information, visit: www.nyc.gov/tv" NOTE: Individuals requesting Sign Language Interpreters should contact the **Mayor's Office of Contract Services, Public** Hearings Unit, 253 Broadway, 9th Floor, New York, N.Y. 10007, (212) 788-7490, no later than SEVEN (7) BUSINESS DAYS PRIOR TO THE PUBLIC HEARING. TDD users should call Verizon relay services.

Anyone who wishes to speak at this public hearing should request to do so in writing. The written request must be received by the Agency within 5 business days after publication of this notice. Written requests should be sent to Grace Fields-Mitchell, Supervisor for Consultant Contracts, Department of Parks & Recreation, Olmsted Center, Room 61, Flushing Meadows-Corona Park, Flushing, New York 11368. (Grace.fields-mitchell@parks.nyc.gov.) If The Department of Parks & Recreation receives no written requests to speak within the prescribed time, Parks & Recreation reserves the right not to conduct the public hearing.

m26-28

SPECIAL MATERIALS

CITY PLANNING COMMISSION

NOTICE

NOTICE OF COMPLETION OF THE DRAFT ENVIRONMENTAL IMPACT STATEMENT

53 West 53rd Street Project

Project Identification CEQR No. 09DCP004M ULURP Nos. 090432ZSM, 090431ZSM SEQRA Classification: Type I

Lead Agency City Planning Commission 22 Reade Street, 1W New York, NY 10007

Contact Person

Robert Dobruskin, AICP, Director (212) 720-3423 Environmental Assessment and Review Division New York City Department of City Planning

Pursuant to City Environmental Quality Review (CEQR), Mayoral Executive Order No. 91 of 1977, CEQR Rules of Procedure of 1991 and the regulations of Article 8 of the State Environmental Conservation Law, State Environmental Quality Review Act (SEQRA) as found in 6 NYCRR Part 617, a Draft Environmental Impact Statement (DEIS) has been prepared for the action described below. Copies of the DEIS are available for public inspection at the office of the undersigned. The proposal involves actions by the City Planning Commission and Council of the City of New York pursuant to Uniform Land Use Review Procedures (ULURP). A public hearing on the Draft Environmental Impact Statement (DEIS) will be held at a later date to be announced, in conjunction with the City Planning Commission's citywide public hearing pursuant to ULURP. Advance notice will be given of the time and place of the hearing. Written comments on the DEIS are requested and would be received and considered by the Lead Agency until the 10th calendar day following the close of the public hearing.

A. PROJECT DESCRIPTION

INTRODUCTION

The proposed project at 53 West 53rd Street would create a new building near the western end of the Midtown block bounded by West 53rd and 54th Streets and Fifth Avenue and Avenue of the Americas. The approximately 786,562 gross-square-foot (gsf), 1,250-foot-tall building would provide approximately 68,097 gsf for The Museum of Modern Art (MoMA), including gallery, storage, and mechanical space; between 518,645 and 618,465 gsf of residential space; and between 100,000 and 200,000 gs of hotel space. The project is expected to have an approximately 44-month construction period and be complete by 2013.

To develop the proposed building, W2005/Hines West Fifty-Third Realty, LLC (the applicant) is seeking two special permits, which require approval from the New York City Planning Commission (CPC) and are subject to review under the Uniform Land Use Review Procedure (ULURP) and City Environmental Quality Review (CEQR). The New York City Department of City Planning (DCP) is acting as the CEQR lead agency for this proposal.

Absent approval of the proposed actions, the applicant would develop either of two as-of-right projects, which could be built without any discretionary approvals: the Previously Approved Project or the Expanded Development Scenario, which are described below under "Analysis Framework for Environmental Review.' • m27

elements which are required to be included in the City's CD/ARRA submission. HUD also clarified that the submission is actually a substantial amendment to the 2008 Consolidated Plan. The City has incorporated the additional required elements into a document entitled "Proposed Amendment to the 2008 Consolidated Plan". Please note that the programs and allocations originally identified for CD/ARRA funding have not changed.

On Wednesday, May 27th, the City's Proposed Amendment to the 2008 Consolidated Plan document will be available, one copy per person or organization, at the following locations:

The Department of City Planning
The Book StoreThe Office of Management and Budget
75 Park Place, 8th Floor Reception Area
New York, New York 10007
10:00 A.M. - 4:00 P.M.The Office of Management and Budget
75 Park Place, 8th Floor Reception Area
New York, New York 10007
10:00 A.M. - 5:00 P.M.

In addition, on Wednesday, May 27, 2009 at 10:00 A.M. an Adobe PDF version of the amendment will be available for free downloading from the internet via the Department of City Planning's website at:

http://www.nyc.gov/html/dcp/html/resource/consol.shtml#cp. Written comments on the proposed changes should be directed to Charles V. Sorrentino, Consolidated Plan Coordinator, Department of City Planning, 22 Reade Street, 4th Floor, New York, New York 10007 by (close of business) June 3, 2009, Mr. Sorrentino can be reached at (212) 720-3337, email: <u>csorren@planning.nyc.gov</u>. In its initial public notice regarding the CD/ARRA proposal, the City provided a 30-day comment period which would have ended on June 4, 2009. However, HUD has now allowed for a 7-day comment period in recognition that the CD/ARRA submission is due on June 5, 2009.

City of New York:

Amanda M. Burden, Director, Department of City Planning Mark Page, Budget Director, Office of Management and Budget

m26-j3

COMPTROLLER

NOTICE

NOTICE OF ADVANCE PAYMENT OF AWARDS PURSUANT TO THE STATUTES IN SUCH cases made and provided, notice is hereby given that the Comptroller of the City of New York, will be ready to pay, at 1 Centre St., Rm. 629, New York, NY 10007 on 6/03/09, to the person or persons legally entitled an amount as certified to the Comptroller by the Corporation Counsel on damage parcels, as follows:

Damage Parcel No. 1 2,2A,3,3A,4,4A, & 5	Block 2287 2301	Lot 1 p/o 1, bed of North 10th Street, 50 bed of North 10th Street, 60 bed of North 10th and 70
---	-----------------------	--

Acquired in the proceeding, entitled: Bushwick Inlet Phase II subject to any liens and encumbrances of record on such property. The amount advanced shall cease to bear interest on the specified date above.

William C. Thompson, Jr. Comptroller

m18-j3

WATER BOARD

NOTICE

•

PUBLIC NOTICE IS HEREBY GIVEN that the New York City Water Board will consider an increase in the rate charged for water supply made available to customers outside of New York City from either the Croton or Catskill/Delaware systems of the Water Supply System of the City of New York (the "System"). The basis for this increase is contained in a report prepared by the Amawalk Consulting Group LLC, Rate Consultant to the Board, which sets forth the unit cost of water supply for facilities north of the City for the fiscal year beginning July 1, 2009.

Specifically, it is proposed that the following rate changes become effective as of July 1, 2009:

PARKS AND RECREATION

PUBLIC HEARINGS

CANCELLATION OF PUBLIC HEARING

NOTICE IS HEREBY GIVEN that a Contract Public Hearing will be held on Thursday, May 28, 2009, in Spector Hall, 22 Reade Street, Main Floor, Borough of Manhattan, commencing at 10:00 A.M. on the following:

IN THE MATTER of a proposed contract between the City of New York Parks and Recreation and Prospect Park Alliance, 95 Prospect Park West, Brooklyn, NY 11215, to provide Construction Supervision Services for the Reconstruction of the Vanderbilt Street Playground and Surrounding Landscape located at the intersection of Vanderbilt Street and Prospect Park Southwest in Prospect Park, Borough of Brooklyn. The contract amount shall be \$129,092.25. The contract term shall be 365 Consecutive Calendar Days from date of the written notice to proceed. PIN #: 8462008B073S01.

The proposed contractor has been selected as a Sole Source Procurement, pursuant to Section 3-05 of the Procurement Policy Board Rules.

A draft copy of the proposed contract is available for public inspection at the City of New York Parks and Recreation, Consultant Procurement Unit, Room 61, Olmsted Center, Flushing Meadows-Corona Park, Queens, New York 11368, from May 15, 2009 to May 28, 2009, excluding Saturdays, Sundays and Holidays, from 9:00 A.M. to 4:00 P.M.

CITY PLANNING

NOTICE

OFFICE OF MANAGEMENT AND BUDGET

NOTICE OF PROPOSED PROGRAM CHANGES TO THE 2008 CONSOLIDATED PLAN SUPPLEMENTAL NOTICE OF PROPOSED EXPENDITURE FOR COMMUNITY DEVELOPMENT PROGRAM FUNDING UNDER THE AMERICAN RECOVERY AND REINVESTMENT ACT OF 2009

TO ALL AGENCIES, COMMUNITY BOARDS, GROUPS AND PERSONS

On May 4, 2009, the City published a notice regarding the availability of the City's proposal for the expenditure of Community Development (CD) funds under the American Recovery and Reinvestment Act of 2009 (ARRA). Subsequently, the Department of Housing and Urban Development (HUD) released its "Notice of Program Requirements for Community Development Block Grant Program Funding Under the American Recovery and Reinvestment Act of 2009". The notice identified additional

- The regula water suppl to users outside the City that is within the allowance quantities set forth in Section 24-360 of the Administrative Code of the City of New York, will be increased from \$900.31 per million gallons ("MG") to an amount not to exceed \$922.23 per MG.
- The rate for water supply provided to users outside the City that is in excess of the allowance quantities set forth in Section 24-360 of the Administrative Code of the City of New York will be continued at a level equal to the in-City metered rate which, as of July 1, 2008, has been increased from \$3,088.24 to \$3,486.62 per MG.

Therefore, in accordance with Section 1045-j(3) of the Public Authorities Law, a public hearing will be held as follows:

Tuesday, June 16, 2009, at 1:00 P.M., in the 2nd Floor Training Room of the New York City Department of Environmental Protection's Bureau of Water Supply Sutton Park Office, located at 465 Columbus Avenue, Valhalla, New York 10595.

Interested parties who wish to obtain copies of the Rate Consultant's report concerning the cost of supplying water to upstate customers or who wish to give comments to the Board should contact Kevin Kunkle, New York City Water Board, One Lefrak City, 59-17 Junction Boulevard, 8th Floor, Flushing, New York 11373-5108, telephone (718) 595-3601, e-mail: kkunkle@dep.nyc.gov. m22-29

m22-29

READER'S GUIDE

The City Record (CR) is, published each business day and includes notices of proposed New York City procurement actions, contract awards, and other procurement-related information. Solicitation notices for most procurements valued at or above \$100,000 for information technology and for construction and construction related services, above \$50,000 for other services, and above \$25,000 for other goods are published for at least one day. Other types of procurements, such as sole source, require notice in the City Record for five consecutive days. Unless otherwise specified, the agencies and offices listed are open for business Mondays thru Fridays from 9:00 A.M. to 5:00 P.M. except legal holidays.

NOTICE TO ALL NEW YORK CITY CONTRACTORS

The New York State Constitution ensures that all laborers. workers or mechanics employed by a contractor or subcontractor doing public work are to be paid the same wage rate that prevails in the trade where the public work is being done. Additionally, New York State Labor Law §§ 220 and 230 provide that a contractor or subcontractor doing public work in construction or building service must pay its employees no less than the prevailing wage. Section 6-109 (the Living Wage Law) of the New York City Administrative Code also provides for a "living wage", as well as prevailing wage, to be paid to workers employed by City contractors in certain occupations. The Comptroller of the City of New York is mandated to enforce prevailing wage. Contact the NYC Comptrollers Office at www.comptroller.nyc.gov, click on Labor Law Schedules to view rates.

New York City's "Burma Law" (Local Law No. 33 of 1997) No Longer to be Enforced. In light of the United States Supreme Court's decision in <u>Crosby v. National Foreign</u> <u>Trade Council</u>, 530 U.S. 363 (2000), the City has determined that New York City's Local Law No. 33 of 1997 (codified in Administrative Code Section 6-115 and Charter Section 1524), which restricts City business with banks and companies doing business in Burma, is unconstitutional. This is to advise, therefore, that the language relating to Burma contained in existing New York City contracts may not be enforced.

CONSTRUCTION/CONSTRUCTION SERVICES OR CONSTRUCTION RELATED SERVICES

The City of New York is committed to achieving excellence in the design and construction of its capital program, and building on the tradition of innovation in architecture and engineering that has contributed to the City's prestige as a global destination.

VENDOR ENROLLMENT APPLICATION

New York City procures approximately \$7 billion worth of goods, services, construction and construction-related services every year. The NYC Procurement Policy Board Rules require that agencies primarily solicit from established mailing lists called bidder/proposer lists. To register for these lists--free of charge-, prospective suppliers should fill out and submit the NYC-FMS Vendor Enrollment application.

- Online at http://nyc.gov/selltonyc
- To request a hardcopy application, call the Vendor Enrollment Center at (212) 857-1680. Attention Existing Suppliers:

Even if you already do business with NYC agencies, be sure to fill out an application. We are switching over to citywide, centralized Bidders Lists instead of the agency-specific lists previously used to issue notices about upcoming contract opportunities. To continue receiving notices of New York City contract opportunities, you must fill out and submit a NYC-FMS Vendor Enrollment application.

If you are uncertain whether you have already submitted an application, call us at $\left(212\right)$ 857-1680.

SELLING TO GOVERNMENT TRAINING WORKSHOP New and experienced vendors are encouraged to register for

NON-MAYORAL ENTITIES

The following agencies are not subject to Procurement Policy Board rules and do not follow all of the above procedures: City University, Department of Education, Metropolitan Transportation Authority, Health & Hospitals Corporation, Housing Authority. Suppliers interested in applying for inclusion on bidders list should contact these entities directly (see Vendor Information Manual) at the addresses given.

PUBLIC ACCESS CENTER

The Public Access Center is available to suppliers and the public as a central source for supplier-related information through on-line computer access. The Center is located at 253 Broadway, 9th floor, in lower Manhattan, and is open Monday through Friday from 10:00 A.M to 3:00 P.M. For information, contact the Mayor's Office of Contract Services

ATTENTION: NEW YORK CITY MINORITY AND WOMEN OWNED BUSINESS ENTERPRISES

Join the growing number of Minority and Women Owned Business Enterprises (M/WBEs) that are competing for New York City's business. In order to become certified for the program, your company must substantiate that it: (1) is at least fifty-one percent (51%) owned, operated and controlled by a minority or woman and (2) is either located in New York City or has a significant tie to New York City's business community. To obtain a copy of the certification application and to learn more about the program, contact the New York City Department of Small Business Services, 110 William Street, 2nd Floor, New York, New York 10038 (212) 513-6311.

PROMPT PAYMENT

at (212) 788-0010.

It is the policy of the City of New York to pay its bills promptly. The Procurement Policy Board Rules generally require that the City pay its bills within 30 days after the receipt of a proper invoice. The City now pays interest on all late invoices. The grace period that formerly existed was eliminated on July 1, 2000. However, there are certain types of payments that are not eligible for interest. These are listed in Section 4-06 of the Procurement Policy Board Rules. The Comptroller and OMB determine the interest rate on late payments twice a year, in January and in July.

PROCUREMENT POLICY BOARD RULES

The Rules may also be accessed on the City Website, http://nyc.gov/selltonyc

COMMON ABBREVIATIONS USED IN THE CR

The CR contains many abbreviations. Listed below are simple explanations of some of the most common ones appearing in the CR:

- AB Acceptable Brands List
- ACAccelerated Procurement
- AMTAmount of Contract
- BLBidders List CSB.....Competitive Sealed Bidding
 - (including multi-step)
- CB/PQ......CB from Pre-qualified Vendor List CPCompetitive Sealed Proposal
- (including multi-step)
- $CP\!/PQ \ldots CP \text{ from } Pre-qualified \ Vendor \ List$
- CRThe City Record newspaper
- DA......Date bid/proposal documents available
- DUEBid/Proposal due date; bid opening date EMEmergency Procurement
- IGIntergovernmental Purchasing
- LBE.....Locally Based Business Enterprise
- M/WBEMinority/Women's Business Enterprise
- NA.....Negotiated Acquisition
- NOTICE....Date Intent to Negotiate Notice was published in CR
- OLB.....Award to Other Than Lowest Responsible & Responsive Bidder/Proposer
- PIN.....Procurement Identification Number
- PPBProcurement Policy Board
- PQ.....Pre-qualified Vendors List
- RS.....Source required by state/federal law or grant
- SCEService Contract Short-Term Extension
- DPDemonstration Project SSSole Source Procurement
- ST/FED.....Subject to State &/or Federal requirements

NA/9New contractor needed for changed/additional
work
NA/10Change in scope, essential to solicit one or
limited number of contractors
NA/11Immediate successor contractor required due to
termination/default
For Legal services only:
NA/12Specialized legal devices needed; CP not
advantageous
WASolicitation Based on Waiver/Summary of
Circumstances (Client Services/BSB or CP
only)
WA1Prevent loss of sudden outside funding
WA2Existing contractor unavailable/immediate need
WA3Unsuccessful efforts to contract/need continues
$IG \dots \dots \textbf{Intergovernmental Purchasing} \ (award \ only)$
IG/FFederal
IG/SState
IG/OOther
EMEmergency Procurement (award only) An
unforeseen danger to:
EM/ALife
EM/BSafety
EM/CProperty
EM/DA necessary service
ACAccelerated Procurement/markets with
significant short-term price fluctuations
${\it SCE} \dots \dots {\it Service} \ {\it Contract} \ {\it Extension/} in {\it sufficient} \ time;$
necessary service; fair price
Award to Other Than Lowest Responsible & Responsive
Bidder or Proposer/Reason (award only)
OLB/aanti-apartheid preference
OLB/blocal vendor preference
OLB/crecycled preference
OLB/dother: (specify)
HOW TO READ CR PROCUREMENT NOTICES
Procurement Notices in the CR are arranged by
alphabetically listed Agencies, and within Agency, by Division if any. The notices for each Agency (or Division)
are further divided into three subsections: Solicitations,

SAMPLE NOTICE:

Awards; and Lists & Miscellaneous notices. Each of these

Notices of Public Hearings on Contract Awards appear at

the end of the Procurement Section. At the end of each

specific address to contact to secure, examine and/or to

specifications, and other information, as well as where bids

will be publicly opened and read. This address should be

used for the purpose specified UNLESS a different one is

given in the individual notice. In that event, the directions

in the individual notice should be followed. The following is

a SAMPLE notice and an explanation of the notice format

Agency (or Division) listing is a paragraph giving the

submit bid or proposal documents, forms, plans,

subsections separately lists notices pertaining to Goods,

POLICE

used by the CR.

DEPARTMENT OF YOUTH SERVICES

SOLICITATIONS

Services, or Construction.

Services (Other Than Human Services)

BUS SERVICES FOR CITY YOUTH PROGRAM – Competitive Sealed Bids – PIN# 056020000293 – DUE 04-21-03 AT 11:00 A.M.

Use the following address unless otherwise specified in notice, to secure, examine or submit bid/proposal documents, vendor pre-qualification and other forms; specifications/blueprints; other information; and for opening and reading of bids at date and time specified above.

NYPD, Contract Administration Unit, 51 Chambers Street, Room 310, New York, NY 10007. Manuel Cruz (646) 610-5225.

- 🖝 m27-30
- EXPLANATION

EAPLA

a free training course on how to do business with New York City. "Selling to Government" workshops are conducted by the Department of Small Business Services, 110 William Street, New York, NY 10038. Morning and afternoon sessions are convened on the first Tuesday of each month. For more information, and to register, call (212) 618-8845.

PRE-QUALIFIED LIST

New York City procurement policy permits agencies to develop and solicit from pre-qualified lists of vendors, under prescribed circumstance. When it is decided by an agency to develop a pre-qualified list, criteria for pre-qualification must be clearly explained in the solicitation and notice of the opportunity to pre-qualify for that solicitation must be published in at least five issues of the *CR*.

Information and qualification questionnaires for inclusion on such list may be obtained directly from the Agency Chief Contracting Officer at each agency, (see Vendor Information Manual). A completed qualification Questionnaire may be submitted to the Chief Contracting Officer at any time, unless otherwise indicated and action (approval or denial) shall be taken by the agency within 90 days from the date of submission. Any denial or revocation of pre-qualified status can be appealed to the Office of Administrative Trials and Hearings, (OATH), Section 3-11 of the Procurement Policy Board Rules describes the criteria for the general use of prequalified lists.

KEY TO METHODS OF SOURCE SELECTION

The Procurement Policy Board (PPB) of the City of New York has by rule defined the appropriate methods of source selection for City procurement and reasons justifying their use. The CR procurement notices of many agencies include an abbreviated reference to the source selection method utilized. The following is a list of those methods and the abbreviations used:

CSB.....Competitive Sealed Bidding (including multi-step)

Special Case Solicitations/Summary of Circumstances:

CP.....Competitive Sealed Proposal (including multi-step)

CP/1Specifications not sufficiently definite

CP/2Judgement required in best interest of City

CP/3Testing required to evaluate

CB/PQ/4

$CP/PQ/4\ldots CB$ or CP from Pre-qualified Vendor List/

Advance qualification screening needed

DP.....Demonstration Project

SS.....Sole Source Procurement/only one source

RS.....Procurement from a Required Source/ST/FED

NA.....Negotiated Acquisition

For ongoing construction project only:

NA/8.....Compelling programmatic needs

г	U.	ப	UĿ	Dr	1 - 1	٩n	11	(LE)	Ν.	T

DEPARTMENT OF YOUTH SERVICES SOLICITATIONS

ITEM

Services (Other Than Human Services)

BUS SERVICES FOR CITY YOUTH PROGRAM CSB PIN # 056020000293 DUE 04-21-03 AT 11:00 am

Use the following address unless otherwise specified in notice, to secure, examinesubmit bid/proposal documents; etc. Name of contracting agency

Name of contracting division

Type of Procurement action

Category of procurement

Short Title

Method of source selection Procurement identification number Bid submission due 4-21-03 by 11:00 am; bid opening date/time is the same.

Paragraph at the end of Agency Division listing giving contact information, or submit bid/information or and Agency Contact address

NYPD, Contract Administration Unit 51 Chambers Street, Room 310 New York, NY 10007. Manuel Cruz (646) 610-5225.

Indicates New Ad

Date that notice appears in City Record

NUMBERED NOTES

m27-30

Numbered Notes are Footnotes. If a Numbered Note is referenced in a notice, the note so referenced must be read as part of the notice. **1.** All bid deposits must be by company certified check or money order made payable to Agency or Company.