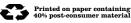


THE CITY RECOR

Official Journal of The City of New York

PRICE \$4.00



VOLUME CXXXVI NUMBER 96

TUESDAY, MAY 19, 2009

	Housing Preservation and Development 2143
TABLE OF CONTENTS	Police
PUBLIC HEARINGS & MEETINGS	Auction2144
City Council	PROCUREMENT
City Planning Commission	Office of Actuary
Community Boards2142	Office of Actuary
Employees' Retirement System	Citywide Administrative Services 2144
Landmarks Preservation Commission2142	Division of Municipal Supply Services 2144
Youth and Community Development $\dots 2143$	Vendor Lists
PROPERTY DISPOSITION	Design and Construction2144
Citywide Administrative Services 2143	Contract Section

Education
Division of Contracts and Purchasing 2145
Employees' Retirement System2145
Fire
Health and Hospitals Corporation $\dots .2145$
Health and Mental Hygiene
Agency Chief Contracting Officer2145
Homeless Services
$Office\ of\ Contracts\ and\ Procurement\ .\ .2146$
Housing Authority
Purchasing Division
Housing Preservation and Development 2146
Police
Equipment Section

$School\ Construction\ Authority\ \dots\dots2146$
Contract Administration
Contract Services
Procurement
SPECIAL MATERIALS
Comptroller
Small Business Services
Changes in Personnel
LATE NOTICES
Board of Standards and Appeals $\dots 2147$
Aging2148
Correction
Homeless Services
Financial Information Services Agency .2148
Information Technology and
Telecommunication

THE CITY RECORD

Division of Municipal Supply Services 2143

MICHAEL R. BLOOMBERG, Mayor

Economic Development Corporation ...2144

MARTHA K. HIRST, Commissioner, Department of Citywide Administrative Services, ELI BLACHMAN, Editor of The City Record.

Published Monday through Friday, except legal holidays by the Department of Citywide Administrative Services of the City of New York under Authority of Section 1066 of the New York City Charter.

Subscription–\$500 a year; daily, \$4.00 a copy (\$5.00 by mail) POSTMASTER: Send address changes to THE CITY RECORD, 1 Centre Street, Room 2208, New York, N.Y. 10007 - 1602

Periodicals Postage Paid at New York, N.Y.

Editorial Office 1 Centre Street, Room 2208 New York N.Y. 10007-1602 Telephone (212) 669-8252

Subscription Changes/Information 1 Centre Street, Room 2208 New York N.Y. 10007-1602 Telephone (212) 669-8252

The City of New York Home Page provides Internet access via the WORLD WIDE WEB to solicitations and awards http://www.nyc.gov/cityrecord

PUBLIC HEARINGS AND MEETINGS

See Also: Procurement; Agency Rules

CITY COUNCIL

PUBLIC HEARINGS

NOTICE IS HEREBY GIVEN THAT the Council has scheduled the following public hearing on the matters indicated below:

The Subcommittee on Zoning and Franchises will hold a public hearing on the following matters in the Council Chambers, City Hall, New York City, New York 10007, commencing at 10:00 A.M. on Thursday, May 21,

DOCK STREET - DUMBO

BROOKLYN CB - 2 C 090181 ZMK Application submitted by Two Trees Management Company pursuant to Sections 197-c and 201 of the New York City Charter for an amendment of the Zoning Map, Section No. 12d:

- changing from an M1-2 District to an M1-2/R8 1. District property bounded by Water Street, a line 230 feet westerly of Main Street, Front Street, and Dock Street; and
- establishing a Special Mixed Use District (MX-2) 2. within the area bounded by Water Street, a line 230 feet westerly of Main Street, Front Street, and Dock

as shown on a diagram (for illustrative purposes only) dated November 17, 2008.

DOCK STREET - DUMBO C 090183 ZSK **BROOKLYN CB - 2**

Application submitted by Two Trees Management Company pursuant to Sections 197-c and 201 of the New York City Charter for the grant of a special permit pursuant to Section 74-512 of the Zoning Resolution to allow a public parking garage with a maximum capacity of 465 spaces including 129 accessory spaces, and to allow 37,599 square feet of floor space up to a height of 23 feet above base plane level to be exempted from the definition of floor area as set forth in Section 12-10 (DEFINITIONS) in connection with a proposed mixed use development on property located on the easterly side of Dock Street between Front Street and Water Street (Block 36, Lots 1, 3, 14, 49, 52 and 53), in an M1-2/R8 (MX-2) District, with a general large-scale development (Block 36, Lots 1, 3, 14, 15, 16, 40, 49, 52 and 53, and Block 26, Lots 33 and 38), in M1-2/R8 (MX-2), M1-2/R8A (MX-2), and M3-1 Districts.

DOCK STREET - DUMBO

C 090184 ZSK **BROOKLYN CB - 2** Application submitted by Two Trees Management Company

pursuant to Sections 197-c and 201 of the New York City Charter for the grant of a special permit pursuant to Section 74-743 of the Zoning Resolution to modify the regulations of Section 23-851 (Minimum Dimension of Inner Courts), Section 23-86 (Minimum Distance Between Legally Required Windows and Lot Lines), Section 25-533 (Required rear yard equivalents), Section 43-28 (Special Provisions for Through Lots) and Section 123-66 (Height and Setback Regulations) to facilitate a mixed use development on property located on the easterly side of Dock Street between Front Street and Water Street (Block 36, Lots 1, 3, 14, 59, 52 and 53), in an M1-2/R8 (MX-2) District, within a general large-scale development (Block 36, Lots 1, 3, 14, 15, 16, 40, 49, 52, and 53, and Block 26, Lots 33 and 38), in M1-2/R8 (MX-2), M1-2/R8A (MX-2), and M3-1 Districts.

DOCK STREET SCHOOL BROOKLYN CB - 2

20095229 SCK

Application pursuant to Section 1732 of the New York School Construction Authority Act, concerning the proposed site selection for a new, approximately 300-Seat Intermediate School Facility, to be located at Block 36, Lots 1, 3, 14, 49, 52 and 53, Borough of Brooklyn, Community School District No. 13.

m15-21

■ HEARINGS

HEARING BY THE COMMITTEE ON RULES, PRIVILEGES AND ELECTIONS

THE COMMITTEE ON RULES, PRIVILEGES AND ELECTIONS WILL HOLD A HEARING ON WEDNESDAY, MAY 20, 2009, AT 11:30 A.M. IN THE COUNCIL CHAMBERS, CITY HALL, NEW YORK, NEW YORK 10007 ON THE FOLLOWING MATTERS:

- M-1390, Communication from the Public Advocate submitting the name of Karen A. Phillips for reappointment as a member of the New York City Planning Commission ("CPC") pursuant to §§ 31 and 192(a) of the New York City Charter. Should Ms. Phillips receive the advice and consent of the Council, she will serve for the remainder of a fiveyear term that expires on June 30, 2010.
- M-1424. Communication from the Staten Island Borough President submitting the name of Rayann Besser for appointment as a member of the **New** York City Planning Commission ("CPC") pursuant to §§ 31 and 192(a) of the New York City Charter. Should Ms. Besser receive the advice and consent of the Council, she will succeed John Merolo and serve the remainder of a five-year term that expires on June 30, 2011.

AND SUCH OTHER BUSINESS AS MAY BE NECESSARY

A Calendar of speakers will be established in advance. Persons interested in being heard should write to the Honorable Christine C. Quinn, Speaker of the City Council, City Hall, New York, New York 10007, setting forth their name, representation and viewpoints.

> Michael M. McSweeney City Clerk, Clerk of the Council

> > m15-20

CITY PLANNING COMMISSION

■ PUBLIC HEARINGS

NOTICE IS HEREBY GIVEN THAT RESOLUTIONS have been adopted by the City Planning Commission scheduling public hearings on the following matters to be held at Spector Hall, 22 Reade Street, New York, New York, on Wednesday, May 20, 2009, commencing at 10:00 A.M.

BOROUGH OF MANHATTAN Nos. 1, 2 & 3 ARC RAILROAD PASSENGER STATION No. 1

CDs 4 & 5

N 090262 ZSM

IN THE MATTER OF an application submitted by the Port Authority of New York and New Jersey, pursuant to Section 201 of the New York City Charter for an amendment of the Zoning Resolution of the City of New York relating to Section 74-62 (Railroad Passenger Stations) in Community Districts 4 and 5, Borough of Manhattan.

Matter in <u>underline</u> is new, to be added; Matter in strikeout is to be deleted; Matter with # # is defined in Section 12-10; * * indicates where unchanged text appears in the Zoning Resolution

Article VII

Chapter 4

Special Permits by the City Planning Commission

PUBLIC SERVICE OR TRANSPORTATION **FACILITIES**

74-62

Railroad Passenger Stations

- In all districts, the City Planning Commission may permit the construction of railroad passenger stations, provided that the following findings are
 - that the principal access for such #use# is (a1)not located on a local #street#:
 - (b2)that such #use# is so located as to draw a minimum of vehicular traffic to and through local #streets# in #residential# areas: and
 - that vehicular entrances and exits for (e3)such #use# are provided separately and are located not less than 50 feet apart.

The City Planning Commission may prescribe appropriate conditions and safeguards to minimize adverse effects on the character of the surrounding area, including requirements for shielding of floodlights or surfacing of access roads or driveways.

In addition, the Commission shall require the provision of adequate #accessory# off-street parking spaces necessary to prevent the creation of traffic congestion caused by the curb parking of vehicles generated by such #use#, and shall determine the required spaces in accordance with the purposes established in this Resolution with respect to other major traffic-generating facilities. The Commission shall require, in any event, not less than 20 spaces for the temporary parking of automobiles, and three spaces for buses.

In Community Districts 4 and 5 in the Borough of Manhattan, the City Planning Commission may permit the construction of railroad passenger stations and ventilation facilities or other facilities or services used or required in connection with such railroad passenger station or in connection with an underground railroad right-of-way that provides access to such railroad passenger station, and may permit waivers of applicable #bulk# regulations, other than the #floor area ratio#, in connection with such ventilation facilities, or other facilities or services, provided that the following findings are made:

- (1) that the principal access for such railroad passenger station is not located on a local #street#
- (2) that such railroad passenger station is so located as to draw a minimum of vehicular traffic to and through local #streets# in #residential# areas;
- (3) that any vehicular entrances and exits for such railroad passenger station are provided separately and are located not less than 50 feet apart;
- (4) that the locations of at-grade entrances to such railroad passenger station are well situated in relation to existing at-grade pedestrian circulation patterns;
- (5) that any below-grade pedestrian
 circulation elements provided in
 connection with the railroad passenger
 station are well integrated with any
 existing or planned below-grade
 pedestrian circulation networks providing
 connections to and from other
 transportation facilities; and
- (6) for ventilation facilities or other facilities or services used or required in connection with a railroad passenger station or in connection with an underground railroad right-of-way that provides access to a railroad passenger station, that:
 - (i) any #bulk# modifications are the minimum necessary for the proper operation of the facility; and
 - (ii) that the design of the facility will blend harmoniously with the surrounding area.

Railroad passenger station entrances provided pursuant to paragraph (b)(4) of this Section and railroad passenger station emergency access stairs, located within #publicly accessible open areas# of #zoning lots# subject to the provisions of Section 81-542 (Retention of floor area bonus for plazas or other public spaces), shall be permitted obstructions within such #publicly accessible open areas#, provided that the Commission finds that any encroachment within such #publicly accessible open areas# by such entrances or emergency access stairs will facilitate improved pedestrian circulation to, from and within the proposed railroad passenger station

The special permit shall provide that such #publicly accessible open area# shall be designed and improved in connection with the installation of entrances or railroad passenger station emergency access stairs pursuant to a site plan accepted by the Chairperson of the City Planning Commission. The proposed site plan shall be referred to the affected Community Board, the local Council Member and the Borough President. The Chairperson shall not accept such site plan prior to sixty days after such referral. A #publicly accessible open area# improved pursuant to an accepted site plan shall be deemed to be certified pursuant to Section 37-625 (Design changes) and the standards set forth $\underline{therein.\ Subsequent\ modifications\ of\ the\ site\ plan}$ for such #publicly accessible open area#, including modifications involving the co-location of transportation facility entrances, shall be subject to this paragraph. An application to modify the site plan to facilitate the co-location of railroad passenger station entrances may be filed by the transportation agency seeking to co-locate a transportation facility entrance in the #publicly accessible open area# or by the property owner. Such application shall include evidence of consultation with any transportation agency with existing or planned facilities located in the #publicly accessible open area#. The modified site plan shall also be referred to such transportation agency by the Chairperson for comment.

The City Planning Commission may prescribe appropriate conditions and safeguards to minimize pedestrian and vehicular congestion and to minimize adverse effects on the character of the surrounding area, including requirements for shielding of floodlights, surfacing of access roads or driveways, mitigation of pedestrian impacts, signage requirements, or screening or placement of the facilities or services permitted pursuant to paragraph (b) this Section.

No. 2

CDs 4 & 5 C 090263(A) ZSM IN THE MATTER OF an application submitted by the Port of Authority of New York and New Jersey and the New Jersey Transit pursuant to Sections 197-c and 201 of the New York City Charter and proposed for modification pursuant to Section 2-06(c)(1) of the Uniform Land Use Review Procedure

for the grant of a special permit pursuant to Section 74-62(b)* of the Zoning Resolution to allow:

- to allow the construction of a railroad passenger station and ventilation facilities or other facilities or services used or required in connection with such railroad passenger station or in connection with an underground railroad right-of-way that provides access to such railroad passenger station; and
- to modify the height and setback requirements of Section 43-43 for two proposed ventilation facilities on property located on Block 674, Lot 1 and Block 784, Lot 54, in M1-6 and M2-3 Districts;

in connection with a proposed railroad passenger station and ventilation facilities or other facilities or services used or required, within the area generally bounded by West 35th Street, Broadway, Avenue of the Americas, West 33rd Street and Ninth Avenue, West 34th Street, Ninth Avenue, West 33rd Street and Tenth Avenue, and West 29th Street, Eleventh Avenue, West 28th Street and Twelfth Avenue, in C5-2, C6-4, C6-4.5, C6-4M, C6-6, M1-6 and M2-3 Districts, partially within the Special Hudson Yards, Special Midtown and Special Garment Center Districts.

*Note: Section 74-62 is proposed to be change under a related concurrent application N 090263 ZRM for an amendment of the Zoning Resolution.

Plans for this proposal are on file with the City Planning Commission and may be seen in Room 3N, 22 Reade Street, New York, N.Y. 10007.

NOTE: A May 2009 environmental review technical memorandum has been prepared for this modified application. The technical memorandum concludes that the modified application would not result in any new or different significant adverse impacts than for the designs considered in the January 2009 NEPA FEIS and January 2009 Technical Memorandum.

No. 3

4 & 5 C 090263 ZSM

IN THE MATTER OF an application submitted by the Port of Authority of New York and New Jersey and the New Jersey Transit pursuant to Sections 197-c and 201 of the New York City Charter for the grant of a special permit pursuant to Section 74-62(b)* of the Zoning Resolution to allow:

- 3. to allow the construction of a railroad passenger station and ventilation facilities or other facilities or services used or required in connection with such railroad passenger station or in connection with an underground railroad right-of-way that provides access to such railroad passenger station; and
- 4. to modify the height and setback requirements of Section 43-43 for two proposed ventilation facilities on property located on Block 674, Lot 1 and Block 784, Lot 54, in M1-6 and M2-3 Districts;

in connection with a proposed railroad passenger station and ventilation facilities or other facilities or services used or required, within the area generally bounded by West 35th Street, Broadway, Avenue of the Americas, West 33rd Street and Ninth Avenue, West 34th Street, Ninth Avenue, West 33rd Street and Tenth Avenue, and West 29th Street, Eleventh Avenue, West 28th Street and Twelfth Avenue, in C5-2, C6-4, C6-4.5, C6-4M, C6-6, M1-6 and M2-3 Districts, partially within the Special Hudson Yards, Special Midtown and Special Garment Center Districts.

*Note: Section 74-62 is proposed to be change under a related concurrent application N 090263 ZRM for an amendment of the Zoning Resolution.

Plans for this proposal are on file with the City Planning Commission and may be seen in Room 3N, 22 Reade Street, New York, N.Y. 10007.

Nos. 4, 5 & 6 PIERS 92 AND 94 No. 4

CD 4 C 090220 PPM

IN THE MATTER OF an application submitted by the New York City Department of Small Business Services, pursuant to Section 197-c of the New York City Charter, for the disposition of two (2) city-owned properties located at Piers 92 and 94, westerly of route 9A (Miller Highway) between West 51st and 55th streets (Block 1109, Lots 5 and 30) and p/o Marginal Street, Wharf or Place), pursuant to zoning.

No. 5

CD 04 C 090221 ZSM

IN THE MATTER OF an application submitted by the New York City Economic Development Corporation and MMPI Piers LLC pursuant to Sections 197-c and 201 of the New York City Charter for the grant of a special permit pursuant to Section 74-41 of the Zoning Resolution to allow a trade exposition facility with a rated capacity in excess of 2,500 persons within an existing building at Piers 92 and 94, westerly of Route 9A (Miller Highway) between West 51st Street and West 55th Streets (Block 1109, Lots 5 and 30, and p/o Marginal Street Wharf or Place), in an M2-3 District.

Plans for this proposal are on file with the City Planning Commission and may be seen in Room 3N, 22 Reade Street, New York, NY 10007.

No. 6

CD 04 C 090222 ZSM

IN THE MATTER OF an application submitted by the New York City Economic Development Corporation and MMPI Piers LLC pursuant to Sections 197-c and 201 of the New York City Charter for the grant of a special permit pursuant to Section 62-734(b) of the Zoning Resolution to modify the

height and setback and length requirements of Section 62-342 (Developments on Piers) for a structure on a pier in connection with a proposed trade exposition facility on property located at Piers 92 and 94, westerly of Route 9A (Miller Highway) between West 51st Street and West 55th Streets (Block 1109, Lots 5 and 30, and p/o Marginal Street Wharf or Place), in an M2-3 District.

Plans for this proposal are on file with the City Planning Commission and may be seen in Room 3N, 22 Reade Street, New York, NY 10007.

No. 7 111 8TH AVENUE

CD 4 C 080088 ZSM

IN THE MATTER OF an application submitted by 111 8th Avenue Parking LLC pursuant to Sections 197-c and 201 of the New York City Charter for the grant of a special permit pursuant to Sections 13-562 and 74-52 of the Zoning Resolution to allow an attended public parking garage with a maximum capacity of 625 spaces on portions of the ground floor and cellar of an existing 17-story commercial building on property located at 111 8th Avenue (Block 39, Lot 1), in an M1-5 District.

Plans for this proposal are on file with the City Planning Commission and may be seen in Room 3N, 22 Reade Street, New York, N.Y. 10007.

BOROUGH OF QUEENS No. 8 GLENDALE YARDS

CD 6 C 070429 MMQ

IN THE MATTER OF an application submitted by the Department of Transportation pursuant to Sections 197-c and 199 of the New York City Charter, and Section 5-430 *et seq.* of the New York City Administrative Code, for an amendment to the City Map involving:

 the elimination, discontinuance and closing of 70th Avenue between Sybilla Street and Ursula Place; and a portion of Ursula Place between 70th Avenue and 70th Road,

in accordance with Map No. 4998, dated December 15, 2008, and signed by the Borough President.

No. 9 COLLEGE POINT DISPOSITION

CD 7 C090320 PPQ

IN THE MATTER OF an application submitted by the Department of Citywide Administrative Services (DCAS), pursuant to Section 197-c of New York City Charter, for the disposition of nine (9) city-owned properties in the College Point Corporate Park, pursuant to zoning.

A list and description of the properties can be seen in the Queens Office of the Department of City Planning, 120-55 Queens Boulevard, Kew Gardens, Queens 11424.

CITYWIDE No. 10 ONARY HOUSING TE

IN THE MATTER OF an application submitted by the Department of City Planning pursuant to Section 201 of the New York City Charter, for an amendment of the Zoning Resolution of the City of New York, relating to modifications of Section 23-90 (Inclusionary Housing Program); and various related Sections of the Zoning Resolution.

Matter in <u>underline</u> is new, to be added; Matter in <u>strikeout</u> is to be deleted; Matter with # # is defined in Section 12-10; * * * indicates where unchanged text appears in the Zoning Resolution

12-10

DEFINITIONS

Words in the text or tables of this Resolution which are #italicized# shall be interpreted in accordance with the provisions set forth in this Section.

Inclusionary Housing designated area (7/25/07)

An "Inclusionary Housing designated area" is a specified area in which the Inclusionary Housing Program is applicable, pursuant to the regulations set forth in Section 23-90 (INCLUSIONARY HOUSING), inclusive. The locations of such #Inclusionary Housing designated areas are identified in Section 23-922 Appendix A of Article II, Chapter 3 of this Resolution or in Special Purpose Districts, as applicable.

Chapter 3

Bulk Regulations for Residential Buildings in Residence Districts

23-144

In designated areas where the Inclusionary Housing Program is applicable $\underline{\ }$

In #Inclusionary Housing designated areas#, as listed in the following table, the maximum permitted #floor area ratios#

shall be as set forth in Section 23-9452 (In Inclusionary Housing designated areas). The locations of such districts are specified in Section 23-922 (Inclusionary Housing designated areas) Appendix A of this Chapter.

Community District	Zoning District
Community District 1, Brooklyn	R6 R6A R6B R7A
Community District 2, Brooklyn	R7A
Community District 3, Brooklyn	R7D
Community District 7, Brooklyn	R8A
Community District 6, Manhattan	R10

Community District 7, Manhattan R9A Community District 2, Queens R7X

23-15

Maximum Floor Area Ratio in R10 Districts

In the district indicated, except in #Inclusionary Housing designated areas#, the #floor area ratio# for any #building# on a #zoning lot# shall not exceed 10.0, except as provided in Section 23-17 (Special Provisions for Zoning Lots Divided By District Boundaries) and Section 23-90 (INCLUSIONARY

Notwithstanding any other provision of this Resolution, the maximum #floor area ratio# shall not exceed 12.0. However, within the boundaries of Community District 7 in the Borough of Manhattan, all #developments# or #enlargements# in R10 Districts, except R10A or R10X Districts, shall be limited to a maximum #floor area ratio# of 10.0

23-90 INCLUSIONARY HOUSING

23-91

General Provisions

HOUSING), inclusive.

An Inclusionary Housing program is established in those areas designated in Section 23-92 (Applicability) to preserve and to promote a mixture of low to upper income housing in neighborhoods experiencing a shift to upper income housing and thus to promote the general welfare. The requirements of this program are set forth in Sections 23-90 through 23-95.

23-92 Applicability

23-921

R10 Districts

The Inclusionary Housing Program shall apply in all R10 Districts located in #Inclusionary Housing designated areas#, subject to the provisions relating to such designated areas , and in all other R10 Districts, subject to the provisions of Section 23 941 (In R10 Districts other than Inclusionary Housing designated areas), as applicable.

22 022

${\color{red} \textbf{Inclusionary housing designated areas}}$

The Inclusionary Housing Program shall apply in the following areas:

(a) In Community District 1, in the Borough of Brooklyn, in Waterfront Access Plan BK 1, as set forth in Section 62 352, and in the R6, R6A, R6B and R7A Districts within the areas shown on the following Maps 1 and 2:

(map deleted)

Map :

Portion of Community District 1, Brooklyn

 $(map\ deleted)$

Map 2

Portion of Community District 1, Brooklyn

(b) In Community District 1, in the Borough of Brooklyn, in the R7 3 Districts within the area shown on the following Map 3:

 $(map\ deleted)$

Map 8

Portion of Community District 1, Brooklyn

(e) In Community District 7, in the Borough of Brooklyn, in the RSA District within the area shown on the following Map 4:

 $(map\ deleted)$

Map 4

Portion of Community District 7, Brooklyn

(d) In Community District 2, in the Borough of Queens, in the R7X Districts within the areas shown on the following Maps 5 and 6:

(map deleted)

Map 5

Portion of Community District 2, Queens

 $(map\ deleted)$

Map 6

Portion of Community District 2, Queens

(e) In Community District 2, in the Borough of Brooklyn, in the R7A Districts within the areas shown on the following Maps 7, 8 and 9:

 $(map\ deleted)$

Map 7

Portion of Community District 2, Brooklyn

 $(map\ deleted)$

Map 8

Portion of Community District 2, Brooklyn

(map deleted)

Map 9

Portion of Community District 2, Brooklyn

(f) In Community District 7, in the Borough of
Manhattan, in the R9A Districts within the areas
shown on the following Map 10:

 $(map\ deleted)$

Map 10

Portion of Community District 7, Manhattan

g) In Community District 3, in the Borough of Brooklyn, in the R7D Districts within the areas shown on the following Maps 11 and 12:

(map deleted)

Map 11

Portion of Community District 3, Brooklyn

(map deleted)

Map 12

Portion of Community District 3, Brooklyn

(h) In Community District 6, in the Borough of
Manhattan, in the R10 Districts within the areas
shown on the following Map 13:

 $(map\ deleted)$

Map 13

Portion of Community District 6, Manhattan

(i) In Community District 3, in the Borough of
Manhattan, in the R7A, R8A and R9A Districts
within the areas shown on the following Map 14:

(map deleted)

Map 14

Portion of Community District 3, Manhattan

The Inclusionary Housing Program shall apply in special purpose districts when specific zoning districts or areas are defined as #Inclusionary Housing designated areas# within the special purpose district.

22.02

Definitions

For the purposes of the inclusionary housing program this Section 23-90 (INCLUSIONARY HOUSING), inclusive, matter in italics is defined either in Section 12-10 (DEFINITIONS) or in this Section.

23-911

General Definitions

The following definitions shall apply throughout this Section 23-90 (INCLUSIONARY HOUSING), inclusive:

Administering agent

The An "administering agent" is the entity or entities identified in the #lower income housing plan# as responsible for ensuring, pursuant to a #regulatory agreement#:

- (a) that each subject rental #affordable housing unit#
 is rented in compliance with such plan. #regulatory
 agreement# at #rent-up# and upon each subsequent
 yacancy; or
- (b) that each subject #homeownership affordable housing units# is owned and occupied in compliance with such #regulatory agreement# at #sale# and upon each #resale#.

The #administering agent# shall be a not for profit organization, unless the Commissioner of Housing Preservation and Development finds that a good faith effort by the developer of the #compensated development# to secure a qualified not for profit organization as the #administering agent# was unsuccessful. However, in #Inclusionary Housing designated areas#, the Commissioner may approve an entity that is responsible for compliance monitoring pursuant to City, State or Federal funding sources, to serve as the #administering agent# during such compliance period.

Affordable floor area

- (a) Where all of the #dwelling units#, #rooming units# and #supportive housing units# in a #generating site#, other than any #super's unit#, are #affordable housing units#, all of the #residential floor area#, or #community facility floor area# for a #supportive housing project#, in such #generating site# is "affordable floor area".
- Where one or more of the #dwelling units# or #rooming units# in a #generating site#, other than any #super's unit#, are not #affordable housing units#, the "affordable floor area" in such #generating site# is the sum of:
 - 1) all of the #residential floor area# within
 the perimeter walls of the #affordable
 housing units# in such #generating site#;
 plus
 - a figure determined by multiplying the
 #residential floor area# of the #eligible
 common areas# in such #generating site#
 by a fraction, the numerator of which is
 all of the #residential floor area# within
 the perimeter walls of the #affordable
 housing units# in such #generating site#
 and the denominator of which is the sum
 of the #residential floor area# within the
 perimeter walls of the #affordable housing
 units# in such #generating site# plus the
 #residential floor area# within the

perimeter walls of the #dwelling units# or #rooming units# in such #generating site#, other than any #super's unit#, that are not #affordable housing units#.

Affordable housing

"Affordable housing" consists of:

- (a) #affordable housing units#; and
- (b) #eligible common areas#.

Affordable housing plan

An "affordable housing plan" is a plan approved by #HPD# to #develop#, rehabilitate or preserve rental or #homeownership affordable housing# pursuant to the provisions of this Section 23-90 (INCLUSIONARY HOUSING), inclusive.

Affordable housing unit

An "affordable housing unit" is:

- (a) a #dwelling unit#, other than a #super's unit#, that is used for class A occupancy as defined in the Multiple Dwelling Law and that is or will be restricted, pursuant to a #regulatory agreement#, to occupancy by:
 - (1) #low income households#;
 - (2) where permitted by Section 23-953
 (Special provisions in specified areas),
 either #low income households# or a
 combination of #low income households#
 and #moderate income households# or
 #middle income households#; or
 - (3) upon #resale# of #homeownership affordable housing units#, other #eligible buyers#, as applicable;
- (b) a #rooming unit#, other than a #super's unit#, that
 is used for class B occupancy as defined in the
 Multiple Dwelling Law and that is or will be
 restricted, pursuant to a #regulatory agreement#,
 to occupancy by a #low income households#; or
- (c) a #supportive housing unit# within a #supportive housing project#.

#Affordable housing units# that are restricted to #homeownership#, as defined in Section 23-913, pursuant to a #regulatory agreement#, must be #dwelling units#.

Capital element

"Capital elements" are, with respect to any #generating site#, the electrical, plumbing, heating and ventilation systems in such #generating site#, any air conditioning system in such #generating site# and all facades, parapets, roofs, windows, doors, elevators, concrete and masonry in such #generating site# and any other portions of such #generating site# specified in the #guidelines#.

Compensated development

A "compensated development" is a #development#, an #enlargement# of more than 50 percent of the #floor area# of an existing #building# or, where permitted by the provisions of Section 23-953(d), a conversion of a non-#residential building#, or portion thereof, to #dwelling units#, that is located within a #compensated zoning lot# which receives an increased #floor area ratio# as a result of satisfying the requirements of the inclusionary housing program.

Compensated zoning lot

A "compensated zoning lot" is a #zoning lot# that contains a #compensated development# and receives an increased #floor area ratio# pursuant to the provisions of this Section 23-90 (INCLUSIONARY HOUSING), inclusive.

Completion notice

A "completion notice" is a notice from #HPD# to the Department of Buildings stating that the #affordable housing# in all or a portion of any #generating site# is complete and stating the #affordable floor area# of such #affordable housing#.

Development For the purpose

For the purposes of this program, a "development" is a #development# as defined in Section 12-10, or an #enlargement# of more than 50 percent of the #floor area# of an existing #building#.

Fair rent

At initial occupancy of #lower income housing#, "fair rent" (the "Section 8 Standard") is an annual rent for each such housing equal to not more than either the public assistance shelter allowance if the #family# receives public assistance, or 30 percent of the annual income of the tenant of such housing, provided that such tenant is a #lower income household# at the time of initial occupancy pursuant to the provisions of this program.

Upon renewal of a lease for an existing tenant in #lower income housing#, #fair rent# (the "Rent Stabilization Standard") is not more than the then current #fair rent# for such housing plus a percentage increase equal to the percentage increase for a renewal lease of the same term permitted by the Rent Guidelines Board for units subject to the rent stabilization law.

After initial occupancy, upon rental of #lower income housing# to a new tenant, #fair rent# is not more than the higher of:

- a) the then currently applicable "Section 8 Standard"; or
- (b) the Rent Stabilization Standard.

In order for rent to be #fair rent#, the following must also apply:

There shall be no additional charge to the tenant for the provision of heat and electric service, except that the Commissioner of Housing Preservation and Development may approve a #lower income housing plan# making a #lower income household# responsible for the payment of utilities as long as the sum of:

(1) the initial #fair rent#; and

(2) the monthly costs of a reasonable compensation for these utilities, by an energy conservative household of modes circumstances consistent with the requirements of a safe, sanitary and healthful living environment do not exceed 30 percent of said #lower income household's# income.

However, in # Inclusionary Housing designated areas#, the Commissioner of Housing Preservation and Development may determine that rents satisfying the requirements of City, State or Federal programs assisting #lower income housing# will be considered #fair rent#, provided that such rents do not exceed 30 percent of #lower income household=s# income, as applicable, and provided further that upon expiration or termination of the requirements of the City, State or Federal program, rent increases and rerentals shall be subject to the higher of the then currently applicable Section 8 Standard or the Rent Stabilization Standard.

At initial occupancy of any #lower income housing#, no portion of the #fair rents# shall be for the payment of the principal or interest on any debt, and the #lower income housing# shall not secure any debt and shall be free of all liens, except liens for real estate taxes, water charges and sewer rents and other governmental charges for which payment is not yet due. #Fair rents# may be used for the payment of principal or interest of debt only if such debt was incurred after the date of initial occupancy and is for a capital improvement to such #lower income housing# other than those capital improvements set forth in the #lower income housing plan#.

In # Inclusionary Housing designated areas#, at initial occupancy of any #lower income housing#, a portion of the #fair rents# may be for the payment of the principal or interest on debt, and such housing may secure debt, provided that, as of the date of the approval of the #lower income housing plan#, the Commissioner of Housing Preservation and Development finds that the total annual rent, when such interest and principal payments are deducted, is in compliance with the requirements of Section 23-05, paragraph(e), and provided that the lender agrees to enter into a written agreement which subordinates such debt to the provisions of the #lower income housing plan#.

Inclusionary Housing designated areas

"Inclusionary Housing designated areas" shall be those areas specified in Section 23 922 (Inclusionary Housing designated areas)

Lower income household

A "lower income household" is a #family# having an income equal to or less than the income limits (the "80 Percent of SMSA Limits") for New York City residents established by the U.S. Department of Housing and Urban Development pursuant to Section 3(b)(2) of the United States Housing Act of 1937, as amended, for lower income families receiving housing assistance payments.

In #Inclusionary Housing designated areas#, #lower income households# shall also include all existing households in tenancy, provided such households occupy units that are within a #building# in which rents for all occupied units are regulated by City or State law, and the aggregate maximum permitted annual rent roll for such occupied units, divided by the number of occupied units, is less than 30 percent of the applicable income limit for a #lower income household# as provided in this Section. In determining the applicable income limit for such #lower income households#, the Commissioner of Housing Preservation and Development may make adjustments, consistent with U. S. Department of Housing and Urban Development regulations, for the number of persons residing in each unit.

Lower income housing

"Lower income housing" are #standard units# occupied or to be occupied by #lower income households#. #Lower income housing# shall not include #standard units# assisted under city, state or federal programs, except where such assistance is in the form of:

(a) real estate tax abatements and exemptions which are specifically limited to the #lower income housing#; or

(b) operating assistance that the Commissioner of the Department of Housing Preservation and Development determines will be used to enable households with incomes of not more than 62.5 percent of the "80 Percent of SMSA Limits" to afford such #lower income housing#.

However, in # Inclusionary Housing designated areas#, #lower income housing# shall include #standard units# assisted under City, State or Federal programs.

Lower income housing plan

The "lower income housing plan," is the plan accepted by the Commissioner of Housing Preservation and Development, which sets forth the developer's plans for creating and maintaining the specified #lower income housing# pursuant to this program, including but not limited to, choice of #administering agent#, tenant selection, rent levels in the

#lower income housing# and income verification of tenants pursuant to paragraphs (b), (c) and (d) of Section 23-95. Standard unit

A "standard unit" is a:

) #dwelling unit#;

(b) #rooming unit#; or

room used for sleeping purposes in a non-profit institution with sleeping accommodations, which room is acceptable to the Commissioner of Housing Preservation and Development as meeting the intent of the Inclusionary Housing program.

In each case, it shall be free of violations (and located in a #building# in which the common areas are free of violations under the City of New York Building Code, the New York State Multiple Dwelling Law, the New York City Housing Maintenance Code and this Resolution as noted in or issued by a city or state agency as of the date of acceptance of the #lower income housing plan#.

In #standard units#, all windows shall be double glazed.

Eligible common area

"Eligible common area" includes any #residential floor area# in a #generating site# that is located within the perimeter walls of a #super's unit#, and also includes any #residential floor area# in such #generating site# that is not located within the perimeter walls of any other #dwelling unit# or #rooming unit#, except any #residential floor area# for which a user fee is charged to residents of #affordable housing units#.

Floor area compensation

"Floor area compensation" is any additional #residential floor area# permitted in a #compensated development# pursuant to the provisions of this Section 23-90 (INCLUSIONARY HOUSING), inclusive.

Generating site

A "generating site" is a #building# or #building segment# containing either #residential affordable floor area#, or a #supportive housing project#, that generates #floor area compensation#. Non-#residential floor area# on a #generating site#, other than a #supportive housing project#, may not generate #floor area compensation#.

Grandfathered tenant

A "grandfathered tenant" is any #household# that:

- (a) occupied an #affordable housing unit# in

 #preservation affordable housing# or #substantial
 rehabilitation affordable housing# on the
 #regulatory agreement date# pursuant to a lease,
 occupancy agreement or statutory tenancy under
 which one or more members of such #household#
 was a primary tenant of such #affordable housing
 unit#; and
- (b) has not been certified by the #administering agent#
 to have an annual income below the #low income
 limit#, #moderate income limit# or #middle income
 limit#, as applicable to such #affordable housing
 unit#; or
- (c) in #homeownership preservation affordable
 housing# or #homeownership substantial
 rehabilitation affordable housing#, has been
 certified by the #administering agent# to have an
 annual income below the #low income limit#,
 #moderate income limit# or #middle income limit#,
 as applicable to such #affordable housing unit#, but
 has elected not to purchase such #affordable
 housing unit#.

Guidelines

The "guidelines" are the guidelines adopted by #HPD# pursuant to paragraph (k) of Section 23-96 (Requirements for Generating Sites).

Household

Prior to #initial occupancy# of an #affordable housing unit#, a "household" is, collectively, all of the persons intending to occupy such #affordable housing unit# at #initial occupancy#. After #initial occupancy# of an #affordable housing unit#, a "household" is, collectively, all of the persons occupying such #affordable housing unit#.

HPD

"HPD" is the Department of Housing Preservation and Development or its successor agency or designee, acting by or through its Commissioner or his or her designee.

Income index

The "income index" is 125 percent of the income ceiling established by the U.S. Department of Housing and Urban Development (HUD) pursuant to Section 3(b)(2) of the United States Housing Act of 1937, as amended, for low-income families receiving housing assistance payments in New York City, as adjusted for #household# size. #HPD# shall adjust such figure for the number of persons in a #household# in accordance with such methodology as may be specified by HUD or in the #guidelines#. #HPD# may round such figure to the nearest 50 dollars or in accordance with such methodology as may be specified by #HUD# or in the #guidelines#. If HUD ceases to establish, or changes the standards or methodology for the establishment of, such income ceiling or ceases to establish the methodology for adjusting such figure for #household# size, the standards and methodology for establishment of the #income index# shall be specified in the #guidelines#, in a manner consistent with the standards and methodology in effect on [date of enactment].

Initial occupancy

"Initial occupancy" is:

in rental #affordable housing#, the first date upon
which a particular #household# occupies a
particular #affordable housing unit# as a tenant,
and shall not refer to any subsequent renewal lease
of the same #affordable housing unit# to the same
tenant #household#; or

(b) in #homeownership affordable housing#, the first date upon which a particular #household# occupies a particular #affordable housing unit# as a #homeowner#.

For any #household# occupying an #affordable housing unit# of #preservation affordable housing# or #substantial rehabilitation affordable housing# on the #regulatory agreement date#, "initial occupancy" is the #regulatory agreement date#.

Low income floor area

The "low income floor area" is the #affordable floor area# that is provided for #low income households# or, upon #resale# as defined in Section 23-913, #eligible buyers#.

Low income household

A "low income household" is a #household# having an income less than or equal to the #low income limit# at #initial occupancy#, except that, with regard to #low income floor area# within #preservation affordable housing# or #substantial rehabilitation affordable housing#, a #grandfathered tenant# shall also be a #low income household#.

Low income limit

The "low income limit" is 80 percent of the #income index#.

Middle income floor area

The "middle income floor area" is the #affordable floor area# that is provided for #middle income households# or, upon #resale# as defined in Section 23-913, for #eligible buyers#.

Middle income household

A "middle income household" is a #household# having an income greater than the #moderate income limit# and less than or equal to the #middle income limit# at #initial occupancy#, except that, with regard to #middle income floor area# within #substantial rehabilitation affordable housing#, a #grandfathered tenant# shall also be a #middle income household#.

Middle income limit

The "middle income limit" is 175 percent of the #income index#.

Moderate income floor area

The "moderate income floor area" is the #affordable floor area# that is provided for #moderate income households# or, upon #resale# as defined in Section 23-913, for #eligible buyers#.

Moderate income household

A "moderate income household" is a #household# having an income greater than the #low income limit# and less than or equal to the #moderate income limit# at #initial occupancy#, except that, with regard to #moderate income floor area# within #substantial rehabilitation affordable housing#, a #grandfathered tenant# shall also be a #moderate income household#.

Moderate income limit

The "moderate income limit" is 125 percent of the #income index#.

New construction affordable housing

"New construction affordable housing" is #affordable housing# that:

- (a) is located in a #building# or portion thereof that did not exist on a date which is 36 months prior to the #regulatory agreement date#;
- (b) is located in #floor area# for which the Department of Buildings first issued a temporary or permanent certificate of occupancy on or after the #regulatory agreement date#; and
- (c) complies with such additional criteria as may be specified by #HPD# in the #guidelines#.

Permit notice

A "permit notice" is a notice from #HPD# to the Department of Buildings stating that building permits may be issued to a #compensated development# to utilize #floor area compensation# from all or a portion of the #affordable floor area# on a #generating site#. Any #permit notice# shall:

- (a) state the amount of #low income floor area#,

 #moderate income floor area#, or #middle income
 floor area# attributable to such #generating site#;
- (b) state whether the #affordable housing# comprising
 such #low income floor area#, #moderate income
 floor area#, or #middle income floor area# is #new
 construction affordable housing#, #substantial
 rehabilitation affordable housing# or #preservation
 affordable housing#;
- (c) state whether the #affordable housing# comprising
 such #low income floor area#, #moderate income
 floor area#, or #middle income floor area# has
 utilized #public funding#; and
- d) specify the amount of such #affordable housing#
 that the #compensated development# may utilize to
 generate #floor area compensation#.

Preservation affordable housing

"Preservation affordable housing" is #affordable housing# that:

- (a) s a #generating site# that existed and was legally permitted to be occupied on the #regulatory agreement date#, except as permitted in the #guidelines#; and
- (b) complies with the provisions of Section 23-961(e)
 (Special requirements for rental #preservation affordable housing#) or Section 23-962(f) (Special requirements for #homeownership preservation affordable housing#), as applicable.

Public funding

"Public funding" is any grant, loan or subsidy from any federal, state or local agency or instrumentality, including, but not limited to, the disposition of real property for less than market value, purchase money financing, construction financing, permanent financing, the utilization of bond proceeds and allocations of low income housing tax credits. "Public funding" shall not include the receipt of rent subsidies pursuant to Section 8 of the United States Housing Act of 1937, as amended, or an exemption or abatement of real property taxes pursuant to Section 420-a, Section 420-c, Section 421-a, Section 422, Section 488-a, or Section 489 of the Real Property Tax Law, Article XI of the Private Housing Finance Law or such other programs of full or partial exemption from or abatement of real property taxation as may be specified in the #guidelines#.

Regulatory agreement

A "regulatory agreement" is an agreement between #HPD# and the owner of the #affordable housing# that requires compliance with all applicable provisions of an #affordable housing plan#, Section 23-90 (INCLUSIONARY HOUSING), inclusive and the #guidelines#.

Regulatory agreement date

The "regulatory agreement date" is, with respect to any #affordable housing#, the date of execution of the applicable #regulatory agreement#. If a #regulatory agreement# is amended at any time, the "regulatory agreement date" is the original date of execution of such #regulatory agreement#, without regard to the date of any amendment.

Regulatory period

The "regulatory period" is, with respect to any #generating site#, the entire period of time during which any #floor area compensation# generated by the #affordable floor area# on such #generating site# is the subject of a permit, temporary certificate of occupancy or permanent certificate of occupancy issued by the Department of Buildings or is otherwise under construction or in #use# in a #compensated development#.

Substantial rehabilitation affordable housing "Substantial rehabilitation affordable housing" is #affordable

housing# that:

- (a) is a #generating site# that existed on the #regulatory agreement date#, and
- (b) complies with the provisions of Section 23-961(f)

 (Special requirements for rental #substantial rehabilitation affordable housing#) or Section 23-962(g) (Special requirements for homeownership substantial rehabilitation affordable housing), as applicable.

Super's unit

A "super's unit" is, in any #generating site#, not more than one #dwelling unit# or #rooming unit# that is reserved for occupancy by the superintendent of such #building#.

23-912

Definitions Applying to Rental Affordable Housing
The following definitions shall apply to rental #affordable housing#:

Legal regulated rent

A "legal regulated rent" is, with respect to any #affordable housing unit#, the initial #monthly rent# registered with the Division of Housing and Community Renewal at #rent-up# in accordance with paragraph (b) of Section 23-961 (Additional Requirements for Rental Affordable Housing), as subsequently adjusted in accordance with #rent stabilization#.

Maximum monthly rent

The "maximum monthly rent" is:

- (a) 30 percent of the #low income limit# for an #affordable housing unit# restricted to occupancy by #low income households#, divided by 12, minus the amount of any applicable #utility allowance#; and
- (b) 30 percent of the #moderate income limit# for an #affordable housing unit# restricted to occupancy by #moderate income households#, divided by 12, minus the amount of any applicable #utility allowance#; and
- (c) 30 percent of the #middle income limit# for an #affordable housing unit# restricted to occupancy by #middle income households#, divided by 12, minus the amount of any applicable #utility allowance#.

Monthly Rent

The "monthly rent" is the monthly amount charged, pursuant to paragraph (b) of Section 23-961 (Additional Requirements for Rental Affordable Housing), to a tenant in an #affordable housing unit#.

Rent stabilization

"Rent stabilization" is the Rent Stabilization Law of 1969 and the Emergency Tenant Protection Act of 1974 and all regulations promulgated pursuant thereto or in connection therewith. If the Rent Stabilization Law of 1969 or the Emergency Tenant Protection Act of 1974 is repealed, invalidated or allowed to expire, "rent stabilization" shall be defined as set forth in the #guidelines#.

Rent-up

"Rent-up" is the first rental of vacant #affordable housing units# on or after the #regulatory agreement date#, except that, where one or more #affordable housing units# in #preservation affordable housing# or #substantial rehabilitation affordable housing# were occupied by #grandfathered tenants# on the #regulatory agreement date#, "rent-up" shall have the same meaning as #regulatory agreement date#.

Rent-up date

The "rent-up date" is the date upon which leases for a percentage of vacant #affordable housing units# set forth in the #guidelines# have been executed, except that, where one or more #affordable housing units# in #preservation affordable housing# or #substantial rehabilitation affordable housing# were occupied by #grandfathered tenants# on the #regulatory agreement date#, the "rent-up date" is the #regulatory agreement date#.

Supportive housing project

A "supportive housing project" is a non-profit institution with sleeping accommodations as specified in Section 22-13 (Use Group 3), where:

- (a) 100 percent of the #supportive housing units#
 within such #generating site#, have been restricted
 to use as #affordable housing# for persons with
 special needs pursuant to a #regulatory agreement#;
 and
- (b) such #generating site# does not contain any
 #dwelling unit# or #rooming unit# that is not
 #accessory#; and
- (c) such #generating site# is not a #compensated development#.

Supportive housing unit

A "supportive housing unit" is #floor area# in a #supportive housing project# that consists of sleeping quarters for persons with special needs and any private living space appurtenant thereto.

Utility allowance

A "utility allowance" is a monthly allowance set by #HPD# for the payment of utilities where the tenant of an #affordable housing unit# is required to pay all or a portion of the utility costs with respect to such #affordable housing unit# in addition to any payments of #monthly rent#.

23-913

Definitions Applying to Homeownership Affordable Housing

The following definitions shall apply to #homeownership affordable housing#, where #homeownership# is as defined in this Section 23-913:

Appreciated price

The "appreciated price" for any #homeownership affordable housing unit# is the #initial price# of such #homeownership affordable housing unit# plus the product of such #initial price# and the #appreciation index# at the time of #resale#.

Appreciation cap

The "appreciation cap" is the #resale# price at which the combined cost of #monthly fees#, #mortgage payments#, utilities and property taxes to be paid by the #homeowner# would be equal to 30 percent of:

- (a) 125 percent of the #income index# for an
 #homeownership affordable housing unit# that was
 restricted to occupancy by #low income households#
 at #sale#; or
- (b) 175 percent of the #income index# for an
 #homeownership affordable housing unit# that was
 restricted to occupancy by #moderate income
 households# at #sale#; or
- 200 percent of the #income index# for an
 #homeownership affordable housing unit# that was
 restricted to occupancy by #middle income
 households# at #sale#.

Appreciation Index

The "appreciation index" is a fraction expressing the permitted increase in the #resale# price of #homeownership affordable housing units#. The numerator of such fraction represents the percentage increase since the initial #sale# permitted pursuant to the annual rate of increase established by #HPD# for the #resale# price of #homeownership affordable housing units#, plus 100, and the denominator is 100. #HPD# shall initially set such annual rate of increase at 5 percent per year and may adjust such rate not more than once every two years in accordance with the #guidelines#.

Commencement date

The "commencement date" is the date upon which #sales# for a percentage of #homeownership affordable housing units# in a #generating site# set forth in the #guidelines# have been completed, except that, where one or more #homeownership affordable housing units# in #preservation affordable housing# or #substantial rehabilitation affordable housing# were occupied by #grandfathered tenants# on the #regulatory agreement date#, the "commencement date" is the #regulatory agreement date#.

Condominium Association

A "condominium association" is an organization of condominium #homeowners#, with a form of governance specified in the #guidelines#, that manages the common areas and #capital elements# of a #generating site#.

Cooperative corporation

A "cooperative corporation" is any corporation organized exclusively for the purpose of providing housing accommodations to shareholders who are persons or families

entitled, by reason of ownership of shares in such corporation, to residential occupancy.

Down Payment

The "down payment" is a payment that is not secured by any form of debt, made on or before the #sale date# by the #eligible buyer# approved by the #administering agent# to purchase an #homeownership affordable housing unit#.

Eligible Buyer

An "eligible buyer" is a #household# that qualifies to buy a specific #homeownership affordable housing unit#. Such a #household# shall:

- (a) except in the case of #succession#:
 - (i) be, at initial #sale#, a #low income household#, #moderate income household#, or #middle income household# for which, at the #initial price#, the combined cost of #monthly fees#, #mortgage payments#, utilities and property taxes that would be paid for a #homeownership affordable housing unit# is not more than 35 percent and not less than 25 percent of such #household's# income; or
 - (ii) be, at #resale#, in the case of an

 #affordable housing unit# initially limited
 to #sale# to a #low income household#,

 #moderate income household#, or #middle
 income households#, any #household# for
 which, at the #maximum resale price#, the
 combined cost of #monthly fees#,

 #mortgage payments#, utilities and
 property taxes that would be paid for a
 #homeownership affordable housing unit#
 is not more than 35 percent and not less
 than 25 percent of such #household's#
 income;
 - (iii) have cash or equivalent assets that are at least equal to the required #down payment# for such #affordable housing unit#; and
 - (iv) meet such additional eligibility
 requirements as may be specified in the
 #guidelines#.
- (b) in the case of #succession#:
 - have an income no greater than product of
 the #low income limit#, #moderate income
 limit# or #middle income limit#, as
 applicable to the #homeownership
 affordable housing unit# at #initial sale#,
 and taking into account any subsequent
 adjustments, multiplied by the
 #appreciation index#; and
 - (ii) meet such additional eligibility
 requirements as may be specified in the
 #guidelines#.

A #grandfathered tenant# is not an #eligible buyer# unless such #grandfathered tenant# has been certified by the #administering agent# to have an annual income at or below the #low income limit#, #moderate income limit# or #middle income limit#, as applicable to such #homeownership affordable housing unit#.

Family Member

"Family member" shall have the meaning set forth in the #guidelines#.

Homeowner

A "homeowner" is a person or persons who:

- (a) owns a condominium #homeownership affordable housing unit# and occupies such condominium #homeownership affordable housing unit# in accordance with owner occupancy requirements set forth in the #guidelines#, or
- (b) owns shares in a #cooperative corporation#, holds a proprietary lease for an #homeownership affordable housing unit# owned by such #cooperative corporation# and occupies such #homeownership affordable housing unit# in accordance with owner occupancy requirements set forth in the #guidelines#.

Homeownership

"Homeownership" is a form of tenure for housing, including #dwelling units# occupied by either the owner as a separate condominium, a shareholder in a #cooperative corporation# pursuant to the terms of a proprietary lease, a #grandfathered tenant# or an authorized sublettor pursuant to the #guidelines#.

Initial price

The "initial price" is the price at which a #homeownership affordable housing unit# may be offered for #sale# for the first time pursuant to a #regulatory agreement#.

Maximum resale price

The #maximum resale price# for a #homeownership affordable housing unit# is the lesser of the #appreciated price# or the #appreciation cap# for such # homeownership affordable housing unit#.

Monthly Fees

The "monthly fees" are any payments charged to a #homeowner# by a #cooperative corporation# or #condominium association# to provide for the reimbursement of the applicable #homeownership affordable housing unit#'s

share of the expenses of such #cooperative corporation# or #condominium association# as permitted by the #regulatory agreement#.

<u>Mortgage</u>

An "mortgage" is a mortgage loan, or a loan to purchase shares in a #cooperative corporation#, that has been approved by the #administering agent# and that has a fixed rate of interest, a term of at least 30 years, a value not exceeding 90 percent of the #sale# price of such #homeownership affordable housing unit# at the time of the initial #sale# or 90 percent of the #maximum resale price# of such #homeownership affordable housing unit# at any time after the initial #sale#, and that is otherwise in compliance with the #guidelines#.

Mortgage Payment

The "mortgage payment" is any monthly repayment of principal and interest on a #mortgage#.

Resale

A "resale" is any transfer of title to a condominium #homeownership affordable housing unit# after the first #sale# or any transfer of ownership of the shares in a #cooperative corporation# which are appurtenant to an #homeownership affordable housing unit# after the first #sale#.

A "sale" is the first transfer of title to a condominium #homeownership affordable housing unit# or the first transfer of ownership of the shares in a #cooperative corporation# which are appurtenant to an #homeownership affordable housing unit# on or after the #regulatory agreement date#.

Sale date

A "sale date" is the date of the #sale# or #resale# of any #homeownership affordable housing unit#. However, for #homeownership affordable housing units# in #preservation affordable housing# or #substantial rehabilitation affordable housing# occupied by #grandfathered tenants# on the #regulatory agreement date#, the initial #sale date# shall be the #regulatory agreement date#".

Succession

"Succession" is a #resale# from a #homeowner# to a #family member# of such #homeowner#.

23-92

General Provisions

The Inclusionary Housing Program is established to promote the creation and preservation of housing for residents with varied incomes in redeveloping neighborhoods and thus to promote the general welfare. The requirements of this program are set forth in this Section 23-90 (INCLUSIONARY HOUSING), inclusive.

Wherever the provisions of this Section 23-90 (INCLUSIONARY HOUSING), inclusive, provide that approval is required, #HPD# may specify the form of such approval in the #guidelines#.

23-93 Applicability

Lower income housing plans approved prior to (date of enactment)

Any #lower income housing plan#, as defined by Section 23-93 of this Resolution prior to (date of enactment), that has been approved by #HPD# prior to such date, and results, within one year after such approval, in the execution of a restrictive declaration pursuant to Section 23-95(e), as such Section existed prior to (date of enactment), shall be governed solely by the regulations in effect prior to (date of enactment) unless a #regulatory agreement# with respect thereto specifically provides to the contrary. However, Sections 23-954(b) and (c) shall apply to any permits or certificates of occupancy for #compensated developments# issued on or after (date of enactment).

The #floor area ratio# of a #compensated development# may be increased in exchange for #lower income housing#, pursuant to a #lower income housing plan#, as both terms were defined by Section 23-93 of this Resolution prior to (date of enactment), provided such #lower income housing# complies with all applicable provisions of Section 23-90 (INCLUSIONARY HOUSING) in effect prior to (date of enactment), except as provided in this Section. Where such a #compensated development# is located in an R10 district outside of #Inclusionary Housing designated areas#, the provisions of Section 23-951 (Floor area compensation in R10 <u>districts other than Inclusionary Housing designated areas</u>) shall not apply, and paragraph (a) of Section 23-94 (Floor Area Compensation) as such section existed prior to (date of enactment) shall apply;

Any previously approved #lower income housing plan#, as such term was defined prior to (date of enactment), and any legal document related thereto, may be modified by #HPD#, to apply the provisions of Section 23-961(b) (Monthly Rent) to such #lower income housing plan#.

23-932

R10 Districts

The Inclusionary Housing Program shall apply in all R10 Districts located in #Inclusionary Housing designated areas#, subject to the provisions of Section 23-952. The Inclusionary Housing Program shall apply in all other R10 Districts, subject to the provisions of Section 23-951 (In R10 Districts other than Inclusionary Housing designated areas), as

23-933

Inclusionary housing designated areas

The Inclusionary Housing Program shall apply in #inclusionary housing designated areas#.

The Inclusionary Housing Program shall also apply in special purpose districts when specific zoning districts or areas are defined as #Inclusionary Housing designated areas# within the special purpose district.

#Inclusionary Housing designated areas# are listed in Appendix A of this Chapter.

Methods of Providing Affordable Housing

#Affordable housing# shall be either #new $\underline{construction\ affordable\ housing\#,\ \#substantial}$ rehabilitation affordable housing# or #preservation affordable housing#.

- When determining whether #affordable housing# is (b) #new construction affordable housing#, #substantial rehabilitation affordable housing# or #preservation affordable housing# in order to calculate #floor area compensation#, or when making a determination of which #building# or #building segment# constitutes a #generating site#, ${\tt \#HPD\#\ may\ separately\ consider\ each\ \#building\#\ or}$ #building segment# on a #zoning lot#. Where any such #building# consists of two or more contiguous sections separated by walls or other barriers, #HPD# may consider all relevant facts and circumstances when determining whether to consider the sections of such #building# separately or collectively, including, but not limited to, whether such sections share systems, utilities, entrances, common areas or other common elements and whether such sections have separate deeds, ownership, tax lots, certificates of occupancy, independent entrances, independent addresses or other evidence of independent functional use.
- The amount of #affordable floor area# in any #generating site# shall be determined based upon plans for such #generating site# which have been approved by the Department of Buildings and which indicate thereon the amount of #floor area# devoted to #affordable housing# and the amount of #floor area# devoted to other #residential# uses. However, for #generating sites# where the Department of Buildings does not require #floor area# calculations, the amount of #affordable floor area# shall be determined by methods specified in the guidelines.
- The amount of #low income#, #moderate income# and #middle income floor area# in a #generating $\underline{\text{site\# shall be determined in the same manner}}$ as the calculation of #affordable floor area#
- #Affordable housing units# shall be either rental $\underline{\texttt{\#affordable housing\# or \#homeownership affordable}}$ housing#.

23-95

Floor Area Compensation **Compensated Zoning Lots**

$\underline{Floor\ area\ compensation\ iI} n\ R10\ districts\ other\ than$ **Inclusionary Housing designated areas**

The #residential floor area ratio# of a #compensated zoning lot development# may be increased from 10.0 to a maximum of 12.0 at the rate set forth in this Section, if the developer of such #compensated zoning lot development# provides #lower income-affordable housing# that is restricted to #low income floor area# pure uant to Section 22-95 (Lower Income Ho

For each square foot of #floor area# provided for #lower income a type of #affordable housing# listed in Column A and which meets the requirements set forth in Section 23-95, the #floor area# of the # $\underline{compensated\ zoning\ lot\ development}\#$ may be increased by the number of square feet set forth in Column B. Any #generating site# for which #public funding# has been received within the 15 years preceding the #regulatory agreement date#, or for which #public funding# is committed to be provided subsequent to such date, shall be deemed to be provided with #public funding#.

OPTIONS

Column B Column A

On site Without #public funding#:

#New Construction Affordable Housing# or 3.75#Substantial Rehabilitation Affordable Housing# Without #public funding#: #Preservation Affordable Housing# 2.0 With #public funding#: #New Construction Affordable Housing#, #Substantial Rehabilitation Affordable Housing# or #Preservation Affordable Housing# 1.25On site Substantial Rehabilitation 3.2 Off site New Construction (Private Site) 4.0 Off site New Construction (Public Site)* 2.5

Public sites are those made available for this prog a public agency at nominal cost.

3.7

Off site Substantial Rehabilitation (Private Site)

structure erected and recorded as a separate #building# at the Department of Buildings as of January 1, 1987, may be considered individually in determining if #lower income ousing# provided pursuant to this program shall be considered as substantial rehabilitation or preservation.

23-9452

Floor area compensation in Inclusionary Housing designated areas

The provisions of this Section shall apply in the #Inclusionary Housing designated areas# set forth in Section 23 922, except within Waterfront Access Plan BK 1 and in R7-3 Districts within Community District 1, Borough of Brooklyn.

Maximum #residential floor area ratio#

The #residential floor area# of a #development# or #enlargement# #zoning lot# may not exceed the base #floor area ratio# set forth in the following table, except that such #floor area# may be increased on a #compensated zoning lot# by one and one quarter 1.25 square feet for each square foot of #low income floor area# provided-for-#lower income, up to the maximum #floor area ratio# specified in the table. However, the amount of #lower income low income floor area# required to receive such bonus #floor area compensation # need not exceed 20 percent of the total #floor area#, exclusive of ground floor non-#residential floor area#, in on the #building compensated zoning lot#. In addition, the following rules shall apply:

District	Base #floor area ratio#	Maximum #floor area ratio#
Dav	2.2	2.42
R6*	2.2	2.42
R6** <u>, R6A</u>	2.7	3.6
R6A	$\frac{2.7}{2.7}$	3.6
R6B	2.0	2.2
R7A	3.45	4.6
R7D	4.2	5.6
R7X	3.75	5.0
R8, R8A	5.40	7.2
R9	6.0	8.0
R9A	6.5	8.5
R10	9.0	12.0

- for #zoning lots#, or portions thereof, beyond 100 feet of a #wide street#
- for #zoning lots#, or portions thereof, within 100 feet of a #wide street#
- Height and setback
 - Except in #Special Mixed Use Districts#, the compensated #building# must be #developed# or #enlarged# pursuant to the height and setback regulations of Sections 23 633 (Street wall location and height and setback regulations in certain districts) or 35-24 (Special Street Wall Location and Height and Setback Regulations in Certain Districts), as applicable.
 - In #Special Mixed Use Districts#, where the #residence district# designation has a letter suffix, the compensated #building# must be #developed# or #enlarged# ant to paragraph (b) of Section 123 662 (All buildings in Special Mixed Use Districts with R6, R7, R8, R9 and R10 District designations). Where the #residence district# designation does not have a_letter suffix, the compensated #building# must be #developed# or #enlarged# pursuant to the height and setback regulations of Section 23-633 regardless of whether the #building# is #developed# or #enlarged# pursuant to the Quality Housing Program.
- #Lower income housing# requireme

The #lower income housing# must be provided in accordance with the provisions set forth in Section 23-95 (Lower Income Housing Requirements).

Special floor area compensation provisions in specified areas

<u>(ad</u>) Optional provisions for #general large-scale developments# in C4-6 or C5 Districts

> Within a #general large-scale development# in a C4-6 or C5 District, the special optional regulations as set forth in this paragraph $(\underline{a})(\underline{d})$, inclusive, modify the provisions of paragraphs (a) and (e) of this Section, Section 23-93 (Definitions) and Secti 23 95 (Lower Income Housing Requirements)952 (In inclusionary housing designated areas):

(1) For the purposes of this paragraph, (d), inclusive, the definitions of #moderate income household# and #fair rent# in Section 93 231 (Definitions) shall apply.

> "Moderate income housing" shall be defined as #standard units# occupied or to be occupied by #moderate income households#, and "middle income housing" shall be defined as #standard units# occupied or to be occupied by #middle income households#. #Moderate income housing# and #middle income housing# shall be considered #lower income housing# for the purpose definition of #lower income housing plan# in Section 23-93.

The #residential floor area# of a #development# or #enlargement# may not exceed the base #floor area ratio# se forth in the table in Section 23 942, except that the #floor area# of a #development# or #enlargement# may be increased up to the maximum #floor a

ratio# specified in the table in 23 942, as

(i) the #floor area# of a #development# or #enlarge ment# may be increased by one and one quarter square feet for each square foot of #floor area# provided for #lower income housing#;

(ii) the #floor area# of a #development# or #enlarge ment# may be further increased by 0.833 square feet for each one square foot of #moderate income floor area# provided for #moderate income housing#, or by 0.625 square feet for each one square foot of #middle income floor area# provided for #middle income, provided that for each square foot of such #floor area compensation# increase pursuant to this paragraph, (d)(2)(ii), there is one square foot of #floor area compensation# increase pursuant to paragraph (d)(2)(i) of this Section 23-952;

(iii)(2) Hhowever, the amount of #affordable lower income housing# #moderate in housing# and #middle income housing# required to receive such bonus #floor area compensation# need not exceed the amounts specified in this paragraph (da)(2)(iii). If #affordable housing# is provided for both #low income and #moderate income housing# and #lower housing# are provided households#, the amount of #_moderate income $\frac{\text{housing}}{\text{floor area}}$ # need not exceed 15 percent of the total #floor area#, exclusive of ground floor non-#residential floor area#, on the #zoning lot#, provided that the amount of #low #low income housing-floor area# is at least 10 percent of the total #floor area#, exclusive of ground floor non-#residential floor area#, on the #zoning lot#. If #affordable housing# is provided for both #middle income housing households# and #lower income housing# are provided households#, the amount of #_middle income housing floor area# need not exceed 20 percent of the total #floor area#, exclusive of ground floor non-#residential floor area#, on the #zoning lot#, provided that the amount of #le income #low income floor area# is at least 10 percent of the total #floor area#, exclusive of ground floor non-#residential floor area#, on the #zoning lot#.

For the purposes of this paragraph (a), inclusive, #low income floor area# may be considered #moderate income floor area# or #middle income floor area#, and #moderate income floor area# may be considered #middle income floor area#.

(3) The #lower income housing# must be provided in accordance with the provisions set forth in Section 28-95 (Lower Income Housing Requirements), except that:

(i) the provisions of paragraphs (a), (b) and (c)(i) of Section 93 233 shall apply; and

(ii) #moderate income housing# and #middle income housing# shall be considered #lower income housing# for the purposes of Sections 23 951, 23 952 and 23 952.

- (b) Within R6 and R8 districts in Waterfront Access
 Plan BK-1 and R7-3 Districts within Community
 District 1, Borough of Brooklyn, #affordable
 housing# may be provided that is restricted to
 #moderate income floor area#, in accordance with
 the provisions of Section 62-352.
- (c) Within the #Special Hudson Yards District# and the #Special West Chelsea District#, #affordable housing# may be provided that is restricted to #moderate income floor area# or #middle income floor area#, in accordance with the provisions of Sections 93-23 and 98-26, respectively.
- (d) Within the #Special West Chelsea District#,
 conversions of non-#residential buildings#, or
 portions thereof, to #dwelling units#, that exceed
 the maximum #floor area ratio# specified in Section
 98-22, shall be subject to the provisions of Section
 23-90 (INCLUSIONARY HOUSING), inclusive, as
 modified by Section 98-26.

23-954

Additional requirements for compensated developments
(a) Height and setback in #inclusionary housing
designated areas#

(1) In #inclusionary housing designated areas#, except within #Special Mixed Use Districts#, the #compensated development# must comply with the height and setback regulations of Sections 23-633 (Street wall location and height and setback regulations in certain districts) or 35-24 (Special Street Wall Location and Height and Setback Regulations in Certain Districts), as applicable.

(2) In #inclusionary housing designated

areas# within #Special Mixed Use Districts#, where the #residence district# designation has a letter suffix, the #compensated development# must comply with the provisions of paragraph (b) of Section 123-662 (All buildings in Special Mixed Use Districts with R6, R7, R8, R9 and R10 District designations). Where the #residence district# designation does not have a letter suffix, the #compensated development# must comply with the height and setback regulations of Section 23-633 regardless of whether the #building# is #developed# or #enlarged# pursuant to the Quality Housing Program.

(b) Compensated Development Building Permits

(1) #HPD# may issue a #permit notice# to
the Department of Buildings at any time
on or after the #regulatory agreement
date#. The Department of Buildings may
thereafter issue building permits to a
#compensated development# that utilizes
#floor area compensation# based on the
#affordable housing# described in such
#permit notice#.

If #HPD# does not receive confirmation that the #regulatory agreement# has been recorded within 45 days after the later of (i) the #regulatory agreement date#, or (ii) the date upon which #HPD# authorizes the recording of the #regulatory agreement#, #HPD# shall suspend or revoke such #permit notice#, notify the Department of Buildings of such suspension or revocation and not reinstate such #permit notice# or issue any new #permit notice# until #HPD# receives confirmation that the #regulatory agreement# has been recorded. Upon receipt of notice from #HPD# that a #permit notice# has been suspended or revoked, the Department of Buildings shall suspend or revoke each building permit issued pursuant to such #permit notice# which is then in effect for any #compensated development#.

The Department of Buildings shall not issue a temporary or permanent certificate of occupancy for any portion of the #compensated development# that utilizes #floor area compensation# until #HPD# has issued a #completion notice# with respect to the #affordable housing# that generates such #floor area compensation#. However, where any #story# of a #compensated development# contains one or more #affordable housing units#, the Department of Buildings may issue any temporary or permanent certificate of occupancy for such #story# if such temporary or permanent certificate of occupancy either includes each #affordable housing unit# located in such #story# or only includes #dwelling units# or #rooming units# that are #affordable housing units#. Nothing in the preceding sentence shall be deemed to prohibit the granting of a temporary or permanent certificate of occupancy for a #super's

(2) #HPD shall not issue a #completion notice# with respect to any portion of any #generating site# unless:

(i) the Department of Buildings has issued
temporary or permanent certificates of
occupancy for all #affordable housing#
described in such #completion notice# and
such certificates of occupancy have not
expired, been suspended or been revoked,
or

(ii) where a #generating site# contains

#affordable housing# that had a valid
certificate of occupancy on the #regulatory
agreement date# and no new temporary
or permanent certificate of occupancy is
thereafter required for the creation of
such #affordable housing#, #HPD# has
determined that all renovation and repair
work required by the applicable
#regulatory agreement# has been
completed and all obligations with respect
to the creation of such #affordable
housing# have been fulfilled in accordance
with the applicable #regulatory
agreement#.

23-956

Lower Income Housing Requirements for Generating Sites

To qualify for the increased #floor area#, #compensated developments# must provide #lower income housing# for the life of the increased #floor area# in the #compensated development# pursuant to one or more of the options listed in Sections 23 951, 23 952 and 23 953, and such #lower income housing# must meet each of the following requirements:

s) Standards

All #lower income housing# shall be in #standard units#. Except in #buildings# in which all #standard units# are occupied by #lower income housing#, the #floor area# devoted to #lower income housing# shall be considered only the #floor area# within the perimeter walls of the #standard units# of the #lower income housing# and a pro rata share of the common areas of the #building# exclusive of those common areas for which a fee is charged to #lower income households# for its use. In #buildings# in which all of the #standard units# are occupied by #lower income housing#, all of the #residential floor area# shall be considered as devoted to #lower income housing#.

(b) Tenant selection

All incoming households of #standard units# in #lower income housing# must be #lower income households#.

Sublessees of a #lower income household# must also be #lower income households#. The #administering agent# shall verify the income of such sublessee households prior to their occupancy of the #lower income housing#, to assure that such households are #lower income households#. On and after the issuance of a certificate of occupancy for #lower income housing#, the #administering agent# shall have a duty:

(1) to maintain in a habitable condition all #lower income housing#; and

2) to rent such housing to #lower income

This duty to rent shall be satisfied by the #administering agent#, if such agent has in fact rented all such units to #lower income households# or has, in good faith, made a continuing public offer to rent such units at rents no greater than the rents authorized by this program or otherwise at law.

(e) Rent levels

All #standard units# in #lower income housing# shall be rented at #fair rents#. The total average annual rent for all #lower income housing# approved pursuant to a #lower income housing plan# shall not exceed an amount equal to the reasonable maintenance, operation, administration and contingency costs for such year as determined by the Commissioner of the Department of Housing Preservation and Development.

(d) Income verification

Prior to renting #lower income housing#, the #administering agent# shall verify the income of each household to occupy such housing, to assure that the households are #lower income households#. The #administering agent# shall submit an affidavit to the Commissioner of Housing Preservation and Development upon initial occupancy and annually thereafter attesting that all incoming occupants of #lower income housing# are #lower income households#.

(e) Lower income housing plan

A #lower income housing plan# acceptable to the Commissioner of Housing Preservation and Development shall be prepared and followed by the developer.

Such plan shall include the building plans, indicate the #floor area# devoted to #lower income housing# and shall demonstrate the feasibility of creating and maintaining the specified #lower income housing# required in accordance with the Inclusionary Housing program, including demonstrating that:

(1) the #lower income housing# will be managed and operated by a responsible #administering agent#;

(2) there will be sufficient income to provide for adequate maintenance, operation and administration of the #lower income housing#; and

(3) tenant selection will be on an equitable,
non-discriminatory basis and achieves a
reasonable range of tenant incomes
within the permitted income levels and
rent levels established pursuant to this
program.

A restrictive declaration, satisfactory to the Commissioner of Housing Preservation and Development, shall be recorded against the #zoning lot# on which the #lower income housing# is constructed and shall set forth the obligations, running with such #zoning lot#, of the owner and all its successors in interest to provide #lower income housing# in accordance with the #lower income housing plan#. The #lower income housing plan# shall be incorporated by reference into the restrictive declaration, and attached as an exhibit

No later than the date on which a #lower income housing plan# is first submitted to the Department of Housing Preservation and Development, a copy of the plan shall be submitted to the affected

Community Board(s). Such Community Board(s) shall have 45 days to review said plan. No #lower income housing plan# shall be accepted by the Commissioner of Housing Preservation and Development during the Community Board review period.

A copy of any #lower income housing plan# that is accepted by the Commissioner of Housing Preservation and Development within 24 months of May 21, 1987, shall be furnished by the developer to the Department of City Planning immediately after such acceptance.

(f) Permits and certificates of occupancy
No building permit for the #compensated
development# shall be issued until the
Commissioner of Housing Preservation and
Development certifies that an acceptable #lower
income housing plan# has been filed and approved.

No temporary certificate of occupancy shall be issued for any part of the #compensated development# until a temporary certificate of occupancy for each unit of #lower income housing# has been issued or, in #R6, R7 and R8 designated areas#, if the #building# has a valid certificate of occupancy and no new certificate of occupancy and no new certificate of occupancy is required under the preservation option, until the Commissioner has certified to the Department of Buildings that the applicant has fulfilled its obligations with respect to the #lower income housing#.

No permanent certificate of occupancy shall be ed for any part of the #compensated development# until a permanent certificate of occupancy for each unit of the #lower income using# has been issued or, in #R6, R7 and R8 designated areas#, if the #building# has a valid certificate of occupancy and no new certificate of occupancy is required under the preservation option, until the Commissioner has certified to the Department of Buildings that the applicant has fulfilled its obligations with respect to the #lower income housing#. Prior to the issuance of any temporary or permanent certificate of occupancy for empensated development#, the Commis of Housing Preservation and Development shall certify that the #lower income housing# is in compliance with the #lower income housing plan#.

(g) Insurance

The #administering agent# of the #lower income housing# shall have said housing insured against any damage or destruction in an amount equal to no less than the replacement value of such housing. Any insurance proceeds received as a result of damage or destruction of all or part of such housing shall be used first for restoring such damaged or destroyed housing to #lower income housing#, free of violations under the New York City Building Code, the New York State Multiple Dwelling Law, the New York City Housing Maintenance Code and this Resolution. However, in #R6, R7 and R8 designated areas#, the Commissioner of Hou Preservation and Development may modify this requirement to provide priority for lenders participating in the financing of #lower income housing# that is assisted under City, State or Federal programs.

- (h) Obligations for life of increased #floor area#
 The obligation to provide a specified amount of
 #lower income housing# shall run with the #zoning
 lot# containing such #lower income housing# for the
 life of the increased #floor area# of the
 #compensated development#. In the event any
 portion of such housing is damaged or destroyed, no
 #floor area# may be replaced on said #zoning lot#
 unless such #floor area# contains the specified
 amount of #lower income housing#.
- (i) Single #building# for #lower income housing#
 Any #building# may contain #lower income
 housing# that satisfies the requirements of this
 program for more than one #compensated
 development#, provided that no #floor area# in the
 #lower income housing# is counted more than once
 in determining the amount of increased #floor
 area# for #compensated developments#.
- (j) Subsequent compensation

 The Commissioner of Housing Preservation and
 Development may certify that a #lower income
 housing plan# is in compliance with the
 requirements of this program and that #lower
 income housing# is in compliance with said plan
 prior to the filing of plans for a #compensated
 development#. #Developments# may subsequently

be compensated with additional #floor area# under

this program for such #lower income housing#.

(k) Applicability to rent regulation
Notwithstanding the provisions herein, no
provision shall be applicable to tenants occupying
units subject to the rent stabilization law or the
rent control law, if such provision would be
inconsistent with the rights of such tenants.

To provide for the effective implementation of the Inclusionary Housing program, guidelines consistent with and in furtherance of the purposes and intent of such program shall be adopted, and may be modified, as follows:

The Commissioner of Housing Preservation and

Development shall develop guidelines for #lower income housing plans#, in consultation with the Board of Estimate, which shall be submitted to the Board of Estimate in time for consideration by the Board at its next regular meeting following the adoption of this Section. Such guidelines shall take effect as submitted, unless modified by the Board at the next meeting following such meeting, in which ease the guidelines shall take effect as modified. The guidelines may be modified from time to time by the Commissioner of Housing Preservation and Development, provided, however, that the Commissioner of Housing Preservation and Development shall, within one year of initial adoption of the guidelines, submit the then exi guidelines to the Board, and the Board may, within thirty days of the first regular meeting following submission, modify such guidelines. If the Board oes not modify such guidelines as herein provided, the then existing guidelines shall continue in effect. Thereafter, the Board may, not more frequently than once a year, request the Commissioner of Housing Preservation and Development to submit the then existing guidelines to the Board.

The Board may, within thirty days of the first regular meeting following submission modify such guidelines. If the Board does not modify such guidelines as herein provided, the then existing guidelines shall continue in effect. Any plan submitted to the Commissioner of Housing Preservation and Development under the then existing guidelines shall not be affected by any subsequent modification thereto.

23-951

On-site new construction option

To qualify for this option, the designated #lower income housing# shall meet the following requirements:

- a) The #lower income housing# shall be located in newly constructed #floor area# in the #compensated development#. The #lower income housing# shall be maintained and leased to #lower income households# for the life of the increased #floor area#.
- (b) #Dwelling units# designated as #lower income housing# shall be distributed throughout the #development#. No #story# shall contain more than two such units unless at least 80 percent of all #stories# contains two such units. The size of the designated #lower income housing# units shall at least be distributed among the various size units in proportion to the total distribution of unit size within the #building# in the following categories of unit sizes:

under 600 net square feet 600 - 749 net square feet 750 - 949 net square feet 950 - 1149 net square feet 1150 or more net square feet

In #Inclusionary Housing designated areas#, if the #lower income housing# is subject to the requirements of City, State or Federal programs assisting the #lower income housing# that have size and distribution requirements conflicting with the size and distribution requirements of this paragraph, (b), then the size and distribution requirements of this paragraph, (b), may be waived by the Commissioner of Housing Preservation and Development to facilitate the #development# of #lower income housing#.

23-952

Substantial rehabilitation and off site new construction options

To qualify for one or more of these options, the designated #lower income housing# shall meet the following requirements:

- (a) The #lower income housing# shall be located either:
 - (1) within the same Community District as the #compensated development#; or
 - within an adjacent Community District and within a one half mile radius of the #compensated development#, except that #lower income housing# located within a one half mile radius of a #compensated development# in Community District 1, Borough of Brooklyn, shall be located in an adjacent Community District in the Borough of Brooklyn.

For the new construction option the #lower income housing# shall be in a new #building#. For the substantial rehabilitation options, the #lower income housing# shall be in an existing #building# in which, prior to the submission of the #lower income housing plan# pursuant to this Section, any #residential# portion not in public ownership had been entirely vacant for not less than three years.

Furthermore, in # Inclusionary Housing designated areas#, the #administering agent# shall not be required to verify the income of households in tenancy, as of the date upon which the Commissioner of Housing Preservation and Development approves the #lower income housing plan#.

b) The #lower income housing# shall be maintained and leased to #lower income households# for the life of the increased #floor area#.

e) On site substantial rehabilitation units shall be

those units on the same #zoning lot# as the #compensated development#.

23-953

Preservation option

To qualify for this option, the designated #lower income housing# shall meet the following requirements.

- The #lower income housing# shall be located either:
 - (1) within the same Community District as the #compensated development#; or
 - (2) within an adjacent Community District and within a one half mile radius of the #compensated development#, except that #lower income housing# located within a one half mile radius of a #compensated development# in Community District 1, Borough of Brooklyn, shall be located in an adjacent Community District in the Borough of Brooklyn.

The #lower income housing# shall be in an existing occupied #residential# or #mixed building#. Only #standard units# occupied by #lower income households# shall be #lower income housing#. For each #standard unit# designated as #lower income housing# the #administering agent# shall verify the income of the household in tenancy.

Furthermore, in # Inclusionary Housing designated areas#, the #administering agent# shall not be required to verify the income of households in tenancy, as of the date upon which the Commissioner of Housing Preservation and Development approves the #lower income housing plan#.

- (b) Rent charged to #lower income households# shall not be increased to reflect the costs of any renovation made in order to qualify such units under the Inclusionary Housing program, even though such increases may be permitted under other laws regulating maximum rent levels in these units.
- (e) The Commissioner of Housing Preservation and Development may require any improvements to the #building# or to the housing necessary to ensure that, with normal maintenance, the #lower income housing# will continue to provide a decent, safe and sanitary living environment for the life of the increased #floor area# in the #compensated development#.
- (d) The #lower income housing# shall be maintained and leased to #lower income households# for the life of the increased #floor area# in the #compensated development#.
- (e) The developer of a #compensated development#
 must demonstrate to the satisfaction of the
 Commissioner of Housing Preservation and
 Development that, for three years prior to the
 submission of the #lower income housing plan#, no
 harassment occurred that resulted in removal of
 previous tenants of units proposed to become
 #lower income housing# preserved pursuant to this
 Scatton.

#Affordable housing# in a #generating site# shall meet each of the requirements set forth in this Section for the entire #regulatory period#.

(a) Location of Generating Site and Compensated
Zoning Lot

Where a #generating site# is not located within the #compensated zoning lot# for which it generates #floor area compensation#:

- (1) the #generating site# and the #compensated zoning lot# shall be located within the same Community District; or
- (2) the #generating site and the #compensated Community Districts and within one-half mile of each other, measured from the perimeter of each #zoning lot#. However, where the #compensated zoning lot# is located in Community District 1, Borough of Brooklyn, such adjacent Community District shall be located in the Borough of Brooklyn; in the #Special Downtown Jamaica District#, #affordable housing# shall be located in accordance with the provisions of Section 115-211 (Special Inclusionary Housing regulations); and in the #Special Southern Hunters Point District#, #affordable housing# shall be located in accordance with the provisions of Section 125-22 (Newtown Creek Subdistrict).
- (b) Distribution of Affordable Housing Units

In #new construction affordable housing# or #substantial rehabilitation affordable housing#, where one or more of the #dwelling units# or #rooming units# in a #generating site#, other than any #super's unit#, are not #affordable housing units#:

(1) the #affordable housing units# shall be distributed on not less than 65 percent of the #residential stories# of such

#generating site# or, if there are insufficient #affordable housing units# to comply with this requirement, the distribution of #affordable housing units# shall be as specified in the #guidelines#;

not more than 33 percent of the #dwelling units# and #rooming units# on any #story# of such #generating site# shall be #affordable housing units#, unless not less than 33 percent of the #dwelling units# and #rooming units# on each #residential story# of such #generating site# are #affordable housing units#.

However, #HPD# may waive such distribution requirements for any #new construction affordable housing# that is participating in a federal, state or local program where such #generating site# cannot comply with both the regulations of such federal, state or local program and those of this Section. In addition, #HPD# may waive these requirements for #substantial rehabilitation affordable housing# as specified in the guidelines.

Bedroom Mix of Affordable Housing Units

- In #new construction affordable housing# and #substantial rehabilitation affordable housing#, where one or more of the #dwelling units# in a #generating site#, other than any #super's unit#, are not #affordable housing units#, either:
 - the #dwelling units# in the #generating site# that are #affordable housing units# shall contain a bedroom mix at least proportional to the bedroom mix of the #dwelling units# in the #generating site#, other than any #super's unit#, that are not #affordable housing units#; or
 - not less than 50 percent of the #dwelling units# in the #generating site# that are #affordable housing units# shall contain two or more bedrooms and not less than 75 percent of the #dwelling units# in the ${\tt \#generating~site\#~that~are}$ #affordable housing units# shall contain one or more bedrooms.

However, #HPD# may waive such distribution requirements for any #new $\underline{construction\ affordable\ housing \#\ that}$ either is participating in a federal, state or local program where such #generating site# cannot comply with both the regulations of such federal, state or local program and those of this Section; or is located on an #interior lot# or #through lot# with less than 50 feet of frontage along any #street# may waive these requirements for #substantial rehabilitation affordable housing# as specified in the guidelines.

- Where all of the #dwelling units# in a #generating site#, other than any #super's unit#, in #new construction affordable housing# and #substantial rehabilitation affordable housing# are #affordable housing units#, not less than 50 percent of such #affordable housing units# shall contain two or more bedrooms and not less than 75 percent of such #affordable housing units# shall contain one or more bedrooms. However, #HPD# may waive these requirements for any #affordable housing# that is participating in a federal, state or local program where such #generating site# cannot comply with both the regulations of such federal, state or local program and those of this Section In addition, #HPD# may waive these requirements for #substantial rehabilitation affordable housing#, as specified in the #guidelines#.
- All of the #supportive housing units# in a #generating site# shall be #affordable housing units# and shall contain such configuration as #HPD# shall require.

(d) Size of Affordable Housing Units

- In #new construction affordable housing# and #substantial rehabilitation affordable housing#, an #affordable housing unit# shall contain not less than:
 - 400 square feet of #floor area# within the perimeter walls for a zero bedroom #dwelling unit#;
 - (ii) 575 square feet of #floor area# within the perimeter walls for a one bedroom #dwelling unit#; or
 - (iii) 775 square feet of #floor area# within the perimeter walls for a two bedroom #dwelling unit#; or

950 square feet of #floor area# within the perimeter walls for a three bedroom #dwelling unit#.

However, #HPD# may waive such distribution requirements for any #new construction affordable housing# that is participating in a federal, state or local program where such #generating site# cannot comply with both the regulations of such federal, state or local program and those of this Section. In addition, #HPD# may waive these requirements for #substantial rehabilitation affordable housing# as specified in the guidelines.

- Where all of the #dwelling units# in a #generating site#, other than any #super's unit#, in #new construction# or #substantial rehabilitation affordable housing# are #affordable housing units#, #HPD# may waive such square footage requirements for any #affordable housing unit# that is participating in a federal, state or local program where such #generating site# cannot comply with both the regulations of such federal, state or local program and those of this Section. In addition, #HPD# may waive such square footage requirements for #substantial rehabilitation affordable housing#, as specified in the #guidelines#.
- #Supportive housing units# shall comply with the size requirements specified by

<u>(e)</u> Administering Agent

- #HPD# shall approve each #administering agent# and may revoke such approval at any time before or during the #regulatory period#.
- An #administering agent# shall be a notfor-profit entity and shall not be, or be an affiliate of, an owner or managing agent of the #generating site#, unless #HPD# approves such owner, managing agent or affiliate to serve as the #administering agent# upon a determination that either (i) the #affordable housing# is participating in a federal, state or local program that provides adequate independent means of ensuring compliance with the #regulatory agreement#, or (ii) the owner and any such managing agent or affiliate are notfor-profit entities and there are adequate safeguards to ensure that such entities comply with the #regulatory agreement#.
- For a period of time specified in the #guidelines#, the #administering agent# shall maintain all records setting forth the facts that form the basis of any affidavit submitted to #HPD#. The #administering agent# shall maintain such records, and such other records as #HPD# may require, at the offices of the ${\tt\#administering\ agent\#\ or\ at\ such\ other}$ location as may be approved by #HPD#. The #administering agent# shall make such records, and all facets of the operations of the #administering agent#, available for inspection and audit by #HPD# upon request.

Regulatory Agreement

- The #regulatory agreement# shall require compliance with and shall incorporate by reference the #affordable housing plan# and the applicable provisions of this Zoning Resolution and the #guidelines# and shall contain such additional terms and conditions as #HPD# deems
- The #regulatory agreement# shall require that #HPD# be provided with documentation indicating the amount of #affordable floor area#. For #new construction affordable housing# or #substantial rehabilitation affordable housing#, such documentation shall include, but shall not be limited to, plans meeting the requirements of Section 23-94(c).
- The #regulatory agreement# shall be recorded against all tax lots comprising the the portion of the #zoning lot# within which the #generating site# is located and shall set forth the obligations, running with such tax lots, of the owner and all successors in interest to provide #affordable housing# in accordance with the #affordable housing plan# for the entire #regulatory period#.
- #Affordable housing# may serve to secure debt with the prior approval of #HPD#. Any lien securing such debt shall be subordinated to the #regulatory agreement#.

- The #regulatory agreement# may, but shall not be required to, provide that such #regulatory agreement# may be terminated prior to the issuance of a temporary or permanent certificate of occupancy for any #compensated development# by the Department of Buildings.
- (6)Where all of the #dwelling units#, #rooming units# or #supportive housing units# in a #generating site#, other than any #super's unit#, are #affordable housing units#, the #regulatory agreement# shall provide that, following a default and any applicable opportunity to cure, #HPD# may, in addition to any other remedies provided therein or by applicable law,
 - appoint a receiver to manage such #generating site# or
 - take control of the board of <u>(ii)</u> directors of any housing development fund company or not-for-profit corporation that owns, controls or operates such #generating site#.
- (7)Where applicable in accordance with Section 23-96(g) (Monthly Rent), the #regulatory agreement# shall provide that certain obligations shall survive the #regulatory period#.

Housing Standards

Upon the date that #HPD# issues the #completion notice#, the #generating site# shall be entirely free of violations of record issued by any city or state agency pursuant to the Multiple Dwelling Law, the Building Code, the Housing Maintenance Code and this Zoning Resolution, except as may be otherwise provided in the #guidelines# with respect to nonhazardous violations in occupied #affordable housing units# of #preservation affordable housing# or #substantial rehabilitation affordable housing#.

(h) Insurance

The #affordable housing# in a #generating site# shall at all times be insured against any damage or destruction in an amount not less than the replacement value of such #affordable housing#. Any insurance proceeds resulting from damage or destruction of all or part of the #generating site# containing such #affordable housing# shall be used first to restore any damaged or destroyed #affordable housing#, except that #HPD# may provide priority for lenders participating in the financing of #affordable housing# that is assisted under city, state or federal programs.

Duration of Obligations

The obligation to provide and maintain a specified amount of #affordable housing# on a #generating site# shall run with the #zoning lot# containing such #generating site# for not less than the #regulatory period#. If any portion of such #affordable housing# is damaged or destroyed, no #floor area# shall be #developed#, reconstructed or repaired on such #zoning lot#, and no #development#, #enlargement#, extension or change of #use# shall occur on such #zoning lot#, unless

- the amount of such #floor area# devoted to #affordable housing# is not less than the #floor area# of the #affordable housing# that was damaged or destroyed,
- one hundred percent of such #developed#, reconstructed or repaired #floor area# is #affordable housing#.
- One Generating Site May Satisfy Requirements for (<u>i</u>) <u>Multiple Compensated Zoning Lots</u>

Any #generating site# may contain #affordable housing# that satisfies the requirements of this Section 23-90 (INCLUSIONARY HOUSING), inclusive, for more than one #compensated development#, provided that no #affordable floor area# shall be counted more than once in determining the amount of #floor area compensation# for such #compensated developments#.

Guidelines

#HPD# shall adopt and may modify #guidelines# for the implementation of the provisions of this Section 23-90 (INCLUSIONARY HOUSING), inclusive.

23-961

Additional Requirements for Rental Affordable Housing

The following additional requirements shall apply # to rental #affordable housing# on a #generating site# for the entire #regulatory period#:

Tenant Selection

Upon #rent-up# and any subsequent

- vacancy for the entire #regulatory
 period#, #affordable housing units# shall
 only be leased to and occupied by #low
 income households#, #moderate income
 households# and #middle income
 households#, as applicable. No lease or
 sublease of an #affordable housing unit#
 shall be executed, and no tenant or
 subtenant shall commence occupancy of
 an #affordable housing unit#, without the
 prior approval of the #administering
 agent#
- (2) A tenant may, with the prior approval of the #administering agent#, sublet an #affordable housing unit# for not more than a total of two years, including the term of the proposed sublease, out of the four-year period preceding the termination date of the proposed sublease. The aggregate payments made by any sublessee in any calendar month shall not exceed the #monthly rent# that could be charged to the sublessor in accordance with the #regulatory agreement#.
- (3) A #low income household# may rent an #affordable housing unit# that is restricted to occupancy by #moderate income# or #middle income households#, provided that the #administering agent# determines that such #low income household# is able to utilize rent subsidies pursuant to Section 8 of the United States Housing Act of 1937, as amended, to afford the applicable #monthly rent#.

(b) Monthly Rent

- The #regulatory agreement# shall provide that each #affordable housing unit# shall be registered with the Division of Housing and Community Renewal at the initial #monthly rent# established by #HPD# within 60 days following the #rent-up date# and shall thereafter remain subject to #rent stabilization# for the entire #regulatory period# and thereafter until vacancy. However, the #regulatory agreement# may permit an alternative date by which any #affordable housing units# that are vacant on the #rent-up date# shall be registered with the Division of Housing and Community Renewal at the initial #monthly rent# established by #HPD#.
 - However, any #affordable housing unit# of #preservation affordable housing# or #substantial rehabilitation affordable housing# that is both occupied by a #grandfathered tenant# and subject to the **Emergency Housing Rent** Control Law on the #regulatory agreement date# shall remain subject to the Emergency Housing Rent Control Law until the first vacancy following the #regulatory agreement date# and shall thereafter be subject to #rent stabilization# as provided herein.
 - The #regulatory agreement# shall provide that upon each annual registration of an #affordable housing unit# with the Division of Housing and Community Renewal, the #legal regulated rent# for such #affordable housing unit# shall be registered with the Division of Housing and Community at an amount not exceeding the #maximum monthly rent#, except as may be otherwise provided in the #guidelines# with respect to #affordable housing units# receiving project-based rental assistance pursuant to Section 8 of the United States Housing Act of 1937, as amended. However, the #regulatory agreement# shall provide that this requirement shall not apply to an #affordable housing unit# occupied by a #grandfathered tenant# until the first vacancy after the #regulatory agreement date#.
- (2) The #regulatory agreement# shall provide that the #monthly rent# charged to the tenant of any #affordable housing unit# at #initial occupancy# and in each subsequent renewal lease shall not exceed the lesser of the #maximum monthly rent# or the #legal regulated rent#, except as may be otherwise provided in the #guidelines# with respect to #affordable housing units# receiving project-based rental assistance pursuant to Section 8 of

- the United States Housing Act of 1937, as amended. However, the #regulatory agreement# shall provide that these requirements shall not apply to an #affordable housing unit# occupied by a #grandfathered tenant#, until the first vacancy after the #regulatory agreement date#.
- (3) Within 60 days following the #rent-up date#, the #administering agent# shall submit an affidavit to #HPD# attesting that the #monthly rent# registered and charged for each #affordable housing unit# complied with the applicable #monthly rent# requirements at the time of #initial occupancy#.
- (4) Each year after #rent-up#, in the month specified in the #regulatory agreement# or the #guidelines#, the #administering agent# shall submit an affidavit to #HPD# attesting that each lease or sublease of an #affordable housing unit# or renewal thereof during the preceding year complied with the applicable #monthly rent# requirements at the time of execution of the lease or sublease or renewal thereof.
- The #regulatory agreement# shall provide that the lessor of an #affordable housing unit# shall not utilize any exemption or exclusion from any requirement of #rent stabilization# to which such lessor might otherwise be or become entitled with respect to such #affordable housing unit#, including, but not limited to, any exemption or exclusion from the rent limits, renewal lease requirements, registration requirements, or other provisions of #rent stabilization#, due to (i) the vacancy of a unit where the #legal regulated rent# exceeds a prescribed maximum amount, (ii) the fact that tenant income or the #legal regulated rent# exceeds prescribed maximum amounts, (iii) the nature of the tenant, or (iv) any other reason.
- (6) The #regulatory agreement# and each lease of an #affordable housing unit# shall contractually require the lessor of each #affordable housing unit# to grant all tenants the same rights that they would be entitled to under #rent stabilization# without regard to whether such #affordable housing unit# is statutorily subject to #rent stabilization#. If any court declares that #rent stabilization# is statutorily inapplicable to an #affordable housing unit#, such contractual rights shall thereafter continue in effect for the remainder of the #regulatory period#.
- (7) The #regulatory agreement# shall provide
 that each #affordable housing unit# that
 is occupied by a tenant at the end of the
 #regulatory period# shall thereafter
 remain subject to #rent stabilization# for
 not less than the period of time that such
 tenant continues to occupy such
 #affordable housing unit#, except that
 any occupied #affordable housing unit#
 that is subject to the Emergency Housing
 Rent Control Law at the end of the
 #regulatory period# shall remain subject
 to the Emergency Housing Rent Control
 Law until the first vacancy.

(c) Income

- (1) Each #affordable housing unit# shall be leased to and occupied by #low income households#, #moderate income households# or #middle income households#, as applicable, for the entire #regulatory period#.
- (2) The #administering agent# shall verify
 the #household# income of the proposed
 tenant prior to leasing any vacant
 #affordable housing unit# in order to
 ensure that it is a #low income
 household#, #moderate income
 household# or #middle income
 household#, as applicable.
- (3) Within 60 days following the #rent-up date#, the #administering agent# shall submit an affidavit to #HPD# attesting that each #household# occupying an #affordable housing unit# complied with the applicable income eligibility requirements at the time of #initial occupancy#.
- (4) Each year after #rent-up#, in the month specified in the #regulatory agreement# or the #guidelines#, the #administering agent# shall submit an affidavit to #HPD# attesting that each #household# that commenced occupancy of a vacant #affordable housing unit# during the preceding year, and each #household# that subleased an #affordable housing

unit# during the preceding year, complied with the applicable income eligibility requirements at the time of #initial occupancy#.

(d) Affordable Housing Plan

- An #affordable housing plan# shall designate the initial #administering agent#, include the agreement with the initial #administering agent#, state how #administering agents# may be removed, state how a new #administering agent# may be selected upon the removal or other departure of any #administering agent#, include the building plans, state the number and bedroom mix of the #affordable housing units# to be #developed#, rehabilitated or preserved, indicate how tenants will be selected at #rent-up# and upon each subsequent vacancy of an #affordable housing unit#, indicate how the #household# income of each prospective tenant will be verified prior to such #household#'s #initial occupancy# of an #affordable housing unit# and include such additional information as #HPD# deems necessary.
- (2) An #affordable housing plan# shall demonstrate the feasibility of creating and maintaining #affordable housing# in accordance with this Section 23-90 (INCLUSIONARY HOUSING), inclusive, including that:
 - (i) there will be sufficient revenue
 to provide for adequate
 maintenance, operation and
 administration of the
 #affordable housing#;
 - (ii) #affordable housing units# will
 be leased to eligible
 #households# by a responsible
 #administering agent# at #rentup# and upon each subsequent
 yacancy; and
 - (iii) tenants will be selected in an equitable manner in accordance with laws prohibiting discrimination and all other applicable laws.
- 3) A copy of any proposed #affordable housing plan# shall be delivered to the affected Community Board, which may review such proposal and submit comments to #HPD#. #HPD# shall not approve a proposed #affordable housing plan# until the earlier of:
 - (i) the date that the affected
 Community Board submits
 comments regarding such
 proposal to #HPD# or informs
 #HPD# that such Community
 Board has no comments, or
 - (ii) 45 days from the date that such proposal was submitted to the affected Community Board.
- (e) Special requirements for rental #preservation affordable housing#

The following additional requirements shall apply to rental #preservation affordable housing#:

- all of the #dwelling units#, #rooming
 units# and #supportive housing units# in
 the #generating site#, other than any
 #super's unit#, shall be #affordable
 housing units# that are leased to and
 occupied by #low income households# for
 the entire #regulatory period#;
- (2) on the #regulatory agreement date#, the average of the #legal regulated rents# for all #affordable housing units# in the #generating site# that are occupied by #grandfathered tenants# shall not exceed 30 percent of the #low income limit# divided by 12;
- (3) on the #regulatory agreement date#,

 #HPD# shall have determined
 that the condition of the #generating site#
 is sufficient, or will be sufficient after
 required improvements specified in the
 #affordable housing plan# and the
 #regulatory agreement#, to ensure that,
 with normal maintenance and normal
 scheduled replacement of #capital
 elements#, the #affordable housing units#
 will provide a decent, safe and sanitary
 living environment for the entire
 #regulatory period#;
- (4) on the #regulatory agreement date#,

 #HPD# shall have determined either that
 no #capital element# is likely to require
 replacement within 30 years from the
 #regulatory agreement date# or that, with
 regard to any #capital element# that is
 likely to require replacement within 30

- years from the #regulatory agreement date#, a sufficient reserve has been established to fully fund the replacement of such #capital element#;
- (5) except with the prior approval of #HPD#,
 #monthly rents# charged for #affordable
 housing units# shall not be increased to
 reflect the costs of any repair, renovation,
 rehabilitation or improvement performed
 in connection with qualification as a
 #generating site#, even though such
 increases may be permitted by other laws;
 and
- (6) such #affordable housing# shall comply with such additional criteria as may be specified by #HPD# in the #guidelines#.
- (f) Special requirements for rental #substantial rehabilitation affordable housing#

The following additional requirements shall apply to rental #substantial rehabilitation affordable housing#:

- (1) such #affordable housing# shall be created through the rehabilitation of a #generating site# at a cost per completed #affordable housing unit# that exceeds a minimum threshold set by #HPD# in the #guidelines#;
- (2) on the #regulatory agreement date#, the average of the #legal regulated rents# for all #affordable housing units# in the #generating site# that are occupied by #grandfathered tenants# shall not exceed 30 percent of the #low income limit# divided by 12;
- (3) on the #regulatory agreement date#,

 #HPD# shall have determined
 that the condition of such #generating
 site# is sufficient, or will be sufficient
 after required improvements specified in
 the #affordable housing plan# and the
 #regulatory agreement#, to ensure that,
 with normal maintenance and normal
 scheduled replacement of #capital
 elements#, the #affordable housing units#
 will provide a decent, safe and sanitary
 living environment for the entire
 #regulatory period#;
- (4) on the #regulatory agreement date#,

 #HPD# shall have determined either that
 no #capital element# is likely to require
 replacement within 30 years from the
 #regulatory agreement date# or that, with
 regard to any #capital element# that is
 likely to require replacement within 30
 years from the #regulatory agreement
 date#, a sufficient reserve has been
 established to fully fund the replacement
 of such #capital element#;
- (5) except with the prior approval of #HPD#,

 #monthly rents# charged for #affordable
 housing units# shall not be increased to
 reflect the costs of any repair, renovation,
 rehabilitation or improvement performed
 in connection with qualification as a
 #generating site#, even though such
 increases may be permitted by other laws;
 and
- (6) such #affordable housing# shall comply with such additional criteria as may be specified by #HPD# in the #guidelines#.

23-962 Additional Requirements for Homeownership Affordable Housing

The following additional requirements shall apply to #homeownership affordable housing# on a #generating site# for the entire #regulatory period#:

(a) Homeowner Selection

- Upon #sale# #homeownership affordable housing units# shall only be occupied by #eligible buyers# that are #low income households#, #moderate income households# and #middle income households#, as applicable. Upon any subsequent #resale# for the entire #regulatory period#, #homeownership affordable housing units# shall be sold to and occupied by #eligible buyers# at or below the #maximum resale price# on the #sale date#, as applicable. No #homeownership affordable housing unit# shall be sold to or occupied by any #household# or any other person without the prior approval of the #administering
- (2) A #homeowner# may, with the prior approval of the #administering agent#, sublet an #homeownership affordable housing unit# to another #low income household#, #moderate income household#, #middle income household#, or #eligible buyer#, as applicable, for not more than a total of two years, including the term of the proposed sublease, out of the four-year period preceding the termination date of the proposed

- sublease. The aggregate payments made by any sublessee in any calendar month shall not exceed the combined cost of #monthly fees#, #mortgage payments#, utilities and property taxes paid by the sublessor.
- (3) A #homeowner# shall reside in the
 #homeownership affordable housing unit#
 except as provided in paragraph (a)(2) of
 this Section.
- (4) The restrictions in this Section 23-962(a) on the ownership of #homeownership affordable housing units# shall not prevent the exercise of a valid lien by a #mortgage# lender, #cooperative corporation#, #condominium association# or any other entity authorized by the #regulatory agreement# to take possession of a #homeownership affordable housing unit# in the event of default by the #homeowner#. However, any #sale# or #resale# by such lien holder shall be to an #eligible buyer#, in accordance with this Section 23-962(a) and the #guidelines#.

(b) Price

- (1) The #initial price# or #maximum resale
 price# of any #homeownership affordable
 housing unit# shall be set assuming a
 #mortgage#, as defined in section 23-913
 (Definitions Applying to Homeownership
 Generating Sites).
- (2) The #regulatory agreement# shall
 establish the #initial price# for each
 #homeownership affordable housing
 unit#. #HPD# shall set the #initial price#
 to ensure that the combined cost of
 #monthly fees#, #mortgage payments#,
 utilities and property taxes to be paid
 directly by the #homeowner# will not
 exceed 30 percent of the #low income
 limit#, #moderate income limit# or
 #middle income limit#, as applicable.
- (3) Prior to any #resale# of an
 #homeownership affordable housing
 unit#, the #administering agent# shall set
 the #maximum resale price# for such
 #homeownership affordable housing
 unit#
- (4) The #administering agent# shall not approve any #resale# unless the selected #eligible buyer# provides a #down payment# as specified in the #guidelines#.
- (5) An #homeownership affordable housing unit#, or any shares in a #cooperative corporation# appurtenant thereto, shall not secure any debt unless such debt is a #mortgage# that has been approved by the #administering agent#.

(c) Income

- (1) The #administering agent# shall verify
 the #household# income of a proposed
 #homeowner#, in accordance with the
 #guidelines#, prior to the #sale date# of
 any #homeownership affordable housing
 unit# in order to ensure that, upon #sale#,
 it is a #low income household#, #moderate
 income household# or #middle income
 household#, as applicable, and that upon
 #resale#, it is an #eligible buyer#.
- (2) The #administering agent# shall meet reporting requirements on each #sale and #resale# as set forth in the #guidelines#.
- (3) Each year after the #commencement date#, in the month specified in the #regulatory agreement# or the #guidelines#, the #administering agent# shall submit an affidavit to #HPD# attesting that each #resale# of an #homeownership affordable housing unit# during the preceding year complied with all applicable requirements on the #resale date#.

(d) Affordable Housing Plan

- (1) An #affordable housing plan# shall include the building plans, state the number and bedroom mix of the #homeownership affordable housing units# to be #developed#, rehabilitated or preserved, indicate how #homeowners# will be selected upon each #sale# or #resale# of a #homeownership affordable housing unit#, indicate how the #household# income of #eligible buyers# will be verified prior to such #household's initial occupancy# of a #homeownership affordable housing unit# and include such additional information as #HPD# deems necessary.
- (2) An #affordable housing plan# shall demonstrate the feasibility of creating and maintaining #homeownership affordable housing#, including that:

- (i) there will be sufficient revenue to provide for adequate maintenance, operation and administration of the #affordable housing#;
- (ii) #affordable housing units# will
 be sold under the supervision of
 a responsible #administering
 agent# to #eligible buyers# at
 each #sale# and #resale#; and
 - #homeowners# will be selected in an equitable manner in accordance with laws prohibiting discrimination and all other applicable laws.
- (3) The requirements of Section 23-961(d)(3) shall apply.

(e) Housing Standards

(iii)

The requirements of Section 23-96(g) shall apply. In addition, each #homeowner# shall be obligated to maintain each #homeownership affordable housing unit# in accordance with minimum quality standards set forth in the #guidelines#. Prior to any #resale#, #HPD#, or its designee as specified in the #guidelines#, shall inspect the #affordable housing unit# and shall either require the #homeowner# to remedy any condition that violates such minimum quality standards before the #sale date#, or require the retention of a portion of the #resale# proceeds to pay the cost of remedying such condition.

(f) Special requirements for #homeownership preservation affordable housing#.

The following additional requirements shall apply to #homeownership preservation affordable housing#:

- (1) on the #regulatory agreement date#, the #generating site# shall be an existing #residential building#.
- (2) on the #regulatory agreement date#, the average of the #legal regulated rents#, as such term is defined in Section 23-912, for all #homeownership affordable housing units# in the #generating site# that are occupied by #grandfathered tenants# shall not exceed 30 percent of the #low income limit# divided by 12;
- (3) where #grandfathered tenants# continue in residence subsequent to the #regulatory agreement date#, any #affordable housing unit# that is occupied by a #grandfathered tenant# shall be operated subject to the restrictions of Section 23-961 (Additional Requirements for Rental Affordable Housing) until such #affordable housing unit# is purchased and occupied by an #eligible buyer#;
- (4) on the #regulatory agreement date#,

 #HPD# shall have determined that the
 condition of the #generating site# is
 sufficient, or will be sufficient after
 required improvements specified in the
 #affordable housing plan# and the
 #regulatory agreement#, to ensure that,
 with normal maintenance and normal
 scheduled replacement of #capital
 elements#, the #affordable housing units#
 will provide a decent, safe and sanitary
 living environment for the entire
 #regulatory period#;
- (5) on the #regulatory agreement date#,

 #HPD# shall have determined either that
 no #capital element# is likely to require
 replacement within 30 years from the
 #regulatory agreement date# or that, with
 regard to any #capital element# that is
 likely to require replacement within 30
 years from the #regulatory agreement
 date#, a sufficient reserve has been
 established to fully fund the replacement
 of such #capital element#; and
- (6) such #affordable housing# shall comply with such additional criteria as may be specified by #HPD# in the #guidelines#.
- (g) Special requirements for #homeownership substantial rehabilitation affordable housing#.

The following additional requirements shall apply to #homeownership substantial rehabilitation affordable housing#:

- (1) on the #regulatory agreement date#, the #generating site# shall be an existing #building#;
- (2) such #affordable housing# shall be
 created through the rehabilitation of such
 existing #building# at a cost per
 completed #homeownership affordable
 housing unit# that exceeds a minimum
 threshold set by #HPD# in the
 #guidelines#;
- (3) on the #regulatory agreement date#, the average of the #legal regulated rents#, as such term is defined in Section 23-912, for all #homeownership affordable housing units# in the #generating site# that are occupied by #grandfathered tenants# shall not exceed 30 percent of the #low income limit# divided by 12;

- where #grandfathered tenants# continue
 in residence subsequent to the
 #regulatory agreement date#, any
 #affordable housing unit# that is occupied
 by a #grandfathered tenant# shall be
 operated subject to the restrictions of
 Section 23-961 (Additional Requirements
 for Rental Affordable Housing) until such
 #affordable housing unit# is purchased
 and occupied by an #eligible buyer#;
- (5) on the #regulatory agreement date#,

 #HPD# shall have determined that the
 condition of such #generating site# is
 sufficient, or will be sufficient after
 required improvements specified in the
 #affordable housing plan# and the
 #regulatory agreement#, to ensure that,
 with normal maintenance and normal
 scheduled replacement of #capital
 elements#, the #affordable housing units#
 will provide a decent, safe and sanitary
 living environment for the entire
 #regulatory period#;
- (6) on the #regulatory agreement date#,

 #HPD# shall have determined either that
 no #capital element# is likely to require
 replacement within 30 years from the
 #regulatory agreement date# or that, with
 regard to any #capital element# that is
 likely to require replacement within 30
 years from the #regulatory agreement
 date#, a sufficient reserve has been
 established to fully fund the replacement
 of such #capital element#; and
- (7) such #affordable housing# shall comply with such additional criteria as may be specified by #HPD# in the #guidelines#.

APPENDIX A INCLUSIONARY HOUSING DESIGNATED AREAS

The boundaries of #Inclusionary Housing designated areas# are shown on the maps listed in this Appendix A. The #residence districts# listed for such areas shall include #commercial districts# where #residential buildings# or the #residential# portion of #mixed buildings# are governed by #bulk# regulations of such #residence districts#.

(a) In Community District 1, in the Borough of
Brooklyn, Waterfront Access Plan BK-1, as set
forth in Section 62-352, and the R6, R6A, R6B and
R7A Districts within the areas shown on the
following Maps 1 and 2:

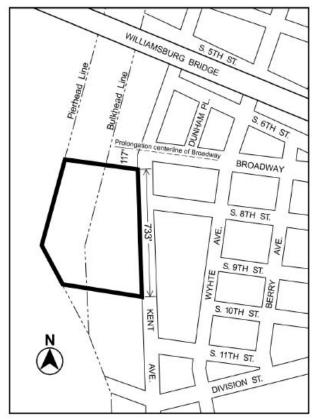


<u>Map 1</u> <u>Portion of Community District 1, Brooklyn</u>



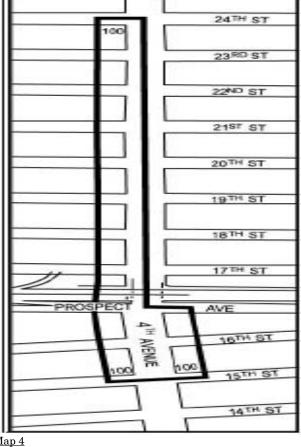
<u>Map 2</u> Portion of Community District 1, Brooklyn

(b) In Community District 1, in the Borough of
Brooklyn, the R7-3 Districts within the area shown
on the following Map 3:



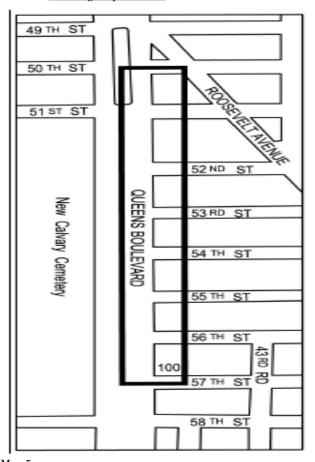
Map 3
Portion of Community District 1, Brooklyn

(c) In Community District 7, in the Borough of
Brooklyn, the R8A District within the area shown
on the following Map 4:

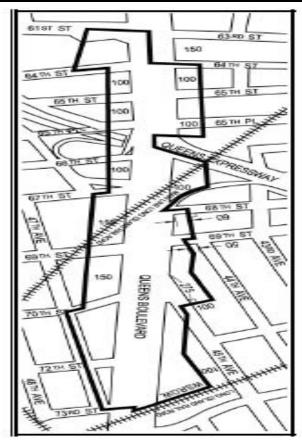


Map 4
Portion of Community District 7, Brooklyn

(d) In Community District 2, in the Borough of Queens, the R7X Districts within the areas shown on the following Maps 5 and 6:

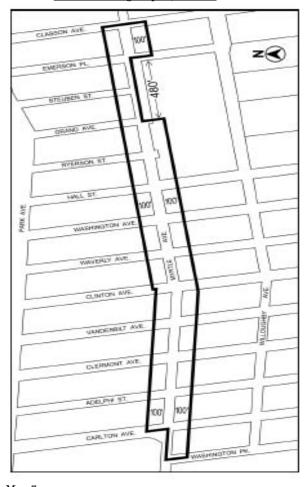


Map 5 Portion of Community District 2, Queens

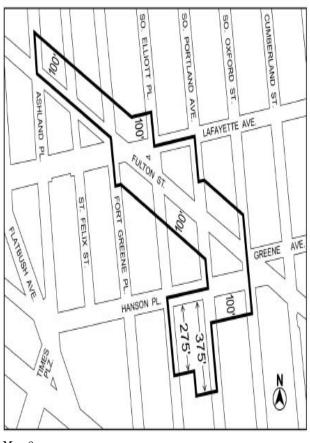


Map 6 Portion of Community District 2, Queens

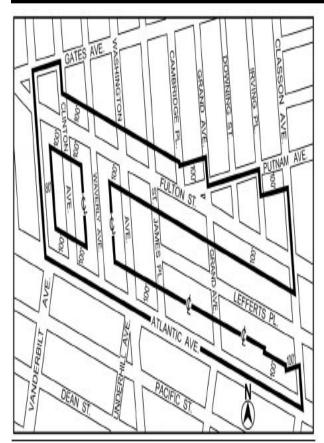
(e) In Community District 2, in the Borough of
Brooklyn, the R7A Districts within the areas shown
on the following Maps 7, 8 and 9:



<u>Map 1</u> Portion of Community District 2, Brooklyn

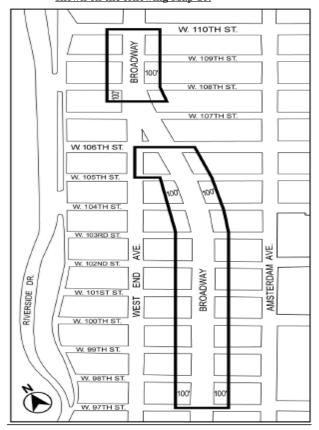


<u>Map 8</u> Portion of Community District 2, Brooklyn



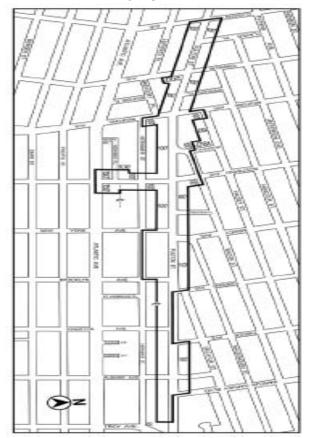
Map 9 Portion of Community District 2, Brooklyn

In Community District 7, in the Borough of Manhattan, the R9A Districts within the areas shown on the following Map 10:

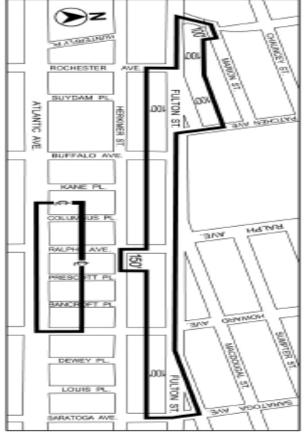


Portion of Community District 7, Manhattan

In Community District 3, in the Borough of Brooklyn, the R7D Districts within the areas shown on the following Maps 11 and 12:

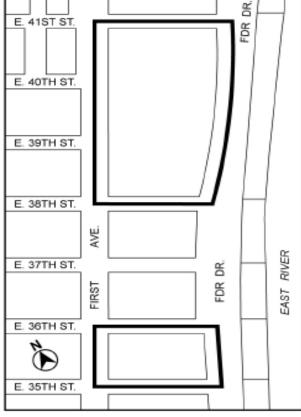


MAP 11 Portion of Community District 3, Brooklyn



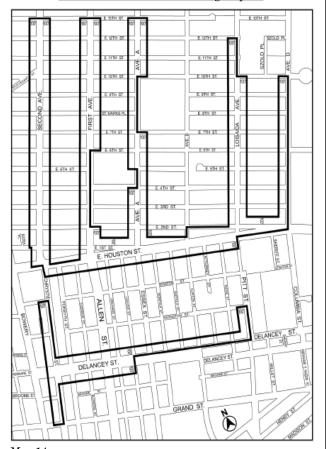
MAP 12 Portion of Community District 3, Brooklyn

In Community District 6, in the Borough of Manhattan, the R10 Districts within the areas shown on the following Map 13:



Portion of Community District 6, Manhattan

In Community District 3, in the Borough of Manhattan, the R7A, R8A and R9A Districts within the areas shown on the following Map 14:



<u>Map 14</u> Portion of Community District 3, Manhattan

In addition, the following special purpose districts contain #Inclusionary Housing designated areas#, as set forth within the special purpose district:

- Special Hudson Yards District see Section 93-23 (Modifications of Inclusionary Housing Program) (2)<u>Special West Chelsea District – see Section 98-26</u> (Modifications of Inclusionary Housing Program) (3) Special Downtown Jamaica District - see Section
- 115-211 (Special Inclusionary Housing Regulations) Special 125th Street District see Section 97-421 <u>(4)</u> (Inclusionary Housing)
- <u>(5)</u> <u>Special Long Island City Mixed Use District – see</u> Section 117-631 (Floor area ratio and lot coverage modifications)
- Special Garment Center District see Section 93-(6)23 (Modifications of Inclusionary Housing Program)
- (7)<u>Special Southern Hunters Point District – see</u> Section 125-22 (Newtown Creek Subdistrict)

* * *

24-161

Maximum floor area ratio for zoning lots containing community facility and residential uses

 $R1\ R2\ R3\text{-}1\ R3A\ R3X\ R4\text{-}1\ R4A\ R4B\ R5D\ R6A\ R6B\ R7\text{-}2\ R7A$ R7B R7D R7X R8 R9 R10

In the districts indicated, for #zoning lots# containing #community facility# and #residential uses#, the maximum #floor area ratio# permitted for a #community facility use# shall be as set forth in Section 24-11, inclusive, and the maximum #floor area ratio# permitted for a #residential use# shall be as set forth in Article II, Chapter 3, provided the total of all such #floor area ratios# does not exceed the greatest #floor area ratio# permitted for any such #use# on the #zoning lot#.

In the #Inclusionary Housing designated areas# set forth in Section 23-922 (Inclusionary Housing designated areas), except within Waterfront Access Plan BKk-1, and in Community District 1, Brooklyn, in R6 Districts without a letter suffix, the maximum #floor area ratio# permitted for #zoning lots# containing #community facility# and #residential uses# shall be the base #floor area ratio# set for th in Section 23-9542 for the applicable district. Such base #floor area ratio# may be increased to the maximum #floor area ratio# set forth in such Section only through the provision of #affordable housing# pursuant to Section 23-90 (INCLUSIONARY HOUSING), inclusive.

35-31 Maximum Floor Area Ratio for Mixed Buildings

C1 C2 C3 C4 C5 C6

In all districts, except as set forth in Section 35-311, the provisions of this Section shall apply to any #zoning lot# containing a #mixed building#.

The maximum #floor area ratio# permitted for a $\# commercial \# \ or \ \# community \ facility \ use \# \ shall \ be \ as \ set$ forth in Article III, Chapter 3, and the maximum #floor area ratio# permitted for a #residential use# shall be as set forth in Article II, Chapter 3, provided the total of all such #floor area ratios# does not exceed the greatest #floor area ratio# permitted for any such #use# on the #zoning lot#. However, in C4-7 Districts within Community District 7 in the Borough of Manhattan, such maximum #residential floor area ratio# may be increased pursuant to the provisions of Section 23-90 (INCLUSIONARY HOUSING), inclusive.

In the #Inclusionary Housing designated areas# set forth in Section 23-922 (Inclusionary Housing designated areas), except within Waterfront Access Plan BK-1, and in Community District 1, Brooklyn, in R6 Districts without a letter suffix, the maximum #floor area ratio# permitted for #zoning lots# containing #residential# and #commercial# or #community facility uses# shall be the base #floor area ratio# set forth in Section 23-9542 for the applicable district. Such base #floor area ratio# may be increased to the maximum #floor area ratio# set forth in such Section only through the provision of #lower income affordable housing# pursuant to Section 23-90 (INCLUSIONARY HOUSING), inclusive.

A non-#residential use# occupying a portion of a #building# that was in existence on December 15, 1961, may be changed to a #residential use# and the regulations on maximum #floor area ratio# shall not apply to such change of #use#.

ARTICLE VI

SPECIAL REGULATIONS APPLICABLE TO CERTAIN

Chapter 2

Special Regulations Applying in the Waterfront Area

62-35

Special Bulk Regulations in Certain Areas Within Community District 1, Brooklyn

62 - 352

Inclusionary Housing

The provisions of Section 23-90 (INCLUSIONARY HOUSING), inclusive, shall apply in R7-3 Districts in Community District 1, Borough of Brooklyn, and in R6, R7D and R8 Districts within Waterfront Access Plan BK-1, as modified in this Section.

(a) Definitions

For the purposes of this Section, matter in italics is defined in Sections 12-10, or in Section 23-90 (INCLUSIONARY HOUSING), inclusive or in this Section, as modified.

Fair rent

At initial occupancy of #lower income housing# that is occupied by a #moderate income household# as defined in this Section, "fair rent" shall include an annual rent for each such housing unit equal to not more than 30 percent of the annual income of the tenant of such housing (the "30 Percent Standard").

Upon renewal of a lease for such an existing tenant in #lower income housing#, #fair rent# (the "Rent Stabilization Standard") is not more than the thencurrent #fair rent# for such housing plus a percentage increase equal to the percentage increase for a renewal lease of the same term permitted by the Rent Guidelines Board, or its successor, for units subject to the rent stabilization leaves.

After initial occupancy, upon rental of #lower income housing# to a new tenant, #fair rent# is not more than the higher of:

(1) the then currently applicable "30 Percent Standard": or

(2) the Rent Stabilization Standard.

In order for rent to be #fair rent#, the following must also apply:

There shall be no additional charge to the tenant for the provision of heat and electric service, except that the Commissioner of Housing Preservation and Development may approve a #lower income housing plan# making a #lower income# or #moderate income household# responsible for the payment of utilities as long as the sum of the following do not exceed 30 percent of said #lower income# or #moderate income household's# income:

(i) the initial #fair rent#; and

the monthly costs of areasonable compensation forthese utilities, by an energyconservative household of
modest circumstancesconsistent with the
requirements of a safe, sanitary
and healthful living environment.

However, the Commissioner of Housing Preservation and Development may determine that rents satisfying the requirements of City, State or Federal programs assisting #lower income housing# will be considered #fair rent#, provided that such rents do not exceed 30 percent of a #moderate income household's# income and provided further that upon expiration or termination of the requirements of the City, State or Federal program, rent increases and re rentals shall be subject to the higher of the then currently applicable 30 Percent Standard or the Rent Stabilization Standard.

Lower income housing

For the purposes of this Section, "lower income housing" shall include #standard units# occupied, or to be occupied, by #lower income# or #moderate income households#.

Moderate income household

For the purposes of this Section, a "moderate income household" is a #family# having an income equal to or less than the following proportion of the income limits (the "80 Percent of SMSA Limits") for New York City residents established by the U. S. Department of Housing and Urban Development pursuant to Section 3(b)(2) of the United States Housing Act of 1937, as amended, for lower income families receiving housing assistance payments: 125/80

- (b) #Floor area <u>compensation</u># increase
 - (1) For #zoning lots# located in R8 Districts, or located partially in R8 Districts and partially in R6 Districts, the maximum permitted #floor area ratio# on such #zoning lots# may be increased in R6 Districts from 2.43 to 2.75, and in R8 Districts from 4.88 to 6.5; and for #zoning lots# located in R7-3 Districts, the maximum permitted #floor area ratio# on such #zoning lots# may be increased from 3.75 to 5.0, provided that:
 - (i) the amount of #low income floor area# is equal to at least 20 percent of the total #residential floor area#, exclusive of ground-floor non-#residential floor area#, on the #zoning lot#-is occupied by #lower income households#; or
 - (ii) the amount of #low income floor area# is equal to at least 10 percent of the total #residential floor area#, exclusive of ground-

floor non-#residential floor area#, on the #zoning lot# is eccupied by #lower income households#, and the #moderate income floor area# is equal to at least 15 percent of the total #residential floor area#, exclusive of ground-floor non-#residential floor area#, on the #zoning lot# is occupied by #moderate income households#.

- (2) For #zoning lots# located entirely within R6 Districts, the maximum permitted #floor area ratio# may be increased from 2.43 to 2.75, provided that:
 - (i) the amount of #low income floor
 area# is equal to at least 7.5
 percent of the total #residential
 floor area#, exclusive of groundfloor non-#residential floor
 area#, on the #zoning lot# is
 occupied by #lower income
 households#; or
 - (ii) the amount of #low income floor area# is equal to at least five percent of the total #residential floor area#, exclusive of groundfloor non-#residential floor area#, on the #zoning lot# is occupied by #lowe seholds#, and the amount of #moderate income floor area# is equal at least five percent of the total #residential floor area#, exclusive of ground-floor non-#residential floor area#, on the #zoning lot# is occupied by #moderate income households#

Where #lower# or moderate #income housing# is provided on a #zoning lot# other than the #zoning lot# occupied by the #compensated development#, the percentage of #residential floor area# required to be occupied by such households, pursuant to this Section, shall be determined as a percentage of the #residential floor area# on the #zoning lot# of such #compensated development#, inclusive of #floor area# bonused pursuant to this Section.

For the purposes of determining the amount of #lower income housing# required to increase the maximum permitted #floor area# pursuant to this paragraph, (b), community facility #floor area# used as a philanthropic or not for profit institution with sleeping accommodations shall be considered #residential floor area#.

For the purposes of this paragraph (b), inclusive, #low income floor area# may be considered #moderate income floor area#, and #moderate income floor area# may be considered #middle income floor area#.

Any #zoning lot# located entirely within an R6 District that, in conjunction with a #zoning lot# located partially or entirely within an R8 District, utilizes a distribution of #floor area#, #lot coverage# or #residential# density without regard to #zoning lot lines# or district boundaries pursuant to Section 62-353 (Special floor area, lot coverage and residential density distribution regulations), shall comply with the provisions of paragraph (b)(1) of this Section.

(c) #Lower Income Housing# Requirements

#Developments# that increase #floor area# in accordance with the provisions of this Section shall comply with the #lower income housing# requirements of Section 23-95, except as modified in this paragraph, (c).

1) The provisions of Section 23-95, paragraph (b), shall apply, except that in addition, incoming households of #standard units# in #lower income housing# may be #moderate income households#, and sublessees of a #moderate income household# may also be a #moderate income household#

Furthermore, on and after the issuance of a certificate of occupancy for #lower income housing#, the #administering agent# shall have a duty to rent such housing to lower or #moderate income households#, as provided in this Section and in the approved #lower income housing plan#.

This duty to rent shall be satisfied by the #administering agent#, if such agent has in fact rented all such units to #lower# or #moderate income households#, as provided in this Section or has, in good faith, made a continuing public offer to rent such units at rents no greater than the rents authorized by this program or otherwise at law.

The provisions of Section 23 95, paragraph (d), shall apply, except that prior to renting #lower income housing#, the #administering agent# shall verify the

income of each household to occupy such housing, to assure that the households are #lower# or #moderate income households# as provided by this Section. The #administering agent# shall submit an affidavit to the Commissioner of Housing Preservation and Development upon initial occupancy and annually thereafter attesting that all incoming occupants of #lower income housing# are lower or #moderate income households# as required by the provisions of this Section and in the approved #lower income housing# plan.

The provisions of Sections 23 951, 23 952 and 23-953 shall apply, except that with et to Sections 23 951, paragraph (a), 23 952, paragraph (b) and 23 953, paragraph (a), #lower income housing# shall be maintained and leased to #lov or #moderate income households#, as provided in this Section, for the life of the ed #floor area#, and in a with the approved #lower income housing plan#. Furthermore, Section 23-953, paragraph (a), shall be modified to provide that the #administering agent# shall not be required to verify the income of households in tenancy as of the date upon which the Commissioner of Housing Preservation and Development approves the #lower income housing# plan.

(d) Permits and certificate of occupancy

The requirements of paragraphs (f) (b) and (c) of Section 23-954 shall not apply. In lieu thereof, the provisions of this paragraph (d), shall apply be modified as follows:

No building permit for any portion of the #compensated development# that utilizes #floor area compensation# bonused pursuant to paragraph (b) of this Section, or is located on any #story# that utilizes the increased height for #developments# that provide Inclusionary Housing as set forth in paragraph (b)(2) of Section 62-354 (Special height and setback regulations) shall be issued until the #HPD Commissioner# of Housing Preservation and Development certifies that an acceptable #lower income housing plan# has been filed and approved has issued a #permit notice# with respect to the #affordable housing# that generates such #floor area compensation#.

No temporary or permanent certificate of occupancy shall be issued for any portion of the #compensated development# that utilizes #floor area compensation# bonused pursuant to paragraph (b) of this Section, or is located on any #story# that utilizes the increased height for #developments# that provide Inclusionary Housing as set forth in paragraph (b)(2) of Section 62-354, until a temporary certificate of occupancy for each unit of #lower income housing# that is the subject of the #lower income housing plannegulatory agreement# accepted by the Commissioner of Housing vation and Development has been if the building has a valid certificate of occupancy and no new certificate of occupancy is required under the preservation option, until the #HPD Commissioner# has certified to the Depart Buildings that the applicant has fulfilled its obligations has issued a #completion notice# with respect to the #lower income affordable housing#. No permanent certificate of occupancy shall be issued for any portion of the #compensated development# that utilizes #floor area# bonused pursuant to paragraph (b) of this Section, or is located on any #story# which utilizes the in height for #developments# that provide Inclusionary Housing as set forth in paragraph (b)(2) of Section 62 354, until a permanent certificate of occupancy for each unit of #lower income housing# that is the subject of the #lower income housing plan# accepted by the nissioner of Housing Prese Development has been issued or, if the building has a valid certificate of occupancy and no ne certificate of occupancy is required under the preservation option, until the #Commissioner# has certified to the Department of Buildings that the applicant has fulfilled its obligations with respect to the #lower income housing#.

Prior to the issuance of any temporary or permanent certificate of occupancy for any portion of the #compensated development# that utilizes #floor area# bonused pursuant to paragraph (b) of this Section, or is located on any #story# that utilizes the increased height for #developments# that provide Inclusionary Housing as set forth in paragraph (b)(2) of Section 62-254, the #Commissioner# of Housing Preservation and Development shall certify that the #lower income housing# is in compliance with the #lower income housing plan#.

ARTICLE IX SPECIAL PURPOSE DISTRICTS

* * *
Chapter 3
Special Hudson Yards District

* * *

93-23

Modifications of Inclusionary Housing Program The provisions of Section 23-90 (INCLUSIONARY HOUSING), inclusive, shall be applicable within Subdistrict C (34th Street Corridor) and Subareas D1 and D2 of Subdistrict D (Hell's Kitchen) of the #Special Hudson Yards District# and Area P2 of the #Special Garment Center District#, except as modified in this Section. However, the modifications set forth in this Section shall not be applicable in the area bounded by West 35th Street, Eighth Avenue West 33rd Street, and a line 100 feet east of and parallel to Ninth Avenue, where the underlying provisions of Section 23-90, (INCLUSIONARY HOUSING), inclusive, shall apply shall be #Inclusionary Housing designated areas# pursuant to Section 12-10 (DEFINITIONS) for the purpose of making the Inclusionary Housing Program regulations of Section 23-90 (INCLUSIONARY HOUSING), inclusive, applicable as modified within the Special Districts.

93-231 Definitions

For the purposes of this Chapter, <u>matter in italics is defined</u> in Sections 12-10, or in Section 23-90 (INCLUSIONARY HOUSING), inclusive. the following definitions in Section 23 shall be modified:

Administering agent

The "administering agent" is the entity or entities identified in the #lower income housing plan# as responsible for ensuring compliance with such plan.

The #administering agent# shall be a not for profit organization, unless the Commissioner of Housing Preservation and Development finds that a good faith effort by the developer of the #compensated development# to secure a qualified not for profit organization as the #administering agent# was unsuccessful. However, the Commissioner may approve an entity that is responsible for compliance monitoring pursuant to City, State or Federal funding sources, to serve as the #administering agent# during such compliance period.

If an entity other than a not for profit organization is proposed to serve as the #administering agent#, and the affected Community Board objects during its review period to the approval of the proposed entity, the Commissioner shall respond in writing to the Community Board's objections prior to approving the proposed entity to serve as #administering agent#.

Fair rent

"Fair rent" shall be as defined in Section 23 93 with respect to "standard units" occupied by "lower income households", except that the Commissioner of Housing Preservation and Development may determine that rents satisfying the requirements of City, State or Federal programs assisting "lower income housing" will be considered "fair rent," provided that such rents do not exceed 30 percent of a "lower income household"'s income, and provided further that upon expiration or termination of the requirements of the city, state or federal program, rent increases and re rentals shall be subject to the higher of the then currently applicable Section 8 Standard or the Rent Stabilization Standard.

The following definition of "fair rent" shall apply to #moderate income households# and #middle income households#. At initial occupancy of #lower income housing# that is occupied by a #moderate income household# or a #middle income household# as defined in this Section, #fair rent# shall include an annual rent for each such housing unit equal to not more than 30 percent of the annual income of the tenant of such housing (the "30 Percent Standard").

Upon renewal of a lease for such an existing tenant in #lower income housing#, #fair rent# (the "Rent Stabilization Standard") is not more than the then current #fair rent# for such housing plus a percentage increase equal to the percentage increase for a renewal lease of the same term permitted by the Rent Guidelines Board for units subject to the rent stabilization law.

After initial occupancy, upon rental of #lower income housing# to a new tenant, #fair rent# is not more than the higher of:

a) the then currently applicable "30 Percent-Standard": or

(b) the Rent Stabilization Standard.

In order for rent to be #fair rent#, the following must also apply:

There shall be no additional charge to the tenant for the provision of heat and electric service, except that the Commissioner of Housing Preservation and Development may approve a #lower income housing plan# making a #lower income#, #moderate income# or #middle income household# responsible for the payment of utilities as long as the sum of the following does not exceed 30 percent of said #lower income#, #moderate income# or #middle income household's# income:

(1) the initial #fair rent#; and

(2) the monthly costs of a reasonablecompensation for these utilities, by anenergy conservative household of modestcircumstances consistent with therequirements of a safe, sanitary and
healthful living environment.

The Commissioner of Housing Preservation and Development may determine that rents satisfying the requirements of City, State or Federal

programs assisting #lower income housing# will be considered #fair rent#, provided that such rents do not exceed 30 percent of a #moderate income# or #middle income household#'s income, as applicable, and provided further that upon expiration or termination of the requirements of the City, State or Federal program, rent increases and re rentals shall be subject to the higher of the then currently applicable 30 Percent Standard or the Rent Stabilization Standard.

At initial occupancy of any #lower income housing# occupied by a #moderate income# or #middle income household#, a portion of the #fair rents# may be for the payment of the principal or interest on debt, and such housing may secure debt, provided that, as of the date of the approval of the #lower income housing plan#, the Commissioner of Housing Preservation and Development finds that the total annual rent, when such interest and principal payments are deducted, is in compliance with the requirements of paragraph (e) of Section 23–95 (Lower Income Housing Requirements), and provided that the lender agrees to enter into a written agreement which subordinates such debt to the provisions of the #lower income housing plan#.

Lower income household

#Lower income households# shall also include all existing households in tenancy, provided such households occupy units that are within a #building# in which rents for all occupied units are regulated by City or State law, and the aggregate maximum permitted annual rent roll for such occupied units, divided by the number of occupied units, is less than 30 percent of the applicable income limit for a #lower income household# as provided in this Section. In determining the applicable income limit for such #lower income households#, the Commissioner of Housing Preservation and Development may make adjustments, consistent with the U.S. Department of Housing and Urban Development regulations, for the number of persons residing in each unit.

Lower income housing

For the purposes of Section 93–23 (Modifications of Inclusionary Housing Program), inclusive, "lower income housing", as defined in Section 23–93, shall include #standard units# assisted under City, State or federal programs. #Lower income housing# shall also include #standard units# occupied or to be occupied by #lower income households#, as defined in Section 23–93, and #moderate income# or #middle income households#, as defined in this Section.

Moderate income household

For the purposes of Section 93-23, inclusive, a "moderate income household" is a #family# having an income equal to or less than the following proportion of the income limits (the "80 Percent of SMSA Limits") for New York City residents established by the U.S. Department of Housing and Urban Development pursuant to Section 3(b)(2) of the United States Housing Act of 1937, as amended, for lower income families receiving housing assistance payments: 125/80.

Middle income household

For the purposes of Section 93–23, inclusive, a "middle income household" is a #family# having an income equal to or less than the following proportion of the income limits (the "80 Percent of SMSA Limits") for New York City residents established by the U.S. Department of Housing and Urban Development pursuant to Section 3(b)(2) of the United States Housing Act of 1937, as amended, for lower income families receiving housing assistance payments: 175/80.

93-232

Floor area increase

The provisions of Section 23-9452 (Floor Area Compensation in Inclusionary Housing designated areas) shall not apply. In lieu thereof, the #floor area# compensation provisions of this Section shall apply. In accordance with the provisions set forth in Section 93-22 (Floor Area Regulations in Subdistricts B, C, D and E) or 121-31 (Maximum Permitted Floor Area), the maximum permitted #residential floor area ratio# for #developments# or #enlargements# that provide #affordable housing# pursuant to the Inclusionary Housing program may be increased, as follows:

- (a) The permitted #floor area ratio# may be increased from 6.5, or as otherwise specified in Section 93-22, to a maximum of 9.0, provided that:
 - 1) the amount of #low income floor area# is
 equal to at least 10 percent of the total
 #residential floor area# on the #zoning
 lot#, inclusive of #floor area# bonused
 pursuant to this Section, shall be occupied
 by #lower income households#; or
 - (2) the amount of #low income floor area# is equal to at least five percent of the total #residential floor area# on the #zoning lot#, inclusive of #floor area# bonused pursuant to this Section, shall be occupied by #lower income households#, and the amount of #moderate income floor area# is equal to at least 7.5 percent of the total #residential floor area# on the #zoning lot# inclusive of #floor area# bonused pursuant to this Section, shall be occupied by #moderate income households#; or
 - (3) the amount of #low income floor area# is equal to at least five percent of the total #residential floor area# on the #zoning lot#, inclusive of #floor area# bonused pursuant to this Section, shall be occupied

by #lower income households#, and the amount of #middle income floor area# is equal to at least 10 percent of the total #residential floor area# on the #zoning lot#, inclusive of #floor area# bonused pursuant to this Section, shall be occupied by #middle income households#.

- (b) The permitted #floor area ratio# may be increased from 9.0 to a maximum of 12.0, provided that:
 - (1) the amount of #low income floor area# is
 equal to at least 20 percent of the total
 #residential floor area# on the #zoning
 lot#, inclusive of #floor area# bonused
 pursuant to this Section, shall be occupied
 by #lower income households#; or
 - (2) the amount of #low income floor area# is equal to at least 10 percent of the total #residential floor area# on the #zoning lot#, inclusive of #floor area# bonused pursuant to this Section, shall be occupied by #lower income households#, and the amount of #moderate income floor area# is equal to at least 15 percent of the total #residential floor area# on the #zoning lot#, inclusive of #floor area# bonused pursuant to this Section, shall be occupied by #moderate income households#: or
 - (3) the amount of #low income floor area# is equal to at least 10 percent of the total #residential floor area# on the #zoning lot#, inclusive of #floor area# bonused pursuant to this Section, shall be occupied by #lower income households#, and the amount of #middle income floor area# is equal toat least 20 percent of the total #residential floor area# on the #zoning lot#, inclusive of #floor area# bonused pursuant to this Section, shall be occupied by #middle income households#.

For the purposes of this Section 93-232, inclusive, #low income floor area# may be considered #moderate income floor area# or #middle income floor area#, and #moderate income floor area# may be considered #middle income floor area#. Where #lower#, #moderate# or #middle income housing# is provided on a #zoning lot# other than the #zoning lot# occupied by the compensated #development#, the percentage of #residential floor area# required to be occupied by such households pursuant to this Section shall be determined as a percentage of the #residential floor area# on the #zoning lot# of such compensated #development#, inclusive of #floor area# bonused pursuant to this Section.

Lower income housing requirements

#Developments# that increase #floor area# in accordance with the provisions of this Section shall comply with the lower income housing requirements of Section 23-95, except as modified in this Section.

The provisions of paragraph (b) (Tenant selection) of Section 23-95 shall apply, except that, in addition, incoming households of #standard units# in #lower income households#, and sublessees of a #moderate# or #middle income household# may also be a #moderate# or #middle income household# may also be a #moderate# or #middle income household#. Furthermore, on and after the issuance of a certificate of occupancy for #lower income housing#, the #administering agent# shall have a duty to rent such housing to #lower#, #moderate# or #middle income households#, as provided in this Section and in the approved #lower income housing plan#.

This duty to rent shall be satisfied by the #administering agent# if such agent has in fact rented all such units to #lower#, #moderate# or #middle income households#, as provided in this Section and in the approved #lower income housing plan#, or has, in good faith, made a continuing public offer to rent such units at rents no greater than the rents authorized by this program or otherwise at law.

- The provisions of paragraph (d) (Income verification) of Section 23-95 shall apply. that prior to renting #lower income housing#, the #administering agent# shall verify the income of each household to occupy such housing to assure that the households are #lower#, #moderate# or #middle income households# as provided by this Section and in the approved #lower income housing plan#. The #administering agent# shall submit an affidavit to the Commissioner of Housing Preservation and Development upon initial occupancy and annually thereafter attesting that all incoming occupants of #lower income housing# are #lower#, #moderate# or #middle income households# as required by the provisions of this Section and in the approved #lower income housing
- (e) The provisions of paragraph (g) (Insurance) of Section 23-95 may be modified by the Commissioner of Housing Preservation and Development to provide priority for lenders participating in the financing of #lower income housing# that is assisted under City, State or Federal programs.
- (d) Permits and certificate of occupancy

The requirements of paragraph (f) of Section 23-95

shall not apply. In lieu thereof, the provisions of this paragraph, (d), shall apply.

No building permit for any portion of the #compensated development# that utilizes #floor area# bonused pursuant to Section 93-232 (Floor area increase) shall be issued until the Commissioner of Housing Preservation and Development certifies that an acceptable #lower income housing plan# has been filed and approved

No temporary certificate of occupancy shall be ed for any portion of the #compensated development# that utilizes #floor area# bonu pursuant to Section 93-232 until a temporary certificate of occupancy for each unit of #lower income housing# that is the subject of the #lower income housing plan# accepted by the Commissioner of Housing Preservation and Development has been issued, or, if the building has a valid certificate of occupancy and no new certificate of occupancy is required under the preservation option, until the Commissioner has certified to the Department of Buildings that the applicant has fulfilled its obligations with re the #lower income housing#. No permanent certificate of occupancy shall be issued for any portion of the #compensated development# that utilizes #floor area# bonused pursuant to Section 93-232 until a permanent certificate of occupancy each unit of #lower income housing# that is the subject of the #lower income housing plan# accepted by the Commissioner of Housing Preservation and Development has been if the building has a valid certificate of occupancy and no new certificate of occupancy is required under the preservation option, until the Commissioner has certified to the Department of Buildings that the applicant has fulfilled its obligations with respect to the #lower income

Prior to the issuance of any temporary or permanent certificate of occupancy for any portion of the #compensated development# that utilizes #floor area# bonused pursuant to Section 03-232 the Commissioner of Housing Preservation and Development shall certify that the #lower income housing# is in compliance with the #lower income housing plan#.

The provisions of Sections 23-951 (On site new construction option), 23-952 (Substantial rehabilitation and off-site new construction option) and 23-953 (Preservation option) shall apply, except on follows:

(i) with respect to Sections 23 951,
paragraph (a), 23 952, paragraph (b), and
23 953, paragraph (a), #lower income
housing# shall be maintained and leased
to #lower#, #moderate# or #middle
income households#, as provided in this
Section, for the life of the increased #floor
area#, and in accordance with the
approved #lower income housing plan#;

(ii) if the #lower income housing# is subject to the requirements of city, state or federal programs assisting the lower income housing that have size and distribution requirements conflicting with the size and distribution requirements of Section 23 951, paragraph (b), then the size and distribution requirements of Section 23 951, paragraph (b) may be waived by the Commissioner of Housing Preservation and Development to facilitate the #development# of #lower income housing#; and

(iii) Section 23 953 (a) shall be modified to provide that the #administering agent# shall not be required to verify the income of households in tenancy as of the date upon which the Commissioner of Housing Preservation and Development approves the #lower income housing plan#.

Chapter 7 Special 125th Street District

4/30/08

97-42

Floor Area Bonuses

The maximum #floor area ratio# for a #development# or #enlargement# within the #Special 125th Street District# may be increased by a floor area bonus, pursuant to Sections 97-421 and 23-90 (INCLUSIONARY HOUSING), inclusive, or 97-422 (Floor area bonus for visual or performing arts uses), which may be used concurrently.

4/30/08

97-421

Inclusionary Housing

Within the #Špecial 125th Street District#, C4-4D, C4-7 and C6-3 Districts shall be #Inclusionary Housing designated areas#, pursuant to Section 12-10 (DEFINITIONS), for the purpose of making the Inclusionary Housing Program regulations of Section 23-90, inclusive, and this Section, applicable within the Special District. Within such #Inclusionary Housing designated areas#, the #residential floor area ratio# may be increased by an Inclusionary Housing bonus, pursuant to the provisions of Sections 23-90

(INCLUSIONARY HOUSING), inclusive.

Chapter 8 Special West Chelsea District

~ ~ ~

98-26

Modifications of Inclusionary Housing Program

The provisions of Section 23 90 (INCLUSIONARY HOUSING), inclusive are incorporated and modified wWithin the #Special West Chelsea District#, C6-3 and C6-4 Districts within Subareas A through D, and I, shall be #Inclusionary Housing designated areas#, pursuant to Section 12-10 (DEFINITIONS), for the purpose of making the Inclusionary Housing program regulations of Section 23-90, inclusive, applicable as modified within the Special District. as set forth in this Section. inclusive.

98-261

Definitions

For the purposes of this Chapter, matter in italics is defined in Sections 12-10 or in Section 23-90 (INCLUSIONARY HOUSING), inclusive. The following definitions in Section 23-93 shall be modified:

Administering agent

The "administering agent" is not required to be a not forprofit organization if the #floor area# of the #standard units# comprising the #lower income housing# constitutes less than half of the total #residential floor area# or community facility #floor area used# as a not for profit institution with sleeping accommodations in the #building#.

Fair ront

At initial occupancy of #lower income housing# that is occupied by a #moderate income household# or a #middle income household# as defined in this Section, "fair rent" shall include an annual rent for each such housing unit equal to not more than 30 percent of the annual income of the tenant of such housing (the "30 Percent Standard").

Upon renewal of a lease for such an existing tenant in #lower income housing#, #fair rent# (the "Rent Stabilization Standard") shall be not more than the then current #fair rent# for such housing plus a percentage increase equal to the percentage increase for a renewal lease of the same term permitted by the Rent Guidelines Board, or its successor, for units subject to the rent stabilization law.

After initial occupancy, upon rental of #lower income housing# to a new tenant, #fair rent# shall be not more than the higher of:

(a) the then currently applicable "30 Percent Standard"; or

(b) the Rent Stabilization Standard.

In order for rent to be #fair rent#, the following must also apply:

There shall be no additional charge to the tenant for the provision of heat and electric service, except that the Commissioner of Housing Preservation and Development may approve a #lower income housing plan# making a #lower income#, #moderate income# or #middle income household# responsible for the payment of utilities as long as the sum of the following do not exceed 30 percent of said #lower income#, #moderate income# or #middle income household's# income:

(1) the initial #fair rent#; and

2) the monthly costs of a reasonablecompensation for these utilities, by anenergy conservative household of modestcircumstances consistent with the requirements of a safe, sanitary and healthful living environment.

However, the Commissioner of Housing Preservation and Development may determine that rents satisfying the requirements of City, State or Federal programs assisting #lower income housing# will be considered #fair rent#, provided that such rents do not exceed 30 percent of a #moderate income# or #middle income household#'s income, as applicable, and provided further that upon expiration or termination of the requirements of the City, State or Federal program, rent increases and re-rentals shall be subject to the higher of the then currently applicable 30 Percent Standard or the Rent Stabilization Standard.

#Fair rent# shall include, in addition to that rent permitted pursuant to Section 23 93, the payment of principal and interest on mortgage debt, and #lower income#, #moderate income# or #middle income housing# may secure such debt, provided that, as of the date of the approval of the #lower income housing plan#, the Commissioner of Housing Preservation and Development finds that the total annual rent, when such interest and principal payments are deducted, is in compliance with the requirements of paragraph (e) (Rent levels) of Section 23 95 (Lower Income Housing Requirements), and provided that the lender agrees to enter into a written agreement which subordinates such debt to the provisions of the #lower income housing plan#.

Lower income household

"Lower income households" shall also include all existing households in tenancy, provided such households occupy units that are within a "building" in which rents for all occupied units are regulated by City or State law, and the aggregate maximum permitted annual rent roll for such occupied units, divided by the number of occupied units, is

less than 30 percent of the applicable income limit for a #lower income household# as provided in this Section. In determining the applicable income limit for such #lower income households#, the Commissioner of Housing Preservation and Development may make adjustments, consistent with the U.S. Department of Housing and Urban Development regulations, for the number of persons residing in each unit.

Lower income housing

For the purposes of this Section, "lower income housing" shall include #standard units# assisted under City, State or Federal programs, where such housing is occupied, or to be occupied, by #lower income#, #moderate income# or #middle income households#.

Moderate income household

For the purposes of this Section, a "moderate income household" is a #family# having an income equal to or less than the following proportion of the income limits (the "80 Percent of SMSA Limits") for New York City residents established by the U.S. Department of Housing and Urban Development pursuant to Section 3(b)(2) of the United States Housing Act of 1937, as amended, for lower income families receiving housing assistance payments: 125/80.

Middle income household

For the purposes of this Section, a "middle income household" is a #family# having an income equal to or less than the following proportion of the income limits (the "80 Percent of SMSA Limits") for New York City residents established by the U. S. Department of Housing and Urban Development pursuant to Section 3(b)(2) of the United States Housing Act of 1937, as amended, for lower income families receiving housing assistance payments: 175/80.

98-262

Floor area increase

For #developments# or #enlargements# that have increased their permitted #floor area# through the transfer of development rights from the #High Line Transfer Corridor# by the minimum amount specified in the table in Section 98-22 (Maximum Floor Area Ratio and Lot Coverage in Subareas), and for conversions of non-#residential buildings#, or portions thereof, to #dwelling units# where the total #residential floor area# on the #zoning lot# will exceed the applicable basic maximum #floor area ratio# specified in the table in Section 98-22, such maximum permitted #floor area# may be increased through the provision of #affordable housing# pursuant to the Inclusionary Housing program as modified in Section 98-26, inclusive, to the maximum amount specified in the table in Section 98-22, provided that:

(a) In C6-4 Districts:

- (1) the amount of #low income floor area# is equal to at least 20 percent of the total #residential floor area# on the #zoning lot# is occupied by #lower income households#;
- (2) the amount of #low income floor area# is equal to at least 10 percent of the total #residential floor area# on the #zoning lot#, is escupied by #lower income households# and the amount of #moderate income floor areais equal to at least 15 percent of the total #residential floor area# on the #zoning lot# is escupied by #moderate income households#; or
- (3) the amount of #low income floor area# is equal to at least 10 percent of the total #residential floor area# on the #zoning lot#, is occupied by #lower income households# and the amount of #middle income floor area# is equal to at least 20 percent of the total #residential floor area# on the #zoning lot# is occupied by

(b) In C6-3 Districts:

- (1) the amount of #low income floor area# is equal to at least 10 percent of the total #residential floor area# on the #zoning lot# is occupied by #lower income households#:
- (2) the amount of #low income floor area# is equal to at least 5 five percent of the total #residential floor area# on the #zoning lot#, is occupied by #lower income households# and the amount of #moderate income floor area# is equal to at least 7.5 percent of the total #residential floor area# on the #zoning lot# is occupied by #moderate income households#; or
- (3) the amount of #low income floor area# is equal to at least 5 five percent of the total #residential floor area# on the #zoning lot#, is occupied by #lower income households# and the amount of #middle income floor area# is equal to at least 10 percent of the total #residential floor area# on the #zoning lot# is occupied by #middle income households#.

Where #lower#, #moderate# or #middle income housing# is provided on a #zoning lot# other than the #zoning lot# occupied by the #compensated development#, the percentage of #residential floor area# required to be occupied by such

useholds pursuant to this Section shall be determined as a percentage of the #residential floor area# on the #zoning lot# uch #compensated development#, inclusive of #floor bonused pursuant to this Section.

For the purposes of this Section 98-262, inclusive, #low income floor area# may be considered #moderate income floor area# or #middle income floor area#, and #moderate income floor area# may be considered #middle income floor area#.

However, in those subareas, or portions thereof, where the Inclusionary Housing Program is applicable, and where the Chairperson of the Department of City Planning has certified that at least 90 percent of the total development rights within the #High Line Transfer Corridor# have been transferred pursuant to Section 98-30, no transfer of #floor area# pursuant to Section 98-30 shall be required, and the basic maximum #floor area ratio# of the #development# or #enlargement# may be increased by up to 2.5 in Subareas B, C and D and on any #zoning lot# located in Subarea I over which the #High Line# does not pass, and up to 5.5 in Subarea A, in accordance with the provisions of paragraph (c) of this Section.

(c) Affordable Housing Fund

Where the Chairperson of the City Planning Commission determines that more than 90 percent of the #floor area# eligible for transfer through the provisions of Section 98-30 have been transferred in accordance with such provisions, the Chairperson shall allow, by certification, an increase in #floor area# on any receiving site as specified in Section 98-33 (Transfer of Development Rights From the High Line Transfer Corridor), up to the amount that otherwise would have been permitted for such receiving site pursuant to Section 98-30, provided that instruments in a form acceptable to the City are executed ensuring that a contribution be deposited in the West Chelsea Affordable Housing Fund. Such fund shall be administered by the Department of Housing Preservation and Development and all contributions to such fund shall be used for the #development#, acquisition or rehabilitation of #lower#, #moderate# or #middle income housing# located in Community District 4 in the Borough of Manhattan. The execution of such instruments shall be a precondition to the filing for or issuing of any building permit for any #development# or #enlargement# utilizing such #floor area# increase. Such contribution amount, by square foot of #floor area# increase, shall be determined, at the time of such Chairperson's certification, by the Commission by rule, and may be adjusted by rule not more than once a year.

Lower income housing requirements

#Developments# that increase #floor area# in accordance with the provisions of Section 98 262 shall comply with the ver income housing# requirements of Section 23 95, reept as modified in this Section.

The provisions of Section 23 95, paragraph (b) (Tenant selection), shall apply, except that in addition, incoming households of #standard units# in #lower income housing# may be #moderate# and #middle income households#, and sublessees of a #moderate# or #middle income household# may also be a #moderate# or #middle income household#.

> Furthermore, on and after the issuance of a certificate of occupancy for #lower income housing#, the #administering agent# shall have a duty to rent such housing to #lower#, #moderate# or #middle income households#, as provided in this Section and ved #lower income housing plan#.

This duty to rent shall be satisfied by the #administering agent#, if such agent has in fact rented all such units to #lower#, #moderate# or #middle income households#, as provided in this Section, or has, in good faith, made a continuing public offer to rent such units at rents no greater than the rents authorized by this program or otherwise at law.

The provisions of Section 23-95, paragraph (d) (Income verification), shall apply, except that pr to renting #lower income housing#, the #administering agent# shall verify the income of each household to occupy such housing, to assure that the households are #lower#, #moderate# or #middle income households# as provided by this Section. The #administering agent# shall submit an affidavit to the Commissioner of Housing Preservation and Development upon initial occupancy and annually thereafter attesting that all incoming occupants of #lower income housing# are #lower#, #moderate# or #middle income households# as required by the provisions of this Section and in the approved #lower income housing plan#.

The provisions of Section 23-95, paragraph (g) (Insurance), may be modified by the Commission of Housing Preservation and Development to provide priority for lenders participating in the financing of #lower income housing# that is assisted under City, State or Federal programs.

Permits and certificate of occupancy

The requirements of Section 23 95, paragraph (f), shall not apply. In lieu thereof, the provisions of this paragraph, (d), shall apply. No building permit for any portion of the

#compensated development# that utilizes #floor area# bonused pursuant to Section 93-262 (Floor area increase) shall be issued until the Commissioner of Housing Preservation and Development certifies that an acceptable #lower ne housing plan# has been filed and appro

No temporary certificate of occupancy shall be sued for any portion of the #compensated development# that utilizes #floor area# bonused pursuant to Section 93-262 until a temporary ertificate of occupancy for each unit of #lo income housing# that is the subject of the #lower income housing plan# accepted by the Commissioner of Housing Preservation and Development has been issued. No permanent certificate of occupancy shall be issued for any tion of the #compensated development# that utilizes #floor area# bonused pursuant to Section 93-262 until a permanent certificate of occupancy for each unit of #lower income housing# that is the subject of the #lower income housing plan# accepted by the Commissioner of Housing servation and Development has been in

Prior to the issuance of any temporary or permanent certificate of occupancy for any portion of the #compensated development# that utilizes #floor area# bonused pursuant to Section 93-262, the Commissioner of Housing Preservation and Development shall certify that the #lower income housing# is in compliance with the #lower income housing plan#.

The provisions of Sections 23 951, 23 952 and 23 953 shall apply, except that with respect to Section 1953 shall apply, except that with respect to Section 1953 shall apply the sect 23 951, paragraph (a), 23 952, paragraph (b) and 23-953, paragraph (a), #lower income housing# shall be maintained and leased to #low #moderate# or #middle income households#, as provided in this Section, for the life of the increased #floor area#, and in accordance with the approved #lower income housing plan#. Furthermore, the size and distribution requirements of Section 23-951, paragraph (b), may be waived by the Commissioner of Housing Preservation and Development to facilitate the #development# of er income housing#, and Sect paragraph (a), shall be modified to provide that the #administering agent# shall not be required to verify the income of households in tenancy as of the date upon which the Commissioner of Housing Preservation and Development approves the #lower ome housing plan#.

ARTICLE XI SPECIAL PURPOSE DISTRICTS

Chapter 5

Special Downtown Jamaica District

115-211

Special Inclusionary Housing regulations

Applicability

R7A, R7X, C4-4A, C4-5X, C6-2, C6-3 and C6-4 Districts within the #Special Downtown Jamaica District# shall be #Inclusionary Housing designated areas#, pursuant to Section 12-10 (DEFINTIONS), for the purpose of making the Inclusionary Housing Program regulations of Section 23-90 (INCLUSIONARY HOUSING), inclusive, applicable as modified, within the Special District.

Maximum #floor area ratio#

The maximum #floor area ratio# for any #building# containing #residences# shall not exceed the base #floor area ratio# set forth in the following table, except that such base #floor area ratio# may be increased to the maximum #floor area ratio# set forth in Section 23-9542 through the provision of #lower income housing#, pursuant to the provisions relating to #Inclusionary Housing designated areas# in Section 23-90 (INCLUSIONARY HOUSING), inclusive.

District	Base #Floor Area Ratio#
R7A C4-4A	3.45
R7X C4-5X	3.75
R8_C6-2	5.4
R9 C6-3	6.0
R10 C6-4	9.0

Modification of location requirements (c)

> The requirements of paragraph (a) of Section 23-9526 (Requirements for Generating SitesSubstantial rehabilitation and off site new construction options) shall be modified as follows: \underline{A} #Lower income housing generating site# may be located in any #Inclusionary Housing designated area# within the #Special Downtown Jamaica District#.

Height and setback (d) The height and setback regulations of paragraph (\underline{ba}) of Section 23-94254 shall not apply. In lieu thereof, the special height and setback regulations of Section 115-22, inclusive, of this Chapter shall

Article XI - Special Purpose Districts

Chapter 7

Special Long Island City Mixed Use District

117-631

Floor area ratio and lot coverage modifications

- In the Dutch Kills Subdistrict, the #floor area# of a #building# shall not include floor space used for #accessory# off-street parking spaces provided in any #story# located not more than 33 feet above #curb level#, in any #building#, except where such floor space used for #accessory# parking is contained within a #public parking garage#.
- Maximum #floor area ratio# and lot coverage for (b) #residential uses#
 - M1-2/R5B designated district

The maximum #floor area ratio# for #residential use# shall be 1.65.

The maximum #lot coverage# for a #residential building# shall be 60 percent on an #interior lot# or #through lot# and 80 percent on a #corner lot#.

- M1-3/R7X designated district (2)
 - **Inclusionary Housing Program**

Where the designated district is M1-3/R7X within the Dutch Kills Subdistrict, such district shall be an #Inclusionary Housing designated area# pursuant to Section 12-10 (DEFINITIONS) for the purpose of making the Inclusionary Housing Program regulations of Section 23-90 (INCLUSIONARY HOUSING), inclusive, applicable as modified within the Special District.

(ii) Maximum #floor area ratio#

> Within such #Inclusionary Housing designated area#, the maximum #floor area ratio# for any #building# containing a #residential use# shall not exceed the base #floor area ratio# of 3.75, except that such base #floor area ratio# may be increased to the maximum #floor area ratio#floor of 5.0 as set forth in Section 23-942 through the provision of #lower income housing#, pursuant to the provisions relating to #Inclusionary Housing designated areas# in Section 23-90.

Article XII - Special Purpose Districts

Chapter 3 Special Mixed Use District

123-64

Maximum Floor Area Ratio and Lot Coverage Requirements for Mixed Use Buildings

- (a) Maximum #floor area ratio#
 - Manufacturing or commercial portions (1)

The maximum #floor area ratio# permitted for the #manufacturing# or #commercial# portion of a #mixed use building# in #Special Mixed Use Districts# shall be the applicable maximum #floor area ratio# permitted for #manufacturing# or #commercial buildings# under the provisions of S 43-12, in accordance with the designated M1 District.

(2) Community facility portion

> The maximum #floor area ratio# permitted for the #community facility# portion of a #mixed use building# in #Special Mixed Use Districts# shall be the applicable maximum #floor area ratio# permitted for #community facility buildings# in #Residence Districts# under the provisions of Section 24-11, in accordance with the designated #Residence District#.

(3) #Residential# portion

> Where the #Residence District# designation is an R3, R4 or R5 District, the maximum #floor area ratio# permitted for the #residential# portion of a #mixed use building# in #Special Mixed Use Districts# shall be the applicable maximum #floor area ratio# permitted for #residential buildings# under the provisions of Sections 23-14 and 23-141, in accordance with the designated #Residence District#.

Where the #Residence District# designation is an R6, R7, R8, R9 or R10 District, the maximum #floor area ratio# permitted for the #residential# portion of a #mixed use building# in #Special Mixed Use Districts# shall be the applicable maximum #floor area ratio# permitted for #residential buildings# under the provisions of Section 123-63, in accordance with the designated #Residence District#.

(4) Maximum #floor area# in #mixed use buildings#

> The maximum total #floor area# in a #mixed use building# in #Special Mixed Use Districts# shall be the maximum #floor area# permitted for either the #commercial#, #manufacturing#, #community facility# or #residential# portion of such #building#, as set forth in this Section, whichever permits the greatest amount of #floor area#.

> However, in the #Inclusionary Housing designated areas# set forth in Section 23-922 (Inclusionary Housing designated areas), except within Waterfront Access Plan BK-1, the maximum #floor area ratios# permitted for #zoning lots# containing #residential# and #commercial#, #community facility#, or #manufacturing uses# shall be the base #floor area ratio# set forth in of Section 23-9542 for the applicable district. Such base #floor area ratio# may be increased to the maximum #floor area ratio# set forth in such Section only through the provision of #lower income housing# pursuant to Section 23-90 (INCLUSIONARY HOUSING), inclusive(In Inclusionary House designated areas) shall apply.

Article XII - Special Purpose Districts

Chapter 5 **Special Southern Hunters Point District**

125-22

Newtown Creek Subdistrict

In the Newtown Creek Subdistrict, the maximum #floor area ratio# shall be 2.75, and may be increased only as set forth in

#Floor area# bonus for public amenities (a)

> For #developments# located within the Newtown Creek Subdistrict that provide a publicly accessible private street and open area, the #floor area ratio# may be increased from 2.75 to a maximum permitted #floor area ratio# of 3.75, provided that the Chairperson of the City Planning Commission has certified that such publicly accessible private street and open area comply with the design standards of Section 125-44 (Private Street Requirements in Newtown Creek Subdistrict) and Section 125-45 (Publicly Accessible Open Area in Newtown Creek Subdistrict).

- (b) #Floor area# increase for Inclusionary Housing
 - Within the #Special Southern Hunters (1) Point District#, the Newtown Creek Subdistrict shall be an #Inclusionary Housing designated area#, pursuant to Section 12-10 (DEFINITIONS), for the purpose of making the Inclusionary Housing Program regulations of Section 23-90, inclusive, and this Section, applicable within the Special District.
 - (2)In the Newtown Creek Subdistrict, for #developments# that provide a publicly accessible private street and open area that comply with the provisions of paragraph (a) of this Section, the #floor area ratio# for any #zoning lot# with #buildings# containing #residences# may be increased from 3.75 to a maximum #floor area ratio# of 5.0 through the provision of #lower income housing#, pursuant to the provisions relating to #Inclusionary Housing designated areas# in Section 23-90 (INCLUSIONARY HOUSING), except that:
 - (i) the height and setback regulations of paragraph (ba) of Section 23-94254 shall not apply. In lieu thereof, the special height and setback regulations of Section 125-30 (HEIGHT AND SETBACK REGULATIONS), inclusive, of this Chapter shall apply; and
 - (ii) the provisions of paragraph (a) $\frac{(2)}{(2)}$ of Section 23- 9526 (Substantial rehabilitation off-gite new construction options Requirements for Generating Sites) shall be modified to require that in the event the #lower income

housing# is not located within the same Community District as the #compensated developmentzoning lot#, it is shall be located within a onehalf mile radius of the #compensated development zoning lot# in an adjacent

Community District in the Borough of Queens.

YVETTE V. GRUEL, Calendar Officer **City Planning Commission** 22 Reade Street, Room 2E, New York, New York 10007 Telephone (212) 720-3370

m6-20

C 080012 PCM

NOTICE IS HEREBY GIVEN THAT RESOLUTIONS have been adopted by the City Planning Commission scheduling public hearings on the following matters to be held at Spector Hall, 22 Reade Street New York, New York, on Wednesday, June 3, 2009, commencing at 10:00 A.M.

BOROUGH OF MANHATTAN No. 1

NYPD STABLES CD₄

 ${\bf IN} {\bf \ THE \ MATTER \ OF}$ an application submitted by the Police Department and the Department of Citywide Administrative Services, pursuant to Section 197-c of the New York City Charter for the site selection and acquisition of property located at 770 Eleventh Avenue (Block 1082, p/o Lot 1) for use as a police mounted unit facility and stables.

4-8 EAST 94TH STREET

C 090003 ZSM **CD** 8

IN THE MATTER OF an application submitted by the RJM /EM 4 East 94th Street, LLC pursuant to Sections 197-c and 201 of the New York City Charter for the grant of a special permit pursuant to Section 74-711 of the Zoning Resolution to modify the requirements of Sections 23-691 (Limited Height Districts), 23-633 (b) and 23-633(d) (Street wall location and height and setback regulations), and 23-663 (Required rear setbacks for tall buildings in other districts) to allow the renovation of two buildings located at 4 and 6-8 East 94th Street (Block 1505, Lot 66) in an R8B/LH1A and R10 Districts, within the Special Park Improvement District

Plans for this proposal are on file with the City Planning Commission and may be seen in Room 3N, 22 Reade Street, New York, N.Y. 10007.

No. 3 150 CHARLES STREET PUBLIC GARAGE C 090036 ZSMCD 2

IN THE MATTER OF an application submitted by 150 Charles Street Holdings, LLC pursuant to Sections 197-c and 201 of the New York City Charter for the grant of a special permit pursuant to Sections 13-562 and 74-52 of the Zoning Resolution to allow an attended public parking garage with a maximum capacity of 110 spaces on portions of the ground floor and cellar of a residential development on property located at 303 West 10th Street (Block 636, Lot 70), in a C1-7

Plans for this proposal are on file with the City Planning Commission and may be seen in Room 3N, 22 Reade Street, New York, N.Y. 10007.

BOROUGH OF BROOKLYN Nos. 4 & 5 FLATBUSH REZONING No. 4

N 090335 ZRK IN THE MATTER OF an application submitted by the

Department of City Planning pursuant to Section 201 of the New York City Charter, for an amendment of the Zoning Resolution of the City of New York, relating to Article II, Chapter 3 (Bulk regulations for Residential Buildings in Residence Districts), Section 23-90, inclusive, relating to the application of the Inclusionary Housing Program to proposed R7A districts, in the Borough of Brooklyn, Community District 14.

Matter in underline is new, to be added; Matter in strikeout is old, to be deleted; Matter within # # is defined in Section 12-10; * * indicates where unchanged text appears in the Zoning Resolution

Article II: Residence District Regulations

Chapter 3 Bulk Regulations for Residential Buildings in Residence

Districts

CD 14

23-011 Quality Housing Program

In R6A, R6B, R7A, R7B, R7D, R7X, R8A, R8B, R8X, R9A, R9X,R10A or R10X Districts, any #development# or #enlargement# shall comply with the applicable district #bulk# regulations as set forth in this Chapter and any #residential development#, #enlargement#, #extension# or conversion shall also comply with the requirements $% \left(x\right) =\left(x\right) +\left(x\right)$ of Article II, Chapter 8 (Quality Housing Program). In R5D Districts, certain requirements of Article II, Chapter 8, shall apply as set forth in Section 28-01 $(Applicability\ of\ this\ Chapter).$

In the Borough of Brooklyn

Deean Parkway Area The area bounded by Church Avenue, Stratford Road, Beverley Road, Ocean and Coney Island Avenue.

Midwood Area

The area bounded by Avenue M, Ocean Avenue Quentin Road, and a line midway between East 10th Street and Coney Island Avenue. The area bounded by Avenue M, Coney Island Avenue, Avenue P, Ocean Avenue, Quentin Road, and a line midway between East 10th Street and Coney Island Avenue.

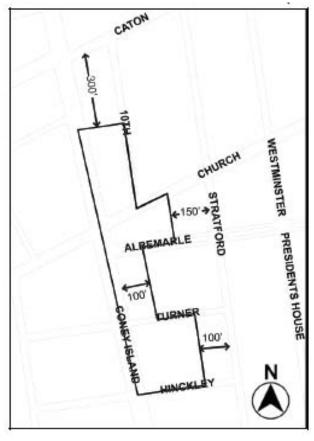
23-144

In designated areas where the Inclusionary Housing Program is applicable. In #Inclusionary Housing designated areas#, as listed in the following table, the maximum permitted #floor area ratios# shall be as set forth in Section 23-942 (In Inclusionary Housing designated areas). The locations of such districts are specified in Section 23-922 (Inclusionary Housing designated areas).

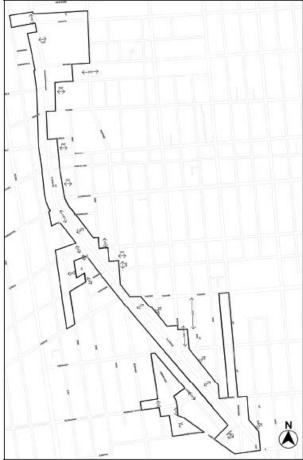
Community District	Zoning
	District
Community District 1,	Brooklyn R6 R6A R6B R7A
Community District 2,	Brooklyn R7A
Community District 3,	Brooklyn R7D
Community District 7,	Brooklyn R8A
Community District 14,	Brooklyn R7A
Community District 3,	Manhattan R7A R8A R9A
Community District 6,	Manhattan R10
Community District 7,	Manhattan R9A
Community District 2,	Queens R7X
23-922	

Inclusionary housing designated areas The Inclusionary Housing Program shall apply in the following areas:

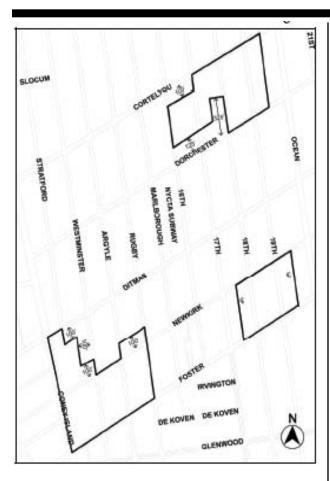
<u>(x)</u> In Community District 14, in the Borough of Brooklyn, in the R7A Districts within the areas shown on the following Maps X1, X2 and X3:



Map X1. Portion of Community District 14, Brooklyn



Map X2. Portion of Community District 14, Brooklyn



Map X3. Portion of Community District 14, Brooklyn

No. 5

CD 14 C 090336 ZMK

IN THE MATTER OF an application submitted by the Department of City Planning pursuant to Sections 197-c and 201 of the New York City Charter for an amendment of the Zoning Map, Section Nos. 16d, 17b, 22c, & 23a:

- eliminating from within an existing R3-1 District a C1-3 District bounded by a line 150 feet northerly of Church Avenue, a line midway between East 16th Street- Buckingham Road and East 17th Street, Church Avenue, and East 16th Street-Buckingham Road;
- 2. eliminating from within an existing R6 District a C1-3 District bounded by:
 - a. Parkside Avenue, a line 150 feet easterly of Flatbush Avenue, a line midway between Parkside Avenue and Clarkson Avenue, and a line 100 feet easterly of Flatbush Avenue:
 - b. a line 150 feet northerly of Church Avenue, a line 100 feet westerly Rugby Road, Church Avenue, and East 10th Street
 - c. Cortelyou Road, Flatbush Avenue,
 Cortelyou Road, a line 100 feet easterly of
 Flatbush Avenue, Clarendon Road, a line
 190 feet westerly of East 23rd Street, a
 line midway between Clarendon Road and
 Vanderveer Place, a line 250 feet westerly
 of East 23rd Street, a line 100 feet
 northeasterly of Flatbush Avenue, East
 23rd Street, Ditmas Avenue, Bedford
 Avenue, Newkirk Avenue, a line 100 feet
 southwesterly of Flatbush Avenue, East
 22nd Street, a line 150 feet southerly of
 Dorchester Road, and a line midway
 between East 21st Street and East 22nd
 Street:
 - d. a line 150 feet northerly of Cortelyou Road, East 17th Street, a line 150 feet southerly of Cortelyou Road, Stratford Road, Cortelyou Road, and a line midway between Rugby Road and Marlborough Road:
 - e. a line 120 feet northerly of Newkirk
 Avenue, East 16th Street, Newkirk
 Avenue, East 17th Street, a line 150 feet
 southerly of Newkirk Avenue, East 16th
 Street, a line 100 feet northerly of Foster
 Avenue, East 18th Street, Foster Avenue,
 Westchester Road, a line 100 feet
 northerly of Foster Avenue, Marlborough
 Road, a line 120 feet southerly of Newkirk
 Avenue, and Rugby Road; and
 - f. Foster Avenue, Nostrand Avenue, Glenwood Road, and a line midway between East 29th Street and Nostrand Avenue:
- 3. eliminating from within an existing R7-1 District a C1-3 District bounded by:
 - a. Parkside Avenue, a line 100 feet easterly of Flatbush Avenue, a line midway between Parkside Avenue and Clarkson Avenue, a line 150 feet easterly of Flatbush Avenue, a line midway between Martense Street and Church Avenue, Flatbush Avenue, a line 150 feet northerly of Church Avenue, a line 100 feet westerly of Flatbush Avenue, a line

perpendicular to the northerly street line of Caton Avenue, distant 140 feet westerly (as measured along the street line) from the point of intersection of the northerly street line of Caton Avenue and the westerly street line of Flatbush Avenue, a line 150 feet northerly of Caton Avenue, a line 140 feet westerly of Flatbush Avenue, a line perpendicular to the westerly street line of Flatbush Avenue, distant 200 feet northerly (as measured along the street line) from the point of intersection of the westerly street line of Flatbush Avenue and the northerly street line of Caton Avenue, and a line 100 feet westerly of Flatbush Avenue;

- b. a line 150 feet northerly of Church Avenue, East 21st Street, a line 150 feet southerly of Church Avenue, and the southerly prolongation of a line midway between East 16th Street- Buckingham Road and East 17th Street; and
- c. a line midway between Beverley Road and Cortelyou Road, a line midway between Flatbush Avenue and East 21st Street, a line 150 feet southerly of Cortelyou Road, and East 21st Street;
- 4. eliminating from within an existing R5 District a C2-3 District bounded by Foster Avenue, a line 100 feet easterly of Coney Island Avenue, Glenwood Avenue, a line midway between Westminster Road and Coney Island Avenue, Avenue H, and Coney Island Avenue;
- 5. eliminating from within an existing R6 District a C2-3 District bounded by:
 - a. a line perpendicular to the easterly street line of Coney Island Avenue distant 300 feet southerly (as measured along the street line) from the point of intersection of the easterly street line of Coney Island Avenue and the southerly street line of Caton Avenue, East 10th Street, Church Avenue, and Coney Island Avenue;
 - b. Albemarle Road, a line 150 feet easterly of Coney Island Avenue, a line 150 feet northerly of Cortelyou Avenue, Stratford Road, Dorchester Road, and Coney Island Avenue:
 - Ditmas Avenue, a line 150 feet easterly of Coney Island Avenue, Newkirk Avenue, and Coney Island Avenue; and
 - Newkirk Avenue, Flatbush Avenue, d. Foster Avenue, East 26th Street, a line 250 feet southerly of Foster Avenue, Rogers Avenue, a line 500 feet southerly of Foster Avenue, a line midway between Rogers Avenue and East 28th Street, Farragut Road, East 28th Street, a line 100 feet northeasterly of Flatbush Avenue, East 29th Street, a line 150 feet northerly of Glenwood Road, a line midway between East 29th Street and Nostrand Avenue, Glenwood Road, a line perpendicular to the southwesterly street line of Flatbush Avenue distant 400 feet northwesterly (as measured along the street line) from the point of intersection of the southwesterly street line of Flatbush Avenue and the northwesterly street line of Hillel Place, a line 100 feet southwesterly of Flatbush Avenue, Farragut Road, East 26th Street, a line 100 feet southwesterly of Flatbush Avenue, Bedford Avenue, Foster Avenue, and a line 100 feet southwesterly of Flatbush Avenue:
- changing from an R6 District to an R1-2 District property bounded by:
 - a. Church Avenue, a line 100 feet westerly of Stratford Road, Turner Place, and a line 100 feet easterly of Coney Island Avenue, Albemarle Road, and a line 150 feet westerly of Stratford Road;
 - b. Hinckley Place, a line 100 feet westerly of Stratford Road, Beverley Road, a line 100 feet easterly of Coney Island Avenue; and
 - c. a line 120 feet northerly of Newkirk Avenue, a line midway between East 19th Street and Ocean Avenue, Newkirk Avenue, and East 17th Street;
- 7. changing from an R7-1 District to an R1-2 District property bounded by:
 - a line 150 feet southerly of Church
 Avenue, the northwesterly boundary line
 of the MTA New York City Transit right of-way, and the southerly prolongation of
 a line midway between East 16th Street Buckingham Road and East 17th Street;
 - Dorchester Road, a line midway between
 Ocean Avenue and East 21st Street,
 Ditmas Avenue, and Ocean Avenue; and
 - a line 120 feet northerly of Newkirk

c.

Avenue, Ocean Avenue, Newkirk Avenue, and a line midway between East 19th Street and Ocean Avenue;

- changing from an R3-1 District to an R3X District property bounded by Caton Avenue, a line midway between East 16th Street- Buckingham Road and East 17th Street, Church Avenue, and a line 100 feet westerly of Rugby Road;
- 9. changing from an R3-2 District to an R3X District property bounded by:
 - Beverley Road, a line midway between Marlborough Road and East 16th Street, a line 100 feet southerly of Beverley Road, a line midway between East 19th Street and Ocean Avenue, a line 150 feet northerly of Cortelyou Road, and Stratford Road;
 - b. Dorchester Road, the centerline of the MTA New York City Transit right-of-way, a line 120 feet northerly of Newkirk Avenue, Rugby Road, a line 100 feet northerly of Newkirk Avenue, a line 100 feet westerly of Westminster Road, a line100 feet southerly of Ditmas Avenue, a line midway between Coney Island Avenue and Westminster Road, Ditmas Avenue, and Stratford Road; and
 - c. Foster Avenue, Bedford Avenue, Farragut
 Road, a line midway between East 24th
 Street and Bedford Avenue, a line 100
 feet northerly of Glenwood Road, Bedford
 Avenue, East 23rd Street, Campus Road,
 Avenue H, a line midway between Ocean
 Avenue and East 21st Street, Farragut
 Road, and East 21st Street;
- 10. changing from an R6 District to an R3X District property bounded by:
 - Beverley Road, Stratford Road, a line 150 feet northerly of Cortelyou Road, a line midway between East 19th Street and Ocean Avenue, Cortelyou Road, East 17th Street, a line 75 feet northerly of Cortelyou Road, East 16th Street, a line 100 feet northerly of Cortelyou Road, a line midway between Rugby Road and Marlborough Road, Cortelyou Road, a line perpendicular to the northerly street line of Cortelyou Road distant 100 feet westerly (as measured along the street line) from the point of intersection of the westerly street line of Westminster Road and the northerly street line of Cortelyou Road, a line 100 feet northerly of Cortelyou Road, Stratford Road, a line perpendicular to the westerly street line of Stratford Road distant 50 feet northerly (as measured along the street line) from the point of intersection of the northerly street line of Cortelyou Road and the westerly street line of Stratford Road, and a line 100 feet easterly of Coney Island Avenue;
 - b. a line perpendicular to the westerly street line of Stratford Road distant 225 feet southerly (as measured along the street line) from the point of intersection of the westerly street line of Stratford Road and the southerly street line of Dorchester Road, Stratford Road, Ditmas Avenue, a line midway between Coney Island Avenue and Westminster Road, a line 100 feet southerly of Ditmas Avenue, a line 100 feet easterly of Coney Island Avenue, Ditmas Avenue, and Coney Island Avenue; and
 - a line 100 feet southwesterly of Flatbush Avenue, a line midway between East 26th Street and Bedford Avenue, Farragut Road, and Bedford Avenue;
- 11. changing from an R7-1 District to an R3X District property bounded by Beverley Road, East 16th Street, a line 100 feet southerly of Beverley Road, and the westerly boundary line of the MTA New York City Transit right-of-way;
- 12. changing from an R3-2 District to an R4A District property bounded by:
 - a. Farragut Road, Bedford Avenue, a line 300 feet southerly of Farragut Road, and a line midway between East 24th Street and Bedford Avenue; and
 - b. a line 300 feet northerly of Glenwood Road, Bedford Avenue, a line 100 feet northerly of Glenwood Road, and a line midway between East 24th Street and Bedford Avenue;
- 13. changing from an R4 District to an R4A District property bounded by:
 - a. Glenwood Road, Bedford Avenue, Campus Road, and East 23rd Street; and
 - b. Avenue H, East 19th Street, the southerly boundary line of the Long Island Rail Road right-of-way (Bay Ridge Division), and East 17th Street;

- 14. changing from an R6 District to an R4A District property bounded by:
 - a line 100 feet southerly of Cortelyou a. Road, Westminster Road, a line 200 feet southerly of Cortelyou Road, Stratford Road, a line 150 feet northerly of Dorchester Road, Rugby Road, a line 100 feet southerly of Cortelyou Road, a line midway between Rugby Road and Marlborough Road, a line perpendicular to the westerly street line of Marlborough Road distant 200 feet northerly (as measured along the street line) from the point of intersection of the westerly street line of Marlborough Road and the northerly street line of Dorchester Road, Marlborough Road, a line perpendicular to the easterly street line of Marlborough Road distant 200 feet southerly (as measured along the street line) from the point of intersection of the easterly street line of Marlborough Road and the southerly street line of Cortelyou Road, a line midway between Marlborough Road and East 16th Street, a line perpendicular to the westerly street line of East 16th Street distant 200 feet northerly (as measured along the street line) from the point of intersection of the westerly street line of East 16th Street and the northerly street line of Dorchester Road, East 16th Street, a line 125 feet northerly of Dorchester Road, a line midway between East 17th Street and East 18th Street, a line perpendicular to the westerly street line of East 18th Street distant 325 feet northerly (as measured along the street line) from the point of intersection of the westerly street line of East 18th Street and the northerly street line of Dorchester Road, Dorchester Road, and a line 80 feet westerly of Stratford Road;
 - b. a line 100 feet northerly of Farragut
 Road, East 26th Street, a line 100 feet
 northerly of Glenwood Road, Bedford
 Avenue, a line 350 feet northerly of
 Glenwood Road, a line midway between
 Bedford Avenue and East 26th Street, a
 line 250 feet southerly of Farragut Road,
 Bedford Avenue, Farragut Road, and a
 line midway between Bedford Avenue and
 East 26th Street; and
 - c. Glenwood Road, East 26th Street, a line 100 feet southerly of Glenwood Road, a line midway between East 26th Street and East 27th Street, Campus Road, and Bedford Avenue;
- 15. changing from an R3-2 District to an R5B District property bounded by a line 300 feet southerly of Farragut Road, Bedford Avenue, a line 300 feet northerly of Glenwood Road, and a line midway between East 24th Street and Bedford Avenue;
- 16. changing from a R5 District to an R5B District property bounded by a line 100 feet southerly of Avenue H, East 17th Street, the southerly boundary line of the Long Island Rail Road right-of-way (Bay Ridge Division), and a line midway between Coney Island Avenue and East 12th Street;
- 17. changing from a R6 District to an R5B District property bounded by:
 - a line 100 feet southerly of Cortelyou
 Road, a line midway between Bedford
 Avenue and East 23rd Street, a line 100
 feet northerly of Clarendon Road, and a
 line 100 feet easterly of Flatbush Avenue;
 - a line 100 feet southerly of Clarendon Road, a line midway between East 23rd Street and Bedford Avenue, a line 125 feet northerly of Avenue D, and a line 100 feet northeasterly of Flatbush Avenue;
 - c. a line 100 feet southerly of Ditmas
 Avenue, a line 100 feet southwesterly of
 Flatbush Avenue, Foster Avenue, East
 22nd Street, Newkirk Avenue, East 23rd
 Street, a line 100 feet northerly of
 Newkirk Avenue, and a line midway
 between East 22nd Street and East 23rd
 - d. a line 100 feet northerly of Newkirk Avenue, Argyle Road, Newkirk Avenue, and Westminster Road;
 - e. Foster Avenue, a line midway between
 East 29th Street and Nostrand Avenue,
 Glenwood Road, East 29th Street, a line
 100 feet northeasterly of Flatbush
 Avenue, a line midway between Rogers
 Avenue and East 28th Street, a line 500
 feet southerly of Foster Avenue, Rogers
 Avenue, a line perpendicular to the
 westerly street line of Rogers Avenue
 distant 300 feet northerly (as measured
 along the street line) of the point of
 intersection of the westerly street line of
 Rogers Avenue and the northeasterly

- street line of Flatbush Avenue, and a line 100 feet northeasterly of Flatbush Avenue;
- f. a line 250 feet southerly of Farragut Road, a line midway between Bedford Avenue and East 26th Street, a line 350 feet northerly of Glenwood Road, and Bedford Avenue; and
- g. a line 100 feet southwesterly of Flatbush Avenue, a line 60 feet northwesterly of Hillel Place, Campus Road, Amersfort Place, a line 150 feet northwesterly of Glenwood Road, Kenilworth Place, Farragut Road, East 26th Street, a line 100 feet northerly of Farragut Road, and a line midway between Bedford Avenue and East 26th Street:
- 18. changing from an R7-1 District to an R5B District property bounded by Kenmare Terrace and its easterly centerline prolongation, a line 100 feet westerly of Flatbush Avenue, a line 100 feet southerly of Albemarle Terrace, and East 21st Street:
- 19. changing from an R5 District to an R5D District property bounded by Avenue H, East 17th Street, a line 100 feet southerly of Avenue H, and line midway between Coney Island Avenue and East 12th Street;
- 20. changing from an R5 District to an R6A District property bounded by Foster Avenue, a line 100 feet easterly of Coney Island Avenue, Glenwood Road, a line midway between Coney Island Avenue and Westminster Road, Avenue H, and Coney Island Avenue;
- 21. changing from an R6 District to an R6A District property bounded by:
 - a. Caton Avenue, a line midway between Argyle Road and Rugby Road, Church Avenue, a line 100 feet easterly of East 10th Street, a line 100 feet northerly of Church Avenue, and Stratford Road;
 - Hinckley Place, a line 100 feet easterly of Coney Island Avenue, a line perpendicular to the westerly street line of Stratford Road distant 50 feet northerly (as measured along the street line) of the point of intersection of the westerly street line of Stratford Road and the northerly street line of Cortelyou Road, Stratford Road, a line 100 feet northerly of Cortelyou Road, a line perpendicular to the northerly street line of Cortelyou Road distant 100 feet westerly (as measured along the street line) from the point of intersection of the westerly street line of Westminster Road and the northerly street line of Cortelyou Road, Cortelyou Road, a line midway between Rugby Road and Marlborough Road, a line 100 feet northerly of Cortelyou Road, East 16th Street, a line 75 feet northerly of Cortelyou Road, East 17th Street, a line 100 feet southerly of Cortelyou Road, East 16th Street, a line perpendicular to the westerly street line of East 16th Street distant 200 feet northerly (as measured along the street line) from the point of intersection of the westerly street line of East 16th Street and the northerly street line of Dorchester Road, a line midway between East 16th street and Marlborough Road, a line perpendicular to the southerly street line of Cortelyou Road distant 200 feet southerly (as measured along the street line) from the point of intersection of the southerly street line of Cortelyou Road and the easterly street line of Marlborough Road, Marlborough Road, a line perpendicular to the westerly street line of Marlborough Road distant 200 feet northerly (as measured along the street line) from the point of intersection of the westerly street line of Marlborough Road and the northerly street line of Dorchester Road, a line midway between Rugby Road and Marlborough Road, a line 100 feet southerly of Cortelyou Road, Rugby Road, a line 150 feet northerly of Dorchester Road, Stratford Road, a line 200 feet southerly of Cortelyou Road, Westminster Road, a line 100 feet southerly of Cortelyou Road, a line 80 feet westerly of Stratford Road, Dorchester Road, Stratford Road, a line perpendicular to the westerly street line of Stratford Road distant 225 feet southerly (as measured along the street line) from the point of intersection of the westerly street line of Stratford Road and the southerly street line of Dorchester Road, and Coney Island
 - c. Cortelyou Road, Bedford Avenue, a line 100 feet northerly of Newkirk Avenue, a 100 feet westerly of Bedford Avenue, Avenue D, East 23rd Street, a line 125 feet northerly of Avenue D, a line midway between Bedford Avenue and East 23rd

- Street, a line 100 feet southerly of Clarendon Road, a line 100 feet northeasterly and easterly of Flatbush Avenue, a line 100 feet northerly of Clarendon Road, a line midway between Bedford Avenue and East 23rd Street, a line 100 feet southerly of Cortelyou Road, and a line 100 feet easterly of Flatbush Avenue;
- d. a line 150 feet southerly of Dorchester Road, a line 100 feet southwesterly of Flatbush Avenue, a line 100 feet northerly of Ditmas Avenue, and a line midway between East 22nd Street and East 21st Street;
- e. a line 120 feet northerly of Newkirk
 Avenue, East 17th Street, Newkirk
 Avenue, a line midway between East 17th
 Street and East 18th Street, Foster
 Avenue, and Rugby Road; and
- f. Glenwood Road, East 32nd Street,
 Avenue H, East 31st Street, a line 100
 feet northeasterly of Flatbush Avenue,
 and a line midway between East 31st
 Street and Nostrand Avenue;
- changing from an R7-1 District to an R6A District property bounded by a line 100 feet northerly of Regent Place, a line 100 feet westerly of Flatbush Avenue, Beverley Road, a line midway between Flatbush Avenue and East 21st Street, Dorchester Road, East 21st Street, a line perpendicular to the easterly street line of Ocean Avenue distant 100 feet southerly (as measured along the street line) from the point of intersection of the easterly street line of Ocean Avenue and the southerly street line of Cortelyou Road, Ocean Avenue, Cortelyou Road, a line midway between Ocean Avenue and East 21st Street, a line 200 feet southerly of Beverley Road, and East 21st Street;
- - a. Albemarle Road, Bedford Avenue, Tilden Avenue, and a line 100 feet westerly of Bedford Avenue; and
 - a line 75 feet southerly of Beverley Road,
 Bedford Avenue, Cortelyou Road, and a
 line 100 feet easterly of Flatbush Avenue;
- 24. changing from an R6 District to an R6B District property bounded by Caton Avenue, Stratford Road, a line 100 feet northerly of Church Avenue, a line 100 feet easterly of East 10th Street, Church Avenue, East 10th Street, a line perpendicular to the easterly street line of Coney Island Avenue distant 300 feet southerly (as measured along the street line) from the point of intersection of the easterly street line of Coney Island Avenue and the southerly street line of Caton Avenue, and Coney Island Avenue;
- 25. changing from an R7-1 District to an R6B District property bounded by:
 - a. Woodruff Avenue, a line perpendicular to the southerly street line of Woodruff Avenue distant 225 feet easterly (as measured along the street line) from the point of intersection of the southerly street line of Woodruff Avenue and the easterly street line of St. Paul Place, Crooke Avenue, the northwesterly boundary line of the MTA New York City Transit right-of-way, a line 100 feet southerly of Crooke Avenue, a line 100 feet easterly of St. Paul Place, and Crooke Avenue, and St. Paul Place;
 - b. a line midway between Parkside Avenue and Woodruff Avenue, a line perpendicular to the northerly street line of Woodruff Avenue distant 95 feet westerly (as measured along the street line) from the point of intersection of the northerly street line of Woodruff Avenue and the westerly street line of Flatbush Avenue, Woodruff Avenue, East 21st Street, a line perpendicular to the westerly street line of East 21st Street distant 125 feet southerly (as measured along the street line) from the point of intersection of the westerly street line of East 21st Street and the southerly street line of Woodruff Avenue, and a line midway between East 21st Street and Ocean Avenue and its northerly prolongation;
 - c. Clarkson Avenue, a line 250 feet easterly of Flatbush Avenue, a line midway between Clarkson Avenue and Lenox Road, a line 375 feet easterly of Flatbush Avenue, Lenox Road, a line 225 feet easterly of Flatbush Avenue, Caton Avenue, a line 100 feet easterly of Flatbush Avenue; and
 - d. a line midway between Caton Avenue and Linden Boulevard, a line 350 feet westerly of Caton Avenue, Linden Boulevard, a line 425 feet westerly of Bedford Avenue, Martense Street, a line

- 250 feet westerly of Bedford Avenue, a line midway between Martense Street and Church Avenue, a line 475 feet westerly of Bedford Avenue, Martense Street, and a line 100 feet easterly of Flatbush Avenue;
- 26. changing from a C4-2 District to an R6B District property bounded by Duryea Place, East 22nd Street, Beverley Road, Bedford Avenue, a line 75 feet southerly of Beverley Road, a line 100 feet easterly of Flatbush Avenue;
- 27. changing from an R3-2 District to an R7A District property bounded by:
 - a line 100 feet southerly of Ditmas
 Avenue, a line 100 feet westerly of
 Westminster Road, a line 100 feet
 northerly of Newkirk Avenue, and a line
 150 feet easterly of Coney Island Avenue;
 and
 - b. Foster Avenue, East 21st Street, Farragut Road, and a line midway between Ocean Avenue and East 21st Street;

30.

- 28. changing from an R4 District to an R7A District property bounded by Avenue H, a line midway between East 19th Street and Ocean Avenue; the southerly boundary line of the Long Island Rail Road right-of-way (Bay Ridge Division), and East 19th Street;
- 29. changing from an R6 District to an R7A District property bounded by:
 - a. a line perpendicular to the easterly street line of Coney Island Avenue distant 300 feet southerly (as measured along the street line) from the point of intersection of the easterly street line of Coney Island Avenue and the southerly street line of Caton Avenue, East 10th Street, Church Avenue, a line 150 feet westerly of Stratford Road, Albemarle Road, a line 100 feet easterly of Coney Island Avenue, Turner Place, a line 100 feet westerly of Stratford Road, Hinckley Place, and Coney Island Avenue;
 - b. Cortelyou Road, Flatbush Avenue, Cortelyou Road, a line 100 feet easterly and northeasterly of Flatbush Avenue, a line 125 feet northerly of Avenue D, East 23rd Street, Avenue D, a line 100 feet westerly of Bedford Avenue, a line 100 feet northerly of Newkirk Avenue, Bedford Avenue, Flatbush Avenue, Foster Avenue, a line 100 feet northeasterly of Flatbush Avenue, a line perpendicular to the westerly street line of Rogers Avenue distant 300 feet northerly (as measured along the street line) from the point of intersection of the westerly street line of Rogers Avenue and the northeasterly street line of Flatbush Avenue, Rogers Avenue, a line 500 feet southerly of Foster Avenue, a line midway between Rogers Avenue and East 28th Street, a line 100 feet northeasterly of Flatbush Avenue, East 29th Street, a line perpendicular to the southwesterly street line of Flatbush Avenue distant 400 feet northwesterly (as measured along the street line) from the point of intersection of the southwesterly street line of Flatbush Avenue and the northwesterly street line of Hillel Place, a line midway between Flatbush Avenue and Kenilworth Place, Farragut Road, a line 100 feet southwesterly of Flatbush Avenue, Bedford Avenue, Foster Avenue, a line 100 feet southwesterly of Flatbush Avenue, a line 100 feet southerly of Ditmas Avenue, a line midway between East 22nd Street and East 23rd Street, a line 100 feet northerly of Newkirk Avenue, East 23rd Street, Newkirl Avenue, East 22nd Street, Foster Avenue, a line midway between East 22nd Street and East 21st Street, a line 100 feet northerly of Ditmas Avenue, a line 100 feet southwesterly of Flatbush Avenue, East 22nd Street, a line 150 feet southerly of Dorchester Road, a line midway between East 21st Street and East 22nd Street, Dorchester Road, and a line midway between East 21st Street and Flatbush Avenue;
 - Cortelyou Road, a line midway between c. East 19th Street and Ocean Avenue, Dorchester Road, East 18th Street, a line perpendicular to the westerly street line of East 18th Street distant 325 feet northerly (as measured along the street line) from the point of intersection of the westerly street line of East 18th Street and the northerly street line of Dorchester Road, a line midway between East 17th Street and East 18th Street, a line 125 feet northerly of Dorchester Road, East 16th Street, a line 100 feet southerly of Cortelyou Road, and East 17th Street:
 - d. Ditmas Avenue, a line 100 feet easterly of

- Coney Island Avenue, a line 100 feet southerly of Ditmas Avenue, a line midway between Coney Island Avenue and Westminster Road, a line 100 feet northerly of Newkirk Avenue, Westminster Road, Newkirk Avenue, Argyle Road, a line 100 feet northerly of Newkirk Avenue, Rugby Road, Foster Avenue, and Coney Island Avenue;
- e. Newkirk Avenue, a line midway between
 East 19th Street and Ocean Avenue,
 Foster Avenue, a line midway between
 East 17th Street and East 18th Street;
- f. Farragut Road, Kenilworth Place, a line
 150 feet northwesterly of Glenwood Road,
 Amersfort Place, Campus Road, a line
 midway between East 27th Street and
 East 26th Street, a line 100 feet southerly
 of Glenwood Road, East 26th Street,
 Glenwood Road, Bedford Avenue, a line
 100 feet northerly of Glenwood Road, and
 East 26th Street; and
- g. Foster Avenue, Nostrand Avenue, Glenwood Road, and a line midway between Nostrand Avenue and East 29th Street:
- changing from an R7-1 District to an R7A District property bounded by Parkside Avenue, Flatbush Avenue, Clarkson Avenue, a line 100 feet easterly of Flatbush Avenue, Caton Avenue, a line 225 feet easterly of Flatbush Avenue, Lenox Road, a line 375 feet easterly of Flatbush Avenue, a line midway between Clarkson Avenue and Lenox Road, a line 250 feet easterly of Flatbush Avenue, Clarkson Avenue, Bedford Avenue, a line midway between Martense Street and Church Avenue, a line 250 feet westerly of Bedford Avenue, Martense Street, a line 425 feet westerly of Bedford Avenue, Linden Boulevard, a line 350 feet westerly of Caton Avenue, a line midway between Caton Avenue and Linden Boulevard, a line 100 feet easterly of Flatbush Avenue, Martense Street, a line 475 feet westerly of Bedford Avenue, a line midway between Martense Street and Church Avenue, Flatbush Avenue, a line 150 feet northerly of Church Avenue, East 21st Street, Church Avenue, Flatbush Avenue, a line 100 feet southerly of Church Avenue, a line 100 feet westerly of Flatbush Avenue, Kenmare Terrace and its easterly centerline prolongation, East 21st Street, a line 100 feet southerly of Albemarle Terrace, a line 100 feet westerly of Flatbush Avenue, a line 100 feet northerly of Regents Place, East 21st Street, a line 200 feet southerly of Beverley Road, a line midway between Ocean Avenue and East 21st Street, Cortelyou Road, Ocean Avenue, a line perpendicular to the easterly street line of Ocean Avenue distant 100 feet southerly (as measured along the street line) from the point of intersection of the easterly street line of Ocean Avenue and the southerly street line of Cortelyou Road, East 21st Street, Dorchester Road, a line midway between East 21st Street and East 22nd Street, Foster Avenue, a line midway between Ocean Avenue and East 21st Street, Campus Road, Avenue H, a line midway between Ocean Avenue and East 19th Street, Newkirk Avenue, Ocean Avenue, Ditmas Avenue, a line midway between Ocean Avenue and East 21st Street, Dorchester Road, a line midway between East 19th Street and Ocean Avenue, a line 100 feet southerly of Beverley Road, East 16th Street, Beverley Road, the westerly boundary line of MTA New York City Transit right-of-way, a line 150 feet southerly of Church Avenue, a line perpendicular to the southerly street line of Church Avenue distant 80 feet easterly (as measured along the street line) from the point of intersection of the southerly street line of Church Avenue and the easterly street line of Buckingham Road, Church Avenue, a line midway between East 16th Street-Buckingham Road and East 17th Street, Caton Avenue, and Parade Place, and excluding the areas bounded by:
 - a. Woodruff Avenue, Ocean Avenue, Crooke
 Avenue, the northwesterly boundary line
 of the MTA New York City Transit rightof-way, a line 100 feet southerly of Crooke
 Avenue, a line 100 feet easterly of St.
 Paul Place, Crooke Avenue, and St. Paul
 Place;
- a line midway between Parkside Avenue b. and Woodruff Avenue, a line perpendicular to the northerly street line of Woodruff Avenue distant 95 feet westerly (as measured along the street line) from the point of intersection of the northerly street line of Woodruff Avenue and the westerly street line of Flatbush Avenue, Woodruff Avenue, East 21st Street, a line perpendicular to the westerly street line of East 21st Street distant 125 feet southerly (as measured along the street line) from the point of intersection of the westerly street line of East 21st Street and the southerly street line of Woodruff Avenue, and a line midway between East 21st Street and Ocean Avenue and its northerly prolongation;
- 31. changing from a C4-2 District to a C4-4A District property bounded by a line 150 feet northerly of

- Church Avenue, Flatbush Avenue, a line midway between Martense Street and Church Avenue, Bedford Avenue, Snyder Avenue, a line 200 feet westerly of Bedford Avenue, Albemarle Road, a line 100 feet easterly of Flatbush Avenue, Tilden Avenue, Flatbush Avenue, Duryea Place, a line 100 feet easterly of Flatbush Avenue, Cortelyou Road, Flatbush Avenue, Cortelyou Road, a line midway between East 21st Street and Flatbush Avenue, Beverley Road, a line 100 feet westerly of Flatbush Avenue, a line 100 feet southerly of Church Avenue, Flatbush Avenue, Church Avenue, and East 21st Street.
- changing from a C4-3 District to a C4-4A District property bounded by Glenwood Road, a line midway between East 31st Street and Nostrand Avenue, a line 100 feet northeasterly of Flatbush Avenue, East 31st Street, Avenue H, Campus Road, a line 60 feet northwesterly of Hillel Place, a line midway between Flatbush Avenue and Kenilworth Place, and a line perpendicular to the southwesterly street line of Flatbush Avenue distant 400 feet northeasterly (as measured along the street line) from the point of intersection of the southwesterly street line of Flatbush Avenue and the northwesterly street line of Hillel Place;
- 33. establishing within a proposed R3X District a C2-4
 District bounded by a line 100 feet northerly of
 Church Avenue, a line midway between East 16th
 Street- Buckingham Road and East 17th Street,
 Church Avenue, and East 16th Street;
- 34. establishing within a proposed R5B District a C2-4
 District bounded by a line 100 feet northerly of
 Glenwood Road, a line midway between Nostrand
 Avenue and East 29th Street, Glenwood Road, and
 East 29th Street;
- 35. establishing within a proposed R5D District a C2-4 District bounded by:
 - a. Avenue H, East 14th Street, a line 100 feet southerly of Avenue H, and East 13th Street, and
 - b. Avenue H, East 17th Street, a line 100 feet southerly of Avenue H, and East 15th Street:
- 36. establishing within a proposed R6A District a C2-4 District bounded by:
 - a. a line 100 feet northerly of Church
 Avenue, a line midway between Argyle
 Road and Rugby Road, Church Avenue,
 and a line 100 feet easterly of East 10th
 Street:
 - b. Hinckley Place, a line 100 feet easterly of Coney Island Avenue, a line perpendicular to the westerly street line of Stratford Road, distant 50 feet northerly (as measured along the street line) from the point of intersection of the westerly street line of Stratford Road and the northerly street line of Cortelyou Road, Stratford Road, a line 100 feet northerly of Cortelyou Road, a line perpendicular to the northerly street line of Cortelyou Road, distant 100 feet westerly (as measured along the street line) from the point of intersection of the northerly street line of Cortelyou Road and the westerly street line of Westminster Road, Cortelyou Road, a line midway between Rugby Road and Marlborough Road, a line 100 feet northerly of Cortelyou Road, East 16th street, a line 75 feet northerly of Cortelyou Road, East 17th Street, a line 100 feet southerly of Cortelyou Road, a line 80 feet westerly of Stratford Road, Dorchester Road, and Coney Island
 - c. a line 100 feet northerly of Cortelyou Road, a line midway between Flatbush Avenue and East 21st Street, a line 100 feet southerly of Cortelyou Road, and East 21st Street;
 - d. Clarendon Road, a line 190 feet westerly of East 23rd Street, a line 100 feet southerly of Clarendon Road, and a line 100 feet northeasterly of Flatbush Avenue;
 - e. a line 120 feet northerly of Newkirk
 Avenue, East 16th Street, Newkirk
 Avenue, East 17th Street, a line 100 feet
 southerly of Newkirk Avenue, a line
 midway between East 17th Street and
 East 16th Street, a line 150 feet southerly
 of Newkirk Avenue, East 16th Street,
 Foster Avenue, Rugby Road, a line 100
 feet northerly of Foster Avenue,
 Marlborough Road, a line 100 feet
 southerly of Newkirk Avenue, and Rugby
 Road:
 - f. a line 100 feet northerly of Foster Avenue, a line midway between East 18th Street and East 17th Street, Foster Avenue, and East 17th Street;
 - g. Foster Avenue, a line 100 feet easterly of

Coney Island Avenue, Glenwood Road, a line midway between Coney Island Avenue and Westminster Road, Avenue H, and Coney Island Avenue; and

- h. a line 100 feet northerly of Avenue H, a line midway between East 31st Street and East 32nd Street, Avenue H, and East 31st Street;
- 37. establishing within a proposed R6B District a C2-4
 District bounded by a line 100 feet northerly of
 Church Avenue, a line 100 feet easterly of East
 10th Street, Church Avenue, and East 10th Street;
- 38. establishing within a proposed R7A District a C2-4 District bounded by:
 - Parkside Avenue, Flatbush Avenue, Clarkson Avenue, a line 100 feet easterly of Flatbush Avenue, a line midway between Martense Street and Church Avenue, Flatbush Avenue, a line 150 feet northerly of Church Avenue, a line 100 feet westerly of Flatbush Avenue, Woodruff Avenue, a line perpendicular to the northerly street line of Woodruff Avenue distant 95 feet westerly (as measured along the street line) from the point of intersection of the northerly street line of Woodruff Avenue and the westerly street line of Flatbush Avenue, a line midway between Parkside Avenue and Woodruff Avenue, and Ocean Avenue;
 - a line 100 feet northerly of Church b. Avenue, East 21st Street, a line 100 feet southerly of Church Avenue, the westerly boundary line of the MTA New York City Transit right-of-way, a line 150 feet southerly of Church Avenue, a line perpendicular to the southerly street line of Church Avenue distant 80 feet easterly (as measured along the street line) from the point of intersection of the southerly street line of Church Avenue and the easterly street line of Buckingham Road, Church Avenue, and a line midway between East 16th Street-Buckingham Road and East 17th Street;
 - c. a line perpendicular to the easterly street line of Coney Island Avenue distant 300 feet southerly (as measured along the street line) from the point of intersection of easterly street line of Coney Island Avenue and the southerly street line of Caton Avenue, East 10th Street, Church Avenue, a line 100 feet easterly of Coney Island Avenue, Hinckley Place, and Coney Island Avenue;
 - Ditmas Avenue, a line 100 feet easterly of Coney Island Avenue, Newkirk Avenue, and Coney Island Avenue;
 - e. a line perpendicular to the easterly street line of Coney Island Avenue distant 200 feet northerly (as measured along the street line) from the point of intersection of the easterly street line of Coney Island Avenue and the northerly street line of Foster Avenue, a line 100 feet easterly of Coney Island Avenue, Foster Avenue, and Coney Island Avenue:
 - f. a line 100 feet northerly of Foster Avenue, Rugby Road, Foster Avenue, and Westminster Road;
 - g. a line 100 feet northerly of Foster Avenue, East 18th Street, Foster Avenue, and a line midway between East 17th Street and East 18th Street;

h.

Cortelyou Road, Flatbush Avenue, Cortelyou Road a line 100 feet easterly and northeasterly of Flatbush Avenue, a line 125 feet northerly of Ditmas Avenue, East 23rd Street, Ditmas Avenue, a line 100 feet westerly of Bedford Avenue, a line 100 feet northerly of Newkirk Avenue, Bedford Avenue, Flatbush Avenue, Foster Avenue, a line 100 feet northeasterly of Flatbush Avenue, a line perpendicular to the westerly street line of Rogers Avenue distant 300 feet northerly (as measured along the street line) from the point of intersection of the westerly street line of Rogers Avenue and the northeasterly street line of Flatbush Avenue, Rogers Avenue, a line 500 feet southerly of Foster Avenue, a line midway between Rogers Avenue and East 28th Street, a line 100 feet northeasterly of Flatbush Avenue, East 29th Street, a line perpendicular to the southwesterly street line of Flatbush Avenue distant 400 feet northwesterly (as measured along the street line) from the point of intersection of the southwesterly street line of Flatbush Avenue and the northwesterly street line of Hillel Place, a line midway between Flatbush Avenue and Kenilworth Place, Farragut Road, a line 100 feet southwesterly of Flatbush Avenue,

Bedford Avenue, Foster Avenue, a line 100 feet southwesterly of Flatbush Avenue, East 22nd Street, Dorchester Road, and a line midway between Flatbush Avenue and East 21st Street;

 Foster Avenue, Nostrand Avenue, Glenwood Road, and a line midway between Nostrand Avenue and East 29th Street

Borough of Brooklyn, Community District 14, as shown on a diagram (for illustrative purposes only) dated March 2, 2009, and subject to the conditions of CEQR Declaration E-233.

Nos. 6 & 7 GREENPOINT/ WILLIAMSBURG CONTEXTUAL REZONING

No. 6 CD1 N 090333 ZRK

IN THE MATTER OF an application submitted by the Department of City Planning pursuant to Section 201 of the New York City Charter, for an amendment of the Zoning Resolution of the City of New York, relating to Article II, Chapter 3 (Bulk regulations for Residential Buildings in Residence Districts), Section 23-90, inclusive, relating to the extension of the Inclusionary Housing Program to proposed R7A districts, in the Borough of Brooklyn, Community District 1.

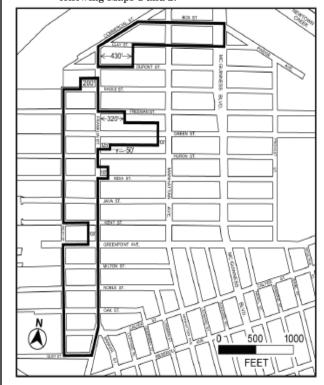
Matter in underline is new, to be added; Matter in strikeout is old, to be deleted; Matter within # # is defined in Section 12-10; * * * indicates where unchanged text appears in the Zoning Resolution

23-922

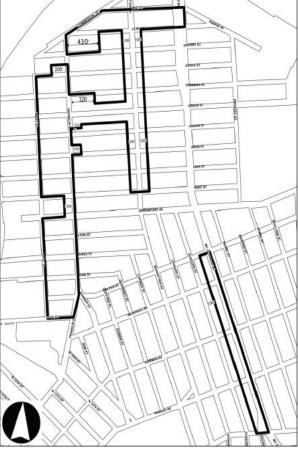
Inclusionary housing designated areas

The Inclusionary Housing Program shall apply in the following areas:

(a) In Community District 1, in the Borough of Brooklyn, in Waterfront Access Plan BK-1, as set forth in Section 62-352, and in the R6, R6A, R6B and R7A Districts within the areas shown on the following Maps 1 and 2:



EXISTING

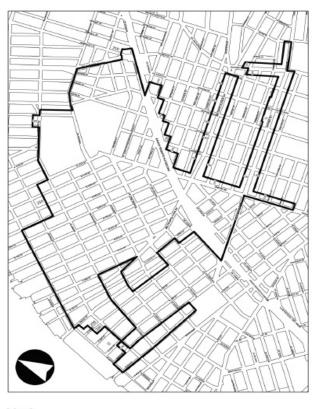


PROPOSED

Map 1 Portion of Community District 1, Brooklyn



EXISTING



Map 2 Portion of Community District 1, Brooklyn

PROPOSED

No. 7

CD 1 C 090334 ZMK IN THE MATTER OF an application submitted by the Department of City Planning pursuant to Sections 197-c and 201 of the New York City Charter for an amendment of the Zoning Map, Section Nos. 12c, 13a, 13b:

- 1. eliminating from within an existing R6 District a C1-3 District bounded by:
 - a. Clay Street, a line 150 feet easterly of Manhattan Avenue, Eagle Street, and a line 150 feet westerly of Manhattan Avenue:
 - India Street, a line 150 feet easterly of Manhattan Avenue, Kent Street, and a line 150 feet westerly of Manhattan Avenue;
 - Norman Avenue, Manhattan Avenue, a line 100 feet southeasterly of Norman Avenue, a line midway between Manhattan Avenue and Leonard Street, a line 150 feet northwesterly and northerly of Nassau Avenue, a line 150 feet northerly of Nassau Avenue, North Henry Street, Nassau Avenue, Russell Street, a line 150 feet southerly of Nassau Avenue, a line 150 feet southeasterly of Nassau Avenue, a line midway between Leonard Street and Manhattan Avenue, a line 100 feet southeasterly of Nassau Avenue, a line midway between Lorimer Street and Manhattan Avenue, Nassau Avenue, Manhattan Avenue, Bedford Avenue, Lorimer Street, a line 150 feet northwesterly of Bedford Avenue, and a line midway between Lorimer Street and Manhattan Avenue:
 - d. a line 150 feet northerly of Driggs
 Avenue, Russell Street, Driggs Avenue,
 Monitor Street, a line 150 feet southerly
 of Driggs Avenue, and Humboldt Street;
 - e. a line 150 feet northerly of Driggs Avenue, a line 150 feet northwesterly of

- Meeker Avenue, Hausman Street, Meeker Avenue (northwesterly portion), Driggs Avenue, and Sutton Street;
- f. Richardson Street, Kingsland Avenue-Grandparents Avenue, Jackson Street, a line 100 feet westerly of Kingsland Avenue-Grandparents Avenue, Withers Street, Woodpoint Road, Frost Street, a line 100 feet northwesterly of Woodpoint Road, and a line 100 feet westerly of Kingsland Avenue-Grandparents
- g. Skillman Avenue, a line 150 feet easterly of Graham Avenue- Via Vespucci, a line midway between Conselyea Street and Metropolitan Avenue, a line 100 feet easterly of Graham Avenue- Via Vespucci (Graham Avenue/ Avenue of Puerto Rico), a line midway between Metropolitan Avenue and Devoe Street, a line 150 feet easterly of Graham Avenue- Via Vespucci (Graham Avenue/ Avenue of Puerto Rico), Devoe Street, and a line 150 feet westerly of Graham Avenue- Via Vespucci (Graham Avenue/ Avenue of Puerto Rico);
- h. a line midway between Powers Street and
 Grand Street, Lorimer Street, a line
 midway between Grand Street and
 Maujer Street, a line 150 feet easterly of
 Union Avenue, Ten Eyck Street, and
 Union Avenue:
- i. Powers Street, Humboldt Street, a line midway between Powers Street and Grand Street, Bushwick Avenue, Grand Street, a line 100 feet easterly of Graham Avenue- Via Vespucci (Graham Avenue/ Avenue of Puerto Rico), a line midway between Grand Street and Maujer Street, a line 150 feet easterly of Graham Avenue- Via Vespucci (Graham Avenue/ Avenue of Puerto Rico), Maujer Street, and Graham Avenue- Via Vespucci (Graham Avenue- Via Vespucci (Graham Avenue/ Avenue of Puerto Rico); and
- j. a line midway between Grand Street and Maujer Street, Bushwick Avenue, Maujer Street, and a line 150 feet westerly of Bushwick Avenue;
- 2. eliminating from within an existing R6 District a C2-2 District bounded by a line midway between Powers Street and Grand Street, Olive Street, Grand Street, and Bushwick Avenue;
- 3. eliminating from within an existing R6 District a C2-3 District bounded by:
 - a. Eagle Street, a line 150 feet easterly of
 Manhattan Avenue, India Street, a line
 150 feet westerly of Manhattan Avenue, a
 line midway between Green Street and
 Huron Street, a line 100 feet westerly of
 Manhattan Avenue, a line midway
 between Freeman Street and Green
 Street, and a line 150 feet westerly of
 Manhattan Avenue;
 - b. a line 150 feet northwesterly of Norman Avenue, Eckford Street, a line 150 feet southeasterly of Norman Avenue, a line midway between Leonard Street and Manhattan Avenue, a line 100 feet southeasterly of Norman Avenue, Manhattan Avenue, Norman Avenue, and Leonard Street:
 - c. a line 100 feet southeasterly of Nassau Avenue, a line midway between Leonard Street and Manhattan Avenue, Driggs Avenue, and a line midway between Manhattan Avenue and Lorimer Street;
 - d. Meeker Avenue (southeasterly portion), a line 125 feet northeasterly of Humboldt Street, Herbert Street, and Humboldt Street;
 - e. Meeker Avenue (southeasterly portion),
 Graham Avenue- Via Vespucci, Herbert
 Street, Humboldt Street, Richardson
 Street, a line 150 feet easterly of Graham
 Avenue- Via Vespucci (Graham Avenue/
 Avenue of Puerto Rico), Skillman Avenue,
 a line 150 feet westerly of Graham
 Avenue- Via Vespucci (Graham Avenue/
 Avenue of Puerto Rico), and Richardson
 Street
 - f. Jackson Street, a line 100 feet easterly of Lorimer Street, Skillman Avenue, and a line 100 feet westerly of Lorimer Street;
 - g. Skillman Avenue, a line 150 feet easterly of Union Avenue, a line midway between Conselyea Street and Metropolitan Avenue, Leonard Street, a line midway between Metropolitan Avenue and Devoe Street, Union Avenue, and a southeasterly service road of Brooklyn Queens Expressway;
 - h. Orient Avenue, Olive Street, a line

- midway between Sharon Street and Metropolitan Avenue, Catherine Street and its northerly centerline prolongation, a line midway between Metropolitan Avenue and Devoe Street, a line 150 feet easterly of Bushwick Avenue, Metropolitan Avenue, and the easterly boundary line of Cooper Gore Park and its northerly and southerly prolongations;
- i. Grand Street, Bushwick Avenue, a line midway between Grand Street and Maujer Street, and a line 100 feet easterly of Graham Avenue- Via Vespucci (Graham Avenue/ Avenue of Puerto Rico);
- 4. changing from an R6 District to an R6A District property bounded by:
 - a. Clay Street, Pulaski Bridge, McGuinness Boulevard, Greenpoint Avenue, and a line 100 feet westerly of McGuinness Boulevard;
 - b. a line midway between Kent Street and Greenpoint Avenue, a line 150 feet westerly of Manhattan Avenue, a line perpendicular to the southerly street line of Greenpoint Avenue distant 150 feet westerly (as measured along the street line) from the point of intersection of the southerly street line of Greenpoint Avenue and the southwesterly street line of Manhattan Avenue, a line midway between Greenpoint Avenue and Milton Street, and Franklin Street;
 - c. Norman Avenue, a line midway between
 Leonard Street and Manhattan Avenue, a
 line 100 feet northwesterly of Nassau
 Avenue, a line midway between
 McGuinness Boulevard and Eckford
 Street, Nassau Avenue, a line 100 feet
 northeasterly of Eckford Street, a line 100
 feet southeasterly of Nassau Avenue, a
 line midway between Leonard Street and
 Manhattan Avenue, Driggs Avenue, and a
 line midway between Manhattan Avenue
 and Lorimer Street;
 - d. Richardson Street, a line 100 feet easterly of Graham Avenue- Via Vespucci (Graham Avenue/ Avenue of Puerto Rico), a line 100 feet southerly of Conselyea Street, and a line 100 feet westerly of Graham Avenue Via Vespucci (Graham Avenue/ Avenue of Puerto Rico);
 - e. a line midway between Metropolitan
 Avenue and Devoe Street, a line 100 feet
 easterly of Graham Avenue- Via Vespucci
 (Graham Avenue/ Avenue of Puerto Rico),
 a line 125 feet northerly of Grand Street,
 Graham Avenue- Via Vespucci (Graham
 Avenue/ Avenue of Puerto Rico), Powers
 Street, and a line 100 feet westerly of
 Graham Avenue- Via Vespucci (Graham
 Avenue/ Avenue of Puerto Rico);
 - f. Skillman Avenue, Kingsland Avenue-Grandparents Avenue, Maspeth Avenue, Olive Street, a line midway between Maspeth Avenue and Orient Avenue, a line 150 feet easterly of Bushwick Avenue and its northerly prolongation, Conselyea Street, and Woodpoint Road; and
 - g. a line midway between Grand Street and Maujer Street, a line 100 feet easterly of Graham Avenue- Via Vespucci (Graham Avenue/ Avenue of Puerto Rico), Maujer Street, and Graham Avenue- Via Vespucci (Graham Avenue/ Avenue of Puerto Rico);
- 5. changing from a C4-3 District to an R6A District property bounded by:
 - a. a line midway between Kent Street and Greenpoint Avenue, a line 100 feet westerly of Manhattan Avenue, Greenpoint Avenue, a line perpendicular to the southerly street line of Greenpoint Avenue distant 150 feet westerly (as measured along the street line) from the point of intersection of the southerly street line of Greenpoint Avenue and the southwesterly street line of Manhattan Avenue, and a line 150 feet southwesterly and westerly of Manhattan Avenue;
 - b. Powers Street, Graham Avenue-Via
 Vespucci (Graham Avenue/ Avenue of
 Puerto Rico), a line 125 feet northerly of
 Grand Street, and a line 100 feet westerly
 of Graham Avenue-Via Vespucci
 (Graham Avenue/ Avenue of Puerto Rico);
 and
 - c. a line midway between Grand Street and Maujer Street, Graham Avenue- Via Vespucci (Graham Avenue/ Avenue of Puerto Rico), Maujer Street, and a line 100 feet westerly of Graham Avenue- Via Vespucci (Graham Avenue/ Avenue of Puerto Rico):
- 6. changing from an R6 District to an R6B District property bounded by:

- a. Clay Street, a line 100 feet westerly of
 Manhattan Avenue, a line midway
 between Freeman Street and Green
 Street, a line 320 feet easterly of Franklin
 Street, Freeman Street, Franklin Street,
 Dupont Street, and a line 430 feet
 easterly of Franklin Street;
- b. Clay Street, a line 100 feet westerly of McGuinness Boulevard (westerly portion), a line 100 feet westerly of McGuinness Boulevard, Greenpoint Avenue, a line midway between Eckford Street and McGuinness Boulevard, a line 100 feet northwesterly of Nassau Avenue, a line midway between Leonard Street and Manhattan Avenue, Norman Avenue, Leonard Street, Greenpoint Avenue, a line 150 feet easterly of Manhattan Avenue; Kent Street, and a line 100 feet easterly of Manhattan Avenue;
- c. a line midway between Green Street and Huron Street, a line 100 feet westerly of Manhattan Avenue, Kent Street, a line 150 feet westerly of Manhattan Avenue, a line midway between Kent Street and Greenpoint Avenue, Franklin Street, a line 50 feet northerly of Huron Street, and a line 125 feet easterly of Franklin Street;
- d. a line midway between Greenpoint Avenue and Milton Street, a line 150 feet westerly of Manhattan Avenue, Noble Street, Lorimer Street, Norman Avenue, a line midway between Lorimer Street and Manhattan Avenue, Nassau Avenue, Lorimer Street, a line 100 feet northwesterly of Nassau Avenue, Guernsey Street, Norman Avenue, a line midway between Guernsey Street and Dobbin Street, a line 100 feet northwesterly of Meserole Avenue, a line 100 feet southwesterly of Clifford Place, Calyer Street, Banker Street, and Franklin Street;
- e. a line 100 feet southeasterly of Nassau Avenue, a line 100 feet northeasterly of Eckford Street, Driggs Avenue, and a line midway between Manhattan Avenue and Leonard Street;

f.

- a line 100 feet northwesterly of Meserole Avenue, Diamond Street, Meserole Avenue, Jewel Street, a line 200 feet southeasterly of Meserole Avenue, a line midway between Jewel Street and Moultrie Street, a line 100 feet northwesterly of Norman Avenue, Moultrie Street, Norman Avenue, Monitor Street, a line 80 feet southerly of Norman Avenue, a line midway between Monitor Street and Kingsland Avenue, a line 200 feet southerly of Norman Avenue, Kingsland Avenue, a line 170 feet northerly of Nassau Avenue, a line midway between Kingsland Avenue and Sutton Street, a line 100 feet northerly of Nassau Avenue, Morgan Avenue, Nassau Avenue, Apollo Street, a line 250 feet southerly of Nassau Avenue, a line midway between Apollo Street and Van Dam Street, a line 130 feet southerly of Nassau Avenue, Van Dam Street, a line perpendicular to the westerly street line of Van Dam Street distant 50 feet northerly (as measured along the street line) from the point of intersection of the westerly street line of Van Dam Street and the northwesterly street line of Meeker Avenue, a line 100 feet northwesterly of Meeker Avenue, Hausman Street, a line perpendicular to the westerly street line of Hausman Street distant 60 feet northerly (as measured along the street line) from the point of intersection of the westerly street line of Hausman Street and the northwesterly street line of Meeker Avenue, a line 85 feet easterly of Morgan Avenue, Meeker Avenue (northwesterly portion), Driggs Avenue, Sutton Street, a line 120 feet southerly of Driggs Avenue, Kingsland Avenue, a line perpendicular to the westerly street line of Kingsland Avenue distant 50 feet northerly (as measured along the street line) from the point of intersection of the westerly street line of Kingsland Avenue and the northwesterly street line of Meeker Avenue (northwesterly portion), Monitor Street, Engert Avenue, North Henry Street, a line 100 feet northwesterly of Meeker Avenue (northwesterly portion), Russell Street, a line 250 feet southerly of Engert Avenue, Humboldt Street, McGuinness Boulevard South, Driggs Avenue, and McGuinness Boulevard;
- g. Brooklyn Queens Expressway, Kingsland Avenue- Grandparents Avenue, Skillman Avenue, Woodpoint Road, Conselyea Street, Humboldt Street, a line 100 feet southerly of Conselyea Street, a line 100 feet easterly of Graham Avenue-Via Vespucci (Graham Avenue/ Avenue of

- Puerto Rico), Richardson Street, Humboldt Street, Herbert Street, and North Henry Street;
- Richardson Street, a line 100 feet h. westerly of Graham Avenue- Via Vespucci (Graham Avenue/ Avenue of Puerto Rico), a line 100 feet southerly of Conselyea Street, Leonard Street, a line 100 feet northerly of Metropolitan Avenue, Lorimer Street, a line 75 feet southerly of Conselyea Street, a line 100 feet easterly of Union Avenue, Skillman Avenue, a line 100 feet westerly of Lorimer Street, Jackson Street, a line 150 feet easterly of Lorimer Street, a line midway between Withers Street and Jackson Street, Leonard Street, Withers Street, a line 100 feet easterly of Leonard Street, a line midway between Withers Street and Frost Street, Manhattan Avenue, Frost Street and a line 150 feet westerly of Graham Avenue- Via Vespucci (Graham Avenue/ Avenue of Puerto Rico);
- a line 100 feet northerly of Devoe Street, Lorimer Street, a line midway between Metropolitan Avenue and Devoe Street, a line 100 feet westerly of Graham Avenue-Via Vespucci (Graham Avenue/ Avenue of Puerto Rico), Powers Street, Lorimer Street, a line midway between Powers Street and Grand Street, and a line 100 feet easterly of Union Avenue;
- j. a line midway between Metropolitan
 Avenue and Devoe Street, Humboldt
 Street, Devoe Street, a line 100 feet
 southwesterly of Bushwick Avenue, a line
 midway between Powers Street and
 Grand Street, a line 200 feet westerly of
 Humboldt Street, a line 125 feet northerly
 of Grand Street, and a line 100 feet
 easterly of Graham Avenue- Via Vespucci
 (Graham Avenue/ Avenue of Puerto Rico);
- a line midway between Maspeth Avenue k. and Orient Avenue, Olive Street, Maspeth Avenue, Debevoise Avenue, a line 70 feet northwesterly of Maspeth Avenue, Morgan Avenue, a line midway between Sharon Street and Metropolitan Avenue, Catherine Street and its northerly centerline prolongation, Powers Street, Olive Street, a line midway between Powers Street and Grand Street, a line 100 feet northeasterly of Bushwick Avenue, a line midway between Metropolitan Avenue and Devoe Street, and a line 150 feet northeasterly of Bushwick Avenue;
- l. a line midway between Grand Street and Maujer Street, Lorimer Street, Maujer Street, Leonard Street, Scholes Street, and a line 100 feet easterly of Union Avenue; and
- m. a line midway between Grand Street and Maujer Street, Bushwick Avenue, Maujer Street, and a line 100 feet easterly of Graham Avenue- Via Vespucci (Graham Avenue/ Avenue of Puerto Rico);
- 7. changing from a C4-3 District to an R6B District property bounded by:
 - Kent Street, a line 100 feet westerly of Manhattan Avenue, a line midway between Kent Street and Greenpoint Avenue, and a line 150 feet westerly of Manhattan Avenue;
 - b. Kent Street, a line 150 feet easterly of Manhattan Avenue, Greenpoint Avenue, and a line 100 feet easterly of Manhattan Avenue;
 - a line midway between Greenpoint c. Avenue and Milton Street, a line perpendicular to the northerly street line of Milton Street distant 125 feet westerly (as measured along the street line) from the point of intersection of the northerly street line of Milton Street and the southwesterly street line of Manhattan Avenue, Milton Street, a line perpendicular to the southerly street line of Milton Street distant 100 feet westerly (as measured along the street line) from the point of intersection of the southerly street line of Milton Street and the southwesterly street line of Manhattan Avenue, Noble Street, and a line 150 feet southwesterly of Manhattan Avenue;
 - d. Calyer Street, Leonard Street, Norman Avenue, and a line midway between Leonard Street and Manhattan Avenue;
 - e. Meserole Avenue, a line midway between Lorimer Street and Manhattan Avenue, Norman Avenue, and Lorimer Street;
 - f. Powers Street, a line 100 feet westerly of Graham Avenue- Via Vespucci (Graham Avenue/ Avenue of Puerto Rico), a line

- 125 feet northerly of Grand Street, a line 100 feet easterly of Manhattan Avenue, a line midway between Grand Street and Powers Street, and Lorimer Street; and
- g. a line midway between Grand Street and Maujer Street, a line 100 feet westerly of Graham Avenue- Via Vespucci (Graham Avenue/ Avenue of Puerto Rico), Maujer Street, and Lorimer Street;
- 8. changing from a C8-2 District to an R6B District property bounded by a line midway between Conselyea Street and Metropolitan Avenue, Humboldt Street, a line 100 feet southerly of Conselyea Street, and a line 100 feet easterly of Graham Avenue-Via Vespucci (Graham Avenue/Avenue of Puerto Rico);
- 9. changing from an R6 District to an R7A District property bounded by:
 - a. Clay Street, a line 100 feet easterly of Manhattan Avenue, Kent Street, and a line 100 feet westerly of Manhattan Avenue:
 - Calyer Street, McGuinness Boulevard,
 Driggs Avenue, a line 100 feet
 northeasterly of Eckford Street, Nassau
 Avenue, and a line midway between
 Eckford Street and McGuiness Boulevard;
 - c. a line midway between Metropolitan
 Avenue and Devoe Street, a line midway
 between Judge Street and Bushwick
 Avenue, a line midway between Powers
 Street and Grand Street, Olive Street,
 Grand Street, Bushwick Avenue, a line
 midway between Grand Street and
 Powers Street, a line 100 feet
 southwesterly of Bushwick Avenue, Devoe
 Street, and Bushwick Avenue; and
 - Skillman Avenue and its westerly centerline prolongation, a line 100 feet easterly of Union Avenue, a line 75 feet southerly of Conselyea Street, Lorimer Street, a line 100 feet northerly of Metropolitan Avenue, Leonard Street, a line 100 feet southerly of Conselyea Street, a line 100 feet easterly of Graham Avenue- Via Vespucci (Graham Avenue/ Avenue of Puerto Rico), a line midway between Metropolitan Avenue and Devoe Street, Lorimer Street, a line 100 feet northerly of Devoe Street, a line 100 feet easterly of Union Avenue, a line midway between Powers Street and Grand Street, Lorimer Street, a line midway between Grand Street and Maujer Street, a line 100 feet easterly of Union Avenue, Scholes Street, Union Avenue, and Brooklyn Queens Expressway;
- 10. changing from a C8-2 District to an R7A District property bounded by a line 100 feet southerly of Conselyea Street, Humboldt Street, a line midway between Metropolitan Avenue and Devoe Street, and a line 100 feet easterly of Graham Avenue-Via Vespucci (Graham Avenue/ Avenue of Puerto Rico);
- 11. changing from an R6 District to a C4-3A District property bounded by a line 150 feet southwesterly of Manhattan Avenue, a line midway between Greenpoint Avenue and Milton Street, and a line perpendicular to the southerly street line of Greenpoint Avenue distant 150 feet westerly (as measured along the street line) from the point of intersection of the southerly street line of Greenpoint Avenue and the southwesterly street line of Manhattan Avenue:
- changing from a C4-3 District to a C4-3A District 12. property bounded by Kent Street, a line 100 feet easterly of Manhattan Avenue, Greenpoint Avenue, Leonard Street, Calyer Street, a line midway between Leonard Street and Manhattan Aven Norman Avenue, a line midway between Manhattan Avenue and Lorimer Street, Meserole Avenue, Lorimer Street, Noble Street, a line perpendicular to the southerly street line of Milton Street distant 100 feet westerly (as measured along the street line) from the point of intersection of the southerly street line of Milton Street and the southwesterly street line of Manhattan Avenue. Milton Street, a line perpendicular to the northerly street line of Milton Street distant 125 feet westerly (as measured along the street line) from the point of intersection of the northerly street line of Milton Street and the southwesterly street line of Manhattan Avenue, a line midway between Greenpoint Avenue and Milton Street, and a line perpendicular to the southerly street line of Greenpoint Avenue distant 150 feet westerly (as measured along the street line) from the point of intersection of the southerly street line of Greenpoint Avenue and the southwesterly street line of Manhattan Avenue;
- 13. changing from an R6 District to a C4-4A District property bounded by a line 125 feet northerly of Grand Street, a line 200 feet westerly of Humboldt Street, a line midway between Powers Street and Grand Street, Bushwick Avenue, a line midway between Grand Street and Maujer Street, and Graham Avenue-Via Vespucci (Graham Avenue/

- Avenue of Puerto Rico);
- 14. changing from a C4-3 District to a C4-4A District property bounded by a line midway between Powers Street and Grand Street, a line 100 feet easterly of Manhattan Avenue, a line 125 feet northerly of Grand Street, Graham Avenue-Via Vespucci (Graham Avenue/ Avenue of Puerto Rico), a line midway between Grand Street and Maujer Street, and Lorimer Street;
- 15. establishing within an existing R6 District a C2-4 District bounded by
 - a. a line perpendicular to the westerly street line of Hausman Street distant 60 feet northerly (as measured along the street line) from the point of intersection of the westerly street line of Hausman Street and the northwesterly street line of Meeker Avenue (northwesterly portion), Hausman Street, Meeker Avenue, and a line 85 feet easterly of Morgan Avenue;
 - b. Meeker Avenue (southeasterly portion), a line 125 feet northeasterly of Humboldt Street, Herbert Street, and Humboldt Street; and
 - c. Meeker Avenue (southeasterly portion),
 Graham Avenue- Via Vespucci, Herbert
 Street, Humboldt Street, Richardson
 Street, a line 150 feet easterly of Graham
 Avenue- Via Vespucci (Graham Avenue/
 Avenue of Puerto Rico), Skillman Avenue,
 a line 150 feet westerly of Graham
 Avenue- Via Vespucci (Graham Avenue/
 Avenue of Puerto Rico), and Richardson
 Street:
- 16. establishing within a proposed R6A District a C2-4 District bounded by:
 - a. a line midway between Kent Street and
 Greenpoint Avenue, a line 100 feet
 westerly of Manhattan Avenue,
 Greenpoint Avenue, a line perpendicular
 to the southerly street line of Greenpoint
 Avenue distant 150 feet westerly from the
 point of intersection of the southerly
 street line of Greenpoint Avenue and the
 northwesterly street line of Manhattan
 Avenue, a line midway between
 Greenpoint Avenue and Milton Street,
 and Franklin Street;
 - a line midway between Kent Street and Greenpoint Avenue, McGuinness
 Boulevard, Greenpoint Avenue, and a line 100 feet westerly of McGuinness
 Boulevard;
 - c. Norman Street, a line midway between
 Manhattan Avenue and Leonard Street, a
 line 100 feet northwesterly of Nassau
 Avenue, a line midway between
 McGuinness Boulevard and Eckford
 Street, Nassau Avenue, a line 100 feet
 northeasterly of Eckford Street, a line 100
 feet southeasterly of Nassau Avenue, a
 line midway between Manhattan Avenue
 and Leonard Street, Driggs Avenue, and a
 line midway between Lorimer Street and
 Manhattan Avenue;
 - d. Richardson Street, a line 100 feet easterly of Graham Avenue- Via Vespucci (Graham Avenue/ Avenue of Puerto Rico), a line 100 feet southerly of Conselyea Street, and a line 100 feet westerly of Graham Avenue- Via Vespucci (Graham Avenue/ Avenue of Puerto Rico);
 - e. a line midway between Metropolitan
 Avenue and Devoe Street, a line 100 feet
 easterly of Graham Avenue- Via Vespucci
 (Graham Avenue/ Avenue of Puerto Rico),
 a line 125 feet northerly of Grand Street,
 and a line 100 feet westerly of Graham
 Avenue- Via Vespucci (Graham Avenue/
 Avenue of Puerto Rico); and
 - f. a line midway between Grand Street and Maujer Street, a line 100 feet easterly of Graham Avenue- Via Vespucci (Graham Avenue/ Avenue of Puerto Rico), Maujer Street, and a line 100 feet westerly of Graham Avenue- Via Vespucci (Graham Avenue/ Avenue of Puerto Rico);
- 17. establishing within a proposed R6B District a C2-4 District bounded by:
 - a. Dupont Street, a line 75 feet easterly of Franklin Street, Freeman Street, and Franklin Street;
 - a line 50 feet northerly of Huron Street, a line 75 feet easterly of Franklin Street, a line midway between Kent Street and Greenpoint Avenue, and Franklin Street;
 - c. a line midway between Greenpoint
 Avenue and Milton Street, a line 75 feet
 easterly of Franklin Street and its
 southerly prolongation, Calyer Street,
 Banker Street, and Franklin Street;

- d. a line midway between Greenpoint Avenue and Kent Street, a line 100 feet westerly of McGuinness Boulevard, Greenpoint Avenue, a line midway between Eckford Street and McGuinness Boulevard, a line 100 feet southerly of Greenpoint Avenue, Leonard Street, Greenpoint Avenue, and a line 100 feet easterly of Manhattan Avenue;
- a line 100 feet northerly of Norman e. Avenue, Eckford Street, a line 100 feet southerly of Norman Avenue, and a line midway between Leonard Street and Manhattan Avenue;
- a line perpendicular to the northeasterly f. street line of Lorimer Street distant 75 feet northerly (as measured along the street line) from the point of intersection of the northwesterly street line of Bedford Avenue and the northeasterly street line of Lorimer Street, a line midway between Manhattan Avenue and Lorimer Street, Bedford Avenue, and Lorimer Street;
- a line 100 feet northerly of Driggs g. Avenue, a line 100 feet northeasterly of Eckford Street, Driggs Avenue, and Leonard Street;
- a line 100 feet northwesterly of Nassau h. Avenue, Newel Street, a line 75 feet northwesterly of Nassau Avenue, Humboldt Street, a line 100 feet northerly of Nassau Avenue, Russell Street, a line 75 feet northerly of Nassau Avenue, Monitor Street, Nassau Avenue, Russell Street, a line 100 feet southerly and southeasterly of Nassau Avenue, Diamond Street, a line 75 feet southeasterly of Nassau Avenue, Newel Street, a line 100 feet southeasterly of Nassau Avenue, and McGuinness Boulevard;
- a line 100 feet northerly of Driggs i. Avenue, Russell Street, Driggs Avenue, Monitor Street, a line 100 feet southerly of Driggs Avenue, Humboldt Street, Driggs Avenue, and McGuinness Boulevard;
- a line 80 feet northerly of Driggs Avenue, j. Morgan Avenue, a line 100 feet northerly of Driggs Avenue, a line 85 feet easterly of Morgan Avenue, Meeker Avenue (northerly portion), Driggs Avenue, and Sutton Street:
- Richardson Street, Kingsland Avenuek. Grandparents Avenue, Jackson Street, a line 100 feet westerly of Kingsland Avenue- Grandparents Avenue, Withers Street, Woodpoint Road, Frost Street, a line 100 feet northwesterly of Woodpoint Road, and a line 100 feet westerly of Kingsland Avenue- Grandparents Avenue;
- Jackson Avenue, a line 100 feet easterly 1. of Lorimer Street, Skillman Avenue, and a line 100 feet westerly of Lorimer Street;
- a line midway between Orient Avenue m. and Metropolitan Avenue, Olive Street, a line midway between Sharon Street and Metropolitan Avenue, Catherine Street and its northerly centerline prolongation, a line midway between Metropolitan Avenue and Devoe Street, a line 150 feet easterly of Bushwick Avenue, Metropolitan Avenue, and the easterly boundary line of Cooper Gore Park;
- a line midway between Grand Street and Maujer Street, a line 100 feet easterly of Manhattan Avenue, Mauier Street, and a line 100 feet westerly of Manhattan Avenue: and
- a line midway between Grand Street and 0. Maujer Street, Bushwick Avenue, Maujer Street, and a line 100 feet westerly of Bushwick Avenue; and
- 18. establishing within a proposed R7A District a C2-4 District bounded by:
 - Clay Street, a line 100 feet easterly of Manhattan Avenue, Kent Street, and a line 100 feet westerly of Manhattan Avenue;
 - a line 100 feet northwesterly of Nassau b. Avenue, McGuinness Boulevard, a line 100 feet southeasterly of Nassau Avenue. a line 100 feet northeasterly of Eckford Street, Nassau Avenue, and a line midway between McGuinness Boulevard and Eckford Street:
 - Skillman Avenue and its westerly c. centerline prolongation, a line 100 feet easterly of Union Avenue, a line 75 feet southerly of Conselyea Street, Lorimer Street, a line 100 feet northerly of

Metropolitan Avenue, Leonard Street, a line 100 feet southerly of Conselyea Street, Humboldt Street, a line midway between Metropolitan Avenue and Devoe Street, Lorimer Street, a line 100 feet northerly of Devoe Street, a line 100 feet easterly of Union Avenue, a line midway between Powers Street and Grand Street, Lorimer Street, a line midway between Grand Street and Maujer Street, a line 100 feet easterly of Union Avenue, Ten Eyck Street, and Union Avenue; and

a line midway between Powers Street and d. Grand Street, Olive Street, Grand Street, and Bushwick Avenue;

as shown on a diagram (for illustrative purposes only) dated March 2, 2009, and subject to the conditions of CEQR Declaration E-232.

Nos. 8 & 9 **DUMBO REZONING** No. 8

N 090309 ZRK CD 2

IN THE MATTER OF an application submitted by the Department of City Planning pursuant to Section 201 of the New York City Charter, for an amendment of the Zoning Resolution of the City of New York, Section 23-90, inclusive, relating to the application of the Inclusionary Housing Program to proposed R7A and R8A districts, and Section 123-90, relating to the establishment of Special Mixed Use District #2 in DUMBO in the Borough of Brooklyn, Community District 2.

Matter in underline is new, to be added; Matter in strikeout is old, to be deleted; Matter within # # is defined in Section 12-10; * * indicates where unchanged text appears in the Zoning Resolution

Article II: Residence District Regulations

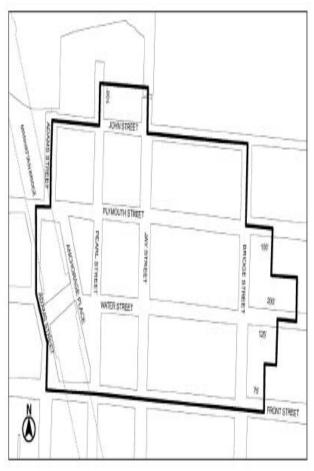
Chapter 3

Bulk Regulations for Residential Buildings in Residence Districts

23-922

Inclusionary housing designated areas The Inclusionary Housing Program shall apply in the following areas:

In Community District 2, in the Borough of Brooklyn, in the R7A and R8A Districts within the areas shown on the following Maps 7, 8, and 9 and 10:



<u>Map 10</u> Portion of Community District 2, Brooklyn

In Community District 7, in the Borough of Manhattan, in the R9A Districts within the areas shown on the following Map 10 11:

Map 1011

Portion of Community District 7, Manhattan In Community District 3, in the Borough of Brooklyn, in the R7D Districts within the areas shown on the following Maps 11 and 12 and 13:

MAP 1112

Portion of Community District 3, Brooklyn

Portion of Community District 3, Brooklyn

In Community District 6, in the Borough of Manhattan, in the R10 Districts within the areas shown on the following Map 1314:

MAP 1314

Portion of Community District 6, Manhattan

In Community District 3, in the Borough of Manhattan, in the R7A, R8A and R9A Districts within the areas shown on the following Map <u>1415</u>:

Map $\underline{\textbf{44}\underline{15}}$: portion of Community District 3, Manhattan

Article XII - Special Purpose Districts Chapter 3 Chapter o
Special Mixed Use District

* * *

Maximum Floor Area Ratio and Lot Coverage Requirements for Residential Buildings in R6, R7, R8 and R9 Districts Where the designated #Residence District# is an R6, R7, R8 or R9 District, the minimum required #open space ratio# and maximum #floor area ratio# provisions of Sections 23-142, 23-143 and paragraph (a) of Section 23-147 shall not apply. In lieu thereof, all #residential buildings#, regardless of whether they are required to be #developed# or #enlarged# pursuant to the Quality Housing Program, shall comply with the maximum #floor area ratio# and #lot coverage# requirements set forth for the designated district in Section 23-145, or paragraph (b) of Section 23-147 for #non-profit residences for the elderly#. For purposes of this Section, #non-profit residences for the elderly# in R6 and R7 Districts without a letter suffix, shall comply with the provisions for R6A or R7A Districts, respectively, as set forth in paragraph (b) of Section 23-147.

Where the designated district is an R7-3 District, the maximum #floor area ratio# shall be 5.0 and the maximum #lot coverage# shall be 70 percent on an #interior# or #through lot# and 80 percent on a #corner lot#. Where the designated district is an R9-1 District, the maximum #floor area ratio# shall be 9.0, and the maximum #lot coverage# shall be 70 percent on an #interior# or #through lot# and 80 percent on a #corner lot#. However, in #Inclusionary Housing designated areas#, as listed in the following table, the maximum permitted #floor area ratio# shall be as set forth in Section 23-942 (In Inclusionary Housing designated areas). The locations of such districts are specified in Section 23-922 (Inclusionary Housing designated areas).

Special Mixed Use District Designated Residence District

MX 8-Community District 1, R6 R6A R6B R7A Brooklyn

MX 2-Community District 2, R7A R8A <u>Brooklyn</u>

123-90

The #Special Mixed Use District# is mapped in the following areas:

#Special Mixed Use District# - 1:

Port Morris, The Bronx

The #Special Mixed Use District# - 1 is established in Port Morris in The Bronx as indicated on the #zoning maps#. #Special Mixed Use District# - 2:

Fulton Ferry DUMBO, Brooklyn

The #Special Mixed Use District# - 2 is established in <u>DUMBO</u> Fulton Ferry in Brooklyn as indicated on the #zoning maps#.

No. 9

CD 2 C 090310 ZMK IN THE MATTER OF an application submitted by the Department of City Planning pursuant to Sections 197-c and 201 of the New York City Charter for an amendment of the Zoning Map, Section No. 12d:

- changing from an M1-2 District to an M1-4/R7A District property bounded by Plymouth Street, Bridge Street, a line midway between Plymouth Street and Water Street, a line 200 feet easterly of Bridge Street, Water Street, a line 125 feet easterly of Bridge Street, a line midway between Water Street and Front Street, a line 75 feet easterly of Bridge Street, Front Street, and a line 150 feet easterly of Jay Street;
- changing from an M3-1 District to an M1-4/R7A 2. District property bounded by:
 - John Street, Bridge Street, Plymouth Street, and a line 150 feet easterly of Jay Street; and
 - Plymouth Street, a line 100 feet easterly of Bridge Street, a line midway between Plymouth Street and Water Street, and Bridge Street;
- changing from an M1-2 District to an M1-4/R8A 3. District property bounded by Plymouth Street, a line 150 feet easterly of Jay Street, Front Street, and Adams Street:
- 4. changing from an M3-1 District to an M1-4/R8A District property bounded by John Street, the northerly centerline prolongation of Pearl Street, a line 100 feet northerly of John Street, the northerly centerline prolongation of Jay Street, John Street, a line 150 feet easterly of Jav Street, Plymouth Street, and Adams Street; and
- establishing a Special Mixed Use District (MX-2) 5. bounded by John Street, the northerly centerline prolongation of Pearl Street, a line 100 feet northerly of John Street, the northerly centerline prolongation Jay Street, John Street, Bridge Street, Plymouth Street, a line 100 feet easterly of Bridge Street, a line midway between Plymouth Street and

Water Street, a line 200 feet easterly of Bridge Street, Water Street, a line 125 feet easterly of Bridge Street, a line midway between Water Street and Front Street, a line 75 feet easterly of Bridge Street, Front Street, Adams Street, Plymouth Street, and Adams Street;

as shown in a diagram (for illustrative purposes only) dated February 17, 2009, and subject to the conditions of CEQR Declaration E-231.

YVETTE V. GRUEL, Calendar Officer **City Planning Commission** 22 Reade Street, Room 2E New York, New York 10007 Telephone (212) 720-3370

☞ m19-j3

COMMUNITY BOARDS

■ PUBLIC HEARINGS

PUBLIC NOTICE IS HEREBY GIVEN THAT the following matters have been scheduled for public hearing by Community Boards:

BOROUGH OF THE BRONX

COMMUNITY BOARD NO. 4 - Tuesday, May 19, 2009 at 6:00 P.M., Bronx Lebanon Hospital - Murray Cohen Auditorium, 1650 Grand Concourse, Bronx, NY

#C 090365ZMX

IN THE MATTER OF an application submitted by the Department of City Planning, pursuant to Sections 197-c and 201 of the New York City Charter for an amendment of the zoning map, eliminating from within an existing R7-1 district a C1-4 district bounded by Morris Avenue a line 100 feet northeasterly of East 161st Street, a line 100 feet southeasterly of Morris Avenue, and East 161st Street.

m13-19

PUBLIC NOTICE IS HEREBY GIVEN THAT the following matters have been scheduled for public hearing by Community Boards:

BOROUGH OF BROOKLYN

COMMUNITY BOARD NO. 18 - Wednesday, May 20, 2009 at 8:00 P.M., Kings Plaza Community Room, Flatbush Avenue and Avenue V, Brooklyn, NY

BSA #49-09-BZ

Premises affected - 1323 East 32nd Street A public hearing on an application filed pursuant to Section 72-21 of the Zoning Resolution, to waive Section 24-35(a), side yard requirements for a bulk variance to allow the enlargement of a synagogue that is currently under construction at the subject premises located in an R4 zoning district.

m14-20

EMPLOYEES' RETIREMENT SYSTEM

Please be advised that the next Investment Meeting of the Board of Trustees of the New York City Employees Retirement System has been scheduled for Tuesday, May 26, 2009 at 9:30 A.M. to be held at the New York City Employees' Retirement System, 335 Adams Street, 22nd Floor Boardroom, Brooklyn, NY 11201-3751.

m18-22

LANDMARKS PRESERVATION COMMISSION

■ PUBLIC HEARINGS

NOTICE IS HEREBY GIVEN that pursuant to the provisions of Title 25, chapter 3 of the Administrative Code of the City of New York (Sections 25-307, 25-308, 25,309, 25-313, 25-318, 25-320) (formerly Chapter 8-A, Sections 207-6.0, 207-7.0, 207-12.0, 207-17.0, and 207-19.0), on Tuesday, **June 02, 2009** at 9:30 A.M. in the morning of that day, a public hearing will be held in the Conference Room at 1 Centre Street, 9th Floor, Borough of Manhattan with respect to the following properties and then followed by a public meeting. Any person requiring reasonable accommodation in order to participate in the hearing or attend the meeting should call or write the Landmarks Commission no later than five (5) business days before the hearing or meeting.

CERTIFICATE OF APPROPRIATENESS BOROUGH OF THE BRONX 09-3008 - Block VARIOUS, lot VARIOUS-

Various Addresses - Fieldston Historic District A Romantic style planned suburb laid out in 1914 by engineer Albert Wheeler based on recommendations made by Frederick Law Olmsted and James R. Croe. The Historic District is characterized by an eclectic variety of residential buildings and styles including variants of the Colonial Revival, Craftsman, variouw picturesque revivals styles including Medieval, Tudor, and Mediterranean, as well as formal modernist houses. Application is to establish a Master Plan to govern certain types of alterations to buildings, other improvements and landscape improvements within the Fieldston Historic District, authorizing the staff to approve such work if it meets the requirements of the Master Plan.

BOROUGH OF THE BRONX 09-6620 - Block VARIOUS, lot VARIOUS-

Various Addresses - Fieldston Historic District A Romantic style planned suburb laid out in 1914 by engineer Albert Wheeler based on recommendations made by Frederick Law Olmsted and James R. Croe. The Historic District is characterized by an eclectic variety of residential buildings and styles including variants of the Colonial Revival, Craftsman, and various picturesque revival styles including Medivial, Tudor, and Mediterranean, as well as formal modernist houses. Application is to adopt the Fieldston Historic District Implementation Rules for a proposed master plan for certain alterations to improvements in the Fieldston Historic District pursuant to the City Administrative Procedures Act.

CERTIFICATE OF APPROPRIATENESS

BOROUGH OF QUEENS 09-7269 - Block 133, lot 60-39-87 48th Street - Sunnyside Gardens Historic District A brick rowhouse with Colonial Revival style details designed by Clarence Stein, Henry Wright and Frederick Ackerman and built in 1927. Application is to install a fence.

CERTIFICATE OF APPROPRIATENESS

BOROUGH OF QUEENS 09-8343 - Block 8023, lot 1-300 Knollwood Ave. - Douglaston Historic District A Colonial Revival style ranch house designed by Carl Salminen and built in 1950. Application is to demolish the house and construct a new house. Zoned R1-2

CERTIFICATE OF APPROPRIATENESS

BOROUGH OF QUEENS 09-8893 - Block 9273, lot 89-86-15 Lefferts Boulevard - Richmond Hill Republican Club -Individual Landmark

A Colonial Revival style civic building designed by Henry E. Haugaard and built in 1908. Application is to construct a rooftop addition, alter the balustrades, and install storefront infill. Zoned C2-4/R4-1.

CERTIFICATE OF APPROPRIATENESS

BOROUGH OF BROOKLYN 07-7542 - Block 1965, lot 9-51 Cambridge Place - Clinton Hill Historic District An Italianate style rowhouse built c.1856. Application is to construct a rear yard addition. Zoned R-6.

BINDING REPORT

BOROUGH OF BROOKLYN 09-7317 - Block 147, lot 2-365 Jay Street - Brooklyn Fire Headquarters - Individual Landmark

A Romanesque Revival style civic building designed by Frank Freeman and built in 1892. Application is to replace doors.

CERTIFICATE OF APPROPRIATENESS

BOROUGH OF BROOKLYN 09-7176 - Block 249, lot 28-134 Montague Street - Brooklyn Heights Historic District An Anglo-Italiante style residence built in the 19th century. Application is to construct a rooftop addition and alter the rear facade. Zoned R7-1.

CERTIFICATE OF APPROPRIATENESS

BOROUGH OF BROOKLYN 09-8624 - Block 263, lot 16-281 A Henry Street - Brooklyn Heights Historic District An Eclectic style rowhouse built in 1861-79. Application is to alter the areaway and entrance.

CERTIFICATE OF APPROPRIATENESS

BOROUGH OF BROOKLYN 09-8385 - Block 311, lot 21-194 Baltic Street - Cobble Hill Historic District A brick rowhouse built c.1846. Application is to install dormers and skylight.

CERTIFICATE OF APPROPRIATENESS

BOROUGH OF MANHATTAN 09-6531 - Block 145, lot 12-125-131 Chambers Street, aka 95-99 West Broadway; and 101-107 West Broadway, aka 113 Reade Street - Tribeca South Historic District

A Gothic Revival/Italianate style hotel building built in 1844-1845, with additions built in 1852-53, 1867-1868 and 1869, and altered in 1987-1989, and a two story building constructed in 1967-1968. Application is to modify the entrance and construct a rooftop bulkhead on 125 Chambers Street, and to demolish 101West Broadway and construct a six story building. Zoned C6-3A.

CERTIFICATE OF APPROPRIATENESS

BOROUGH OF MANHATTAN 09-8164 - Block 175, lot 18-39 White Street - Tribeca East Historic District A Greek Revival style converted dwelling with Italianate style additions, built in 1831-32 and 1860-61. Application is to construct a rooftop addition. Zoned C6-2A

CERTIFICATE OF APPROPRIATENESS

BOROUGH OF MANHATTAN 09-6420 - Block 499, lot 7-110 Greene Street - SoHo-Cast Iron Historic District A store and office building with Classical style details, designed by William Dilthy and built in 1908. Application is to legalize the installation of a rooftop railing without Landmarks Preservation Commission permits.

CERTIFICATE OF APPROPRIATENESS BOROUGH OF MANHATTAN 09-7508 - Block 619, lot 22-

226 West 10th Street - Greenwich Village Historic District A Greek Revival style rowhouse built in 1847-48. Application is to construct a rear yard addition and alter the rear facade.

CERTIFICATE OF APPROPRIATENESS

BOROUGH OF MANHATTAN 09-3179 - Block 828, lot 41-230 Fifth Avenue - Madison Square North Historic District A Beaux Arts style office building designed by Schwartz & Gross, and built in 1912-15. Application is to install two

CERTIFICATE OF APPROPRIATENESS

BOROUGH OF MANHATTAN 09-7587 - Block 1121, lot 25- $15~\mathrm{West}$ 68th Street - Upper West Side/Central Park West Historic District

A Beaux Arts style rowhouse designed by Buchman & Fox and built in 1909-10. Application is to modify a window opening to accommodate an at-grade entrance.

MODIFICATION OF USE AND BULK

BOROUGH OF MANHATTAN 09-3804 - Block 1121, lot 25-15 West 68th Street - Upper West Side/Central Park West Historic District

A Beaux Arts style rowhouse designed by Buchman & Fox and built in 1909-10. Application is to request that the Landmarks Preservation Commission issue a report to the City Planning Commission relating to an application for a Modification of Use pursuant to Section 74-711 of the Zoning Resolution.

CERTIFICATE OF APPROPRIATENESS

BOROUGH OF MANHATTAN 09-7925 - Block 1382, lot 15-21 East 67th Street - Upper East Side A residence originally built in 1879-80, and altered in the

neo-French Classic style by Philip Aehne in 1919. Application is to enlarge a window and replace doors.

CERTIFICATE OF APPROPRIATENESS

BOROUGH OF MANHATTAN 09-8132 - Block 1387, lot 14-19 East 72nd Street - Upper East Side Historic District A Modern/neo-Classical style apartment building designed by Rosario Candela and built in 1936-37. Application is to replace windows and a door, and install awnings and signage.

CERTIFICATE OF APPROPRIATENESS

BOROUGH OF MANHATTAN 07-7900 - Block 1906, lot 28-101 West 121st Street - Mount Morris Park Historic District A rowhouse designed by John Burne and built in 1890. Application is to alter the areaway and rear yard, construct a rooftop bulkhead, replace the entrance door, and legalize the removal of stained glass transoms without Landmarks Preservation Commission permits.

☞ m19-j2

NOTICE IS HEREBY GIVEN that pursuant to the provisions of Title 25, chapter 3 of the Administrative Code of the City of New York (Sections 25-307, 25-308, 25,309, 25-313, 25-318, 25-320) (formerly Chapter 8-A, Sections 207-6.0, 207-7.0, 207-12.0, 207-17.0, and 207-19.0), on Tuesday, May 19, 2009 at 9:30 A.M. in the morning of that day, a public hearing will be held in the Conference Room at 1 Centre Street, 9th Floor. Borough of Manhattan with respect to the following properties and then followed by a public meeting. Any person requiring reasonable accommodation in order to participate in the hearing or attend the meeting should call or write the Landmarks Commission no later than five (5) business days before the hearing or meeting.

CERTIFICATE OF APPROPRIATENESS

BOROUGH OF QUEENS 09-8066 - Block 8066, lot 60-237-17 38th Road - Douglaston Historic District A Contemporary Colonial Revival style house built 1961 and altered in 2008. Application is to legalize work completed in non-compliance with Certificate of Appropriateness 07-8128, and alterations to the front yard without Landmarks Preservation Commission permits.

CERTIFICATE OF APPROPRIATENESS

BOROUGH OF MANHATTAN 09-8164 - Block 175, lot 18-39 White Street - Tribeca East Historic District A Greek Revival style converted dwelling with Italianate style additions, built in 1831-32 and 1860-61. Application is to construct a rooftop addition. Zoned C6-2A.

CERTIFICATE OF APPROPRIATENESS

BOROUGH OF MANHATTAN 09-6531 - Block 145, lot 12-125-131 Chambers Street, aka 95-99 West Broadway; and 101-107 West Broadway, aka 113 Reade Street - Tribeca South Historic District

A Gothic Revival/Italianate style hotel building built in 1844-1845, with additions built in 1852-53, 1867-1868 and 1869, and altered in 1987-1989, and a two story building, constructed in 1967-1968. Application is to modify the entrance and construct a rooftop bulkhead on 125 Chambers Street, and to demolish 101 West Broadway and construct a six story building. Zoned C6-3A.

CERTIFICATE OF APPROPRIATENESS

BOROUGH OF MANHATTAN 09-6675 - Block 620, lot 71-234 West 4th Street - Greenwich Village Historic District An apartment house originally built in 1891 and altered in 1927. Application is to replace windows and to establish a master plan governing the future installation of throughwindow air conditioning units.

CERTIFICATE OF APPROPRIATENESS

BOROUGH OF MANHATTAN 09-8552 - Block 572 lot 62-37-39 West 8th Street - Greenwich Village Historic District A loft building remodeled to its present appearance in 1908, and a loft building built in 1910, with a later addition. Application is to enlarge window openings, install a door and infill, and install rooftop railings.

CERTIFICATE OF APPROPRIATENESS

BOROUGH OF MANHATTAN 09-8102 - Block 550, lot 1-1 Washington Square North - Greenwich Village Historic

A Greek Revival style rowhouse built in 1833. Application is to install a flagpole.

CERTIFICATE OF APPROPRIATENESS

BOROUGH OF MANHATTAN 09-5560 - Block 634, lot 53-763 Greenwich Street - Greenwich Village Historic District A Greek Revival style house built in 1838 and subsequently altered. Application is to install mechanical equipment and a railing at the roof, and to construct a rear yard addition and excavate at the rear yard. Zoned C1-6.

CERTIFICATE OF APPROPRIATENESS BOROUGH OF MANHATTAN 09-7077 - Block 738, lot 80-

56 9th Avenue - Gansevoort Market Historic District A Greek Revival style rowhouse with stores, built c. 1841-1842. Application is to install storefront infill.

CERTIFICATE OF APPROPRIATENESS BOROUGH OF MANHATTAN 09-7107 - Block 642, lot 1113 Jane Street - American Seamen's Friend Society Sailor's Home-Individual Landmark

A neo-Classical style building designed by William A. Boring and built in 1907-08. Application is to construct rooftop additions. Zoned C6-2.

CERTIFICATE OF APPROPRIATENESS

BOROUGH OF MANHATTAN 09-6816 - Block 699, lot 5-547 West 27th Street, aka 548 West 28th Street - West Chelsea Historic District

An American Round Arch style factory building designed by William Higginson and built in 1899-1900. Application is to install storefront infill and stretch banners.

BINDING REPORT

BOROUGH OF MANHATTAN 09-7692 - Block 719, lot 3-469 West 21st Street - Chelsea Historic District An Italianate style rowhouse built in 1853. Application is to

install lightposts, construct rear yard and rooftop additions, alter the rear facade, and install mechanical equipment on the roof. Zoned R7B.

CERTIFICATE OF APPROPRIATENESS

BOROUGH OF MANHATTAN 09-8128 - Block 822, lot 58-30-32 West 21st Street - Ladies' Mile Historic District A neo-Renaissance style store and loft building designed by Buchman & Fox and built in 1907, and a vacant lot. Application is to install a fence, HVAC equipment, paving, and planters.

BINDING REPORT

BOROUGH OF MANHATTAN 09-8603 - Block 922, lot 1-Stuyvesant Square Park - Stuyvesant Square Historic District

A public park originally designed circa 1840s and redesigned in 1946. Application is to install gates and remove paving.

CERTIFICATE OF APPROPRIATENESS

BOROUGH OF MANHATTAN 09-8585 - Block 1016, lot 51-236 West 45th Street - The Plymouth Theater-Interior Landmark, Individual Landmark

A theater designed by Herbert J. Krapp, and built in 1917-18. Application is to replace windows.

CERTIFICATE OF APPROPRIATENESS

BOROUGH OF MANHATTAN 09-8310 - Block 1305, lot 1-109 East 50th Street - St. Bartholomew's Church and Community House-Individual Landmark

A Byzantine style church designed by Bertram Goodhue and built in 1914-19. Application is to install new paving at the

CERTIFICATE OF APPROPRIATENESS

BOROUGH OF MANHATTAN 09-7948 - Block 1125, lot 24-13-25 West 72nd Street, aka 14-18 West 73rd Street - Upper West Side/Central Park West Historic District A modern style apartment building designed by Horace Ginsbern & Associates and built in 1961-63. Application is to

CERTIFICATE OF APPROPRIATENESS

replace windows.

BOROUGH OF MANHATTAN 09-7556 - Block 1200, lot 9, 10-43-45 West 86th Street - Upper West Side/Central Park West Historic District

Two Georgian Revival style rowhouses designed by John H. Duncan, and built in 1895-96. Application is to combine two buildings, construct rooftop and rear yard additions, and alter the facades. Zoned R10A.

CERTIFICATE OF APPROPRIATENESS

BOROUGH OF MANHATTAN 09-6808 - Block 1229, lot 35-452 Amsterdam Avenue - Upper West Side/Central Park West Historic District

A Romanesque Revival style flats building designed by Gilbert A. Schellenger and built in 1891. Application is to replace storefront infill.

CERTIFICATE OF APPROPRIATENESS

BOROUGH OF MANHATTAN 09-8545 - Block 1378, lot 22-713 Madison Avenue - Upper East Side Historic District A neo-Grec style rowhouse designed by Charles Baxter, built in 1877 and altered in 1915. Application is to install a new

CERTIFICATE OF APPROPRIATENESS

BOROUGH OF MANHATTAN 07-7900 - Block 1906, lot 28-101 West 121st Street - Mount Morris Park Historic District A rowhouse designed by John Burne and built in 1890. Application is to alter the areaway and rear yard, construct a rooftop bulkhead, replace the entrance door, and legalize the removal of stained glass transoms without Landmarks Preservation Commission permits.

CERTIFICATE OF APPROPRIATENESS

BOROUGH OF BROOKLYN 09-6415 - Block 154, lot 17-372 Fulton Street - Gage & Tollner Restaurant-Interior Landmark, Individual Landmark.

A late-Italianate style townhouse with restaurant built circa 1870. Application is to modify interior features.

CERTIFICATE OF APPROPRIATENESS

BOROUGH OF BROOKLYN 09-1475 - Block 2111, lot 11-321 Ashland Place - Brooklyn Academy of Music Historic District

A Classically inspired institutional building designed by Voorhees, Gmelin & Walker, and built in 1927. Application is to demolish a portion of the existing building, and construct an addition. Zoned C6-1.

CERTIFICATE OF APPROPRIATENESS

BOROUGH OF BROOKLYN 09-7535 - Block 291, lot 25-224 Clinton Street - Cobble Hill Historic District A transitional Greek Revival/Italianate style house built in 1847-48. Application is to alter the areaway.

BINDING REPORT

BOROUGH OF THE BRONX 09-7382 - Block 3222, lot 62-

2060 Sedgwick Avenue - Gould Memorial Library-Interior Landmark-Individual Landmark

A Roman Classical style library interior designed by Stanford White, and built in 1897-1899. Application is to install an interior fire egress door.

m6-19

YOUTH AND COMMUNITY **DEVELOPMENT**

■ PUBLIC HEARINGS

NOTICE IS HEREBY GIVEN that a Contract Public Hearing will be held on Wednesday, June 3, 2009, 156 William Street, 2nd Floor Auditorium, Borough of Manhattan, commencing at 2:00 P.M. on the following:

 ${\bf IN} {\bf \ THE \ MATTER}$ of the proposed contracts between the Department of Youth and Community Development and the Contractors listed below for the operation of a social service program designed to meet the needs of the immigrant population of New York City. The Contractor's PIN number and contract amount is indicated below. The term of the contract shall be from July 1, 2008 to June 30, 2009; with no option to renew.

Contractor/Address

1 Staten Island Employment Education Consortium 28 Bay Street, Staten Island, NY 10301

PIN# 26009776092G **Location** Staten Island

Amount \$105,000.00

2 Jewish Community Center of Staten Island, Inc. 1466 Manor Road, Staten Island, NY 10314

PIN# 26009776038G **Location** Staten Island **Amount** \$137,500.00

3 Legal Services for New York City $180\ {\rm Livingston}\ {\rm Street},$ Brooklyn, NY 11201

PIN# 26009776051G **Location** Citywide

Amount \$200,000

4 The Legal Aid Society 199 Water Street, New York, NY 10038

PIN# 26009776044G **Location** Citywide

Amount \$354, 176

The proposed contractors are being funded by City Council Discretionary Funds, pursuant to Section 1-02 (e) of the Procurement Policy Board Rules.

Drafts of the contract may be inspected at the Department of Youth and Community Development, Office of the ACCO, 156 William Street, 2nd Floor, New York, NY 10038 on business days between the hours of 9:00 A.M. and 5:00 P.M., from May 19, 2009 to June 3, 2009, excluding weekends and holidays.

Anyone who wishes to speak at this public hearing should request to do so in writing. The written request must be received by the Agency within 5 business days after publication of this notice. Written requests to speak should be sent to Mr. Vincent Pernetti, Deputy Agency Chief Contracting Officer, 156 William Street, 2nd Floor, New York, NY 10038, **vpernetti@dycd.nyc.gov.** If the Department of Youth and Community Development receives no written requests to speak within the prescribed time, the Department reserves the right not to conduct the public hearing.

☞ m19

PROPERTY DISPOSITION

CITYWIDE ADMINISTRATIVE SERVICES

DIVISION OF MUNICIPAL SUPPLY SERVICES

AUCTION

(718) 625-1313.

PUBLIC AUCTION SALE NUMBER 09001-X

NOTICE IS HEREBY GIVEN of a bi-weekly public auction of City fleet vehicles consisting of cars, vans, and light duty vehicles to be held on Wednesday, May 27, 2009 (Sale Number 09001-X). This auction is held every other Wednesday unless otherwise notified. Viewing is on auction day only from 8:30 A.M. until 9:00 A.M. This auction begins at 9:00 A.M.

LOCATION: 570 Kent Avenue, Brooklyn, NY (in the Brooklyn Navy Yard between Taylor and Clymer Streets).

A listing of vehicles to be offered for sale in the next auction can be viewed on our website, on the Friday prior to the sale date at: http://www.nyc.gov/auctions Terms and conditions of sale can also be viewed at this site.

For further information, please call (718) 417-2155 or

☞ m19-27

SALE BY SEALED BID

SALE OF: 1 LOT OF OFFICE SUPPLIES AND 2 LOTS OF COMPUER MONITORS, UNUSED AND

S.P.#: 09022

DUE: June 2, 2009

Use the following address unless otherwise specified in notice, to secure, examine or submit bid/proposal documents, vendor pre-qualification and other forms; specifications/ blueprints; other information; and for opening and reading of

bids at date and time specified above.

DCAS, Division of Municipal Supply Services, 18th Floor, Bid
Room, Municipal Building, New York, NY 10007. For sales proposal contact Gladys Genoves-McCauley (718) 417-2156 for information.

☞ m19-j2

SALE OF: 12 LOTS OF ROLL-OFF CONTAINERS, USED.

S.P.#: 09020

DUE: May 19, 2009

Use the following address unless otherwise specified in notice, to secure, examine or submit bid/proposal documents, vendor pre-qualification and other forms; specifications/ blueprints; other information; and for opening and reading of

bids at date and time specified above.

DCAS, Division of Municipal Supply Services, 18th Floor, Bid
Room, Municipal Building, New York, NY 10007. For sales
proposal contact Gladys Genoves-McCauley (718) 417-2156 for information.

SALE OF: 1 LOT OF 28,800 LBS. OF ONCE FIRED ASSORTED CALIBER CARTRIDGE CASES.

S.P.#: 09021

DUE: May 21, 2009

Use the following address unless otherwise specified in notice, to secure, examine or submit bid/proposal documents, vendor pre-qualification and other forms; specifications

blueprints; other information; and for opening and reading of bids at date and time specified above.

DCAS, Division of Municipal Supply Services, 18th Floor, Bid Room, Municipal Building, New York, NY 10007. For sales proposal contact Gladys Genoves-McCauley (718) 417-2156 for information for information.

m8-21

SALE OF: 50,000 LBS. OF UNCLEAN BRASS WATER METERS.

S.P.#: 09019

DUE: May 26, 2009

Use the following address unless otherwise specified in notice, to secure, examine or submit bid/proposal documents, vendor pre-qualification and other forms; specifications/ blueprints; other information; and for opening and reading of bids at date and time specified above.

DCAS, Division of Municipal Supply Services, 18th Floor, Bid Room, Municipal Building, New York, NY 10007. For sales proposal contact Gladys Genoves-McCauley (718) 417-2156 for information.

m12-26

SALE OF: BI-ANNUAL SCRAP METAL REMOVAL CONTRACT from DEP Remsen Avenue Brooklyn site from July 1, 2009 to June 30, 2011.

S.P.#: 09017

DUE: May 28, 2009

Use the following address unless otherwise specified in notice, to secure, examine or submit bid/proposal documents, vendor pre-qualification and other forms; specifications/ blueprints; other information; and for opening and reading of bids at date and time specified above.

DCAS, Division of Municipal Supply Services, 18th Floor, Bid Room, Municipal Building, New York, NY 10007. For sales proposal contact Gladys Genoves-McCauley (718) 417-2156 for information.

m14-28

HOUSING PRESERVATION & DEVELOPMENT

NOTICE

Pursuant to Section 1802(6)(j) of the NYC Charter, notice is hereby given that the Department of Housing Preservation and Development of the City of New York is proposing to sell the following Property(ies) to a designated sponsor for each project:

Address Block Lot **Price**

MANHATTAN: TENANT INTERIM LEASE PROGRAM

152 E. 116th Street

1643

\$1.00

The appraisal and proposed approval documents are

available for public examination at the Office of HPD, 100 Gold Street, Rm. 5M, New York, New York during its regular hours on weekdays from 9:00 A.M. to 5:00 P.M.

PLEASE TAKE NOTICE that a Real Property Acquisition & Disposition Public Hearing will be held on **Tuesday**, **June** 23, 2009, commencing at 10:00 A.M., before the Mayor's Office of City Legislative Affairs at 22 Reade Street, second floor conference room, Borough of Manhattan, at which time and place those wishing to be heard will be given the opportunity to testify on a proposed document determining that the Mayor approves the disposition pursuant to Section 1802(6)(j) of the Charter.

INDIVIDUALS REQUESTING SIGN LANGUAGE INTERPRETERS SHOULD CONTACT THE MAYOR'S OFFICE OF CONTRACT SERVICES, PUBLIC HEARINGS UNIT, 253 BROADWAY, ROOM 915, NEW YORK, N.Y. 10007, (212) 788-7490, NO LATER THAN SEVEN (7) BUSINESS DAYS PRIOR TO THE PUBLIC HEARING. TDD USERS SHOULD CALL VERIZON RELAY SERVICE.

POLICE

OWNERS ARE WANTED BY THE PROPERTY CLERK DIVISION OF THE NEW YORK CITY POLICE DEPARTMENT.

The following listed property is in the custody, of the **Property Clerk Division without claimants**

Recovered, lost, abandoned property, property obtained from prisoners, emotionally disturbed, intoxicated and deceased persons; and property obtained from persons incapable of caring for themselves

Motor vehicles, boats, bicycles, business machines, cameras, calculating machines, electrical and optical property, furniture, furs, handbags, hardware, jewelry, photographic equipment, radios, robes, sound systems, surgical and musical instruments, tools, wearing apparel, communications equipment, computers, and other miscellaneous articles.

INQUIRIES

Inquiries relating to such property should be made in the Borough concerned, at the following office of the Property Clerk.

FOR MOTOR VEHICLES

- (All Boroughs):

 * College Auto Pound, 129-01 31 Avenue,
- College Point, NY 11354, (718) 445-0100 Gowanus Auto Pound, 29th Street and 2nd Avenue, Brooklyn, NY 11212, (718) 832-3852
- Erie Basin Auto Pound, 700 Columbia Street, Brooklyn, NY 11231, (718) 246-2029

- FOR ALL OTHER PROPERTY

 * Manhattan 1 Police Plaza, New York, NY
 10038, (212) 374-4925.
- Brooklyn 84th Precinct, 301 Gold Street,

- Brooklyn 84th Precinct, 301 Gold Street, Brooklyn, NY 11201, (718) 875-6675. Bronx Property Clerk 215 East 161 Street, Bronx, NY 10451, (718) 590-2806. Queens Property Clerk 47-07 Pearson Place, Long Island City, NY 11101, (718) 433-2678. Staten Island Property Clerk 1 Edgewater Plaza, Staten Island, NY 10301, (718) 876-8484.

j1-d31

AUCTION

PUBLIC AUCTION SALE NUMBER 1158

NOTICE IS HEREBY GIVEN of a ONE (1) day public auction of unclaimed salvage vehicles, motorcyc automobiles, trucks, and vans. Inspection day is May 18, 2009 from 10:00 A.M. - 2:00 P.M.

Salvage vehicles, motorcycles, automobiles, trucks, and vans will be auctioned on May 19, 2009 at approximately 9:30

Auction will be held at the Erie Basin Auto Pound, 700 Columbia Street (in Redhook area of B'klyn., 2 blocks from

For information concerning the inspection and sale of these items, call the Property Clerk Division's Auction Unit information line (646) 610-4614.

m6-19

PROCUREMENT

"The City of New York is committed to achieving excellence in the design and construction of its capital program, and building on the tradition of innovation in architecture and engineering that has contributed to the City's prestige as a global destination. The contracting opportunities for construction/construction services and construction-related services that appear in the individual agency listings below reflect that committment to excellence.

OFFICE OF THE ACTUARY

negotiate a new contract.

Services (Other Than Human Services) ACTUARIAL VALUATION SOFTWARE SERVICES -

Negotiated Acquisition – Available only from a single source - PIN# 0082010002 – DUE 05-29-09 AT 9:00 A.M. – Currently the Office of the Actuary ("OA") is in the second twelvemonth extension of its contract with Buck Consultants, LLC for the provision actuarial valuation software and supporting services. This contract extension will expire on June 30, 2009. The OA proposes to extend its contract with Buck Consultants, LLC for one additional twelve-month period, from July 1, 2009 to June 30, 2010, to bridge a gap in services and to provide additional time to release a Request for

Proposals for actuarial consulting and related services and to

The second twelve-month extension is needed to assist the OA in providing technical advice and expertise to the New York City Retirement Systems (NYCRS"), to the City and State government authorities, to the unions and to other employers. The scope of services under the extended contract remains unchanged from the original contract.

The second twelve-month extension is through negotiated acquisition. The basis for using negotiated acquisition is to bridge a gap in services and to provide additional time to release a Request for Proposals and to negotiate a new contract. Due to the familiarity of the current vendor with NYCRS plus the consulting and valuation software needs of the OA, there is an imperative to retain the current vendor for an additional twelve-month period.

Use the following address unless otherwise specified in notice, to secure, examine or submit bid/proposal documents, vendor pre-qualification and other forms; specifications/ blueprints; other information; and for opening and reading of

bids at date and time specified above.

Office of the Actuary, Administration Division, 75 Park Place, 9th Floor, New York, NY 10007. Susan Flaschenberg (212) 442-5795, sflaschenberg@actuary.nyc.gov

m18-22

ACTUARIAL CONSULTING SERVICES – Negotiated Acquisition – Available only from a single source - PIN# 0082010001 – DUE 05-29-09 AT 9:00 A.M. – Currently PIN# 0082010001 – DUE 05-29-09 AT 9:00 A.M. – Currently the Office of the Actuary ("OA") is in the second twelvemonth extension of its contract with Buck Consultants, LLC for the provision actuarial consulting services. This contract extension will expire on June 30, 2009. The OA proposes to extend its contract with Buck Consultants, LLC for one additional twelve-month period, from July 1, 2009 to June 30, 2010, to bridge a gap in services and to provide additional time to release a Request for Proposals for actuarial consulting and related services and to negotiate a new contract.

The third twelve-month extension is needed to assist the OA in providing technical advice and expertise to the New York City Retirement Systems (NYCRS"), to the City and State government authorities, to the unions and to other employers. The scope of services under the extended contract remains unchanged from the original contract.

The third twelve-month extension is through negotiated acquisition. The basis for using negotiated acquisition is to bridge a gap in services and to provide additional time to release a Request for Proposals and to negotiate a new contract. Due to the familiarity of the current vendor with NYCRS and the other consulting needs of the OA, including the continued implementation of Government Accounting Standards Board Statements No. 43 and No. 45 for the accounting and financial reporting of Other Postemployment Reposition there is an impropriate to retain the current worder. Benefits, there is an imperative to retain the current vendor for an additional twelve-month period.

Use the following address unless otherwise specified in notice, to secure, examine or submit bid/proposal documents, vendor pre-qualification and other forms; specifications/ blueprints; other information; and for opening and reading of bids at date and time specified above.

Office of the Actuary, Administration Division, 75 Park Place, 9th Floor, New York, NY 10007. Susan Flaschenberg (212) 442-5795, sflaschenberg@actuary.nyc.gov

m18-22

CITYWIDE ADMINISTRATIVE **SERVICES**

DIVISION OF MUNICIPAL SUPPLY SERVICES

■ SOLICITATIONS

Goods

EGGS, SHELL, FRESH RE-AD - Competitive Sealed Bids – PIN# 8570901092 – DUE 05-22-09 AT 10:00 A.M.

Use the following address unless otherwise specified in notice, to secure, examine or submit bid/proposal documents, vendor pre-qualification and other forms; specifications/ blueprints; other information; and for opening and reading of bids at date and time specified above.

Department of Citywide Administrative Services Office of Vendor Relations, 1 Centre Street, Room 1800 New York, NY 10007. Jeanette Megna (212) 669-8610.

■ AWARDS

Goods

HP ENTERPRISE SYSTEMS - DOI - IntergovernmentalPurchase – PIN# 8570901133 – AMT: \$289,108.06 – TO: Hewlett Packard Co., 3000 Hanover St., Palo Alto, CA 94304. NYS Contract #PT64150.

■ XEROX PRINTERS - NYPD - Intergovernmental Purchase - PIN# 8570901138 - AMT: \$201,721.50 - TO: 4U Services D/B/A Stellar Services, 57 W. 38th St., New York, NY 10018. NYS Contract #PT59176.

◆ CISCO NETWORKING EQUIPMENT - NYPD -Intergovernmental Purchase – PIN# 8570901141 – AMT: \$168,731.64 – TO: MTM Technologies Inc., 45 Broadway, 4th Fl., New York, NY 10006. NYS Contract #PT59009 and PS59010.

Suppliers wishing to be considered for a contract with the Office of General Services of New York State are advised to contact the Procurement Services Group, Corning Tower Room 3711, Empire State Plaza, Albany, NY 12242 or by phone: 518-474-6717.

IBM EQUIPMENT SOFTWARE - NYPD -

Intergovernmental Purchase - PIN# 8570901139 -AMT: \$4,800,000.00 - TO: IBM Corp., 590 Madison Avenue, 16th Fl., Drop 6518, New York, NY 10022. GSA Contract #GS-35F-4984H.

Suppliers wishing to be considered for a contract with the General Services Administration of the Federal Government are advised to contact the Small Business Utilization Center, Jacob K. Javits Federal Building, 26 Federal Plaza, Room 18-130, New York, NY 10278 or by phone:

FISH FOR D.O.C. – Competitive Sealed Bids – PIN# 857900925 – AMT: \$14,850.00 – TO: Tony's Fish and Seafood Corp., A-1 Hunts Point Co-op Market, Bronx, NY

• PAPER, DUAL PURPOSE, RECYCLED ONLY (RE-AD) — Competitive Sealed Bids — PIN# 857900124 — AMT: \$36,598,036.00 — TO: Graphic Paper New York Inc., 31 Windsor Place, P.O. Box 9024, Central Islip, NY 11722.

FLUOROSILICIC ACID - Competitive Sealed Bids -PIN# 857900705 - AMT: \$12,160,000.00 - TO: Lucier Chemical Industries LTD, DBA LCI, LTD, P.O. Box 49000, Jacksonville Beach, Fl. 32240.

☞ m19

■ VENDOR LISTS

ACCEPTABLE BRAND LIST – In accordance with PPB Rules, Section 2-05(c)(3), the following is a list of all food items for which an Acceptable Brands List has been established.

- Mix, Biscuit AB-14-1:92
- Mix, Bran Muffin AB-14-2:91 Mix, Corn Muffin AB-14-5:91 Mix, Pie Crust AB-14-9:91 $\frac{3}{4}$.
- Mixes, Cake AB-14-11:92A Mix, Egg Nog AB-14-19:93 Canned Beef Stew AB-14-25:97
- Canned Ham Shanks AB-14-28:91 Canned Corned Beef Hash AB-14-26:94 Canned Boned Chicken AB-14-27:91

- 11. Canned Corned Beef AB-14-30:91 12. Canned Ham, Cured AB-14-29:91 13. Complete Horse Feed Pellets AB-15-1:92
- 14. Canned Soups AB-14-10:92D 15. Infant Formula, Ready to Feed AB-16-1:93 16. Spices AB-14-12:95
- 17. Soy Sauce AB-14-03:94 18. Worcestershire Sauce - AB-14-04:94

Application for inclusion on the above enumerated Acceptable Brand Lists for foods shall be made in writing and addressed to: Purchase Director, Food Unit, Department of Citywide Administrative Services, Division of Municipal Supply Services, 1 Centre Street, 18th Floor, New York, NY 10007. (212) 669-4207.

j4-jy17

EQUIPMENT FOR DEPARTMENT OF SANITATION -

In accordance with PPB Rules, Section 2.05(c)(3), an acceptable brands list will be established for the following equipment for the Department of Sanitation:

- A. Collection Truck Bodies B. Collection Truck Cab Chassis
- C. Major Component Parts (Engine, Transmission, etc.)

Applications for consideration of equipment products for inclusion on the acceptable brands list are available from: Vendor Relations, Department of Citywide Administrative Services, Division of Municipal Supply Services, 1 Centre Street, 18th Floor, New York, NY 10007. (212) 669-8610.

OPEN SPACE FURNITURE SYSTEMS - CITYWIDE - In accordance with PPB Rules, Section 2.05(c)(3), an Acceptable Brands List, #AB-17W-1:99, has been established for open space furniture systems.

Application for consideration of product for inclusion on this acceptable brands list shall be made in writing and addressed to: Vendor Relations, Department of Citywide Administrative Services, Division of Municipal Supply Services, 1 Centre Street, 18th Floor, New York, NY 10007, (212) 669-8610.

j4-jy17

DESIGN & CONSTRUCTION

CONTRACT SECTION

AWARDS

 $Construction \ / \ Construction \ Services$

RECONSTRUCTION OF BUS PADS AT DESIGNATED LOCATIONS, THE BRONX, STATEN ISLAND AND QUEENS – Competitive Sealed Bids – PIN# 8502008HW0067C – AMT: \$974,069.56 – TO: P and T II Contracting Corporation, 2417 Jericho Turnpike, Suite 315, Garden City, NY 11040. PROJECT ID: HWBUSPAD4.

☞ m19

INSTALLATION OF COMPLEX PEDESTRIAN RAMPS, BROOKLYN – Competitive Sealed Bids – PIN# 8502009HW0007C – AMT: \$4,132,452.00 – TO: ADC Construction LLC, 58-08 48th Street, Maspeth, NY 11378. PROJECT ID: HWP2009K.

● INSTALLATION OF SIDEWALKS, ADJACENT CURBS AND PEDESTRIAN RAMPS, THE BRONX Competitive Sealed Bids – PIN# 8502009HW0009C – AMT: \$2,548,890.00 – TO: Heavy Construction Co. Inc., 138-13 Springfield Boulevard, Springfield Gardens, NY 11413. PROJECT ID: HWS2009X.

ECONOMIC DEVELOPMENT CORPORATION

CONTRACTS

Goods & Services

EXCURSION BOAT OPERATOR, WEST HARLEM PIERS PARK RFP - Request for Proposals PIN# 28840001 - DUE 06-26-09 AT 4:00 P.M. - The City of New York (the "City"), acting through the New York City Department of Small Business Services ("DSBS"), is requesting proposals for a concession for excursion boat operations at a newly built pier (the "Excursion Pier") located within West Harlem Piers Park ("WHPP"), a waterfront park that opened to the public in the Fall 2008. WHPP is on the West Side of Manhattan, along the Hudson River, between St. Clair Pl./W. 125th St. and W. 135th St. Interested excursion boat operators should propose financially feasible proposals that achieve the following objectives for the

- Attract a diverse group of users, including tourists and local residents
- Activate and enliven WHPP, both during the day and in
- Integrate excursion boat operations into the surrounding community while serving a local and regional audience.

The concessionaire, at its sole cost and expense, shall be responsible for the operation of excursion boat services at the Excursion Pier for the use and enjoyment of the general public. The scope of such operations shall be in accordance with an operational plan that describes and identifies: the services (including ancillary services) to be provided by the concessionaire, the integration of the proposed services with any other services currently provided by the proposer either on its own or in conjunction with other boat operators, daily

docking schedules and plans for docking non-operating vessels, hours of operation, operating routes and schedules, and other aspects further described in the Request For

The selected concessionaire will enter into concession agreement with the City for a term of three (3) years. The concession agreement shall be administered by the New York City Economic Development Corporation ("NYCEDC") who shall act as the City's representative for all purposes with respect to this RFP and the concession agreement.

The concessionaire shall be selected on the basis of factors stated in the RFP, which include: the proposed concession fee, proposed operations, the proposer's relevant experience and the proposer's plans for ongoing interaction with WHPP and the neighboring West Harlem community.

Companies who have been certified with DSBS as Minority and Women Owned Business Enterprises ("M/WBE") are strongly encouraged to apply. To find out more about M/WBE certification, please call 311 or go to www.nyc.gov/getcertified.

Detailed submission guidelines and requirements are outlined in the RFP, available as of Monday, May 18th, 2009. The RFP includes additional information on WHPP, Excursion Pier specifications, and area demographics, and is available for in-person pick up between 9:30 A.M. and 4:30 P.M., Monday through Friday, from the offices of NYCEDC (110 William Street, between Fulton Street and John Street, 6th floor). To download a copy of the solicitation documents please visit www.nycedc.com/RFP.

A file containing further background information on the Excursion Pier is also available for viewing or pick-up in compact disk or hard copy format at NYCEDC's offices, as of Monday, May 18th, Monday through Friday, 9:30 A.M. to 4:30 P.M.

Proposers interested in viewing or picking up the File at NYCEDC's offices should e-mail or phone the Project Manager two (2) days in advance of the viewing or pick-up date. Proposers should specify whether or not a CD or hard copy of the File is required. The person viewing or picking up the File at NYCEDC's offices should bring appropriate identification.

PROPOSALS IN RESPONSE TO THIS RFP ARE DUE NO LATER THAN 4:00 P.M., except as provided for in section 1-13(j)(2)(I) of the Concession Rules on Friday, June 26th, 2009. Proposers shall submit six (6) sets of the proposal (including six sets of all required attachments) to: NYCEDC, 110 William Street, 6th Floor, New York, NY 10038, Attention: Maryann Catalano, Senior Vice President,

PRE-PROPOSAL MEETING AND SITE TOUR There will be a pre-proposal meeting and site tour at the Excursion Pier (entrance located at the Hudson River terminus of W. 125th St., just west of the Henry Hudson Parkway, in Manhattan, New York, NY 10027) that will be held at 9:00 A.M. on Wednesday, May 27th, 2009. The preproposal meeting and site tour will start at the Excursion Pier. Although the pre-proposal meeting and site tour is not mandatory, it is recommended, and if you are considering responding to this RFP, you should make every attempt to

Respondents may submit questions and/or requests for clarifications to NYCEDC no later than 4:00 P.M. on Friday, June 5th, 2009. Questions regarding the subject matter of this RFP may be asked at the pre-proposal meeting or must be submitted in writing to the Project Manager, Alejandro Baquero, either at the following NYCEDC mailing address: NYCEDC, 110 William Street, 6th Floor, New York, NY, 10038 or via e-mail: westharlempiersrfp@nycedc.com. For all questions that do not pertain to the subject matter of this RFP please contact NYCEDC's Contracts Hotline at (212) 312-3969.

Answers to all questions/requests for clarifications will be available for in-person pick up from the offices of NYCEDC and will be posted, to NYCEDC's website at www.nycedc.com/RFP by Friday, June 12th, 2009. Any proposer may request a printed copy by sending a written request to the Project Manager at the above address.

Use the following address unless otherwise specified in notice, to secure, examine or submit bid/proposal documents, vendor pre-qualification and other forms; specifications/ blueprints; other information; and for opening and reading of bids at date and time specified above.

Economic Development Corp., 110 William Street, 6th Floor New York, NY 10038. Maryann Catalano (212) 312-3969 we sthar lempiers rfp@nycedc.com

m18-j1

☞ m19

EDUCATION

DIVISION OF CONTRACTS AND PURCHASING

SOLICITATIONS

Goods

COREL SOFTWARE - Competitive Sealed Bids -PIN# Z1099040 - DUE 06-01-09 AT 5:00 P.M. - Bid opening: Tuesday, June 2nd, 2009 at 11:00 A.M.

• FILEMAKER SOFTWARE - Competitive Sealed Bids -PIN# Z1100040 - DUE 06-02-09 AT 5:00 P.M. - Bid opening: Wednesday, June 3rd, 2009 at 11:00 A.M.

• TEXTHELP SOFTWARE - Competitive Sealed Bids -PIN# Z1101040 - DUE 06-02-09 AT 5:00 P.M. - Bid opening: Wednesday, June 3rd, 2009 at 11:00 A.M.

If you cannot download these OMAs, please send an e-mail to VendorHotline@schools.nyc.gov with the OMA number and title in the subject. For all questions related to this OMA, please send an e-mail to DPontrelli@schools.nyc.gov with the OMA's number and title in the subject line of your e-mail.

Use the following address unless otherwise specified in notice, to secure, examine or submit bid/proposal documents, vendor pre-qualification and other forms; specifications/ blueprints; other information; and for opening and reading of bids at date and time specified above.

Department of Education, 65 Court Street, Room 1201 Brooklyn, NY 11201. Vendor Hotline (718) 935-2300 vendor hot line@schools.nyc.gov

EMPLOYEES' RETIREMENT SYSTEM

■ AWARDS

Goods & Services

BUSINESS CONTINUITY SERVICES - Renewal -PIN# 00905132009 – AMT: \$131,837.00 – TO: IBM, P.O. Box 643600 Pittsburgh, PA 15264-3600.

FIRE

■ SOLICITATIONS

contracts @fdny.nyc.gov

Services (Other Than Human Services)

MAINTENANCE, CONFIGURATION, RELOCATION AND MODIFICATION OF TELECOMMUNICATIONS AND EQUIPMENT – Competitive Sealed Bids – PIN# 057090000634 – DUE 06-16-09 AT 4:00 P.M. – This contract is subject to the prevailing wage provisions of Labor Law 220 and Labor Law 230. Vendor Source ID#: 60031.

Use the following address unless otherwise specified in notice, to secure, examine or submit bid/proposal documents, vendor pre-qualification and other forms; specifications/ blueprints; other information; and for opening and reading of bids at date and time specified above.

Fire Department, 9 MetroTech Center, 5th Floor, Brooklyn NY 11201. Kristina LeGrand (718) 999-1233

☞ m19

HEALTH AND HOSPITALS CORPORATION

The New York City Health and Hospitals Corporation rise New York City Heatif and Hospitals Corporation is regularly soliciting bids for supplies and equipment at its Central Purchasing Offices, 346 Broadway, New York City, Room 516, for its Hospitals and Diagnostic and Treatment Centers. All interested parties are welcome to review the bids that are posted in Room 516 weekdays between 9:00 a.m. and 4:30 p.m. For information regarding bids and the bidding process. information regarding bids and the bidding process, please call (212) 442-3863.

j1-d31

■ SOLICITATIONS

Goods

GENZYME REAGENTS - Sole Source - Available only from a single source - PIN# 231-09-131 - DUE 05-22-09 AT 10:00 A.M. - The North Brooklyn Health Network ("NBHN") intends to enter into a sole source contract for Genzyme Reagents with Genzyme Diagnostics, 115 Summit Drive, Exton, PA 19341.

Any other supplier who is capable of providing this service/product for the NBHN may express their interest in doing so by writing to Abraham Caban, Procurement Analyst, 100 North Portland Avenue, Room C-32, Brooklyn, NY 11205 or abraham.caban@nychhc.org.

IP CAMERA LICENSE - Competitive Sealed Bids -PIN# RB09-345396 - DUE 05-28-09 AT 3:00 P.M. - Also to provide IP Camera Support Contract for 1-year. Please contact rup.bhowmick@nychhc.org for bid package

All forms and certifications must be completed where applicable. Failure to comply may determine bid to be nonresponsive.

Use the following address unless otherwise specified in notice, to secure, examine or submit bid/proposal documents, vendor pre-qualification and other forms: specifications/ blueprints; other information; and for opening and reading of bids at date and time specified above.

Kings County Hospital Center, 451 Clarkson Avenue, Brooklyn, NY 11203. Rup Bhowmick (718) 245-2122, rup.bhowmick@nychhc.org Support Office Building, 591 Kingston Avenue, Room 251

Brooklyn, NY 11203.

Goods & Services

FURNISH AND INSTALL SEAMLESS FLOORING SYSTEM - Competitive Sealed Bids - PIN# GD09-345358 - DUE 06-02-09 AT 3:00 P.M. - Approximately 966 square feet of General Polymers Ceram #100 seamless flooring system in Tub Rooms and Shower Rooms. For further technical information contact Chris Werner at (718) 245-7301. Please e-mail gracita.dedios@nychhc.org to request a copy of bid

A mandatory site visit is scheduled for 5/26/09 at 10:00 A.M. Please call Chris Werner upon arrival at DSSM, tel: (718)245-7301. All forms and certifications must be completed where applicable. Failure to comply may determine bid to be

Use the following address unless otherwise specified in notice, to secure, examine or submit bid/proposal documents, vendor pre-qualification and other forms; specifications/ blueprints; other information; and for opening and reading of bids at date and time specified above.

SSM Nursing and Rehab., 594 Albany Avenue, Brooklyn, NY 11203. Gracita DeDios (718) 245-2123,

gracita.dedios@nychhc.org Support Office Building, 591 Kingston Avenue, Room 251, Brooklyn, NY 11203.

MAMMO VIEW BOXES – Competitive Sealed Bids – PIN# 22209131 – DUE 06-02-09 AT 3:00 P.M.

Use the following address unless otherwise specified in notice, to secure, examine or submit bid/proposal documents, vendor pre-qualification and other forms; specifications/ blueprints; other information; and for opening and reading of bids at date and time specified above. Lincoln Hospital Center, 234 East 149th Street, Room 2A2 Bronx, NY 10451. Daisy Aquino (718) 579-6371.

FLANGED ROLAIRTROL AIR SEPARATOR

Competitive Sealed Bids – PIN# 22209130 – DUE 06-02-09 AT 4:00 P.M.

Use the following address unless otherwise specified in notice, to secure, examine or submit bid/proposal documents, vendor pre-qualification and other forms; specifications/ blueprints; other information; and for opening and reading of bids at date and time specified above.

Lincoln Hospital Center, 234 East 149th Street, Room 2A2 Bronx, NY 10451. Edwin Iyasere (718) 579-5106.

☞ m19

HEALTH AND MENTAL HYGIENE

■ INTENT TO AWARD

 $Services\ (Other\ Than\ Human\ Services)$

PHONE SERVICES - Negotiated Acquisition -PIN# 09HS103801R0X00 - DUE 06-05-09 AT 4:00 P.M. -The Department is intending to award a contract to CIT Communication Finance Corporation, for Telephone leasing and maintenance services. Term of the contract is July 1, 2008 to December 31, 2008. Any vendor that believes it can also provide these services is invited to indicate an expression of interest by letter which must be received no later than 6/5/09. Expression of interest should be sent to the address below, attn: Sheila Benjamin.

Use the following address unless otherwise specified in notice, to secure, examine or submit bid/proposal documents, vendor pre-qualification and other forms; specifications/ blueprints; other information; and for opening and reading of bids at date and time specified above.

Health and Mental Hygiene, 125 Worth Street, Room 1003 New York, NY 10013. Sheila Benjamin (212) 788-5067 sbenjamin@health.nyc.gov

AGENCY CHIEF CONTRACTING OFFICER

AWARDS

Services (Other Than Human Services)

CANCER INITIATIVE - BP/City Council Discretionary -PIN# 09CR053101R0X00 - AMT: \$1,931,396.79 -TO: American Cancer Society, Inc., 19 West 56th Street, New York, NY 10019.

• BLUEPRINT TO MAKE NYC AN AGE FRIENDLY CITY - BP/City Council Discretionary -

PIN# 09CO069201R0X00 - AMT: \$100,000.00 - TO: The New York Academy of Medicine, 1216 Fifth Avenue, Room 457, New York, NY 10029.

• GERIATRIC MENTAL HEALTH INITIATIVE BP/City Council Discretionary – PIN# 09AZ064201R0X00 – AMT: \$100,000.00 - TO: Jewish Board of Family and Children's Services, Inc., 120 West 57th Street, 7th Floor, New York, NY 10019.

• SERVICES TO PEOPLE WITH PSYCHIATRIC ILLNESS OR DEVELOPMENTAL DISABILITIES BP/City Council Discretionary - PIN# 09CO070901R0X00 -AMT: \$225,000.00 – TO: Ohel Children's Home and Family

Services, Inc., 4510 Sixteenth Avenue, Brooklyn, NY 11204. ● LOCAL INITIATIVE - BP/City Council Discretionary -PIN# 09CO068401R0X00 - AMT: \$250,000.00 - TO: Callen-Lorde Community Health Center, 356 West 18th Street, New York, NY 10011.

☞ m19

HOMELESS SERVICES

■ INTENT TO AWARD

Human/Client Service

DHS CLIENT SERVICES - Negotiated Acquisition -PIN# 071-09S-03-1379 – DUE 05-20-09 AT 2:00 P.M. – The Department of Homeless Services intents on entering into negotiations with the seven current providers to continue to operate anti-eviction legal services program for at risk families with children involved in a legal proceeding that could result in eviction or homelessness

- 1) CAMBA Legal Services, Inc., 885 Flatbush Ave., 2nd floor, Brooklyn, N.Y. 11226
- 2) Eviction Intervention Services, 150 East 62nd Street, New York, New York 10021
- 3) Legal Services for New York City, 350 Broadway, New York, N.Y. 10013
- 4) Neighborhood Assoc. Intercultural Affairs, 1075 Grand Concourse, Bronx, N.Y. 10452
- 5) Northern Manhattan Improvements Corporation, 76 Wadsworth Ave., New York, N.Y. 10033
- 6) Ridgewood Bushwick Senior Citizens Council, 555 Bushwick Avenue, Brooklyn, N.Y. 11206
- 7) The Legal Aid Society, 199 Water Street, New York, N.Y.

These contracts will be conducted via the Negotiated Acquisition Extension, pursuant to Section 3-04 (B)(2)(iii) of the Procurement policy Board Rules.

The term of these extensions will be for from July 1, 2009 to June 30, 2010 in order to allow DHS additional time to issue a Request for Proposal in FY 2010.

Qualified vendors that are interested in providing ant-eviction legal services to homeless families in the future may contact: Kayona Wall, Sr. Contract Officer, Department of Homeless Services, 33 Beaver St., 13th Floor NY, NY 10004 or e-mail kwall@dhs.nyc.gov

Compelling need to extend for a year.

Use the following address unless otherwise specified in notice, to secure, examine or submit bid/proposal documents, vendor pre-qualification and other forms; specifications/ blueprints; other information; and for opening and reading of bids at date and time specified above. $Department\ of\ Homeless\ Services,\ 33\ Beaver\ Street$

New York, NY 10004. Kayona Wall (212) 361-8439, kwall@dhs.nyc.gov

☞ m19

OFFICE OF CONTRACTS AND PROCUREMENT

SOLICITATIONS

Human/Client Service

TRANSITIONAL RESIDENCES FOR HOMELESS/ DROP-IN CENTERS - Competitive Sealed Proposals -Judgment required in evaluating proposals -PIN# 071-00S-003-262Z – DUE 06-25-10 AT 10:00 A.M. -The Department of Homeless Services is soliciting proposals from organizations interested in developing and operating transitional residences for homeless adults and families including the Neighborhood Based Cluster Residence and drop-in centers for adults. This is an open-ended solicitation; there is no due date for submission.

Use the following address unless otherwise specified in notice, to secure, examine or submit bid/proposal documents, vendor pre-qualification and other forms; specifications/ blueprints; other information; and for opening and reading of bids at date and time specified above. Department of Homeless Services, 33 Beaver Street 13th Floor, New York, NY 10004. Marta Zmoira (212) 361-0888, mzmoira@dhs.nyc.gov

j12-24

HOUSING AUTHORITY

■ SOLICITATIONS

 $Construction \, / \, Construction \, \, Services$

INSTALLATION OF SIDEWALK SHEDS AT VARIOUS LOCATIONS, MANHATTAN – Competitive Sealed Bids – PIN# BW9004521 – DUE 05-27-09 AT 10:00 A.M. – Bid documents are available Monday through Friday, 9:00~A.M. to 4:00~P.M., for a \$25.00 fee in the form of a money order or certified check made payable to NYCHA.

Use the following address unless otherwise specified in notice, to secure, examine or submit bid/proposal documents, vendor pre-qualification and other forms; specifications/ blueprints; other information; and for opening and reading of bids at date and time specified above. Housing Authority, 90 Church Street, 11th Floor, New York, NY 10007. Gloria Guillo, MPA, CPPO, (212) 306-3121 gloria.guillo@nycha.nyc.gov

m13-19

REQUIREMENTS CONTRACT FOR INSTALLATION OF SIDEWALK SHEDS AT VARIOUS LOCATIONS, BROOKLYN/STATEN ISLAND - Competitive Sealed Bids – PIN# BW9005549 – DUE 06-03-09 AT 10:00 A.M. – Bid documents are available Monday through Friday, 9:00 A.M. to 4:00 P.M., for a \$25.00 fee in the form of a money order or certified check made payable to NYCHA.

Use the following address unless otherwise specified in notice, to secure, examine or submit bid/proposal documents, vendor pre-qualification and other forms; specifications/blueprints; other information; and for opening and reading of bids at date and time specified above. Housing Authority, 90 Church Street, 11th Floor New York, NY 10007. Gloria Guillo, MPA, CPPO (212) 306-3121, gloria.guillo@nycha.nyc.gov

☞ m19-26

SENIOR CENTER RENOVATION AT KING TOWERS -Competitive Sealed Bids – PIN# GR6014902 – DUE 05-29-09 AT 10:00 A.M. – Bid documents are available Monday through Friday, 9:00 A.M. to 4:00 P.M., for a \$25.00 fee in the form of a money order or certified check made payable to

Use the following address unless otherwise specified in notice, to secure, examine or submit bid/proposal documents, vendor pre-qualification and other forms; specifications/ blueprints; other information; and for opening and reading of bids at date and time specified above.

Housing Authority, 90 Church Street, 11th Floor New York, NY 10007. Gloria Guillo, MPA, CPPO (718) 306-3121, gloria.guillo@nycha.nyc.gov

m14-20

BID EXTENSION: LOCAL LAW 11 BRICK REPAIR AT VARIOUS LOCATIONS (MANHATTAN) – Competitive Sealed Bids – PIN# BW9004497 – DUE 06-04-09 AT 10:00 A.M. – BID EXTENSION: Bid documents are available Monday through Friday, 9:00 A.M. to 4:00 P.M., for a \$25.00 fee in the form of a money order or certified check made payable to NYCHA.

Use the following address unless otherwise specified in notice, to secure, examine or submit bid/proposal documents, vendor pre-qualification and other forms; specifications/ blueprints; other information; and for opening and reading of bids at date and time specified above.

Housing Authority, 90 Church Street, 11th Floor
New York, NY 10007. Gloria Guillo, MPA, CPPO (212) 306-3121, gloria.guillo@nycha.nyc.gov

m14-20

PURCHASING DIVISION

■ SOLICITATIONS

Goods

 ${\bf LUBRICANTS}$ – Competitive Sealed Bids – RFQ #6748 HS – DUE 06-09-09 AT 10:30 A.M.

Use the following address unless otherwise specified in otice, to secure, examine or submit bid/proposal documents, vendor pre-qualification and other forms; specifications/ blueprints; other information; and for opening and reading of bids at date and time specified above.

Housing Authority, 23-02 49th Avenue, 5th Floor SCOD Long Island City, NY 11101. Bid documents available via internet ONLY:

http://www.nyc.gov/html/nycha/html/business/goods_materials.

shtml Harvey Shenkman (718) 707-5466.

HOUSING PRESERVATION & **DEVELOPMENT**

AWARDS

Human/Client Service

ANTI-ILLEGAL EVICTION AND SRO LEGAL **SERVICES** – BP/City Council Discretionary – PIN# 806099070092 – AMT: \$125,409.00 – TO: Northern Manhattan Improvement Corporation, 76 Wadsworth Avenue, New York, NY 10033.

POLICE

EQUIPMENT SECTION

■ SOLICITATIONS

Goods

UNIFORM HATS - Competitive Sealed Bids -PIN# 05609ES00008 - DUE 06-10-09 AT 11:00 A.M. - All potential vendors who wish to bid are required to enclose a certified check for \$1,000.00 made payable to the Police Commissioner, City of New York. Failure to submit a certified check will result in rejection of bid

 $\it Use the following address unless otherwise specified in$ notice, to secure, examine or submit bid/proposal documents, vendor pre-qualification and other forms: specifications/ blueprints; other information; and for opening and reading of bids at date and time specified above. Police Department, One Police Plaza, Room 110B, New York, NY 10038. Sgt. G. Molloy (646) 610-5940.

NYPD Contract Administration Unit, 51 Chambers Street,

Room 310, New York, NY 10007.

☞ m19

SCHOOL CONSTRUCTION AUTHORITY

CONTRACT ADMINISTRATION

■ SOLICITATIONS

 $Construction \, / \, Construction \, \, Services$

AUDITORIUM / AIR CONDITIONING UPGRADE -AUDITORIUM / AIR CONDITIONING UPGRADE – Competitive Sealed Bids – PIN# SCA09-08779D-2 – DUE 06-02-09 AT 10:30 A.M. – Project Range: \$1,150,000.00 to \$1,220,000.00. NYC School Construction Authority, Plans Room Window, Room #1046, 30-30 Thomson Avenue, 1st Floor, Long Island City, New York 11101. Non-refundable bid document charge: \$100.00, certified check or money order only. Make payable to the New York City School Construction Authority. Bidders must be pre-qualified by the SCA

Use the following address unless otherwise specified in notice, to secure, examine or submit bid/proposal documents, vendor pre-qualification and other forms; specifications/ blueprints; other information; and for opening and reading of

bids at date and time specified above. School Construction Authority, 30-30 Thomson Avenue Long Island City, NY 11101. Stacia Edwards (718) 752-5849 sedwards@nycsca.org

ACCESSIBILITY - Competitive Sealed Bids - PIN# SCA09-ACCESSIBLIT — Competitive Seated Bids — FIN# SCA09-12566D-1 — DUE 06-01-09 AT 3:00 P.M. — IS 275:

Metropolitan Diploma Plus HS (Brooklyn). Project Range: \$2,570,000.00 to \$2,705,000.00. Non-refundable bid document charge: \$100.00, certified check or money order only. Make payable to the New York City School Construction Authority. Bidders must be pre-qualified by the SCA.

 $Use \ the \ following \ address \ unless \ otherwise \ specified \ in$ notice, to secure, examine or submit bid/proposal documents, vendor pre-qualification and other forms; specifications/ blueprints; other information; and for opening and reading of bids at date and time specified above.

School Construction Authority, 30-30 Thomson Avenue
Long Island City, NY 11101. Stephanie Lyle (718) 752-5854

slyle@nycsca.org m15-21

INT. SPACES/CAFE/PAVED AREAS/ELEC SYS/EXT. MAS – Competitive Sealed Bids – PIN# SCA09-12274D-1 – DUE 06-03-09 AT 11:00 A.M. – Park West HS (Manhattan). Project Range; \$3,230,000.00 to \$3,400,000.00. Nonrefundable bid documents charge: \$100.00, certified check or money order only. Make checks payable to the New York City School Construction Authority. Bidders must be pre-qualified

Use the following address unless otherwise specified in notice, to secure, examine or submit bid/proposal documents, vendor pre-qualification and other forms; specifications/ blueprints; other information; and for opening and reading of

bids at date and time specified above. School Construction Authority, 30-30 Thomson Avenue Long Island City, NY 11101. Rookmin Singh (718) 752-5843

NEW SCHOOL - Competitive Sealed Bids -PIN# SCA09-00091B-1 - DUE 06-10-09 AT 3:00 P.M. -P.S. 133 (Brooklyn). Project Range: \$73,630,000.00 to \$77.502,000.00. Non-refundable bid document charge: \$100.00, certified check or money order only. Make payable to the New York City School Construction Authority. Bidders must be pre-qualified by the SCA.

Limited List: Bids will only be accepted from the following Construction Managers/Prime General Contractors (See Attached List)

Arnell Construction Corp., Bovis Lend Lease LMB Inc., Leon D. DeMatteis Construction, Plaza Construction Corp., Petracca and Sons Inc., Skanska Mechanical and Structural, Turner Construction Co.

Use the following address unless otherwise specified in notice, to secure, examine or submit bid/proposal documents, vendor pre-qualification and other forms; specifications/ blueprints; other information; and for opening and reading of bids at date and time specified above.

School Construction Authority, 30-30 Thomson Avenue Long Island City, NY 11101. Anthony Largie (718) 752-5842 alargie@nycsca.org m14-20

VENTILATION SYSTEMS REFURBISHMENT -

Competitive Sealed Bids – PIN# SCA09-12783D-1 DUE 06-02-09 AT 11:30 A.M. - Springfield Gardens H.S. (Queens). Ventilation Systems Refurbishment. Project Range: \$1,670,000.00 to \$1,763,000.00. Non-refundable bid document charge: \$100.00, certified check or money order only. Make payable to the New York City School Construction Authority. Bidders must be pre-qualified by the SCA.

Use the following address unless otherwise specified in notice, to secure, examine or submit bid/proposal documents, vendor pre-qualification and other forms; specifications/ blueprints; other information; and for opening and reading of

bids at date and time specified above. School Construction Authority, 30-30 Thomson Avenue Long Island City, NY 11101. Anthony Largie (718) 752-5842 a largie @nycsca.org

m14-20

CONTRACT SERVICES

■ SOLICITATIONS

 $Construction \, / \, Construction \, \, Services$

PLAYGROUND REDEVELOPMENT – Competitive Sealed Bids – PIN# SCA09-12345D-1 – DUE 06-04-09 AT 11:00 A.M. – PS 370 (Brooklyn). Project Range; \$2,050,000.00 to \$2,161,000.00. Non-refundable document charge: \$100.00.

Use the following address unless otherwise specified in notice, to secure, examine or submit bid/proposal documents, vendor pre-qualification and other forms; specifications/ blueprints; other information; and for opening and reading of bids at date and time specified above.

School Construction Authority, 30-30 Thomson Avenue
First Floor, Long Island City, NY 11101.
Ricardo Forde (718) 752-5288, rforde@nycsca.org

m15-21

VENTILATION SYSTEMS REFURBISHMENT -

Competitive Sealed Bids - PIN# SCA09-12780D-1 -DUE 06-01-09 AT 11:30 A.M. - Erasmus Hall High School (Brooklyn). Project Range: \$1,380,000.00 - \$1,451,000.00. Non-refundable bid document charge: \$100.00, certified check or money order only. Make payable to the New York City School Construction Authority. Bidders must be pre-qualified

Use the following address unless otherwise specified in notice, to secure, examine or submit bid/proposal documents, yendor pre-qualification and other forms; specifications/

blueprints; other information; and for opening and reading of bids at date and time specified above.

School Construction Authority, 30-30 Thomson Avenue
Long Island City, NY 11101. Lily Persaud (718) 752-5852 lpersaud@nycsca.org

m13-19

PROCUREMENT

■ SOLICITATIONS

 $Construction \, / \, Construction \, \, Services$

AUDITORIUM UPGRADE – Competitive Sealed Bids – PIN# SCA09-12258D-1 – DUE 06-08-09 AT 10:30 A.M. – PS 157 (Brooklyn). Project Range: \$1,200,000.00 to \$1,270,000.00. Non-refundable bid document charge: \$100.00, certified check or money order only. Make payable to the New York City School Construction Authority. Bidders must be pre-qualified by the SCA.

Use the following address unless otherwise specified in notice, to secure, examine or submit bid/proposal documents, vendor pre-qualification and other forms; specifications/ blueprints; other information; and for opening and reading of

bids at date and time specified above. School Construction Authority, 30-30 Thomson Avenue Long Island City, NY 11101. Iris Vega (718) 472-8292 ivega@nycsca.org

☞ m19-26

SPECIAL MATERIALS

COMPTROLLER

NOTICE

m13-19

NOTICE OF ADVANCE PAYMENT OF AWARDS PURSUANT TO THE STATUTES IN SUCH cases made and provided, notice is hereby given that the Comptroller of the City of New York, will be ready to pay, at 1 Centre St., Rm. 629, New York, NY 10007 on 5/19/09, to the person or persons legally entitled an amount as certified to the Comptroller by the Corporation Counsel on damage parcels,

Damage Parcel No. Block Lot p/o 1, bed of 2,2A,3,3A,4,4A, & 5 2301 North 10th Street, 50 bed of North 10th Street, 60 bed of North 10th and 70

Acquired in the proceeding, entitled: Bushwick Inlet Phase II 3 subject to any liens and encumbrances of record on such property. The amount advanced shall cease to bear interest on the specified date above.

> William C. Thompson, Jr. Comptroller

☞ m19-j3

NOTICE OF ADVANCE PAYMENT OF AWARDS PURSUANT TO THE STATUTES IN SUCH cases made and provided, notice is hereby given that the Comptroller of the City of New York, will be ready to pay, at 1 Centre Street, Rm. 629, New York, NY 10007 on May 21, 2009, to the person or persons legally entitled an amount as certified to the Comptroller by the Corporation Counsel on damage parcels, as follows:

Damage Parcel No. Block Lot P/O 60

Acquired in the proceeding, entitled: Third Water Tunnel Shaft 18B subject to any liens and encumbrances of record on such property. The amount advanced shall cease to bear interest on the specified date above.

William C. Thompson, Jr.

m7-21

SMALL BUSINESS SERVICES

NOTICE

NEGATIVE DECLARATION

Project No. CEQR 09SBS002M

DATE ISSUED: February 11, 2009

Piers 92-94 MMPI Piers LLC, Trade Show NAME:

Facility

LOCATION: Block 1109 Lot 30 and Lot 5, and p/o adjacent marginal street CB #4,

Manhattan

SEQR CLASSIFICATION: The project is classified as a Type I action pursuant to 6NYCRR, Part 617.4.

DESCRIPTION:

The city-owned property generally identified as Piers 92 and 94 is located along the Hudson River between West 52nd and West 55th Streets (Block 1109, Lot 30 and Lot 5 and a portion of the adjacent marginal street) within Manhattan's Community District 4. The project involves disposition of the referenced property from the New York City Department of Small Business Services to MMPI Piers LLC, through a long term lease to allow for the renovation and redevelopment and continued use of the facility for mid-sized trade shows.

The proposed project involves the renovation and reconfiguration of two piers and the headhouse currently consisting of approximately 409,000 gross square feet of floor area. The developer would also control the 112,600-square foot accessory parking area currently located on the roof of Pier 92. (The existing 292-space parking area may be reconfigured to include a roof top mechanical room affecting at most 14 spaces.) The proposed project would result in an increase in the exhibition floor space of the piers and the headhouse by approximately 112,000 gsf, of which approximately 77,000 gsf would result from new floor area, primarily a second story in the Pier 94 headhouse, and the remainder of which would result from the reconfiguration of existing spaces. The headhouse would be altered to allow for the second floor and a signage gantry on its eastern side, as well as a pavilion on the northern side which would be available for scheduled public uses several times a year. The pavilion would also be attached to a public amenity structure of approximately 1500-sf, which would include with restrooms and a multi-purpose community room. Public open space would be created between the public amenity structure and Clinton Cove Park, and to the west of the pavilion and along the northern apron and western ends of Pier 94. Pier 92 would continue to serve as a cruise ship terminal from time to time when Piers 88 and 90 are occupied. Certain traffic and traffic safety improvements, as further described in the Environmental Assessment Statement and below, are also part of the project.

In order to redevelop the site as proposed, a number of discretionary approvals are necessary for the actions, including:

- Disposition of City-owned property (leasehold interest) from the Department of Small Business Services to a private party under Section 197-c and Section 1301(2)(g) of the New York City Charter;
- Special Permit from CPC pursuant to Section 74-41 2. of the New York City Zoning Resolution to permit a trade and exhibition facility in excess of 2,500 persons:
- 3. Authorization pursuant to Section 62-722 of the Zoning Resolution to modify certain requirements with respect to Waterfront Public Access (Section 62-411); Waterfront Yards (Section 62-332); and Design Standards (Section 62-60 et seq.);
- 4. Certification from the Chair of City Planning Commission pursuant to ZR Section 62-711(a)(1) to certify compliance, as applicable, with Waterfront Public Access and Visual Corridor Requirements;
- 5. Special Permit pursuant to Section 62-734 of the Zoning Resolution to modify certain requirements with respect to building height and building length on piers.

In addition other approvals and reviews include: the New York City Design Commission approval; and the New York State Department of State (DOS), via NYC Department of City Planning, review under the State and City's coastal zone

If the proposed actions are approved, the project completion is anticipated in 2011. The anticipated period of construction is between 18 and 24 months. However the facility would continue to be operational during construction.

This Environmental Assessment Statement (EAS) has been prepared pursuant to City Environmental Quality Review (CEQR) procedures and the related State Environmental Quality Review Act (SEQRA) regulations for the purposes of informing the decision-making agencies and the public as to the environmental consequences of the proposed project. Based on this review, it has been determined that this proposal would not have any significant environmental impacts and issuance of a negative declaration is appropriate.

Statement of No Significant Effect

The New York City Department of Small Business Services, the CEQR lead agency for the above referenced project, has reviewed information about the project contained in the Environmental Assessment Statement dated February 10th, 2009, pursuant to Article 8 of the New York State Environmental Conservation Law and 6NYCRR, Part 617.7, and has determined that the project will not have a significant adverse impact on the environment.

Reasons Supporting this Determination

- The proposed use is a continuation of an existing use of a mid-sized trade show facility at the site. The project as proposed would not impact the land use or character of the surrounding community
- 2. The project as proposed would not result in impacts on natural resources, cultural, archaeological, architectural, or aesthetic resources or the existing neighborhood.
- A Phase I Environmental Site Assessment (ESA) was conducted by AKRF which identified several Recognized Environmental Conditions (RECs) present at the property including spills listed for the Property (previously closed), above ground and

underground storage tanks, storage of hazardous materials, historic on-site generation of corrosive hazardous waste and halogenated solids, and presence of historic fill. Additionally, Asbestos Containing Materials (ACMs), PCBs, and Lead Based Paints are likely to be found throughout the Property.

As a result of the Phase I findings, a Phase II Environmental Site Assessment will be conducted to characterize the surface and subsurface soils of the subject parcel prior to any on-site disturbance. Based on the findings of the Phase II investigation, MMPI will undertake, if necessary, remediation to the satisfaction of DEP, as per a DEP-approved Remedial Action Plan (RAP). The RAP will be implemented at the Site as part of the Proposed Project.

The project includes these measures, and there would be no significant adverse impacts related to hazardous materials.

- 4. A detailed traffic analysis was conducted which indicated that the proposed action would result in an increment of 230, 160, 170, 160 weekday A.M., midday, P.M., and Saturday midday peak hours, respectively. The proposed project identifies traffic improvement measures at the following locations for the 2011 Build year:
 - Tenth Avenue and West 52nd Street;
- Tenth Avenue and West 55th Street;
- Tenth Avenue and West 56th Street: • Eleventh Avenue and West 52nd Street;
- lacktriangleEleventh Avenue and West 55th Street;
- lacktriangleEleventh Avenue and West 56th Street; ulletEleventh Avenue and West 57th Street;
- lacktriangleTwelfth Avenue and West 52nd Street;
- Twelfth Avenue and West 55th Street; Twelfth Avenue and West 56th Street;

The proposed traffic improvement measures involve signal timing and parking regulation modifications, and restripping, which would improve traffic conditions at the above mentioned locations. The project also includes safety measures, including the installation of stop signs, and yield to pedestrian

signs in the vicinity of Piers 92 and 94, which may be within the public right of way, as per the site plan. These measures will be coordinated with DOT. NYCEDC will require MMPI Piers LLC to implement the improvement measures at these locations.

- The proposed action will include these project-5. related improvement measures, and would not result in any significant traffic impacts. The proposed project will not result in any stationary or mobile source noise or air quality impacts.
- 6. No other significant effects upon the environment that would require an Environmental Impact Statement are foreseeable.

2/12/09 s/s Andrew Schwartz Date First Deputy Commissioner

☞ m19

CHANGES IN PERSONNEL

LAW DEPARTMENT FOR PERIOD ENDING 05/01/09

			TITLE				
NAME			NUM	SALARY	ACTION	PROV	EFF DATE
BECKOFF	ALAN	M	30112	\$104397.0000	RESIGNED	YES	04/24/09
COULTER	NAKISHA	L	1022A	\$48596.0000	INCREASE	YES	03/15/09
GOLDEN	ABIGAIL		10251	\$27015.0000	DECREASE	NO	08/01/06
LUDWIG	NICOLE		30112	\$86994.0000	RESIGNED	YES	04/21/09
PULLIO	ROBYN	N	30112	\$70018.0000	RESIGNED	YES	04/12/09
VEGA	JEANINE	Y	10209	\$10.2600	RESIGNED	YES	04/19/09
YUEN	MICHAEL		10209	\$9.3100	RESIGNED	YES	04/14/09

DEPARTMENT OF INVESTIGATION FOR PERIOD ENDING 05/01/09

NAME BENSON DUMAS GIGANTE PULLIO	MARC TIFFANY ROBERT ROBYN	J M A	TITLE NUM 31144 31130 31145 30119	<u>SALARY</u> \$115000.0000 \$42000.0000 \$100000.0000 \$75000.0000	ACTION APPOINTED APPOINTED INCREASE APPOINTED	PROV YES YES YES YES	EFF DATE 04/12/09 04/12/09 08/16/08 04/12/09
PULLIO	ROBYN	N	30119	\$75000.0000	APPOINTED	YES	04/12/09
SANTUCCI	TANJA		31145	\$103172.0000	RESIGNED	YES	02/01/09
WILLIAMS	CAROL	M	12626	\$56001.0000	RESIGNED	NO	04/17/09
WOODS	JOHN	P	31145	\$122452.0000	RETIRED	YES	03/23/08

TEACHERS RETIREMENT SYSTEM FOR PERIOD ENDING 05/01/09						
NAME GONZALEZ	STEVE	TITLE NUM 10124	<u>SALARY</u> \$49466.0000	ACTION INCREASE	PROV YES	EFF DATE 04/19/09
			COMPLAINT REVIEW OD ENDING 05/01,			
NAME GIORDANO MEHLMAN	JENNINE M NATHANIE T	TITLE <u>NUM</u> 31165 31165	<u>SALARY</u> \$58385.0000 \$49045.0000	ACTION RESIGNED RESIGNED	PROV YES YES	EFF DATE 03/20/09 04/22/09

POLICE DEPARTMENT FOR PERIOD ENDING 05/01/09

			TOR PERIOD ENDING 03/01/03				
			TITLE				
NAME		_	NUM	SALARY	ACTION	PROV	EFF DATE
ABRAMOV	ROMAN	Α	92510	\$232.0000	APPOINTED	NO	04/19/09
ARMSTEAD	WILLA MA		71012	\$44554.0000	RETIRED	NO	04/07/09
BEBEE	JOY	M	60817	\$30877.0000	RESIGNED	NO	02/24/09
BLANCO	JOSEPH		60817	\$33964.0000	RESIGNED	NO	03/24/09
BURRELL	BLOSSOM		70205	\$13.2000	RETIRED	YES	01/10/09
CEPEDA	CARLOS	M	70204	\$14.2300	RESIGNED	YES	01/12/08
CURRIE	JAMES	Т	70265	\$135524.0000	RETIRED	NO	04/24/09
DORNELLIEN	MATTHIAS	E	70210	\$41965.0000	RESIGNED	NO	04/18/09
EDWARDS	SHARLENE	D	80609	\$31414.0000	RESIGNED	NO	03/30/09
FLOWERS	AARONDA		71651	\$31065.0000	RESIGNED	NO	03/31/09
FRANCIS	MARTINUS		60817	\$34071.0000	RETIRED	NO	04/15/09

LATE NOTICES

BOARD OF STANDARDS AND APPEALS

■ PUBLIC HEARINGS

JUNE 9, 2009, 10:00 A.M.

NOTICE IS HEREBY GIVEN of a public hearing, Tuesday morning, June 9, 2009, 10:00 A.M., at 40 Rector Street, 6th Floor, New York, N.Y. 10006, on the following matters:

SPECIAL ORDER CALENDAR

1252-79-BZ

APPLICANT - Benjamin A. Leonardi/Miele Associates, for C.B.R. LLC (Dr. Harry Kent),

SUBJECT – Application April 2, 2009 – Extension of Term/Amendment (72-01 and 72-22)) to reopen for a unlimited time limit.

PREMISES AFFECTED – 23-87-91 Bell Boulevard, aka
214-05-15 & 214-19 24th Avenue, northwest south of 24th Avenue 10' east of Bell Boulevard and 24th Avenue, Block 5958, Lot 52, Borough of Queens.

COMMUNITY BOARD #70

 $\mathbf{303\text{-}99\text{-}BZ}$

APPLICANT – Vito J. Fossella, P.E. (LPEC), for 2122 Richmond Avenue LLC, owner. SUBJECT – Application March 26, 2009 – Extension of Time to obtain a Certificate of Occupancy which expired on September 12, 2004 and an Amendment to legalize the change in use from the previously granted Auto Sales Establishment (UG16) to Commercial/Retail (UG6)

R3-2 zoning district.

PREMISES AFFECTED – 2122 Richmond Avenue, west side of Richmond Avenue, 111.72' north of corner formed by the intersection of Richmond Avenue and Draper Place, Block 2102, Lot 120, Borough of Staten Island.

COMMUNITY BOARD #2SI

 $\bf 55\text{-}01\text{-}BZ$ APPLICANT – Jay A. Segal, Greenberg Traurig, LLP, for 568 Broadway Perty, LLC, owner; Blissworld LLC, lessee.

SUB-JECT – Application March 31, 2009 – Extension of Term/waiver of a previously granted Special Permit (73-36) for the continued operation of a PCE (Bliss Spa) located on portions of the second and third floors of an eleven-story mixed use building in an M1-5B zoning district which expired on April 1, 2007.

PREMISES AFFECTED – 568 Broadway, north side of Prince Street, between Broadway and Crosby Street, Block 511, Lot 1, Borough of Manhattan.

COMMUNITY BOARD #2M

APPEALS CALENDAR

140-08-BZY

APPLICANT – Eric Palatnik, P.C., for 1016 East 13th Realty, LLC, owner.

SUBJECT - Application April 5, 2008 - Extension of time (§11-332) to complete construction of a minor development commenced under the prior R6 district regulations. R5 zoning district. PREMISES AFFECTED – 1016 East 13th Street, between Avenue J and K, Block 6714, Lot 11, Borough of Brooklyn.

COMMUNITY BOARD #14BK

293-08-A & 294-08-A

APPLICANT – Juan D. Reyes, III, Riker Danzig, et al., for Alexandra Hladky, owner; Leonessa Development Corporation/Frank Volpicello, lessees. SUBJECT – Application November 25, 2008 – Proposed construction of two semi detached two

family homes located within the bed of a mapped street contrary to General City Law Section 35. R4 Zoning District.

PREMISES AFFECTED – 36-40 166th Street, northwest corner of Depot Road and 166th Street, Block 5288, Lot 39, Borough of Queens.

COMMUNITY BOARD #7Q

JUNE 9, 2009, 1:30 P.M.

NOTICE IS HEREBY GIVEN of a public hearing, Tuesday afternoon, June 9, 2009, at 1:30 P.M., at 40 Rector Street, 6th Floor, New York, N.Y. 10006, on the following matters:

ZONING CALENDAR

139-07-BZ APPLICANT – Agusta & Ross, for 328 Realty Holding, LLC, owner.

SUBJECT – Application May 25, 2007 – Variance (§72-21), to permit the development of a two-story and cellar, two-family residence on a vacant lot. The proposal is contrary to section

42-10. M1-2 district.

PREMISES AFFECTED – 328 Jackson Avenue, easterly side of Jackson Avenue, 80' northerly of East 141st Street, Block 2573, Lot 5, Borough of Bronx.

COMMUNITY BOARD #1BX

APPLICANT – Sheldon Lobel, P.C., for Samaritan Foundation, Inc., owner.

SUBJECT – Application August 15, 2009 – Variance (§72-21) to permit the two-story enlargement to the existing drug treatment facility which would result in a four-story drug treatment center with sleeping accommodations (Use Group 3). The proposal is contrary to use

regulations (ZR Section 43-00) and bulk regulations (ZR Section 52-22) in an M1-1 district.

PREMISES AFFECTED – 130-15 89th Road, north side of 89th Road, approximately 125' east of 130th Street, Block 9338, Lot 147, Borough of Queens.

COMMUNITY BOARD #9Q

7-09-BZ

APPLICANT – Law Office of Fredrick A. Becker, for Sandra Zagelbaum and Yechiel

SUBJECT – Application January 20, 2009 – Special Permit (§73-622) for the enlargement of an existing single family home. This application seeks to vary open space and floor area (23-141), side yards (23-461) and rear yard (23-47) in an R-2 zoning district. PREMISES AFFECTED – 1082 East 26th Street, East 26th Street, between Avenue J and Avenue K, Block 7607, Lot 85, Borough of Brooklyn.

APPLICANT – Eric Palatnik, P.C., for Roni Mova, owner; Warrior Fitness, lessee. SUBJECT – Application March 26, 2009 – Special Permit (\$73-36) to allow the legalization of a physical culture establishment on the third floor in a twelve-story building. The proposal is

PREMISES AFFECTED – 29 West 35th Street, West 35th Street and Fifth Avenue, Block 837, Lot 23, Borough of Manhattan.

COMMUNITY BOARD #5M

Jeff Mulligan, Executive Director

☞ m19-20

AGING

■ INTENT TO AWARD

Human/Client Service

SENIOR CENTER SERVICES – Negotiated Acquisition – Available only from a single source - PIN# 12510SCNA000 – DUE 05-20-09 AT 12:00 P.M. – This ad is for informational source - PIN# 12510SCNA000 - DUE 05-20-09 AT 12:00 P.M. - This ad is for informational purposes only. The Department for the Aging intends to negotiate with the following organizations for a one year contract beginning 7/1/09 to provide senior center services in The Bronx: Bedford Park Multi-Service Center for Senior Citizens PIN 12510SCNA128 Regional Aid for Interim Need PIN 12510SCNA11H; PIN 12510SCNA12D; PIN 12510SCNA12G; PIN 12510SCNA11J; PIN 12510SCNA12D; PIN 12510SCNA12G; PIN 12510SCNA11J; PIN 12510SCNA11M Institute for the Puerto Rican/Hispanic Elderly PIN 12510SCNA12A Presbyterian Senior Services PIN 12510SCNA1A6 Riverdale Senior Services PIN 12510SCNA1A8

YM-YWHA of the Bronx/Riverdale YM-YWHA PIN 12510SCNA101

■ SENIOR CENTER SERVICES − Negotiated Acquisition − Available only from a single source - PIN# 12510SCNA000 − DUE 05-20-09 AT 2:00 P.M. The Department for the Aging intends to negotiate with the following organizations for a one year contract beginning 7/1/09 to provide senior center services in Brooklyn: Agudath Israel of America Community Services PIN 12510SCNA263

Agudath Israel of America Community Services PIN 12510SCNA263
American Italian Coalition of Organizations/AMICO PIN 12510SCNA238
Bethlehem Evangelical Lutheran Church PIN 12510SCNA217
Boro Park YM-YWHA PIN 12510SCNA218

Catholic Charities Neighborhood Services PIN 12510SCNA23B; PIN 12510SCNA23C;

Conselyea St. Block Association PIN 12510SCNA20E Crown Heights Preservation Corp. PIN 12510SCNA20B Fort Greene Senior Citizens Council PIN 12510SCNA202 Polish & Slavic Center PIN 12510SCNA206

Ridgewood Bushwick Senior Citizens Council PIN 12510SCNA21G
Senior Citizens League of Flatbush PIN 12510SCNA297
St. John/St. Matthew Emanuel Lutheran Church PIN 12510SCNA273
United Senior Citizens of Sunset Park PIN 12510SCNA20D
Young Israel of Bedford Bay PIN 12510SCNA222

SENIOR CENTER SERVICES – Negotiated Acquisition – Available only from a single source - PIN# 12510SCNA000 – DUE 05-20-09 AT 12:00 P.M. - The Department for the Again source - PIN# 12510SCNA000 - DUE 05-20-09 AT 12:00 P.M. - The Department for the Aging intends to negotiate with the following organizations for a one year contract beginning 7/1/09 to provide senior center services in Manhattan: ARC XVI Fort Washington PIN 12510SCNA305 Association of Black Social Workers PIN 12510SCNA360 Central Harlem Senior Citizens Coalition PIN 12510SCNA369 Charles A Walburg Multi Service Organization PIN 12510SCNA327 Chinese American Planning Council PIN 12510SCNA30H Convent Avenue Baptist Church PIN 12510SCNA30H Convent Avenue Baptist Church PIN 12510SCNA353; PIN 12510SCNA379; PIN 12510SCNA387 Harlem Teams for Self-Help PIN 12510SCNA370 Henry Street Settlement PIN 12510SCNA340 Hudson Guild PIN 12510SCNA349 Lenox Hill Neighborhood House PIN 12510SCNA30D

Hudson Guild PIN 12510SCNA349
Lenox Hill Neighborhood House PIN 12510SCNA30D
The Carter Burden Center for the Aging PIN 12510SCNA31Z
United Block Association PIN 12510SCNA30K
United Jewish Council of the East Side PIN 12510SCNA337
Washington Heights Community Service PIN 12510SCNA30L
YM-YWHA of Washington Heights & Inwood PIN 12510SCNA30M
● SENIOR CENTER SERVICES − Negotiated Acquisition − Available only from a single source - PIN# 12510SCNA000 − DUE 05-20-09 AT 12:00 P.M. - The Department for the Aging intends to negotiate with the following organizations for a one year contract beginning 7/1/09 to provide senior center services in Queens:

to provide senior center services in Queens:
Allen AME Church Allen Community Senior Center PIN 12510SCNA413
Alpha Phi Alpha Senior Citizens Center PIN 12510SCNA414
Catholic Charities Neighborhood Services PIN 12510SCNA433; PIN 12510SCNA436;

PIN 12510SCNA422

Chinese American Planning Council PIN 12510SCNA476 Elmcor Youth & Adult Activities PIN 12510SCNA447 Hellenic American Neighborhood Action Committee PIN 12510SCNA458

Hellenic American Neighborhood Action Committee PIN 12510SCNA458
Italian Senior Citizens Center PIN 12510SCNA457
Jamaica Service Program for Older Adults PIN 12510SCNA420
Korean Communit Services of Metropolitan New York PIN 12510SCNA41A
Merrill Park Civic Association PIN 12510SCNA402
Peter Cardella Senior Citizen Center PIN 12510SCNA428
Queens Community House PIN 12510SCNA437; PIN 12510SCNA4A2
Selfhelp Community Services PIN 12510SCNA464

Services Now for Adult Persons PIN 12510SCNA445

Services Now for Adult Persons I IN 125105CNA452

Young Israel Programs PIN 12510SCNA40Z

SENIOR CENTER SERVICES - Negotiated Acquisition - Available only from a single source - PIN# 12510SCNA000 - DUE 05-20-09 AT 12:00 P.M. The Department for the Aging intends to negotiate with the following organizations for a one year contract beginning 7/1/09 to provide senior center services throughout the City:

Jewish Association for Services for the Aged PIN 12510SCNA610; PIN 12510SCNA627 Staten Island Community Services Friendship Clubs PIN 12510SCNA506

Use the following address unless otherwise specified in notice, to secure, examine or submit bid/proposal documents, vendor pre-qualification and other forms; specifications/blueprints; other information; and for opening and reading of bids at date and time specified above. Department for the Aging, 2 Lafayette Street, Room 400, New York, NY 10007. Margaret McSheffrey (212) 442-1373, mmcsheffrey@aging.nyc.gov

☞ m19

CORRECTION

■ VENDOR LISTS

Goods

PERSONAL PROTECTION FOR STAFF – The NYC- Department of Correction is seeking a manufacturer, who has or can develop products that can serve as an instant personal protection for staff. The product is to be used when staff is exposed to bodily fluids and or materials containing potentially dangerous pathogens; such as blood, saliva, vomit, mucous and feces/urine. The products would be pre-approved and would be purchased by employees, at their option, for their own person protection. Products will be approved if they can meet the following specifications: Portable spray in a small container - Can be holstered - One time use - First response protection - Alcohol- free - Non-aerosol - Non-irritating - Readily accessible No stinging/ no burning - Fast acting solution, safe to use on all mucous membranes - Fragrance Free - Clear / non-staining - Non flammable.

Use the following address unless otherwise specified in notice, to secure, examine or submit bid/proposal documents, vendor pre-qualification and other forms; specifications/blueprints; other information; and for opening and reading of bids at date and time specified above.

Department of Correction, 17 Battery Place, New York, NY 10004.

Sharon Hall-Frey (212) 487-2703, sharon.hall-frey@doc.nyc.gov

☞ m19

HOMELESS SERVICES

OFFICE OF CONTRACTS AND PROCUREMENT

■ INTENT TO AWARD

Human/Client Service

MEDICAL AND PSYCHIATRIC SCREENING – Negotiated Acquisition – PIN# 071-09S-03-1394 – DUE 05-20-09 AT 2:00 P.M. – The Department of Homeless Services intents on entering into negotiations with Interfaith Medical Center located at 555 Prospect Place, Brooklyn, NY 11216, to provide Medical and Psychiatric Screening and Assessment Services at the Bedford Atlantic Men's Shelter located at 1322 Bedford Avenue, Brooklyn, NY

This contract will be conducted via the Negotiated Acquisition Extension, pursuant to Section 3-04(B)(2)(iii) of the Procurement policy Board Rules.

The term of the extension will be from July 1, 2009 to June 30, 2010 in order to allow DHS additional time to issue a Request for Proposals in FY 2010.

Qualified vendors that are interested in providing medical related services to homeless adults in the future may contact: Calvin Pitter, Deputy Agency Chief Contracting Officer, Department of Homeless Services, 33 Beaver Street, 13th Floor, NY, NY 10004, or e-mail cpitter@dhs.nyc.gov

Compelling need to extend for a year.

Use the following address unless otherwise specified in notice, to secure, examine or submit bid/proposal documents, vendor pre-qualification and other forms; specifications/blueprints; other information; and for opening and reading of bids at date and time specified above.

Department of Homeless Services, 33 Beaver Street, 13th Floor, New York, NY 10004.

Calvin Pitter (212) 361-8431, cpitter@dhs.nyc.gov

☞ m19

FINANCIAL INFORMATION SERVICES AGENCY

■ PUBLIC HEARINGS

NOTICE IS HEREBY GIVEN that a Contract Public Hearing will be held on Thursday, May $28, 2009, in \ Spector \ Hall, 22 \ Reade \ Street, Main \ Floor, Borough \ of \ Manhattan, commencing \ at$ 10:00 A.M. on the following:

 $\textbf{IN THE MATTER} \ \text{of a proposed contract between the Financial Information Services Agency}$ of the City of New York ("FISA") and Pitney Bowes Software Inc., 4200 Parliament Place, Suite #600, Lanham, MD 20706-1844, for Software Maintenance Services. The estimated contract amount shall be \$265,804. The contract term shall be for three (3) years from October 1, 2009 to September 30, 2012 with a unilateral option to renew for three years from October 1, 2012 to September 30, 2015. PIN#: 12710EX00014.

The proposed contractor has been selected as a Sole Source Procurement, pursuant to Section 3-05 of the Procurement Policy Board Rules.

copy of the proposed contract is available for public inspection at the Office of FISA 450 West 33rd Street, 4th Floor, New York, NY 10001-2603 (between Ninth and Tenth Avenues), on business days, from May 19, 2009 to May 28, 2009, excluding Holidays, from 9:30 A.M. to 4:30 P.M.

Anyone who wishes to speak at this Public Hearing should request to do so in writing. The written request must be received by FISA within 5 business days after publication of this notice. Written requests to speak should be sent to the attention of Susan Chee via email: schee@fisa.nyc.gov, by fax: (212) 857-1004, Attn Susan Chee or by U.S. Mail: FISA, Attn: Susan Chee - 4L, 450 West 33rd Street, NY, NY 10001. If FISA receives no written requests to speak within the prescribed time period, FISA reserves the right not to conduct the Public Hearing.

INFORMATION TECHNOLOGY AND TELECOMMUNICATIONS

SOLICITATIONS

Goods & Services

NOTIFY NYC COMMUNICATIONS PROGRAM - Competitive Sealed Proposals - $\label{eq:Judgment} \mbox{Judgment required in evaluating proposals - PIN\#\,85809CSP0020 - DUE\,\,06-29-09\,\,AT\,\,3:00}$ P.M.- The contract resulting from the Request for Proposals will be subject to Local Law 129 of 2005, the Minority-Owned and Women-Owned Business Enterprise (M/WBE) program.

Use the following address unless otherwise specified in notice, to secure, examine or submit bid/proposal documents, vendor pre-qualification and other forms; specifications/blueprints; other information; and for opening and reading of bids at date and time specified above. Department of Information Technology and Telecommunications, 75 Park Place, 9th Fl. New York, NY 10007. Latanya Ferguson (212) 788-6691, acco@doitt.nyc.gov