


# THE CITY RECOR

Official Journal of The City of New York



#### **VOLUME CXXXVI NUMBER 57**

#### WEDNESDAY, MARCH 25, 2009

PRICE 9	84 NN

TABLE OF CONTENTS
PUBLIC HEARINGS & MEETINGS
Staten Island Borough President1065
City Council
City Planning Commission1066
In Rem Foreclosure Release Board 1073
Landmarks Preservation Commission1073
Office of the Mayor
Board of Standards and Appeals 1074
Transportation
Voter Assistance Commission
PROPERTY DISPOSITION
Citywide Administrative Services 1075

Division of Municipal Supply Services 1075
Police
Auction
PROCUREMENT
Administration for Children's Services .1075
Citywide Administrative Services1075
Division of Facilities Management and
Construction
Division of Municipal Supply Services 1076
Vendor Lists
Design and Construction
Agency Chief Contracting Officer1076
Contract Section

Education
Division of Contracts and Purchasing 1076
Employees' Retirement System1076
Environmental Protection
Bureau of Water Supply
Bureau of Wastewater Treatment $1076$
Health and Hospitals Corporation $1076$
Homeless Services
$Office\ of\ Contracts\ and\ Procurement\ .\ .1077$
<i>Procurement</i>
Housing Authority
Purchasing Division
Housing Preservation and Development 1077

Human Resources Administration $1077$
Information Technology and
Telecommunications
Parks and Recreation
Revenue and Concessions
Police
$Contract\ Administration\ Unit\ldots 1078$
School Construction Authority
Contract Administration1078
Bureau of Contracts Services
SPECIAL MATERIALS
Changes in Personnel
<b>READERS GUIDE</b>

### THE CITY RECORD

### MICHAEL R. BLOOMBERG, Mayor

MARTHA K. HIRST, Commissioner, Department of Citywide Administrative Services. ELI BLACHMAN, Editor of The City Record.

Published Monday through Friday, except legal holidays by the Department of Citywide Administrative Services of the City of New York under Authority of Section 1066 of the New York City Charter.

Subscription–\$500 a year; daily, \$4.00 a copy (\$5.00 by mail) POSTMASTER: Send address changes to THE CITY RECORD, 1 Centre Street, Room 2208, New York, N.Y. 10007 - 1602

Periodicals Postage Paid at New York, N.Y.

**Editorial Office** 1 Centre Street, Room 2208 New York N.Y. 10007-1602 Telephone (212) 669-8252

Subscription Changes/Information 1 Centre Street, Room 2208 New York N.Y. 10007-1602 Telephone (212) 669-8252

The City of New York Home Page provides Internet access via the WORLD WIDE WEB to solicitations and awards http://www.nyc.gov/cityrecord

## PUBLIC HEARINGS AND MEETINGS

See Also: Procurement; Agency Rules

### STATEN ISLAND BOROUGH PRESIDENT

■ PUBLIC MEETING

NOTICE OF PUBLIC MEETING of the Staten Island Borough Board at 5:30 P.M. on Wednesday, April 1, 2009 in Borough Hall - Stuyvesant Place, Conference Room 122, Staten Island, New York 10301.

m24-a1

### CITY COUNCIL

■ PUBLIC HEARINGS

NOTICE IS HEREBY GIVEN THAT the Council has scheduled the following public hearings on the matters indicated below:

The Subcommittee on Zoning and Franchises will hold a public hearing on the following matters in the Council Committee Room, City Hall, New York City, New York 10007, commencing at 9:30 A.M. on Tuesday, March 31, 2009:

#### 405-427 WEST 53RD STREET GARAGE MANHATTAN CB-4 C 070305 ZSM

Application submitted by 405 West 53rd Development Group, LLC pursuant to Sections 197-c and 201 of the New York City Charter for the grant of a special permit pursuant to Sections 96-111 and 13-561 of the Zoning Resolution of the City of New York to allow an unattended accessory off-street parking garage with a maximum capacity of 37 spaces on portions of the ground floor and cellar of a proposed residential building on property located at 405-427 West 53rd Street (Block 1063, Lot 17), in a C6-2 District, within the Special Clinton District.

### BICYCLE PARKING

CITYWIDE

N 090191 ZRY

Application submitted by the Department of City Planning pursuant to Section 201 of the New York City Charter for an amendment of the Zoning Resolution of the City of New York, concerning the establishment of regulations pertaining to indoor, secure bicycle parking.

#### EASTERN RAIL YARDS TEXT AMENDMENT N 090211 ZRM MANHATTAN CB - 4

Application submitted by RG ERY LLC, pursuant to Section 201 of the New York City Charter, for an amendment of the Zoning Resolution of the City of New York relating to Sections 93-514(a) (Eastern Rail Yards Subarea A1 – Location of Buildings), 93-71 (Public Access Areas in the Eastern Rail Yards Subarea A1), 93-81 (Required and Permitted Parking)

and 93-82 (Use and Location of Parking Facilities) in Community District 4.

#### SIDEWALK BAR & RESTAURANT MANHATTAN CB - 3 20095066 TCM

Application pursuant to Section 20-226 of the Administrative Code of the City of New York, concerning the petition of EAE Corp., d/b/a Sidewalk Bar & Restaurant, to continue to maintain and operate an unenclosed sidewalk café at 94 Avenue A.

### LA GOULUE RESTAURANT

MANHATTAN CB-8 20095084 TCM Application pursuant to Section 20-226 of the Administrative

Code of the City of New York, concerning the petition of La Goulue Restaurant, Inc., to continue to maintain and operate an unenclosed sidewalk café at 746 Madison Avenue.

### SILVER MOON BAKERY

MANHATTAN CB - 7

20095069 TCM

Application pursuant to Section 20-226 of the Administrative Code of the City of New York, concerning the petition of Silver Moon Bakery, Inc., to continue to maintain and operate an unenclosed sidewalk café at 2740 Broadway.

The Subcommittee on Landmarks, Public Siting and Maritime Uses will hold a public hearing on the following matters in the Council Committee Room, City Hall, New York City, New York 10007, commencing at 11:00 A.M. on Tuesday, March 31, 2009:

#### 275 MADISON AVENUE BUILDING MANHATTAN CB - 6 20095299 HKM (N 090290 HKM)

Designation (List No. 409/LP-2286) by the Landmarks Preservation Commission pursuant to Section 3020 of the New York City Charter of the landmark designation of 275 Madison Avenue Building, located at 275 Madison Avenue a.k.a. 273-277 Madison Avenue. 22-26 East 40th Street (Block 869, Lot 54), as an historic landmark.

### NYPL - GEORGE BRUCE BRANCH 20095303 HKM (N 090288 HKM)

MANHATTAN CB - 9 Designation (List No. 409/LP-2304) by the Landmarks Preservation Commission pursuant to Section 3020 of the New York City Charter of the landmark designation of the New York Public Library George Bruce Branch located at 518 West 125th Street, aka 518-520 Dr. Martin Luther King Jr. Boulevard (Block 1980, Lot 22), as an historic landmark.

#### NYPL - 125TH STREET BRANCH MANHATTAN CB - 11 20095304 HKM (N 090289 HKM)

Designation (List No. 409/LP-2305) by the Landmarks Preservation Commission pursuant to Section 3020 of the New York City Charter of the landmark designation of the New York Public Library 125th Street Branch, located at 224 East 125th Street (Block 1789, Lot 37), as an historic landmark.

### **ELSWORTH HOUSE**

STATEN ISLAND CB - 3 20095305 HKR (N 090291 HKR) Designation (List No. 409/LP-2249) by the Landmarks Preservation Commission pursuant to Section 3020 of the New York City Charter of the landmark designation of the John H. and Elizabeth J. Elsworth House, located at 90 Bayview Avenue (Block 6751, Lot 310), as an historic landmark.

#### **HUBBARD HOUSE**

20095306 HKK (N 090292 HKK) **BROOKLYN CB - 11** 

Designation (List No. 409/LP-2292) by the Landmarks Preservation Commission pursuant to Section 3020 of the New York City Charter of the landmark designation of the Hubbard House, located at 2138 McDonald Avenue (Block 7087, Lot 30), as an historic landmark.

The Subcommittee on Planning, Dispositions and Concessions will hold a public hearing on the following matters in the Council Committee Room, City Hall, New York City, New York 10007, commencing at 1:00 P.M. on Tuesday, March 31, 2009:

### THE GARVEY

**BROOKLYN CB-3** 

C 090141 HAK

Application submitted by the Department of Housing Preservation and Development (HPD):

- pursuant to Article 16 of the General Municipal Law of New York State for:
  - the designation of property located at 1598, 1600, and 1602 Fulton Street (Block 1699, Lots 26-28), Site 17D of the Fulton Park Urban Renewal Area, as an Urban Development Action Area; and
  - b. an Urban Development Action Area Project for such area; and
- pursuant to Section 197-c of the New York City Charter for the disposition of such property to a developer selected by HPD;

to facilitate development of a mixed-use building, tentatively known as the Garvey, with approximately 78 units and commercial space, to be developed under the Department of Housing Preservation and Development's Cornerstone Program.

### THE BRADFORD

**BROOKLYN CB-3** 

C 090142 HAK

Application submitted by the Department of Housing Preservation and Development (HPD):

- pursuant to Article 16 of the General Municipal Law of New York State for:
  - the designation of property located at 1560 Fulton Street (Block 1699, Lot 7), Site 17A of the Fulton Park Urban Renewal Area: 1562, 1564, and 1566 Fulton Street (Block 1699, Lots 8-10); 1568, 1570, 1572, 1574, and 1576 Fulton Street (Block 1699, Lots 11-15), Site 17B of the Fulton Park Urban Renewal Area; and 43 Albany Street (Block 1699, Lot 6). as an Urban Development Action Area:
  - an Urban Development Action Area Project for such area: and
- pursuant to Section 197-c of the New York City 2) Charter for the disposition of property located at 1560 Fulton Street (Block 1699, Lot 7), Site 17A of the Fulton Park Urban Renewal Area; and 1568, 1570, 1572, 1574 and 1576 Fulton Street (Block 1699, Lots 11-15); Site 17B of the Fulton Park Urban Renewal Area: to a developer selected by

to facilitate development of a mixed-use building, tentatively known as the Bradford, with approximately 96 units and commercial space.

#### LOWER EAST SIDE GIRLS' CLUB N 090252 HAM MANHATTAN CB - 3

Application submitted by the Department of Housing Preservation and Development (HPD):

pursuant to Article 16 of the General Municipal Law of New York State for:

- the designation of property located at 400-402 East 8th Street; 103, 101, and 97-99 Avenue D; 281 and 279 East 7th Street (Block 377, Lots 35, 41-43, and 47-48) as an Urban Development Action Area; and
- b. an Urban Development Action Area Project for such area;

to facilitate the development of a 12-story mixed-use building, tentatively known as Lower East Side Girls Club, with approximately 78 residential units, retail and community facility space.

**●** m25-31

### CITY PLANNING COMMISSION

■ PUBLIC HEARINGS

NOTICE IS HEREBY GIVEN THAT RESOLUTIONS Have been adopted by the City Planning Commission scheduling public hearings on the following matters tobe held at Spector Hall, 22 Reade Street New York, New York, on Wednesday, April 1, 2009, commencing at 10:00 A.M.

### BOROUGH OF THE BRONX No. 1

#### NORTH ZEREGA INDUSTRIAL SITE C 090249 PPX

**CD 9** IN THE MATTER OF an application submitted by the Department of Citywide Administrative Services (DCAS), pursuant to Section 197-c of New York City Charter, for the disposition of one (1) city-owned property located at Block 3838, p/o Lot 60, pursuant to zoning.

#### BOROUGH OF BROOKLYN No. 2 COLUMBIA STREET REZONING

**CD 6** C 070504 ZMK IN THE MATTER OF an application submitted by

Columbia Commercial Enterprises LLC pursuant to Sections 197-c and 201 of the New York City Charter for an amendment of the Zoning Map, Section No. 16a, by establishing within an existing R6 District a C2-3 District bounded by a line 100 feet northeasterly of Union Street, a line 100 feet northwesterly of Columbia Street, Union Street, and a line 150 feet northwesterly of Columbia Street, as shown on a diagram (for illustrative purposes only) dated December 15, 2008.

#### BOROUGH OF QUEENS Nos. 3 & 4 SPECIAL COLLEGE POINT DISTRICT No. 3

N 090318 ZRQ **CD 7** 

IN THE MATTER OF an application submitted by the Economic Development Corporation pursuant to Section 201 of the New York City Charter for amendments of the Zoning Resolution of the City of New York, concerning the addition of Article XII, Chapter 6 (Special College Point District) and modifications of related sections,

Matter <u>underlined</u> is new, to be added; Matter within # # is defined in Section 12-10; Matter in strikeout is old, to be deleted;

\* indicates where unchanged text appears in the

Zoning Resolution

11-12

### **Establishment of Districts**

In order to carry out the purposes and provisions of this Resolution, the following districts are hereby established:

Establishment of the Special Clinton District

In order to carry out the special purposes of this Resolution as set forth in Article IX, Chapter 6, the #Special Clinton District# is hereby established.

Establishment of the Special College Point District

In order to carry out the special purposes of this Resolution Point District# is hereby established.

## 12-10

### **DEFINITIONS**

Special Clinton District

The "Special Clinton District" is a Special Purpose District designated by the letters "CL" in which special regulations set forth in Article IX, Chapter 6, apply. The #Special Clinton District# appears on the #zoning maps# superimposed on other districts and its regulations supplement or supersede those of the districts on which it is superimposed.

Special College Point District

The "Special College Point District" is a Special Purpose District designated by the letters "CP" in which special regulations set forth in Article XII, Chapter 6, apply. The #Special College Point District# appears on the #zoning maps# superimposed on other districts and its regulations supplement or supersede those of the districts on which it is superimposed.

All text is new; it is not underlined

**Article XII - Special Purpose Districts** 

Chapter 6 **Special College Point District** 

#### 126-00 GENERAL PURPOSES

The "Special College Point District" established in this Resolution is designed to promote and protect the public health, safety and general welfare. These general goals include, among others, the following specific purposes, to:

- encourage and retain high performance (a) manufacturing establishments in New York City;
- (b) maintain the high quality business campus environment with landscaped yards within the area known as the College Point Corporate Park; and
- promote the most desirable use of land and thus (c) conserve and enhance the value of land and buildings, and thereby protect the City's tax

#### 126-01

#### **General Provisions**

The provisions of this Chapter shall apply to all #developments#, #enlargements#, alterations and changes of #use# within the #Special College Point District#. The regulations of all other Chapters of this Resolution are applicable, except as superseded, supplemented or modified by the provisions of this Chapter. In the event of a conflict between the provisions of this Chapter and other regulations of this Resolution, the provisions of this Chapter shall control.

#### 126-02

#### **District Plan and Map**

The District Map is located within Appendix A of this Chapter and is hereby incorporated and made part of this Resolution. It is incorporated for the purpose of specifying locations where special regulations and requirements set forth in this Chapter apply.

### Applicability of Article I, Chapter 1

Within the #Special College Point District#, Section 11-15 (Environmental Requirements) shall apply, except that prior to issuing a building permit for any #development#, or for an #enlargement#, #extension# or a change of #use#, on a lot that has an (E) designation for hazardous material contamination, noise or air quality, the Department of Buildings shall be furnished with a report from the Department of Environmental Protection (DEP) of the City of New York, stating:

- in the case of an (E) designation for hazardous material contamination, that environmental requirements related to the (E) designation have been met for that lot; or
- (b) in the case of an (E) designation for noise or air quality, that the plans and drawings for such #development# or #enlargement# will result in compliance with the environmental requirements related to the (E) designation.

### SPECIAL USE REGULATIONS

The #use# regulations of the underlying district are modified as set forth in this Section, inclusive.

### 126-11

## **Recreational Uses**

The regulations of Section 42-10 (USES PERMITTED AS-OF-RIGHT), shall be modified to allow the following uses asof-right within the #Special College Point District#:

From Use Group 4A:

Non-commercial recreation centers

From Use Group 4B:

Golf courses

Outdoor tennis courts or ice skating rinks, provided that all lighting shall be directed away from nearby #residential zoning lots#

#Public parks#, playgrounds or private

From Use Group 4C: rv uses#

### 126-12

### **Performance Standards**

Section 42-20 (PERFORMANCE STANDARDS) shall be modified so that the performance standards of an M1 District apply throughout the #Special College Point District#.

### 126-13

### **Enclosure Regulations**

The following provisions supersede Sections 42-41 (Enclosure of Commercial or Manufacturing Activities) and 42-42 (Enclosure or Screening of Storage).

All #commercial# or #manufacturing uses# established by a #development#, #enlargement#, #extension#, or change of #use#, including storage of materials or products, shall be subject to the provisions of this Section, inclusive. With respect to the #enlargement# or #extension# of an existing #use# or storage of materials or products, such provisions shall apply to the #enlarged# or #extended# portion of such #use# or storage

However, these provisions shall not apply to open parking and loading areas as specifically provided in Sections 44-11 (General Provisions) and 44-51 (Permitted Accessory Off-Street Loading Berths).

### 126-131

Special enclosure regulations for specific uses

The following #uses#, including all storage of materials or products, shall be located within a #completely enclosed building#:

From Use Group 17 A:

Produce or meat markets, wholesale

#### From Use Group 18A:

Incineration or reduction of garbage, offal or dead animals

Radioactive waste disposal services involving the handling or storage of radioactive waste

Sewage disposal plants

Stock yards or slaughtering of animals or poultry

Dumps, marine transfer stations for garbage or slag piles

Electric power or steam generating plants

#### From Use Group 18B:

Explosives storage, when not prohibited by other ordinances Junk or salvage establishments, including auto wrecking or similar establishments Scrap metal, junk, paper or rags storage, sorting, or baling

All #commercial# or #manufacturing uses# specified in this Section 126-131 shall be permitted, provided the Chairperson  $\,$ of the City Planning Commission certifies that such #uses# comply with the provisions of this Chapter. A site plan indicating the distribution of #bulk#, #uses#, planting areas and planting types shall be submitted to the Commission. Such submission shall be referred to the applicable Community Board for review and comment for a period of no less than 30 days prior to such certification.

#### Enclosure regulations in the M1-1 district

All #uses#, except storage of materials or products, shall be located within #completely enclosed buildings#; however, #commercial uses# may be located within #buildings# which are #completely enclosed# except for store fronts or store windows which may be opened to serve customers outside the #building#. Recreational uses permitted pursuant to Section 126-11 (Recreational Uses) shall be permitted as open or enclosed #uses#.

#### 126-133

#### Enclosure regulations in the M2-1 district near residence districts

All #uses#, except storage of materials or products, within 300 feet of a #Residence District# boundary shall be located within #completely enclosed buildings#; however, #commercial uses# may be located within #buildings# which are #completely enclosed# except for store fronts or store windows which may be opened to serve customers outside the #building#. Recreational uses permitted pursuant to Section 126-11 (Recreational Uses) shall be permitted as open or enclosed #uses#.

## 126-134

### Enclosure of storage in the M1-1 district near residence districts

All storage of materials or products within 200 feet of a #Residence District# boundary shall be located within #completely enclosed buildings#.

### 126-135

#### Screening of storage in the M2-1 district near residence districts

Within 200 feet of a #Residence District# boundary, open storage of materials or products shall be permitted only if effectively screened by a solid wall or fence (including solid entrance and exit gates) at least eight feet in height.

In addition, such solid wall or fence:

- shall not be located within a #front yard#; (a)
- (b) shall be maintained in good condition at all times;
- (c) shall have no #signs# hung or attached thereto other than those permitted in Section 42-52(Permitted Signs).

### 126-136

### Screening of storage

At a distance greater than 200 feet from a #Residence District# boundary, the open storage of materials or products, where permitted, shall be screened from all adjoining #zoning lots#, including #zoning lots# situated across a #street#, by

- a strip at least four feet wide, densely planted with (a) shrubs or trees which are at least four feet high at the time of planting and which are of a type which may be expected to form a year-round dense screen at least six feet high within three years; or
- (b) a wall or barrier or uniformly painted fence of fireresistant material, at least six feet but not more than eight feet above finished grade. Such wall, barrier, or fence may be opaque or perforated, provided that not more than 50 percent of the face is open.

In addition, such screening provided pursuant to paragraphs (a) or (b):

- (1) shall not be located within a #front yard#;
- (2)shall be maintained in good condition at all times;
- (3) may be interrupted by normal entrances or exits; and

(4) shall have no #signs# hung or attached thereto other than those permitted in Section 42-52 (Permitted Signs).

#### 126-14

#### Sign Regulations

Within the #Special College Point District#, no #advertising signs# shall be permitted. #Signs# may be #illuminated# but not #flashing#. The provisions of Section 32-67 (Special Provisions Applying Along District Boundaries) shall not apply for #zoning lots# with frontage on the Whitestone Expressway.

No #sign# displayed from the wall of a #building or other structure# shall extend above the parapet wall or roof of such #building or other structure#, and no #signs# shall be permitted on the roof of any #building#.

#### 126-141

#### Special sign regulations in the M2-1 district

In the M2-1 District, only non-#illuminated signs# and #signs with indirect illumination# are permitted. The surface area of all #signs# on a #zoning lot# shall be limited to:

- (a) one #sign# displayed from the wall of a #building# limited to 1.5 square feet of #surface area# for each linear foot of #street wall# or 150 square feet, whichever is less, and further provided that such #signs# shall not exceed a height of 8 feet, and shall not extend to a height greater than 20 feet above #curb level#; and
- (b) one #sign# not affixed to a #building# limited to one square foot of #surface area# for each 200 square feet of #street wall# or 30 square feet, whichever is less, and further provided that such #signs# shall not exceed a height of five feet above #curb level#.

#### 126-20

### SPECIAL BULK REGULATIONS

The #bulk# regulations of the underlying district are modified as set forth in this Section, inclusive.

#### 106 01

#### **Street Tree Planting**

Within the #Special College Point District#, all #developments#, or #enlargements# of 20 percent or more in #floor area#, shall provide #street# trees in accordance with Section 26-41 (Street Tree Planting). In addition, any #building# where 20 percent or more of the #floor area# is converted from a #manufacturing use# to a #commercial# or #community facility use# shall provide #street# trees in accordance with Section 26-41. The #street# frontage used to calculate the number of required trees may exclude the #street# frontage occupied by curb cuts serving #uses# listed in Use Groups 16B, 16C, 16D, 17 and 18.

### 126-22

### Floor Area Ratio

Within the #Special College Point District#, the #floor area ratio# permitted for #commercial#, #community facility# or #manufacturing uses#, separately or in combination, shall be 1.0.

However, within the M2-1 District south of  $30^{\mbox{th}}$  Avenue and its prolongation:

- (a) for portions of #zoning lots# within 600 feet of College Point Boulevard, where such #zoning lot# has frontage on College Point Boulevard, or
- (b) for #zoning lots# with frontage on the Whitestone Expressway,

the maximum #floor area ratio# for #commercial#, #community facility# or #manufacturing uses#, separately or in combination, shall be as permitted in the underlying district.

### 126-23

### **Modification of Yard Regulations**

### 126-231

### Minimum required front yards

#Front yards# shall be provided with a depth of 15 feet, except for:

- (a) #zoning lots# with frontage along the Whitestone Expressway, where #front yards# shall be provided with a depth of 20 feet; and
- (b) #corner lots#, where one front yard may have a depth of 10 feet.

### 126-232

### Minimum required side yards

 $\# Side\ yards\#\ \bar{shall}\ be\ provided\ with\ a\ width\ of\ 10$  feet.

### 126-233

### Special provisions along district boundaries

The following regulations shall supplement the provisions of Section 43-30 (Special Provisions Applying along District Boundaries).

- (a) Sections 43-301 (Required yards along district boundary coincident with side lot line of zoning lot in an R1, R2, R3, R4 or R5 District) and 43-303 (Required yards along district boundary coincident with side lot line of zoning lot in a Manufacturing District) shall be modified so that an open area not higher than #curb level# and at least 20 feet wide shall be provided within the #Manufacturing District# on any #zoning lot# which is within 25 feet of a #residence district#.
- (b) Within the areas depicted on the Special College Point District Map as 60-foot buffer areas, an open area not higher than #curb level# and at least 60

feet wide, or where such open area is adjacent to a #street#, a #front yard# not higher than #curb level# at least 60 feet in depth, shall be provided within the #Manufacturing District#. Such open area shall not be used for #accessory# off-street parking, #accessory# off-street loading, or for storage or processing of any kind.

(c) All open areas required pursuant to this Section and Section 43-30 shall be planted, except at entrances to and exits from the #building# and except for access driveways to #accessory# parking and loading areas. In addition, except within #front yards#, there shall be a planting strip at least four feet wide, along the portion of the #lot line# adjoining the #Residence District#, complying with the provisions applicable to Section 126-136 (Screening of storage), provided that paragraph (b) of Section 126-136 shall not be a permitted form of screening.

#### 126-234

#### Planting requirement in front yards

#Front yards# shall be planted, except at entrances to and exits from the #building# and except for access driveways to #accessory# parking and loading areas. #Front yards# shall not be used for #accessory# off-street parking, #accessory# off-street loading, or for storage or processing of any kind.

#### 126-235

#### Storage of materials within yards

Within #side# and #rear yards#, the maximum height of the open storage of materials, where permitted, shall be 12 feet.

#### 126-24

### Height and Setback Regulations

Within the #Special College Point District#, the height and setback regulations of an M1-1 district shall apply.

However, within the M2-1 district south of  $30^{\mbox{th}}$  Avenue and its prolongation:

- (a) for portions of #zoning lots# within 600 feet of College Point Boulevard, where such #zoning lot# has frontage on College Point Boulevard, or
- (b) for #zoning lots# with frontage on the Whitestone Expressway.

the height and setback regulations shall be as permitted in the underlying district.  $\,$ 

### 126-30

## SPECIAL OFF-STREET PARKING AND LOADING REGULATIONS

The off-street parking and loading regulations of the underlying district are modified as set forth in this Section, inclusive.

### 126-31

### Parking Regulations

- (a) #Accessory# off-street parking shall not be permitted within a required #front yard#.
- (b) The provisions of Section 44-21 (General Provisions) pertaining to #accessory# off-street parking spaces for #commercial uses# shall be modified as follows:

Hotels, for the #floor area# used for sleeping accommodations shall be required to provide one parking space per two guest rooms or suites, and for the #floor area# used for meeting halls, auditoriums, eating or drinking places, wedding chapels or banquet halls, or radio or television studios shall be required to provide one parking space per four persons rated capacity

Places of Assembly, for #uses# in parking requirement category D in Use Group 6, 8, 9, 10 or 12, or when permitted by special permit, shall be required to provide one parking space per four persons rated capacity

- (c) For #commercial uses# within the Commercial Areas identified on the Special College Point District Map, the parking requirements of a C4-1 district shall apply.
- (d) Section 37-90 (Parking Lots) shall apply to all #developments# and #enlargements#, as defined in that Section, that provide an open parking area #accessory# to #manufacturing uses# in Use Group 17. Perimeter landscaping required pursuant to Section 37-921 may overlap with required #yards# provided pursuant to Section 126-23 (Modification of Yard Regulations).
- (e) The provisions of Section 44-23 (Waiver of Requirements for Spaces Below Minimum Number) shall only apply to #zoning lots# existing both on (date of adoption) and on the date of application for a building permit.

#### 126-32 Loading Regulations

- (a) Off-street loading berths shall not be permitted between a #street wall# and a #street line#.
- (b) All open off-street loading berths shall be screened from all adjoining #zoning lots# pursuant to the standards of Section 44-585 (Screening).

### 6-33

Curb Cut Restrictions on 15th Avenue

Within the #Special College Point District#, curb cuts shall be prohibited on  $15^{\hbox{th}}$  Avenue.

However, where permitted or required #accessory# off-street parking and loading requirements apply in a location where such curb cuts are prohibited, a curb cut may be allowed, provided that the City Planning Commission certifies to the Commissioner of Buildings that such #zoning lot# has access to the #street# only through such prohibited location and that such curb cut shall be no greater than 20 feet in width.

An application to the City Planning Commission for certification respecting such curb cut shall be accompanied by a site plan drawn to a scale of at least one sixteenth inch to a foot, showing the size and location of the proposed curb cut.

#### 126-40 SPECIAL APPROVALS

#### 126-41

#### **Modification of Planting Requirements**

The requirements of Section 126-234 (Planting requirement) and paragraph (c) of Section 126-233 (Special provisions along district boundaries) may be waived in whole or in part if the Commissioner of Buildings certifies that such requirements are unfeasible due to unique geological conditions such as excessive subsurface rock conditions, underground municipal infrastructure, or a City, State or Federal mandated brownfield remediation that requires the site to be capped.

Such waiver shall be based on a report prepared by a licensed engineer that such conditions exist.

#### 126-42

### Authorization for Reduction of Required Parking

Within the Commercial Areas identified on the Special College Point District Map, the Commission may authorize a reduction of the parking requirement of Section 44-21 (General Provisions) and paragraphs (b) and (c) of Section 126-31 (Parking Regulations) by an amount not to exceed 50 percent, provided that the Commission finds that the proposed parking is sufficient for the #use# proposed.

#### **126-4**3

#### Special Permit to Modify Use or Bulk Regulations

For any #development#, #enlargement#, alteration or change of #use# on a #zoning lot# within the #Special College Point District#, the City Planning Commission may permit modification of the #use# or #bulk# regulations, except #floor area ratio# provisions, provided the Commission shall find that such:

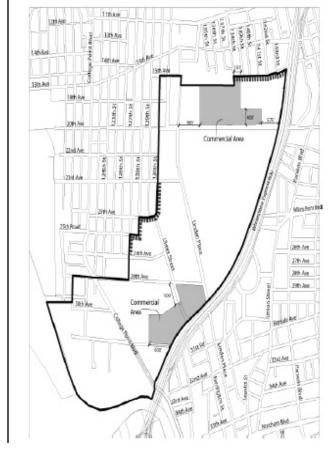
- (a) modification will aid in achieving the general purposes and intent of the Special District;
- (b) #use# modification is necessary for, and the only practicable way to achieve, the programmatic requirements of the #development#;
- (c) #bulk# modifications will enhance the distribution of #bulk# on the #zoning lot#;
- (d) #bulk# modifications will permit adequate access of light and air to surrounding #streets# and properties; and
- (e) #development# or #enlargement# will relate harmoniously to the character of the surrounding area.

The Commission may prescribe appropriate conditions and safeguards to minimize adverse effects on the character of the surrounding area.

#### Appendix A Special College Point District Map

Appendix : Special College Point District

- Special College Point District
- IIIIII 60 wide buffer



#### C 090319 ZMQ

IN THE MATTER OF an application submitted by the **Economic Development Corporation pursuant to Sections** 197-c and 201 of the New York City Charter for an amendment of the Zoning Map, Section Nos. 7b & 10a:

**CD 7** 

- changing from an M3-1 District to an M1-1 District property bounded by a line perpendicular to the southwesterly street line of Ulmer Street distant 500 feet southeasterly (as measured along the street line) from the point of intersection of the southerly street line of 28th Avenue and the southwesterly street line of Ulmer Street, the centerline of former 131st Street, 31st Avenue, and a line perpendicular to the northerly street line of 31st Avenue distant 650 feet westerly (as measured along the street line) from the point of intersection of the northwesterly street line of Whitestone Expressway and the northerly street line of  $31^{\mathrm{st}}$
- changing from an M1-1 District to an M2-1 District 2. property bounded by:
  - 20th Avenue, a line 700 feet northwesterly of Whitestone Expressway, a line 600 feet northeasterly of Linden Place, a line 400 feet northwesterly of Whitestone Expressway, 28th Avenue and its easterly centerline prolongation, 127th Street and its southerly centerline prolongation, the centerline of former 25th Road, the centerline of former 128th Street, 25th Avenue, and 130th Street;
  - 28th Avenue, a line 160 feet northeasterly b. of College Point Boulevard, 30th Avenue and its easterly and westerly centerline prolongations, the centerline of former 119th Street, a line 100 feet southerly of 29th Avenue, and 120th Street; and
  - 31st Avenue, the northwesterly service c. road of the Whitestone Expressway, and the centerline of former 131st Street;
- changing from an M3-1 District to an M2-1 District 3. property bounded by 28th Avenue, Ulmer Street, a line perpendicular to the southwesterly street line of Ulmer Street distant 500 feet southeasterly (as measured along the street line) from the point of intersection of the southerly street line of 28th Avenue and the southwesterly street line of Ulmer Street, a line perpendicular to the northerly street line of 31st Avenue distant 650 feet westerly (as measured along the street line) from the point of intersection of the northwesterly street line of Whitestone Expressway and the northerly street line of 31st Avenue, 31st Avenue, the centerline of former 131st Street, the northwesterly service road of the Whitestone Expressway, College Point Boulevard, the northwesterly service road of the Whitestone Expressway, a U.S. Pierhead and Bulkhead Line, a U.S. Pierhead Line, 29th Avenue and its westerly centerline prolongation, 119th Street, the centerline of former 119th Street and its northwesterly prolongation, 30th Avenue and its westerly and easterly centerline prolongations, and a line 160 feet northeasterly of College Point Boulevard; and
- establishing a Special College Point District 4. bounded by 15th Avenue and its easterly centerline prolongation, the easterly street line of 132nd Street, the southerly boundary line of Frank Golden Memorial Park, the westerly street line of former 138th Street, the westerly street line of 138th Street, 15th Avenue and its westerly centerline prolongation, the northwesterly service road of Whitestone Expressway, College Point Boulevard, the northwesterly service road of Whitestone Expressway, a U.S. Pierhead and Bulkhead Line. a U.S. Pierhead Line, 29th Avenue and its westerly centerline prolongation, 119th Street, a line 100 feet southerly of 29th Avenue, 120th Street, 28th Avenue, 127th Street and its southerly centerline prolongation, the centerline of former 25th Road. the centerline of former 128th Street, 25th Avenue, and 130th Street;

Borough of Queens, Community District 7, as shown on a diagram (for illustrative purposes only), dated February 17,

#### BOROUGH OF STATEN ISLAND No. 5

#### CROSS ACCESS CONNECTION TEXT CHANGE CD 1, 2, 3 N 090185 ZRR

IN THE MATTER OF an Application submitted by the Department of City Planning pursuant to Section 201 of the New York City Charter, for an amendment to the Zoning Resolution of the City of New York, relating to Article III, Chapter 6, (Cross Access Connections in the Borough of Staten Island), Article IV, Chapter 4 (Cross Access Connections in the Borough of Staten Island), Article X, Chapter 7 (Planting and screening for open parking areas) concerning establishment of Cross Access Connections in the Borough of Staten Island:

Matter in <u>underline</u> is new, to be added; Matter in strikeout is to be deleted; Matter with # # is defined in Section 12-10;  $^{st}$  indicates where unchanged text appears in the **Zoning Resolution** 

\*

Article III

Chapter 6 **Accessory Off-Street Parking and Loading Regulations** 

36-50

ADDITIONAL REGULATIONS FOR PERMITTED OR REQUIRED ACCESSORY OFF-STREET PARKING SPACES

#### **36-58**

#### Parking Lot Maneuverability and Curb Cut Regulations

C1 C2 C3 C4 C5 C6 C7 C8

following table.

A

(b) Parking Lot Maneuverability All open parking areas shall comply with the maneuverability standards set forth in the

В

 $\mathbf{C}$ 

D

22'-0"

Angle of Park	Minimum length	Minimum Width	Minimum <del>Aisle</del> Travel Lane	Minimum Turnaround
0*	8'-6"	20'-0"	13'-2"	NA
0**	8'-6"	20'-0"	23'-3"	NA
45	17'-1"	8'-6"	12'-10"	18'-0"
50	17'-8"	8'-6"	13'-2"	17'-6"
55	18'-1"	8'-6"	13'-7"	17'-3"
60	18'-5"	8'-6"	14'-6"	17'-0"
65	18'-7"	8'-6"	15'-4"	17'-3"
70	18'-8"	8'-6"	16'-5"	17'-6"
75	18'-7"	8'-6"	17'-10"	18'-0"

- Figures given are for one-way traffic
- \*\* Figures given are for two-way traffic

#### Cross Access Connections in the Borough of Staten **Island**

In the Borough of Staten Island, in the districts indicated, existing or new open parking lots adjacent to one another on the same or separate #zoning lots# shall be required to provide vehicular passageways between such open parking lots. Such vehicular passageways are hereinafter referred to as "cross access connections", and shall be provided in  $\underline{accordance\ with\ the\ requirements\ of\ this\ Section\ .}$ 

#### **36-591 Applicability and location**

Cross access connections shall be required for:

- <u>(a)</u> #developments# where at least 70 percent or more of the #floor area# on the #zoning lot# is occupied by a #commercial# or #community facility use# with an open parking lot that has 18 or more #accessory# parking spaces or is greater than 6,000 square feet in area;
- <u>(b)</u> #enlargements# on a #zoning lot# with an open parking lot that has 18 or more #accessory# parking spaces or is greater than 6,000 square feet in area; or
- #zoning lots# where the number of parking spaces <u>(c)</u> #accessory# to #commercial# or #community facility uses# is increased and such increase results in at least 18 parking spaces or more than 6,000 square feet of open parking lot area.

Such #developments#, #enlargements# or #zoning lots# shall provide a cross access connection at each #zoning lot line#, or other boundary between properties on the same #zoning lot#, that is contiguous for a distance of at least 60 feet with an adjoining #zoning lot# or boundary between separate parking lots on the same #zoning lot#, within a C4-1, C8 or Manufacturing District.

All cross access connections shall be shown on the site plan required pursuant to Section 36-58 (Parking Lot Maneuverability and Curb Cut Regulations), cert pursuant to Section 36-592 and constructed at the time of #development#, #enlargement# or increase in the number of

### Certification of cross access connections

No excavation, foundation or building permit shall be issued for any #development# or #enlargement# requiring a cross access connection, and no certificate of occupancy shall be amended for any increase in the number of parking spaces requiring a cross access connection until the Chairperson of the City Planning Commission certifies to the Department of Buildings that each required cross access connection:

- is a minimum of 22 feet in width as measured along a #lot line# or boundary between separate properties when located on the same #zoning lot#, and at least 23 feet from any #street line#;
- <u>(b)</u> is an extension of a travel lane of the subject open parking lot and;
  - aligns with any previously certified cross access connection for an adjacent open parking lot, or
  - (2)where no previously certified cross access connection exists for an adjacent open parking lot, aligns to the maximum extent

practicable with a travel lane in such adjacent open parking lot.

- <u>(c)</u> has a grade not greater than 15 percent;
- <u>(d)</u> is placed in an area that is not blocked by an existing #building or other structure# that is within 50 feet of the #lot line# or other boundary of the subject property:#
- is placed in an area that will not require the <u>(e)</u> removal of significant natural features such as wetlands or trees with a caliper of six inches or more, on the same #zoning lot# or adjacent #zoning

Furthermore, an easement through all required cross access connections for vehicular and pedestrian passage between and among adjacent parking lots, in a form acceptable to the Department of City Planning, shall be recorded in the Office of the Richmond County Clerk. An easement so recorded shall not become effective unless and until a corresponding easement has been recorded against an adjacent property, whether on the same or adjacent #zoning lot#, pursuant to this Section. Accordingly, if an easement pursuant to this Section has previously been recorded against any adjacent property, the subject easement shall be effective immediately upon recordation. Nothing herein shall be construed to limit the ability of a property owner or lessee to prohibit parking

The Chairperson may relocate a previously-certified cross access connection where such new location is acceptable to the owners of both properties and such connection complies with all requirements of this Section.

The Chairperson, however, shall certify to the Department of Buildings that a cross access connection shall be waived along a #lot line#, or other boundary between separate parking lots when located on the same #zoning lot#, due to the presence of:

- (1) grade changes greater than 15 percent;
- (2)#buildings or other structures# located within 50 feet of the subject #zoning lot# or property, or
- (3) wetlands or trees with a caliper of six inches or

and no alternate location along such #lot line# or other boundary between properties exists.

No screening or landscaping along a #lot line# shall be required in the connection area, and, upon the effective date of the easement, if such cross access connection is in a location that contained required parking spaces, such connection shall be counted as three required parking spaces.

### **36-593**

#### <u>Authorizations for waivers or modifications of cross</u> access connections

The City Planning Commission may authorize modifications or waivers of the requirements of Section 36-59, inclusive, provided the Commission finds that:

- due to the irregular shape of the #zoning lot# or the location of connections along other #lot lines# or boundaries between properties on the same #zoning lot#, it is not possible to design a complying parking lot with a complying cross access connection; or
- site planning constraints necessitate the placement of a new or enlarged #building# against a #lot line# or other boundary between properties that precludes a cross access connection along such #lot line# or boundary, and no other site plan is feasible.

The Commission may request reports from licensed engineers or landscape architects in considering such modifications or waivers.

### Article IV

**Accessory Off-Street Parking and Loading Regulations** 

### ADDITIONAL REGULATIONS FOR PERMITTED OR REQUIRED OFF-STREET PARKING SPACES

#### **Cross Access Connections in the Borough of Staten** Island

M1 M2 M3

In the Borough of Staten Island, in the districts indicated, existing or new open parking lots adjacent to one another on the same or separate #zoning lots# shall be required to provide vehicular passageways between such open parking lots. Such vehicular passageways are hereinafter referred to as "cross access connections", and shall be provided in accordance with the requirements of this Section.

### **Applicability and location**

Cross access connections shall be required for:

- #developments# where at least 70 percent or more of the #floor area# on the #zoning lot# is occupied by a #commercial or community facility use# containing an open parking lot that has 18 or more #accessory# parking spaces or is greater than 6,000 square feet in area; or
- #enlargements# on a #zoning lot# with an open parking lot that has 18 or more #accessory# parking spaces or is greater than 6,000 square feet in area; or

#zoning lots# where the number of parking spaces #accessory# to #commercial# or #community facility uses# is increased and such increase results in at least 18 parking spaces or more than 6,000 square feet of open parking lot area.

Such #developments#, #enlargements# or #zoning lots# shall provide a cross access connection at each #zoning lot line# or other boundary between properties that is coincident, for a contiguous distance of at least 60 feet, with an adjoining #zoning lot# or other property on the same #zoning lot# within a C4-1, C8 or Manufacturing District.

All cross access connections shall be shown on the site plan required pursuant to Section 44-47 (Parking Lot Maneuverability and Curb Cut Regulations), certified pursuant to Section 44-492 and constructed at the time of #development#, #enlargement# or increase in the number of parking spaces.

#### <u>44-492</u>

#### Certification of cross access connections

No excavation, foundation or building permit shall be issued for any #development# or #enlargement# requiring a cross access connection, and no certificate of occupancy shall be amended for any increase in the number of parking spaces requiring a cross access connection until the Chairperson of the City Planning Commission certifies to the Department of Buildings that each required cross access connection:

- (a) is a minimum of 22 feet in width as measured along a #lot line# or boundary between separate properties when located on the same #zoning lot#, and at least 23 feet from any #street line#;
- is an extension of a travel lane of the subject open <u>(b)</u> parking lot and;
  - aligns with any previously certified cross access connection for an adjacent open parking lot, or
  - (2)where no previously certified cross access connection exists for an adjacent open parking lot, aligns to the maximum extent practicable with a travel lane in such adjacent open parking lot.
- (c) has a grade not greater than 15 percent;
- <u>(d)</u> is placed in an area that is not blocked by an existing #building or other structure# that is within  $\underline{50}$  feet of the #lot line# or other boundary of the subject property;
- is placed in an area that will not require the <u>(e)</u> removal of significant natural features such as wetlands or trees with a caliper of six inches or  $\underline{\text{more}},$  on the same #zoning lot# or adjacent #zoning lots#;

Furthermore, an easement through all required cross access connections for vehicular and pedestrian passage between and among adjacent parking lots, in a form acceptable to the Department of City Planning, shall be recorded in the Office of the Richmond County Clerk. An easement so recorded shall not become effective unless and until a corresponding easement has been recorded against an adjacent property, whether on the same or adjacent #zoning lot#, pursuant to this Section. Accordingly, if an easement pursuant to this Section has previously been recorded against any adjacent property, the subject easement shall be effective immediately <u>upon recordation. Nothing herein shall be construed to limit</u> the ability of a property owner or lessee to prohibit parking by non-customers.

The Chairperson may relocate a previously-certified cross access connection where such new location is acceptable to the owners of both properties and such connection complies with all requirements of this Section.

The Chairperson, however, shall certify to the Department of Buildings that a cross access connection shall be waived along a #lot line#, or other boundary between separate parking lots when located on the same #zoning lot#, due to the presence of:

- grade changes greater than 15 percent;
- #buildings or other structures# located within 50 feet of the subject #zoning lot# or property, or
- (3)wetlands or trees with a caliper of six inches or

and no alternate location along such #lot line# or other boundary between properties exists.

No screening or landscaping along a #lot line# shall be required in the connection area, and, upon the effective date of the easement, if such cross access connection is in a location that contained required parking spaces, such connection shall be counted as three required parking spaces.

### <u>44-493</u>

#### Authorization for modification or waiver of cross access connections

The City Planning Commission may authorize modifications or waivers of the requirements of Section 44-49, inclusive, provided the Commission finds that:

- due to the irregular shape of the #zoning lot# or the  $\underline{location\ of\ connections\ along\ other\ \#lot\ lines\#\ or}$ other boundaries between properties, it is not possible to design a parking lot with a complying cross access connection; or
- site planning constraints necessitate the placement of a new or #enlarged building# against a #lot line#

or other boundary between properties that precludes a cross access connection along such #lot line# or boundary, and no other site plan is feasible.

The Commission may request reports from licensed engineers or landscape architects in considering such modifications or waivers.

### ARTICLE X

### Chapter 7

Special South Richmond Development District

#### 107-40

SPECIAL USE, BULK AND PARKING REGULATIONS

Planting and screening for open parking areas

(b) Screening requirements

> The parking area shall be screened from all adjoining #zoning lots# or #streets# by a perimeter landscaped area at least seven four feet in width, and all adjoining #streets# by a perimeter landscaped area at least seven feet in width. Such perimeter landscaped area may be interrupted only by vehicular entrances and exits. Sidewalks that provide a direct connection between the public sidewalk and a pedestrian circulation route within the parking area may also interrupt a perimeter landscaped area.

All screening areas shall comply with the provisions of paragraphs (a), (b) and (c) of Section 37-921 (Perimeter landscaping), except that the number of trees shall be as set forth in this Section.

In addition, such screening shall be maintained in good condition at all times and may be interrupted by normal entrances and exits.

#### BOROUGH OF THE BRONX Nos. 6, 7 & 8 LOWER CONCOURSE REZONING No. 6

#### C 090166 MMX

IN THE MATTER OF an application, submitted by the Department of City Planning and the Department of Parks & Recreation, pursuant to Sections 197-c and 199 of the New York City Charter, for an amendment to the City Map involving:

- the establishment of a waterfront Park in an area bounded by Major Deegan Boulevard, the Harlem River, and the extensions of East 144th Street and East 146th Street;
- and any acquisition or disposition of real property related thereto,

in accordance with Map No. 13124 dated January 29, 2009 and signed by the Borough President.

Resolution for adoption scheduling April 1, 2009 for a public hearing.

### No. 7

### N 090302 ZRX

IN THE MATTER OF an application submitted by the Department of City Planning pursuant to Section 201 of the New York City Charter, for an amendment of the Zoning Resolution of the City of New York, relating to Article VI, Chapter 2 (Special Regulations Applying in the Waterfront Area); Article VIII, Chapter 7 establishing the Special Harlem River Waterfront District; and Article XII, Chapter 3 (Special Mixed Use District) specifying a Special Mixed Use District (MX-13) and amending related sections of the Zoning Resolution, Community District 1, Borough of The Bronx.

Matter in <u>underline</u> is new, to be added; Matter in strikeout is to be deleted; Matter with # # is defined in Section 12-10; \* indicates where unchanged text appears in the **Zoning Resolution** 

## Article I

### **General Provisions**

### Chapter 1

Title, Establishment of Controls and Interpretation of Regulations

### 11-12

## **Establishment of Districts**

Establishment of the Special Grand Concourse Preservation District

Establishment of the Special Harlem River Waterfront

In order to carry out the special purposes of this Resolution as set forth in Article VIII Chapter 7, the #Special Harlem River Waterfront District# is hereby established.

### Chapter 2

Construction of Language and Definitions

#### 12-10 **DEFINITIONS**

#### \* \* \*

Special Harlem River Waterfront District The "Special Harlem River Waterfront District" is a Special Purpose District designated by the letter "HRW" in which special regulations set forth in Article IX Chapter 7 apply. The #Special Harlem Waterfront District# appears on the #zoning maps# superimposed on other districts and its regulations supplement and supersede those of the districts on which it is superimposed.

### Article II

**Residence District Regulations** 

#### Chapter 3

**Bulk Regulations for Residential Buildings in Residence Districts** 

#### 23-144

In designated areas where the Inclusionary Housing Program is applicable

In #Inclusionary Housing designated areas#, as listed in the following table, the maximum permitted #floor area ratios# shall be as set forth in Section 23-942 (In Inclusionary Housing designated areas). The locations of such districts are specified in Section 23-922 (Inclusionary Housing designated

Community District Zoning District

Community District 1, Bronx	R6A, R7-2, R7A, R7X,
	<u>R8A</u>
Community District 1, Brooklyn	R6 R6A R6B R7A
Community District 2, Brooklyn	R7A
Community District 3, Brooklyn	R7D
Community District 7, Brooklyn	R8A
Community District 6, Manhattan	R10
Community District 7, Manhattan	R9A
Community District 2, Queens	R7X

### 23-90

#### INCLUSIONARY HOUSING

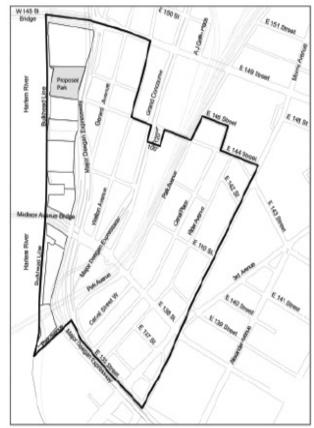
### 23-922

### Inclusionary housing designated areas

The Inclusionary Housing Program shall apply in the following areas:

### \* \* \*

(17)In Community District 1, in the Borough of the Bronx, in the R6A, R7-2, R7A, R7X and R8A Districts within the areas shown on the following Map 17:



Map 17. Portion of Community District 1, Brons

### Article IV

**Manufacturing District Regulations** 

## Chapter 2

Use Regulations

USES PERMITTED AS-OF-RIGHT

### 42-12

Use Groups 3A, 6A, 6B, 6D, 6F, 7B, 7C, 7D, 7E, 8, 9B, 9C, 10A, 10B, 10C, 11, 12A, 12C, 12D, 12E, 13, 14 and 16

Use Group 3A shall be limited to Museums that are ancillary to existing Motion Picture Production Studios or Radio or Television Studios, provided they are located within 500 feet of such studios and do not exceed 75,000 square feet of #floor Use Groups 6A except that foodstores, including supermarkets, grocery stores, or delicatessen stores, shall be limited to 10,000 square feet of #floor area# per establishment, 6B, 6D, 6F, 7B, 7C, 7D, 7E, 8, 9B, 9C, 10A, 10B, 10C, 11, 12A, 12C, 12D, 12E, 13, 14 and 16 as set forth in Sections 32-15 to 32-23, inclusive, and Section 32-25. However, in Community District 1, in the Borough of the Bronx, in M1-4 Districts, foodstores, including supermarkets, grocery stores, or delicatessen stores, shall not be limited as to #floor area# per establishment.

#### Article VI

Special Regulations Applicable to Certain Areas

#### Chapter 2

Special Regulations Applying in the Waterfront Area

\* \* \* \* **62-80** 

WATERFRONT ACCESS PLANS

~ ~

### **Borough of The Bronx**

The following Waterfront Access Plans are hereby established within the Borough of the Bronx. All applicable provisions of Article VI, Chapter 2, remain in effect within the areas delineated by such plans, except as expressly set forth otherwise in the plans:

BX-1: Harlem River, in the #Special Harlem River
Waterfront District#, as set forth in Section 87-60
(Harlem River Waterfront Access Plan).

Note: All text in Article VIII, Chapter 7 is new; it is not underlined.

Article VIII Special Purpose Districts Chapter 7 Special Harlem River Waterfront District

#### 87-00 GENERAL PURPOSES

The "Special Harlem River Waterfront District" established in this Resolution is designed to promote and protect public health, safety and general welfare. These general goals include, among others, the following specific purposes:

- maintain and reestablish physical and visual public access to and along the waterfront;
- (b) create a lively and attractive built environment that will provide amenities and services for the use and enjoyment of area residents, workers and visitors:
- (c) promote the pedestrian orientation of ground floor uses in appropriate locations, and thus safeguard a traditional quality of higher density areas of the City:
- encourage well-designed new development that complements the built character of the neighborhood;
- take advantage of the Harlem River waterfront and provide an open space network comprised of parks, public open space and public access areas;
- (f) provide flexibility of architectural design within limits established to assure adequate access of light and air to streets and public access areas, and thus to encourage more attractive and economic building forms; and
- (g) promote the most desirable use of land and building development in accordance with the District Plan for the Harlem River Waterfront.

### 87-01

## **General Provisions**

In harmony with the general purpose and intent of this Resolution and the general purposes of the #Special Harlem River Waterfront District#, the regulations of the #Special Harlem River Waterfront District # shall apply to all #developments#, #enlargements#, alterations and changes of #use# within the #Special Harlem River Waterfront District#, except as otherwise provided in this Chapter. The regulations of all other Chapters of this Resolution are applicable, except as superseded, supplemented or modified by the provisions of this Chapter. In the event of a conflict between the provisions of this Chapter and other regulations of this Resolution, the provisions of this Chapter shall control.

### 87-02

### District Plan and Maps

Danial 1.

The regulations of this Chapter are designed to implement the #Special Harlem River Waterfront District# Plan as set forth in the Appendix to this Chapter. The plan area has been divided into parcels consisting of tax blocks and lots as established on (effective date of amendment), as follows:

Parcel 1:	Block 2349, Lot 112
Parcel 2:	Block 2349, Lot 100
Parcel 3:	Block 2349, Lots 46 & 47
Parcel 4:	Block 2349, Lot 38
Parcel 5:	Block 2349, Lot 15
Parcel 6:	Block 2349, Lot 3
Parcel 7:	Block 2323, Lot 43
Parcel 8:	Block 2349, Lot 28
Parcol Q.	Block 2323 Lote 13 & 18

Dlask 0040 Tat 110

The District Plan includes the following maps:

Map 1 #Special Harlem River Waterfront
District# and Parcels
Map 2 Waterfront Access Plan: Public
Access Elements

#### 87-03

### Applicability of Article I, Chapter 1

Within the #Special Harlem River Waterfront District#, Section 11-15 (Environmental Requirements) shall apply, except that prior to issuing a building permit for any #development#, or for an #enlargement#, #extension# or a change of #use#, on a lot that has an (E) designation for hazardous material contamination, noise or air quality, the Department of Buildings shall be furnished with a report from the Department of Environmental Protection of the City of New York stating:

- (a) in the case of an (E) designation for hazardous material contamination, that environmental requirements related to the (E) designation have been met for that lot; or
- (b) in the case of an (E) designation for noise or air quality, that the plans and drawings for such #development# or #enlargement# will result in compliance with the environmental requirements related to the (E) designation.

#### 87-04

#### Applicability of Article VI, Chapter 2

Parcels 1, 2, 3 and 4, as shown on Map 1 (Special Harlem River District and Parcels) shall be considered #waterfront zoning lots#, notwithstanding the mapping of any #streets# on such parcels after (effective date of amendment).

### 87-10

### SPECIAL USE REGULATIONS

The #use# regulations of the underlying districts are modified in Sections 87-11 through 87-26, inclusive.

As used in this Section, "ground floor level" shall mean the finished floor level within five feet of an adjacent public sidewalk or any other #publicly accessible open area#.

#### 87-11

### **Location of Commercial Space**

The provisions of Section 32-422 (Location of floors occupied by non-residential uses) shall apply to all #mixed buildings# and are hereby modified to permit #residential uses# on the same #story# as a non-#residential use# provided no access exists between such #uses# at any level containing #residences# and provided any non-#residential uses# are not located directly over any #residential use#. However, such non-#residential uses# may be located over a #residential use# by authorization of the City Planning Commission upon a finding that sufficient separation of #residential uses# from non-#residential uses# exists within the #building#.

#### 87-12 Streetscape Regulations

(a) Ground floor #use#

All #uses# shall have a depth of at least 25 feet from #building walls# facing a #shore public walkway#, #park# or #upland connection#. Lobbies and entrances may not occupy more than 20 feet or 25 percent of the such #building wall# width, whichever is less. The level of the finished ground floor shall be located not higher than two feet above nor lower than two feet below the as-built level of the adjacent public sidewalk or other #publicly accessible open area#.

For #buildings# on Parcels 1 through 6 that face a #shore public walkway#, #park# or #upland connection#, not less than 20 percent of the ground floor level #floor area# of such portions of #buildings#, to a depth of 25 feet shall consist of #uses# from Use Groups 6A, 6C, 6F, 8A, 8B and 10A, as set forth in Article III, Chapter 2.

(b) Transparency

Any #building wall# containing ground floor level #commercial# and #community facility uses# that faces a #shore public walkway#, #park# or #upland connection# shall be glazed with transparent materials which may include show windows, glazed transoms or glazed portions of doors. Such glazing shall occupy at least 70 percent of the area of each such ground floor level #building wall#, measured to a height of 10 feet above the level of the adjoining public sidewalk or other #publicly accessible open area# or #base plane#, whichever is higher. Not less than 50 percent of the area of each such ground floor level #building wall# shall be glazed with transparent materials and up to  $20\,$ percent of such area may be glazed with translucent materials.

(c) Security Gates

All security gates that are swung, drawn or lowered to secure commercial or community facility premises shall, when closed, permit visibility of at least 75 percent of the area covered by such gate when viewed from the #street# or #publicly accessible open area#, except that this provision shall not apply to entrances or exits to parking garages

### 87-20

### SPECIAL FLOOR AREA REGULATIONS

The #Special Harlem River Waterfront District# shall be an #Inclusionary Housing designated area#, pursuant to Section 12-10 (DEFINITIONS), for the purpose of making the

Inclusionary Housing Program regulations of Section 23-90 (INCLUSIONARY HOUSING), inclusive, applicable as modified within the Special District.

#### 87-21

#### **Special Residential Floor Area Regulations**

The base #floor area ratio# for any #zoning lo# containing #residences# shall be 3.0. Such base #floor area ratio# may be increased to a maximum of 4.0 through the provision of #lower income housing# pursuant to the provisions for #Inclusionary Housing designated areas# in Section 23-90 (INCLUSIONARY HOUSING), except that the height and setback regulations of paragraph (b) of Section 23-942 (In Inclusionary Housing designated areas) shall not apply. In lieu thereof, the height and setback regulations of this Chapter shall apply.

#### 87-22

#### Special Retail Floor Area Requirement

For each square foot of commercial #floor area# in a #building# from the #uses# listed in paragraph (a) of this Section, an equal or greater amount of #residential#, #community facility# or #commercial floor area# from #uses# listed in paragraph (b) of this Section shall be provided.

(a) Use Groups 6A and 6C, except for:

Docks for ferries, other than #gambling vessels#, limited to an aggregate operational passenger load, per #zoning lot#, of 150 passengers per half hour, and Docks for water taxis with vessel capacity limited to 99 passengers, and Docks or mooring facilities for noncommercial pleasure boats;

The following from Use Group 10:

Carpet, rug, linoleum or other floor covering stores, with no limitation on #floor area# per establishment Clothing or clothing accessory stores, with no limitation on #floor area# per establishment Department stores Dry goods or fabric stores, with no limitation on #floor area# per establishment

Carpet, rug, linoleum or other floor covering stores, with no limitation on #floor area# per establishment Clothing or clothing accessory stores, with no limitation on #floor area# per

establishment Department stores Dry goods or fabric stores, with no limitation on #floor area# per

The following from Use Group 12:

Billiard parlor or pool halls
Bowling alleys or table tennis halls, with
no limitation on number of bowling lanes
per establishment
Eating or drinking establishments with
entertainment and a capacity of more
than 200 persons, or establishments of

any capacity with dancing

The following retail establishments:

establishment

Antique stores
Art gallery, commercial
Book stores
Candy or ice cream stores
Cigar and tobacco stores
Delicatessen stores
Drug stores
Gift shops
Jewelry or art metal craft shops
Music stores
Photographic equipment stores
Record stores
Stationery stores
Toy stores

(b) All #residential uses# in Use Groups 1 and 2

All #community facility uses# from Use Group 3, 4A, and 4B, except cemeteries

All #commercial uses# from Use Groups 5A, 6B and

However, the City Planning Commission may authorize a modification or waiver of this provision upon finding that such #building# includes:

- (1) a superior site plan that enables safe and efficient pedestrian connectivity to and between establishments and #publicly accessible open areas#;
- (2) a superior parking and circulation plan that reduces conflicts between pedestrian and vehicular traffic, minimizes open parking lots, and limits conflicts between curb cuts;
- (3) a design that enhances and is integrated with #publicly accessible open areas# including provision of a public entrance fronting on a #waterfront public access area#;
- $(4) \hspace{1cm} \hbox{a variety of retail establishments; and} \\$
- (5) #uses# that do not unduly affect the #residential uses# in the nearby area or conflict with future land use and development of adjacent areas.

The City Planning Commission may prescribe appropriate conditions and safeguards to minimize adverse effects of any such #uses# on #publicly accessible open areas#.

#### 87-23

#### Special Floor Area Rules for Parcels Containing Newly **Mapped Streets**

In the event that #streets# are mapped on Parcels 1, 2, 3 and 4 after (effective date of amendment), the area within such #streets# may continue to be considered part of the #zoning lot# for the purposes of applying all #use# and #bulk# regulations of the Zoning Resolution.

#### **Maximum Width of Establishments**

On Parcels 5 and 6, the width of any ground floor level #commercial# or #community facility# establishments facing a #shore public walkway#, #park# or #upland connection#, shall be limited to 60 feet.

#### 87-25

#### **Location of Building Entrances**

On Parcels 1, 2, 3 and 4, the main front entrance of a #building#, as the term "main front entrance" is used in the New York City Fire Code, Section 502.1 (FRONTAGE SPACE), shall be located facing the #shore public walkway#. On Parcels 1, 3 and 4, such main front entrance of a #building# shall be located no less than 45 feet from an #upland connection# and, on Parcel 2, located no less than 95 feet from a #park#.

## SPECIAL YARD REGULATIONS

Notwithstanding the provisions of Section 62-332 (Rear yards and waterfront yards), #waterfront yards# shall be raised to a level of two feet above the rail platform of the adjacent Oak Point Rail Line, except where deviation is required to meet the grade of an existing adjacent #street#. Underground #uses#, such as parking garages, shall not be allowed in #waterfront yards#.

Parcels 1, 2, 3 and 4 shall be considered #waterfront zoning lots#, notwithstanding any future action in which a #street# is mapped on such #zoning lots#.

#### SPECIAL HEIGHT AND SETBACK REGULATIONS

The underlying height and setback regulations shall not apply. In lieu thereof, the special height and setback regulations of this Section shall apply. The height of all #buildings or other structures# shall be measured from the

For the purposes of applying the #bulk# regulations of this Section 87-40, inclusive, a #shore public walkway#, #park#, #upland connection# or fire apparatus access road, as required by the New York City Fire Code, shall be considered a #street# and its boundary shall be considered a #street

### 87-41

### **Permitted Obstructions**

The provisions of Section 33-42 (Permitted Obstructions) shall apply to all #buildings#, except that elevator or stair bulkheads, roof water tanks, cooling towers or other mechanical equipment (including enclosures), may penetrate a maximum height limit, provided that either:

- (a) the product, in square feet, of the #aggregate width of street walls# of such obstructions facing each #street# frontage, times their average height, in feet, shall not exceed a figure equal to eight times the width, in feet, of the #street wall# of the #building# facing such frontage; or
- (b) the #lot coverage# of all such obstructions does not exceed 20 percent of the #lot coverage# of the #building#, and the height of all such obstructions does not exceed 40 feet. In addition, dormers may penetrate a maximum base height in accordance with the provisions of paragraph (c) of Section 23-621 (Permitted obstructions in certain districts).

### Street Wall Location and Building Base

#Street wall# location

The #street wall# of the #development# or #enlargement# shall be located within five feet of the #street line# and extend along the entire frontage of the #zoning lot#, except that:

- (1) ground floor level recesses up to three feet deep shall be permitted for access to building entrances; and
- (2)to allow for corner articulation, the #street wall# may be located anywhere within an area bounded by intersecting #street lines# and lines 15 feet from and parallel to such #street lines#; and
- (3) for #buildings# that are required to locate the main front entrance facing a #shore public walkway#, pursuant to Section 87-26 (Location of Building Entrances), no portion of the #street wall# containing such entrance shall be closer to the #shore public walkway# than the main front entrance; and
- no portion of a #building# facing a #shore (4) public walkway#, except on Parcel 1, shall exceed a width of 300 feet.
- (b) Minimum and Maximum Base Heights

The #street wall# of a #development# or #enlargement# shall rise without setback to a minimum base height of six #stories# or 60 feet, or

the height of the #building#, whichever is less, and a maximum base height of eight #stories# or 85 feet, whichever is less, before a setback is required. However, on Parcels 5 and 6, for #street walls# facing a #shore public walkway#, the minimum base height shall be 20 feet and the maximum base height shall be four #stories# or 40 feet, whichever is less, before a setback is required. Any portion of a #building or other structure# that does not exceed such maximum base heights shall hereinafter be referred to as a "building base".

All portions of #buildings# that exceed the maximum base heights set forth in this paragraph, (b), shall be set back from the #street wall# of the #building# at least ten feet along a #shore public walkway#, #park# and Exterior Street, and at least 15 feet along an #upland connection#.

For #developments# or #enlargements# that exceed a height of eight #stories# or 85 feet, except on Parcels 5, 6, 7 and 9, not more than 40 percent of the #aggregate width of street walls# facing a #shore public walkway# shall rise without setback to at least a height of six #stories# or 60 feet, whichever is less, and at least 40 percent of the #aggregate width of street walls# facing a #shore public walkway# shall rise without setback to at least a height of eight #stories# or 80 feet, whichever is less

Above the level of the second #story#, up to 30 percent of the #aggregate width of street walls# may be recessed, provided no recesses are located within 15 feet of an adjacent #building# or within 30 feet of the intersection of two #street lines#, except where corner articulation is provided as set forth in paragraph (a)(1) of this Section.

(c) Transition heights

> All #street walls#, except on Parcels 5 and 6, may rise to a maximum transition height of 115 feet, provided that, except on Parcel 7, not more than 60 percent of the #aggregate width of street walls# facing a #shore public walkway# exceeds a height of 85 feet. On Parcels 5 and 6, a #street wall# may rise to a maximum transition height of 85 feet, without limitation.

All portions of #buildings# that exceed the transition heights set forth in this paragraph, (c), shall comply with the tower provisions of 87-43 and

### 87-43

### **Towers**

All #stories# of a #development# or #enlargement# located partially or wholly above the applicable transition height set forth in paragraph (b) of Section 97-42 shall be considered a "tower" and shall comply with the provisions of this Section. For #zoning lots# with less than 130,000 square feet of #lot area#, only one tower shall be permitted. For #zoning lots# with 130,000 square feet of #lot area# or more, not more than two towers shall be permitted.

(a) Maximum tower height

For #zoning lots# with 100,000 square feet of #lot area# or less, the maximum height of a #building# shall be 300 feet. The maximum height of #buildings# on #zoning lots# with more than 100,000 square feet of #lot area# shall be 400 feet; however, for #zoning lots# with two towers, such maximum #building# height of 400 feet shall apply to not more than one tower, a maximum #building# height of 260 feet shall apply to the second tower, and there shall be a height differential of at least 40 feet between both towers

Location rules for #zoning lots# abutting #parks#

Where a tower is provided on a #zoning lot# that abuts a #park#, such tower shall be located within 85 feet of such #park#, and if two towers are provided on such #zoning lot#, the second tower shall be located within 45 feet of East 149th Street or an #upland connection#. Where two towers are provided on a #zoning lot# that abuts a #park#, the shorter of the towers shall be located closer to such #park#.

Maximum tower size

The outermost walls of each #story# located entirely above the applicable transition height shall be inscribed within a rectangle. The maximum length of any side of such rectangle shall be 135 feet. Each #story# of a tower located entirely above the applicable transition height shall not exceed a gross area of 8,800 square feet.

(d) Tower top articulation

> All #buildings# that exceed a height of 200 feet shall provide articulation in accordance with at least one of following provisions:

- (1) Setbacks on each tower face
  - For #buildings# less than 260feet in height, the highest three #stories#, or as many #stories# as are located entirely above a height of 200 feet, whichever is less, shall have a #lot coverage# of at least 50 percent of the #story# immediately below such

#stories#, and a maximum #lot coverage# of 80 percent of the #story# immediately below such #stories#.

(ii) For #buildings# 260 feet or more in height, the highest four #stories#, or as many #stories# as are located entirely above a height of 260 feet, whichever is less, shall have a #lot coverage# of at least 50 percent of the #story# immediately

below such #stories#, and a maximum #lot coverage# of 80 percent of the #story# immediately below such #stories#.

Such reduced #lot coverage# shall be achieved by one or more setbacks on each face of the tower, where at least one setback on each tower face has a depth of at least four feet, and a width that. individually or in the aggregate, is equal to at least 10 percent of the width of such respective tower face. For the purposes of this subparagraph (1), each tower shall have four tower faces, with each face being the side of a rectangle within which the outermost walls of the highest #story# not subject to the reduced #lot coverage# provisions have been inscribed. The required setbacks shall be measured from the outermost walls of the #building# facing each tower face. Required setback areas may overlap.

Three setbacks facing Harlem River (2)

> The upper #stories# of a tower shall provide setbacks with a minimum depth of 15 feet measured from the west facing wall of the #story# immediately below. Such setbacks shall be provided at the level of three different #stories#, or as many #stories# as are located entirely above a height of 230 feet, whichever is less. The lowest level at which such setbacks may be provided is 230 feet, and the highest #story# shall be located entirely within the eastern half of the tower.

### 87-50

Design Requirements for Fire Apparatus Access Roads Where a fire apparatus access road is provided as required by the New York City Fire Code, such road shall comply with the following requirements.

- The width of a paved road bed shall be 34 feet, (a) constructed to minimum Department of Transportation standards for public #streets#, including curbs and curb drops.
- Curbs shall be provided along each side of the (b) entire length of such road.
- (c) A minimum five-foot wide planting strip shall be provided adjacent to and along the entire length of the required curb. Within the required planting strip, one tree of at least three inches in caliper shall be planted for every 25 feet of length of such planting strip. Driveways are permitted to traverse such planting strips, and utilities are permitted to be located within such planting strips.
- A minimum 8 foot paved sidewalk shall be provided (d) adjacent to and along the entire length of the required planting strip.
- All such roads shall be constructed with lighting, (d) signage and crosswalks to minimum Department of Transportation standards for public #streets#.

### 87-60

## **Parking Regulations**

The following provisions shall apply to all parking facilities:

- All #accessory# off-street parking spaces may be (a) made available for public use; any such space, however, shall be made available to the occupant of a #residence# to which it is accessory within 30 days after written request therefore is made to the landlord.
- (b) The off-site spaces provisions of Sections 36-42 and 36-43 shall not apply. In lieu thereof, all permitted or required off-#street# parking spaces may be provided on a #zoning lot# other than the same #zoning lot# to which such spaces are #accessory#, provided the lot to be used for parking is within the #Special Harlem River Waterfront District#.
- (c) All off-street parking spaces shall be located within facilities that, except for entrances and exits, are:
  - entirely below the level of any #street# or #publicly accessible open area# upon which such facility, or portion thereof,
  - located at every level above-grade, behind (2)commercial, community facility or #residential floor area# with a minimum depth of 25 feet as measured any #building wall# facing a #shore public walkway#, so that no portion of such parking facility is visible from the #shore

public walkway#. All such parking facilities shall be exempt from the definition of #floor area#. In addition, on Parcel 1, the ground floor of a portion of a #building# facing Exterior Street shall be occupied to a depth of 25 feet with #commercial#, #community facility# or #residential floor area# so that no portion of such parking facility is visible from Exterior Street. On Parcel 6, the ground floor of a portion of a #building# within 60feet of the intersection of Exterior Street and  $138^{
m th}$  Street shall be occupied to a depth of 25 feet with #commercial#, #community facility# or #residential floor area# so that no portion of such parking facility is visible from such portion of Exterior Street or 138th Street.

- (d) The provisions of this paragraph (d) shall apply to any portion of a parking facility that abuts an exterior #building wall#.
  - (1) any non-horizontal parking deck structures are not visible from the exterior of the #building# in elevation view:
  - (2) opaque materials are located on the exterior #building# wall between the bottom of the floor of each parking deck and no less than three feet above such deck; and
  - (3) a total of at least 50 percent of such exterior building wall with adjacent parking spaces consists of opaque materials which may include #signs#, graphic or sculptural art, or living plant material.
- (e) Any roof of a facility containing off-street parking spaces, not otherwise covered by a #building#, which is larger than 400 square feet shall be landscaped. Up to five percent of such roof area may be used for mechanical equipment, provided that such mechanical equipment is screened from view by a fence which is at least 75 percent opaque or by at least three feet of dense planting. Up to 25 percent of such roof area may be accessible solely from an adjacent #dwelling unit# and the remaining roof area shall be accessible for the recreational use of the occupants of the building in which it is located. Hard surfaced areas shall not cover more than 60 percent of such roof area.

#### 87-61 Curb Cut Restrictions

On Parcels 1, 2, 3 and 4, as indicated on Map 1 in the Appendix to this Chapter, no curb cuts shall be provided facing a #shore public walkway# and, further, on Parcel 2, no curb cuts shall be provided facing a #park#.

#### 87-70 HARLEM RIVER WATERFRONT ACCESS PLAN

Map 2 (Waterfront Access Plan: Public Access Elements) in the Appendix to this Chapter shows the boundaries of the area comprising the Harlem River Waterfront Access Plan and the location of certain features mandated or permitted by the Plan.

#### 87-71 Public Access Provisions by Parcel

The provisions of Sections 62-41 (Requirements for Waterfront Public Access) and 62-42 (Requirements for Visual Corridors), shall apply as follows:

- (a) #Shore public walkways#
  - (1) The #shore public walkway# shall be constructed at an elevation of two feet above the highest level of the Oak Point Rail Link.
  - (2) A dead-end fire apparatus access road turnaround, as defined in the New York City Fire Code Section 503.2.5 (Deadends), may by certification extend into a designated #shore public walkway# as set forth in Section 87-73 (Certification to Allow Fire Apparatus Access Road Turnaround in Shore Public Walkways).
- (b) #Upland connections#

#Upland connections# shall be located on Parcels 3, 4 and 6, as designated on Map 2 in the Appendix to this Chapter.

The provisions of Sections 62-41 (Requirements for Waterfront Public Access) are modified as follows:

- (1) Parcel 3 may provide the #upland connection# at either of the two optional locations indicated on Map 2 in the Appendix to this Chapter.
- (2) The required width for an #upland connection# on Parcel 6, as indicated on Map 2, is reduced to 12 feet. Such #upland connection# shall be subject only to the applicable pedestrian path provisions.
- $(c) \hspace{1cm} \textbf{Supplemental public access areas} \\$

 ${\tt \#Supplemental\ public\ access\ areas\#\ pursuant\ to}$ 

this Plan shall be provided on Parcels 1 and 2, as indicated on Map 2 in the Appendix to this Chapter, however, the requirement may be waived by certification by the Chairperson of the City Planning Commission as set forth in Section 87-72 (Certification to Waive Supplemental Public Access Area Requirement).

(d) Visual Corridors

#Visual corridors# shall be located within Parcels 1 and 4, and the #park#, as indicated on Map 2 in the Appendix to this Chapter.

#### 87-72 Certification to Waive Supplemental Public Access Area Requirement

For Parcels 1 and 2, the requirement to provide a designated #supplemental public access area#, as indicated on Map 2 in the Appendix to this Chapter, may be waived by the Chairperson of the City Planning Commission upon finding that:

- the site plan includes a vehicular connection through the #zoning lot# pursuant to the design guidelines set forth in Section 87-50 (Design Requirements for Fire Apparatus Access Roads);
- (b) a declaration of restrictions has been provided pursuant to Section 87-74 (Declaration of Restrictions); and
- (c) the design meets all applicable connection requirements set forth in Section 87-76 (Connection with adjacent zoning lots); and
- (d) such a connection either:
  - (1) on Parcel 1, provides a vehicular connection between East 149<sup>th</sup> Street and Exterior Street; or
  - (2) on Parcel 2, provides a bidirectional connection between Exterior Street at its intersection with East 144<sup>th</sup> Street and the southernmost #lot line# of the #development#.

#### 87-73 Certification to Allow Fire Apparatus Access Road Turnaround in Shore Public Walkways

On Parcels 2, 3 and 4, a dead-end fire apparatus access road turnaround, as defined in the New York City Fire Code Section 503.2.5 (Dead-ends), may by certification, extend into the designated #shore public walkway#, provided that:

- (a) a declaration of restrictions has been provided pursuant to Section 87-74; and
- (b) a fire apparatus access road abutting the shared #zoning lot line# between the #development# seeking certification under this section and Parcels 2, 3 or 4 does not exist; and
- $\begin{tabular}{ll} (c) & the following connection requirements are met: \\ \end{tabular}$ 
  - (1) On Parcel 1, the fire apparatus access road shall serve as a connection along all #buildings# on such Parcel along the #shore public walkway# and #park#. Such road shall provide for a vehicular connection between East 149th Street and Exterior Street; or
  - (2) On Parcels 2, 3 and 4, the fire apparatus access road shall serve as a segment of a bidirectional loop road along the #shore public walkway# on such Parcels, providing a connection to Exterior Street at the northeast corner of Parcel 2 and a connection to Exterior Street at the southeast corner of Parcel 4.

Such turnaround shall have a diameter of 70 feet and be located at the end of the fire apparatus access road, abutting the adjacent #lot line#. At no point may the turnaround extend into the #shore public walkway# for a distance greater than 23 feet. Sidewalks shall not be required adjacent to the  $\,$ turnaround. The portion of the turnaround that lies within a #shore public walkway# shall remain clear of obstacles, shall be composed of permeable materials, and shall meet all applicable requirements set forth in the New York City Fire Code Section 503.1.1 (Fire apparatus access roads). In addition, the roadbed material of a fire apparatus access road leading to a vehicular turnaround may be extended into the turnaround provided the area of the turnaround paved with such material is not wider than the roadbed leading to the turnaround. The remaining portions of the turnaround shall be paved with distinct materials to facilitate pedestrian usage. In addition, the level of the area within the turnaround shall be raised to be flush of the level of adjoining sidewalks.

## Declaration of Restrictions

For any fire apparatus access road proposed for certification pursuant to Sections 87-72 or 87-73, a declaration of restrictions shall be provided to guarantee the construction, improvement, operation, maintenance and repair of such road, to guarantee that such road remains open, unobstructed and accessible to all members of the public, except as necessary to avoid public dedication, and to ensure compliance with all applicable provisions. Such declaration of restrictions shall be prepared in a form acceptable to the Department of City Planning, shall be filed and duly recorded

in the Borough Office of the Register of the City of New York and indexed against the property. Filing and recording of the declaration of restrictions shall be a precondition for the Chairperson's certification under Section 87-72 and 87-73, where applicable.

For certifications proposed pursuant to Section 87-73, at the time a declaration of restrictions has been provided by the adjacent #development#, pursuant to this section, permitting vehicular connection between #zoning lots#, the #zoning lot# containing a previously constructed fire apparatus access turnaround shall be responsible for the following actions on the portion of the connection on such #zoning lot#:

- (a) deconstructing the fire apparatus access road turnaround; and
- (b) re-landscaping the area that had extended into the #shore public walkway#, so as to create the conditions of the immediately surrounding #shore public walkway#, which may include any combination of tree planting, laying sod, removing pavers, or any other required landscaping action; and
- (c) extending all required sidewalks that had remained short of the #lot line# to the shared #lot line# to connect to the required adjacent sidewalks and enable pedestrian movement across #developments#; and
- (d) complying with all applicable waterfront rules, street regulations and the New York City Fire Code.

## 87-75 Applicability of waterfront regulations

In the event that #streets# are mapped on Parcels 1, 2, 3 and 4 after (effective date of amendment), the area within such #streets# may continue to be considered part of the #zoning lot# for the purposes of applying all waterfront regulations of the Zoning Resolution.

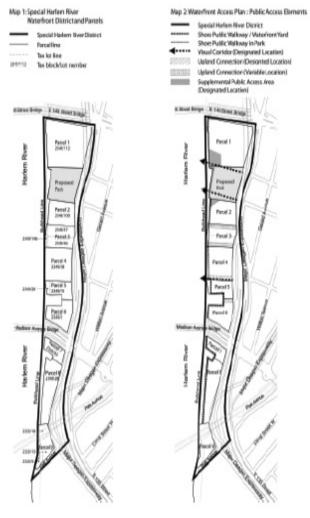
#### 87-76 Connection with adjacent zoning lots

The following provisions apply to #developments# pursuing certification pursuant to either Section 87-72 (Certification to Waive Supplemental Public Access Area Requirement) or Section 87-73 (Certification to Allow Fire Apparatus Access Road Turnaround in Shore Public Walkways).

On each of Parcels 2, 3 and 4, and only among Parcels 2, 3 and 4, a #development# shall provide a connection for bidirectional vehicular travel at an adjacent #zoning lot line# if such adjacent #zoning lot# has previously constructed a connection that terminates at the shared #lot line#. Any connection of fire apparatus access roads across a shared #zoning lot line# must meet the grade of and maintain the street width of the existing adjacent private street. In addition to such physical shared #lot line# connection, a private road declaration shall be provided pursuant to the provisions of Section 87-74 of this Chapter. A connection need not be opened unless and until such declaration of restrictions, in accordance with 87-74, has been recorded against the adjacent #zoning lot#.

When no connection for vehicular travel terminating at the opposite side of a shared #zoning lot line# exists, one may, by certification pursuant to Section 87-73, construct a dead-end fire apparatus access road turnaround that may extend into the designated #shore public walkway#. Such certification is also contingent upon providing a declaration of restrictions, in accordance with Section 87-74.

### APPENDIX



Note: Only underlined text is new in the following Section.

Article XII - Special Purpose Districts

Chapter 3 Special Mixed Use District

123-66 Height and Setback Regulations \* \* 123-662

All buildings in Special Mixed Use Districts with R6, R7, R8, R9 and R10 District designations

\* \* \* TABLE B

\* \* \*

In addition, in #Special Mixed-Use District# 13 in the Borough of The Bronx, at least 70 percent of the #aggregate width of street walls# shall be located within eight feet of the #street line# and shall extend to at least the minimum base height specified for the applicable district as set forth in Table B above, or the height of the #building#, whichever is less. The remaining 30 percent of the #aggregate width of street walls# may be located beyond eight feet of the #street line#. Existing #buildings# may be vertically #enlarged# by up to one #story# or 15 feet without regard to the #street wall# location provisions of this paragraph.

123-90

### SPECIAL MIXED USE DISTRICTS SPECIFIED

The #Special Mixed Use District# is mapped in the following areas:

#Special Mixed Use District# - 13: (effective date)
Lower Concourse, Bronx

The #Special Mixed Use District# - 13 is established in the Lower Concourse in The Bronx as indicated on the #zoning maps#.

#### No. 8

CD 1 C 090303 ZMX

**IN THE MATTER OF** an application submitted by the Department of City Planning pursuant to Sections 197-c and 201 of the New York City Charter for an amendment of the Zoning Map, Section No. 6a:

- changing from an M2-1 District to an R7-2 District property bounded by a line 190 feet southerly of a park\* and its easterly prolongation, Major Deegan Expressway, Park Avenue and its northeasterly and southwesterly prolongations, and a U.S. Pierhead and Bulkhead Line;
- 2. changing from an M1-2 District to a C4-4 District property bounded by East 149th Street, Morris Avenue, East 144th Street, Canal Place, East 146th Street, Park Avenue, East 144th Street, and the easterly street line of former Anthony J. Griffin Place and its northerly and southerly prolongations;
- 3. changing from an M2-1 District to a C4-4 District property bounded by:
  - a. East 149th Street, Major Deegan Boulevard, the northerly boundary of a park\* and its easterly and westerly prolongations, and a U.S. Pierhead and Bulkhead Line; and
  - b. the southerly boundary line of a park\* and its easterly and westerly prolongations, Major Deegan Expressway, a line 190 feet southerly of a park\* and its easterly prolongation, and a U.S. Pierhead and Bulkhead Line;
- 4. changing from an M1-2 District to a C6-2A District property bounded by East 144th Street, Grand Concourse, a line 120 feet southerly of East 144th Street, a line 100 feet easterly of Grand Concourse, the easterly prolongation of the southerly street line of East 140th Street, the westerly boundary line of the Metro North Rail Road (Harlem Division) right-of-way, East 138th Street, Major Deegan Boulevard, a line 100 feet northerly of East 138th Street, and Walton Avenue;
- 5. changing from an M2-1 District to a C6-2A District property bounded by a line 100 feet northerly of East 138th Street, Major Deegan Boulevard, East 138th Street, and Major Deegan Expressway;
- 6. changing from an M1-2 District to an M1-4 District property bounded by:
  - a. a line 75 feet southwesterly of East 138th Street, a line 100 feet northwesterly of Third Avenue, East 136th Street, and Rider Avenue; and
  - b. East 138th Street, Park Avenue and its southwesterly centerline prolongation, and an easterly service road of the Major Deegan Expressway;
- 7. changing from an M2-1 District to an M1-4 District property bounded by a line 75 feet southwesterly of East 138th Street, Rider Avenue and its southwesterly centerline prolongation, East 135th Street, the northeasterly centerline prolongation of Park Avenue, Major Deegan Expressway, East 138th Street, an easterly service road of the Major

Deegan Expressway, Park Avenue and its southwesterly centerline prolongation, a line 300 feet southwesterly of East 138th Street, and Canal Place:

- 8. changing from an M1-2 District to an M1-4/R6A District property bounded by:
  - a. East 146th Street, Canal Place, East 144th Street, Rider Avenue, a line 150 feet southerly of East 140th Street, Canal Place, East 144th Street, and Park Avenue; and
  - b. a line 200 feet southerly of East 144th
    Street, Walton Avenue, a line 100 feet
    northerly of East 138th Street, Major
    Deegan Boulevard, and Gerard Avenue
    and its southerly centerline prolongation;
- 9. changing from an M2-1 District to an M1-4/R6A
  District property bounded by the westerly
  centerline prolongation of East 140th Street, Major
  Deegan Boulevard, a line 100 feet northerly of East
  138th Street, and Major Deegan Expressway;
- 10. changing from an R6 District to an M1-4/R7A
  District property bounded by East 142nd Street,
  Morris Avenue, East 140th Street, and Rider
  Avenue:
- 11. changing from an M1-2 District to an M1-4/R7A District property bounded by:
  - a. East 144th Street, Morris Avenue, East 142nd Street, and Rider Avenue;
  - East 140th Street, Morris Avenue, a line 100 feet northeasterly of East 138th Street, and Rider Avenue; and
  - c. a line 75 feet southwesterly of 138th Street, Lincoln Avenue, Major Deegan Expressway, Rider Avenue and its southwesterly centerline prolongation, East 136th Street, and a line 100 feet northwesterly of Third Avenue;
- 12. changing from an M1-2 District to an M1-4/R7X
  District property bounded by Park Avenue, a line
  150 feet northeasterly of East 138th Street, Canal
  Place, a line 100 feet northeasterly of East 138th
  Street, Morris Avenue, Third Avenue, Lincoln
  Avenue, a line 75 feet southwesterly of East 138th
  Street, Rider Avenue, and East 138th Street;
- 13. changing from an M2-1 District to an M1-4/R7X
  District property bounded by Park Avenue, East
  138th Street, Rider Avenue, a line 75 feet
  southwesterly of East138th Street, Canal Place,
  and a line 300 feet southwesterly of East 138th
  Street;
- 14. changing from a C4-4 District to an M1-4/R8A
  District property bounded by East 149th Street,
  Walton Avenue, a line midway between East 144th
  Street and East 146th Street, and Gerard Avenue;
- 15. changing from an M1-2 District to and M1-4/R8A
  District property bounded by East 149th Street,
  Gerard Avenue, a line midway between East 144th
  Street and East 146th Street, Walton Avenue, a
  line 200 feet southerly of East 144th Street, Gerard
  Avenue and its southerly centerline prolongation,
  and Major Deegan Boulevard;
- 16. changing from an M2-1 District to an M1-4/R8A
  District property bounded by Major Deegan
  Boulevard, the westerly centerline prolongation of
  East 140th Street, and Major Deegan Expressway;
- 17. establishing within a proposed R7-2 District a C2-4
  District bounded by a line 190 feet southerly of a
  park\*, Major Deegan Expressway, Park Avenue
  and its southwesterly and northeasterly centerline
  prolongations, and a U.S. Pierhead and Bulkhead
  Line;
- 18. establishing a Special Harlem River Waterfront
  District (HRW) bounded by East 149th Street,
  Major Deegan Expressway, Park Avenue and its
  southwesterly and northeasterly centerline
  prolongations, and a U.S. Pierhead and Bulkhead
  Line;
- 19. establishing a Special Mixed Use District (MX-13 ) bounded by:

b.

- East 149th Street, Walton Avenue, a line 100 feet northerly of East 138th Street, Major Deegan Expressway, Major Deegan Boulevard, the easterly centerline prolongation of East 149th Street, and the southerly centerline prolongation of River Avenue; and
  - East 146th Street, Canal Place, East 144th Street, Morris Avenue, Third Avenue, Lincoln Avenue, Major Deegan Expressway, Rider Avenue and its southwesterly centerline prolongation, East 136th Street, a line 100 feet northwesterly of Third Avenue, a line 75 feet southwesterly of East 138th Street, Canal Place, a line 300 feet southwesterly of East 138th Street, Park Avenue, East 138th Street, Park Avenue, a line 150 feet northeasterly of East 138th Street, Canal

Place, a line 100 feet northeasterly of East 138th Street, Rider Avenue, a line 150 feet southwesterly of East 140th Street, Canal Place, East 144th Street, and Park Avenue;

Borough of the Bronx, Community District 1, as shown on a diagram (for illustrative purposes only), dated February 2, 2009, and subject to the conditions of CEQR Declaration E-227

\*Note: a park is proposed to be established under a concurrent related application C 090166 MMX for a change in the City Map.

#### NOTICE

On Wednesday, April 1, 2009, at 10:00 A.M., in Spector Hall, at the Department of City Planning, 22 Reade Street, in Lower Manhattan, a public hearing is being held by the City Planning Commission in conjunction with the above ULURP hearing to receive comments related to a Draft Environmental Impact Statement (DEIS) concerning adoption of zoning map and text amendments and amendments to the City Map for an area encompassing approximately 30 blocks, located in Community District 1 in the South Bronx. The proposed rezoning area is currently zoned M1-2, M2-1, C4-4 and R6. The proposed action would rezone the area to C4-4, C6-2A, M1-4/R8A, M1-4/R7X, M1-4/R7A, M1-4/R6A, M1-2, M1-4, and R7-2/C2-4. The proposed zoning text amendments would include zoning text amendments to establish a Special Mixed-Use District (MX), modify food store regulations within M1-4 districts in Bronx Community District 1, and make the provisions of the Inclusionary Housing program applicable within the proposed rezoning area. Text amendments are also proposed to establish a waterfront access plan and special district in the area located along the Harlem River waterfront within the proposed rezoning area. Comments are requested on the DEIS and will be accepted until Monday, April 13,

This hearing is being held pursuant to the State Environmental Quality Review Act (SEQRA) and City Environmental Quality Review (CEQR), CEQR No. 08DCP071X.

YVETTE V. GRUEL, Calendar Officer City Planning Commission 22 Reade Street, Room 2E New York, New York 10007 Telephone (212) 720-3370

m19-a1

### IN REM FORECLOSURE RELEASE BOARD

MEETING

PUBLIC NOTICE IS HEREBY GIVEN THAT The In Rem Foreclosure Release Board will meet on Wednesday, April 1, 2009 at 9:30 A.M., 22 Reade Street, 2nd Floor Conference Room, Borough of Manhattan.

NOTE: Individuals requesting Sign Language Interpreters should contact the Mayor's Office of Contract Services, Public Hearings Unit, 253 Broadway, 9th Floor, New York, New York 10007, (212) 788-7490, no later than SEVEN (7) BUSINESS DAYS PRIOR TO THE PUBLIC MEETING. TDD users should call Verizon relay services.

m24-a1

## LANDMARKS PRESERVATION COMMISSION

■ PUBLIC HEARINGS

NOTICE IS HEREBY GIVEN that pursuant to the provisions of Title 25, chapter 3 of the Administrative Code of the City of New York (Sections 25-307, 25-308, 25,309, 25-313, 25-318, 25-320) (formerly Chapter 8-A, Sections 207-6.0, 207-7.0, 207-12.0, 207-17.0, and 207-19.0), on Tuesday, April 07, 2009 at 9:30 A.M. in the morning of that day, a public hearing will be held in the Conference Room at 1 Centre Street, 9th Floor, Borough of Manhattan with respect to the following properties and then followed by a public meeting. Any person requiring reasonable accommodation in order to participate in the hearing or attend the meeting should call or write the Landmarks Commission no later than five (5) business days before the hearing or meeting.

CERTIFICATE OF APPROPRIATENESS BOROUGH OF MANHATTAN 09-6355 - Block 221, lot 35-12-16 Vestry Street, aka 440-444 Canal Street - Tribeca North Historic District

A late nineteenth century commercial style warehouse with Romanesque Revival style elements designed by Charles Haight and built in 1882-83, and altered in 1925 with a new Canal Street façade. Application is to replace windows.

CERTIFICATE OF APPROPRIATENESS BOROUGH OF MANHATTAN 09-4018 - Block 181, lot 18-177 Franklin Street - Tribeca West Historic District A neo-Grec style store and loft building designed by Robert Callick and built in 1890. Application is to install storefront

CERTIFICATE OF APPROPRIATENESS BOROUGH OF MANHATTAN 09-7418 - Block 498, lot 27-101 Spring Street - SoHo-Cast Iron Historic District A cast iron store building with Classical and neo-Grec style details designed by N. Whyte and built in 1870-1871. Application is to install rooftop mechanical equipment, and modify storefront infill. Zoned M1-5B.

#### MODIFICATION OF USE AND BULK

BOROUGH OF MANHATTAN 09-7415 - Block 498, lot 27-101 Spring Street - SoHo-Cast Iron Historic District A cast iron store building with Classical and neo-Grec style details designed by N. Whyte and built in 1870-1871. Application is to request that the Landmarks Preservation Commission issue a report to the City Planning Commission relating to an application for a Modification of Use pursuant to Section 74-711 of the Zoning Resolution. Zoned M1-5B.

#### CERTIFICATE OF APPROPRIATENESS

BOROUGH OF MANHATTAN 09-7589 - Block 474, lot 14-53 Mercer Street - SoHo-Cast Iron Historic District A brick store and loft building built in 1868. Application is to remove a fire-escape and install new storefront infill.

#### MODIFICATION OF USE AND BULK

BOROUGH OF MANHATTAN 09-7274 - Block 474, lot 14-53 Mercer Street - SoHo-Cast Iron Historic District A brick store and loft building built in 1868. Application is to request that the Landmarks Preservation Commission issue a report to the City Planning Commission relating to an application for a Modification of Use pursuant to Section 74-711 of the Zoning Resolution. Zoned M1-5B.

#### CERTIFICATE OF APPROPRIATENESS

BOROUGH OF MANHATTAN 09-6813 - Block 506, lot 12-40 Charlton Street- Charlton - King - Vandam Historic

A Gothic style school building built in the 1920s. Application is to construct a barrier-free access ramp.

#### CERTIFICATE OF APPROPRIATENESS

BOROUGH OF MANHATTAN 09-7107 - Block 642, lot 1-113 Jane Street - American Seamen's Friend Society Sailor's Home-Individual Landmark

A neo-Classical style building designed by William A. Boring and built in 1907-08. Application is to construct rooftop additions. Zoned C6-2.

### CERTIFICATE OF APPROPRIATENESS

BOROUGH OF MANHATTAN 08-8507 - Block 635, lot 37-113-115 Bank Street - Greenwich Village Historic District A pair of three-story houses built in 1857 and later converted for industrial use. Application is to enlarge a rooftop addition, install a chimney, and enlarge the areaway. Zoning R6.

### CERTIFICATE OF APPROPRIATENESS

BOROUGH OF MANHATTAN 09-5877 - Block 743, lot 83-156 9th Avenue - Chelsea Historic District A vernacular style rowhouse with a ground floor storefront built in 1852. Application is to replace storefront infill. Zoned C2-6A.

## CERTIFICATE OF APPROPRIATENESS

BOROUGH OF MANHATTAN 09-7587 - Block 1121, lot 25-15 West 68th Street - Upper West Side/Central Park West Historic District

A Beaux Arts style rowhouse designed by Buchman & Fox and built in 1909-10. Application is to modify a window opening to accommodate an at-grade entrance.

### MODIFICATION OF USE AND BULK

BOROUGH OF MANHATTAN 09-3804 - Block 1121, lot 25-15 West 68th Street - Upper West Side/Central Park West Historic District

A Beaux Arts style rowhouse designed by Buchman & Fox and built in 1909-10. Application is to request that the Landmarks Preservation Commission issue a report to the City Planning Commission relating to an application for a Modification of Use pursuant to Section 74-711 of the Zoning Resolution. Zoned R8B.

### CERTIFICATE OF APPROPRIATENESS

BOROUGH OF MANHATTAN 08-8278 - Block 1205, lot 29-315 Central Park West - Upper West Side/Central Park West Historic District

A neo-Renaissance style apartment building designed by Schwartz and Gross and built in 1912-13. Application is to construct a barrier-free access ramp

### CERTIFICATE OF APPROPRIATENESS

BOROUGH OF MANHATTAN 09-6640 - Block 1202, lot 41-22 West 89th Street - Upper West Side/Central Park West Historic District

A Renaissance Revival style rowhouse designed by Gilbert A. Schellenger and built in 1894. Application is to construct a rear yard addition and relocate a window. Zoned R7-2.

BOROUGH OF MANHATTAN 09-6320 - Block 1380, lot 23-753-759 Madison Avenue, aka 27-31 East 65th Street - Upper East Side Historic District

An apartment building designed by Anthony M. Pavia and built in 1959. Application is to legalize the installation of a storefront without Landmarks Preservation Commission permits and the installation of a storefront in non-compliance with Certificate of No Effect 08-8604.

### CERTIFICATE OF APPROPRIATENESS

BOROUGH OF MANHATTAN 09-5983 - Block 1404, lot 9-117 -119 East 69th Street - Upper East Side Historic District A neo-Georgian style townhouse designed by Julius F. Gaynor and built in 1928-29. Application is to modify the rear

### CERTIFICATE OF APPROPRIATENESS

BOROUGH OF MANHATTAN 08-1195 - Block 1393, lot 33-878-888 Park Avenue, aka 61-71 East 78th Street - Upper East Side Historic District

A neo-Tudor style apartment building designed by Schwartz & Gross and built in 1926-1927. Application is to legalize the installation of through-the-wall air conditioners without Landmarks Preservation Commission permits.

### CERTIFICATE OF APPROPRIATENESS

BOROUGH OF MANHATTAN 09-6711 - Block 1505, lot 11-17 East 93rd Street - Carnegie Hill Historic District A Renaissance Revival style rowhouse designed by William Graul built in 1891-92, altered by Harry Silverman in 1939. Application is to alter the fenestration and areaway, replace windows, and construct rear yard and rooftop additions. Zoned R-8B [LH-1A]

### CERTIFICATE OF APPROPRIATENESS

BOROUGH OF MANHATTAN 08-2731 - Block 2059, lot 156-466 West 145th Street - Hamilton Heights Historic District Extension

A Renaissance Revival style rowhouse designed by G. A. Schellenger and built in 1896. Application is to alter the areaway and entrance to accommodate a barrier-free access

### CERTIFICATE OF APPROPRIATENESS

BOROUGH OF MANHATTAN 09-4201 - Block 2067, lot 10-469 West 152nd Street - Hamilton Heights/Sugar Hill Northwest Historic District

A Renaissance Revival style apartment house designed by John P. Leo and built in 1895. Application is to legalize the installation of windows without Landmarks Preservation Commission permits.

#### CERTIFICATE OF APPROPRIATENESS BOROUGH OF BROOKLYN 09-6846 - Block 230, lot 15-112 Hicks Street - Brooklyn Heights Historic District

An eclectic style rowhouse built between 1880-1899. Application is to construct a rear yard addition. Zoned R6, LH-1.

#### CERTIFICATE OF APPROPRIATENESS

BOROUGH OF BROOKLYN 09-7534 - Block 145, lot 35-503 Fulton Street - Offerman Building-Individual Landmark A Romanesque Revival style commercial building designed by Peter J. Lauritzen and built between 1890 and 1893, with later alterations by Morris Lapidus in 1947. Application is to install storefront infill, lighting, and a marquee and to construct rooftop additions. Zoned C6-4.5.

#### CERTIFICATE OF APPROPRIATENESS

BOROUGH OF BROOKLYN 09-6886 - Block 2119, lot 10-301 Cumberland Street - Fort Greene Historic District A Moorish Revival style apartment house built circa 1920. Application is to legalize painting the door and window enframements, altering the areaway, and installing a door and awning, all without Landmarks Preservation Commission permits.

CERTIFICATE OF APPROPRIATENESS BOROUGH OF BROOKLYN 09-3772 - Block 1915, lot 47-254 Clinton Avenue - Clinton Hill Historic District Originally a 19th century rowhouse, altered as a one-story institutional building by Henry McGill in 1940. Application is to demolish the existing building and construct a new gymnasium building. Zoned R6B.

● m25-a7

### OFFICE OF THE MAYOR

■ PUBLIC HEARING

## NOTICE OF PUBLIC HEARING ON PROPOSED LOCAL LAWS

PURSUANT TO STATUTORY REQUIREMENT, NOTICE IS HEREBY GIVEN that proposed local laws numbered and titled hereinafter have been passed by the Council and that a public hearing on such proposed local laws will be held in the Blue Room at City Hall, Borough of Manhattan, New York City, on **Monday, March 30, 2009 at 4:00 P.M.:** 

Intro 906 - A Local Law to amend the administrative code of the City of New York, in relation to the establishment of the Bed-Stuy Gateway business improvement district.

<u>Intro 923</u> – A Local Law to amend the administrative code of the City of New York, in relation to extending the rent stabilization laws.

#### Michael R. Bloomberg Mayor

**NOTE:** Individuals requesting Sign Language Interpreters should contact the Mayor's Office of City Legislative Affairs, 253 Broadway, 14th Floor, New York, NY 10007, (212) 788-3678, no later than <u>five business days prior to the public hearing.</u> TDD users call Verizon relay service.

**☞** m25

#### **BOARD OF STANDARDS AND APPEALS**

### APRIL 7, 2009, 10:00 A.M.

NOTICE IS HEREBY GIVEN of a public hearing, Tuesday morning, April 7, 2009, 10:00 A.M., at 40 Rector Street, 6th Floor, New York, N.Y. 10006, on the following matters:

### SPECIAL ORDER CALENDAR

### 111-71-BZ

APPLICANT - Walter T. Gorman, P.E., for Motiva Enterprises LLC, owner; Erol Bayrdktar, lessee. SUBJECT - Application March 16, 2009 - Extension of Time/waiver to obtain a Certificate of Occupancy for a UG16 Gasoline Service Station (Shell) with accessory convenience store, in a C2-2/R3-2 zoning district, which expired on October 16, 1997.

PREMISES AFFECTED - 185-25 North Conduit Avenue, northwest corner of Springfield Boulevard, Block 13094, Lot

#### p/o 63, Borough of Queens. COMMUNITY BOARD #12Q

APPLICANT - Law Office of Fredrick A. Becker, for Isabell Wassner and Leonard Wassner, owner.

SUBJECT - Application February 20, 2009 - Extension of Time/waiver to Complete Construction and obtain a Certificate of Occupancy of previously granted Special Permit (73-622) for the enlargement of single family home and an Amendment to modify the previously approved plans, in an

R2 zoning district, which expired on January 13, 2008. PREMISES AFFECTED – 1103 East 22nd Street, between Avenue J and Avenue K, Block 7604, Lot 31, Borough of

#### **COMMUNITY BOARD #14BK**

### APPEALS CALENDAR

180-08-A thru 184-08-A
APPLICANT – Tobias Guggenheimer Architect, P.C., for
Schley Avenue Development, LLC, owner.
SUBJECT – Application July 10, 2008 – Proposed
construction of Four three family homes and parking lot located within the bed of mapped street (Shore Drive) contrary to General City Law Section 35. C3A zoning district. PREMISES AFFECTED – 3236, 3238, 3240, 3242 and 3244 Schley Avenue, south east corner of Schley Avenue and Clarence Avenue, Block 5490, Lot (tent.) 7, 108, 109, 110, 111, Borough of Bronx.
COMMUNITY BOARD #10BX

### APRIL 7, 2009, 1:30 P.M.

**NOTICE IS HEREBY GIVEN** of a public hearing, Tuesday afternoon, April 7, 2009, at 1:30 P.M., at 40 Rector Street, 6th Floor, New York, N.Y. 10006, on the following matters:

#### ZONING CALENDAR

APPLICANT - Sheldon Lobel, P.C., for Rocky Mount Baptist Church, owner; Rocky Mount Development, LLC., lessee. SUBJECT – Application September 18, 2008 – Variance pursuant to \$72-21 to allow for a 19 story community facility and residential building with 124 affordable units, contrary to bulk regulations (\$23-145, 23-633, 24-552(b)) R7-2 District. PREMISES AFFECTED – 37 Hillside Avenue, south side of Hillside Avenue, 450' east of the intersection of Broadway and Hillside Avenue, Block 2170, Lot 118, Borough of Manhattan.
COMMUNITY BOARD #12M

### $\mathbf{298\text{-}08\text{-}BZ}$

APPLICANT - Lewis E. Garfinkel, for Abraham Zlotnick,

SUBJECT – Application December 4, 2008 – Special Permit (§73-622) for the enlargement of an existing single family home. This application seeks to vary open space and floor area (23-141(a)) and less than the required rear yard (23-47) in an R-2 zoning district. PREMISES AFFECTED – 1156 East 22nd Street, between

Avenue J and Avenue K, Block 7603, Lot 81, Borough of

#### COMMUNITY BOARD #14BK

#### 308-08-BZ

APPLICANT - Davidoff Malito & Hutcher, LLP, for 201 East 67 LLC, owner; MonQi Fitness, lessee. SUBJECT – Application October 17, 2008 – Special Permit (§73-36) to allow the legalization of an existing physical culture establishment located on the third through fifth floors in a five-story building. The proposal is contrary to ZR Section 32-00. C1-9 district.

PREMISES AFFECTED – 201 East 67th Street, northeast corner of the intersection of Third Avenue and East 67th Street, Block 1422, Lot 1, Borough of Manhattan.

## **COMMUNITY BOARD #8M**

APPLICANT – The Law Office of Fredrick A. Becker, for 39-01 QB LLC c/o Rhodes Management, owner; TSI Sunnyside LLC dba New York Sports Club, lessee. SUBJECT – Application January 2, 2009 – Special Permit (73-36) to allow the legalization of an existing physical culture establishment on a portion of the ground floor in a three-story building. The proposal is contrary to ZR Section 42-00. M1-4 district.
PREMISES AFFECTED – 39-01 Queens Boulevard,

northerly side of Queens Boulevard, easterly of 39th Street, Block 191, Lot 5, Borough of Queens.

COMMUNITY BOARD #2Q

Jeff Mulligan, Executive Director

**☞** m25-26

### TRANSPORTATION

■ PUBLIC HEARINGS

Notice is hereby given, pursuant to law, that the following proposed revocable consents, have been scheduled for a public hearing by the New York City Department of Transportation. The hearing will be held at 40 Worth Street, Room 814 commencing at 2:00 P.M. on Wednesday, April 15, 2009. Interested Parties can obtain copies of proposed agreements or request sign-language interpreters (with at least seven days prior notice) at 40 Worth Street, 9th Floor South, New York, NY 10013, or by calling (212) 442-8040.

**#1** In the matter of a proposed revocable consent authorizing Museum of Arts and Design to construct, maintain and use 4 benches on the south sidewalk of Columbus Circle and 3 benches on the west sidewalk of Broadway at 2 Columbus Circle, in the Borough of Manhattan. The proposed revocable consent is for a term of ten years from the Date of Approval by the Mayor to June 30, 2019 and provides, among other terms and conditions, for compensation payable to the City according to the following

From the Approval Date to June 30, 2019 - \$1050/annum

the maintenance of a security deposit in the sum of \$2,000, and the filing of an insurance policy in the minimum amount of \$250,000/\$1,000,000 for bodily injury and property damage for each occurrence in the aggregate amount of \$100,000.

\$2 In the matter of a proposed revocable consent authorizing 712 St. Nicholas Company Inc. to continue to authorizing 712 St. Nicholas Company Inc. to continue to maintain and use a fenced-in area on the east sidewalk of St. Nicholas Avenue, north of 145<sup>th</sup> Street, in the Borough of Manhattan. The proposed revocable consent is for a term from July 1, 2009 to June 30, 2019 and provides, among other terms and conditions, for compensation payable to the City according to the following schedule:

For the period July 1, 2008 to  $\,$  June 30, 2019 - \$25/annum

the maintenance of a security deposit in the sum of \$2,000, and the filing of an insurance policy in the minimum amount of \$250,000/\$1,000,000 for bodily injury and property damage for each occurrence in the aggregate amount of \$100,000.

#3 In the matter of a proposed revocable consent

authorizing Joseph Jaffoni and Gerri Ann Stern Jaffoni to continue to maintain and use a stoop and a fenced-in area on the north sidewalk of West 12th Street, between Greenwich Street and Hudson Street, in the Borough of Manhattan. The proposed revocable consent is for a term of ten years from July 1, 2009 to June 30, 2019 and provides, among other terms and conditions, for compensation payable to the City according to the following schedule:

For the period July 1, 2009 to June 30, 2019 - \$25/annum

the maintenance of a security deposit in the sum of \$2,000, and the filing of an insurance policy in the minimum amount of \$250,000/\$1,000,000 for bodily injury and property damage for each occurrence in the aggregate amount of \$100,000.

**#4** In the matter of a proposed revocable consent authorizing American International Realty Corp. to continue to maintain and use a bridge over and across Pine Street, near Pearl Street, in the Borough of Manhattan. The proposed revocable consent is for a term of ten years from July 1, 2009 to June 30, 2019 and provides, among other terms and conditions, for compensation payable to the City according to the following schedule:

For the period July 1, 2009 to June 30, 2010 - \$25,116 For the period July 1, 2010 to June 30, 2011 - \$25,848 For the period July 1, 2011 to June 30, 2012 - \$26,580 For the period July 1, 2012 to June 30, 2013 - \$27,312 For the period July 1, 2013 to June 30, 2014 - \$28,044 For the period July 1, 2014 to June 30, 2015 - \$28,776 For the period July 1, 2015 to June 30, 2016 - \$29,508 For the period July 1, 2016 to June 30, 2017 - \$30,240 For the period July 1, 2017 to June 30, 2018 - \$30,972 For the period July 1, 2018 to June 30, 2019 - \$31,704

the maintenance of a security deposit in the sum of \$31,789, and the filing of an insurance policy in the minimum amount of \$1,250,000/\$5,000,000 for bodily injury and property damage for each occurrence in the aggregate amount of

**#5** In the matter of a proposed revocable consent authorizing Two Little Hens Ltd. to maintain and use two benches on the west sidewalk of 8th Avenue, north of 12th Street, in the Borough of Brooklyn. The proposed revocable consent is for a term of ten years from July 1, 2009 to June 30, 2019 and provides, among other terms and conditions, for compensation payable to the City according to the following

For the period July 1, 2009 to June 30, 2019 - \$300/annum

the maintenance of a security deposit in the sum of \$300, the filing of an insurance policy in the minimum amount of \$250,000/\$1,000,000 for bodily injury and property damage for each occurrence in the aggregate amount of \$100,000.

**☞** m25-a15

### COMMUTER VAN SERVICE AUTHORITY

NOTICE IS HEREBY GIVEN THAT the Department of Transportation is conducting a public hearing on the expansion of vehicles of a Van Authority in the Borough of Queens. The van company requesting expansion is City Link Corp. The address is 144-50 177th Street, Springfield Gardens, NY 11434. The applicant currently utilizes 14 vans daily to provide service 24 hours a day.

There will be a public hearing on Tuesday, April 7, 2009 at the Queens Borough Hall, 120-55 Queens Blvd., Room 213, Part 2, Kew Gardens, New York 11424, from 2:00 P.M. - 4:00 P.M., so that you may have an opportunity to voice your position on this application. In addition, written comments in support or in opposition to this application may be sent to Ms. Dorothy Szorc at the New York City Department of Transportation, Bureau of Traffic Operations, 40 Worth Street, Room 1035, New York, NY 10013, no later than April 7, 2009. Any written comments received after this date may not be considered. Those opposing the application must clearly specify why the proposed service will not meet present and/or future public convenience and necessity.

m23-27

### **VOTER ASSISTANCE COMMISSION**

VAC Bi-Monthly Open Meeting. HOSTED BY: Campaign Finance Board. WELCOME: Chair, Father Joseph P. Parkes, S.J., Wednesday, March 25th, 2009, 1:00 P.M. - 3:00 P.M. at the Office of Administrative Trials and Hearings (OATH), 40 Rector Street, 6th Floor.

## PROPERTY DISPOSITION

#### CITYWIDE ADMINISTRATIVE SERVICES

DIVISION OF MUNICIPAL SUPPLY SERVICES

AUCTION

### PUBLIC AUCTION SALE NUMBER 09001 - S & T

NOTICE IS HEREBY GIVEN of a bi-weekly public auction of City fleet vehicles consisting of cars, vans, light duty vehicles,

trucks, heavy equipment and miscellaneous automotive equipment to be held on Wednesday, April 1, 2009 (SALE NUMBER 09001-T). This auction is held every other Wednesday unless otherwise notified. Viewing is on auction day only from 8:30 A.M. until 9:00 A.M. The auction begins at 9:00 A.M.

NOTE: The auction scheduled for Wednesday, March 18, 2009 (Sale Number 09001-S) has been cancelled.

LOCATION: 570 Kent Avenue, Brooklyn, NY (in the Brooklyn Navy Yard between Taylor and Clymer Streets).

A listing of vehicles to be offered for sale in the next auction can be viewed on our web site, on the Friday prior to the sale date at: http://www.nyc.gov/auctions

Terms and Conditions of Sale can also be viewed at this site. For further information, please call (718) 417-2155 or (718) 625-1313.

m5-a1

#### **POLICE**

OWNERS ARE WANTED BY THE PROPERTY CLERK DIVISION OF THE NEW YORK CITY POLICE DEPARTMENT.

The following listed property is in the custody, of the Property Clerk Division without claimants.

Recovered, lost, abandoned property, property obtained from prisoners, emotionally disturbed, intoxicated and deceased persons; and property obtained from persons incapable of caring for themselves.

Motor vehicles, boats, bicycles, business machines, cameras, calculating machines, electrical and optical property, furniture, furs, handbags, hardware, jewelry, photographic equipment, radios, robes, sound systems, surgical and musical instruments, tools, wearing apparel, communications equipment, computers, and other miscellaneous articles.

Inquiries relating to such property should be made in the Borough concerned, at the following office of the Property Člerk.

#### FOR MOTOR VEHICLES (All Boroughs):

- College Auto Pound, 129-01 31 Avenue, College Point, NY 11354, (718) 445-0100
- Gowanus Auto Pound, 29th Street and 2nd
- Avenue, Brooklyn, NY 11212, (718) 832-3852 Erie Basin Auto Pound, 700 Columbia Street,
  - Brooklyn, NY 11231, (718) 246-2029

### FOR ALL OTHER PROPERTY

- Manhattan 1 Police Plaza, New York, NY 10038, (212) 374-4925.

- Brooklyn 84th Precinct, 301 Gold Street, Brooklyn, NY 11201, (718) 875-6675. Bronx Property Clerk 215 East 161 Street, Bronx, NY 10451, (718) 590-2806. Queens Property Clerk 47-07 Pearson Place, Long Island City, NY 11101, (718) 433-2678.
- Staten Island Property Clerk 1 Edgewater Plaza, Staten Island, NY 10301, (718) 876-8484.

j1-d31

### ■ AUCTION

### PUBLIC AUCTION SALE NUMBER 1155

NOTICE IS HEREBY GIVEN of a ONE (1) day public auction of unclaimed salvage vehicles, motorcycles, automobiles, trucks, and vans. Inspection day is April 6, 2009 from 10:00 A.M. - 2:00 P.M.

Salvage vehicles, motorcycles, automobiles, trucks and vans will be auctioned on April 7, 2009 at approximately 9:30 A.M.

Auction will be held at the Erie Basin Auto Pound, 700 Columbia Street (in Redhook area of B'klyn., 2 blocks from Halleck St.)

For information concerning the inspection and sale of these items, call the Property Clerk Division's Auction Unit information line  $(646)\ 610\text{-}4614$ .

## **PROCUREMENT**

"The City of New York is committed to achieving excellence in the design and construction of its capital program, and building on the tradition of innovation in architecture and engineering that has contributed to the City's prestige as a global destination. The contracting opportunities for construction/construction services and construction-related services that appear in the individual agency listings below reflect that committment to excellence."

### ADMINISTRATION FOR CHILDREN'S **SERVICES**

AWARDS

Goods & Services

PAINTING AT VARIOUS CHILD CARE CENTERS PRIMARILY IN BROOKLYN, QUEENS, AND STATEN ISLAND – Competitive Sealed Bids – PIN# 068-08-ADM-0016 – AMT: \$1,199,120.00 – TO: Monia

Contracting, 86-05 60th Road, Suite 1G, Elmhurst, NY 11373-4934.

INTENT TO AWARD

 $Human/Client\ Service$ 

### EXTRAORDINARY NEEDS FOSTER SERVICES -

Negotiated Acquisition - DUE 04-06-09 AT 10:00 A.M. -PIN# 06809NEGAQ02 - ENFC

PIN# 06809NEGAQ03 - ENFC PIN# 06809NEGAQ05 - ENFC

To enter into negotiation with the three organizations cited below for the continued provision of extraordinary needs foster care service.

- 1. Devereux Foundation
- 2. Ferncliff Manor
- 3. Woods Services Inc.

In accordance with Section 3-04(b)(2)(iii) of the Procurement Policy Board Rules, ACS intends to use the negotiated acquisition process to extend the subject contracts' terms to ensure continuity of mandated services. The terms of the contracts are projected to be for one year, from July 1, 2009 to June 30, 2010. Suppliers may express interest in future procurements by contacting Rafael Asusta at ACS, Child Welfare Services Unit, 150 William Street, 9th Floor, New York, NY 10038, or by calling (212) 341-3511 between the hours of 10:00 A.M. and 4:00 P.M. on business days.

Negotiated Acquisition Extension.

Use the following address unless otherwise specified in notice, to secure, examine or submit bid/proposal documents, vendor pre-qualification and other forms; specifications/ blueprints; other information; and for opening and reading of bids at date and time specified above.

Administration for Children's Services, 150 William Street, 9th Floor, New York, NY 10038.

Rafael Asusta (212) 341-3511.

m23-27

#### CITYWIDE ADMINISTRATIVE **SERVICES**

DIVISION OF FACILITIES MANAGEMENT AND CONSTRUCTION

SOLICITATIONS

Construction / Construction Services

### HOUSE TANK REPLACEMENTS AT 120

SCHERMERHORN ST. - Competitive Sealed Bids -PIN# 856090000722 - DUE 05-13-09 AT 10:00 A.M. - This procurement is subject to goals for project participation by minority owned business enterprises (MBEs) and/or women owned business enterprises (WBEs) as required by Local Law 129 of 2005.

PIN: 856090000722 - Contract Estimate Range: \$950,000 TO

Scope of Work Includes: Dismantling and removal of one (1) existing fire reserve tank and one (1) existing domestic water reserve tank (11,200 gal.) each, and one (1) fire reserve tank (3,500 gal.) along with the dismantling and removal of existing pneumatic duplex sewage ejector with accessories. Supply and install one (1) domestic water reserve tank and one fire (1) reserve tank, (15,000 gal.) each, and one (1) fire water reserve tank, (3,500 gal.) complete with piping and all accessories. All tanks are to be installed on existing steel supports after assembly at the site. Supply and install new duplex steam ejector complete with piston valves, compressed air piping and all other piping and accessories. Supply and install one (1) domestic water reserve tank and one fire (1) reserve tank, (15,000 gal.) each, and one (1) fire water reserve tank,  $(3,500~\mathrm{gal.})$  complete with piping and all accessories. All tanks are to be installed on existing steel supports after assembly at the site. Supply and install new duplex steam ejector complete with piston valves, compressed air piping and all other piping and accessories. Perform incidental general construction work to include, but not limited to, removal, temporary shoring and reinstallation of stairs and minor addition and alteration of stairs and tank supports. Perform all work in multiple phases. Project Duration is: 180 Days. Bid Security: See Attachment "1" of the bid book. A bid bond for 10 percent of the bid amount, OR a bank check or certified check for \$30,000 made payable to

Comptroller's Prevailing Wage Rates must be paid to employees performing the work, as required by Local Law 220 affecting wages and benefits. Bidders are urged to purchase and review the bid documents prior to the pre-bid conference: There will be an optional pre-bid conference on 4-13-09 starting at 11:00 A.M., in basement area at 120 Schermerhorn St., Brooklyn. Signs and directions to the conference room will be posted. Although the conference is optional, we encourage bidding contractors to have a representative attend the conference. There will be a discussion of the new laws that affect the bid submission and award requirements. A site walkthrough is scheduled immediately thereafter. You will have to walk through magnometers upon entering the building. Bid Submission is at: One Centre St., NYC, Room 1860 up to 10:00 A.M. on 5-13-09. Bid Opening will be at: One Centre St., NYC, Room 1860 at 11:00 A.M. on 5-13-09. Performance and Payment Bonds: Required for 100 percent

Bid packages must be obtained in person between the hours of 9:00 A.M. to 4:00 P.M. at the DCAS Office of Contracts One Centre Street, 18th Floor, Room 1860, NY 10007. Bid package deposit is \$35.00 per set. Company checks or money orders are accepted (NO CASH) and are made payable to: DCAS. For bid results and availability of bid packages, call the plan desk at (212) 669-3499. Vendor Source ID#: 58805.

Use the following address unless otherwise specified in notice, to secure, examine or submit bid/proposal documents, vendor pre-qualification and other forms; specifications/ blueprints; other information; and for opening and reading of bids at date and time specified above.

Department of Citywide Administrative Services 1 Centre Street, Room 1860, New York, NY 10007. Louis Pastore (212) 669-3499.

of the contract amount.

#### DIVISION OF MUNICIPAL SUPPLY SERVICES

Goods

LANTERNS, HAND, AND ACCESSORIES - FOR FDNY - Competitive Sealed Bids – PIN# 857801152 -AMT: \$1,312,810.00 - TO: Koehler Bright Star, Inc.,

380 Stewart Road, Hanover Township, PA 18706.

• FIRE HYDRANT PARTS (II) – Competitive Sealed Bids – PIN# 857900092 – AMT: \$90,000.00 – TO: Hafco Foundry and Machine Co. Inc., 301 Greenwood Avenue,

Midland Park, NJ 07432. • TIRES, PIRELLI, SPEED RATED, BRAND SPECIFIC – Competitive Sealed Bids – PIN# 857801287 – AMT: \$303,030.00 – TO: I and E Tire Corp., 188 King Street,

Brooklyn, NY 11231. • TIRE CHAINS - Competitive Sealed Bids -PIN# 857900352 - AMT: \$1,477,480.00 - TO: Pewag Inc., 281

Shore Drive, Unit C, Burr Ridge, IL 60521.

### ■ VENDOR LISTS

Goods

ACCEPTABLE BRAND LIST – In accordance with PPB Rules, Section 2-05(c)(3), the following is a list of all food items for which an Acceptable Brands List has been established.

1. Mix, Biscuit - AB-14-1:92

Mix, Bran Muffin - AB-14-2:91

Mix, Corn Muffin - AB-14-5:91

Mix, Pie Crust - AB-14-9:91 Mixes, Cake - AB-14-11:92A

Mix, Egg Nog - AB-14-19:93 Canned Beef Stew - AB-14-25:97

Canned Ham Shanks - AB-14-28:91

Canned Corned Beef Hash - AB-14-26:94

10. Canned Boned Chicken - AB-14-27:91 11. Canned Corned Beef - AB-14-30:91

12. Canned Ham, Cured - AB-14-29:91 13. Complete Horse Feed Pellets - AB-15-1:92

14. Canned Soups - AB-14-10:92D

15. Infant Formula, Ready to Feed - AB-16-1:93

16. Spices - AB-14-12:95

17. Soy Sauce - AB-14-03:94  $18.\ Worcestershire\ Sauce\ -\ AB\text{-}14\text{-}04\text{:}94$ 

Application for inclusion on the above enumerated Acceptable Brand Lists for foods shall be made in writing and addressed to: Purchase Director, Food Unit, Department of Citywide Administrative Services, Division of Municipal Supply Services, 1 Centre Street, 18th Floor, New York, NY 10007. (212)669-4207

j4-jy17

#### EQUIPMENT FOR DEPARTMENT OF SANITATION – In accordance with PPB Rules, Section 2.05(c)(3), an acceptable brands list will be established for the following

equipment for the Department of Sanitation:

A. Collection Truck Bodies

B. Collection Truck Cab Chassis

C. Major Component Parts (Engine, Transmission, etc.)

Applications for consideration of equipment products for inclusion on the acceptable brands list are available from: Vendor Relations, Department of Citywide Administrative Services, Division of Municipal Supply Services, 1 Centre Street, 18th Floor, New York, NY 10007. (212) 669-8610.

j4-jy17

OPEN SPACE FURNITURE SYSTEMS - CITYWIDE - In accordance with PPB Rules, Section 2.05(c)(3), an Acceptable Brands List, #AB-17W-1:99, has been established for open space furniture systems.

Application for consideration of product for inclusion on this acceptable brands list shall be made in writing and addressed to: Vendor Relations, Department of Citywide Administrative Services, Division of Municipal Supply Services, 1 Centre Street, 18th Floor, New York, NY 10007, (212) 669-8610.

j4-jy17

### **DESIGN & CONSTRUCTION**

■ SOLICITATIONS

Construction / Construction Services

LNCEA09MP, THE NEW YORK PUBLIC LIBRARY -LIBRARY SERVICES CENTER – Sole Source – Available only from a single source - PIN# 8502009LN0007P -DUE 04-07-09 AT 4:00 P.M. - The Department of Design and Construction intends to enter into a sole source contract with The New York Public Library for the above project LNCEA09MP. The contractor must have unique knowledge of the site, and must guarantee the assumption of all costs above the estimated cost of construction. Any firm which believes that it is also qualified to provide these services or would like to provide such services in the future is invited to indicate by letter to: Department of Design and Construction, 30-30 Thomson Avenue, 5th Floor, Long Island City, New York 11101. Steven Wong, Program Director, (718) 391-2550, wongs@ddc.nyc.gov

RECONSTRUCTION OF COLLAPSED OR OTHERWISE DEFECTIVE SANITARY, COMBINED OR STORM SEWERS, FORCE MAINS, DRAINAGE FACILITIES AND APPURTENANCES ON AN EMERGENCY BASIS  ${\bf IN~ALL~BOROUGHS}-{\bf Request~for~Qualifications}-{\bf PIN\#}~8502009SE0031C-{\bf DUE}~05-04-09~{\bf AT}~4:00~{\bf P.M.}-{\bf PROJECT}$ NO: SEC-20004N

• RECONSTRUCTION AND REPLACEMENT OF BROKEN WATER MAINS ON EMERGENCY BASIS, SYSTEM WIDE - Request for Qualifications PIN# 8502009WM0015C - DUE 05-04-09 AT 4:00 P.M. -PROJECT NO: GE-348.

Request pre-qualification forms, in person, Mr. Gurdip Saini, P.E., Assistant Commissioner, Infrastructure/Design,

Department of Design and Construction, 30-30 Thomson Avenue, 3rd Floor, Long Island City, NY 11101.

Use the following address unless otherwise specified in notice, to secure, examine or submit bid/proposal documents, vendor pre-qualification and other forms; specifications/ blueprints; other information; and for opening and reading of bids at date and time specified above. Department of Design and Construction

30-30 Thomson Avenue, 3rd Floor, Long Island City, NY 11101. Raj Bhatt (718) 391-2205. **☞** m25-31

#### AGENCY CHIEF CONTRACTING OFFICER

**■** SOLICITATIONS

Construction / Construction Services

LNCA09BPC, NYPL-BATTERY PARK BRANCH - Sole Source - Available only from a single source -PIN# 8502009LN0008P - DUE 04-07-09 AT 4:00 P.M. - The Department of Design and Construction intends to enter into a sole source contract with The New York Public Library (NYPL) for the above project. The contractor must have unique knowledge of the site, and must guarantee the assumption of all costs above the estimated cost of construction. Any firm which believes that it is also qualified to provide these services or would like to provide such services in the future is invited to indicate by letter to: Department of Design and Construction, 30-30 Thomson Avenue, 5th Floor, Long Island City, New York 11101. Steven Wong, Program Director, (718) 391-2550, wongs@ddc.nyc.gov

**☞** m25-31

#### CONTRACT SECTION

■ SOLICITATIONS

 $Construction \, / \, Construction \, \, Services$ 

#### SHOWER/TOILET RECONSTRUCTION AT NORTH INFIRMARY COMMAND, RIKERS ISLAND -

Competitive Sealed Bids – DUE 04-28-09 AT 2:00 P.M. – PIN# 8502009CR0003C - GENERAL CONSTRUCTION

PIN# 8502009CR0004C - PLUMBING PIN# 8502009CR0005C - HVAC PIN# 8502009CR0006C - ELECTRICAL

PROJECT NO.: C75NICSHW. Contract documents will not be sold after Wednesday, April 8, 2009. Bid documents must be purchased prior to the pre-bid walk-thru in order to receive clearance onto the island. Security Clearance forms due by Monday, April 13, 2009 no later than 5:00 P.M. (See Bid Booklet Page 2a and 2b for form and instructions). There will be a mandatory pre-bid walk-thru on Thursday, April 16, 2009 at 9:30 A.M. at Rikers Island North Infirmary Command located at 1600 Hazen Street, Rikers Island (See page 2b for travel information). Special experience requirement for plumbing work. Apprenticeship participation requirement applies to the plumbing work. Bid documents are available at: http://www.nyc.gov/buildnyc

Companies who have been certified by the New York City Department of Small Business Services as Minority- or Women- Owned Business Enterprises ("M/WBE") are strongly encouraged to submit a bid. Also, this bid solicitation includes M/WBE participation goal(s) for subcontracted work. For the M/WBE goals, please visit our website at www.nyc.gov/buildnyc see "Bid Opportunities." To find out more about M/WBE certification, please call 311 or go to www.nyc.gov/getcertified.

Use the following address unless otherwise specified in notice, to secure, examine or submit bid/proposal documents, vendor pre-qualification and other forms; specifications/ blueprints; other information; and for opening and reading of bids at date and time specified above. Bid document deposit -\$35.00 per set. Company check or money order only. No cash accepted. Late bids will not be accepted.

Department of Design and Construction 30-30 Thomson Avenue, 1st Floor, Long Island City, NY 11101. Ben Perrone (718) 391-2614.

### **EDUCATION**

## DIVISION OF CONTRACTS AND PURCHASING

■ SOLICITATIONS

Goods

## EYE CHARTS AND ANTIBACTERIAL SOAP -4-13-09 AT 5:00 P.M. – Bid opening: Tuesday, April 14th, 2009 at 11:00 A.M. Disinfectant Soap for the hands and eye charts for testing. If you cannot download this OMA, please send an email to VendorHotline@schools.nyc.gov with the OMA number and title in the subject. For all questions related to this OMA, please send an e-mail to dlasala@schools.nyc.gov with the OMA's number and title in the subject line of your

There is a non-refundable fee of \$50.00, which is payable by all major credit cards.

Use the following address unless otherwise specified in notice, to secure, examine or submit bid/proposal documents, vendor pre-qualification and other forms; specifications/ blueprints; other information; and for opening and reading of bids at date and time specified above.

Department of Education, 65 Court Street, Room 1201 Brooklyn, NY 11201. Vendor Hotline (718) 935-2300 vendorhotline@schools.nyc.gov

## **EMPLOYEES' RETIREMENT SYSTEM**

AWARDS

Goods & Services

ANNUAL CISCO MAINTENANCE – Renewal – PIN# 00903192009 – AMT: \$117,509.43 – TO: IP Logic, 17 British American Blvd., Latham, NY 12110.

**ENVIRONMENTAL PROTECTION** 

■ INTENT TO AWARD

Goods & Services

PREVENTIVE MAINTENANCE, REPAIRS AND PARTS FOR MICRO-FILTRATION UNITS – Sole Source Available only from a single source - PIN# 8269013499 -DUE 04-10-09 AT 11:00 A.M. - The Department of Environmental Protection / Bureau of Water Supply intends to enter into a sole source agreement with Siemens Water Technologies for preventive maintenance, repairs and parts contract for micro-filtration units. Any firm which believes they can also provide the required services and parts is invited to do so by mail, which must be received no later than April 10, 2009 to the attention of Ira M. Elmore, Deputy Agency Chief Contracting Officer.

Use the following address unless otherwise specified in notice, to secure, examine or submit bid/proposal documents, vendor pre-qualification and other forms; specifications/ blueprints; other information; and for opening and reading of bids at date and time specified above. Department of Environmental Protection

59-17 Junction Blvd., 17th Floor, Flushing, NY 11373. Ira Elmore (718) 595-3259, irae@dep.nyc.gov

m23-27

#### BUREAU OF WATER SUPPLY

■ SOLICITATIONS

 $Services\ (Other\ Than\ Human\ Services)$ 

CAT-380: YEAR-ROUND SNOW REMOVAL AND SANDING AND MAINTENANCE – Government to  $Government - PIN\#\ 82609WS00035 - DUE\ 04\text{-}10\text{-}09\ AT\ 4\text{:}00$ P.M. – DEP intends to enter into an Agreement with Ulster County for CAT-380: YEAR-ROUND SNOW REMOVAL and SANDING and MAINTENANCE. The county shall perform and/or coordinate the performance of road maintenance activities on certain roads and bridges around the City's reservoirs in the County, except as shall be part of any state route, year-round, whenever necessary to provide reasonable passage and movement of vehicles over such roads and bridges in a safe manner, as required of the City by the City Administrative Code and the MOA. Any firm which believes it can also provide the required service is invited to so, indicate by letter which must be received no later than April 10, 2009, 4:00 pm at: Department of Environmental Protection, Agency Chief Contracting Officer, 59-17 Junction Blvd., 17th Floor, Flushing, New York 11373. Debra Butlien (718) 595-3423, Dbutlien@dep.nyc.gov

**☞** m25-31

#### BUREAU OF WASTEWATER TREATMENT SOLICITATIONS

Services (Other Than Human Services) BIOSOLIDS PROCESSING TECHNOLOGIES - Request

for Information – PIN# 82609BWTBIOS – DUE 04-24-09 AT 4:00 P.M. – In an effort to diversify its Biosolids Management Program, the NYCDEP is assessing proven alternative biosolids management practices which could be integrated into its current program. NYCDEP will evaluate alternative delivery mechanisms, such as technology service using the vendor's existing facilities or Design-Build-Own-Operate new facilities.

NYC's current Biosolids Program is 100 percent beneficial use for land application. Following an evaluation of the responses to this RFI, the NYCDEP may decide to negotiate services with a favorable technology or develop a Request for Qualifications (RFQ) which maybe used to pre-qualify entities for a Request for Proposals (RFP). The submission of this RFI does not constitute or guarantee any contract. This is not an RFP.

Use the following address unless otherwise specified in notice, to secure, examine or submit bid/proposal documents, vendor pre-qualification and other forms; specifications/ blueprints; other information; and for opening and reading of bids at date and time specified above. Department of Environmental Protection

59-17 Junction Blvd., 2nd Floor, Low Rise, Flushing, NY 11373. Pedick Lai (718) 595-6571, pedickl@dep.nyc.gov 59-17 Junction Blvd., 17th Floor Bid Room, Flushing, NY

### **HEALTH AND HOSPITALS CORPORATION**

The New York City Health and Hospitals Corporation is regularly soliciting bids for supplies and equipment at its Central Purchasing Offices, 346 Broadway, New York City, Room 516, for its Hospitals and Diagnostic and Treatment Centers. All interested parties are welcome to review the bids that are posted in Room 516 weekdays between 9:00 a.m. and 4:30 p.m. For information regarding bids and the bidding process, please call (212) 442-3863.

j1-d31

SOLICITATIONS

**☞** m25

Goods & Services

PURCHASING OF 2008 DODGE SPRINTER VAN -Competitive Sealed Bids – PIN# 22209107 – DUE 04-08-09AT 3:00 P.M.

Use the following address unless otherwise specified in notice, to secure, examine or submit bid/proposal documents, vendor pre-qualification and other forms; specifications/ blueprints; other information; and for opening and reading of bids at date and time specified above.

Lincoln Hospital Center, 234 East 149th Street, Bronx, NY 10451. Dorothy Barnes (718) 579-5021.

**☞** m25

PLUMBING SUPPLIES - Competitive Sealed Bids -PIN# 11209082 - DUE 04-09-09 AT 3:00 P.M.

Use the following address unless otherwise specified in notice, to secure, examine or submit bid/proposal documents, vendor pre-qualification and other forms; specifications/ blueprints; other information; and for opening and reading of bids at date and time specified above.

Lincoln Hospital Center, 234 East 149th Street, Room 2A2, Bronx, NY 10451. Eleanor Munnerlyn (718) 579-5999, eleanor.munnerlyn@nychhc.org

Construction Related Services

## SUPPLY AND INSTALL CAMBRIDGE PAVING

STONES – Competitive Sealed Bids – PIN# QHN2009-1082EHC – DUE 04-16-09 AT 2:00 P.M. – There will be a mandatory walk through on 04/07/09 and 04/08/09 at 10:00 A.M. Location: Elmhurst Hospital Center, 79-01 Broadway, NY 11373, Dept. of Facilities Management, Room #Bb-11. All concerned need to attend only one of the

Use the following address unless otherwise specified in notice, to secure, examine or submit bid/proposal documents, vendor pre-qualification and other forms; specifications/ blueprints; other information; and for opening and reading of bids at date and time specified above.

Queens Health Network, 82-68 164th Street, "S" Building, Jamaica, NY 11432. Aurelio Morrone (718) 883-6000, morronea@nychhc.org

**☞** m25

### HOMELESS SERVICES

#### OFFICE OF CONTRACTS AND PROCUREMENT

SOLICITATIONS

 $Human/Client\ Service$ 

TRANSITIONAL RESIDENCES FOR HOMELESS/ DROP-IN CENTERS - Competitive Sealed Proposals -Judgment required in evaluating proposals PIN# 071-00S-003-262Z - DUE 06-25-10 AT 10:00 A.M. -The Department of Homeless Services is soliciting proposals from organizations interested in developing and operating transitional residences for homeless adults and families including the Neighborhood Based Cluster Residence and drop-in centers for adults. This is an open-ended solicitation; there is no due date for submission.

Use the following address unless otherwise specified in notice, to secure, examine or submit bid/proposal documents, vendor pre-qualification and other forms; specifications/ blueprints; other information; and for opening and reading of bids at date and time specified above.

Department of Homeless Services, 33 Beaver Street 13th Floor, New York, NY 10004. Marta Zmoira (212) 361-0888, mzmoira@dhs.nyc.gov

j12-24

### PROCUREMENT

■ SOLICITATIONS

Services (Other Than Human Services)

RE-RELEASE OF ON-CALL GLAZING SERVICES, CITYWIDE - Competitive Sealed Bids -

PIN# 071-09S-A2-1338 - DUE 05-22-09 AT 11:00 A.M. -Bid to be re-released. Re-Released Date: 3/25/09

Directions by subway: 4 or 5 train to Bowling Green J.Z.M Train to Broad Street N,R,W Train to Whitehall Street

Non-mandatory pre-bid conference: 04/15/09 Time: 10:00 A.M. at The Dept. of Homeless Services, Central Warehouse, 10107 Farragut Road, Brooklyn, New York

For directions to the pre-bid conference, contact Georgina Rios, (718) 688-8540 or Donald Mercado, (718) 688-8538.

Use the following address unless otherwise specified in notice, to secure, examine or submit bid/proposal documents, vendor pre-qualification and other forms; specifications/ blueprints; other information; and for opening and reading of bids at date and time specified above.

Department of Homeless Services, 33 Beaver Street 13th Floor, New York, NY 10004. Josiane Destra (212) 361-8498, ides

**☞** m25

## **HOUSING AUTHORITY**

SOLICITATIONS

payable to NYCHA.

 $Construction \, / \, Construction \, \, Services$ 

RESTORATION OF MASONRY WALL AND STEEL BAR FENCE AT SOUTH BRONX AREA (SITE AREA 402) - Competitive Sealed Bids - PIN# ST8016625 -DUÉ 04-06-09 AT 10:00 A.M. – Bid documents are available Monday through Friday, 9:00 A.M. to 4:00 P.M., for a \$25.00 fee in the form of a money order or certified check made

Use the following address unless otherwise specified in notice, to secure, examine or submit bid/proposal documents, vendor pre-qualification and other forms; specifications/ blueprints; other information; and for opening and reading of

bids at date and time specified above.

Housing Authority, 90 Church Street, 11th Floor, New York,
NY 10007. Gloria Guillo, MPA, CPPO, (212) 306-3121, gloria.guillo@nycha.nyc.gov

m23-27

ELEVATOR REHABILITATION AND MAINTENANCE AND SERVICE FOR TWENTY-SIX (26) ELEVATORS AT SUMNER HOUSES AND ONE (1) ELEVATOR AT BEDFORD STUYVESANT REHAB. – Competitive Sealed Bids – PIN# EV9003424 – DUE 04-02-09 AT 10:30 A.M. –

● ELEVATOR REHABILITATION AND MAINTENANCE AND SERVICE FOR TEN (10) ELEVATORS AT TAYLOR-WYTHE HOUSES — Competitive Sealed Bids – PIN# EV9003234 – DUE 04-02-09 AT 10:00 A.M.

Bid documents are available Monday through Friday, 9:00 A.M. to 4:00 P.M. for a \$25.00 fee in the form of a money order or certified check made payable to NYCHA.

Use the following address unless otherwise specified in notice, to secure, examine or submit bid/proposal documents, vendor pre-qualification and other forms; specifications/ blueprints; other information; and for opening and reading of bids at date and time specified above.

Housing Authority, 90 Church Street, 11th Floor, New York, NY 10007. Gloria Guillo (212) 306-3121, gloria.guillo@nycha.nyc.gov

m23-27

#### PURCHASING DIVISION

■ SOLICITATIONS

Goods

ENVELOPES-PLAIN AND PRINTED, VARIOUS STYLES - Competitive Sealed Bids - RFQ #6354 -DUE 04-08-09 AT 10:30 A.M.

Use the following address unless otherwise specified in notice, to secure, examine or submit bid/proposal documents, vendor pre-qualification and other forms; specifications/ blueprints; other information; and for opening and reading of bids at date and time specified above.

 $Housing\ Authority,\ 23\ \bar{\ }02\ 49th\ Avenue,\ 5th\ Floor\ SCOD$ Long Island City, NY 11101. Bid documents available via internet ONLY:

 $http://www.nyc.gov/html/nycha/html/business/goods\_materials.$ shtml M. Flores (718) 707-5460.

PLUMBING SUPPLIES - Competitive Sealed Bids -RFQ #6506 HS – DUE 04-08-09 ÅT 10:35 A.M.

Use the following address unless otherwise specified in notice, to secure, examine or submit bid/proposal documents, vendor pre-qualification and other forms; specifications/ blueprints; other information; and for opening and reading of bids at date and time specified above.

Housing Authority, 23-02 49th Avenue, 5th Floor SCOD Long Island City, NY 11101. Bid documents available via

http://www.nyc.gov/html/nycha/html/business/goods\_materials.shtml Harvey Shenkman (718) 707-5466.

### **HOUSING PRESERVATION & DEVELOPMENT**

■ AWARDS

Human / Client Service

COMMUNITY CONSULTANT CONTRACT / HOUSING PRESERVATION INITIATIVE – BP/City Council Discretionary – PIN# 806099070052 – AMT: \$180,000.00 – TO: New York Acorn Housing Company, Inc., 2-4 Nevins Street, 2nd Floor, Brooklyn, NY 11217.

**☞** m25

### **HUMAN RESOURCES ADMINISTRATION**

■ INTENT TO AWARD

Human / Client Service

SCATTER SITE I AND PERMANENT CONGREGATE HOUSING AND SUPPORTIVE SERVICES – Negotiated Acquisition/Pre-Qualified List – DUE 03-27-09 AT 2:00 P.M. – PIN# 06910H071301 - PERMANENT CONGREGATE

SUPPORTIVE HOUSING FOR PLWAS
PIN# 06910H071200 - SCATTER SITE I SUPPORTIVE HOUSING FOR PLWAS

Permanent Congregate Supportive Housing vendor - Bowery Residents Committee (Glass Factory) at 324 Lafayette Street, 8th Floor, N.Y., N.Y. 10012 for \$210,865.00 (PIN#:06910H071301).

The Scatter Site I Housing and Supportive Service vendors are stated below:

- 1) Bailev House. Inc., 275 7th Avenue, 12th Fl., N.Y., N.Y. 10001 - \$1,580,075.00 (PIN#: 06910H071202)
- 2) Catholic Charities Neighborhood Services, 191 Joralemon St., Brooklyn, N.Y. 11201 - \$891,111.00 (PIN#: 06910H071204)
- 3) CAMBA, Inc., 1720 Church Avenue, Brooklyn, N.Y. 11226 \$890,143.00 (PIN#: 06910H071203)
- 4) Coalition for the Homeless, 129 Fulton Street, 4th Fl., N.Y., N.Y. 10038 - \$1,342,247.00 (PIN#: 06910H071205)
- 5) Comunilife, Inc., 214 West 29th St., 8th Fl., N.Y., N.Y. .0001 - \$1,709,478.00 (PIN#: 06910H071207)
- 6) Housing and Services, Inc., 461 Park Avenue South, 6th Fl., N.Y., N.Y. 10016 \$394,104.00 (PIN#: 06910H071212)
- 7) Miracle Makers, Inc., 510 Gates Avenue, Brooklyn, N.Y. 11216 \$516,060.00 (PIN#: 06910H071213)
- 8) FACES NY, Inc., 317 Lenox Avenue, 10th Fl., N.Y., N.Y. 10027 \$1,913,203.00~(PIN#:06910H071209)
- 9) Discipleship Outreach Ministries, Inc., 5220 Fourth Ave., Brooklyn, N.Y. 11220 \$479,720.00 (PIN#: 06910H071208)
- 10) Harlem United Community AIDS Center, Inc., 306 Lenox Ave., 3rd Fl., N.Y., N.Y. 10027 - \$1,311,721.00 (PIN#: 06910H071210)
- 11) Heartshare Human Services Of New York, 12 MetroTech Center, 29th Fl., Brooklyn, N.Y. 11201 \$606,056.00 (PIN#:06910H071211)

- 12) Comunilife, Inc., 214 West 29th St., 8th Fl., N.Y., N.Y. 10001 - \$3,656,996.00 (PIN#: 06910H071206)
- 13) Project Hospitality, Inc., 100 Park Avenue, Staten Island, N.Y. 10302 \$810,867.00 (PIN#: 06910H071214)
- 14) Services for the Underserved, Inc., 305 Seventh Ave., 10th Fl., N.Y., N.Y. 10001 \$1,795,712.00 (PIN#: 06910H071215)
- 15) Steinway Child and Family Services, Inc., 41-36 27th St., Long Island City, N.Y. 11101 \$766,642.00 (PIN#:06910H071217)
- 16) Steinway Child and Family Services, Inc., 41-36 27th St., Long Island City, N.Y. 11101 \$2,501,895.00 (PIN#:06910H071218)
- 17) St. Nicholas Neighborhood Preservation Corporation, 11 Catherine Street, Brooklyn, N.Y. 11211 - \$1,977,625.00 (PIN#:06910H071216)
- 18) Unique People Services, Inc., 4234 Vireo Ave., Bronx, N.Y. 10470 \$1,429,521.00 (PIN#: 06910H071219)
- 19) Volunteers Of America Greater New York, 340 West 85th Street, N.Y., N.Y. 10024 \$2,809,830.00 (PIN#:06910H071220)
- 20) 163rd Street Improvement Council, Inc., 490 East 167th St., Bronx, N.Y. 10456 \$1,038,015.00 (PIN#: 06910H071201)

Human Resources Administration (HRA) intends to use the Negotiated Acquisition Extension process due to the compelling need to continue critical services. It is anticipated that the contract term will be from July 1, 2009 to September 30, 2009 for the Permanent Congregate Supportive Housing Services Program and it is anticipated that the contract term for the Scatter Site I Supportive Housing Contracts will be from July 1, 2009 to March 31, 2010.

Organizations interested in responding to a future solicitation for these services are invited to do so by calling the New York City Vendor Enrollment Center at (212) 857-1680 to request an application or fill out one on-line by visiting www.nyc.gov/selltonyc.

For any additional information contact Paula Sangster-Graham at HRA/HASA at (212) 620-9275.

Use the following address unless otherwise specified in notice, to secure, examine or submit bid/proposal documents, vendor pre-qualification and other forms; specifications/ blueprints; other information; and for opening and reading of bids at date and time specified above. HRA, HIVIAIDS Services Administration (HASA),

2 West 14th Street, NYC, NY 10011. Paula Sangster-Graham (212) 620-9275 sangstergrahamp@hra.nyc.gov 12 West 14th Street, NYC, NY 10011.

#### INFORMATION TECHNOLOGY AND **TELECOMMUNICATIONS**

**AWARDS** 

 $Services\ (Other\ Than\ Human\ Services)$ 

#### CITYWIDE PROJECT MONITORING, QUALITY ASSURANCE, PROJECT MANAGEMENT AND REQUIREMENTS DEFINITION SERVICES

Intergovernmental Purchase - Judgment required in evaluating proposals - PIN# 85808OGS0055 AMT: \$30,000,000.00 – TO: CTG, Inc., 10461 White Granite Drive, Suite 250, Oakton, VA 22124.

• CITYWIDE PROJECT MONITORING, QUALITY ASSURANCE, PROJECT MANAGEMENT AND REQUIREMENTS DEFINITION SERVICES Intergovernmental Purchase - Judgment required in

evaluating proposals - PIN# 85808OGS0054 AMT: \$30,000,000.00 – TO: Gartner Inc., 56 Top Gallant Road, Stamford, CT 06904.

• CITYWIDE PROJECT MONITORING, QUALITY ASSURANCE, PROJECT MANAGEMENT AND REQUIREMENTS DEFINITION SERVICES

Intergovernmental Purchase - Judgment required in evaluating proposals - PIN# 85808OGS0055 AMT: \$30,000,000.00 – TO: KPMG LLP, 345 Park Ave., New

● CITYWIDE PROJECT MONITORING, QUALITY ASSURANCE, PROJECT MANAGEMENT AND REQUIREMENTS DEFINITION SERVICES – Intergovernmental Purchase – Judgment required in evaluating proposals - PIN# 85808OGS0055 – AMT: \$30,000,000.00 – TO: Visionary Integration Professionals, LLC, 80 Iron Point Circle, Suite 100, Folsom,

• CITYWIDE PROJECT MONITORING, QUALITY ASSURANCE. PROJECT MANAGEMENT AND

REQUIREMENTS DEFINITION SERVICES Intergovernmental Purchase – Judgment required in evaluating proposals - PIN# 85808OGS0055 – AMT: \$30,000,000.00 – TO: Deloitte Consulting, LP, 25 Broadway, New York, NY 10004-1010.

### PARKS AND RECREATION

### REVENUE AND CONCESSIONS

**■** SOLICITATIONS

 $Services\ (Other\ Than\ Human\ Services)$ 

RENOVATION, OPERATION, AND MAINTENANCE OF THREE (3) SNACK BARS – Competitive Sealed Proposals – Judgment required in evaluating proposals - PIN# X39-SBS – DUE 04-13-09 AT 3:00 P.M. – Located at Orchard Beach,

Pelham Bay Park, Bronx.
TELECOMMUNICATION DEVICE FOR THE DEAF (TDD) 212-504-4115

notice, to secure, examine or submit bid/proposal documents, vendor pre-qualification and other forms; specifications/ blueprints; other information; and for opening and reading of bids at date and time specified above.

Parks and Recreation, The Arsenal-Central Park
830 Fifth Avenue, Room 407, New York, NY 10021.

Alexander Han (212) 360-1397, alexander.han@parks.nyc.gov

Use the following address unless otherwise specified in

m20-a2

RENOVATION, OPERATION AND MAINTENANCE OF THE CAROUSEL AND SNACK BAR - Competitive Sealed Proposals – Judgment required in evaluating proposals -PIN# Q15-B-CL SB – DUE 04-20-09 AT 3:00 P.M. – In Forest Park, Queens. TELECOMMUNICATION DEVICE FOR THE DEAF (TDD)

212-504-4115

Use the following address unless otherwise specified in notice, to secure, examine or submit bid/proposal documents, vendor pre-qualification and other forms; specifications/ blueprints; other information; and for opening and reading of bids at date and time specified above.

Parks and Recreation, The Arsenal-Central Park
830 Fifth Avenue, Room 407, New York, NY 10021. Evan George (212) 360-3495, evan.george@parks.nyc.gov

**DEVELOPMENT, MAINTENANCE, AND OPERATION OF AN INDOOR TENNIS CONCESSION** – Competitive Sealed Proposals – Judgment required in evaluating proposals - PIN# M10-IT – DUE 05-04-09 AT 3:00 P.M. – At Central Park.
TELECOMMUNICATION DEVICE FOR THE DEAF (TDD) 212-504-4115

Use the following address unless otherwise specified in notice, to secure, examine or submit bid/proposal documents, vendor pre-qualification and other forms; specifications venuor pre-qualification and other forms; specifications/ blueprints; other information; and for opening and reading of bids at date and time specified above. Parks and Recreation, The Arsenal-Central Park 830 Fifth Avenue, Room 407, New York, NY 10021. Glenn Kaalund (212) 360-1397, glenn.kaalund@parks.nyc.gov

m19-a1

### POLICE

### CONTRACT ADMINISTRATION UNIT

SOLICITATIONS

Construction Related Services

RECONSTRUCT ROOF, WINDOWS AND BRICK VENEER – Competitive Sealed Bids – PIN# 056090000643 DUE 04-22-09 AT 11:00 A.M. – At the Queens North Task Force, 137-58 Northern Boulevard, Flushing, Queens Mandatory pre-bid conference is scheduled to be held 10:00 A.M. on Wednesday, April 1, 2009 at Queens North Task Force, 137-58 Northern Boulevard, Flushing, NY. This procurement is subject to participation goals for MBEs and/or WBEs as required by Local Law 129 of 2005. VSID#: 58843.

Use the following address unless otherwise specified in notice, to secure, examine or submit bid/proposal documents, vendor pre-qualification and other forms; specifications blueprints; other information; and for opening and reading of bids at date and time specified above.

Police Department, 51 Chambers Street, Room 310, New York, NY 10007. Stephanie Gallop (646) 610-5225, sgallop@nypd.org

### SCHOOL CONSTRUCTION AUTHORITY

CONTRACT ADMINISTRATION

■ SOLICITATIONS

Construction / Construction Services

FLOOD ELIMINATION AND REPAIR STAIRWELL -Competitive Sealed Bids – PIN# SCA09-004456-1 – DUE 04-13-09 AT 10:00 A.M. – Stevenson H.S. (Bronx), Flood Elimination and Repair Stairwells. Project Range: \$2,230,000.00 to \$2,352,000.00. Non-refundable bid document charge: \$100.00, certified check or money order only. Make payable to the New York City School Construction Authority. Bidders must be pre-qualified by the SCA.

INTERNET PROTOCOL DIGITAL VIDEO

SURVEILLANCE – Competitive Sealed Bids – PIN# SCA09-12603D-1 – DUE 04-15-09 AT 11:30 A.M. - Six Various Schools in Manhattan, Internet Protocol Digital Various Schools in Manifectari, interfier Froctor Digital Video Surveillance. Project Range: \$1,650,000.00 to \$1,733,000.00. Non-refundable bid document charge: \$100.00, certified check or money order only. Make payable to the New York City School Construction Authority. Bidders must be pre-qualified by the SCA.

Use the following address unless otherwise specified in notice, to secure, examine or submit bid/proposal documents, vendor pre-qualification and other forms; specifications/ blueprints; other information; and for opening and reading of bids at date and time specified above. School Construction Authority, 30-30 Thomson Avenue

Long Island City, NY 11101. Anthony Largie (718) 752-5842, alargie@nycsca.org

**FLOOR RECONSTRUCTION** – Competitive Sealed Bids – PIN# SCA09-12382D-1 – DUE 04-15-09 AT 11:00 A.M. – PS 213 (Brooklyn). Project Range: \$1,060,000.00 to \$1,121,000.00. Non-refundable bid document charge: \$100.00, certified check or money order only. Make payable to the New York City School Construction Authority. Bidders must be pre-qualified by the SCA.

Use the following address unless otherwise specified in notice, to secure, examine or submit bid/proposal documents, vendor pre-qualification and other forms; specifications blueprints; other information; and for opening and reading of bids at date and time specified above.

School Construction Authority, 30-30 Thomson Avenue
Long Island City, NY 11101. Kevantae Idlett (718) 472-8360

kidlett@nycsca.org

**EXTERIOR MASONRY AND PARAPETS** – Competitive Sealed Bids – PIN# SCA09-10936D-1 – DUE 04-09-09 AT 11:00 A.M. – PS 123 (Queens). Project Range: \$3,470,000.00 to \$3,660,000.00 Non-refundable bid document charge: \$100.00, certified check or money order only. Make payable to the New York City School Construction Authority. Bidders must be pre-qualified by the SCA.

Use the following address unless otherwise specified in notice, to secure, examine or submit bid/proposal documents, vendor pre-qualification and other forms; specifications/ blueprints; other information; and for opening and reading of

bids at date and time specified above. School Construction Authority, 30-30 Thomson Avenue Long Island City, NY 11101. Kevantae Idlett (718) 472-8360 kidlett@nycsca.org

m20-26

IP SURVEILLANCE CAMERA – Competitive Sealed Bids Project Range: \$1,950,000.00 to \$2,052,000.00. Non-refundable bid document charge: \$100.00, certified check or money order only. Make payable to the New York City School Construction Authority. Bidders must be pre-qualified by the SCA.

Use the following address unless otherwise specified in notice, to secure, examine or submit bid/proposal documents, vendor pre-qualification and other forms; specifications/ blueprints; other information; and for opening and reading of bids at date and time specified above.

School Construction Authority, 30-30 Thomson Avenue Long Island City, NY 11101. Stacia Edwards (718) 752-5849 sedwards@nycsca.org

**GYMNASIUM UPGRADE** – Competitive Sealed Bids – PIN# SCA09-12371D-1 – DUE 04-14-09 AT 10:30 A.M. – Hillcrest High School (Queens). Project Range: \$1,870,000.00 to \$1,970,000.00. Non-refundable bid document charge: \$100.00, certified check or money order only. Make payable to the New York City School Construction Authority. Bidders must be pre-qualified by the SCA.

Use the following address unless otherwise specified in notice, to secure, examine or submit bid/proposal documents, vendor pre-qualification and other forms; specifications/ blueprints; other information; and for opening and reading of

bids at date and time specified above. School Construction Authority, 30-30 Thomson Avenue Long Island City, NY 11101. Rookmin Singh (718) 752-5843 rsingh@nycsca.org

EXTERIOR MASONRY/ELECTRICAL SYSTEMS -Competitive Sealed Bids – PIN# SCA09-12191D-1 – DUE 04-13-09 AT 10:00 A.M. – Project Range: \$2,740,000.00 to \$2,890,000.00. Non-refundable bid document charge: \$100.00, certified check or money order only. Make payable to the New York City School Construction Authority. Bidders must be pre-qualified by the SCA. Use the following address unless otherwise specified in notice, to secure, examine or submit bid/proposal documents, vendor pre-qualification and other forms; specifications/ blueprints; other information; and for opening and reading of bids at date and time specified above.

School Construction Authority, 30-30 Thomson Avenue Long Island City, NY 11101. Stacia Edwards (718) 752-5849 sedwards@nycsca.org

**☞** m25-31

CORRIDOR FLOORS – Competitive Sealed Bids – PIN# SCA09-11680D-1 – DUE 04-10-09 AT 11:30 A.M. – PS 28 (Bronx). Project Range: \$1,040,000.00 to \$1,100,000.00. Non-refundable bid documents charge: \$100.00, certified check or money order only. Make checks payable to the New York City School Construction Authority. Bidders must be pre-qualified by the SCA.

Use the following address unless otherwise specified in notice, to secure, examine or submit bid/proposal documents, vendor pre-qualification and other forms; specifications/ blueprints; other information; and for opening and reading of bids at date and time specified above

School Construction Authority, 30-30 Thomson Avenue Long Island City, NY 11101. Rookmin Singh (718) 752-5843 rsingh@nycsca.org

m23-27

#### BUREAU OF CONTRACTS AND SERVICES

**■ SOLICITATIONS** 

 $Construction \, / \, Construction \, \, Services$ 

**ELECTRICAL SYSTEMS UPGRADE** – Competitive Sealed Bids - PIN# SCA09-12186D-1 - DUE 04-13-09 AT 11:00 A.M. - J.H.S. 232 (Brooklyn). Project Range: \$1,180,000.00 to \$1,250,000.00. Non-refundable bid document charge: \$100.00, certified check or money order only. Make payable to the New York City School Construction Authority. Bidders must be pre-qualified by the SCA.

Use the following address unless otherwise specified in notice, to secure, examine or submit bid/proposal documents, vendor pre-qualification and other forms; specifications/ blueprints; other information; and for opening and reading of bids at date and time specified above.

School Construction Authority, 30-30 Thomson Avenue Long Island City, NY 11101. Lily Persaud (718) 752-5852 lpersaud@nycsca.org

**☞** m25-31

WINDOW REPLACEMENT - Competitive Sealed Bids -PIN# SCA09-12238D-1 - DUE 04-08-09 AT 10:30 A.M. -PS 174 (Queens). Project Range: \$1,270,000.00 to \$1,341,000.00. Non-refundable bid document charge: \$100.00.

Use the following address unless otherwise specified in notice, to secure, examine or submit bid/proposal documents, vendor pre-qualification and other forms; specifications/ blueprints; other information; and for opening and reading of bids at date and time specified above. School Construction Authority, 30-30 Thomson Avenue

First Floor, Long Island City, NY 11101. Ricardo Forde (718) 752-5288, rforde@nycsca.org

m20-26

### PARAPETS, ROOFS, EXTERIOR MASONRY -

Competitive Sealed Bids - PIN# SCA09-12282D-1 -DUE 04-06-09 AT 11:00 A.M. - PS 169 (Brooklyn). Project Range: \$1,080,000.00 - \$1,133,000.00. Non-refundable bid document charge: \$100.00, certified check or money order only. Make payable to the New York City School Construction Authority. Bidders must be pre-qualified by the

Use the following address unless otherwise specified in notice, to secure, examine or submit bid/proposal documents, vendor pre-qualification and other forms; specifications/ blueprints; other information; and for opening and reading of bids at date and time specified above.

School Construction Authority, 30-30 Thomson Avenue Long Island City, NY 11101. Lily Persaud (718) 752-5852 lpersaud@nycsca.org

m19-2501/18/09

## SPECIAL MATERIALS

### CHANGES IN PERSONNEL

CHRISTIN

80633

RHETT

DEPT OF PARKS & RECREATION FOR PERIOD ENDING 02/06/09

TITLE NAME NUM SALARY ACTION PROV EFF DATE \$8.5200 APPOINTED 01/15/09 LANE LAKECIA 80633 YES LOPEZ JOANNA 80633 \$8.5200 RESIGNED YES 12/10/08 10/12/08 LOZADA BRIGITTE 06070 \$16.8000 INCREASE YES 10/25/08 MARTINEZ ALDONSA \$8.5200 RESIGNED YES MARTINEZ **JESSICA** 80633 \$8.5200 RESIGNED YES 11/28/08 APPOINTED 01/25/09 ELYSE 10124 \$45000.0000 MASON YES 01/20/09 EVELYN 80633 \$8.5200 APPOINTED YES \$8 5200 MEDINA JESSICA 80633 RESIGNED YES 12/23/08 MERCEDES ROSANNA \$8.5200 RESIGNED 12/12/08 80633 YES MITCHELL \$8.5200 RESIGNED YES 12/04/08 APPOINTED MOREIRA VICTORIA 80633 \$8.5200 YES 01/20/09 S 12/27/08 DANETTA 80633 \$8.5200 RESIGNED MOUZON YES 01/18/09 NASTRI \$27063.0000 RESIGNED YES \$329.0000 FONG HUN 91717 APPOINTED 01/26/09 NO NIEVES YES M 01/07/09 ESTHER 80633 \$8.5200 RESIGNED 01/25/09 \$329.0000 APPOINTED NO OT. TVENCTA DEBORAH 80633 \$8.5200 RESIGNED YES 12/02/08 \$30475.0000 ONEILL 60421 RESIGNED 01/18/09 LANCE YES OTHIOSSINIR CLAYTON \$40833.0000 NO 01/24/09 \$33846 0000 PEREZ GLADYS 81309 INCREASE YES 01/18/09 APPOINTED PEREZ GLADYS M \$31122.0000 01/18/09 90641 YES 01/19/09 PERILLO GABRIEL \$13.7800 APPOINTED YES \$329.0000 POWER PATRICK 91717 APPOINTED NO 01/26/09 REINHOLD 91644 \$45.4900 RESIGNED YES 01/25/09 JOHN ARTHUR \$8.5200 RESIGNED 11/01/08

\$8.5200

APPOINTED

YES

01/23/09

ı	RINAUDO	ANTHONY	C	92305	\$356.8000	INCREASE	YES	01/18/09
ı	ROBERTS	TIBURTIU		34202	\$65000.0000	INCREASE	YES	01/25/09
ı	ROBINSON	CRYSTAL	I	80633	\$8.5200	RESIGNED	YES	12/23/08
ı	RODRIGUEZ	LOURDES	M	80633	\$8.5200	RESIGNED	YES	12/13/08
ı	RODRIGUEZ	MARITZA		80633	\$8.5200	RESIGNED	YES	01/01/09
ı	SANCHEZ	NORA		80633	\$8.5200	RESIGNED	YES	01/01/09
ı	SANTANA	ERICKA	A	80633	\$8.5200	RESIGNED	YES	01/06/09
ı	SHAW	CATHERIN		80633	\$8.5200	RESIGNED	YES	12/25/08
ı	SHERMAN	RUBY		80633	\$8.5200	APPOINTED	YES	01/08/09
ı	SMITH	ROBERTA	G	80633	\$8.5200	RESIGNED	YES	10/23/08
ı	SMITH	STACY	S	80633	\$8.5200	RESIGNED	YES	12/23/08
ı	STACKPOLE	RICHARD		91717	\$329.0000	APPOINTED	NO	01/25/09
ı	STRAUSS	NAVE	R	81361	\$40330.0000	APPOINTED	YES	01/25/09
ı	TAI	KERRY	L	92510	\$232.0000	APPOINTED	NO	01/18/09
ı	TEDDER	STARSHA	A	80633	\$8.5200	RESIGNED	YES	12/03/08
ı	THOMPSON	ERICA	J	80633	\$8.5200	RESIGNED	YES	09/10/08
ı	ULLOA	TASHA		80633	\$8.5200	APPOINTED	YES	01/23/09
ı	VAZQUEZ	ANTHONY		60421	\$30475.0000	RESIGNED	YES	01/14/09
ı	VELEZ	FRANCISC		34202	\$65000.0000	INCREASE	NO	01/25/09
ı	VULTAGGIO	JONATHAN	A	91915	\$296.8700	APPOINTED	NO	01/12/09
ı	WASHINGTON	KATHLEEN	N	80633	\$8.5200	RESIGNED	YES	01/06/09
ı	WILSON	DON		80633	\$8.5200	RESIGNED	YES	12/11/08
ı	WOODEN	DIANE	M	80633	\$8.5200	RESIGNED	YES	12/16/08
ı	ZELMAN	IVAN	D	90698	\$22.9800	RESIGNED	YES	12/18/08
ı	ZITCHICK	ADAM	J	92510	\$232.0000	APPOINTED	NO	01/12/09

DEPT. OF DESIGN & CONSTRUCTION FOR PERIOD ENDING 02/06/09

NAME			TITLE NUM	SALARY	ACTION	PROV	EFF DATE
ABDEL-MALEK	RANDA		20118	\$43931.0000	APPOINTED	YES	01/25/09
CENTENO	MARIA	Т	10022	\$80425.0000	APPOINTED	YES	01/25/09
FORRESTER	KASHONA	R	10124	\$44783.0000	INCREASE	YES	01/18/09
MCDONALD	ELIZABET	L	21210	\$55000.0000	APPOINTED	YES	01/25/09
ROSE	FAITH		10004	\$102243.0000	INCREASE	YES	01/18/09
RUEDA	LOUIE		06706	\$134932.0000	RESIGNED	YES	06/11/06

DEPT OF INFO TECHNOLOGY & TELE FOR PERIOD ENDING 02/06/09

NAME		TITLE NUM	SALARY	ACTION	PROV	EFF DATE	
ASIM	SHAHRAN	10074	\$94298.0000	INCREASE	YES	01/18/09	

BINGHAM DEVOREAUX	AISHA KENYA	Y	10260 10260	\$32121.0000 \$27349.0000	RESIGNED APPOINTED	YES YES	01/20/09 01/25/09	ZELLER	JONATHAN J	06405	\$40321.0000	RESIGNED	YES	12/21/08
DURRANT			10260	\$27349.0000	APPOINTED	YES	01/25/09				OARD OF ELECTION	0 / 0 0		
GIBBONS GILLIAM			10260 10124	\$27349.0000 \$62735.0000	APPOINTED INCREASE	YES NO	01/25/09 01/18/09				ERIOD ENDING 02/2	0/09		
HARRISON HELFER			10026 10124	\$99982.0000 \$68000.0000	INCREASE RESIGNED	YES YES	01/25/09 01/25/09	NAME		TITLE	SALARY	ACTION	PROV	EFF DATE
HENDRIX			10124	\$27349.0000	APPOINTED	YES	01/25/09	ALSTON	SYLVIA	94367	\$11.5500	RESIGNED	YES	02/02/09
HUTCHINSON JIMENEZ	MICHAEL ROSAURA		10026 13615	\$95220.0000 \$44225.0000	INCREASE APPOINTED	NO YES	01/25/09 01/11/09	BOUGIAMAS BROOKS	JOHN S	94206 94367	•	INCREASE APPOINTED	YES YES	02/08/09 01/25/09
JOSEPH	<b>JEFFREY</b>	E	10260	\$27349.0000	APPOINTED	YES	01/25/09	CONCEPCION	ALTAGRAC	94367	\$11.5500	APPOINTED	YES	01/25/09
LANDAIS MAGNO	ALEX GREGORY	В	10260 82984	\$27349.0000 \$102500.0000	APPOINTED APPOINTED	YES YES	01/25/09 01/20/09	KELLY	PATRICIA A	94232	\$15.7800	APPOINTED	YES	02/08/09
MELENDEZ	FELIX		10050	\$98807.0000	INCREASE	YES	01/18/09				PAIGN FINANCE BOA			
MOORE RIVERA			10260 10260	\$27349.0000 \$27349.0000	APPOINTED APPOINTED	YES YES	01/25/09 01/25/09			FOR E	ERIOD ENDING 02/2	0/09		
ROGERS	APRIL	L	10260	\$27349.0000	APPOINTED	YES	01/25/09	NAME		TITLE	SALARY	ACTION	PROV	EFF DATE
STRACHAN STROCCHIA	NICOLA NEIL	L	10260 10260	\$27349.0000 \$31451.0000	APPOINTED RESIGNED	YES YES	01/25/09 11/25/08	GORDON-SMITH	DENISE A			APPOINTED	YES	02/08/09
WADE	ORQUIDIA		10260	\$27349.0000	APPOINTED	YES	01/25/09							
WILSON	YOLANDA	D	10260	\$27349.0000	APPOINTED	YES	01/25/09				PLOYEES RETIREMENT PERIOD ENDING 02/20			
				NSUMER AFFAIRS	. / 0.0					1010	ERIOD ERDING 01/1	0,00		
			FOR PER	IOD ENDING 02/06	5/09			NAME		TITLE NUM	SALARY	ACTION	PROV	EFF DATE
NAME			TITLE NUM	SALARY	ACTION	PROV	EFF DATE	CHEE	ELESSIA Y			INCREASE	YES	08/14/08
FERNANDEZ	CAMILLE		10251	\$25608.0000	RESIGNED	YES	11/25/08	JONES KHATSERNOVA	DEVON M MARINA	10251 40493	•	RESIGNED INCREASE	YES YES	02/01/09 06/01/08
MYER SIMON	ER IGOR	W	13631 10124	\$59702.0000 \$47563.0000	TERMINATED INCREASE	NO YES	01/23/09 09/28/08	ZHEN	YU	40493	\$48961.0000	INCREASE	NO	06/01/08
							,,	ZHOVNA	SHEYVA	40493	\$49481.0000	INCREASE	YES	06/01/08
		Ι		CITYWIDE ADMIN S IOD ENDING 02/06						PRESIDE	NT BOROUGH OF MAN	HATTAN		
					-,					FOR E	ERIOD ENDING 02/2	0/09		
NAME		_	TITLE NUM	SALARY	ACTION	PROV	EFF DATE	l		TITLE				
BROADHURST		В	90644	\$28777.0000	DISMISSED	YES	01/11/09	NAME BILLINGS	DAWN I	NUM 56057	\$49332.4000	ACTION INCREASE	<u>PROV</u> YES	<u>EFF DATE</u> 12/01/08
BYROM CASTILLO	DAVID CHRISTIA	D	91940 70815	\$296.8700 \$45282.0000	APPOINTED RESIGNED	NO YES	01/20/09 01/14/09	GANS	SHIRA J			APPOINTED	YES	01/28/09
COBB	DERRICK	.,	10251	\$14.4700	RESIGNED	YES	12/20/08	LODHI	PAIMAAN K	10025	\$53000.0000	INCREASE	YES	02/01/09
DELUCCIA FRAZIER	ROBERT		56057 90644	\$18.6200 \$28777.0000	RETIRED DECEASED	YES YES	01/31/09 12/26/08			BORG	UGH PRESIDENT-BRO	NX		
FREEDMAN GEORGEWILL	JEREMY OPIRIBO	s	30087 20310	\$49169.0000 \$59105.0000	RESIGNED RESIGNED	YES YES	01/27/09 01/20/09				ERIOD ENDING 02/2			
NAPOLI	PAUL		12749	\$32857.0000	APPOINTED	YES	10/19/08			TITLE				
ORR ORTEGA	CHARLES JAYSON	E	70810 13631	\$31614.0000 \$40.9900	APPOINTED DECEASED	YES YES	01/22/08 01/14/09	NAME		NUM	SALARY	ACTION	PROV	EFF DATE
REINHOLD	JOHN	W	91644	\$363.9200	APPOINTED	YES	01/25/09	PILLOT	PATRICIA	12626	\$62369.0000	TERMINATED	NO	11/02/08
RODRIGUEZ ROGERS	FRANCISC SHELLISE	TT.	91915	\$296.8700 \$9.3100	DISMISSED RESIGNED	NO YES	01/26/09 01/17/09			BOROI	GH PRESIDENT-BROOM	KT.YN		
ROTH			90644	\$25023.0000	TERMINATED	YES	01/11/09				ERIOD ENDING 02/2			
STALLWORTH WARNER	ELOISE TRACEY	0	10251 31105	\$32752.0000	RETIRED APPOINTED	YES YES	12/25/08							
WILEY	WILLIAM	U	80609	\$37189.0000 \$31489.0000	DISMISSED	NO	12/14/08 01/11/09	NAME		TITLE NUM	SALARY	ACTION	PROV	EFF DATE
				ATTODNEY MANUAT	DOT 3 AT			JOSEPH	JAHMILA K		\$43878.0000	RESIGNED	YES	02/03/09
		1		ATTORNEY-MANHAT OD ENDING 02/06						POPOIIO	H PRESIDENT-STATE	N TC		
			TITLE								ERIOD ENDING 02/20			
NAME	202.00	_	NUM	SALARY	ACTION	PROV	EFF DATE							
ADLER BOBBITT	MAX SHAKIRA	J	30830 56056	\$46100.0000 \$30066.0000	APPOINTED RESIGNED	YES YES	01/29/09 01/27/09	NAME		TITLE NUM	SALARY	ACTION	PROV	EFF DATE
CAPOZZOLO	ANTHONY		30114	\$117000.0000	RESIGNED	YES	01/18/09	FRANZOLIN	ANTHONY V		·	RESIGNED	YES	09/13/08
DE CASTRO DIMARE	CESAR MICHAEL		30114 30832	\$86500.0000 \$99540.0000	RESIGNED RETIRED	YES YES	01/04/09 01/30/09	FURNO, JR. GUERIN	STEPHEN C	56056 56056	•	RESIGNED INCREASE	YES YES	01/13/09 12/16/07
DOYLE			30830	\$48672.0000	RESIGNED	YES	01/23/09	SORRENTINO		. 56056	•	RESIGNED	YES	08/08/08
HICKEY LOUIS - CHARLES	LAWRENCE STEPHANI	F	30831 56057	\$54500.0000 \$34832.0000	APPOINTED RESIGNED	YES YES	01/20/09 01/21/09							
MAHONEY	BRIDGET	С	56057	\$45802.0000	RESIGNED	YES	01/21/09				E OF THE COMPTROL			
MISHEN MUSUMECI	PHILIP SANDRA	L	91717 30114	\$329.0000 \$87500.0000	RESIGNED RESIGNED	YES YES	01/04/09 01/18/09			FOR E	ERIOD ENDING 02/20	0/09		
NAYSHLOS		P	56057	\$34588.0000	RESIGNED	YES	01/30/09	l		TITLE				
NOVELLINO PROKOP	SALVATOR CHRISTOP	J	30831 30114	\$80473.0000 \$99500.0000	RETIRED RESIGNED	YES YES	01/30/09 01/18/09	NAME BATISTA, JR.	JOSE M	NUM 60861	<u>SALARY</u> \$66490.0000	ACTION INCREASE	<u>PROV</u> YES	<u>EFF DATE</u> 02/08/09
REBOLD	JONATHAN	E	30114	\$71000.0000	APPOINTED	YES	01/18/09	CANNADY	TRUDY	40502	•	INCREASE	YES	02/08/09
SALOME SVERD	JENNIFER FARRYL	м	56057 30830	\$33169.0000 \$50206.0000	RESIGNED RESIGNED	YES YES	12/31/08 01/23/09	CORBETT		10025		INCREASE	YES	02/08/09
XEPOLITOS	CONSTANC	M	30832	\$90497.0000	RETIRED	YES	01/24/09	DOLCE ECHEVARRIA-PERE	ALEXANDR ARELIS	30087 10025	•	RESIGNED INCREASE	YES YES	02/05/09 02/01/09
			BRONX	DISTRICT ATTORNE	ΣΥ			ELFERS		10001	•	INCREASE	YES	02/08/09
			FOR PER	IOD ENDING 02/06	5/09			ERCOLANO	PAUL S		•	INCREASE	YES	02/08/09
			TITLE					GOODMAN GRIFFIN	BRUCE M	10001 60860	•	RETIRED DECREASE	YES YES	11/02/06 02/01/09
NAME KIMURA	NORIKO	_	<u>NUM</u> 56057	<u>SALARY</u> \$30000.0000	ACTION RESIGNED	<u>PROV</u> YES	<u>EFF DATE</u> 12/14/08	HOSCHANDER	SYLVIA	10001	\$76500.0000	INCREASE	YES	02/08/09
MALDONADO	JORGE		52406	\$22888.0000	RESIGNED	YES	01/25/09	IANNAZZO KRIGSMAN	ELENA HARVEY	40910 60861	•	RESIGNED DECREASE	YES YES	02/12/09 02/01/09
PENNISI	KRISTINA	ь	56057	\$29882.0000	APPOINTED	YES	01/20/09	LEARY		10001	•	INCREASE	YES	02/08/09
		D		ATTORNEY KINGS				MELENDEZ MULLANY	MIGUEL MARYANNE P	13198	•	APPOINTED INCREASE	YES YES	02/01/09 02/08/09
			FOR PER	IOD ENDING 02/06	5/09			MUSHEYEVA TARRANT	VERONIKA GEORGE R	40502	•	INCREASE DECREASE	YES YES	02/08/09
NAME			TITLE NUM	SALARY	ACTION	PROV	EFF DATE	TAWFIK		60861	•	INCREASE	YES	02/01/09 02/08/09
ALMEDINA		A	30832	\$75130.0000	RETIRED	YES	01/27/09	TUMARKIN	GARY	60861	\$68490.0000	DECREASE	YES	02/01/09
BABCOCK GERALD			30114 52406	\$52196.0000 \$24563.0000	RESIGNED DECEASED	YES YES	01/22/09 08/03/08			OFFICE	OF MANAGEMENT & 1	BUDGET		
MALLOY	KATHLEEN		30114	\$50000.0000	RESIGNED	YES	01/25/09			FOR E	ERIOD ENDING 02/2	0/09		
MCMANUS RIVERA			30114 56057	\$54240.0000 \$40000.0000	RESIGNED APPOINTED	YES YES	01/18/09 01/25/09	NAME		TITLE NUM	SALARY	ACTION	PROV	EFF DATE
		_	NT @ MP T ~ C	ATTODNEY ONG CO	איזואיזיע			ARNOLD	RACHEL M	06088	\$48482.0000	APPOINTED	YES YES	02/08/09
		1		ATTORNEY QNS CO IOD ENDING 02/06				HESLIN KENDZIOR	EDWARD ELIZABET A		\$80206.0000	RETIRED RESIGNED	YES	06/03/07 02/01/09
			TITLE					KLEMPNER MA	SETH G	06088	\$48482.0000	RESIGNED RESIGNED	YES YES	02/11/09 02/01/09
NAME	70.75-	_	NUM	SALARY	ACTION	PROV	EFF DATE	MCCAFFREY STRICKLAND	KEVIN BRANCH B		\$48482.0000	APPOINTED APPOINTED	YES YES <b>YES</b>	02/08/09 02/01/09
D'ARRIGO JORNSAY-SILVERB		G R	30114 56057	\$70500.0000 \$29882.0000	RESIGNED RESIGNED	YES YES	01/27/09 01/24/09	ULREY	PRESCOTT D	30080	•	APPOINTED	IES	12/07/08
KATZ			30114	\$122500.0000	APPOINTED	YES	01/18/09			FOR E	LAW DEPARTMENT ERIOD ENDING 02/2	0/09		
LEE LOWENBURG	BRIAN MARY	s	30114 30114	\$97000.0000 \$97500.0000	RESIGNED INCREASE	YES YES	01/18/09 01/18/09			TITLE				
		-					•	NAME		NUM	SALARY	ACTION	PROV	EFF DATE
		נע		ATTORNEY-SPECIAL IOD ENDING 02/06				ANGELETTIE BHAKTA	EDWINA L	30080 40482		DECREASE RESIGNED	NO YES	12/08/08 10/23/08
				2 32,00				BRACERO	DAMARIS	40482	\$44208.0000	INCREASE	NO	03/30/08
NAME			TITLE NUM	SALARY	ACTION	PROV	EFF DATE	BROWN CABRERA	VICTORIA A			INCREASE RESIGNED	YES YES	12/07/08 07/08/08
KATZ	MARK	L	30114	\$104000.0000	RESIGNED	YES	01/18/09	CHAN	DONNA	30726	\$33632.0000	RESIGNED	YES	09/03/08
			D### = -	ADMINICAND	INGG			CUMBERBATCH ELSTEIN	YVETTE S SUSANNE	30112 30080		APPOINTED RESIGNED	YES NO	01/11/09 02/07/09
				ADMINISTRATOR-KI IOD ENDING 02/06				FORRESTER-CAMPO	LISA B	12626	\$56066.0000	INCREASE	YES	01/20/09
								HLAMENKO MACK	VIKTORIY JUSTIN J	10605 10251		RESIGNED RESIGNED	NO YES	10/01/08 02/01/09
NAME			TITLE NUM	SALARY	ACTION	PROV	EFF DATE	MILLER	CHRISTOP C	30112	\$57358.0000	RESIGNED	YES	02/11/09
STEIN	BRUCE	L	94354	\$123030.0000	INCREASE	YES	01/22/09	MONTGOMERY ROMERO	SHANE RONNY	80609 40482		TERMINATED APPOINTED	YES YES	01/25/09 02/01/09
				TOP OF """				SECK	NDEYE M	40482	\$35283.0000	RESIGNED	YES	01/22/09
				ICE OF THE MAYOR				SMITH SOUVATZIS	AISHAH S			APPOINTED RESIGNED	NO YES	12/07/08 08/10/08
			FOR PER	IOD ENDING 02/20	,, 03			WALKER-DIALLO	CAROLYN	30112	\$70898.0000	RESIGNED	YES	02/12/09
NAME			TITLE	CALYDA	<b>ACTITON</b>	DROTZ	EFF DATE	WILLIAMS	TIFFANY M	10251	\$18.5700	RESIGNED	YES	11/14/08
NAME CHO		Y	<u>NUM</u> 06405	<u>SALARY</u> \$37000.0000	ACTION APPOINTED	<u>PROV</u> YES	02/05/09				MENT OF CITY PLANI			
FAIN	JESSICA	E	0527A	\$49346.0000	INCREASE	YES	02/01/09			FOR I	PERIOD ENDING 02/20	0/09		
GORTON HEINZ			30070 06008	\$70000.0000 \$46050.0000	INCREASE RESIGNED	YES YES	12/12/08 01/04/09			TITLE				
JIMENEZ OFFEN	JOSE		0668A	\$61000.0000	INCREASE	YES YES	11/30/08 02/03/09	NAME CHENG	KAY J	NUM	SALARY	ACTION RESIGNED	PROV YES	EFF DATE 09/24/08
RICHTER	RONALD	E	0527A 10026	\$70000.0000 \$159720.0000	APPOINTED RESIGNED	YES	01/04/09	LYNN PHILLIPS	ADAM D		\$51473.0000	RESIGNED RESIGNED	YES NO	10/22/08 11/21/08
ROUNTREE SUMMERS	JANEY PATRICIA	О Т.	0527A 0668A	\$85000.0000 \$62000.0000	APPOINTED APPOINTED	YES YES	02/01/09 02/01/09	WOLFF		10053		INCREASE	YES	02/10/09
YEAW	JENNIFER			\$62000.0000 \$65000.0000	RESIGNED	YES	02/01/09 01/27/09							<b>☞</b> m25
								-						

### READER'S GUIDE

The City Record (CR) is, published each business day and includes notices of proposed New York City procurement actions, contract awards, and other procurement-related information. Solicitation notices for most procurements valued at or above \$100,000 for information technology and for construction and construction related services, above \$50,000 for other services, and above \$25,000 for other goods are published for at least one day. Other types of procurements, such as sole source, require notice in the City Record for five consecutive days. Unless otherwise specified, the agencies and offices listed are open for business Mondays thru Fridays from 9:00 A.M. to 5:00 P.M. except legal holidays.

#### NOTICE TO ALL NEW YORK CITY CONTRACTORS

The New York State Constitution ensures that all laborers. workers or mechanics employed by a contractor or subcontractor doing public work are to be paid the same wage rate that prevails in the trade where the public work is being done. Additionally, New York State Labor Law §§ 220 and 230 provide that a contractor or subcontractor doing public work in construction or building service must pay its employees no less than the prevailing wage. Section 6-109 (the Living Wage Law) of the New York City Administrative Code also provides for a "living wage", as well as prevailing wage, to be paid to workers employed by City contractors in certain occupations. The Comptroller of the City of New York is mandated to enforce prevailing wage. Contact the NYC Comptrollers Office at www.comptroller.nyc.gov, click on Labor Law Schedules to view rates.

New York City's "Burma Law" (Local Law No. 33 of 1997) No Longer to be Enforced. In light of the United States Supreme Court's decision in **Crosby v. National Foreign** Trade Council, 530 U.S. 363 (2000), the City has determined that New York City's Local Law No. 33 of 1997 (codified in Administrative Code Section 6-115 and Charter Section 1524), which restricts City business with banks and companies doing business in Burma, is unconstitutional. This is to advise, therefore, that the language relating to Burma contained in existing New York City contracts may

## CONSTRUCTION/CONSTRUCTION SERVICES OR CONSTRUCTION RELATED SERVICES

The City of New York is committed to achieving excellence in the design and construction of its capital program, and building on the tradition of innovation in architecture and engineering that has contributed to the City's prestige as a global destination.

### VENDOR ENROLLMENT APPLICATION

New York City procures approximately \$7 billion worth of goods, services, construction and construction-related services every year. The NYC Procurement Policy Board Rules require that agencies primarily solicit from established mailing lists called bidder/proposer lists. To register for these lists--free of charge-, prospective suppliers should fill out and submit the NYC-FMS Vendor Enrollment application.

- Online at http://nyc.gov/selltonyc
- To request a hardcopy application, call the Vendor Enrollment Center at (212) 857-1680.

## **Attention Existing Suppliers:**

Even if you already do business with NYC agencies, be sure to fill out an application. We are switching over to citywide, centralized Bidders Lists instead of the agency-specific lists previously used to issue notices about upcoming contract opportunities. To continue receiving notices of New York City contract opportunities, you must fill out and submit a NYC-FMS Vendor Enrollment application.

If you are uncertain whether you have already submitted an application, call us at (212) 857-1680.

### SELLING TO GOVERNMENT TRAINING WORKSHOP

New and experienced vendors are encouraged to register for a free training course on how to do business with New York City. "Selling to Government" workshops are conducted by the Department of Small Business Services, 110 William Street, New York, NY 10038. Morning and afternoon sessions are convened on the first Tuesday of each month. For more information, and to register, call (212) 618-8845.

### PRE-QUALIFIED LIST

New York City procurement policy permits agencies to develop and solicit from pre-qualified lists of vendors, under prescribed circumstance. When it is decided by an agency to develop a pre-qualified list, criteria for pre-qualification must be clearly explained in the solicitation and notice of the opportunity to pre-qualify for that solicitation must be published in at least five issues of the CR.

Information and qualification questionnaires for inclusion on such list may be obtained directly from the Agency Chief Contracting Officer at each agency, (see Vendor Information Manual). A completed qualification Questionnaire may be submitted to the Chief Contracting Officer at any time, unless otherwise indicated and action (approval or denial) shall be taken by the agency within 90 days from the date of submission. Any denial or revocation of pre-qualified status can be appealed to the Office of Administrative Trials and Hearings, (OATH), Section 3-11 of the Procurement Policy Board Rules describes the criteria for the general use of prequalified lists.

#### NON-MAYORAL ENTITIES

The following agencies are not subject to Procurement Policy Board rules and do not follow all of the above procedures: City University, Department of Education, Metropolitan Transportation Authority, Health & Hospitals Corporation, Housing Authority. Suppliers interested in applying for inclusion on bidders list should contact these entities directly (see Vendor Information Manual) at the addresses given.

#### PUBLIC ACCESS CENTER

The Public Access Center is available to suppliers and the public as a central source for supplier-related information through on-line computer access. The Center is located at 253 Broadway, 9th floor, in lower Manhattan, and is open Monday through Friday from 10:00 A.M to 3:00 P.M. For information, contact the Mayor's Office of Contract Services at (212) 788-0010.

#### ATTENTION: NEW YORK CITY MINORITY AND WOMEN OWNED BUSINESS ENTERPRISES

Join the growing number of Minority and Women Owned Business Enterprises (M/WBEs) that are competing for New York City's business. In order to become certified for the program, your company must substantiate that it: (1) is at least fifty-one percent (51%) owned, operated and controlled by a minority or woman and (2) is either located in New York City or has a significant tie to New York City's business community. To obtain a copy of the certification application and to learn more about the program, contact the New York City Department of Small Business Services, 110 William Street, 2nd Floor, New York, New York 10038 (212) 513-6311.

### PROMPT PAYMENT

It is the policy of the City of New York to pay its bills promptly. The Procurement Policy Board Rules generally require that the City pay its bills within 30 days after the receipt of a proper invoice. The City now pays interest on all late invoices. The grace period that formerly existed was eliminated on July 1, 2000. However, there are certain types of payments that are not eligible for interest. These are listed in Section 4-06 of the Procurement Policy Board Rules. The Comptroller and OMB determine the interest rate on late payments twice a year, in January and in July.

#### PROCUREMENT POLICY BOARD RULES

The Rules may also be accessed on the City Website, http://nyc.gov/selltonyc

#### COMMON ABBREVIATIONS USED IN THE CR

The CR contains many abbreviations. Listed below are simple explanations of some of the most common ones

appearing in the CR:
AB Acceptable Brands List
ACAccelerated Procurement
AMTAmount of Contract
BLBidders List
CSBCompetitive Sealed Bidding
(including multi-step)
$CB/PQCB \ from \ Pre-qualified \ Vendor \ List$
CPCompetitive Sealed Proposal
(including multi-step)
CP/PQ CP from Pre-qualified Vendor List.

CR .....The City Record newspaper DA.....Date bid/proposal documents available DUE ......Bid/Proposal due date; bid opening date EM .....Emergency Procurement

 $IG.....Intergovernmental\ Purchasing$ LBE.....Locally Based Business Enterprise M/WBE .....Minority/Women's Business Enterprise

.Negotiated Acquisition NOTICE....Date Intent to Negotiate Notice was published .Award to Other Than Lowest Responsible &

Responsive Bidder/Proposer PIN.....Procurement Identification Number

PPB.....Procurement Policy Board PQ.....Pre-qualified Vendors List

RS.....Source required by state/federal law or grant SCE.....Service Contract Short-Term Extension

DP.....Demonstration Project SS.....Sole Source Procurement

ST/FED.....Subject to State &/or Federal requirements

### KEY TO METHODS OF SOURCE SELECTION

The Procurement Policy Board (PPB) of the City of New York has by rule defined the appropriate methods of source selection for City procurement and reasons justifying their use. The CR procurement notices of many agencies include an abbreviated reference to the source selection method utilized. The following is a list of those methods and the abbreviations used:

### CSB.....Competitive Sealed Bidding

(including multi-step)

 $Special\ Case\ Solicitations/Summary\ of\ Circumstances:$ 

### CP ......Competitive Sealed Proposal (including multi-step)

CP/1 .....Specifications not sufficiently definite  ${
m CP/2}$  ......Judgement required in best interest of City CP/3 .....Testing required to evaluate CB/PQ/4 ....

### CP/PQ/4 ....CB or CP from Pre-qualified Vendor List/

Advance qualification screening needed DP.....Demonstration Project

SS.....Sole Source Procurement/only one source RS.....Procurement from a Required Source/ST/FED NA.....Negotiated Acquisition

For ongoing construction project only: NA/8.....Compelling programmatic needs

NA/9.....New contractor needed for changed/additional

NA/10......Change in scope, essential to solicit one or limited number of contractors

NA/11......Immediate successor contractor required due to termination/default

For Legal services only:

NA/12.....Specialized legal devices needed; CP not advantageous

WA .....Solicitation Based on Waiver/Summary of Circumstances (Client Services/BSB or CP

WA1 ......Prevent loss of sudden outside funding WA2 ......Existing contractor unavailable/immediate need

WA3 ......Unsuccessful efforts to contract/need continues IG .....Intergovernmental Purchasing (award only)

IG/F....Federal

IG/S.....State

IG/O .....Other

EM .....Emergency Procurement (award only) An unforeseen danger to:

EM/A....Life

EM/B.....Safety

EM/C.....Property

EM/D.....A necessary service

AC ......Accelerated Procurement/markets with significant short-term price fluctuations

SCE.....Service Contract Extension/insufficient time; necessary service; fair price

Award to Other Than Lowest Responsible & Responsive Bidder or Proposer/Reason (award only)

OLB/a.....anti-apartheid preference

OLB/b.....local vendor preference

OLB/c....recycled preference OLB/d.....other: (specify)

#### HOW TO READ CR PROCUREMENT NOTICES

Procurement Notices in the CR are arranged by alphabetically listed Agencies, and within Agency, by Division if any. The notices for each Agency (or Division) are further divided into three subsections: Solicitations, Awards; and Lists & Miscellaneous notices. Each of these subsections separately lists notices pertaining to Goods, Services, or Construction.

Notices of Public Hearings on Contract Awards appear at the end of the Procurement Section. At the end of each Agency (or Division) listing is a paragraph giving the specific address to contact to secure, examine and/or to submit bid or proposal documents, forms, plans, specifications, and other information, as well as where bids will be publicly opened and read. This address should be used for the purpose specified UNLESS a different one is given in the individual notice. In that event, the directions in the individual notice should be followed. The following is a SAMPLE notice and an explanation of the notice format used by the CR.

### SAMPLE NOTICE:

### **POLICE**

### DEPARTMENT OF YOUTH SERVICES

SOLICITATIONS

Services (Other Than Human Services)

BUS SERVICES FOR CITY YOUTH PROGRAM - Competitive Sealed Bids- PIN# 056020000293 - DUE 04-21-03 AT 11:00 A.M.

Use the following address unless otherwise specified in notice, to secure, examine or submit bid/proposal documents, vendor pre-qualification and other forms; specifications/blueprints; other information; and for opening and reading of bids at date and time specified above NYPD, Contract Administration Unit, 51 Chambers Street, Room 310, New

York, NY 10007. Manuel Cruz (646) 610-5225.

**☞** m27-30

## ITEM

DEPARTMENT OF YOUTH SERVICES ■ SOLICITATIONS

POLICE DEPARTMENT

Services (Other Than Human Services

BUS SERVICES FOR CITY YOUTH PROGRAM PIN # 056020000293 DUE 04-21-03 AT 11:00 am

Use the following address unless otherwise specified in notice, to secure, examinesubmit bid/proposal documents; etc.

## EXPLANATION

Name of contracting division

Type of Procurement action

Category of procurement

Short Title

Method of source selection Procurement identification number Bid submission due 4-21-03 by 11:00 am; bid opening date/time is the same

Paragraph at the end of Agency Division listing giving contact information, or submit bid/information or and Agency Contact address

NYPD, Contract Administration Unit 51 Chambers Street, Room 310 New York, NY 10007. Manuel Cruz (646) 610-5225.

Indicates New Ad

Date that notice appears in City Record

## NUMBERED NOTES

m27-30

Numbered Notes are Footnotes. If a Numbered Note is referenced in a notice, the note so referenced must be read as part of the notice. 1. All bid deposits must be by company certified check or money order made payable to Agency or Company.