


THE CITY RECORD

Official Journal of The City of New York



VOLUME CXXXVI NUMBER 37

WEDNESDAY, FEBRUARY 25, 2009

PRICE \$4.00

| TABLE OF CONTENTS | | |
|---|--|--|
| PUBLIC HEARINGS & MEETINGS | | |
| Brooklyn Borough President | | |
| Manhattan Borough President | | |
| Staten Island Borough President $\dots561$ | | |
| City Council | | |
| City Planning Commission561 | | |
| Community Boards584 | | |
| Deferred Compensation Plan Board $\dots584$ | | |
| Educational Construction Fund $\dots \dots 584$ | | |
| Landmarks Preservation Commission584 | | |

| Board of Standards and Appeals585 |
|---|
| Transportation |
| PROPERTY DISPOSITION |
| Citywide Administrative Services $\dots586$ |
| Division of Municipal Supply Services .586 |
| Sale by Sealed Bid586 |
| Police |
| Auction586 |
| PROCUREMENT |
| City University |
| Citywide Administrative Services $\dots587$ |
| Division of Municipal Supply Services .587 |
| <i>Vendor Lists</i> |

| Office of Emergency Management 587 |
|---|
| Environmental Protection587 |
| Bureau of Wastewater Treatment 587 |
| Financial Information Services Agency587 |
| Contracts Unit587 |
| Health and Hospitals Corporation 587 |
| Homeless Services |
| Office of Contracts and Procurement 587 |
| Housing Authority |
| Parks and Recreation |
| Capital Projects Division |

| School Construction Authority |
|---|
| Contract Administration |
| Contract Section |
| Transportation |
| Bridges |
| AGENCY RULES |
| Buildings |
| Health and Mental Hygiene $\dots \dots .590$ |
| SPECIAL MATERIALS |
| $Housing\ Preservation\ and\ Development\ \ .591$ |
| Changes in Personnel |
| READERS GUIDE 592 |
| LATE NOTICE |
| Financial Information Services Agency .591 |

THE CITY RECORD

MICHAEL R. BLOOMBERG, Mayor

MARTHA K. HIRST, Commissioner, Department of Citywide Administrative Services. ELI BLACHMAN, Editor of The City Record.

Published Monday through Friday, except legal holidays by the Department of Citywide Administrative Services of the City of New York under Authority of Section 1066 of the New York City Charter.

Subscription-\$500 a year; daily, \$4.00 a copy (\$5.00 by mail) POSTMASTER: Send address changes to THE CITY RECORD, 1 Centre Street, Room 2208, New York, N.Y. 10007 - 1602

Periodicals Postage Paid at New York, N.Y.

Editorial Office 1 Centre Street, Room 2208 New York N.Y. 10007-1602 Telephone (212) 669-8252

Subscription Changes/Information 1 Centre Street, Room 2208 New York N.Y. 10007-1602 Telephone (212) 669-8252

The City of New York Home Page provides Internet access via the WORLD WIDE WEB to solicitations and awards http://www.nyc.gov/cityrecord

PUBLIC HEARINGS AND MEETINGS

See Also: Procurement; Agency Rules

BROOKLYN BOROUGH PRESIDENT

PUBLIC HEARINGS

NOTICE IS HEREBY GIVEN that Brooklyn Borough President Marty Markowitz will hold a meeting and public hearing of the Brooklyn Borough Board in the Community Room, First Floor, Brooklyn Borough Hall, 209 Joralemon Street, Brooklyn, New York 11201, commencing at 6:00 P.M. on Tuesday, March 3, 2009.

Purchaser: M&B Construction, Inc. Property: 14,800 square feet at 94-96 and 102 Williams Avenue between Liberty Avenue and Atlantic Avenue within the East New York Industrial Business Zone Block: 3682, Lot 53, 54 and 56 Community Board #5 City Council District #37

Note: To request a sign language interpreter, or to request TTD services, call Mr. Andrew Steininger at $(718)\ 802-3877$ at least 5 business days before the day of the hearing.

f24-25

MANHATTAN BOROUGH PRESIDENT

■ PUBLIC HEARINGS

Manhattan Borough President Scott M. Stringer and The Manhattan Borough Board invite you to testify at their FY 2010 Budget Hearings on the Mayor's preliminary budget

Come testify and let the Borough President know if your community's priorities are addressed by the Mayor's plan.

The Mayor's Preliminary Budget can be viewed at: http://www.nyc.gov/html/omb/downloads/pdf/tech1_09.pdf

Downtown Hearing: Tuesday, February 24, 2009, 3:00 P.M. to 7:00 P.M., Municipal Building, 1 Centre Street, 19th Floor

Northern Manhattan Hearing: Wednesday, February 25, 2009, 3:00 P.M. to 7:00 P.M.

Adam Clayton Powell Jr. State Office Building, 163 West 125th Street, 2nd Floor - Art Gallery

Testimony will be taken on a first come, first served basis. Please bring three copies of your testimony and limit your remarks to 3 minutes. A Photo ID is required to access both Budget Meetings

Please RSVP at (212) 669-4462 or

hearings@manhattanbp.org.

STATEN ISLAND BOROUGH **PRESIDENT**

■ MEETING

Notice of Public Meeting of the Staten Island Borough Board on Wednesday, March 4, 2009 at 5:30 P.M. at Borough Hall -Stuyvesant Place in the Conference Room 122, Staten Island, New York 10301.

CITY COUNCIL

■ PUBLIC HEARINGS

NOTICE IS HEREBY GIVEN THAT the Council has scheduled the following public hearing on the matter indicated below:

The Subcommittee on Landmarks, Public Siting and Maritime Uses will hold a public hearing on the following matter in the Council Committee Room, City Hall, New York City, New York 10007, commencing at 11:00 A.M. on Wednesday, March 4, 2009:

QUEENS CB-08

20095340 HHQ

Application submitted by the New York Health and Hospitals Corporation pursuant to Section 7385(6) of its Enabling Act requesting the approval of the surrender of a parcel of land located on the campus of the Queens Hospital Center on Goethals Avenue to the Department of Education, to facilitate the development a parking lot for the Gateway School.

● f25-m4

HEARINGS

HEARING BY THE COMMITTEE ON HOUSING AND **BUILDINGS**

THE COMMITTEE ON HOUSING AND BUILDINGS WILL HOLD A HEARING ON MONDAY, MARCH 16, 2009 AT 10:00 A.M. IN THE COUNCIL CHAMBERS. CITY HALL, NEW YORK, NEW YORK 10007 ON THE FOLLOWING MATTERS:

Int. No. 923, a Local Law to amend the administrative code of the City of New York, in relation to extending the rent stabilization laws.

Res. No. 1815, a Resolution determining that a public emergency requiring rent control in the City of New York continues to exist and will continue to exist on and after April

A Calendar of speakers will be established in advance. Persons interested in being heard should write to the Honorable Christine C. Quinn, Speaker of the City Council, City Hall, New York, New York 10007, setting forth their name, representation and viewpoints.

> Michael McSweeney Acting City Clerk, Clerk of the Council

HEARING BY THE COMMITTEE ON RULES, PRIVILEGES AND ELECTIONS

THE COMMITTEE ON RULES, PRIVILEGES AND ELECTIONS WILL HOLD A HEARING ON THURSDAY, FEBRUARY 26 AT 10:00 A.M. IN THE COUNCIL CHAMBERS, CITY HALL, NEW YORK, NEW YORK 10007 ON THE FOLLOWING MATTERS:

Appointment

• Preconsidered-M, Communication from the Richmond County Republican Committee recommending the name of John P. Sipp, Jr. to the Council, regarding his appointment to the New York City Board of Elections pursuant to § 3-204 of the New York State Election Law. Should the Council appoint Mr. Sipp, he will serve the remainder of a four-year term that began on January 1, 2009 and ends on December

Advice and Consent

• Preconsidered-M, Communication from the Mayor submitting the name of Michael Phillips, M.D. for appointment as a member of the New York City Board of Health pursuant to §§ 31 and 553 of the New York City Charter. Should Dr. Phillips receive the advice and consent of the Council, he will serve the remainder of a six-year term that expires on May 31, 2014.

AND SUCH OTHER BUSINESS AS MAY BE **NECESSARY**

A Calendar of speakers will be established in advance. Persons interested in being heard should write to the Honorable Christine C. Quinn, Speaker of the City Council, City Hall, New York, New York 10007, setting forth their name, representation and viewpoints.

> Michael McSweeney Acting City Clerk, Clerk of the Council

f19-26

CITY PLANNING COMMISSION

PUBLIC HEARINGS

NOTICE IS HEREBY GIVEN THAT RESOLUTIONS Have been adopted by the City Planning Commission scheduling public hearings on the following matters to be held at Spector Hall, 22 Reade Street New York, New York, on Wednesday, March 4, 2009, commencing at 9:00 A.M.

CITYWIDE No. 1 WATERFRONT ZONING TEXT

CITYWIDE

N 090239 ZRY

IN THE MATTER OF an application submitted by the Department of City Planning pursuant to Section 201 of the New York City Charter, for an amendment of the Zoning Resolution of the City of New York, relating to modifications of Article VI, Chapter 2 (Special Regulations Applying in the Waterfront Area): and various related Sections of the Zoning

Matter in <u>underline</u> is new, to be added; Matter in strikeout is to be deleted: Matter with # # is defined in Section 12-10; * * * indicates where unchanged text appears in the Zoning Resolution

Article I

Chapter 2

Construction of Language and Definitions

12-10

DEFINITIONS

Waterfront area

f13-m16

The "waterfront area" is the geographical area comprising all #blocks# between the pierhead line and a line 800 feet landward from the #shoreline#. Where such line intersects a #block#, the entire #block# shall be included and the #waterfront area# boundary shall coincide with the centerline of the landward boundary #street# or other #block# boundary. Notwithstanding the above, any #zoning lot#, the boundaries of which were established prior to November 1, 1993, and which is not closer than 1,200 feet from the #shoreline# at any point and which does not abut a waterfront public park shall not be included in the #waterfront area#.

For the purposes of this definition, only #blocks# along waterways that have a minimum width of 100 feet between opposite #shorelines#, with no portion downstream less than 100 feet in width, shall be included within the #waterfront area#. However, #blocks# bounding the Gowanus Canal as shown on the City Map, north of Hamilton Avenue, Dutch Kills, and the portion of the Bronx River located south of the prolongation of East 172th Street shall be included within the #waterfront area#.

Article IV Chapter 2

Special Regulations Applying in the Waterfront Area

| Table of Contents |
|--|
| Table of Contents |
| GENERAL PURPOSES62-00 |
| GENERAL PROVISIONS62-10 |
| Definitions62-11 |
| Applicability to Developments in the Waterfront Area62-12 |
| Applicability of District Regulations62-13 |
| Requirements for Recordation |
| (moved to 62-634) |
| Integration of Waterfront Access Plans |
| (moved to 62-70) |
| (11100ea 10 02-10) |
| SPECIAL USE REGULATIONS62-20 |
| Classification of Uses in the Waterfront Area62-21 |
| Commercial Docking Facilities62-22 |
| Accessory Residential Docking Facilities62-23 |
| Uses on Piers and Platforms62-24 |
| Uses on Floating Structures62-25 |
| Special Use Regulations for Public Parking Facilities62-26 |
| Special Use Regulations for Public Parks, Playgrounds or |
| Private Parks |
| Special Sign Regulations |
| Special Use Regulations for Zoning Lots partially located within Commercial Districts Waterfront Access Plan BK 162-29 |
| within Commercial Districts waterfront Recess Francis F02-25 |
| SPECIAL BULK REGULATIONS62-30 |
| Bulk Computations on Waterfront Zoning Lots62-31 |
| Maximum Floor Area Ratio and Lot Coverage on Waterfront |
| Blocks62-32 |
| Special Yard Regulations on Waterfront Blocks62-33 |
| Height and Setback Regulations On Waterfront Blocks62-34 |
| Special Bulk Regulations in Certain Areas Within |
| Community District 1, Brooklyn62-35 |
| REQUIREMENTS FOR WATERFRONT PUBLIC ACCESS |
| AREAS AND VISUAL CORRIDORS62-40 |
| Requirements for Applicability of Waterfront |
| Public Access Area Requirements62-41 |
| Design Requirements for Shore Public Walkways for Visual |
| Corridors |
| Requirements for Public Access on Piers62-43 |
| Requirements for Public Access on Floating Structures62-44 |
| Requirements for Upland Connections |
| Requirements for Supplemental Public Access Areas62-46 |
| Special Regulations for Zoning Lots that include Parks62-47 |
| Special Regulations for Water-Dependant uses and Other |
| Developments |
| nequirements for visual Corridors02-43 |
| SPECIAL PARKING AND LOADING REGULATIONS62-50 |
| Special Regulations for Accessory Residential Parking |
| Facilities62-51 |
| Special Regulations for Accessory Non-Residential Parking |
| Facilities |
| Parking Requirements for Commercial Docking Facilities62-53 |
| Parking and Loading Requirements for Floating Structures62-54 |
| Supplementary Regulations for All Parking Facilities62-55 |

GENERAL DESIGN STANDARDS AND MAINTENANCE OBLIGATIONS FOR THE WATERFRONT PUBLIC ACCESS AREAS......62-60 Design Options and Methodology_

Supplementary Regulations for Loading Facilities...

| General Requiremen | ts applying to Waterfro | ont Public Access |
|--------------------|-------------------------|-------------------|
| <u>Areas</u> | | 62-61 |
| Conoral Possiromon | ta for Dublia Aggas Are | 200 |

| Public Access Design Reference Standards | 62-62 |
|---|----------------|
| Specific Design Requirements for Public Access Pro- | $totypes_{_}$ |
| Maintenance and Operation Obligations for Waterfi | ront |
| Public Access Areas | 62-63 |
| | |

| r ublic Access Areas | 02-03 |
|--|--------------------|
| Design Requirements for Upland Connections and V | ïsual |
| Corridors | 62 64 |
| Design Requirements for Public Access on Piers | . 62-65 |
| Design Requirements for Floating Structure Public Access | 62-66 |
| Public Access Design Reference Standards | 62-67 |
| | |

| SPECIAL REVIEW PROVISIONS | 62-70 |
|--|-------|
| City Planning Certifications | 62-71 |
| Authorizations by the City Planning Commission | 62-72 |
| Special Permits by the City Planning Commission. | 62-73 |
| WATERFRONT ACCESS PLANS | 62-80 |
| General Provisions | 62-81 |
| Borough of The Bronx | 62-82 |
| Borough of Brooklyn | 62-83 |
| Borough of Manhattan | 62-84 |
| Borough of Queens | 62-85 |

Borough of Staten Island......62-86

Multi-Borough Plans.....

Appendix A Waterfront Plant List

Chapter 2 Special Regulations Applying in the Waterfront Area

62-10

GENERAL PROVISIONS

62-11

Definitions

Definitions specially applicable to this Chapter are set forth in this Section. The definitions of other defined terms are set forth in Section 12-10 (DEFINITIONS).

* * * Pier

A "pier" is a structure at the water's edge, not otherwise defined as a #platform#, that is:

- a pile-supported overwater structure, or a portion thereof, that projects from a #shoreline#, bulkhead or #platform#; or
- a solid-core structure, or a portion thereof, constructed for the docking of water-borne vessels, that projects from the land or from a #platform#.

Projections from #platforms# shall be considered #piers# if their length, measured from the portion of the #platform# from which they project, exceeds 50 percent of their width at such portion. Any further extensions from such projections shall be considered #piers# regardless of their configuration (see illustration).

Pier, existing

An "existing pier" is a #pier# of which at least 75 percent of its surface is visible in the aerial photographs of New York City flown by Lockwood, Kessler and Bartlett in April 1988.

A "new pier" is any #pier# other than an #existing pier#.

Platform

A "platform" is a pile-supported or solid-core structure at the water's edge, or a portion thereof, that:

- (a) is permanently connected to the land; and
- has a seaward dimension that does not exceed 50percent of its dimension along the land to which it is connected (see illustration).

Platform, existing

An "existing platform" is a #platform# of which at least 75 percent of its surface is visible in the aerial photographs of New York City flown by Lockwood, Kessler and Bartlett in April 1988.

Platform, new

A "new platform" is any #platform# other than an #existing platform#.

Supplemental public access area

A "supplemental public access area" is a waterview plaza; waterview park, waterview sitting area or residual public ${\underline{access}}$ area provided on a #waterfront zoning lot#, in addition to other required public access areas, in order to fulfill the waterfront public access requirements.

Upland connection

An "upland connection" is a pedestrian way which provides a public access route from a #shore public walkway# or a #supplemental public access area# to a public sidewalk within an open and accessible public #street#, #public park# or other accessible public place.

* * * Water coverage

..62-56

"Water coverage" is the portion of a #zoning lot# seaward of the #shoreline# that, when viewed directly from above, would be covered by a #pier#, #platform# or #floating structure#, including portions of #buildings or other structures# projecting over the water from such structures. #Water coverage# shall not include docking or navigational appurtenances which may project from the aforementioned structures.

For the purpose of applying #water coverage# to any provision of this Resolution relating to #lot area#, a #pier# or #platform# shall be structurally sound and physically ssible directly from the shore, with a surface capable of lawful occupancy. However, in no event shall the #water coverage# of a #building or other structure# projecting over the water from a #pier# or #platform# be included in #lot

Waterfront block, waterfront public park or waterfront

A "waterfront block;" "waterfront public park" or "waterfront zoning lot" is a #block#, #public park# or #zoning lot# in the #waterfront area# having a boundary at grade coincident with or seaward of the #shoreline#. For the purposes of this

- a #block# within the #waterfront area# shall include the land within a #street# that is not improved or open to the public, and such #street# shall not form the boundary of a #block#;
- (b) a #block# within the #waterfront area# that abuts a #waterfront public park# along the waterfront shall be deemed to be part of a #waterfront block#; and
- (c) a #zoning lot# shall include the land within any #street# that is not improved or open to the public and which is in the same ownership as that of any contiguous land.

However, any #block# or #zoning lot# in the #waterfront area# having a boundary within or coincident with the $\underline{boundaries\ of\ the\ Gowanus\ Canal\ as\ shown\ on\ the\ City\ Map}$ shall be a #waterfront block# or #waterfront zoning lot#, respectively.

Any #zoning lot#, the boundaries of which were established prior to November 1, 1993, and which is not closer than 1,200 feet from the #shoreline# at any point and which does not abut a #waterfront-public park#_along the waterfront, shall be deemed outside of the #waterfront block#.

Waterfront Public Access Area

A "waterfront public access area" is the portion of a #zoning <u>lot# required to be improved for public access. It may include</u> any of the following: #shore public walkway#, #upland connection#, #supplemental public access area#, or public access area on a #pier# or #floating structure#.

62-12

Applicability to Developments in the Waterfront Area

Within the #waterfront area#, all #developments# on #zoning lots# within #waterfront blocks# shall be subject to all provisions of this Chapter, unless stated otherwise. #Developments# on other #zoning lots# within the #waterfront area# shall be subject to the regulations of this Chapter only when part of a large-scale development, any portion of which is within a #waterfront block#, or when on #zoning lots# located in an area designated as part of a Waterfront Access Plan in accordance with Section 62-80 (WATERFRONT ACCESS PLANS). In addition, all #zoning lots# within the #waterfront area# shall be subject to the provisions of Section 62-71 (City Planning Certifications), inclusive. The provisions of this Chapter shall not be deemed to supersede or modify the regulations of any State or Federal agency having jurisdiction on affected properties.

Any #development# approved by special permit or authorization of the City Planning Commission or any #zoning lot# subject to a restrictive declaration in conjunction with a land use action by the City Planning Commission and City Council, or former Board of Estimate, as applicable, prior to October 25, 1993, may be started or continued pursuant to such special permit, authorization or the terms of such restrictive declaration.

Notwithstanding the provisions of this Chapter except as set forth in paragraphs (a) through (f) of this Section, the Commission may authorize modifications of such special permit or authorization, or the terms of a restrictive declaration may be modified by the City Planning Commission and, if applicable, the City Council, provided such modifications do not:

- increase the height or #lot coverage# of any (a) #building# in a #waterfront block# beyond the maximum set forth in Section 62-30 (SPECIAL BULK REGULATIONS);
- extend the location of the exterior walls of any (b) #building# within a #waterfront block# above the maximum base height for the district as set forth in Section 62-34 (Height and Setback Regulations on Waterfront Blocks);
- increase the total #floor area# on any #zoning lot# (c) within a #waterfront block# beyond the amount approved prior to October 25, 1993;
- (d) result in the obstruction of a required #visual corridor# or increase any existing obstruction of such #visual corridor#;
- increase the size of a #pier# or #platform# or the (e) size of any #building or other structure# on a #pier# or #platform# approved prior to October 25, 1993;
- involve a change that would create a requirement (f) for public access or #visual corridors# without providing such public access or #visual corridors# in accordance with the provisions of Section 62-40 (REQUIREMENTS FOR WATERFRONT PUBLIC ACCESS AREAS AND VISUAL CORRIDORS).

#Developments# for which an application for certification pursuant to this Chapter was filed prior to (date of adoption) may be continued pursuant to the regulations of this Chapter in effect at the time of such filing. Design changes for any previously certified application may be made only upon certification by the Chairperson of the City Planning Commission that such changes would result in greater accordance with the standards set forth in this Chapter. #Developments# for which an application for authorization or special permit pursuant to this Chapter was filed prior to (date of referral) may be continued pursuant to the regulations of this Chapter in effect at the time of such filing.

#Developments# for which an application for authorization or special permit other than authorizations or special permits pursuant to this Chapter was filed prior to (date of referral)

may be continued pursuant to the terms of such authorization or special permit, and, to the extent not modified under the terms of such authorization or special permit, in accordance with the regulations of this Resolution in effect at the time such authorization or special permit was

In addition to the provisions of Section 11-30 (BUILDING PERMITS ISSUED BEFORE EFFECTIVE DATE OF AMENDMENT), construction involving the alteration of existing #buildings# authorized pursuant to a building mit issued by the Departments of Buildings or Busin Services for any #development# for which an application, with complete plans and specifications for the entire nstruction and not merely a part thereof, was filed and pending with the Departments of Buildings or Business Services as of May 12, 1993, may be continued after October 25, 1993, provided that an application pursuant to Sect 62 70 (SPECIAL REVIEW PROVISIONS) is filed with the Department of City Planning within 30 days from October 25, 1993. Construction thereafter may continue for a period of one year after October 25, 1993, during which period either the Chairperson of the City Planning Commission certifies uant to Section 62 711 (Waterfront public as visual corridors) that there is compliance with the public access and #visual corridor# requirements of this Chapter or the City Planning Commission acts pursuant to Section 62 72 (Authorizations by the City Planning Commission) or 62 73 (Special Permits by the City Planning Commission) to a modification. If the Commission does not app modification, then the #development# shall comply with the requirements of Sections 62-40 (REQUIREMENTS FOR WATERFRONT PUBLIC ACCESS AND VISUAL CORRIDORS) and 62-60 (DESIGN STANDARDS FOR THE WATERFRONT_AREA).

62-132

Applicability of Chapters 4, 8 & 9 of Article VII

The following special permits by the City Planning Commission shall be applicable on #waterfront blocks# only as modified in the following Sections:

Section 74-922

(Certain large retail establishments) shall be applicable except that, on #existing #piers#, the provisions of Section 62-241 (Uses on existing piers and platforms) shall also be applicable.

The large-scale #development# provisions of Section 74-74 and Article VII, Chapters 8 and 9, shall be applicable, except that:

(c)

Any height and setback modifications within a #waterfront block# shall be subject to an additional finding that such modifications would result in a site plan with physical and visual and, where required, physical public access to the waterfront in a way that is superior to that which would be possible by strict adherence to the regulations of Section 62-341 (Developments on land and platforms).

62 - 14

Requirements for Recordation

(move to Section 62-634)

62 - 1562 - 14

Integration of Waterfront Access Plans

Requirements for Applications

(move to 62-70)

SPECIAL USE REGULATIONS

62-212 WE uses (Waterfront-Enhancing)

From Use Group 4:

Community centers

Houses of worship *Ice skating rinks, outdoor

*Non-commercial clubs, with restrictions

**#Public parks# or pPlaygrounds or private parks

Recreation centers, non-commercial

*Philanthropic or non-profit institutions without sleeping accommodations, excluding ambulatory diagnostic or treatment health care facilities listed in Use Group 4

Golf courses

*Tennis courts, outdoor

62-24

Uses on Piers and Platforms

#Piers# and #platforms# shall be classified as either existing or new for the purposes of the #waterfront area# regulations. A #pier# or #platform# shall be classified as existing only if at least 75 percent of the surface of such pile supported or solid core structure is visible in the aerial photographs of New York City flown by Lockwood, Kessler and Bartlett in April 1988.

#Uses# on #
existing #piers# or #
existing platforms# shall be subject to the provisions of Section 62-241. #Uses# on $\underline{\text{\#}}$ new #piers# or #<u>new</u> platforms# shall be subject to the provisions of Section 62-242.

Uses on existing piers and platforms

The #use# of an #existing #platform# may be continued or such #use# may be changed, #enlarged# or #extended# in accordance with the #use# regulations of the applicable

The #use# of an #existing #pier# may be continued or such #use# may be changed, #enlarged# or #extended# in accordance with the #use# regulations of the applicable district provided that any #use# within a #building or other structure# on the #pier# meets one of the following requirements:

Any #use# on an $\underline{#}$ existing #pier# not permitted by the foregoing provisions of this Section shall only be allowed by special permit of the City Planning Commission pursuant to Section 62-734 (Developments on piers or platforms).

62-242

Uses on new piers and platforms

#New #piers# and #new platforms# shall be limited to WD #uses# or to the following WE #uses#: #public parks# or playgrounds or publicly accessible private parks. Conversions from these #uses# to any other WE #use# are permitted only by special permit pursuant to Section 62-734 (Developments on piers or platforms).

* * 62-27

Special Use Regulations for Public Parks, Playgrounds or Private Parks

#Public parks#, pPlaygrounds or private parks shall be a permitted #use# in M2 and M3 Districts within the #waterfront area# in Community Districts 1, 2 and 4 in the Borough of Manhattan.

62 - 29

Special Use Regulations for Waterfront Access Plan

Aall Use Group 6 and 9 #uses# delineated in Section 62 212 (Waterfront enhancing uses) not otherwise permitted, shall be a permitted #uses# on any parcel identified in Waterfront Access Plan BK 1, provided that:

sch #use# is limited to not more than 10.000 square feet of #floor area# per establishment;

the total amount of #floor area# used for such #uses# does not exceed two percent of the total amount of #floor area# permitted on such parcel;

such #uses# are located below the level of the first #story# ceiling of a #building# or are located on a #pier# or #platform#.

Additionally, docks for water taxis and docks or mooring facilities for non-commercial pleasure boats (Use Group 6) shall be a permitted #uses# on any parcel identified in Waterfront Access Plan BK 1.

Special Use Regulations for R6, R7, R8, R9, and R10 **Districts**

R6 R7 R8 R9 R10

In the districts indicated, any Use Group 6 or 9 #use# listed in Section 62-212 (Waterfront enhancing uses) shall be a permitted #use# anywhere on the #zoning lot#, provided such #zoning lot# is partially located within a #commercial district#, and provided that:

- such #uses# have a public entrance fronting on a (a) #waterfront public access area# or a #street# that provides public access to a #shore public walkway#;
- <u>(b)</u> such #uses# are limited to not more than 10,000 square feet of #floor area# per establishment;
- (c) the total amount of #floor area# used for such #uses# does not exceed two percent of the total amount of #floor area# permitted on such #zoning
- such #uses# are located below the level of the first (d) #story# ceiling of a #building#, on a #pier# or #platform#, or in a kiosk within a #waterfront public access area# in accordance with the provisions for kiosks set forth in paragraph (e) of Section 62-612 (Permitted obstructions).

Special Provisions in Waterfront Access Plan BK-1

Docks for water taxis and docks or mooring facilities for noncommercial pleasure boats (Use Group 6) shall be permitted

#uses# on any parcel identified in Waterfront Access Plan

62-31

Bulk Computations on Waterfront Zoning Lots

On #waterfront zoning lots#, the areas of the #upland lot# and the #seaward lot# shall be computed separately.

<u>Upland lot</u>

All #bulk# regulations pertaining to the #upland lot# shall be satisfied entirely on such portion of the #zoning lot#. All #floor area, dwelling units# or #rooming units# generated by such portion shall be located within the #upland lot# and all #lot coverage# computations shall be based solely on the area of the #upland lot#.

(b) Seaward lot

Within the #seaward lot#, only the #water coverage# of #piers# or #platforms# $\underline{\text{that are}}$ structurally sound and physically accessible directly from the shore, with a surface capable of lawful occupancy shall be deemed to be #lot area# for the purpose of determining allowable #floor area, dwelling units# or #rooming units# on such structures or to satisfy any other #bulk# regulations, unless expressly stated otherwise. However, iIn no event shall the #water coverage# of a #building or other structure# projecting over the water from a #pier# or #platform# be included in #lot area#. #Lot coverage# provisions shall not apply to the #seaward lot#.

Except where all #piers#, #platforms# or #floating structures# are occupied #predominantly# by WD #uses#, the maximum #water coverage# permitted on a #zoning lot# shall not exceed 50 percent and the #water coverage# of an #existing #pier# or #platform# may not be increased by more than ten

Special provisions for bulk distribution $\frac{\mathbf{b}}{\mathbf{c}}$

#Floor area, dwelling units# or #rooming units# generated by $\underline{\#}$ existing # piers# or # platforms#within the #seaward lot# may be located anywhere on the #zoning lot# provided the amount on the #upland lot# does not exceed the maximum for the district on such portion of the #zoning lot# by more than 20 percent. No #bulk# distribution from the #seaward lot# shall be permitted for $\underline{\#}$ new #piers# or #platforms#, except within Waterfront Access Plan BK-1. Such #bulk# distribution shall be permitted for new portions of #piers# located within Waterfront Access Plan BK-1, provided that such new portion of the #pier# is accessed from a portion of an $\underline{\text{\#}}\text{existing \#}\text{pier\#}$ containing not less than 25 percent of the #water coverage# of such #existing #pier# and that the #water coverage# of the new and existing portions of the #pier# does not exceed the #water coverage# of the #existing #pier#.

62-332

Rear yards and waterfront yards

No #building or other structure# shall be erected above the lowest level of a #waterfront yard#. Permitted obstructions in #waterfront yards# in all districts shall be limited to those allowed for public access areas-include improvements within #waterfront public access areas#, and permitted obstructions as listed in Section 23-44 (Permitted Obstructions in Required Yards or Rear Yard Equivalents), except that the following #rear yard# obstructions shall not be permitted:

*Balconies, unenclosed;

*Greenhouses, non-commercial, #accessory#;

*Parking spaces, off-street, open or enclosed, #accessory#;

*Swimming pools, #accessory#;

*Terraces or porches, open;

Walls, exceeding four feet in height.

Except when #accessory# to #single-# or #twofamily residences# in #detached#, #semi-detached# or #zero lot line buildings#. However, only open #accessory# off-street parking spaces shall be

* 62-34

Height and Setback Regulations on Waterfront Blocks

62 - 341Developments on land and platforms

All #developments# on portions of a #zoning lot# landward of the #shoreline# or on #platforms# shall be subject to the height and setback provisions of this Section. However, when the seaward view from all points along the shoreline of a #zoning lot# is entirely obstructed by existing elevated roads, bridges or similar structures which are less than 50 feet above mean high water and within 200 feet of the #shoreline#, #developments# shall be exempt from the requirements of this Section. Height and setback regulations for #developments# on #piers# and #floating structures# are set forth in Sections 62-342 and 62-343.

- For the purposes of applying the height and setback regulations of this Section, the following provisions shall apply:
- (1) #Street lines#

For the purposes of paragraphs (c) and (d) of this Section and of paragraph (h) of Section 62-354, a #shore public walkway#, #visual corridor#, #upland connection# or #supplemental public access area# shall be considered a #street# and its boundary shall be treated as a #street line#. Any #visual corridor# or #upland connection# that measures at least 75 feet in width, or any #shore public walkway# or #supplemental public access area#, shall be considered a #wide street#. Any other #visual corridor# or #upland connection# shall be considered a #narrow street#.

(2)#Initial setback distance#

> For the purposes of paragraph (c) of this Section, an #initial setback distance# shall be a horizontal distance measured for a depth of 15 feet from a #narrow street line# and ten feet from a #wide street line#. However, an #initial setback distance# shall have a depth of 30 feet from the boundary of a #shore public walkway#. Wherever a #supplemental public access area# is provided as a widened #shore public walkway#, such widened area shall be included in the #initial setback distance#.

(3) Measurement of height

> The height of all #buildings or other structures# on #waterfront blocks# shall be measured from the #base plane#. For #buildings# with pitched roofs, maximum building height shall be measured to the midpoint of such pitched roof, except for #buildings# subject to Section 23-631 (Height and setback in R1, R2, R3, R4 or R5 Districts).

(4)Permitted obstructions

> The obstructions permitted pursuant to Sections 23-62, 24-51, 33-42, or 43-42 shall apply. In addition, the following obstructions shall be permitted:

- within an #initial setback distance#, a dormer may exceed a maximum base height specified in Table A of this Section or penetrate a required setback area above a maximum base height specified in Table C of this Section provided that on any #street# frontage the aggregate width of all dormers at the maximum base height does not exceed 60 percent of the length of the #street wall# of the highest #story# entirely below the maximum base height. At any level above the maximum base height, the length of a #street wall# of a dormer shall be decreased by one percent for every foot that such level of dormer exceeds the maximum base height. (See Illustration of Dormer)
- A penthouse portion of a #building or (ii) other structure# shall be permitted to exceed a maximum building height specified in Table A of this Section only if area of any #story# within such portion located either partially or wholly above such height does not exceed 80 ent of the gross area of the #story# directly below. No such portion of a #building or other structure# shall o the maximum building height in Table A by more than 40 feet.

A penthouse portion of a #building# shall be permitted to exceed the applicable maximum building height specified in Table A of this Section by not more than 40 feet only if the gross area of any #story# within such portion has a #lot coverage# of at least 50 percent and not more than 85 percent of the highest #story# located entirely below the maximum building height. Such re #lot coverage# shall be achieved by one or more setbacks on each face of the penthouse portion, where at least one setback on each face has a depth of at least four feet and a width that, individually or in the aggregate, is equal to at least ten percent of the width of such respective face. For the purposes of this paragraph, the penthouse portion shall have four faces, with each face being the side of the rectangle within which the outermost walls of the highest #story# located entirely below the maximum building height have been inscribed. The required setbacks shall be measured from the outermost walls of the #building# facing each penthouse portion face. Required setback areas may overlap

Medium and High Density Non-Contextual (c) Districts

R6 R7 R8 R9 R10

C1-6 C1-7 C1-8 C1-9 C2-6 C2-7 C2-8 C4-2 C4-3 C4-4 C4-5 C4-6 C4-7 C5 C6 C7 C8-2 C8-3 C8-4 M1-2 M1-3 M1-4 M1-5 M1-6 M2 M3

Except for medium and high density contextual

districts listed in paragraph (d) of this Section, in the districts indicated, and in C1 and C2 Districts mapped within such #Residence Districts#, the height and setback regulations of Sections 23-60, 24-50, 33-40 and 43-40 shall not apply. In lieu thereof, the height and setback regulations set forth in this Section shall apply.

Additional setback provisions for high #buildings#

A setback is required for all #buildings# that exceed a height of 150 feet. Such setback may be provided in any manner, provided any #story# of a #building# located entirely above a height of 150 feet does not exceed 85 percent of the gross area of the highest #story# of the same #building# located entirely below a height of 150 feet. Such setback areas may be penetrated by dormers provided that the setback is at least six feet in depth and extends across the entire face of the #building#. On any building face, the aggregate length of all dormers a height of 150 feet shall not exceed 60 percent of the length of the building face at such level. At any higher level, the length of a dormer shall be ased by one percent for every foot that such level of dormer exceeds 150 feet.

Maximum length of walls facing #shoreline# (65)

(76)Ground floor streetscape provisions

> At least 50 percent of the frontage length of any #street wall# facing and within 50 feet of a #shore public walkway#, #upland connection#, #supplemental public access area#, or public #street# shall be occupied by #floor area# at the ground floor level. This provision shall not apply to any such #street wall# less than 50 feet in length. Parking garages that occupy the ground floor frontage along any #street# or private drive which is also an #upland connection# shall be screened in accordance with the planting requirements of Section 62-675-62-625.

62-35

Special Bulk Regulations for Certain Areas Within Community District 1, Brooklyn

62-354

Special height and setback regulations

Within Waterfront Access Plan BK-1, the provisions of Section 62-341 (Developments on land and platforms) are modified as follows:

(b)

 $Paragraph\ (c)(2)\ (Maximum\ building\ height)\ shall$ not apply. In lieu thereof, the provisions of this paragraph, (b), shall apply:

> The maximum building height in an R6 District shall be 65 feet or six #stories#, whichever is less, within 100 feet of Commercial Street, West Street, Dupont Street, Franklin Street and Kent Avenue. Beyond 100 feet of such #streets# and any other portions of an R6 District, the maximum building height shall be 110 feet. In R8 Districts, the maximum building height shall be 190 feet, except that for #zoning lots developed# with multiple #buildings# or portions of #buildings# that exceed a height of 180 feet, not more than half of such #buildings# or portions of #buildings# may exceed a height of 190 feet, to a maximum building height of 290 feet. Such maximum building heights of 110 feet, 190 feet and 290 feet may be exceeded by a penthouse portion of a #building#, provided any #story# of a #building# within such penthouse portion s not exceed 85 percent of the gross area of the highest #story# of the same #building# entirely below a height of 110 feet, 190 feet or 290 feet, as applicable, and the maximum height of such feet.by not more than 40 feet only if the gross area of any #story# within such portion has a #lot coverage# of at least 50 percent and not more than 85 percent of the highest #story# located entirely below the applicable maximum building height. Such reduced #lot coverage# shall be achieved by one or more setbacks on each face of the penthouse portion, where at least one setback on each face has a depth of at least four feet and a width that, individually or in the aggregate, is equal to at least ten percent of the width of such respective face. For the purposes of this paragraph, the penthouse portion shall have four faces, with each face being the side of the rectangle within which the outermost walls of the highest #story# located entirely below the maximum building height have been inscribed. The required setbacks shall be measured from the outermost walls of the #building# facing each penthouse portion face. Required setback areas may overlap.

For #developments# that provide #lower (2)income housing# pursuant to Section 62-352 (Inclusionary housing), the increased #floor area# permitted for such

#developments# may exceed the height limits of an R8 District set forth in paragraph (b) of this Section, provided that the maximum building height shall be 260 feet, except that for $\# zoning\ lots$ developed# with multiple #buildings# or portions of #buildings# that exceed a height of 200 feet, not more than half of such #buildings# or portions of #buildings# may exceed a height of 260 feet to a maximum building height of 360 feet. Such maximum building heights of 260 feet and 360 feet may be exceeded by a penthouse portion of a #building# provided any #story# of a #building# within such penthouse portion does not exceed 85 percent of the gross area of the highest #story# of the same #building# entirely below a height of 260 feet or 360 feet, as applicable, and the maximum height of such penthouse portion does not exceed 40 feet. by not more than 40 feet only if the gross area of any #story# within such portion has a #lot coverage# of at least 50 percent and not more than 85 percent of the highest #story# located entirely below the applicable maximum building height. Such reduced #lot coverage# shall be achieved by one or more setbacks on each face of the penthouse portion, where at least one setback on each face has a depth of at least four feet and a width that, individually or in the aggregate, is equal to at least ten percent of the width of such respective face. For the purposes of this paragraph, the penthouse portion shall have four faces, with each face being the side of the rectangle within which the outermost walls of the highest #story# located entirely below the maximum building height have been inscribed. The required setbacks shall be measured from the outermost walls of the #building# facing each penthouse portion face. Required setback areas may overlap

- $Paragraph_{\bullet}(c)(3)$ (#Floor area# distribution) and (c) (e)(5) (Additional setback provision #buildings#) shall not apply.
- (d) Paragraph (c)(4) (Maximum #residential# tower size) shall not apply. In lieu thereof, each #residential story# of a #building# located entirely above a height of 85 feet shall not exceed a gross area of 8,100 square feet in an R6 District and 11,000 square feet in an R8 District. However, in R8 Districts, for #buildings# where at least 20percent of the total #floor area# is comprised of #lower income housing# pursuant to Section 62-352, each #residential story# of such #building# located entirely above a height of 100 feet shall not exceed a gross area of 11,000 square feet. If such #residential story# of a #building# is located partially in an R6 District and partially in an R8 District, it shall not exceed a gross area of 11,000 square feet and any portion located in an R6 District shall not exceed a gross area of 8,100 square feet.

All #developments#, conversions, and #enlargements# or #extensions# which increase the existing #floor area# by more than 10 percent, shall vide along the entire #street# length of the oning lot#, one tree for every 25 feet of street frontage. Such trees shall be of at least three-inch caliper at the time of planting and be placed at approximately equal intervals except where the Department of Parks and Recreation determines that such tree planting would be unfeasible. Such trees shall be planted in accordance with the standards of the Department of Parks and

62-40

REQUIREMENTS FOR WATERFRONT PUBLIC ACCESS AND VISUAL CORRIDORS

Requirements for Waterfront Public Access

(delete existing text)

(delete existing text)

62-411

Requirements for shore public walkways (moved to 62-42) $(moved\ from\ 62\text{-}40\ and\ 62\text{-}60)$

Requirements for public access on piers (moved to 62-43)

62-413

Public access requirements for floating structures

(moved to 62-44)

Requirements for upland connections

 $(moved\ to\ 62\text{-}45)$

62-415

Requirements for supplemental public access areas

 $(moved\ to\ 62\text{-}46)$

62-416

Special regulations for zoning lots that include parks (moved to 62-47)

62-40 REQUIREMENTS FOR WATERFRONT PUBLIC ACCESS AREAS AND VISUAL CORRIDORS

All #developments# on #zoning lots# within #waterfront blocks# shall be subject to the provisions of this Section and the review provisions of Section 62-71 (City Planning Certifications). For the purpose of determining requirements for #waterfront public access areas# the #lot area# of #waterfront zoning lots# shall be deemed to be the area of the #upland lot# and #water coverage# of structurally sound #piers# and #platforms# within the #seaward lot#.

All #waterfront public access areas#, including those required pursuant to paragraph (b) of Section 62-41 (Applicability of waterfront public access area requirements), shall comply with the provisions of 62-60 (GENERAL DESIGN STANDARDS AND MAINTENANCE OBLIGATIONS FOR WATERFRONT PUBLIC ACCESS AREAS), except as modified by:

- (a) authorization of the City Planning Commission pursuant to Section 62-722 (Modification of Waterfront Public Access and Visual Corridor Requirements); or
- (b) special permit of the City Planning Commission pursuant to Sections 62-733 (Uses on floating structures), 62-734 (Developments on piers and platforms), 74-711 (Landmark preservation in all districts) or 74-79 (Transfer of Development Rights from Landmark Sites); or
- (c) establishment of a Waterfront Access Plan pursuant to Section 62-80, or:

However, the design of portions of #waterfront public access areas# located within New York State designated wetlands or their adjacent regulated areas shall be in accordance with an approval from the New York State Department of Environmental Conservation.

In the event of a conflict between the provisions of this Section and a Waterfront Access Plan, the plan shall control.

62-41 Applicability of Waterfront Public Access Area Requirements

#Waterfront public access areas# shall be provided for all #developments# on #waterfront zoning lots# with a #lot area# of 10,000 square feet or greater and a #shoreline# length of 100 feet or greater, and for all #developments# on #floating structures# in accordance with the provisions of the following Sections:

Section 62-42 Requirements for #Shore Public Walkways#
Section 62-43 Requirements for Public Access on #Piers#
Section 62-44 Requirements for Public Access on #Floating

Section 62-45 Requirements for #Upland Connections#
Section 62-46 Requirements for #Supplemental Public
Access Areas#.

However, #developments# listed in paragraph (a) of this Section shall be exempted from #waterfront public access area# requirements, and #developments# listed in paragraph (b) of this Section shall provide a #waterfront public access area# only as referenced therein.

(a) The following shall be exempted from #waterfront public access area# requirements:

airports, heliports, seaplane bases;

#developments# comprising #predominantly# WD #uses#, except as set forth in paragraph (b)(1) of this Section:

#developments# in C8 or #Manufacturing Districts# comprising #predominantly uses# in Use Groups 16, 17 or 18, except as set forth in paragraph (b)(2) of this Section;

#developments# in R1 or R2 Districts;

#developments# comprising #predominantly #single-# or #two-family residences# within #detached#, #semi-detached# or #zero lot line buildings# in any district;

#developments# comprising #predominantly residential use# in R3, R4, R5, C3 or C4-1 Districts and in C1 or C2 Districts mapped within R1 through R5 Districts;

#enlargements# which in the aggregate involve an increase in #floor area# (or for open #uses#, #lot area#) of less than 50 percent of the amount existing on October 25, 1993, and not more than 20,000 square feet:

#extensions# which in the aggregate involve an increase in the amount of #floor area# occupied by such existing #uses# of less than 50 percent of the amount existing on October 25, 1993, and not more than 20,000 square feet;

changes of #use#, from exempt #uses#, as listed in this Section, to non-exempt #uses#, where the aggregate amount of #floor area# or #lot area# involved is less than 50 percent of the amount existing on October 25, 1993, and not more than 20,000 square feet;

- (b) #Waterfront public access areas# required in conjunction with the following #developments# shall be subject to the requirements of Section 62-48 (Special regulations for water-dependent uses and other developments):
 - (1) #developments# comprised
 #predominantly# of the following WD
 #uses#: docks for non-commercial pleasure
 boats, ferries, sightseeing, excursion or
 sport fishing vessels; #boatels#; or
 commercial beaches; or
 - (2) #developments# on #piers# or #platforms#
 that involve existing #buildings or other
 structures# that are either New York Citydesignated landmarks or have been
 calendared for consideration, or are listed
 or eligible to be listed in the National or
 New York State Registers of Historic
 Places; or
 - (3) changes of #use# or #extensions# within #buildings# existing on October 25, 1993, which involve, in aggregate, an amount of #floor area# less than 30 percent of the maximum #floor area# permitted on the #zoning lot# for either #commercial# or #residential use#, whichever is greater.

62-42

Requirements for Visual Corridors (moved to 62-49) Requirements for Shore Public Walkways (moved from 62-411)

- (a) All #developments# on #waterfront zoning lots#
 meeting the criteria set forth in Section 62-41
 (Applicability of Waterfront Public Access Area
 Requirements), or on #floating structures# shall
 provide a #shore public walkway# which shall:
 - (1) have a seaward edge contiguous with the seaward edge of the #waterfront yard# as established in Section 62-332, with a minimum width measured from such edge as set forth in the following table, or for #floating structures# as set forth in Section 62-44, unless relocation or modification of width is permitted pursuant to this Section;
 - be permitted to be reduced in width on shallow portions of the #zoning lot# or narrow portions of #platforms# using the same method as set forth for #waterfront yards# in Section 62-332, except that a reduction shall be permitted below a 150 foot dimension in lieu of the dimensions set forth in Section 62-332, paragraphs (a) and (b). The reduction factor, in all cases, shall be one foot for each two feet that the dimension is less than 150 feet, provided no #shore public walkway# is reduced to less than ten feet; and

MINIMUM SHORE PUBLIC WALKWAY WIDTH

#Developments# in the Following Districts

#Shore Public Walkway# Width

#Developments for predominantly community facility# or #commercial use# in R3, R4, R5 Districts; C1 or C2 in R1 thru R5 Districts; and C3 Districts

<u>30 ft.</u>

In all other Districts; (except R1

<u>(c)</u>

<u>40 ft.</u>

- (b) In the case of a natural #shoreline# within New York State-designated wetlands, the #shore public walkway# shall be permitted to be relocated using either of the following methods:
 - (1) further landward within the designated wetlands or its adjacent regulated area in accordance with an approval from the New York State Department of Environmental Conservation, in which case its width and design shall be determined by such agency; or
 - (2) immediately adjacent and contiguous to the landward boundary of the wetlands area and any State-regulated adjacent area at the same elevation, in which case its width shall be measured from the seaward edge as relocated.
 - #Shore public walkways# shall be accessible from a public sidewalk within an open public #street#, #public park# or other accessible public place in accordance with the provisions of Section 62-45 (Requirements for upland connections). #Shore public walkways# shall also connect with #shore public walkways# on adjoining #zoning lots#.
- (d) Whenever a #zoning lot# is divided by a boundary between districts, each portion of the #shore public walkway# shall be governed by the width requirement specified for the district in which it is located. However, the total area in square feet, of required #shore public walkway# may be distributed anywhere within the #waterfront yard#, provided that the #shore public walkway# is at no point narrower than the lesser of the two width requirements.

62-421

Location of visual corridors (moved to 62-491)

Design Requirements for shore public walkways and supplemental public access areas

The requirements of this Section shall apply to #shore public walkways#, and #supplemental public access areas# except as modified by Section 62-46.

(a) Circulation and access

A #shore public walkway# shall provide a circulation path with a minimum clear width of 12 feet. Such path shall be located within 10 feet of the #shoreline# for at least 20 percent of its length. Secondary paths, when provided, shall be at least 6 feet wide. When two circulation paths are parallel to each other, they shall be connected by other paths or accessible lawn at intervals not to exceed 200 feet.

No circulation path shall be permitted within a screening buffer, except where required to provide access to a #building# fronting on the #waterfront public access area#.

(b) Seating

One linear foot of seating shall be provided for every 75 SF of #shore public walkway# and #supplemental public access area#. Such seating shall comply with the standards of Section 62-622 (Seating).

(c) Planting

(1) General planting

An area equal to at least 50 percent of the area of the #shore public walkway# and #supplemental public access area# shall be planted. Such planted area may be located anywhere within the #shore public walkway# or #supplemental public access area# and shall comply with the standards of Section 62-625 (Planting and trees).

(2) Screening buffer

- (i) A screening buffer shall be provided within the #shore public walkway# or #supplemental public access area#, running along the entire upland boundary of such area where it abuts non-publicly accessible areas of the #zoning lot#, except as provided in paragraphs (c)(2)(iii) and (c)(2)(iv) of this Section.
- (ii) The minimum width of the screening
 buffer shall be 10 feet. On shallow lots
 where the width of the #shore public
 walkway# is permitted to be reduced
 pursuant to Section 62-42, the screening
 buffer may be reduced in width
 proportionally but shall not be less than 4
 feet.
- (iii) No screening buffer shall be required adjoining a private drive or #street# or at entrances to buildings.
- (iv) No screening buffer shall be required adjoining the building frontage of a #commercial use# where a minimum of 70 percent of the area of such portion of the facade within a height of 10 feet of the adjoining sidewalk or public access area is glazed with windows, transoms or glazed portions of doors. Not less than 50 percent of such facade area shall be glazed with transparent materials and up to 20 percent of such facade area may be glazed with translucent materials.
- (3) Trees and additional planting
- (i) A minimum of one canopy tree shall be provided for every 2,000 square feet of #shore public walkway# and #supplemental public access area#. In no event may a #shore public walkway# have an amount equivalent to less than two canopy trees for every 100 feet of #shoreline#.
- (ii) In addition to the trees required pursuant to paragraph (3)(i) of this Section, for every 1,250 square feet of #shore public walkway# or #supplemental public access area#, one of the following must be provided: a canopy tree, an ornamental tree or a multi-stemmed equivalent, 60 square feet of planting beds, or 110 square feet of accessible lawn.
- (d) Permitted reduction in minimum required planted

The minimum planted area required by paragraph (c)(1) of this Section may be reduced by 10 square feet for every linear foot of:

- (1) #shoreline# improved for boat tie-up or with architectural features designed to facilitate direct, pedestrian access to the water such as steps or similar "get-downs", except that rip-rap used as stabilized shore shall not qualify for a planting reduction; or
- (2) WE #uses# with building frontage
 adjoining, and having a public entrance on
 the #shore public walkway# or
 #supplemental public access area#

provided that the screening buffer for such #shore public walkway# or #supplemental public access area# is $\underline{waived\ pursuant\ to\ paragraph\ (c)(2)(iii)\ or}$ paragraph (c)(2)(iv) of this Section.

However, in no event shall the required planted area be less than 25 percent of the area of the #shore public walkway# and #supplemental public access area# combined.

Bicycle parking

Bicycle racks sufficient to provide at least four bicycle parking spaces shall be provided within a #waterfront public access area#.

Furthermore, when the combined area of the #shore public walkway# and #supplemental public access area# is greater than 8,000 square feet, two additional bicycle parking spaces shall be provided for every additional 2,000 square feet of #shore public walkway# or #supplemental public access

Bicycle racks shall be adjacent to a circulation path and at least 20 feet from the #shoreline#.Each bicycle rack shall allow for the bicycle frame and one wheel to be locked to the rack. If bicycles can be locked to each side of the rack without conflict, each side may be counted toward a required space. Thirty inches of maneuverable space shall be provided between parallel bicycle racks and a 96 inch wide aisle shall be provided between bicycle rack areas.

Trash receptacles

One trash receptacle shall be provided for every 4,000 square feet of #shore public walkway# and #supplemental public access area#, located in visible and convenient locations. All trash receptacles shall comply with the standards of Section 62-627 (Trash receptacles).

Optional placement of amenities seaward of the (g) #shore public walkway#

(1) Seating

Up to 25 percent of the required seating may be located seaward of the #shore public walkway# and shall not be subject to the provisions of Section 62-22 if provided as:

A generally smooth and flat surface within a stabilized natural #shoreline#, in the form of rock, stone, wood or other solid material that measures at least 15 inches in width and depth and is between 12 and 30 inches high measured from the adjoining accessible surface; or

Steps with a depth and height between 12 and 30 inches which facilitate access to the water.

Planting

 $\underline{\text{Up to 15 percent of the required planted area may}}$ be located seaward of a #shore public walkway#. Such planted area shall be measured in plan view and not along the planted slope.

Modifications for certain #developments# in lower density districts

R3 R4 R5 C1 C2 C3

 $\underline{\text{In the districts indicated, and in C1 or C2 Districts mapped}}$ within R1 through R5 Districts, for #developments# comprised of #predominantly commercial# or #community facility uses#, the provisions of paragraphs (a) and (c)(1) of Section 62-421 (Design requirements for #shore public walkways#) are modified as follows

Circulation and access

The minimum width for the required clear circulation path shall be 10 feet.

(b) General planting

An area equal to at least 40 percent of the area of the #shore public walkway# and #supplemental public access area# shall be planted. Such planted area may be located anywhere within such #shore public walkway# and #supplemental public access area# and shall comply with the requirements` of Section 62-625 (Planting and trees).

62 422

Dimensions of visual corridors (moved to 62-492)

62 - 43

Requirements for Public Access on Piers

(moved from 62-412)

All #developments# on #zoning lots# containing #piers# shall provide public access in accordance with the provisions of this

#Waterfront public access areas# on #piers# shall consist of the following:

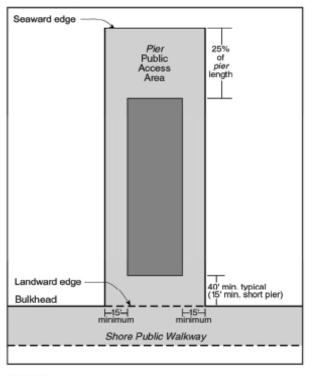
an area along the seaward edge of the #pier# having a depth measured from such edge equal to at least 25 percent of the total length of the #pier#. Building projections into such required public $\underline{access} \ \underline{area} \ \underline{are} \ \underline{permitted} \ \underline{provided} \ \underline{that} \ \underline{the}$ aggregate width of all projections at the level of any #story# does not exceed 50 percent of the aggregate width of the #building#. Such projections shall not reduce the depth of the required area by more than 20 percent and shall not be included in the computation of public access area provided on the #pier#. In no event shall the depth of the public access area be less than 15 feet;

(b) an area along the landward portion of the #pier#, having a depth of at least 40 feet measured seaward from the bulkhead, stabilized or natural #shoreline#, or #platform# edge from which the #pier# projects. However, the depth of such area need not exceed 25 percent of the length of the #pier#. In no event shall the depth be reduced to less than 15 feet; and

an area along all other water edges of the #pier# having a depth of at least 15 feet measured from such edges. For portions of #piers# wider than 80 feet, the depth along edges of such portion shall be increased by three inches for each additional foot of # pier # width over 80 feet, but need not exceed a total of 60 feet for all other edges. Such areas along water edges which are directly opposite each other may be aggregated so that the entire area is along one edge. Alternatively, the required area may also be allocated to such opposite edges so that the total aggregate depth is maintained with a minimum 15 foot depth along any edge.

Notwithstanding the preceding requirements, when a #pier# is #developed predominantly# with a #public park# or playground or private park, the waterfront public access requirement on the #pier# pursuant to Section 62-41, and Section 62-60 (GENERAL DESIGN STANDARDS AND MAINTENANCE OBLIGATIONS FOR WATERFRONT PUBLIC ACCESS AREAS) shall be deemed to be satisfied by such #use#.

#Pier# public access areas shall be directly accessible from a #waterfront public access area#, public sidewalk within an open public #street#, #public park# or other accessible public place. For those #pier# public access areas provided pursuant to the preceding paragraph, the minimum width of such connection shall be equal to at least 50 percent of the #pier# width where it projects from the bulkhead, stabilized or natural #shoreline#, or #platform# edge.



Waterfront Public Access Area (Pier Public Access Area, Shore Public Walkway)

Buildable Area or Private Open Area on Pier

MINIMUM PUBLIC ACCESS REQUIREMENTS ON PIERS (delete existing graphic – insert new)

 $\underline{\textbf{Design Requirements for Public Access on Piers}} \ (moved$ from 62-65)

Public access areas on #piers# shall be improved in accordance with the provisions of this Section.

Circulation and access

At least one circulation path having a minimum clear width of ten feet shall be provided throughout the public access area required on the #pier#.

Permitted obstructions

In addition to the permitted obstructions pursuant to Section 62-612, #pier# public access areas may include one free-standing open or enclosed public pavilion, provided such structure does not exceed one #story#, is no taller than 30 feet, and has an area no larger than 1,600 square feet. At least 50 percent of the perimeter wall area on all sides, up to a height of 15 feet, shall consist of clear or glazed materials which may include show windows, glazed transoms, glazed portions of doors or latticework.

Such structures shall be exempt from building spacing requirements on #piers# provided they maintain a spacing of at least 12 feet from other #buildings# and from any water edge of the #pier#, except that when a #pier# is 30 feet or less in width, a pavilion may abut one water edge.

<u>(c)</u> Seating

At least one linear foot of seating is required for every 100 square feet of #pier# public access area.

Requirements for Public Access on Floating Structures (moved from 62-413)

All #developments# on #floating structures# permitted as-ofright pursuant to Section 62-25 shall provide #waterfront public access areas# in accordance with the provisions of this Section. #Developments# subject to a special permit pursuant to Section 62-733 shall provide public access in accordance with a plan established pursuant to such permit.

Public access in conjunction with a #development # on a #floating structure# shall consist of a 30 foot wide #shore public walkway# along the entire length of the #shoreline#, including the water edge perimeter of a #platform# projecting from any portion of the #shoreline# in accordance with the provisions of Section 62-42. In the event that there is additional #development# on the #zoning lot# requiring a 40 foot width, the greater width shall be provided.

When the primary entrance to a #floating structure# is located on a #pier#, and there is no other #development# on the #pier# that would require #pier# public access, a 15 foot wide public access area shall be provided in addition to the #shore public walkway#, along the full length of one of the longer water edges of the #pier#. Such public access area shall be directly connected to the #shore public walkway#.

Design requirements for public access on floating structures (moved from 62-66)

The following design requirements shall apply to #shore public walkways# provided in conjunction with as-of-right #development# on #floating structures# pursuant to Section 62-44.

Circulation and access (a)

A circulation path shall be provided with a minimum clear width of ten feet. On shallow portions of #zoning lots# where the width of the #shore public walkway# may be reduced in accordance with Section 62-42, the minimum clear width of the path may be reduced to a minimum of six feet when the #shore public walkway# is less than 16 feet. The circulation path reduction shall be made to comply with the screening requirements of paragraph (c) of this Section.

(b) Seating

At least one linear foot of seating is required for every 100 square feet of public access.

Screening

Any service area, such as that used for equipment storage or similar, shall be screened from the circulation path in accordance with the standards for screening in Section 62-625 (Planting and trees).

62-45**Requirements for Upland Connections** (moved from 62-414)

All #waterfront public access areas# provided pursuant to Sections 62-42 (Requirements for Shore Public Walkways), 62-43 (Requirements for Public Access on Piers) or 62-44 (Requirements for Public Access on Floating Structures) shall be accessible from an open public #street#, #public park# or other public place at intervals along the #shore public walkway# not to exceed 600 feet by means of either a d connection or, where no direct connection exists, an #upland connection# between the public access area and an adjoining public sidewalk within an open public #street#, #public park# or other public place.

Where there is an intervening #zoning lot# that would prevent compliance with the maximum interval, such interval may be increased to the minimum necessary to clear the intervening #zoning lot#. In the event there is no way to provide the #upland connection# without encroaching on an intervening #zoning lot#, the #upland connection# shall not be required.

62-451 Minimum dimensions of upland connections

#Upland connections# shall be provided as a single pedestrian walkway pursuant to paragraph (a) of this Section or as two pedestrian walkways pursuant to paragraph (b) of

#Upland connections# as single pedestrian walkway

> The minimum width of an #upland connection# with a single pedestrian walkway (hereinafter referred to as "Type 1") shall be as set forth in Column A of the following Table. In addition, such

widths shall be increased by 20 feet within 15 feet of a public #street#, #public park# or other public place, hereinafter referred to as an "Entry Area". Such widths may be reduced on #zoning lots# having a #lot width# less than 150 feet by an amount equal to one foot for each two feet that the #lot width# is less than 150 feet. However, in no event shall the width be less than the minimum width specified in Column B of the table.

TABLE MINIMUM WIDTH REQUIREMENTS FOR TYPE 1 UPLAND CONNECTIONS

| <u>Districts</u> | Column A Minimum Width | Column B #Narrow Lot# Reduction Minimum Width |
|---|---------------------------|--|
| R3 R4 R5 | <u>20 ft.</u> | <u>12 ft.</u> |
| C1, C2 mapped in R1 thru R5 Districts; C3 Distr | 20 ft. | 12 ft. |
| All other Districts (except R1 and R2 | | <u>16 ft.</u> |

- Where an #upland connection# does not coincide with a #visual corridor#, a 20 foot wide open area shall be required in addition to the Entry Area, and shall extend along the entire remaining length of the #upland connection#, but need not be publicly accessible. Such open area may be located on either side of the #upland connection# or aggregated in any combination, so long as the total width of the open area at any point along the #upland connection# is 20 feet. Such increased widths may be modified in accordance with the #narrow lot# reduction rule in paragraph (1) above.
- Where an #upland connection# traverses portions of a #zoning lot# located in districts in which different width requirements apply, the width of the #upland connection# shall be computed as the weighted average based on the length of the #upland connection# in each
- <u>(b)</u> #Upland connections# as two pedestrian walkways

The minimum width of an #upland connection# provided in the form of two pedestrian walkways, one on each side of a private driveway (hereinafter referred to as "Type 2"), shall be 13 feet for each such walkway. However, where a private driveway terminates in a vehicular turn-around, the minimum width of the #upland connection# abutting such turn-around shall be ten feet. In addition, a "transition area" shall be provided between the upland boundary of the #shore public walkway# or #supplemental public access area#, whichever is applicable, and the edge of the roadbed closest to the #shoreline#. Such transition area shall have a width equal to the combined width of the Type 2 #upland connections# and road bed, and a depth of 40 feet measured from such roadbed, as shown in Illustrations 1 and 2, for roadbeds that turn and roadbeds that terminate in a turn-around, respectively.

62-452 Design requirements for upland connections

Circulation and access (a)

- For Type 1 #upland connections# there shall be at least one circulation path linking an open public #street#, #public park# or other public place with a #shore public walkway#. Such path shall have a minimum clear width of twelve feet secondary paths shall have a minimum clear width of six feet.
- For Type 2 #upland connections#, each pedestrian walkway shall have a circulation path with a minimum clear width of eight feet linking an open public #street#, #public park# or other public place with a #shore public walkway#.
- For Transition Areas, a circulation path with a width of at least twelve feet shall connect each circulation path of the Type 2 #upland connection# with a circulation path of a #shore public walkway#, #supplemental public access area# or Type 1 #upland connection#, whichever is applicable.

(b) Paving

- For Type 1 #upland connections, at least 40 percent but not more than 65 percent of the Entry Area shall be paved. In addition, at least 70 percent of the frontage along a public sidewalk shall be paved to a depth of at least five feet.
- Where any #upland connection# is

interrupted by a private driveway, the full width of the required #upland connection# shall traverse the roadbed without a drop in level, and paved with materials distinct from the roadbed. Such portion of the #upland connection# shall not count towards fulfilling a minimum required amount of #public access area#. In addition, for Type 2 #upland connections#, the area of the roadbed between both circulation paths, within which lines perpendicular to the #upland connection# traversing the roadbed can be drawn, shall be raised to be flush with the level of such adjoining #upland connections# (see Illustration 1)

The roadbed paving material of a private (3)driveway leading to a vehicular turnaround may be extended into the turnaround provided the area of the turnaround paved with such material is not wider than the roadbed leading to the turn-around. The remaining portions of the turn-around shall be paved with distinct materials to facilitate pedestrian usage. In addition, the level of the area within the turnaround shall be raised to be flush with the level of adjoining circulation paths.

Planting

- For Type 1 #upland connections#, at least forty percent of the area of the #upland connection# shall be planted in accordance with the provisions set forth in Section 62-625. In addition, the following rules shall apply:
 - where such #upland connections# do not abut open parking lots or private driveways, six caliper inches of ornamental trees or their equivalent in multi-stemmed plants shall be required for every 100 linear feet of #upland connection#.
 - (iii) where such #upland connections# abut an open parking lot of any size and for any #use#, screening shall be provided within the #upland connection# along the curb of such lot in accordance with Section 37-921 (Perimeter landscaping).
 - <u>(iv)</u> where such #upland connections# abut a private driveway, a continuous tree pit shall be provided within the #upland connection# along the curb of the driveway. Such tree pit shall meet the minimum planting requirements set forth in Section 62-625, and in addition, planted with one tree for every 25 feet of private driveway frontage
 - where such #upland connections# do not coincide with a #visual corridor#, at least 30 percent of the required open area along the length of the #upland connection# shall be planted, and the requirement of Section 62-649 (Permitted obstructions for #visual corridors#) shall apply within such open areas.
- For Type 2 #upland connections#, a continuous tree pit shall be provided within the #upland connection# along the curb of the private driveway. Such tree pit shall meet the minimum planting requirements set forth in Section 62-625, and in addition, planted with one tree for every 25 feet of private driveway frontage. Portions of the continuous tree pit may be paved with permeable paving such as Belgian Block or similar unit pavers in order to accommodate any required amenity, such as benches or bike racks, or other permitted obstructions in accordance with the provisions of Section 62-612. However, no continuous tree pit shall be required where an #upland connection# abuts a portion of a roadbed that is required to be raised pursuant to paragraphs (b)(2) or (b)(3) of this Section.
- For Transition Areas, at least forty percent of such area shall be planted. In addition, a minimum of two canopy trees or their equivalent in caliper inches of ornamental trees or multi-stemmed plants are required.

Seating

For all #upland connections#, at least 12 linear feet of seating shall be provided for every 100 linear feet of such connections, except that in Entry Areas and Transition Areas there shall be at least 24 linear feet of seating. At least fifty percent of all required seating shall have backs.

Trash receptacles (e)

One trash receptacle shall be provided within 15 feet of a public #street#, #public park# or other public place and one where the #upland connection# adjoins a #shore public walkway# or #supplemental public access area#.

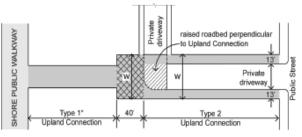


ILLUSTRATION 1: UPLAND CONNECTION WITH ROADBED TURN

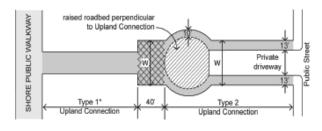


ILLUSTRATION 2: UPLAND CONNECTION WITH VEHICULAR TURN-AROUND

- Upland Connection Transition Area Raised roadbed W Minimum width of transition area beyond roadbed
 - Required where Transition Area does not abut Shore Public Walkway or Supplemental Public Access Area

Requirements for Supplemental Public Access Areas (moved from 62-415)

If the aggregate area of the required #shore public walkways#, #upland connections#, public access areas on #piers#, and public access areas in conjunction with #floating structures# on the #zoning lot#, is less by 750 square feet or more than the amount of #waterfront public access area# required by the following table, then #supplemental public access areas# shall be provided in order to meet the total amount of waterfront public access required by the table. However, when a #zoning lot# is #developed predominantly# with a playground or publicly accessible private park, the requirements of this Section shall be deemed to be satisfied by such #use#.

Where #supplemental public access areas# are required within New York State-designated wetlands or adjacent State-regulated areas, the area requirements and the design standards for such #supplemental public access areas# may $\underline{\text{be reduced or modified by the New York State Department of}}$ Environmental Conservation.

#Supplemental public access areas# shall not be required where the total area of such designated wetlands and adjacent State-regulated areas on the #zoning lot# is equal to $\underline{\text{or greater than the total \#supplemental public access area\#}}$ requirement and the Department of Environmental Conservation determines that public access to such areas is not permitted.

| #Developments# in the Following Districts | #Zoning Lot# Threshold | Total #Waterfront Public Access Area# Requiremen |
|---|--|--|
| In R3, R4, R5 Districts; C1 or C2 in R1 thru R5 Districts; C3, C4-1 Districts | #Lot area# of 65,340 sq. ft. ar #shoreline# leng of 600 ft. | |
| In R6,R7-1,R7-2,R7A, R7B, R7D and R8B Districts and in #Commercial Districts# governed by the #bulk# regulations of such #Residence Districts# | #Lot area# of 20,000 sq. ft. ar #shoreline# length of 100 ft. | |
| In all other #Commercial# or #Manufacturing Districts# with a permitted commercial FAR of 4.0 or less | | |
| In other R7, R8, R9 and R10 Districts and in #Commercial Districts# governed by the #bulk# regulations of such #Residence Districts# In all other #Commercial# or #Manufacturing Districts# with a permitted commercial FAR above 4.0 | #Lot area# of 20,000 sq. ft. ar #shoreline# length of 100 ft. | _ |

Whenever a #zoning lot# is divided by a boundary between districts in which different thresholds apply pursuant to the table, and if:

the #lot area# or length of #shoreline# in either district is less than the minimum threshold for

which there is a total #waterfront public access area# requirement; and

(b) the total #lot area# or length of #shoreline# for the entire #zoning lot# is greater than the lowest threshold in either district for which there is a total #waterfront public access area# requirement; then

the #waterfront public access area# requirement shall be met for the entire #zoning lot#. Each portion of the #zoning lot# shall generate a total #waterfront public access area# requirement based on the percentage required in the table for the district in which it is located

<u>62-461</u>

${\color{red} \textbf{Location and area requirements for supplemental} \\ {\color{red} \textbf{public access areas}} \\ {\color{red} }$

#Supplemental public access areas# shall adjoin a #shore public walkway# in accordance with the requirements of this Section 62-461.

- (a) When located at the intersection of a #shore public walkway# and an #upland connection# or #street#, the minimum area of the #supplemental public access area# shall be 750 square feet, have a minimum width to depth ratio of 1:1 and a maximum width to depth ratio of 3:1. The longest side shall adjoin the #shore public walkway#.
- (b) When located adjoining a #shore public walkway#
 without adjoining an #upland connection# or
 #street#, the minimum area of a #supplemental
 public access area# shall be 1,875 square feet and
 have a minimum width to depth ratio of 3:1. The
 minimum depth perpendicular to the #shore public
 walkway# shall be 25 feet.
- (c) A #supplemental public access area# may be provided as a widened #shore public walkway# if a minimum width of 10 feet running continuously and parallel to the #shore public walkway# is achieved between any two of the following: an #upland connection#, open public #street#, #public park# or other public place.

The width to depth requirements may be satisfied with average dimensions. The minimum angle between the two boundary lines of a #supplemental public access area# coinciding with the private portion of the #zoning lot# shall be 90 degrees.

62-462

Design requirements for #supplemental public access areas#

A #supplemental public access area# shall comply with the design requirements of Section 62-421 (Design requirements for #shore public walkway#), except that:

- (a) A #supplemental public access area# shall provide at least one circulation path with a minimum clear width of 6 feet that provides access throughout the #supplemental public access area#. This requirement can be met by a circulation path of the #shore public walkway# that traverses the #supplemental public access area#;
- (b) a widened #shore public walkway# may be improved as a pedestrian sidewalk area abutting a vehicular roadway provided such sidewalk has a minimum width of 13 feet and complies with the provisions of Section 62-452 (Design requirements for upland connections). Any additional #supplemental public access area# shall comply with the requirements of Section 62-421 (Design standards for #shore public walkways#);
- (c) a widened #shore public walkway may be improved as a dedicated bicycle path if such path connects at each end to an open accessible #street#. The minimum width of a two way bicycle path shall be 10 feet, with an additional 2 feet clearance on each side along the entire length of the path. In addition, a planting area with a width of at least 5 feet shall be provided between the dedicated bicycle path and any paved area for pedestrian use. Any planted area being provided pursuant to Section 62-421 (Design requirements for shore public walkways) or to paragraph (b)(3)(i) of this Section that achieves this minimum width may be used to satisfy this requirement;
- (d) where a #supplemental public access area# is greater than 1,875 square feet, at least 25 percent of the required planted area shall be provided as lawn; and
- where a #supplemental public access area# having at least 7,500 square feet is provided containing a playground of at least 3,500 square feet and improved in accordance with the standards of the Department of Parks and Recreation, the required minimum planted area may be reduced by one square foot for every five square feet of playground area. The playground area may be located anywhere within the #waterfront public access area# that is beyond 20 feet of the #shoreline#. However, in no event shall the required planted area be less than 25 percent of the area of the #shore public walkway# and supplemental public access area# combined, as set forth in Section 62-421(d) (Permitted reduction in minimum required planted area).

62-47 Special Regulations for Zoning Lots that include Parks(moved from 62-416)

In M2 and M3 Districts as permitted in Section 62-27 (Special Use Regulations for Playgrounds or Private Parks), where a #zoning lot# is or adjoining #zoning lots# are #predominantly developed# as a park, the requirements of Section 62-42 through 62-46, and Section 62-60 shall be deemed satisfied for that portion of the #zoning lots# occupied by such park #use#, provided that:

* * *

In order to implement the East River Waterfront Esplanade and Piers Project described in the Final Environmental Impact Statement (FEIS) dated May 18 2007, of the Lower Manhattan Development Corporation and the record of decision (ROD) adopted by such corporation on November 7, 2007 (the ERW Project), in C2-8, C4-6, C6-4 and M1-4 Districts located in Manhattan Community Districts 1 and 3, for #zoning lots predominantly developed# as publicly accessible open space under the ERW Project, the Chairperson shall allow for the phased implementation of such publicly accessible open space, and the requirements of Sections 62-40 (REQUIREMENTS FOR WATERFRONT PUBLIC ACCESS AND VISUAL CORRIDORS), inclusive, and 62-60 (GENERAL DESIGN STANDARDS AND MAINTENANCE OBLIGATIONS FOR WATERFRONT PUBLIC ACCESS AREAS), inclusive, shall be deemed satisfied, provided that:

62-48

Special Regulations for Water-Dependent Uses and Other Developments

(generally moved from 62-415(b))

#Developments# on #waterfront zoning lots# listed in paragraph (b) of Section 62-41 (Applicability of waterfront public access area requirements) shall provide a minimum amount of public access area in accordance with the following table:

WATERFRONT PUBLIC ACCESS AREA REQUIREMENTS

| #Developments# in the Following Districts | #Zoning Lot# Threshold | Total #Waterfront Public Access Area# Requirement |
|---|--|---|
| #Predominantly community facility# and #commercial uses# in R3, R4, R5 Districts; C1 or C2 in R1 thru R5 Districts; C3, C4-1 Districts | #Lot area# of 65,340 sq. ft and #shoreline# length of 600 ft. | |
| In R6,R7-1,R7-2,R7A, R7B, R7D and R8B Districts and in #Commercial Districts# governed by the #bulk# regulations of such #Residence Districts# In all other #Commercial# or #Manufacturing Districts# | #Lot area# of 20,000 sq. ft. an #shoreline# leng of 100 ft. | |
| with a permitted commercial FAR of 4.0 or less | | |
| In other R7, R8, R9 and R10 Districts and in #Commercial Districts# governed by the #bulk# regulations of such #Residence Districts# | #Lot area# of 20,000 sq. ft. an #shoreline# leng of 100 ft. | |

The total #waterfront public access area# requirement determined from the table may be provided in any manner that will enable the public to reach a waterfront viewing area on the #zoning lot# from a public sidewalk within a public #street#, #public park# or other public place. Such viewing area shall provide an unobstructed view of the water and comprise at least 50 percent of the total #waterfront public access area# required on the #zoning lot#. One linear foot of seating shall be provided for every 100 square feet of viewing area.

In all other #Commercial#

FAR above 4.0

or #Manufacturing Districts#

with a permitted commercial

#Waterfront public access areas# improved in accordance with this Section shall comply with the provisions of Section 62-60 (GENERAL DESIGN STANDARDS AND MAINTENANCE OBLIGATIONS FOR WATERFRONT PUBLIC ACCESS AREAS).

For #developments listed in Section 62-41 paragraph (b)(1), on #zoning lots# containing a public access area established prior to October 25, 1993, by restrictive declaration, lease agreement, maintenance and operation agreement, or other agreement with a public entity, which public access area is required to be provided for the life of the new #development#, the requirements for #waterfront public access area# shall be met if the established public access area is substantially in compliance with the provisions of this Section.

<u>62-49</u>

Requirements for Visual Corridors

(Relocate Section 62-42, renumber 62-49) #Visual corridors# shall be provided... * *

In the event the #visual corridor# requirement imposed on the #zoning lot# exceeds 50 percent of the #lot width#, or

there is no way to provide a #visual corridor# in compliance with Section 62-421 <u>62-491</u>, no #visual corridors# shall be required.

62 - 491

Location of visual corridors

(Relocate Section 62-421, including illustrations, renumber 62-491)

* * **62-492**

Dimensions of visual corridors

(Relocate Section 62-422, including illustration, renumber 62-422)

The width of a #visual corridor#...

* * *

The lowest level of a #visual corridor#...

* *

No obstructions are permitted within a #visual corridor# except as set forth in Section 62-60 (DESIGN STANDARDS FOR THE WATERFRONT AREA) (GENERAL DESIGN STANDARDS AND MAINTENANCE OBLIGATIONS FOR WATERFRON PUBLIC ACCESS AREAS).

62 - 493

Permitted obstructions in visual corridors

(generally moved from 62-642)

The requirements of this Section shall apply to all #visual corridors#.

No #building or other structure# shall be erected within the width of a #visual corridor# above its lowest level, as established pursuant to Section 62-492 (Dimensions of visual corridors), except as provided in this Section. Permitted obstructions within #visual corridors# in all districts shall be limited to those allowed for #waterfront yards# listed in Section 62-332 (Rear yards and waterfront yards), except that the following obstructions shall also be permitted:

- (a) boats, ships or other vessels, and #floating structures# permitted as-of-right by Section 62-25;
- (b) any moving or parked vehicles or street furniture, including but not limited to, benches, seats, kiosks, carts and open display booths, lighting fixtures, flagpoles, trash receptacles, drinking fountains and public telephones;
- (c) Guardrails, gates and other protective barriers provided they comply with the design standards of Section 62-621;
- (d) planting areas, provided that no shade trees are planted within a 30 foot wide area, with 15 feet of such area located along each side of the centerline of the #visual corridor#, except that shade trees shall be a permitted obstruction when provided within an open surface parking lot; and
- (e) swimming pools, provided no portion projects more than 18 inches above the lowest level of a #visual corridor#.

* * *

SPECIAL PARKING AND LOADING REGULATIONS

62-553

Screening requirements for parking facilities on waterfront blocks

- (a) All open parking areas on #waterfront blocks# shall be screened from all adjoining #zoning lots#, and from any #waterfront public access area# on the #zoning lot# pursuant to Section 62 675 62-625 (Planting and trees). Open parking areas shall also be screened from all #zoning lots# situated across a #street# pursuant to Section 62 675, except where the provisions of Section 37-921 (Perimeter landscaping) apply. Screening may be interrupted only by vehicular or pedestrian entrances.
- (b) All parking garages that occupy the ground floor frontage along any #street# or private drive which is also an #upland connection# shall be screened in accordance with the planting requirements of Section 62 675 62-625.
- $\begin{tabular}{ll} (c) & For parking garages on {\tt\#piers\#...} \end{tabular}$

* * * **62-60**

DESIGN STANDARDS FOR THE WATERFRONT AREA GENERAL DESIGN STANDARDS AND MAINTENANCE REQUIREMENTS FOR WATERFRONT PUBLIC ACCESS AREAS

All <u>#waterfront</u> public access areas<u>#</u> and <u>#visual corridors#</u> required by Section 62-40 (REQUIREMENTS FOR WATERFRONT PUBLIC ACCESS <u>AREAS</u> AND VISUAL CORRIDORS) shall comply with this Section unless expressly stated otherwise. <u>Modifications of the provisions of Section 62-40 or this Section are permitted only by:</u>

- (a) authorization of the City Planning Commission
 pursuant to Section 62-722 (Modification of
 Waterfront Public Access and Visual Corridor
 Requirements): or
- (b) special permit of the City Planning Commission pursuant to Sections 62 733 (Uses on floating structures), 62 734 (Developments on piers and

platforms), 74 711 (Landmark preservation in all districts) or 74-79 (Transfer of Development Rights

stablishment of a Waterfront Access Plan in Section 62 80.

In the event of a conflict between the provisions of this ection and a Waterfront Access Plan, the plan shall control.

Design Options and Methodology

(Delete entire Section 62-61)

62 - 62

General Requirements for Public Access Areas

- (a) #Waterfront public access areas# shall be accessible to the handicapped in accordance with the Americans with Disabilities Act and the American National Standards Institute (ANSI) design guidelines.
- (b) The minimum required circulation path in all #waterfront public access areas# on adjacent #zoning lots# shall be connected and continuous.

ss areas consist of one or more of the following three functional components:

Pedestrian circulation zone

The pedestrian circulation zone is the portion of a waterfront public acces that contains one or more required circulation paths for pedestrian

Buffer zone (2)

> The buffer zone, when required, is a landscaped area within a waterfront public access area running along its oundary with the non-public portion the #zoning lot# or a public #street#. The buffer zone shall be improved entirely as planting area except:

- (i) at locations occupied by permitted obstructions; or
- at locations, other than at a (ii) waterview sitting area, wherethere is ground floor #commercial use# frontage on a public access area, in which case that portion of the buffer z may be payed.

(3)Transition zone

transition zone is the portion of the pedestrian circulation zone of a waterfront public access area located within ten feet of its intersection with another portion of the public access network on the same or an adjoining oning lot#: or a public #street#. #public park# or other public place to which it connects. At the intersection of an #upland connection# and a #shore public walkway#, the transition zone shall include the entire area of the two eting pedestrian eireulatio within the boundary lines of the

 $(delete\ illustration\ of\ Transition\ zone)$

All $\underline{\#}$ waterfront public access areas $\underline{\#}$ shall be (c) unobstructed from their lowest level to the sky, except as set forth in Section 62-626622 (Permitted obstructions). The lowest level of any portion of a #waterfront public access system area# on a #zoning lot# shall be determined by the elevation of the adjoining portion of the system on the same or an adjoining #zoning lot# or the public sidewalk to which it connects. Reference elevations shall be established from the public sidewalks, #waterfront yard# levels and the elevations previously established by adjoining #zoning lots# at #lot line#intersections of a waterfront public access network, as applicable.

62-621

Shore public walkways

(move to 62-42)

62 - 622

Upland connections (move to 62-45)

62 - 622

Supplemental public access areas

(move to 62-46)

62-624

Maintenance and operation of waterfront public

(move to 62-63)

62-625

62-611

Grading controls

Any area improved for public access shall meet the following

regulations for site grading:

- Pedestrian circulation zone In required circulation <u>paths</u>
 - (1) Cross-sectional grading regulations for eirculation paths (perpendicular to the general direction of pedestrian movement) The minimum slope of a required circulation path shall be one and one-half percent (1.5%) to allow for positive drainage and the maximum slope shall be three percent (3.0%). Steps, and stairways and ramps accommodating a crosssectional grade change are only permitted in a pedestrian circulation zone-outside of the required circulation path(s)-and in compliance with the regulati handicapped accessibility.
 - (2)Longitudinal grading controls for eirculation paths (parallel to the general direction of pedestrian movement)

Longitudinal grade changes are permitted along the length of a required circulation path by means of steps or ramps in compliance with the requirements for handicapped accessibility.

Transition zones

No steps shall be permitted in a required pedestrian circulation path within the houndaries of a transition zone

(b) Buffer zones In required planting areas, including screening buffers

> Within five feet of the edge of any planting area boundary line of a pedestrian circulation zone, the grade level of such planting area the buffer ze shall not be more than 18 inches higher or lower than the adjoining level of the pedestrian circulation path. zone

62-626

<u>62-612</u>

Permitted obstructions (delete existing and re-write)

#Waterfront public access areas# shall be unobstructed from their lowest level to the sky except that the obstructions $\underline{listed\ in\ paragraphs\ (a)\ through\ (e)\ of\ this\ Section\ shall\ be}$ permitted as specified. However, no obstructions of any kind shall be permitted within a required circulation path.

- In all areas: (a)
 - **(1)** Trees and other plant materials, including grasses, vines, shrubs and flowers; watering equipment, arbors, trellises or observation decks, and retaining walls;
 - (2)Seating, litter receptacles, drinking fountains and other outdoor furniture,
 - <u>(3)</u> Fountains, reflecting pools, waterfalls, sculptures and other works of art and temporary exhibitions;
 - Open air cafes and kiosks in accordance <u>(4)</u> with the provisions of paragraph (e) of this Section;
 - Lights and lighting stanchions, flag poles, <u>(5)</u> , bollards and guardrails; exercise and other recreational equipment.
- In screening buffers: <u>(b)</u>
 - Paved entrances to #buildings# fronting (1) upon the screening buffer, including awnings and canopies over such entrances; seating located within 42 inches of an adjacent paved area; bike racks within six feet of the sidewalk of an open accessible #street# or within ten feet of an #upland connection#;
 - (2)Service equipment necessary for maintenance of the #waterfront public access areas# or the functioning of adjacent structures such as watering equipment; sheds for tool storage, and electrical transformers or other mechanical or electrical service devices, provided all such equipment covers no more than 100 square feet in any location and has a maximum height of ten feet. Such obstructions shall be screened in accordance with Section 62-625 (Planting
 - (3) Exhaust vents located on building walls fronting on the screening buffer are permitted only if the bottom of such vent is a minimum of ten feet above the adjacent ground level. The vent shall project no more than four inches from the #building# wall.
- Beyond 20 feet of the #shoreline#: (c)

Tot-lots, playgrounds, dog runs, public telephones, toilets and bicycle racks,

<u>(d)</u> <u>Fences and walls limited to the following locations</u>: Along the boundaries of tot- lots, playgrounds and dog runs, between adjacent WD #uses#, within a #visual corridor#, and along any grade level change greater than 30 inches;

Along the boundary of any #waterfront public access areas# and any non-publicly accessible areas on the #zoning lot# or any non-publicly accessible areas on adjacent #zoning lots#.

<u>(e)</u> Kiosks and open-air cafes:

> Where a kiosk is provided, it shall not occupy an area in excess of 150 square feet, including roofed areas. A kiosk may be freestanding or attached on only one side to a #building# wall. Any area occupied by a kiosk shall be excluded from the definition of #floor area#, and may only be occupied, as permitted by applicable district #use# or as modified by Section 62-29, regulations, by news or magazine stands, food stands, flower stands, bicycle rental stands, information booths or #uses accessory# to permitted WD #uses#.

Open air cafés shall be permanently unenclosed except that they may have a temporary fabric roof. No kitchen equipment shall be installed within an open air café. Kitchen equipment may be contained in a kiosk adjoining the open air café.

Notwithstanding the provisions of Section 32-41 (Enclosure Within Buildings), outdoor eating services or #uses# occupying kiosks may serve customers on a #waterfront public access area# through open windows.

62-627 **62-613**

Vehicle and emergency access

Vehicular access is prohibited within #waterfront public access areas<u>#</u> except for emergency <u>and maintenance</u> vehicular access. Parking areas, passenger drop-offs, driveways, loading berths and building trash storage facilities are not permitted within, or allowed to be accessed or serviced through a $\underline{\#}$ waterfront public access area $\underline{\#}$ except for:

- vehicular access to drop-offs and other required (a) services #accessory# to docking facilities; or
- (b) vehicular access to #development# on a #pier# or #floating structure#.

Such vehicular ways shall be used only to provide access across the #shore public walkway#. No single driveway shall exceed a width of 25 feet. Paving and bBollards shall be installed in accordance with Section 62-671621. There shall be a minimum four inch and maximum seven inch grade change between the driveway and any adjoining pedestrian circulation zone, satisfied by a curb or sloped paving surface. Curbs shall have a minimum width of six inches. When a sloped surface is provided, aA minimum 12 inch paved border shall be installed within-along the driveway boundaries where the slope terminates. Curbs and paved borders shall have a color distinct from the paving of the adjoining paved

Vehicular roadways are permitted as part of an #upland connection# in accordance with the regulations of Section 62-64 62-45.

Any vehicular $\underline{\text{road}}$ way crossing a required $\underline{\text{#}}$ waterfront public access area# shall comply with the requirements for paving in Section 62-676 62-626.

62-62

Specific Design Requirements for Public Access **Prototypes**

(Delete entire section 62-63)

Shore public walkway - Prototype I: Esplanade (Delete entire Section 62-631)

Shore public walkway - Prototype II: Moderateintensity walkway

(Delete entire Section 62-632)

Shore public walkway - Prototype III: Low-intensity walkway

(Delete entire Section 62-633)

62-634

Shore public walkway - Prototype IV: Open recreation walkway

(Delete entire Section 62-634)

62-625

Supplemental public access area - Prototype I: Waterview plaza

(Delete entire Section 62-635)

62-636

Supplemental public access area - Prototype II:

Waterview park

(Delete entire Section)

62 - 637Supplemental public access area - Prototype III: Waterview sitting area

(Delete entire Section 62-637)

Design Requirements for Upland Connections and Visual Corridors

(Delete entire Section 62-64)

62-641

Design requirements for upland connections (move to Section 62-451)

62-642

Design requirements for visual corridors

(move to Section 62-493)

62-65

Design Requirements for Public Access on Piers (move to Section 62-431)

Design Requirements for Floating Structure Public

(move to Section 62-441)

62-67

<u>62-62</u>

Public Access Design Reference Standards

No hollow plastic material, such as PVC (polyvinyl chloride) or similar, shall be permitted on guardrails, fences, seating, trash receptacles or other similar furniture within a #waterfront public access area#. However, high-density polyethylene shall be a permitted material as a substitute for traditional wood applications.

<u>62-62</u>

Public Access Design Reference Standards

No hollow plastic material, such as PVC (polyvinyl chloride) or similar, shall be permitted on guardrails, fences, seating, trash receptacles or other similar furniture within a #waterfront public access area#. However, high-density polyethylene shall be a permitted material as a substitute for traditional wood applications.

62-671

Guardrails, gates and other protective barriers

The requirements of this Section shall not supersede other applicable government regulations or safety codes.

Guardrails (delete existing gate language) (a)

> For the purposes of this paragraph (a), the term "guardrail" shall refer only to fencing or similar structures provided along a bulkhead, stabilized shore or the water edges of a #pier# or #platform#.

Guardrails shall not be required. However, if a guardrail is provided, it shall comply with the requirements of either (1) or (2):

- <u>(1)</u> The maximum permitted height of a guardrail shall be 42 inches measured from the adjacent grade. Guardrails higher than 21 inches in height shall consist of no more than 30 percent opaque or solid elements. Such guardrail may be mounted on a solid curb not higher than six inches; or
- (2)Guardrails that do not exceed 21 inches in height may consist of a solid, opaque wall.

(b) **Bollards**

- Bollards shall be limited to the following <u>(1)</u> locations: along the bulkhead, stabilized shore or the water edges of a #pier# or #platform#; along a #zoning lot line# adjacent to, and limiting access from an upland public #street#; and along the boundaries of a roadway within an #upland connection#.
- Bollards shall not exceed 30 inches in <u>(2)</u> height and may be between six and fifteen inches in width. The top of bollards shall not consist of any sharp edges. The minimum clearance between two boll shall be five feet.

- When provided, fences or walls within a waterfront public access area shall be limited to the following locations: anywhere within a buffer zone provided it does not obstruct access to required seating; along the boundary of a screening buffer zone and an adjoining private area; adjoining WD #uses#; within a #visual corridor#: and, elsewhere, to define the seating or waiting area of an open air café or similar open #use#.
- Fences or walls shall not exceed 48 inches in height. Each may be opaque up to a maximum height of 21 inches and shall be a minimum of 65 percent (65%) open above such height.

<u>(c)</u> Fences, walls and gates

- Fences and walls, that are not guardrails, (1) shall comply with the following requirements:
 - Fences and walls, when provided, shall be limited to the

following locations: along the boundary of a #waterfront public access area# and an adjoining private area on the #zoning lot#; around the perimeter of a playground, totlot and dog-run; adjoining WD #uses#; within a #visual corridor#; or along any grade level change of 30 inches or greater.

- Fences shall be a minimum 70 percent open with a maximum height of 36 inches measured from adjoining grade level. They may be mounted on a solid curb not higher than six inches.
- Walls may not exceed a height of (iii) 21 inches and may be fully opaque.
- Chain link fencing or barbed or <u>(iv)</u> razor wire shall not be permitted
- Gates attached to fences and walls that limit physical access to #waterfront public access areas# from #streets#, #public parks# or other public ways or from adjacent #waterfront public access areas# on adjoining #zoning lots# shall comply with the provisions of this paragraph (c)(2). Such gates shall be permitted only at the boundaries of the #waterfront public access areas# and such adjacent publicly accessible areas; except that in #upland connections# that are not adjacent to a private roadway, gates may be located 15 feet seaward of its boundary with such adjacent publicly accessible area. Gates may be closed only pursuant to Section 62-631 (Operational requirements).

 $\underline{ \ \, \text{The maximum height of a gate shall be}}$ four feet above the adjoining grade. Gates shall consist of no more than 30 percent opaque or solid elements. When opened for access, such gate shall not obstruct any portion of the required circulation path or paved area. In addition, at least 16 feet of width or 70 percent of the total width of the #waterfront public access area#, whichever is greater, shall not be obstructed by such gate. Stanchions or cabinets for gate storage may be located $\underline{at\ the\ edges\ of\ the\ \#waterfront\ public}$ access area#, perpendicular to the gates and shall not occupy more than two feet in width. Gates shall not intrude into any adjacent planting area.

 $(delete\ existing\ gate\ language)$

(2)

62 - 672

Seating (delete existing seating language)

All required seating shall comply with the following standards:

Seating with backs (a)

Seating with backs shall comprise at least 50 percent of the required seating, unless otherwise specified in the requirements of Section 62-40. Additionally, at least 50 percent of seats with backs shall generally face the water. Seat backs shall be at least 14 inches high. Walls located adjacent to a seating surface shall not count as seat backs. All seat backs must either be contoured in form for comfort or shall be reclined from the vertical between 10 to 15 degrees.

Depth

Seating with or without backs shall have a depth not less than 18 inches, nor greater than 22 inches. Seating 36 inches or more in depth and accessible from both sides may be credited as double seating. When seating is provided on a planter ledge, such ledge must have a minimum depth of 22 inches.

<u>Height</u>

At least 75 percent of the required seating shall have a height not less than 16 inches nor greater than 20 inches above the level of the adjacent grade. Seating higher than 36 inches or lower than 12 inches shall not qualify toward the seating requirements.

Clearance (d)

Seating shall be located a minimum of 22 inches from any circulation path or permitted obstruction along its accessible side, except that seating without backs may be as close to a guardrail as 12

Types of seating

In #shore public walkways# and #supplemental public access areas#, at least two of the following types of seating are required: moveable seating,

fixed individual seats, fixed benches with and without backs, lounging chairs, and design-feature seating such as seat walls, planting walls, or seating steps.

Design feature seating

Design feature seating, including planting walls, seating walls, and seating steps, shall be limited to 25 percent of the required seating. Walls and planter ledges shall be flat and smooth with at least one inch radius rounded edges.

Movable seating

Moveable chairs, excluding those in open air cafes, may be credited as 18 inches of linear seating per chair; however, not more than 50 percent of required linear seating may be in moveable seats. Moveable seats may be placed in storage outside of the required hours of operation pursuant to Section 62-63. All moveable seats must have backs. Moveable chairs shall not be chained, fixed, or otherwise secured while the #waterfront public access area# is open to the public.

(iii) Seating steps

Seating steps shall not include any steps intended for circulation and must have a height not less than twelve inches nor greater than 30 inches and a depth not less than 18 inches.

Lounge chairs

Lounge chairs shall allow for a reclined position supporting the back as well as the legs. Lounge chairs may be credited as 36 inches of linear seating per chair.

Social seating and tables

At least 25 percent of required seating shall be social seating, consisting of seats that are placed in close proximity and at angles to one another or in facing configurations that facilitate social interaction. A minimum of four square feet in tables shall be required for every three linear feet of social seating.

Shaded seating

At least 40 percent of required seating shall be shaded between the hours of 2 PM and 6 PM, between the months of April and October. Such shade may be cast by canopy trees, shade structures or #building# walls. However, no more than 20 percent of such seating shall be in the shadow of a #building wall#.

 $\underline{Seating\ in\ open\ air\ cafes\ or\ stairs\ shall\ not\ qualify\ towards}$ seating requirements. All seating located within a planted area shall be on permeable pavement, and secured for stability.

62-673**62-623** Lighting

All waterfront public access areas shall provide lighting in accordance with the following requirements:

Lighting fixtures

Light posts shall be spaced at a maximum distance of 40 feet. The light center of the fixture shall be mounted at a minimum height of 12 feet and a maximum height of 15 feet above the adjacent circulation path. Lighting shall be located within five feet of a circulation path.

(b) Light source and illumination level

Luminaires shall have type III photometrie distribution as described in the Illuminating Engineering Society's (IES) Handbook. Glare shall be controlled to a semi-cutoff standard (not more than five percent of peak footcandle intensity radiating above 90 degrees and 20 percent (20%) of peak intensity above 80 degrees). The luminaire shall be equipped with lamps with color temperature range of 3000 2000 K to 4100 4000 K with a minimum color rendering index of 65. The performance standard for illumination shall be a minimum of 0.5 horizontal footcandles along both the paved portion of the walkway and seating areas. The average illumination to minimum footeandle uniformity ratio shall be no greater that 4.0 to 1.0 within such paved and seating areas. All lenses and globes shall be polyearbonate or equivalent.

(a) <u>Illumination</u>

An average maintained level of illumination of not less than one horizontal foot candle (lumens per foot) throughout all walkable areas, and a minimum level of illumination of not less than 0.2 horizontal foot candles (lumens per foot) throughout all other areas shall be required. Such level of illumination shall be maintained from one-half hour before sunset to one-half hour after sunrise.

The average illumination to minimum footcandle

uniformity ratio shall be no greater than 10 to 1 within a #waterfront public access area#. Glare shall be controlled to a semi-cutoff standard (not more than five percent of peak footcandle intensity radiating above 90 degrees and 20 percent of peak intensity above 80 degrees. The luminaire shall be equipped with lamps with color temperature range of 3000 K to 4100 K with a minimum color rendering index of 65.

All lenses and globes shall be polycarbonate or equivalent.

All lighting sources that illuminate a #waterfront public access area# and are mounted on or located within #buildings# adjacent to the #waterfront public access area# shall be shielded from direct view. In addition, all lighting within the #waterfront public access area# shall be shielded to minimize any adverse effect on surrounding #residential buildings#.

(b) <u>Lighting plans</u>

A lighting schedule, including fixtures, wattage and their locations and designs together with a diagram of light level distribution, with light levels indicated at intervals of no more than every 20 square feet, shall be part of the required detailed design plans.

62-674 62-624

Signage (delete existing text)

The provisions of this Section 62-624 shall apply to signs required in #waterfront public access areas#. All such signs shall be located in directly visible locations, without any obstruction at any time. Such signs shall be fully opaque, non reflective and constructed of permanent, highly durable materials such as metal or stone. All lettering shall be in a clear, sans-serif, non-narrow font such as Arial, Helvetica, or Verdana, solid in color with a minimum height of one-quarter inch, unless otherwise specified in this Section, and shall highly contrast with the background color.

Drawings documenting the size, format, and orientation of all required signs shall be included in the application for certification pursuant to Section 62-71. Such drawings shall include detailed information about dimensions of the sign, lettering size, color and materials.

(a) Entry signage

All #waterfront public access areas# shall contain an entry sign mounted on a permanent structure. Such sign shall be located within five feet of the boundary of the entrance from a #street#, #public park# or other public way. Required signage shall contain:

(1) the New York City waterfront symbol, 12 inches square in dimension, as provided in the "The New York Waterfront Symbol Standards and Specifications" document, published by the Department of City Planning.

INSERT WATERFRONT SYMBOL GRAPHIC

- (2) lettering at least one-and one-half inches in height stating "OPEN TO PUBLIC" in bold type;
- (3) lettering at least one-half inch in height stating the approved hours of operation as required pursuant to Section 62-631;
- (4) lettering at least one-half inch stating:
 "Do not enter outside of hours of operation";
- (5) the International Symbol of Access for the Physically Handicapped, at least three inches square, or the statement "This public access area is accessible to the physically handicapped";
- (6) address of the property where the #waterfront public access area# is located;
- (7) name of the current owner and the name,
 phone number and email address of the
 person designated to maintain the
 #waterfront public access area#; and
 (8) the statement, "For complaints or
- questions: call 311".

 (9) the statement "For more information go
- to http://nyc.gov/planning".
- (10) rules of conduct as specified in Section 62-631 (Operational requirements).

Information in paragraphs (a)(1) and (a)(2) may be inscribed in pavement or on any permitted appropriate amenity.

All information required in this paragraph (a) shall be included on signs with a maximum dimension in one direction of 16 inches. The maximum height of a sign above adjoining grade shall be three feet for a horizontal sign and five feet for a vertical sign. The bottom of all signs shall at least eighteen inches above adjoining grade, except for signs angled 45 degrees or less as measured from adjacent grade. However, the waterfront symbol

required pursuant to subparagraph (1) above need not be included in such signage if such symbol is inscribed nearby in pavement or any appropriate amenity

(b) Signage at #zoning lot# line

A sign shall be required to be located within five feet of any #zoning lot line# adjacent to another #zoning lot# within a #shore public walkway# and at a distance no greater than five feet from the required circulation path. All information required in this paragraph (a) shall be included on signs with a maximum dimension in one direction of 16 inches. The maximum height of a sign above adjoining grade shall be three feet. The bottom of all signs shall at least eighteen inches above adjoining grade, except for signs angled 45 degrees or less as measured from adjacent grade. However, the waterfront symbol required pursuant to subparagraph (1) above need not be included in such signage if such symbol is inscribed nearby in pavement or any appropriate amenity. However, the waterfront symbol required pursuant $\underline{to\ subparagraph\ (1)\ above\ shall\ be\ no\ larger\ than}$ four inches square, or 12 inches if inscribed in pavement or any appropriate amenity, and the information required in subparagraph (2) above shall be one inch high

The information required in paragraphs (a)(1) and (a)(2) may be inscribed in pavement or on any permitted appropriate amenity.

(c) Other signage

Seating areas within #waterfront public access areas# allowed pursuant to paragraph (d)(2) of Section 62-421 (Design requirements for shore public walkways and supplemental public access areas) shall be identified by a sign with the words "SEATING OPEN TO PUBLIC" in lettering at least one inch high. Such sign shall be clearly visible from the #waterfront public access area#. In addition, such sign shall be no greater than sixty square inches no higher than eighteen inches above adjacent grade, and angled for visibility. The required sign may be freestanding or attached to a permitted amenity within the #waterfront public access area#.

No #advertising signs# may be located within a #waterfront public access area#.

62-675 62-625

Planting and trees (delete existing text)

Within #waterfront public access areas# and parking areas where planting or screening is required, the design standards of this Section shall apply

A detailed landscape plan prepared by a registered landscape architect shall be submitted to the Department of Parks and Recreation prior to seeking Certification by the Chair of the City Planning Commission pursuant to the requirements of Section 62-71. Such plans shall include plants suited for waterfront conditions and include a diversity of species with emphasis on native plants, salt tolerance and the facilitation of sustainable wild-life habitats where appropriate. No species listed on quarantine or as host species for any disease listed by the Department of Parks and Recreation at the time of application shall be included.

All landscaped areas shall contain a built-in irrigation system or contain hose bibs within 100 feet of all planted areas.

(a) Planted areas

Wherever a minimum percentage of planted area is specified for a #waterfront public access area#, such requirements shall be met only through the provisions of the types of planted areas listed in the following paragraphs (1) through (7). A curb with a maximum height of six inches is permitted along the perimeter of any planted area. Any edging higher than six inches above adjacent grade shall be considered a retaining wall. Retaining walls shall not exceed 60 percent of the perimeter of a planting area or a maximum height of 18 inches measured from the adjacent grade. At least one continuous length equal to 40 percent of the planted area's perimeter shall have a grade level within six inches of the adjacent grade level. Where not specifically indicated, the minimum planting standard for required planted areas shall be turfgrass, natural grasses or groundcover. All planted areas shall be located on undisturbed subsoil or clean fill.

(1) Single tree pits

A single tree pit shall have a minimum dimension of five feet with a minimum area of 30 square feet and a minimum depth of three feet, six inches. Only tree pits planted with ground cover shall count towards meeting a minimum planted area requirement.

(2) Continuous tree pits

A continuous tree pit is a planted area containing two or more trees. Continuous tree pits shall have a minimum width of five feet, and a minimum depth of three feet, six inches, and a length as required to meet a minimum of five feet from any end.

(3) Planting beds

Planting beds for turf grass or groundcovers shall have minimum dimensions of two feet on any direction and a minimum depth of two feet. <u>Planting beds for shrubs shall have</u> minimum dimensions of three feet by three feet for each shrub and a minimum depth of two feet, six inches. Planting beds containing trees shall have a minimum dimension of five feet and a minimum area of 30 square feet for each tree, with a minimum depth of three feet, six inches. Trees, shrubs or groundcovers may be combined in a single planting bed only if such bed meets the minimum depth required for the largest plant.

Retaining walls are permitted along the perimeter of a planting bed in accordance with the regulations for planted areas in paragraph (a) of this Section.

(4) Raised planting beds

A "raised planting bed" is a planted area with retaining walls along more than 60 percent of its perimeter or a height along any portion greater than 18 inches. A raised planting bed shall comply with the dimensional standards for a planting bed except that the height from the adjacent grade to the top of the retaining wall of a raised planting bed shall be a maximum of 36 inches.

(5) Berms

A "berm" is a planting area with sloped grade stabilized primarily by plant materials rather than retaining walls or other similar built structures. A berm shall comply with the dimensional standards for a planting bed except that the height from the adjacent grade to the top of the berm shall not exceed 60 inches.

(6) Lawns

A "lawn" is an area planted with turfgrass having a minimum soil depth of two feet, six inches. Along at least 60 percent of its perimeter a lawn shall have a grade level within six inches of the adjacent grade providing unobstructed pedestrian access. Where a #supplemental public access area# greater than 1,875 square feet is required, at least 25 percent of the required planted area shall be lawn, with a minimum area of 500 square feet and no dimension less than 18 feet.

(7) Screening

Screening is intended to create a landscaped buffer between the #waterfront public access areas# and adjoining non-public #uses# to protect the privacy or minimize the visual impact of blank walls, equipment, loading and parking areas or similar conditions.

(i) Screening buffers

Screening buffers required pursuant to paragraph (c)(2), Section 62-421 (Design requirements for shore public walkways and supplemental public access areas) shall consist of densely planted shrubs or multi-stemmed screening plants, with at least 50 percent being evergreen species. Shrubs shall be at least four feet height at the time of planting. The requirements of this paragraph may also be satisfied by the requirements of paragraph (ii) below

(ii) Blank walls

Blank walls higher than five feet measured from an adjacent grade level anywhere within a #waterfront public access area# shall be screened with any combination of evergreen trees, vines or espaliered trees or shrubs, and an architectural treatment such as pergola, stone rustication, grills or sculptural features.

(iii) Parking screening

Screening required pursuant to Sections 62-553 shall be improved, as applicable, pursuant to the provisions of this Section. Screening of parking garages shall consist of a planting strip of at least four feet wide. Plants shall be at least four feet high at the time of planting, and 50 percent of them shall be evergreen shrubs. Open parking areas on any #waterfront block#, notwithstanding the #use# of

the #development#, fronting on an #upland connection# shall be screening pursuant to the requirements of Section 37-921 (Perimeter landscaping).

All required screening may be interrupted by vehicular or pedestrian entrances.

(b) Trees

(1) Tree caliper

At time of planting, canopy trees shall be a minimum of three inches caliper and ornamental trees shall be a minimum of two inches caliper.

(2) Trees in single tree pits

One of the following measures shall be employed for trees planted at grade:

- (i) Granite or cast concrete block pavers with a minimum four inch depth shall be installed in accordance with New York City Department of Parks and Recreation (DPR) standards for #street# trees; or
- (ii) A grate shall be installed over the root zone, supported at its edges and set flush with the adjacent pavement for pedestrian safety, in accordance with DPR standards for #street# trees as amended for grate size; or
- (iii) The root zone shall be surrounded with barrier hedge planting.

62-676 62-626 Paving

Paving in #waterfront public access areas# shall comply with the following:

- (a) Paving shall consist of unit pavers or wood decking except as follows:
 - (1) Seating areas which are outside of the minimum clear path may also be paved with Belgian block or poured concrete.
 - (2) In #shore public walkways# (Prototype III: Low intensity walkway and Prototype IV: Open recreation walkway), crushed stone, woodchips or asphalt may be used in lieu of unit pavers or wood decking.
 - (3) Designated bike paths, when provided, shall be paved with asphalt or a similar smooth and elastic, monolithic surfacing

Unit pavers shall be made of pressed terrazzo eonerete with visible aggregate content, asphalt, brick or stone having a smooth but slip resistant surface. Unit pavers shall be bounded by poured or precast concrete or stone edging of a width not to exceed two feet, or a curb or retaining wall.

(a) Locational requirements:

- (1) Within required circulation paths:

 All paving material for a required circulation path shall be permanent, durable, handicapped accessible, and shall consist of one or a combination of the following:
 - (i) Unit Pavers constituted of stone, concrete, granite, asphalt or a mix of these materials with other aggregates;
 - (ii) Concrete, prefabricated, poured or permeable;
 - (iii) Wood planks for boardwalk or decking, except that tropical hardwood shall not be permitted;
 - (iv) Solid plastic, such as "plastic lumber", high density polyethylene, wood composite plastic or fiber-reinforced plastic.
- (2) Other than within required circulation paths:

In addition to the permitted paving materials of paragraph (a)(1) of this Section, the following materials shall be permitted anywhere in a #waterfront public access area#:

- (i) Blocks such as Belgian Blocks, cobble stones, concrete cobbles, or eurocobble;
- (ii) Gravel that is loose installed over a solid surface or glued with resin;
- (iii) Wood chips or other similar material;
- (iv) Metal grating, limited to

locations that require drainage and for #platforms#;

(v) Asphalt, impermeable or porous, and may be imprinted with thermoplastic patterns.

(3) Special regulations for "Type 2" #upland connections#

Paving for driveways and pedestrian paths shall be subject to the standards of the New York City Department of Transportation for roadbeds and sidewalks

(b) <u>Dimensional requirements</u>

- (1) All unit pavers shall have a minimum thickness dimension of two inches for pedestrian use and three inches for vehicular use and shall not exceed a maximum of four square feet in area.
- (2) Wood planks or plastic lumber for boardwalk or decking shall be a minimum of three inches thick (nominal dimension). The direction of planks shall not be parallel to the direction of traffic.
- (3) Concrete slabs, other than in #upland connections# shall be a maximum of two feet in any one dimension.

All the above materials may be installed to facilitate storm water management appropriate for specific site conditions.

62-627 Trash receptacles

Trash receptacles shall be placed within 50 feet of a seating area, have a minimum capacity of 25 gallons and have either top openings that measure at least 12 inches wide or side openings that measure at least nine inches high. Trash receptacles shall be able to fit standard bags used to collect trash

<u>62-63</u>

Maintenance and Operation Obligations of Waterfront Public Access Areas

<u>62-631</u>

Operational requirements

(a) Hours of operation

All #waterfront public access areas# shall be open to the public at the times indicated in the Table in this Section, except with respect to repairs and prevention of public dedication as set forth in the maintenance and operation agreement required by Section 62-632.

TABLE HOURS OF OPERATION FOR WATERFRONT PUBLIC ACCESS AREAS

| #Developments# in the Following #Districts# | April 15 to October 31 | November 1 to April 14 |
|--|---|--|
| #Predominantly community facility developments# in R3, R4, R5 #districts#, C1 or C2 #districts# in R3 through R5 #districts#; C3, C4-1, C8 or M #districts# | 6:00 A.M. to 8:00 PM | 7:00 A.M. to 6:00 PM |
| #Predominantly commercial developments# in all #districts# | 6:00 A.M. to 8:00 PM or business closing* | 7:00 A.M. to 6:00 PM or business closing* |
| #Predominantly residential# and #community facility developments# in R6 thru R10 #districts# | 6:00 A.M. to 11:00 P.M. | 7:00 A.M. to 8:00 P.M. |

* #waterfront public access area# in #commercial developments# shall not be required to be open beyond required hours of operation for #predominantly residential developments#.

(b) Rules of conduct

Rules of conduct for the #waterfront access area# shall be established with the Department of Parks and Recreation and set forth in the maintenance and operation agreement as required pursuant to Section 62-634 (Requirements for Recordation). Such rules of conduct shall not prohibit typical promenade activities consistent with public enjoyment of the waterfront, such as walking, jogging, sitting or reclining, gathering in small groups, or consumption of food or non-alcoholic heverages.

Performance and maintenance obligations

(a) Performance and Maintenance

The property owner shall be responsible for the completion and maintenance of all required #waterfront public access areas# on the #zoning lot#. No certificate of occupancy shall be issued until all required #waterfront public access area# improvements are completed except as otherwise provided in a phasing plan pursuant to 62-711 (Waterfront public access and visual corridors), or Section

(b)

62-722 (Modification of waterfront public access area and visual corridor requirements).

To ensure the maintenance of the #waterfront public access areas#, prior to obtaining any certificate of occupancy, the property owner shall post security in the form of a maintenance bond, letter of credit or other security acceptable to the Department of Parks and Recreation (DPR), with the DPR in an amount certified by a registered architect or landscape architect to be sufficient to cover one hundred and twenty-five percent (125%) of the cost of maintaining the #waterfront public access areas# for a twelve (12) month period following their final completion. The security shall be replaced every five years with a new security in an amount sufficient to cover one hundred and twenty five percent (125%) of the current annual cost of maintaining the #waterfront public access areas#, as certified by a registered architect or landscape architect. The security shall be in effect for the life of the #development#.

(b) Maintenance and liability

Any declaration by the owner, its successor or assigns, or agreement between the owner, its successor or assigns, and New York City regarding the maintenance and operation of a required #waterfront public access area# as established in 62-41 (Applicability of waterfront public access area requirements) the #shore public walkway# established in Section 62 42, public access areas on #piers# as established in Section 62 43, public access areas for #floating structures# as established in Section 62 44, and #supplemental public access areas# established in Section 62 46, shall provide that:

- (1) the owner, its successor or assigns, will construct and be responsible for ordinary maintenance and repair of all such areas;
- (2) the City will indemnify the owner, its successor or assigns, for judgments resulting from litigation of claims of personal injury on such areas in accordance with reasonable provisions and procedures in the declaration and the maintenance and operation agreement, provided that the owner, its successor or assigns, have fully complied with the design and maintenance obligations as set forth in this Resolution and the maintenance and operation agreement;
- (3) in the event such areas are destroyed or substantially damaged as a result of flood, storm, fire or other acts of God, reconstruction shall be the responsibility of the City, provided that such destruction or damage is not the result of the negligence of the owner, or of the owner's failure to construct or maintain such areas in accordance with the provisions of this Resolution and the maintenance and operation agreement.

Request to transfer title to certain of waterfront public access areas

The owner may, at its option, make a request directed to the Office of the Mayor (Request), to transfer to the City its fee simple absolute interest, free and clear of any encumbrances, in the #waterfront public access area#. #shore public walkway# as established in Section 62 42, public access areas on #piers# as established in Section 62 43, public access areas for #floating structures# as established in Section 62 44, and any #supplemental public access areas# as established in Section 62 46.

(1) Such Request shall be made on the first occasion when the owner seeks any building permit for any part of the #development#.

(2) The City shall accept or reject such
Request within 60 days of its receipt.

) If the City accepts such Request, then the completion of the construction of the #waterfront public access areas#, as required in Section 62 632 paragraph (1), and the transfer of title that is the subject of the Request, must be completed prior to the issuance of any temporary or permanent certificate of occupancy for any part of the #development#.

In the event of a transfer under this Section, the #bulk# and parking computations for the #zoning lot# shall include the transferred property. Such transfer shall not be deemed a #non compliance#. Alternate provisions in Waterfront Access Plan BK 1

For parcels identified in Waterfront Access Plan BK 1, the following alternative provisions shall apply:

(a) The owner of a #zoning lot# on a #waterfront block#
may, at the owner's option, and prior to
commencement of design and construction of
#waterfront public access areas#, make a request

directed to the Office of the Mayor (Request) to transfer to the City its fee simple absolute interest, free and clear of any encumbrances, in the #waterfront public access area# on such #zoning lot#

- <u>(1)</u> The City may accept the transfer request, provided that transfer is made in accordance with guidelines established by the Chairperson of the City Planning Commission and the Commissioner of Parks and Recreation specifying minimum conditions for transfer including, without limitation, establishment by the owner of an account for the funding of ordinary maintenance of the #waterfront public access area# and a capital reserve for future repair, and $\underline{adequate\ guarantees\ of\ access\ to\ the}$ #waterfront public access area# and, provided further, that transfer is made pursuant to such instruments, which shall be a condition of certification pursuant to Section 62-711, paragraphs (b) and (c), as are necessary for implementation. Where the Request is for transfer of a phase of the #waterfront public access area# pursuant to a phased $\underline{implementation\ of\ required\ public\ access}$ areas certified by the Chairperson pursuant to Section 62-711 or authorized by the City Planning Commission pursuant to Section 62-722, the City shall consider, in determining whether to $\underline{accept\ such\ Request,\ such\ factors\ as\ the}$ size, location and access for purposes of maintenance, repair and reconstruction, of the phase which is the subject of the Request, and may require as a condition of acceptance that the owner make binding commitments to the transfer of subsequent phases.
- The Department of Parks and Recreation shall review and approve the design and construction specifications for the ${\tt \#waterfront\ public\ access\ areas\#\ proposed}$ for transfer, and transfer of such areas shall be made prior to the issuance of any temporary or permanent certificate of occupancy for any part of the #development# for which such areas are required to be constructed, upon determination by the Department of Parks and Recreation that construction of such areas is complete, as required in Sections 62-40 and 62-60, and is in accordance with the previously approved design and construction specifications
- (3) Upon transfer, the owner, its successors, and assigns shall have no liability for judgments resulting from litigation of claims of personal injury on such areas and shall have no responsibility for repair or reconstruction of the #waterfront public access areas#, provided that any such judgment, or destruction or damage of the #waterfront public access areas#, is not the result of negligence by the owner, or of the owner's failure to construct such areas in accordance with the design and construction specifications approved by the Department of Parks and Recreation.

In the event of a transfer under this paragraph (a), the #bulk# and parking computations for the #zoning lot# shall include the transferred property. Such transfer shall not be deemed a #noncompliance#.

- For parcels identified in Waterfront Access Plan BK-1, the owners of two or more parcels may, either for purposes of certification pursuant to Section 62-711 or at any time thereafter, submit an alternate plan to the Chairperson for the joint maintenance and operation of #waterfront public access areas# on such parcels, through an association or other entity established for this purpose or by other method. Such plan may include, in addition to provisions for maintenance and operation, alternate provisions with respect to security, liability and any other matters set forth in Section 62-632 (Performance and maintenance obligations), as well as special provisions for reporting and monitoring of compliance with obligations for maintenance and operation of the #waterfront public access areas#. Such plan and any instruments as are necessary for its implementation may be approved by the Chairperson and the Commissioner of Parks and Recreation upon a determination that:
 - (i) implementation of the plan would enhance
 maintenance and operation of the
 #waterfront public access areas#
 consistent with the purposes of this
 Article; and
 - (ii) participation in the plan is available to owners of contiguous parcels identified in Waterfront Access Plan BK-1 on a equal basis.

62-634 Requirements for Recordation

All required #visual corridors# and #waterfront public access

areas# other than those provided in parks #developed# pursuant to Section 62-47 (Special regulations for zoning lots that include parks), once certified in accordance with the provisions of Section 62-711 (Waterfront public access and visual corridors), paragraphs (b) or (c), shall be duly recorded in the form of a signed declaration of restrictions, including a maintenance and operation agreement with the Department of Parks and Recreation, indexed against the property, binding the owners, successors and assigns to provide #visual corridors# and to construct and maintain the #waterfront public access areas#, except as provided in the provisions of this Section, and provide #waterfront public access areas# thereto in accordance with the plans certified by the Chairperson of the City Planning Commission. Such declaration or maintenance and operation agreement shall require that a bond be posted that would ensure that the #waterfront public access areas# are maintained in accordance with the declaration or maintenance and operation agreement and are closed only at authorized times, and shall set forth Rules of Conduct consistent with the provisions of Section 62-631. The filing of such declaration in the Borough Office of the Register of the City of New York shall be a precondition for the issuance of a building permit.

In addition, the preceding #waterfront public access area# elements shall be recorded on the certificate of occupancy by the Departments of Buildings or Business Services, as applicable, and shall be a condition of issuance of such certificate of occupancy.

SPECIAL REVIEW PROVISIONS

 $(moved\ from\ 62\text{-}16,\ Requirements\ for\ Applications)$

An application to the Department of Buildings, Department of City Planning or Department of Business Services, involving a #zoning lot# subject to the provisions of this Chapter, shall include a survey of the #zoning lot# showing the following elements, as applicable:

- (a) pierhead line;
- (b) bulkhead line;
- (c) #shoreline#, including its length;
- (d) #upland lot#, including its area;
- e) #seaward lot#, including its area;
- (f) area of the portion of the #zoning lot# seaward of the #shoreline#;
- (g) #existing #piers#, #platforms# or #floating
 structures#, including their #water coverage# and
 surface elevation or height, as applicable;
- (h) previously established and recorded #visual corridors# and #waterfront public access areas# or any other public access area on the #zoning lot# or on adjoining #zoning lots#;
- (i) #visual corridors# or #waterfront public access
 areas# required on the #zoning lot# by a Waterfront
 Access Plan set forth in Section 62-80;
- (j) existing bulkheads and stabilized portions of natural shore showing their seaward and landward edges, as well as their top elevations;
- (k) a lighting plan, as required in Section 62-624
 (Lighting), including fixtures, wattage and their locations and designs, with a diagram of light level distribution;
- (1) a detailed landscape plan, as required in Section 62-625 (Planting and trees) prepared by a licensed landscape architect; and
- (m) documentation showing compliance with the requirements of Section 62-624 (Signage).

62-71 City Planning Certifications

The provisions of Sections 62-711 and 62-712, relating to certifications for #waterfront public access areas#, #wisual corridors# and #zoning lot# subdivisions, shall net apply to all #zoning lots# within #waterfront blocks# and any other #blocks# included within a Waterfront Access Plan, <a href="#except that the following shall not be subject to the provisions of Section 62-711:

 $airports, heliports \ and \ seaplane \ bases;$

#developments# involving #predominantly single-# or #two-family residences# within #detached#, #semi-detached# or #zero lot line buildings# on existing #zoning lots# of less than 10,000 square feet in any district, provided such #zoning lots# are not included within an area subject to a Waterfront Access Plan pursuant to Section 62-80;

#zoning lots# in C8 and #Manufacturing Districts#, involving #predominantly uses# in Use Groups 16, 17 or 18, except for docking facilities serving passenger ocean vessels or sightseeing, excursion or sport fishing vessels; and

#zoning lots# in R1 and R2 Districts.

62-711 Waterfront public access and visual corridors

No excavation or building permit shall be issued for any #development# on a #waterfront block#, or any other #block# included within a Waterfront Access Plan, until the Chairperson of the City Planning Commission certifies to the Department of Buildings or Department of Business Services, as applicable, that:

- (a) there is no #waterfront public access area# or #visual corridor# requirement for the #development# due to the following:
 - (1) the #development# is exempt pursuant to Sections 62-41 (Requirements for Applicability of Waterfront Public Access Area Requirements) or 62-42 62-49 (Requirements for Visual Corridors); or
 - (2) the <u>#</u>waterfront public access <u>area#</u> or #visual corridor# requirement has been waived pursuant to Section 62-80 (WATERFRONT ACCESS PLANS); or
- (b) a site plan has been submitted showing compliance with the provisions of Section 62-40 (REQUIREMENTS FOR WATERFRONT PUBLIC ACCESS AREAS AND VISUAL CORRIDORS) and 62-60 (GENERAL DESIGN STANDARDS AND MAINTENANCE OBLIGATIONS FOR THE WATERFRONT PUBLIC ACCESS AREAS); or
- (c) a site plan has been submitted showing compliance with the provisions of Section 62-80; or
- for #developments# listed in Section-62-40 62-41, (d) paragraph (a) (b) (1), on a #zoning lot# containing a public access area established prior to October 25, 1993 meeting the terms of Section-62-415_62-48, paragraph (e) by restrictive declaration, lease agreement, maintenance and operation agreement or other agreement with a public entity, which public access area is required to be provided for $\frac{1}{4}$ od not less than the anticipated life of the r #development#, a copy of such restrictive declaration or agreement and a site plan indicating the location, area and design of the required public access area and showing substantial compliance with the provisions of the first paragraph of Section 62-415 (Requirements for supplemental public areas) 62-48 (Special regulations for waterdependent uses and other developments),, paragraph (b), have been submitted; or
- (e) for the #development# of a park, a site plan and all other applicable data have been submitted showing compliance with the provisions of Section-62-416 62-47 (a-Special *Regulations for *Zoning *Lots that *Include *Parks*).

For any parcel identified in Waterfront Access Plan BK-1, the Chairperson shall allow for the phased implementation of all required <u>#waterfront</u> public access areas<u>#</u> upon certification to the Commissioner of Buildings that a plan has been submitted that provides for an amount of #waterfront public access area# proportionate to the amount of #floor area# being #developed# in each phase. Additionally, for any #development# located within 240 feet of a #shoreline#, the initial phase and each subsequent phase shall provide a minimum of 200 linear feet of #shore public walkway# and any adjacent #supplemental public access area# located between such #development# and such #shore public walkway#, one #upland connection# through or adjacent to the entire parcel leading to the #shore public walkway#, and at least one other connection from the #shore public walkway# to an adjacent #shore public walkway#, #street# or other #upland connection#. For any #development# located entirely beyond 240 feet of a #shoreline#, the initial phase and each subsequent phase shall also provide a minimum of 100 linear feet of #shore public walkway# and one #upland connection# through or adjacent to the entire parcel leading to the #shore public walkway#. However, no <u>#waterfront</u> public access area<u>#</u> need be provided for a phase consisting of a #development# in which all #residences# in such phase are affordable #residences# for #lower income households# as defined in Section 23-93, or #moderate income households# as defined in Section 62-352, provided that such exemption shall only apply where 25 percent or less of the total #residential floor area#, including any applicable #floor area# bonuses, on the parcel have been #developed#.

A certification pursuant to paragraphs (b) or (c) of this Section shall be granted on condition that an acceptable restrictive declaration is executed and filed pursuant to Section-62-14 62-634 (Requirements for Recordation).

Within 45 days of receipt of a complete application, the Chairperson shall either certify that the proposed #development# complies with the requirements of this Section or disapprove such application, citing the nature of any failure to comply. Failure to certify or disapprove such application within the 45 day period will release the Department of Buildings or the Development of Business Services from any obligation to withhold the excavation or building permit and authorize such agency to determine compliance with the provisions of this Section.

62-71 Zoning lot subdivision

An existing #zoning lot# within a #waterfront block#, or within any other #block# included in a Waterfront Access Plan, may be subdivided into two or more #zoning lots#, or reconfigured in a manner that would reduce its area or any dimension, only in accordance with the provisions of this Section or as modified pursuant to Section 62-722 (Modification of waterfront public access area and visual corridor requirements).

Such #zoning lot# may be subdivided or reconfigured provided that the Chairperson of the City Planning Commission certifies that:

- there are no existing requirements in this Chapter for #waterfront public access area# or #visual corridors# on the such #zoning lot# for any #use# permitted on such #zoning lot#; or
- the proposed subdivision or reconfiguration will not affect a minimum dimension or area which would mandate waterfront public access or #visual corridors#; or

- e) in the event a subdivision or reconfiguration affects a minimum dimension or area as set forth in paragraph (b) of this Section, such waterfront public access or #visual corridors# will continue to be provided on any subdivided or reconfigured #zoning lots# that would result, as evidenced by the recording of a deed restriction against such property.
- <u>(b)</u> a restrictive declaration shall be recorded against the property, binding all resulting #zoning lots#, $\underline{requiring\ \#waterfront\ public\ access\ areas\#\ or}$ #visual corridors# to be provided at the time of any #development#, other than an exempt #development# as set forth in Section 62-41, on all $\underline{subdivided\ or\ reconfigured\ \#zoning\ lots\#\ as}$ applicable. Such #waterfront public access area# shall be provided as required for the original #zoning lot#, and shall be provided at the time of #development# of a non-exempt #use#. Such restrictive declaration shall include a site plan that sets forth the amount and location of the required #waterfront public access areas# and #visual corridors# on all resulting #zoning lots#; or
- (c) there is existing publicly accessible waterfront open areas on the #zoning lot# constructed as part of a previously approved site plan providing physical and visual access to and along the waterfront, and such open areas is no smaller in square footage than that required under the provisions of this Chapter for #waterfront public access areas#, and restrictions have been recorded against the property requiring such existing open area to remain accessible to the public for the life of the #development#.

Authorizations by the City Planning Commission

62-722

Modification of waterfront public access <u>area</u> and visual corridor requirements

The City Planning Commission may:

(a) Authorization to modify location and minimum dimension requirements of #waterfront public access areas#

The City Planning Commission may authorize modification modify of the requirements for location and minimum dimensions for a #shore public walkway#, #upland connection#, public access area on a #pier# or #floating structure#, #visual corridor# or #supplemental public access area# requirements of Section 62-40 (REQUIREMENTS FOR WATERFRONT PUBLIC ACCESS AREAS AND VISUAL CORRIDORS) and, in conjunction therewith, Section 62-332 (Rear yards and waterfront yards). The Commission may also authorize a portion or all of the required #waterfront public access_area# to be provided offsite on an adjoining public property. The Commission shall file any such authorization with the City Council. The Council, within 20 days of such filing, may resolve by majority vote to review such authorization. If the Council so resolves, within 50 days of the filing of the Commission's authorization, the Council shall hold a public hearing and may approve such authorization in whole or in part, with additional or modified restrictions or conditions, or disapprove such authorization. If, within the time periods provided for in this Section, the Council fails to act on the Commission's authorization, the Council shall be deemed to have approved such authorization

As a condition to the granting of In order to grant such authorization the Commission shall find that:

- (1) the regulations would result in an unfeasible #development# due to the presence of existing #buildings or other structures# or unique #shoreline# conditions such as wetlands; or
- (2) strict adherence to the regulations would adversely affect existing topography, vegetation or views having environmental, historic or aesthetic value to the public; or
- (3) for a commercial or community facility
 #development#, it would be impractical to
 satisfy the #development's#
 programmatic requirements while
 adhering to the regulations.
- (1) the Commission shall require that alternate the #waterfront public access areas# and #visual corridors# provided on the #zoning lot#, or off-site adjacent to the #zoning lot#, are provided that are substantially equal in area to that those required and, by virtue of their location and design, provide equivalent public use and enjoyment of the waterfront and views to the water from upland #streets# and other public areas; or
- due to site planning constraints the provision, on the #zoning lot# or off-site on an adjoining public property, of #waterfront public access areas# or #visual corridors#, on the #zoning lot# or off site on an adjoining public property, that are equal in area to those required would make #development# on the #zoning lot# impractical or infeasible, programmatically or otherwise; and further that the reduction or waiver of

requirements is the minimum necessary.

In the event the Commission determines that there is no feasible way to provide substantially equal alternative public access areas either on the #soning lot# or off site on an adjoining public property or to provide substantially equal alternative #visual corridors#, the Commission may authorize a reduction or waiver of the programments

(b) Authorization to modify design requirements and design standards for improvements within #waterfront public access areas#.

authorize modifications of the requirements of Section 62 60 (DESIGN STANDARDS FOR THE WATERFRONT AREA).

The City Planning Commission may modify the design requirements and standards for improvements within #waterfront public access areas#, of Sections 62-42 through 62-48, inclusive, Section 62-60 (GENERAL DESIGN STANDARDS AND MAINTENANCE OBLIGATIONS FOR WATERFRONT PUBLIC ACCESS AREAS), and Section 62-80 (WATERFRONT ACCESS PLANS).

As a condition to the In order to granting of such authorization, the Commission shall find that:

- (1) such modifications are necessary to accommodate modifications pursuant to paragraph (a) of this Section; or
- (2) such modifications would result in a design of the #waterfront public access areas# that is functionally equivalent or superior to the design prescribed by strict adherence to the provisions of Sections 62-60-62-42 through 62-48, inclusive, 62-60 and 62-80.
- (c) Authorization for phased development of #waterfront public access areas#

The City Planning Commission may authorize a phasing plan to implement #waterfront public access area# improvements on #zoning lots# undergoing partial development or #zoning lots# subdivided or reconfigured pursuant to Section 62-712 (Zoning lot subdivision or reconfiguration). In order to grant such authorization, the Commission shall find that:

The City Planning Commission may authorize, in the ease of #zoning lots# undergoing partial development or #zoning lots# that have been subdivided or reconfigured pursuant to Section 62-712 (Zoning lot subdivision or reconfiguration), a phasing plan to implement #waterfront public access area# improvements on the #zoning lot#. As a condition to the granting of such authorization, the Commission shall find that:

- (1) the amount of #waterfront public access area# developed in any phase is proportionate to the #lot area# being developed in such phase, or
- (2) physical or programmatic constraints
 make it infeasible to provide the
 #waterfront public access area# on a
 proportional basis as the #zoning lot# is
 improved, and the maximum feasible
 amount of #waterfront public access area#
 is developed in each phase.

A phasing plan shall be submitted that sets forth the amount and location of #waterfront public access area# that will be provided at the time of #development# of each phase. A deed restriction shall be recorded against all such #zoning lots# binding them to the phasing plan for #waterfront public access areas#.

A phasing plan shall be submitted that sets forth the amount and location of #waterfront public access area# that will be provided at the time of #development# of each phase. A deed restriction shall be recorded against all such #zoning lots# binding them to the modified requirements for #waterfront public access areas#.

- (e) authorize, in the case of #zoning lots# undergoing partial development, a phasing plan to implement public access improved
- (d) Authorization to modify minimum required hours of operation and to install gates

The City Planning Commission may authorize, for a period not to exceed ten years, modifications of the requirements for hours of operation in Section 62-631, or the installation of gates in #predominantly residential developments# in all Districts in accordance to Section 62-621 (c)(2).

The Commission shall find that any modification of the hours of operations and the installation of gates in #predominantly residential developments# are warranted due to the remote location of the #waterfront public access areas#, and such gates or modified hours of accessibility will not thereby unduly restrict public access to the waterfront.

As a condition of granting such authorization, the Commission shall find that all gates comply with the design requirements of Section 62-621 (Guardrails, gates and other protective barriers).

<u>Public access to the #waterfront public access areas# shall be assured by appropriate legal</u>

documents; and signage setting forth hours of operation shall be affixed to the gate which shall indicate the hours of public access authorized pursuant to this paragraph (d).

The Commission may impose appropriate conditions and safeguards to assure that such modifications will achieve comparable physical and visual access to the waterfront or to assure that an approved phasing plan will be properly implemented. Such conditions may include, but are not limited to, requirements for deed restrictions, easements or performance bonds.

* * : 62-73

Special Permits by the City Planning Commission

* * *

62-733

Uses on floating structures

* * *

The Commission may also permit modification of the #visual corridor# requirements of Section 62 42 62-49 provided it makes the additional finding that the location and configuration of the #floating structure# minimizes any adverse effects on significant views to the water from upland public #streets# or other public places.

* * * * **62-734**

(b)

Developments on piers or platforms

In all districts, the City Planning Commission may permit:

- a) a change of #use# on a <u>#</u>new # pier# or #platform#
 from a WD #use# or the following WE #uses#: a
 #public park# or playground or publicly accessible
 private park, to any other WE #use# permitted by
 the applicable district regulations and, in
 conjunction with such change of #use#, modification
 of the #bulk# regulations of Section 62-30 for an
 existing #building#, except for Section 62-31,
 paragraph (a), or the maximum #floor area ratio#
 for the applicable district, provided the Commission
 finds that:
 - for an <u>#</u>existing **#**-pier**#**, any **#**use**#** permitted by the applicable district regulations and modifications of the provisions of Sections 62-332 (Rear yards and

the provisions of Sections 62-332 (Rear yards and waterfront yards) and 62-342 (Developments on piers), provided the Commission finds that:

- (c) for existing or new #piers#, modification of the #waterfront public access area# and #visual corridor# requirements of Sections 62-40 and 62-60 provided the Commission finds that:
 - (1) the proposed #development# would result in better achievement of the goals set forth in Section 62-00 than would otherwise be possible by strict adherence to the regulations of Sections 62-40 and 62-60; and
 - alternate #waterfront public access area# and #visual corridors# on the #zoning lot#, or off-site on a public property adjacent to the #zoning lot#, are provided that are substantially equal in area to that required and, by virtue of their location and design, provide equivalent public use and enjoyment of the waterfront and views to the water from upland #streets# and other public areas.

In the event the Commission determines that there is no feasible way to provide substantially equal alternative public access areas either on the #zoning lot# or off-site on an adjoining public property or to provide substantially equal alternative #visual corridors#, the Commission may authorize a reduction or waiver of the requirements.

The Commission may prescribe additional appropriate conditions and safeguards to minimize adverse effects on the character of the waterfront and the surrounding area, including requirements for setbacks from #lot lines#, spacing from other #buildings# on the same or adjoining #zoning lots#, limitations on lighting and signage and limitations on size of individual establishments.

* * * **62-736**

(e)

Bulk modifications on waterfront blocks

In all districts, the City Planning Commission may permit modification of any applicable #yard#, #lot coverage#, height and setback, and distance between #buildings# regulations for a #development# on a #zoning lot# within a #waterfront block#, excluding any portion on a #pier# or #new # platform#, provided the Commission finds that such modifications:

- (a) the #zoning lot# has unique natural features such as rock outeroppings, significant grade changes or wetlands; or has an irregular #shoreline# or shape; or contains existing #buildings or other structures#;
- (b) the site plan of the proposed #development# would will result in better #bulk# placement and articulation of #buildings#, and a better arrangement of open spaces than would be possible by strict adherence to the #bulk# regulations;
 - the proposed #development# would provide physical or visual public access to the waterfront in a way

that is superior to that which would be possible by strict adherence to the #bulk# regulati

- (d) such modifications would significantly enhance the relationship between the proposed #development# and the surrounding area.
- will result in a better site plan and a better relationship among #buildings# and open areas to adjacent #streets#, surrounding development, adjacent open areas and #shorelines# than would be possible through strict adherence to the regulations; or
- are necessary to protect unique natural features such as rock outcroppings, significant grade changes or wetlands, or to accommodate existing #buildings or other structures#; and
- will not adversely affect access to light and air for surrounding #waterfront public access areas#, #streets# and properties.

62-80 WATERFRONT ACCESS PLANS

General Provisions

Establishment of Waterfront Access Plans

The City Planning Commission and City Council may adopt a Waterfront Access Plan as an amendment to this Resolution pursuant to Section 200 or 201 of the City Charter and in accordance with the provisions of Sections 62-812 (Elements of a Waterfront Access Plan), 62-813 (Conditions for the adoption of a Waterfront Access Plan) and this Section in order to adjust the #waterfront public access area# and #visual corridor# requirements of Sections 62-40 and 62-60, retain the #waterfront block bulk# regulations of Section 62-30 on newly-created non-#waterfront blocks# within a specifically defined portion of the #waterfront area#, or establish #waterfront yard# requirements for #developments# otherwise exempt from the requirements of Section 62-33 (Special Yard Regulations on Waterfront

To be considered for a Waterfront Access Plan, an area shall:

(a) be entirely ...

* * 62-812

Elements of a Waterfront Access Plan

A Waterfront Access Plan may:

- on #zoning lots# where <u>#waterfront</u> public access area# or #visual corridors# are required pursuant to the provisions of Sections 62-40 and 62-60, modify the size, configuration, location or design of required #waterfront public access areas# or #visual corridors# within certain designated areas in order to address local conditions, provided such plan does not impose a #waterfront public access area# or #visual corridor# requirement on any #zoning lot# greater than would otherwise be required pursuant to the provisions of Sections 62-40 or 62 60. For the purpose of determining the amount of public access, the highest standard applicable to a #zoning lot# may be applied regardless of any specific #use# permitted or proposed for such #zoning lot#. Within Waterfront Access Plan BK-1, the <u>#waterfront</u> public access area# and #visual corridor# requirements for any parcel located within the Waterfront Access Plan may be determined by aggregating the #waterfront public access area# and #visual corridor# requirements of each #zoning lot# within the parcel and such aggregated requirements may be modified within such parcel without regard to #zoning lot
- on #zoning lots# where #waterfront public access (b) area# or #visual corridors# are not required pursuant to the provisions of Sections 62-40-and 62-60, establish requirements for #waterfront public access area# or #visual corridors#, except for those #zoning lots predominantly developed# for airports, heliports, seaplane bases or, in C8 or #Manufacturing Districts#, #uses# in Use Groups 16, 17 or 18, provided that such #zoning lots#, when improved would result in a community need for such physical or visual access to the waterfront or a waterfront linkage of #public parks# or other public areas. The plan may incorporate one or more of the <u>#waterfront</u> public access areas<u>#</u> or #visual corridors# listed in Section 62-40 consistent with the standards of Sections 62-40 and 62-60. Such standards may be modified as necessary to address local conditions provided such plan does not impose a requirement for any component greater than would otherwise be required pursuant to the provisions of Sections 62-40 or 62-60;
- (c) modify or waive specific requirements for #waterfront public access area# or #visual corridors# in certain designated areas where such requirements would not be compatible with local conditions and therefore not serve to further public enjoyment of the waterfront;
- (d) identify shore terminations of mapped #streets# or #existing #piers# or #platforms# within seaward prolongations of such #streets# and establish public access treatments for such areas after referral to the Department of Transportation or other City agency having jurisdiction over such property for its review and concurrence;
- apply the #bulk# regulations of Section 62-30 to a (e) non-#waterfront block# when such #block# results from a subdivision of a #waterfront block# as the result of a #street# mapping; and
- (f) for #developments# where a #waterfront yard# is

not otherwise required by Section 62-33, establish requirements for a #waterfront yard# provided such plan does not impose a requirement greater than would be required by the provisions of Sections 62-331 or 62-332 as modified by the further provisions of this paragraph for such other #developments#. #Enlargements# of #buildings or other structures# existing on the effective date of the Waterfront Access Plan shall be permitted within such #waterfront yard# provided that the #enlargement# is for WD #uses# or Use Group 16, 17 or 18 #uses# and no portion of the #enlargement#, other than permitted obstructions, is within 20 feet of the seaward edge of the #waterfront yard#. In addition, obstructions shall be permitted within such #waterfront yard# pursuant to applicable district # yard # regulations, except that no # building # or portion of a #building# shall be permitted within 10 feet of the seaward edge of such #waterfront yard#.

A Waterfront Access Plan shall include the following elements:

- identification of the plan by Borough and plan (1) number or area name;
- a #zoning map# or portion thereof, showing the (2)boundaries of the geographical area included within the plan, which shall constitute the plan map;
- delineation on the plan map of any physical or (3)visual waterfront access features mandated by the plan to be at specific locations; and
- a description in the plan text of all features (4) established or modified by the plan, with reference to affected blocks and lots.

62-82 **Borough of The Bronx**

Borough of Brooklyn

The following Waterfront Access Plans are hereby established within the Borough of Brooklyn. All applicable provisions of Article VI, Chapter 2, remain in effect within the areas delineated by such plans, except as expressly set forth otherwise in the plans:

BK-1: Greenpoint-Williamsburg, as set forth in Section 62-831.

62-831 Waterfront Access Plan BK-1: Greenpoint-Williamsburg

Maps BK-1a through BK-1c in paragraph (g) of this Section show the boundaries of the area comprising the Greenpoint-Williamsburg Waterfront Access Plan and the location of certain features mandated or permitted by the Plan. The plan area has been divided into parcels consisting of tax blocks and lots and other lands as established on May 11, 2005, as follows:

Area wide modifications (a)

The following provisions shall apply to all #developments# required to provide $\underline{\text{#waterfront}}$ public access area#, pursuant to Section 62-40 (REQUIREMENTS FOR WATERFRONT PUBLIC ACCESS <u>AREAS</u> AND VISUAL CORRIDORS):

- Paragraph (c) of Section <u>62-412-62-43</u> (1) (Requirements for public access on piers) is applicable, except that a minimum of 15 feet are required along each water
- (2)The provisions of Section 62 61 (Design Options and Methodology) shall be inapplicable. In lieu thereof, the following ons shall apply: (delete)

<u>(2)</u>

- In addition to the requirements of 62-62 (Public Access Design Reference Standards), all #waterfront public access areas# are subject to the provisions set <u>forth in paragraph (d) of this Section</u>
- (3)The provisions of Section 62 623 (Supplemental public ac be inapplicable. In lieu thereof, the shall apply:

(4<u>3</u>)#Street# treatment

All #streets# adjacent to a #shore public walkway# or #supplemental public access area# shall be improved as a continuation of such #shore public walkway# or #supplemental public access area#, pursuant to the design requirements of paragraph (b) of this-Section 62-641 (Design requirements for shore public walkways and supplemental public access

rototypes (delete entire paragraph)

Amenities (**e**<u>b</u>)

equired, no more than 15 percent of public area may be reduced if playgrounds and -are provided in a

Playgrounds

A playground shall have a minimum of 1,000_square feet and, if applicable, there shall be a minimum of 400 feet between any two playground areas. For every five square feet of playground area provided, the total amount of required public access may be reduced by the of one square foot;

(2)

A reduction in the total amount of required $\underline{\text{#waterfront}}$ public access area $\underline{\text{#}}$ shall be permitted according to the following table:

| Amenity | Square feet reduction |
|---------------------------|---|
| Picnic table | 22 sq. ft. per table (max. 200 sq. ft.) |
| Chess table Telescope | 20 sq. ft. per table (max. 200 sq. ft.) 10 sq. ft. per telescope (max. 50 sq. ft.) |
| Fountain/water feature | 150 sq. ft. per feature (max. 300 sq. ft.) |
| Shade structure | 150 sq. ft. per structure (max. 300 sq. ft.) |

 $(\underline{\mathbf{d}}\underline{\mathbf{c}})$ Public access design reference standard

> Section 62-67 62-62 is hereby modified by the following provisions.

(1) Guardrails

The provisions of paragraph (a) of Section 62 671 62 621 (Guardrails, gates and other protective barriers) shall be inapplicable. In lieu thereof, the sions for guardrails shall apply:

Guardrails shall be located within <u>#waterfront public access areas#</u> continuously along any bulkhead, stabilized shore or the water edges #pier# or #platform# that is located within 50 feet of a circulation path; and continuously along any grade level change of 30 inches or greater adjoining or within 10 feet of a circulation path. How guardrails shall not be required landw of any rip rap, beach or any other shoreline material that is at least 10 feet wide. If any protective barrier is provided adjacent to any rip rap, beach or other shoreline material, they shall not o height of 21 inches or shall consist of a bollard and chain device. Guardrails shall not be required at access points to water dependent (WD) #us and #development# on #floating $\underline{\mathbf{structures\#}.} \ \underline{\mathbf{The\ minimal\ protective}}$ barrier at such locations shall be a gate, bollard and chain or similar device.

Guardrails shall comply with Illustration A1; alternatively, Illustration A2 may be used in #piers#.

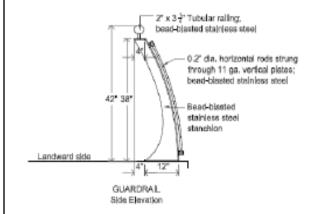
In addition to the provisions of paragraph (a) of Section 62-621 (Guardrails, gates and other protective barriers), guardrails shall comply with Illustration A1 of this Section.


Illustration A1

 $(delete\ existing\ illustration)$

Illustration A2

(delete existing illustration)-





0.2" dla. horizontal rods strung through 11 ga vertical plates; bead-blasted stainless steel

> GUARDRAIL Front Elevation

Illustration A1

All guardrail components and hardware shall be #316 in stainless steel passivated and bead blasted.

(2) Seating

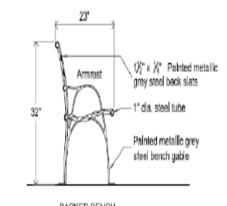
In addition to the provisions of Section-62 672 62-622, at least 50 percent of the required seating along any #shore public walkway# or #supplemental public access area# shall comply with Illustration B1 or B2 in this Section.

Illustration B1

 $(delete\ existing\ illustration)$

Illustration B2

(delete existing illustration)



BACKED BENCH Side Elevation


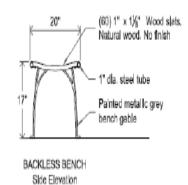
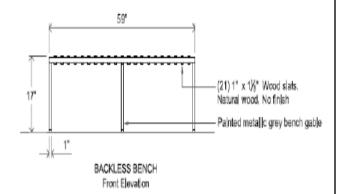


Illustration B1





<u>Illustration B2</u>

All wood boards shall be made of <u>domestically</u> grown non-tropical hardwoods, such as American White Oak (Quercus alba), redwood, jarrah or ipe, have eased edges and ends and be treated for external use without stain or varnish.

All supports and backstraps shall be 713 tenzalloy east aluminum, with a rust inhibitor and a top coat finish of thermosetting polyester powdercoat that is ultra violet, chip and flake resistant. Metal components shall have a light gray or aluminum color.

(3) Lighting

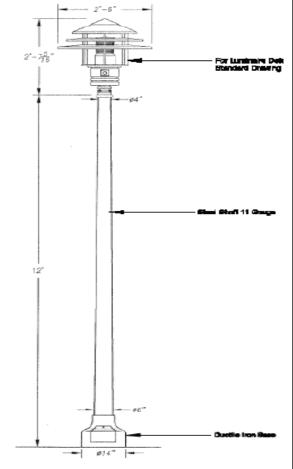
In addition to the provisions of Section 62 673, the required lighting along any public access area shall comply with Illustration C1 in this Section.

The requirements of Section 62-623 shall apply,

except that the illumination provisions of paragraph (a) shall be provided using lighting fixtures in compliance with Illustration C1 of this Section.

Illustration C1

(delete existing illustration)



центров

- All materials shall contain to the requirements of the balancelificated the Control Specifications for Street Lighting Facilities, "Only of New York, Department of Transportation, Bureau of Traffic Lighting Districts (NYCL).
- 2. The pole dhalf be 12 feet long tapered high-lensie carbon shall latting
- 3. The base shall be one place round onat iron base with osalin enchar
- The electrostatically applied possible coetpoint think must meet the recommender and both in MVCI. Specification (MAR).
- Podure, pole and pole base shall be in male duritum or making colors.

Illustration C1

(4) Planting and trees

The provisions of paragraph (e)(6)(Container planting) of Section 62-675 shall be inapplicable, unless a structural or environmental necessity is demonstrated at the time of certification.

(<u>54</u>) Paving

In addition to the provisions of Section-62-676 62-626, the paving for the required clear path within the #shore public walkway# shall be gray. At least 50 percent of all other paved areas within the #shore public walkway# and #supplemental public access areas# shall be paved in the same color range.

$(\underline{e}\underline{d})$ Special public access provisions by parcel

The provisions of Sections 62-41 (Applicability of Requirements for Waterfront Public Access Area Requirements) and 62-60 (GENERAL DESIGN STANDARDS AND MAINTENANCE OBLIGATIONS FOR WATERFRONT PUBLIC ACCESS AREASDESIGN STANDARDS FOR THE WATERFRONT AREA) are modified at the following designated locations which are shown on Map BK-1b in paragraph (g)(f) of this Section:

(1) Parcels 1 and 2

(i) #Shore public walkway#

The requirements for Prototype I described in paragraph (b)(1) of this Section shall apply to all new #development#.

In the event of any #enlargement#, #extension# or change of #use# within existing #buildings or other structures#, a #shore public walkway# shall occupy the entire area between the seaward edge of the #zoning lot# and the existing #building or other structure# but need not be wider than 40 feet. The #shore public walkway# shall have a minimum clear path of 10 feet. No seating, or planting or buffer zone shall be required. If seating and planting are provided, they shall comply with the provisions of Sections-62-672 62-622 and 62 675 62-625. In addition to the lighting design requirements of

paragraph (c)(3) of this Section, lighting fixtures may be mounted on existing #buildings or other structures#.

(ii) #Supplemental public access area#

The requirements for a #supplemental public access area# shall be waived.

(2) Parcels 3 and 4

(i) #Shore public walkway#

The requirements for Prototype I described in paragraph (b)(1) of this Section shall apply.

(ii) #Upland connection#

An #upland connection# shall be provided between Commercial Street and the #shore public walkway# within a flexible location along the #lot line# between Parcels 3 and 4. Whichever parcel is developed first shall provide an #upland connection# along the #lot line# between the two parcels. The width of the #upland connection# may be utilized by the developer of the remaining parcel in the computation necessary to comply with the requirements of a #visual corridor# along the #lot line# between the two parcels, according to the provisions of paragraph (f)(e)(1) of this Section. If both parcels are developed concurrently, then the requirements may be divided equally along the #lot line# between the parcels.

If, however, Parcel 4 is improved #predominantly# for public access area prior to or concurrent with #development# of Parcel 3, the #upland connection# requirement shall be waived. However, a publicly <u>traversable</u> way shall be provided within the flexible location zone indicated on Map BK-1b in paragraph (f) of this Section. The eastern boundary of such flexible location zone shall be the shared #lot line# of Parcel 2 and its western boundary shall be 115 feet from such #lot line#.

In addition, such publicly traversable way shall have a minimum width of 15 feet, and shall comply with the provisions of Section 62-452 (Design requirements for upland connections), as applicable for Type 2 #upland connections#. There shall be no more than two changes in direction over its entire length and no single turn shall be less than 90 degrees relative to the line of travel. Any change in direction with an angle of less than 135 degrees shall be posted with an entry sign pursuant to paragraph (b), Section 62-624, and shall also be accompanied by an arrow indicating the direction of travel toward the #shore public walkway#. At least 50 percent of the area of any walls bounding such publicly traversable way shall be glazed. In addition, 24 <u>linear feet of seating shall be</u> provided within such publicly traversable way and within 50 feet of its boundary with the #shore public walkway# and the public #street# it connects to.

(3) Parcel 5a

(i) #Shore public walkway#

The requirements for Prototype I described in paragraph (b)(1) of this Section shall apply.

(ii) #Upland connection#

An #upland connection# shall be provided between Commercial Street and the #shore public walkway# within the flexible location zone indicated on Map BK-1b in paragraph (g)(f) of this Section.

The eastern boundary of such flexible location zone shall be 110 feet from the shared #lot

line# of Parcel 4 and its western boundary shall be 200 feet from the shared #lot lines# of Parcels 5b and 6.

(iii) #Supplemental public access

The #supplemental public access area# shall abut the #shore public walkway# continuously along its longest side, and shall also abut the required #upland connection# where it meets the #shore public walkway#. The #upland connection#, however, may cut across the #supplemental public access area# provided that no resulting #supplemental public access area# area-shall be less than 5,000 square feet. All #supplemental public acco na# shall have a minimum width to depth ratio of 1.0 to 1.0 and a maximum width to depth ratio of 2.0 to 1.0. In no event shall the #supplemental public access area# be deeper than 100 feet. The requirements for a waterfront plaza described in paragraph (b)(3) of this Section shall apply.

Alternatively, a portion of the required #supplemental public access area# that is a minimum of 5,000 square feet may abut the #shore public walkway# continuously along the longest side provided that it also abuts a publicly accessible private drive connecting the #shore public walkway# to Commercial Street. Such publicly accessible private drive shall be improved to the standards of an #upland connection# as required by Section 62-641-62-45, but shall not be counted towards satisfying the required amount of <u>#waterfront</u> public access area# on the site. The park described in paragraph (b)(4) of this Section shall apply.

(4) Parcel 5b

(i) #Shore public walkway#

The requirements for Prototype I described in paragraph (b)(1) of this Section shall apply.

(<u>54</u>) Parcel 5c

(i) #Shore public walkway#

The requirements for Prototype I described in paragraph (b)(1) of this Section shall apply.

(ii) #Upland connection#

Two #upland connections# shall be provided between West Street and the #shore public walkway#, *me* each *one* located within the prolongation of the #street lines# of Eagle Street and Green Street, respectively.

(iii) #Supplemental public access

Two #supplemental public access areas# shall be provided on Parcel 5c. A #supplemental public access area# shall be bounded by the southern boundary of the required Green Street #upland connection#, the #shore public walkway#, the southern boundary of Parcel 5c and the northern prolongation of the eastern boundary of the #shore public walkway# required in Parcel 7. The requirements for a waterfront plaza described in paragraph (b)(3) of this Section shall apply.

The remaining required #supplemental public access area# shall be provided either on the #pier# or distributed evenly as a widening of the the-#shore public walkway# located between the Eagle Street and Green Street #upland connections#. If any #supplemental public access area# is located on the #pier#, one shade tree shall be required for each 1,000 square feet of #supplemental public access area#, but in no event shall more than four shade trees be

required. A shading element may be substituted for the required shade trees at a rate of 450 sq. ft. of shade element per tree

(iviii) #Pier# public access

Public access shall be provided on the Green Street #pier# pursuant to the requirements of Section 62-412 62-431 and of paragraph (a)(1) of this Section.

 $(\mathbf{65})$ Parcel 7

(i) #Shore public walkway#

The requirements for Prototype I described in paragraph (b)(1) of this Section shall apply, except that any When a portion of the required #shore public walkway#, where the distance between the shoreline and the #zoning lot line# boundaries of Parcel 7 is less than 17 feet, such portion shall be improved entirely as elear_circulation path.

(ii) #Supplemental public access area#

The requirement for a #supplemental public access area# on Parcel 7 is waived.

(<u>76</u>) Parcels 9, 10 and 11

(i) #Shore public walkway#

The requirements for Prototype II described in paragraph (b)(2) of this Section shall apply.

(ii) #Supplemental public access

For each parcel, the #supplemental public access area# requirements shall be provided to widen the pedestrian circulation zone of the #shore public walkway#, evenly distributed along the entire length of such #shore public walkway#.

(8<u>7</u>) Parcel 13

(i) #Shore public walkway#

The requirements for Prototype I described in paragraph (b)(1) of this Section shall apply.

(ii) #Upland connection#

An #upland connection# shall be provided between West Street and the #shore public walkway# located within the prolongation of the #street lines# of Milton Street.

(iii) #Supplemental public access area#

A #supplemental public access area# shall be bounded by the southern #street line# of Greenpoint Avenue, the #shore public walkway# and the northern boundary of the required Milton Street #upland connection#. The requirements for a waterfront park described in paragraph (b)(4) of this Section shall apply.

(<u>98</u>) Parcel 14

(i) #Shore public walkway#

The area between the prolongation of the northern #street line# of Calyer Street and the prolongation of the northern boundary of the required Calyer Street #upland connection# shall be improved pursuant to the requirements of Prototype II described in paragraph (b)(2) of this Section. The remaining required #shore public walkway# shall be improved pursuant to the requirements of Prototype I as described in paragraph (b)(1) of this Section.

(ii) #Upland connection#

An #upland connection# shall be provided between West Street and the #shore public walkway#. The southern boundary of such #upland connection# shall be defined by a line between the intersection of the prolongation of the southern #street line# of Calyer Street and the western #street line# of West Street, and a point on the easterly boundary of the #shore public walkway# 30 feet north of the northern #street line# of Quay Street.

577

(iii) #Supplemental public access area#

Two #supplemental public access areas# shall be provided. A #supplemental public access area# with a minimum of 9,000 square feet shall be provided between the prolongation of the northern #street line# of Calyer Street and the prolongation of the northern boundary of the required Calyer Street #upland connection# to widen the pedestrian circulation zone of the #shore public walkway#.

The remaining requirements for #supplemental public access area# shall be located in the area bounded by the southern boundary of the required Calyer Street #upland connection#, the #shore public walkway# and the southern boundary line of the parcel. The requirements for a waterfront park described in paragraph (b)(4) of this Section shall apply.

(109) Parcel 15

An #upland connection# shall be provided within the prolongation of the #street lines# of West Street, connecting Quay Street to Parcel 20.

(1110) Parcels 19, 20, 21 and 22

Parcels 19, 20, 21 and 22 shall be designated as public parks as of May 11, 2005.

(12) Parcel 24

#Shore public walkway#

The requirements for prototype I described in paragraph (b)(1) of this Section shall apply.

(13<u>11</u>) Parcel 25

(i) #Shore public walkway#

The requirements for Prototype I described in paragraph (b)(1) of this Section shall apply.

(ii) #Upland connection#

An #upland connection# shall be provided between West Street and the #shore public walkway# located within the prolongation of the #street lines# of North 6th Street.

(iii) #Supplemental public access area#

Two #supplemental public access areas# shall be provided.

One #supplemental public access area# shall be provided along the prolongation of the southern #street line# of North 7th Street and the #shore public walkway#. Such public access area shall be a minimum of 3,000 square feet in area and shall have a minimum depth of 90 feet measured from the #shore public walkway#. The entire #supplemental public area#. excluding the required buffer, shall be developed as clear circula path. A screening buffer shall be provided along the boundaries of the public access area and any private portion of the #zoning lot#. No other planting shall be required.

A minimum of one linear foot of seating shall be required for every 40.65 square feet of #supplemental public access area#. pedestrian circulation zone and shall be located in the required buffer zone. Four trees shall be required, at least two of which are shade trees. Small or ornamental trees located within the buffer zone shall not be counted toward the minimum requirements.

The remaining required #supplemental public access area# shall be located either on the #pier# or abut the #shore public walkway# continuously along its longest side, and shall also abut the required #upland connection# where it meets the #shore public walkway#. At least 70 percent of the required #supplemental public access# shall have a width to depth ratio of 2:1. The requirements for a waterfront plaza described in paragraph (b)(3) of this Section shall apply. If any #supplemental public access area# is located on the #pier#, one shade tree shall be required for each 1,000 square feet of #supplemental public access area#, but in no event shall more than four shade trees be required. A shading element may be substituted for the required shade trees at a rate of 450 sq. ft. of shade element per tree.

(iviii) #Pier# public access

Public access shall be provided on a #pier# located at the western terminus of North 6th Street pursuant to the requirements of Section 62 412 62-43 and of paragraph (a)(1) of this Section.

(1412) Parcel 26

(i) #Shore public walkway#

The requirements of Section 62-411 62-42 (Requirements for shore public walkways) shall apply, except that the minimum required width of the #shore public walkway# shall be reduced to 34 feet between North 5th Street and the northern boundary of the required #upland connection# at the prolongation of North 4th Street. The quantity of public access eliminated from the #shore public walkway# as a result of this width reduction shall be located in the triangle formed between the #shore public walkway#, the southern #street line# of the North 4th Street #upland connection# and the bulkhead line. The entirety of the #shore public walkway# shall be improved pursuant to requirements for Prototype I eribed in paragraph (b)(1) of

(ii) #Upland connections#

An #upland connection# shall be provided between Kent Avenue and the #shore public walkway# located within the prolongation of the #street lines# of North 4th Street. However, if the #upland connection# is provided within a private drive pursuant to Section 62-62-62-45, then a portion of the southern public access area beyond 15 feet from Kent Avenue may be located up to 15 feet outside the prolongation of the #street lines# of North 4th Street provided that this $\frac{\text{pedestrian}}{\text{pedestrian}}$ rculation zone <u>public access</u> area is not located entirely outside the prolongation of the #street lines# of North 4th Street at any point within 80 feet of Kent Avenue.

(1513) Parcel 27

(i) #Shore public walkway#

The requirements for Prototype I described in paragraph (b)(1) of this Section shall apply to all new #development#.

In the event of any #enlargement#, #extension# or change of #use# within existing #buildings or other structures#, a #shore public walkway# shall occupy the entire area between the seaward edge and the existing #building or other structure#, but need not be wider than 40 feet.

Notwithstanding the

requirements of paragraph (c) of Section 62-62 62-61 (General Requirements for applying to Waterfront Public Access Areas), the #shore public walkway# may be located within the #building or other structure#, and the obstructions permitted by Section 62-626 62-612, paragraph (a), shall include any supporting structural elements of the #building or other structure# and its related appurtenances. Additionally, the #shore public walkway# shall have a minimum clear path of 12 feet. No seating, planting or buffer zone shall be required. If seating and planting are provided, they shall comply with the provisions of Sections 62 672 62-622 and 62-675-62-625. In addition to the lighting design requirements of paragraph (c)(3) of this Section, lighting fixtures may be mounted on existing #buildings or other structures#.

(ii) #Supplemental public access area#

The requirements for #supplemental public access# shall be waived.

 $(\underline{\mathbf{fe}})$ Special visual corridor provisions by parcel

The designated locations for #visual corridors# pursuant to this Plan are shown on Map BK-1c in paragraph $\frac{g}{f}$ of this Section and shall be as follows:

(1) Parcels 3 and 4

A #visual corridor# shall be provided through Parcels 3 and 4 to the pierhead line within a flexible area along the #lot line# between them.

Whichever parcel develops second shall complete the required clearance to comply with the #visual corridor# requirements along the #upland connection# already provided in accordance with the requirements of paragraph (e)(d)(2)(i) of this Section. If both parcels are developed concurrently, then the requirements can be divided equally along the #lot line# between the parcels.

If, however, Parcel 4 is improved #predominantly# for public access area prior to or concurrent with #development# of Parcel 3, and a #visual corridor# is provided in Parcel 4, then the requirements for #visual corridor# on Parcel 3 shall be waived.

(2) Parcel 5a

A #visual corridor# shall be provided through Parcel 5a to the pierhead line within the flexible location zone indicated on Map BK-1c in paragraph (g)(f) of this Section. The eastern boundary of such flexible area shall be 110 feet from the shared #lot line# of Parcel 4 and its western boundary shall be 200 feet from the shared #lot line# of Parcels 5b and 6. Parcel 5b

Two #visual corridors# shall be provided through Parcel 5b to the pierhead line as the prolongation of the #street lines# of West Street and Dupont Street, respectively.

(4) Parcel 5c

(3)

- (i) Three #visual corridors# shall be provided through Parcel 5c to the pierhead line as the prolongation of the #street lines# of West Street, Eagle Street and Green Street.
- (ii) The permitted obstructions on #piers#, in Section 62-65 62-431, paragraph (b), shall be permitted obstructions along the #visual corridor# along Green Street.

(5) Parcel 13

Two #visual corridors# shall be provided through Parcel 13 to the pierhead line as the prolongation of the #street lines# of Milton Street and Oak Street, respectively.

(6) Parcel 14

A #visual corridor# shall be provided through Parcel 14 as the prolongation of the #street lines# of Oak Street. (7) Parcel 15

A #visual corridor# shall be provided though Parcel 15 as the prolongation of the #street lines# of West Street.

(8) Parcel 25

A #visual corridor# shall be provided through Parcel 25 as the prolongation of the #street lines# of North 6th Street.

 $\begin{array}{ccc} (\underline{g\underline{f}}) & & & Greenpoint-Williamsburg \ Waterfront \ Access \ Plan \\ & & & Maps \end{array}$

* * * 62-84

Borough of Manhattan

62-85 Borough of Queens

The following Waterfront Access Plans are hereby established within the Borough of Queens. All applicable provisions of Article VI, Chapter 2, remain in effect within the areas delineated by such plans, except as expressly set forth otherwise in the plans:

Q-1: Northern Hunters Point, as set forth in Section 62-851

Q-2: Downtown Flushing, as set forth in Section 62-852.

62-851 Waterfront Access Plan Q-1: Northern Hunters Point

Maps Q-1a through Q-1c in paragraph (f) of this Section show the boundaries of the area comprising the Northern Hunters Point Waterfront Access Plan and the location of certain features mandated or permitted by the Plan. The plan area has been divided into parcels consisting of tax blocks and lots and other lands as established on October 14, 1997, as follows:

* * *

 $(a) \hspace{1cm} \textbf{Special \#waterfront yard\# requirements} \\$

The #yard# regulations of Section 62-33 (Special Yard Regulations on Waterfront Blocks) shall be applicable. In addition, for #developments# not required to provide a #waterfront yard# pursuant to Section 62-33, #yards# meeting the dimensional requirements of Section 62-33 shall be provided in connection with any #development#, in accordance with the provisions of paragraph (f) of Section 62-812 (Elements of a Waterfront Access Plan).

(b) Area wide modifications

The following provisions shall apply to #developments# required to provide #waterfront public access area#, pursuant to Section 62-40 (REQUIREMENTS FOR WATERFRONT PUBLIC ACCESS AREAS AND VISUAL CORRIDORS):

- (1) Paragraph (a) of Section 62 415 62-46 (Requirements for supplemental public access areas) shall be inapplicable except where specifically stated otherwise in this Plan.
- (2)Paragraph (b) of Section-62 415 62-48 (Special regulations for water-dependent uses and other developments) shall be inapplicable. In lieu thereof, for #developments# listed in 62 40 62-41, paragraph (a) (b), required #waterfront public access area# shall be provided in accordance with Sections 62 411 62-42 (Requirements for shore public walkways), 62-412 62-43 (Requirements for public access on piers), 62-413 62-44 (Public access requirements for floating structures) and <u>62 414 62-45</u> (Requirements for upland connections), as modified by this Plan.

However, for #developments# that include WD #uses# and would otherwise be permitted to provide public access pursuant to paragraph (b) of Section 62-415 62-48, the location of the public access areas specified in this Plan may be moved upland from the #shoreline# for the minimum distance required to accommodate the upland water-dependent functions of such #developments#, provided the relocation allows for a continuous public walkway connecting to #shore public walkways# on all-adjoining #zoning lots#.

(c) Special public access and #visual corridor# provisions applying on Anable Basin

The following provisions shall apply to certain #developments# on Parcels 8, 9, 10, 11 and 12:

(1) In the event that a #building or other structure#, existing at the time that a #waterfront public access area# is required, is located so that the minimum dimensional provisions of Sections 62 411 62-42 and 62 412 62-43 cannot be met without requiring the partial or complete demolition of such #building or other structure#, the required width of such &

#waterfront public access area# shall be reduced to the width between the seaward edge of the #waterfront yard# or #lot line# and the existing #building or other structure#. However, the minimum width of a #shore public walkway# shall be six feet and that of an #upland connection# shall be twelve feet. In no case shall a #shore public walkway# have a width less than ten feet for a continuous distance of more than 300 feet.

- (2) In the event that a #building or other structure#, existing at the time a #waterfront public access area# is required, is located so that the minimum dimensional standards for public access pursuant to paragraph (c)(1) of this Section cannot be met without requiring the partial or complete demolition of such #building or other structure#, all #waterfront public access area# requirements for such #development# shall be waived.
- In addition to the Public Access Area (3)Design Prototypes permitted pursuant to Notwithstanding the design requirements $\underline{of}\,Section\;\underline{62\text{-}61}\;\underline{62\text{-}421}\,(Design$ requirements for shore public walkways and Methodology), a #shore public walkway# required in conjunction with a #development# involving existing #buildings or other structures#, or required on any #zoning lot# having a #shoreline# length of less than 150 feet, may be improved pursuant to Section 62-422 (Modifications for certain developments in lower density districts)62 633 (Shore public w Prototype III: Low-intensity walkway).
- (4) Within any portion of a #shore public walkway# having a width of less than ten feet, the minimum width of the circulation path shall be six feet and all planting requirements shall be waived.
- (d) Special public access provisions by parcel

The provisions of Section 62-41 (Requirements for Applicability of waterfront public access area requirements) and Section 62-60 (GENERAL DESIGN STANDARDS AND MAINTENANCE OBLIGATIONS FOR THE-WATERFRONT PUBLIC ACCESS AREAS) are modified at the following designated locations which are shown on Map Q-1b in paragraph (f) of this Section:

(1) Parcel 1

No #upland connection# shall be required within Parcel 1-and all provisions relating to #upland connections# shall be inapplicable; however, a direct connection shall be provided between the #shore public walkway# and Queensbridge Park.

(3) Parcel 3

No #upland connection# shall be required within Parcel 3-and all provisions relating to #upland connections# shall be inapplicable; however, a direct connection shall be provided between the #shore public walkway# and the public access area provided on Parcel 4.

(4) Parcel 4

(i) A continuous public access area shall be provided across the westerly termination of 43rd Avenue adjoining the East River and connecting without interruption to the #shore public walkways# on Parcels 3 and 5. Such public access area shall have a minimum width of 40 feet and be improved consistent with the design standards set forth in Section 62 632 62-421, paragraphs (a) and (c)(1), for a #shore public walkway# moderate intensity walkway. Landscaped s-A screening buffer shall be provided along any open or enclosed storage areas, maintenance vehicle parking or similar uses adjoining the <u>#waterfront</u> public access area<u>#</u>. Fencing may be provided to assure physical control of nonpublicly accessible upland areas.

(5) Parcel 5

(i) #Shore public walkway#

In addition to the Public Access Area Design Prototypes permitted pursuant to Section 62-61 (Design Options and Methodology), a #shore public walkway# required in conjunction with a #development# that involves only an #enlargement#, #extension# or change of #use#, may be improved pursuant to Section 62 634 (Shore public walkway C. Prototype IV: Open recreation walkway).

(ii) #Upland connection#

A single #upland connection# shall be provided through Parcel 5 between Vernon Boulevard and the #shore public walkway#. The #upland connection# shall be located within either:

- (a) the flexible location zone indicated on Map Q-1b in paragraph (f) of this Section, having as its southerly boundary a line 500 feet south of 43rd Avenue and as its northerly boundary a line 200 feet north of such southerly boundary; or
- (b) a raised pedestrian sidewalk immediately adjoining a #building# provided both the sidewalk and #building# were existing on October 14, 1997.

The requirements of Sections 62-414 62-451 (Minimum dimensions for upland <u>connections</u>) (Requirements upland connections), paragraph (b), 62 622 (Upland connections) and 62-641 62-452 (Design requirements for upland connections) shall be inapplicable; however, any vehicular way $\underline{\text{traversing the}}$ pedestrian sidewalk shall be at the same level as such raised pedestrian sidewalk. interrupting the raised sidewalk shall be marked as a by paint striping or other visually

A direct connection shall be provided between the #shore public walkway# and the public access areas on Parcels 4 and 6.

(iii) #Supplemental public access

Notwithstanding paragraph (b)(1) of this Section and the locational requirements of Section 62-63 (Specific Design Requirements for Public Ac Area Prototypes), a #supplemental public access area# shall be provided pursuant to Section 62- 62-46, paragraph (a), that, and shall be located within the flexible location zone described in paragraph (d)(5)(ii) of this Section, and-immediately adjacent to the intersection of the #shore public walkway# and any #upland connection#, if the #upland connection# is located therein. The #supplemental public access area# shall be improved as a single #supplemental public ac area#; however, residual public ss area, not exceeding the quantity permitted by Section 62 61, may also be provided.

(6) Parcel 6

Sections 62-40 and 62-60 shall be inapplicable if public access is provided pursuant to restrictive declaration, number D-138, executed by the RAK Tennis Corporation on July 29, 1991, and as such may be modified pursuant to the terms of the declaration and in accordance with Section 62-12 (Applicability to Developments within the

Waterfront Area). If public access is not provided pursuant to the declaration, as such may be modified, then #waterfront public access area# shall be provided in accordance with Sections 62-40, as modified by paragraph (b) of this Section and 62-60.

(7) Parcel 7

(i) #Shore public walkway#

The #shore public walkway# shall be located within the flexible location zone shown on Map Q-1b in paragraph (f) of this Section, having as its westerly boundary the seaward edge of the #waterfront yard# and as its easterly boundary a line perpendicular to the northerly #street line# of 44th Drive, 600 feet westerly of Vernon Boulevard. The area between the seaward edge of the #waterfront yard# and the #shore public walkway# shall be subject to the provisions of Section 62-332 (Rear yards and waterfront yards).

For #developments# on a #zoning lot# having a #building or other structure#, existing on October 14, 1997, and which #developments# would retain the existing #building or other structure#, any portion of which is located within the #waterfront yard#, the #shore public walkway# may be improved pursuant to_Section 62-633-62-422 (Modifications for certain #developments# in lower density districts) (Shore public walkway Prototype III: Lo intensity walkway). In addition, any portion of the #shore public walkway# located on a #platform# existing on October 14, 1997, shall be exempt from the planting requirements of such Section 62-63 (Specific Design Requirements for Public Design Prototypes) except that trees shall be required; however, such trees may be located off the #platform# anywhere within or immediately adjoining the #shore public walkway#.

(ii) #Upland connection#

No #upland connection# shall be required within Parcel 7-and all provisions relating to #upland connections# shall be inapplicable; however, a direct connection shall be provided between the #shore public walkway# and 44th Drive.

(8) Parcel 8

An #upland connection# shall be provided through Parcel 8 and shall be located within the flexible location zone shown on Map Q-1b in paragraph (f) of this Section, having as its westerly boundary the westerly #street line# of 5th Street and as its easterly boundary a line 250 feet east of such #street line#. In the event that a #building or other structure#, existing at the time an #upland connection# is required, is located within the southerly prolongation of 5th Street, the #upland connection# may be located anywhere within the <u>flexible location</u> zone; otherwise, the #upland connection# shall be located within the southerly prolongation of 5th Street. In addition direct connection shall be provided between the #shore public walkway# and 44th Drive at the northwesterly termination of the #shore public walkway#.

(9) Parcels 9, 10 and 11

(i) #Shore public walkway#

Except as provided in paragraph (c) of this Section, a #shore public walkway# shall be required across each parcel; however, on any #zoning lot# existing on October 14, 1997, having a #shoreline# length of less than 150 feet, the width of the #shore public walkway# may be reduced to 16 feet, consisting of a ten foot wide pedestrian-circulation path zone and six foot wide screening buffer-zone. In addition, the width may be further reduced as permitted pursuant to

paragraph (c)(1) of this Section.

(ii) #Upland connection# Except as provided in paragraph (c) of this Section and on any #zoning lot# with a #shoreline# length less than 100 feet, an #upland connection# shall be provided between Vernon Boulevard and the #shore public walkway# within the flexible location zone shown on Map Q-1b in paragraph (f) of this Section, having as its northerly boundary the westerly prolongation of the southerly #street line# of 45th Avenue and as its southerly boundary the westerly prolongation of the southerly #street line# of 45th Road. In the event that Parcels 10 and 11 are #developed# as a single #zoning lot# and the #upland connection# has not been provided prior to such #development# of Parcels 10 and 11, the #upland connection# shall be located within the westerly prolongation of 45th Road. Notwithstanding the requirements of Section-62-4 62-45 (Requirements for upland connections), on any #zoning lot# having a #shoreline# length of less than 150 feet, the required width of an #upland connection# may be reduced to 16 feet consisting of a ten foot wide pedestrian-circulation path and the remaining of the area shall be planted. zone and two ot wide buffer zones. In addition, the width may be further reduced, as permitted pursuant to paragraph (c)(1) of this Section.

(10) Parcel 12

No #upland connection# shall be required within Parcel 12-and all provisions relating to #upland connections# shall be inapplicable; however, a direct connection shall be provided between the #shore public walkway# and 5th Street.

 $\begin{tabular}{ll} \begin{tabular}{ll} \beg$

The designated locations for #visual corridors# pursuant to this Plan shall be as follows and are shown on Map Q-1c in paragraph (f) of this Section:

(5) Parcel 6

Sections 62-42-62-49 (Requirements for Visual Corridors) and 62-642-62-493 (Permitted obstructions in visual corridors)(Design requirements for corridors) shall be inapplicable if a visual corridor is provided pursuant to restrictive declaration, number D-138, executed by the RAK Tennis Corporation on July 29, 1991, and as may subsequently be modified pursuant to the terms of the declaration and in accordance with Section 62-12 (Applicability to Developments within the Waterfront Area). If the visual corridor is not provided pursuant to the declaration, as such may be modified, then a #visual corridor# shall be provided in accordance with Sections 62 40 and 62 60 62-49.

(8) Parcels 9, 10 and 11

A #visual corridor#, if required pursuant to Section 62 40 62-49, shall be located through Parcel 9, 10 or 11 from Vernon Boulevard using the locational criteria for, and coincident with, the #upland connection# required pursuant to paragraph (d)(9)(ii) of this Section.

 $\begin{array}{cc} \text{(f)} & & \text{Northern Hunters Point Waterfront Access Plan} \\ & & \text{Maps} \end{array}$

62-852 Waterfront Access Plan Q-2; Downtown Flushing

Maps Q-2a through Q-2c in paragraph (e) of this Section show the boundaries of the area comprising the Downtown Flushing Waterfront Access Plan and the location of certain features mandated or permitted by the Plan. The plan area has been divided into parcels consisting of tax blocks and lots and other lands as established on September 17, 1998, as follows:

(a) Area wide modifications

*

The following provisions shall apply to all #developments# required to provide public access, pursuant to Section 62-40:

(1) Paragraph (a) of Section 62-415 62-46

(Requirements for supplemental public access areas) shall be inapplicable.

(2) Paragraph (b) of Section 62-415 62-48
(Special regulations for water-dependant uses and other developments) shall be inapplicable. In lieu thereof, required #waterfront public access area# shall be provided by means of a #shore public walkway#, #upland connection# and other public access areas in accordance with this Plan.

However, for WD #use developments# which would otherwise be permitted to provide public access pursuant to Section 62-48 62-415, paragraph (b), the location of the #waterfront public access areas# specified in this Plan may be moved upland of the #shoreline# for the minimum distance required to accommodate the upland water-dependent functions of such #developments# and still result in a continuous public walkway connecting #shore public walkways# on all adjoining #zoning lots#.

(b) Special public access provisions by parcel

The provisions requirements for #waterfront public access areas# of Sections 62-42 through 62-46, inclusive, 62-41 (Requirements for Waterfront Public Access) and Section 62-60 (GENERAL DESIGN STANDARDS AND MAINTENANCE OBLIGATIONS FOR THE-WATERFRONT PUBLIC ACCESS AREAS) are modified at the following designated locations which are shown on Map Q-2b in paragraphs (e) of this Section:

(1) Parcel 1

(i) #Shore public walkway#

The requirements of Section 62-411-62-42(Requirements for shore public walkways) are modified to reduce the minimum required width of the #shore public walkway# to 20 feet. In addition, no #shore public walkway# shall be required north of the prolongation of the northerly #street line# of 36th Road. The quantity of public access area eliminated from the #shore public walkway# as a result of this width and length reduction shall be provided at the northerly termination of the #shore public walkway# and shall be improved pursuant to the design standards for #supplemental public access areas# or Section 62-46.a waterview park, as set fortl Section 62-636 (Supplemental public access area - Prototype II: Waterview park). If Parcel 1 is #developed# in conjunction with one or more adjoining parcels, or portions thereof, the area on Parcel 1 required to be improved pursuant to the design standards for a waterview park #supplemental public access area# may be provided on Parcel 2.

(2) Parcel 2

(i) #Shore public walkway#

The requirements of Section 62-42 are modified reduce the minimum required width of the #shore public walkway# to 20 feet. The quantity of public access area eliminated from the #shore public walkway# as a result of this width reduction shall be provided adjoining the intersection of the required #upland connection# and the #shore public walkway# and shall be improved pursuant to the design standards for ${\color{black} \alpha}$ waterview park #supplemental public access area#, as set forth in Section 62-46 62-636.

(3) Parcel 3:

(i) #Shore public walkway#

The requirements of Section 62 411 62-42 are modified to reduce the minimum required width of the #shore public walkway# to 20 feet. The quantity of public access area eliminated from the #shore

public walkway# as a result of this width reduction shall be provided adjoining the intersection of the required #upland connection# and the #shore public walkway# and shall be improved pursuant to the design standards for $\frac{a}{a}$ waterview park #supplemental public access area#, as set forth in Section 62-636 62-46. If Parcel 3 is #developed# in conjunction with Parcel 4, or a portion thereof, the area of Parcel 3 required to be improved pursuant to the design standards for $\frac{a}{a}$ Waterview park #supplemental public access area# may be provided on Parcel 4.

(ii) #Upland connection#

An #upland connection# shall be located between 39th Avenue and the #shore public walkway# within the flexible location zone indicated on the Map Q-2b in paragraph (e) of this Section, having as its southerly boundary the prolongation of the southerly #street line# of 39th Avenue and as its northerly boundary a line drawn parallel and 75 feet north of such southern boundary.

In the event #buildings or other structures# existing within Parcel 3 on September 17, 1998, obstruct any portion of the flexible location zone at the time any #development# commences the minimum requirements of Sections 62-622 62-451 (Minimum dimensions of upland connections) (Upland etions) and <u>the design</u> requirements for #upland connections# of Section 62-452 62 641 (Design requirements upland connections) shall be modified, as follows:

- (a) the required #upland connection# if located within a private drive shall, for a distance not to exceed 200 feet measured westerly of the #street line# of Janet Place, consist of a single pedestrian circulation path zone having a minimum clear width of six feet improved entirely as a circulation path without planting or seating required; or
- (b) if the required
 #upland connection#
 is not within a private
 drive, its minimum
 width shall be reduced
 along its entire length
 to 25 feet, consisting
 of a 16 foot wide
 pedestrian circulation
 zone and two buffer
 zones which are 4 feet,
 6 inches wide.

If Parcel 3 is #developed# in conjunction with any portion of Parcel 4 and there are no existing #buildings or other structures# blocking 50 percent or more of the width of the prolongation of 39th Avenue at the time any #development# commences, the modifications of the foregoing paragraph shall not apply and the #upland connection# shall be located within the prolongation of 39th Avenue.

(4) Parcel 4

(i) #Shore public walkway#

The requirements of Section 62-411 62-42 are modified to reduce the minimum required width of the #shore public walkway# to 20 feet. However, within the portion of the parcel between the northerly #street line# of Roosevelt Avenue and a point 50 feet northerly as measured along the #shoreline#, the minimum width shall be 40 feet, consisting of a pedestrian circulation zone and buffer zone as provided in Section 62-621

(Shore public walkways

Throughout the southernmost 30 foot length of this widened portion of the #shore public walkway#, the seaward edge of the circulation path shall be located a minimum of 15 feet from the #shoreline#.

The quantity of public access area eliminated from the #shore public walkway# as a result of its width reduction shall be provided adjoining the #shore public walkway# and the boundary between Parcels 3 and 4. Such area shall be improved pursuant to the design standards for a waterview park #supplemental public access area#, as set forth in Section 62 636 62-46.

(ii) #Upland connection#

No #upland connection# shall be required within Parcel 4 and all provisions relating to #upland connections# shall be inapplicable; however, a direct connection shall be provided between the required #shore public walkway# and the public access area on Parcel 5. In the event that any portion of Parcel 4 is #developed# with Parcel 3, an #upland connection# shall be provided, pursuant to paragraph (b)(3)(ii) of this Section.

(5) Parcel 5

(iii) If other improvements compatible with the waterfront public access area are provided, including, but not limited to, a waterview sitting area, they

Parcel 4.

Section 62-60 shall be inapplicable; its provisions are recommended as a guide to the design of the required public access areas.

should adjoin the boundary of

(6) Parcel 6

(i) #Shore public walkway#

The requirements of Section 62-621 62-42 are modified to require a minimum distance of 15 feet between the seaward edge of the pedestrian circulation path and the #shoreline#.

(ii) #Upland connection#

An #upland connection# shall be provided within the flexible location zone indicated on Map Q-2b in paragraph (e) of this Section, having boundaries coincident with those of Parcel 6. The #upland connection# shall be located, either:

- (a) along the southerly boundary of Parcel 6 between the termination of 40th Road and the #shore public walkway#; or
- (b) between College Point
 Boulevard and the
 #shore public
 walkway# connecting
 to the latter at a
 location within 150
 feet of the parcel's
 southerly boundary,
 as measured along the
 upland edge of the
 #shore public
 walkway#.

Notwithstanding the requirements of paragraph (c) of Section 62 62-62-61 (General Requirements for applying to Waterfront Public Access Areas), the #upland connection# may be located, wholly or in part, within a #building or other structure#. Any covered portion of the #upland connection# shall comply with the requirements of paragraph (d)(7) of this Section.

(7) Parcel 7

(i) #Shore public walkway#

Notwithstanding the requirements of Section 62-62 62-61, paragraph (c), the #shore public walkway# may be covered by the elevated roadway of the Van Wyck Expressway and the obstructions permitted by Section 62-626 62-612, paragraph (a), shall include any supporting structural elements of the elevated roadway and its related appurtenances. Additionally, the locational requirements of Section 62-63 (Specific Design Requirements for Public Access Prototypes) for pedestrian circulation and buffer zones shall be modified as necessary to accommodate the required clear pedestrian path. The #shore public walkway# shall be connected directly to

(c) Special visual corridor provisions by parcel

The designated locations for #visual corridors# pursuant to this Plan shall be as follows and are shown on Map Q-2c in paragraph (e) of this Section:

that on Parcel 6.

* * *

(3) Parcels 3 and 4

A #visual corridor# shall be provided through Parcels 3 or 4 to the pierhead line using the locational criteria for an #upland connection# in paragraph (b)(3)(ii) of this Section. Notwithstanding the requirements of Section 62-42 (Requirements for Visual Corridors), any #building or other structure# existing on September 17, 1998, shall be a permitted obstruction; however, no such #building or other structure#, or portion thereof, demolished after September 17, 1998, shall be rebuilt as a permitted obstruction and no new #building or other structure# shall be permitted except pursuant to Section 62-642 62-493 (Permitted obstructions in visual corridors) (De

(4)

Special design standards

(d)

Required public access areas shall comply with Sections 62-40 and 62-60, except as modified in this and the preceding paragraphs of this Section.

- (1) Any required #shore public walkway#
 may be improved pursuant Section 62-422
 (Modifications for certain #developments#
 in lower density districts).
 Notwithstanding the requirements of
 Section 62-61 (Design Options and
 Methodology), a required #shore public
 walkway# may be improved pursuant to
 Section 62-633 (Shore public walkway
 Prototype III: Low intensity walkway).
- (2) The minimum required width of a pedestrian circulation path within a #shore public walkway# shall be 10 feet and, notwithstanding Section 62 621 62-421, the path need not adjoin the #shoreline# at any location except as necessary to connect to an adjoining #shore public walkway#. The entire width of any #shore public walkway# having a width of 20 feet or less shall be improved as a pedestrian circulation zone. #Shore public walkway# having a width of 20 feet or less shall not be required to provide a screening buffer.
- (3) No public access area located on a #pier or #platform# existing on September 17, 1998 shall required any planting area in order to satisfy the requirements of Section 62-421

The locational requirements for planting of <u>#waterfront</u> public access areas<u>#</u>, provided pursuant to Section <u>62 63 62-421</u>, shall be modified for any required public access area which is located on a #pier# or #platform# existing on September 17, 1998, such that any required planting may be provided in an alternative location on the #zoning lot# adjoining the required <u>#waterfront public access area#</u>.

In lieu of the planting and tree
requirements of Section 62-63, the #shore
public walkway# on Parcel 6 shall be
planted with one small, screening or
evergreen tree, selected from Group 2, 3
or 6 of Appendix A (Waterfront Plant
List), for every 750 square feet of its area,
and the required pedestrian circulation
zone planting shall include plants from
Groups 3, 7 and 8 of Appendix A.

(54) In addition to the obstructions permitted by Section 62-626 62-612, paragraph (a),

the existing loading crane and adjoining tower on Parcel 4 shall be permitted within the #shore public walkway#, provided such structures are restored and a minimum elear-pedestrian circulation path of 10 feet is provided.

581

- (65) The area of a #shore public walkway# located under an elevated roadway may be subtracted from the total area of #shore public walkway# calculated for the purposes of complying with the seating and tree planting requirements of Section 62-63 62-421.
- (7<u>6</u>) Any portion of an #upland connection# located within a #building# pursuant to this Plan shall comply with the following design standards:
 - (i) the entire width of the #upland connection# shall be considered a pedestrian circulation zone and its circulation path shall have a minimum width of 16 12 feet which shall adjoin and connect directly to the building's main lobby via transparently-glazed openings with an aggregate width equal to or exceeding that of any other entrances to the lobby;
 - (ii) the minimum clear height shall be 16 feet except for permitted obstructions which, in addition to those permitted by Section 62-626 62-612, paragraph (a)(1), shall include structural elements such as beams and joists, provided a minimum clear height of 12 feet is maintained throughout;
 - (iii) WE #uses# permitted by the underlying district regulations shall continuously adjoin the perimeter of the #upland connection#, except that lobby space or exterior, open areas to which a view is provided shall also be permitted;
 - (iv) at least 50 percent of the area of any walls bounding an #upland connection# shall be glazed with a clear, untinted transparent material.

For the purposes of this requirement the area of the bounding walls shall be measured from the floor to a height of 16 feet. In no case shall any bounding wall have a continuous length without openings greater than 100 feet;

- there shall be no more than (v) three changes in direction over its entire length and no single turn shall be less than 90 degrees relative to the line of travel. Any change in direction with an angle of less than 135 degrees shall be posted with an entry plaque <u>sign</u> pursuant to Section 62 674 62-624, paragraph (b), excluding information required in paragraph (b)(4), and shall also be accompanied by an arrow indicating the direction of travel toward the #shore public walkway#;
- (vi) in addition to the general requirements of Section 62 674 62-624 (Signage), each principal entrance to an #upland connection# within a #building# shall be posted with an entry plaque sign.pursuant to Section 62 674, paragraph (b). However, the information required in paragraph (b)(4) of this Section shall be required at only one such entrance;
- (vii) access to the public shall be provided during business hours or from 8:00 a.m. to dusk seven days a week, whichever is greater; and
- (viii) the planting and lighting requirements of Section 62-60 shall not apply.
- (e) Downtown Flushing Waterfront Access Plan Maps

62-86 Borough of Staten Island

Multi-Borough Plans

* *

Waterfront Plant List $(delete\ entire\ Appendix\ A)$

Article X - Special Purpose Districts

Chapter 7

Special South Richmond Development District

107-09

Applicability of Article VI Chapter 2

The Chairperson of the City planning Commission may, by certification, modify or waive a required visual corridor with respect to #developments#, including minor modifications thereto, that contain #designated open space# and a portion of the #waterfront esplanade#, where such #development# is conditioned upon a restrictive declaration that includes a site plan for such #development#, including provisions for public access to such #designated open space# and #waterfront esplanade#, provided that at least one required visual corridor continues to be provided pursuant to the restrictive declaration.

Article XI - Special Purpose Districts

Chapter 2 **Special City Island District**

112-14

Special Requirements for Waterfront Access

Except in R1 and R2 Districts, for #residential developments# on #waterfront zoning lots# of 65,000 square feet or more, a publicly-accessible waterfront sitting area shall be provided. Such sitting area shall abut the #shoreline#, have a minimum area of 2,500 square feet, a minimum depth of 50 feet measured from the #shoreline# and contain at least 25 one linear feet of seating for every 100 sq. ft. of public access area. Building entrances may not front upon such sitting area.

Such sitting area shall be accessible by means of either a direct connection to a public sidewalk or a publicly traversable way through the #zoning lot# directly connecting the sitting area with a public sidewalk. Such publicly traversable way shall be comprised of a planting strip of at least four feet in width containing one tree of at least threeinch caliper for every 25 feet of length of such traversable way, and a paved sidewalk of at least six feet in width or, for #developments# with #private roads#, sidewalks provided in accordance with the requirements for #private roads# as set forth in Article II, Chapter 6.

Such public access areas shall comply with the provisions of Sections 62-14-62-634 (Requirements for Recordation), 62-624 (Maintenance and operation of waterfront public as areas) 62-632 (Performance and maintenance obligations), 62-671-62-621 (Guardrails, gates and other protective barriers), 62 672 62-622 (Seating) and 62 674 62-624

The Chairperson of the City Planning Commission shall certify to the Department of Buildings or Department of Business Services, as applicable, that a site plan has been submitted showing compliance with the provisions of this Section.

Article XI - Special Purpose Districts

Chapter 6

Special Stapleton Waterfront District

116-35

Screening and Tree Planting Requirements for Parking Facilities

The provisions of this Section shall apply to any new or #enlarged# open off-street parking facility with ten spaces or more, except where the provisions of Section 37-90 (PARKING LOTS), inclusive, apply.

(a) Screening

Such off-street parking facilities shall be screened, in accordance with the provisions of this Section, from all adjoining #zoning lots#, including such #zoning lots# situated across a #street#, and from any designated open space accessible to the public situated on the same #zoning lot#, including the #Esplanade#.

Such screening shall consist of a strip at least four feet wide, densely planted with evergreen shrubs at least four feet high at the time of planting and which are of a type which may be expected to form a year-round dense screen at least six feet high within three years.

#Accessory# parking spaces that front upon a #street# shall be screened by a strip at least four feet wide and densely planted with evergreen shrubs to be maintained at all times at a height not less than two and one-half feet and not more than

In addition, a wall or barrier or uniformly-painted fence of fire-resistant material at least four feet high but not more than eight feet above finished grade may be provided. Such wall, barrier, or fence must be 100 percent opaque up to a height of four feet above the finished grade of the parking facility and not more than 35 percent opaque above four

feet. No chain link fences shall be permitted. All permitted fences shall be located behind landscaped areas when viewed from the #street#. Such screening shall be maintained in good condition at all times, may be interrupted by normal entrances or exits, and shall have no #signs# hung or attached thereto other than those permitted in Sections 32-60, inclusive, or 62-674 <u>62-624</u>.

116-40

UPLAND CONNECTIONS AND VISUAL CORRIDORS

Upland Connections

In the locations shown on Map 5 (Upland Connections and Visual Corridors) in the Appendix to this Chapter, #upland connections# shall be provided. An #upland connection# traversing a #zoning lot# shall consist of a single pedest circulation-zone path bordered continuously along both sides by planting areas buffer zones.

(a) Required dimensions

The minimum width of the #upland connection# shall be 30 feet, within which the pedestrian circulation zone shall have a minimum width of 16 feet and each buffer zone shall have a minimum width of seven feet. When an #upland connection#, or a portion thereof, is located within a abuts a private driveway, no buffer zone is required.

(b) Buffer zone

The provisions of paragraph (b)(2)of Section 62-62 (Ceneral Requirements for Public Access Areas) shall apply.

The buffer zone is a landscaped area running along the boundary of the #upland connection# with the non-public portions of the #zoning lot#, and each buffer zone shall have a minimum width of seven feet. The buffer zone shall be improved entirely as planting area except:

at locations occupied by permitted obstructions; or

(2) at locations where there is ground floor #commercial use# frontage on the #upland connection#, in which case that portion of the buffer zone may be paved.

Permitted obstructions

The provisions of Section 62-626 62-612 (Permitted obstructions) shall apply to #upland connections#within the #Special Stapleton Waterfront District#. Certain permitted obstructions listed in paragraph $\frac{(a)(2)(iii)}{(b)(1)}$ of Section 62-626 62-612 are further subject to the tree and planting requirements of Section 62-675 62-625. WD (Water-dependent) uses referenced in paragraph (e) (e) of Section 62-626 62-612 shall be as listed in Section 62-211.

116-51

Design Requirements for Upland Connections and **Visual Corridors**

116-511

Design requirements for upland connections

- Circulation and access (a)
 - (1) Where an #upland connection# is located within a abuts a private driveway, a circulation path with a minimum clear width of six feet shall be provided along both sides of the driveway in each pedestrian circulation zone. The remaining area shall be planted pursuant to the provisions of paragraph (c) of this
 - All other #upland connections# through #zoning lots# shall have a circulation path with a minimum clear width of 16 feet.equal to the minimum required of the pedestrian circulation zone.

Seating

For #upland connections# 100 feet in length or greater, a minimum of 24 linear feet of seating shall be provided.

(c) Planting

Where a #upland connection# is located within abuts a private driveway, a single row of shade trees shall be planted adjoining a required circulation path in accordance with the standards of Section 62-675 62-625 (Planting and trees). Within all #upland connections#, any unpaved area shall be planting area.

116-512

Design requirements for visual corridors

The requirements of this Section shall apply to all #visual corridors#. When a #visual corridor# coincides with an #upland connection#, the provisions of Section 116-521 (Design requirements for upland connections) shall also

No #building or other structure# shall be erected within the width of a #visual corridor#, except as provided in this Section. #Visual corridors# shall be the width of the #street# but shall not be less than 50 feet wide.

Permitted obstructions within #visual corridors# shall be limited to:

- (a) boats, ships or other vessels, and #floating structures# permitted as-of-right by paragraph (a) of Section 62-25 (Uses on Floating Structures);
- (b) any moving or parked vehicles or street furniture, including, but not limited to, benches, seats, kiosks, carts and open display booths, lighting fixtures, flagpoles, trash receptacles, drinking fountains and public telephones;
- guardrails and fences, provided they comply with (c) the design standards of Section 62-671 62-621 (Guardrails, gates and other protective barriers), except that fences may be eight feet high;
- (d) sculpture;
- planting areas, provided that no shade trees are (e) planted within a 15 foot wide area along both sides of the center line of the #visual corridor#; and
- (f) those obstructions permitted in #rear yards# as listed in Section 23-44 (Permitted Obstructions in Required Yards or Rear Yard Equivalents), except walls exceeding four feet in height shall not be permitted.

Article XII - Special Purpose Districts

Chapter 3 **Special Mixed Use District**

123-60 SPECIAL BULK REGULATIONS

General Provisions

All #buildings or other structures# on #zoning lots# within the #Special Mixed Use District# shall comply with the #bulk# regulations of this Chapter.

In #Special Mixed Use Districts#, the #bulk# regulations set forth in Article II, Chapter 3, shall apply to all #residential uses# in a #building or other structure#, and the #bulk# regulations set forth in Article IV, Chapter 3, shall apply to all #manufacturing#, #commercial# and #community facility uses# in a #building or other structure#, except as set forth in Sections 123-60 through 123-66, inclusive.

However, #developments# on #zoning lots# located on #waterfront blocks# shall comply with the #bulk# regulations of Article VI, Chapter 2.

When two or more #buildings# on a single #zoning lot# are used in any combination for #uses# which, if located in a single #building#, would make it a #mixed use building#, the regulations set forth in this Section shall apply as if such #buildings# were a single #mixed use building#.

BOROUGH OF BROOKLYN Nos. 2 & 3 **CONEY ISLAND COMMONS** No. 2

C 090250 ZMK

IN THE MATTER OF an application submitted by Department of Housing Preservation & Development pursuant to Sections 197-c and 201 of the New York City Charter for an amendment of the Zoning Map, Section No. 28d, by changing from an R6 District to an R7-2 District property bounded by a line 460 feet southerly of Mermaid Avenue, West 29th Street, Surf Avenue, and West 30th Street, as shown on a diagram (for illustrative purposes only) dated January 5, 2009, and subject to the conditions of CEQR Declaration E-226.

No. 3

C 090251 HAK IN THE MATTER OF an application submitted by the

Department of Housing Preservation and Development (HPD):

- pursuant to Article 16 of the General Municipal Law of New York State for:
 - the designation of property located at:

| BLOCK | LOT | ADDRESS |
|-------|-----|------------------------|
| 7051 | 33 | 2958 West 29th Street |
| 7051 | 35 | 2962 West 29th Street |
| 7051 | 37 | 2964 West 29th Street |
| 7051 | 38 | 2968 West 29th Street |
| 7051 | 39 | 2964A West 29th Street |
| 7051 | 40 | 2970A West 29th Street |
| 7051 | 41 | 2972 West 29th Street |
| 7051 | 42 | 2980 West 29th Street |
| 7051 | 46 | 2901 Surf Avenue |
| 7051 | 57 | 2981 West 30th Street |
| 7051 | 59 | 2975 West 30th Street |
| 7051 | 61 | 2973 West 30th Street |
| 7051 | 63 | 2971 West 30th Street |
| 7051 | 64 | 2969 West 30th Street |
| 7051 | 65 | 2967 West 30th Street |
| 7051 | 68 | 2957 West 30th Street |
| 7051 | 138 | 2968A West 29th Street |
| 7051 | 139 | 2968B West 29th Street |
| 7051 | 140 | 2970 West 29th Street |

| 7051 | 141 | 2974 West 29th Street |
|------|-----|-------------------------|
| 7051 | 142 | 2974 ½ West 29th Street |
| 7051 | 143 | 2974T West 29th Street |
| 7051 | 144 | 2974Q West 29th Street |
| 7051 | 145 | 2974D West 29th Street |
| 7051 | 165 | 2967A West 30th Street |
| 7051 | 166 | 2928 West 30th Street |
| 7051 | 167 | 2967C West 30th Street |
| 7051 | 168 | 2967D West 30th Street |
| 7051 | 169 | 2968E West 30th Street |
| 7051 | 170 | 2967F West 30th Street |
| 7051 | 171 | 2967G West 30th Street |
| 7051 | 172 | 2967H West 30th Street |
| 7051 | 239 | 2906 West 30th Street |
| 7051 | 269 | 2971A West 30th Street |
| 7051 | 339 | 2968C West 29th Street |
| 7051 | 439 | 2908I West 29th Street |
| | | |

as an Urban Development Action Area;

b) an Urban Development Action Area Project for such area; and

2) pursuant to Section 197-c of the New York City Charter for the disposition of such property to a developer selected by HPD;

to facilitate a mixed use development, tentatively known as Coney Island Commons, with community facility space and approximately 188 residential units, to be developed under the Department of Housing Preservation and Development's Multi-Family Program.

No. 4 OCEANA-BRIGHTON BY THE SEA COMMERCIAL

OVERLAY C 090179 ZMK

IN THE MATTER OF an application submitted by the Brighton Development LLC pursuant to Sections 197-c and 201 of the New York City Charter for an amendment of the Zoning Map, Section No. 28d, by establishing within an existing R7-1 District a C2-4 District bounded by a line 100 feet southerly of Brighton Beach Avenue, a line 200 feet easterly of Coney Island Avenue, a line perpendicular to the easterly street line of Coney Island Avenue distant 340 southerly (as measured along the street line) from the point of intersection of the easterly street line of Coney Island Avenue and the southerly street line of Brighton Beach Avenue, and Coney Island Avenue, as shown on a diagram (for illustrative purposes only) dated November 17, 2008.

BOROUGH OF STATEN ISLAND BLUE HERON PARK

C 000120 MMR

IN THE MATTER OF an application, submitted by the New York City Department of Parks and Recreation, pursuant to Sections 197-c and 199 of the New York City Charter, for an amendment to the City Map involving:

CD 3

- the establishment of park additions to Blue Heron Park, in an area generally bounded by Barclay Avenue, Amboy Road, Poillon Avenue, and Tallman Street (a record street);
- the extinguishment of several record streets;
- and any acquisition or disposition of real property related thereto,

in accordance with Map No. 4188 dated February 16, 2007, and signed by the Borough President.

BOROUGH OF MANHATTAN No. 6 17 HUBERT STREET

C 080249 ZSM

IN THE MATTER OF an application submitted by Charles Ahearn and Jane Dickson pursuant to Sections 197-c and 201 of the New York City Charter for the grant of a special permit pursuant to Section 111-50 of the Zoning Resolution to permit the modification of use provisions of Sections 111-101 (Location of Permitted Uses in Buildings Containing Loft Dwellings or Joint Living-Work Quarters for Artists) and Section 111-102(b) (Ground Floor Use Restrictions) to allow a loft dwelling use to be located on the ground floor and 2nd floor level of an existing 5-story building designed for nonresidential use and erected prior to December 15, 1961, on property located 17 Hubert Street (Block 214, Lot 10), in an M1-5 District (Area B2), within the Special Tribeca Mixed

Plans for this proposal are on file with the City Planning Commission and may be seen in Room 3N, 22 Reade Street, New York, N.Y. 10007.

Nos. 7, 8, 9, 10 & 11 FORDHAM UNIVERSITY LINCOLN CENTER CAMPUS

NOTE: This hearing is not likely to begin before 10:00 A.M.

C 050260 ZSM

IN THE MATTER OF an application submitted by Fordham University pursuant to Sections 197-c and 201 of the New York City Charter for the grant of a special permit pursuant to Section 82-33 of the Zoning Resolution to modify:

- the height and setback requirements of Section 23-632 (Front setbacks in districts where front vards are not required):
- b) the inner and outer court regulations of Section 23-841 (Narrow outer courts), Section 23-843 (Outer court recesses), Section 23-851 (Minimum dimensions of inner courts), Section 23-852 (Inner court recesses), Section 24-632 (Wide outer courts), Section 24-633 (Outer court recesses), Section 24-

652 (Minimum distance between required windows and certain walls), and Section 23-863 (Minimum distance between legally required windows and any wall in an inner court);

- **c**) the minimum distance between buildings on a zoning lot requirements of Section 23-711 (Standard minimum distance between buildings); and
- d) the minimum distance between legally required windows and zoning lot lines requirements of Section 23-861 (General Provisions);

in connection with the proposed expansion of Fordham University, Lincoln Center Campus, bounded by Amsterdam Avenue, West 62nd Street, Columbus Avenue, West 60th Street, Amsterdam Avenue, West 61st Street, a line 200 feet easterly of Amsterdam Avenue, and a line 90 feet southerly of West 62nd Street (Block 1132, Lots 1, 20, and 35), in a C4-7 District, within the Special Lincoln Square District.

Plans for this proposal are on file with the City Planning Commission and may be seen in Room 3N, 22 Reade Street, New York, N.Y. 10007.

No. 8

C 050269 ZSM

IN THE MATTER OF an application submitted by Fordham University pursuant to Sections 197-c and 201 of the New York City Charter for the grant of a special permit pursuant to Sections 82-50 and 13-561 of the Zoning Resolution to allow an attended accessory parking garage with a maximum capacity of 68 spaces on portions of the ground floor, cellar, and sub-cellar levels of a proposed mixed use building (Site 4, Garage A) in connection with the proposed expansion of Fordham University, Lincoln Center Campus, bounded by Amsterdam Avenue, West 62nd Street, Columbus Avenue, West 60th Street, Amsterdam Avenue, West 61st Street, a line 200 feet easterly of Amsterdam Avenue, and a line 90 feet southerly of West 62nd Street (Block 1132, Lots 1, 20, and 35), in a C4-7 District, within the Special Lincoln Square District.

Plans for this proposal are on file with the City Planning Commission and may be seen in Room 3N, 22 Reade Street, New York, N.Y. 10007.

No. 9

C 050271 ZSM

 ${\bf IN} {\bf \ THE \ MATTER \ OF}$ an application submitted by Fordham University pursuant to Sections 197-c and 201 of the New York City Charter for the grant of a special permit pursuant to Sections 82-50 and 13-561 of the Zoning Resolution to allow an attended accessory parking garage with a maximum capacity of 137 spaces on portions of the ground floor, cellar, subcellar and 2nd subcellar level of a proposed mixed use building (Site 3a/3, Garage C) in connection with the proposed expansion of Fordham University, Lincoln Center Campus, bounded by Amsterdam Avenue, West 62nd Street, Columbus Avenue, West 60th Street, Amsterdam Avenue, West 61st Street, a line 200 feet easterly of Amsterdam Avenue, and a line 90 feet southerly of West 62nd Street (Block 1132, Lots 1, 20, and 35), in a C4-7 District, within the Special Lincoln Square District.

Plans for this proposal are on file with the City Planning Commission and may be seen in Room 3N, 22 Reade Street, New York, N.Y. 10007.

No. 10

IN THE MATTER OF an application submitted by Fordham

University pursuant to Sections 197-c and 201 of the New York City Charter for the grant of a special permit pursuant to Sections 82-50 and 13-561 of the Zoning Resolution to allow an attended accessory parking garage with a maximum capacity of 265 spaces on portions of the ground floor and cellar of a proposed mixed use building (Site 5a/5, Garage B) in connection with the proposed expansion of Fordham University, Lincoln Center Campus, bounded by Amsterdam Avenue, West 62nd Street, Columbus Avenue, West 60th Street, Amsterdam Avenue, West 61st Street, a line 200 feet easterly of Amsterdam Avenue, and a line 90 feet southerly of West 62nd Street (Block 1132, Lots 1, 20, and 35), in a C4-7 District, within the Special Lincoln Square District.

Plans for this proposal are on file with the City Planning Commission and may be seen in Room 3N, 22 Reade Street, New York, N.Y. 10007

N 090170 ZRM

CD 2

IN THE MATTER OF an application submitted by Fordham University pursuant to Section 201 of the New York City Charter for an amendment of the Zoning Resolution of the City of New York, Article VIII, Chapter 2, concerning Section 82-50 (Off-Street Parking and Off-Street Loading Regulations), to modify the requirements for curb cuts on wide streets for off-street loading berths in the Special Lincoln Square District, Borough of Manhattan, Community District 7.

Matter <u>underlined</u> is new, to be added; Matter within # # is defined in Section 12-10; Matter in strikeout is text to be deleted; *** indicates where unchanged text appears in the zoning resolution

Article VIII - Special Purpose Districts

Special Lincoln Square District

OFF-STREET PARKING AND OFF-STREET LOADING REGULATIONS

The regulations of Article I, Chapter 3 (Comprehensive Off-Street Parking Regulations in Community Districts 1, 2, 3, 4, 5, 6, 7 and 8 in the Borough of Manhattan and a portion of Community Districts 1 and 2 in the Borough of Queens) and the applicable underlying district regulations of Article III, Chapter 6, relating to Off-Street Loading Regulations, shall apply in the $\#Special\ Lincoln\ Square\ District \#$ except as otherwise provided in this Section. In addition, the entrances and exits to all off-street loading berths shall not be located on a #wide street# except by authorization as set forth in this

a) #Accessory# off-street parking spaces

> #Accessory# off-street parking spaces are permitted only by special permit of the City Planning Commission pursuant to Section 13-561 (Accessory off-street parking spaces).

b) Curb cuts

c)

The City Planning Commission may authorize curb cuts within 50 feet of the intersection of any two #street lines#, or on #wide streets# where such curb cuts are needed exclusively for required off-street loading berths, provided the location of such curb cuts meets the findings in Section 13-553-and the loading berths are arranged so as to permit head-in and head out truck movements to and from the $\#zoning\ lot\#.$

Waiver of loading berth requirements

The City Planning Commission may authorize a waiver of the required off-street loading berths where the location of the required curb cuts would:

- (1) be hazardous to traffic safety;
- (2) create or contribute to serious traffic congestion or unduly inhibit vehicular and pedestrian movement; or
- (3) interfere with the efficient functioning of bus lanes, specially designated streets or public transit facilities.

The Commission shall refer these applications to the Department of Transportation for its comments.

NOTICE

On Wednesday, March 4, 2009, at 9:00 A.M., in Spector Hall, at the Department of City Planning, 22 Reade Street, in Lower Manhattan, a public hearing is being held by the City Planning Commission with the above ULURP hearing to receive comments related to a Draft Environmental Impact Statement (DEIS) concerning a zoning text amendment and special permits to facilitate a proposed expansion of Fordham University.

This hearing is being held pursuant to the State Environmental Quality Review Act (SEQRA) and City Environmental Quality Review (CEQR), CEQR No. 05DCP020M.

BOROUGH OF BROOKLYN Nos. 12, 13 & 14 DOCK STREET-DUMBO DEVELOPMENT

NOTE: This hearing is not likely to begin before 12:30 P.M.

No. 12

C 090181 ZMK

IN THE MATTER OF an application submitted by Two Trees Management Company pursuant to Sections 197-c and 201 of the New York City Charter for an amendment of the Zoning Map, Section No. 12d:

- changing from an M1-2 District to an M1-2/R8 District property bounded by Water Street, a line 230' westerly of Main Street, Front Street, and Dock Street; and
- establishing a Special Mixed Use District (MX-2) bounded by Water Street, a line 230' westerly of Main Street, Front Street and Dock Street;

as shown on a diagram (for illustrative purposes only) dated November 17, 2008.

No. 13

C 090183 ZSK IN THE MATTER OF an application submitted by Two

Trees Management Company pursuant to Sections 197-c and 201 of the New York City Charter for the grant of a special permit pursuant to Section 74-512 of the Zoning Resolution to allow a public parking garage with a maximum capacity of 465 spaces including 129 accessory spaces, and to allow 37,599 square feet of floor space up to a height of 23 feet above base plane level to be exempted from the definition of floor area as set forth in Section 12-10 (DEFINITIONS) in connection with a proposed mixed use development on property located on the easterly side of Dock Street between Front Street and Water Street (Block 36, Lots 1, 3, 14, 49, 52 & 53), in an M1-2/R8 (MX-2) District*, within a general large-scale development (Block 36, Lots 1, 3, 14, 15, 16, 40, 49, 52, & 53, and Block 26, Lots 33 & 38), in M1-2/R8 (MX-2)*, M1-2/R8A (MX-2), and M3-1 Districts.

*Note: The site is proposed to be rezoned from an M1-2 District to an M1-2/R8 (MX-2) District under a related application (C 080181 ZMK).

Plans for this proposal are on file with the City Planning Commission and may be seen in Room 3N, 22 Reade Street, New York, N.Y. 10007

No. 14

C 090184 ZSK

IN THE MATTER OF an application submitted by Two Trees Management Company pursuant to Sections 197-c and 201 of the New York City Charter for the grant of a special

permit pursuant to Section 74-743** of the Zoning Resolution to modify the regulations of Section 23-851 (Minimum dimension of inner courts), Section 23-86 (Minimum Distance Between Legally Required Windows and Lot Lines), Section 25-533 (Required rear yard equivalents), Section 43-28 (Special Provisions for Through Lots) and Section 123-66 (Height and Setback Regulations) to facilitate a mixed use development on property located on the easterly side of Dock Street between Front Street and Water Street (Block 36, Lots 1, 3, 14, 49, 52 & 53), in an M1-2/R8 (MX-2) District*, within a general large-scale development (Block 36, Lots 1, 3, 14, 15, $16,\,40,\,49,\,52,\,\&\,53,\,and\,Block\,26,\,Lots\,33\,\,\&\,\,38),\,in\,\,M1\text{-}2/R8$ (MX-2)*, M1-2/R8A (MX-2), and M3-1 Districts, Borough of Brooklyn, Community District 2.

*Note: The site is proposed to be rezoned from an M1-2 District to an M1-2/R8B (MX-2) District under a related application (C 080181 ZMK).

**Note: A zoning text change for amendment to Section 74-743 (Special provisions for bulk modification) of the Zoning Resolution is proposed under a concurrent related application (N 090182 ZRK).

Plans for this proposal are on file with the City Planning Commission and may be seen in Room 3N, 22 Reade Street, New York, N.Y. 10007.

YVETTE V. GRUEL, Calendar Officer City Planning Commission 22 Reade Street, Room 2E New York, New York 10007 Telephone (212) 720-3370

f19-m4

COMMUNITY BOARDS

■ PUBLIC HEARINGS

PUBLIC NOTICE IS HEREBY GIVEN THAT the following matters have been scheduled for public hearing by Community Boards:

BOROUGH OF BROOKLYN

COMMUNITY BOARD NO. 13 - Wednesday, February 25, 2009, 7:00 P.M., Coney Island Hospital - Auditorium, 2602 Ocean Parkway, 2nd Fl., Brooklyn, NY

BSA 272-08-A

Re: Brighton 2nd Place

Community Boards:

Application filed pursuant to General City Law Section 36 to permit the construction of a building not fronting a mapped

#090284ZMK and N 090285ZRK

IN THE MATTER OF an application submitted by the Department of City Planning pursuant to Sections 197-c and 201 of the New York City Charter for an amendment of the zoning map changing from an R6 district to an R4A district

PUBLIC NOTICE IS HEREBY GIVEN THAT the following matters have been scheduled for public hearing by

BOROUGH OF THE BRONX

COMMUNITY BOARD NO. 12 - Thursday, February 26, 2009, 7:00 P.M., Town Hall, 4101 White Plains Road, Bronx,

Community Board 12, The Bronx will hold a Public Hearing on the Preliminary Capital and Expense Budget for FY' 2010.

BOROUGH OF BRONX

Community Board #7 - Public Hearing on Capital and Expense Budget for FY 2010 will take place on Tuesday, March 3, 2009 at 6:30 P.M. at the office of Community Board 7, 229A E. 204th Street, Bronx, New York 10458.

f24-m2

PUBLIC NOTICE IS HEREBY GIVEN THAT the following matters have been scheduled for public hearing by Community Boards:

BOROUGH OF QUEENS

COMMUNITY BOARD NO. 4 - Tuesday, March 3, 2009 at 7:00 P.M., VFW Post 150, 51-11 108th Street, Corona, NY

BSA #296-08-A

45-02 111th Street

The proposal consists of a new four-story six family dwelling with a community facility (Health Care Treatment U.G. 4) on the ground floor in the bed of a mapped street, which is contrary to Article 3, Section 35 of the General Law.

PUBLIC NOTICE IS HEREBY GIVEN THAT the following matters have been scheduled for public hearing by Community Boards:

BOROUGH OF QUEENS

COMMUNITY BOARD NO. 11 - Monday, March 2, 2009 at 7:30 P.M., M.S. 158, 16-35 Oceania Street, Bayside, NY.

A request by the Douglaston/Little Neck Historical Society and the Douglaston Hill Committee to change the official City Map, returning numbered streets to their original name status on seven streets in the Douglaston Hill area.

☞ f25-m2

BOROUGH OF BRONX

Community Board #5 - Public Hearing on Capital and Expense Budget for FY 2010 will take place on Wednesday, February 25, 2009 at 5:00 P.M. at South Bronx Job Corps., 1771 Andrews Avenue (corner of West Tremont Avenue), Bronx, New York.

PUBLIC NOTICE IS HEREBY GIVEN THAT the following matters have been scheduled for public hearing by Community Boards:

BOROUGH OF BROOKLYN

COMMUNITY BOARD NO. 13 - Tuesday, March 3, 2009 at 7:00 P.M., Abraham Lincoln High School, 2800 Ocean Parkway - Auditorium, Brooklyn, NY

C 090107MMK

IN THE MATTER OF an application submitted by the NYC Department of City Planning, NYC Economic Development Corporation and NYC Department of Parks and Recreation, pursuant to Sections 197-c and 199 of the New York City Charter for an amendment of the city map involving the establishment of new streets, parks and park additions; the modification and adjustment of grades of existing streets.

IN THE MATTER OF an application submitted by the NYC $\,$ Department of City Planning pursuant to Sections 197-c and 201 of the New York City Charter for an amendment of the zoning map eliminating from within an existing R5 district and changing from a C7 district to an R5 district property.

C 090274PQK

IN THE MATTER OF an application submitted by the Department of Citywide Administration Services and the Department of Small Business Services, pursuant to Section 197-c of the New York City Charter for the acquisition of property.

C 090275PQK

IN THE MATTER OF an application submitted by the Department of Housing Preservation and Development (HPD), pursuant to Section 197-c of the New York City Charter for the acquisition of property located at 2926 and 2930 West 19th Street; and 2929A West 20th Street to facilitate residential and commercial development within Coney Island.

C 090276HAK

IN THE MATTER OF an application submitted by the Department of Housing Preservation and Development (HPD), pursuant to Section 197-c of the New York City Charter, UDAAP designation, project approval and disposition of property; to facilitate the residential and commercial development within Coney Island.

C 090277PPK

IN THE MATTER OF an application submitted by the Department of Citywide Administration Services and the Department of Small Business Services, pursuant to Section 197-c of the New York City Charter, for the disposition of city-owned property pursuant to zoning.

BOROUGH OF MANHATTAN

Community Board #12 - Public Hearing on Capital and Expense Budget for FY 2010 will take place on Thursday, February 26, 2009 at 7:00 P.M. at 711 W. 168th Street, 1st Floor, New York, NY 10032.

PUBLIC NOTICE IS HEREBY GIVEN THAT the following matters have been scheduled for public hearing by Community Boards:

BOROUGH OF THE BRONX

COMMUNITY BOARD NO. 1 - Thursday, February 26, 2009, 6:30 P.M., 3024 Third Avenue, Bronx, NY

#C 090166MMX

IN THE MATTER OF an application submitted by the Department of City Planning and the Department of Parks and Recreation, pursuant to Sections 197-c and 199 of the New York City Charter, for an amendment to the city map involving the establishment of a waterfront Park and any acquisition of disposition of real property related thereto.

f20-26

DEFERRED COMPENSATION PLAN BOARD

■ MEETING

The New York City Deferred Compensation Plan Board will hold its monthly meeting on Thursday, February 19, 2009 from 10:00 A.M. to 1:00 P.M. The meeting will be held at 40 Rector Street, 3rd Floor, NYC.

f20-26

EDUCATIONAL CONSTRUCTION FUND

■ MEETING

The Trustees and Executive Director of the New York City Educational Construction Fund hereby provide notice of its Meeting to be held on Friday, February 27, 2009. This meeting will take place at the offices of the New York City Office of Management and Budget, 75 Park Place, New York, NY, in Conference Room 6M-4. The meeting time is 10:30

LANDMARKS PRESERVATION **COMMISSION**

■ PUBLIC HEARINGS

NOTICE IS HEREBY GIVEN that pursuant to the provisions of Title 25, chapter 3 of the Administrative Code of the City of New York (Sections 25-307, 25-308, 25,309, 25-313, 25-318, 25-320) (formerly Chapter 8-A, Sections 207-6.0, 207-7.0, 207-12.0, 207-17.0, and 207-19.0), on Tuesday, March 03, 2009, at 9:30 A.M. in the morning of that day, a public hearing will be held in the Conference Room at 1 Centre Street, 9th Floor, Borough of Manhattan with respect to the following properties and then followed by a public meeting. Any person requiring reasonable accommodation in order to participate in the hearing or attend the meeting should call or write the Landmarks Commission no later than five (5) business days before the hearing or meeting.

CERTIFICATE OF APPROPRIATENESS BOROUGH OF BROOKLYN 09-6165 - Block 43, lot 26-72 Hudson Avenue - Vinegar Hill Historic District An Italianate style rowhouse built circa 1869-1876. Application is to construct a rooftop bulkhead.

CERTIFICATE OF APPROPRIATENESS BOROUGH OF BROOKLYN 09-5337 - Block 1929, lot 7 315 Vanderbilt Avenue - Clinton Hill Historic District A commercial building built in the 1940's. Application is to create new window openings, install windows, and a fence.

BINDING REPORT

BOROUGH OF BROOKLYN 09-6498 - Block 7777, lot 7777-Grand Army Plaza - Prospect Park - Scenic Landmark A naturalistic style park designed in 1865 by Frederick Law Olmsted and Calvert Vaux. Application is to install an automated pay toilet.

CERTIFICATE OF APPROPRIATENESS BOROUGH OF BROOKLYN 09-6023 - Block 5180, lot 84-451 East 16th Street - Ditmas Park Historic District A free-standing Colonial Revival style house designed by A.

ADVISORY REPORT

window openings and porch. Zoned R6.

BOROUGH OF MANHATTAN 09-6824 - Block various, lot various-

White Pierce and built in 1903. Application is to alter rear

Wall Street and Broad Street - Street Plan of New Amsterdam and Colonial New York-Individual Landmark The street pattern of 17th century New Amsterdam and Colonial New York. Application is to amend Binding Commission Reports 04-5342 and O8-8272 for a master plan governing the future installation of security devices and streetscape improvements on Wall Street, Exchange Place, New Street and Broad Street.

CERTIFICATE OF APPROPRIATENESS BOROUGH OF MANHATTAN 09-5617 - Block 149, lot 2-77 Chambers Street - Tribeca South Historic District A building originally built in 1847, altered in the Italianate style by Samuel A. Warner in 1857, and again in 1926. Application is to replace storefront infill.

CERTIFICATE OF APPROPRIATENESS BOROUGH OF MANHATTAN 09-5916 - Block 214, lot 3, 4-401 and 403 Greenwich Street - Tribeca West Historic

A building designed by Gertler and Wente and built in 2003-04, and a mid-twentieth century commercial style building designed by Moore and Landsiedel and built in 1947. Application is to demolish both buildings and construct a new building. Zoned M1-5C.

CERTIFICATE OF APPROPRIATENESS BOROUGH OF MANHATTAN 09-6646 - Block 228, lot 30-27 Wooster Street, aka 61-69 Grand Street - SoHo-Cast Iron **Historic District**

A vacant lot. Application is to amend Certificate of Appropriateness 06-8018 for the construction of a new building. Zoned M1-5A/B.

CERTIFICATE OF APPROPRIATENESS

BOROUGH OF MANHATTAN 08-6877 - Block 497, lot 33-83 Spring Street - SoHo-Cast Iron Historic District A 19th century building redesigned by Richard Berger as a store and loft building in 1886. Application is to install a new storefront infill.

CERTIFICATE OF APPROPRIATENESS BOROUGH OF MANHATTAN 09-6614 - Block 511, lot 16-600-602 Broadway, aka 134-136 Crosby Street - SoHo-Cast Iron Historic District

A store building designed by Samuel A. Warner and built in 1883-84. Application is to paint the building, install a painted wall sign and reclad an elevator shaft. Zoned M15B.

CERTIFICATE OF APPROPRIATENESS BOROUGH OF MANHATTAN 09-4535 - Block 530, lot 132-57 Great Jones Street - NoHo Historic District Extension An altered Romanesque Revival style stable building, built c. 1860-1868. Application is to install new storefront infill and alter a barrier-free access ramp.

CERTIFICATE OF APPROPRIATENESS BOROUGH OF MANHATTAN 09-5771 - Block 644, lot 38-833 Washington Street - Gansevoort Market Historic District A Utilitarian style market building originally built in 1880 and altered in 1940. Application is to install signs.

CERTIFICATE OF APPROPRIATENESS BOROUGH OF MANHATTAN 09-5761 - Block 644, lot 38-833 Washington Street - Gansevoort Historic District A Utilitarian style market building originally built in 1880 and altered in 1940. Application is to install roll-down security gates, doors and install signage.

CERTIFICATE OF APPROPRIATENESS

BOROUGH OF MANHATTAN 09-6536 - Block 618, lot 53-227 West 13th Street - Greenwich Village Historic District A commercial building designed by James S. Herman and built in 1895. Application is to install signage.

CERTIFICATE OF APPROPRIATENESS

BOROUGH OF MANHATTAN 09-6385 - Block 623, lot 15-576 Hudson Street - Greenwich Village Historic District An apartment building designed by Charles B. Meyers and built in 1926. Application is to alter the storefronts and install a bracket sign.

CERTIFICATE OF APPROPRIATENESS

BOROUGH OF MANHATTAN 09-2534 - Block 610, lot 16-115-125 7th Avenue South - Greenwich Village Historic District

A building designed by the Liebman Melting Partnership and Terry Van Dyne and built in 1990-1994. Application is to alter the façade and construct a rooftop addition. Zoned CA-5.

CERTIFICATE OF APPROPRIATENESS

BOROUGH OF MANHATTAN 09-5852 - Block 857, lots 1, 6-233 Fifth Avenue and 1 East 27th Street - Madison Square North Historic District

A converted dwelling built c. 1850, altered as a clubhouse with an addition by R. H. Robertson in 1890-91. Application is to install storefront infill, signage and lighting, and a new fire escape.

CERTIFICATE OF APPROPRIATENESS

BOROUGH OF MANHATTAN 09-5976 - Block 1208, lot 15-49 West 94th Street - Upper West Side/Central Park West Historic District

A Renaissance/Romanesque Revival style rowhouse designed by Charles M. Youngs and built in 1890-91. Application is to legalize altering the areaway and painting the facade and windows in non-compliance with PMW 07-7301.

CERTIFICATE OF APPROPRIATENESS

BOROUGH OF MANHATTAN 09-6808 - Block 1378, lot 115-712 Madison Avenue - Upper East Side Historic District An Italianate/neo-Grec style residential building, designed by Gage Inslee and built in 1871, and altered in 1920 to accommodate storefronts at the first and second floors. Application is to install a new storefront and construct a rear vard addition.

CERTIFICATE OF APPROPRIATENESS

BOROUGH OF MANHATTAN 09-5885 - Block 1503, lot 44-62 East 92nd Street - Carnegie Hill Historic District A neo-Renaissance style townhouse designed by Laurence F. Peck and built in 1924. Application is to construct a rooftop addition and install mechanical equipment. Zoned R8B.

CERTIFICATE OF APPROPRIATENESS

BOROUGH OF MANHATTAN 09-5841 - Block 1505, lot 33-75 East 93rd Street - (former) George F. Baker House-Individual Landmark

A modified Federal style residence designed by Delano & Aldrich and built in 1917-18. Application is to construct a rooftop addition and modify the courtyard. Zoned R10.

CERTIFICATE OF APPROPRIATENESS

BOROUGH OF MANHATTAN 09-4201 - Block 2067, lot 10-469 West 152nd Street - Hamilton Heights/Sugar Hill Northwest Historic District

A Renaissance Revival style apartment house designed by John P. Leo and built in 1895. Application is to legalize the installation of windows, a door and transom, and areaway fences, and alterations at the parapet, all without Landmarks Preservation Commission permits.

f18-m3

BOARD OF STANDARDS AND APPEALS

■ PUBLIC HEARINGS

MARCH 17, 2009, 10:00 A.M.

NOTICE IS HEREBY GIVEN of a public hearing, Tuesday morning, March 17, 2009, 10:00 A.M., at 40 Rector Street, 6th Floor, New York, N.Y. 10006, on the following matters:

SPECIAL ORDER CALENDAR

316-73-BZ

APPLICANT - Vassalotti Associates Architects, for 31-02 68th Realty Corporation, owner.

SUBJECT - Application February 9, 2009 - Extension of

Term for the continued operation of a (UG16) Gasoline Service Station (Husky) in an R4 zoning district which expired on January 8, 2009.

PREMISES AFFECTED - 31-02 68th Street, south west corner of 68th Street and 31st Avenue, Block 1138, Lot 27, Borough of Queens.

COMMUNITY BOARD #3BX

1038-80-BZ

APPLICANT - Davidoff Malito & Hutcher, LLP, for Feinrose Downing LLC, owner; Expressway Arcade Corporation,

SUBJECT - Application February 5, 2009 - Extension of Term of a Special Permit for the continued operation of a UG15 Amusement Arcade (Smile Arcade) in an M2-1 zoning district which expired on January 6, 2009.

PREMISES AFFECTED - 31-07/09/11 Downing Street, Whitestone Expressway, Block 4327, Lot 1, Borough of Queens.

COMMUNITY BOARD #7Q

336-98-BZ & 337-98-BZ

APPLICANT - Rothkrug, Rothkrug & Spector LLP for 312 Flatbush Avenue LLC, owner; AGT Crunch, lessee.

SUBJECT - Application December 31, 2008 - Application filed pursuant to §73-11to Extend the term of a special permit granted pursuant to §73-36 authorizing a physical culture establishment (PCE) (Crunch Fitness), extend the PCE to include additional area in the cellar and on the first floor, permit a change in operator and extend the time to obtain a certificate of occupancy. The subject site is located in a C2-4 zoning district.

PREMISES AFFECTED - 312/18 & 324/34 Flatbush Avenue, 157' west of the northwest corner of the intersection of Flatbush Avenue and Sterling Place, Block 1057, Lot 14, Borough of Brooklyn.

COMMUNITY BOARD # 6BK

APPEALS CALENDAR

252-08-A

APPLICANT - Gary D. Lenhart, for The Breezy Point Cooperative, Inc., owner; Mary Claire & James Ryan, owners. SUBJECT - Application October 14, 2009 - Reconstruction and enlargement of an existing single family home located within the bed of a mapped street contrary to General City Law Section 35. R4 zoning District.

PREMISES AFFECTED - 11 Clinton Walk, west side Clinton Walk at intersection of 12th Avenue and Beach 214th Street, Block 16350, Lot p/o 300, Borough of Queens.

COMMUNITY BOARD #14Q

292-08-A

APPLICANT - Robert Cunningham, for Robert Cunningham,

SUBJECT - Application March 17, 2009 - An Appeal Challenging Department of Buildings interpretation that Section 23-49-(a) Special Provisions for Party or Side Lot lines Walls is not applicable to this site. R3-1 Zoning District. PREMISES AFFECTED - 123 87th Street, north side of 87th Street, 480' west from northwest corner of 87th Street and Ridge Boulevard, Block 6042, Lot 67, Borough of Brooklyn. COMMUNITY BOARD #10BK

2-09-A

APPLICANT - Gary D. Lenhart, for The Breezy Point Cooperative, Inc., owner; Eileen Witschger, lessee. SUBJECT - Application January 5, 2009 - Proposed reconstruction and enlargement of a single family dwelling not fronting on a legally mapped street contrary to General City Law Section 36. R4 Zoning District.

PREMISES AFFECTED - 936 Bayside, south side Bayside east side of the mapped Beach 210th Street, Block 16350, Lot 300, Borough of Queens.

COMMUNITY BOARD #14Q

MARCH 17, 2009, 1:30 P.M.

NOTICE IS HEREBY GIVEN of a public hearing, Tuesday afternoon, March 17, 2009, at 1:30 P.M., at 40 Rector Street, 6th Floor, New York, N.Y. 10006, on the following matters:

ZONING CALENDAR

287-06-BZ

APPLICANT - Sheldon Lobel, P.C., for BK Corporation,

SUBJECT - Application October 27, 2006 - Variance (§ 72-21) to allow a residential/community facility building contrary to yard regulations. R5 zoning district.

PREMISES AFFECTED - 32-12 23rd Street, 33rd Avenue and Broadway, Block 555, Lot 36, Borough of Queens. COMMUNITY BOARD #1Q

265-08-BZ

APPLICANT - Mark A. Levine for 70 Wyckoff Avenue LLC,

SUBJECT - Application October 28, 2008 - Variance pursuant to §72-21 to allow for the legalization of residential units located in a manufacturing building, contrary to §42-00; M1-1 District

PREMISES AFFECTED - 70 Wyckoff Avenue, South east corner of Wyckoff Avenue and Suydam Street, Block 3221, Lot 31, Borough of Brooklyn.

COMMUNITY BOARD #4BK

APPLICANT - Law Office of Fredrick A. Becker, for Leah Friedman and Michael Friedman, owners. SUBJECT - Application December 18, 2008 - Special Permit (§73-622) for the enlargement of an existing single family home. This application seeks to vary floor area and open space (23-141), side yard (23-461) and less than the minimum required rear yard (23-47) in an R2 zoning district. PREMISES AFFECTED - 1134 East 23rd Street, west side of East 23rd between Avenue K and Avenue L, Block 7622, Lot 60, Borough of Brooklyn.

COMMUNITY BOARD #14BK

316-08-BZ

APPLICANT - Bryan Cave LLP/Robert S. Davis, for The Simons Foundation, Inc., owner.

SUBJECT - Application December 23, 2008 - Variance (§72-21) to permit the development of a three- and eight-story school building. The proposal is contrary to ZR Section 35-24c (minimum base height). R9A with a C1-5 district overlay. PREMISES AFFECTED - 345-349 Second Avenue, a/k/a 247-249 East 20th Street, northwest corner of East 20th Street and Second Avenue, Block 901, Lots 26, 27 & 28, Borough of Manhattan.

COMMUNITY BOARD #6M

APPLICANT - Duane Morris LLP, by Jon Popin, for Lutheran Social Services of Metropolitan New York, Inc.,

SUBJECT - Application January 8, 2009 - Special Permit (§73-19) to allow the conversion of an existing two-story warehouse into a high school with sleeping accommodations. The proposal is contrary to the use requirements of the underlying M1-1 district.

PREMISES AFFECTED - 831 Eagle Avenue, East Avenue, Eagle 159th Street, St. Anns Avenue, East 161st Street, Block 2619, Lot 27, Borough of Bronx.

COMMUNITY BOARD #1BX

 ${\it Jeff Mulligan, Executive \, Director}$

☞ f25-26

TRANSPORTATION

■ PUBLIC HEARINGS

NOTICE IS HEREBY GIVEN, pursuant to law, that the following proposed revocable consents, have been scheduled for a public hearing by the New York City Department of Transportation. The hearing will be held at 40 Worth Street, Room 814 commencing at 2:00 P.M. on Wednesday, March 4, 2009. Interested Parties can obtain copies of proposed agreements or request sign-language interpreters (with at least seven days prior notice) at 40 Worth Street, 9th Floor South, New York, NY 10013, or by calling (212) 442-8040.

#1 In the matter of a proposed revocable consent authorizing 1056 Fifth Avenue Corp. to construct, maintain and use planted areas on the east sidewalk of Fifth Avenue, south of East 87th Street, in the Borough of Manhattan. The proposed revocable consent is for a term of ten years from the Date of Approval by the Mayor to June 30, 2019 and provides, among other terms and conditions, for compensation payable to the City according to the following schedule:

From the Approval Date to June 30, 2019 - \$1,106/annum

the maintenance of a security deposit in the sum of \$1,800, and the filing of an insurance policy in the minimum amount $% \left(1\right) =\left(1\right) \left(1\right)$ of 250,000/ 1,000,000 for bodily injury and property damage for each occurrence in the aggregate amount of

#2 In the matter of a proposed revocable consent authorizing Turner Homeowners Association, Inc. to construct maintain and use a force main, together with a manhole, under and across Turner Street and under and along Crabtree Avenue, north of Turner Street, in the Borough of Staten Island. The proposed revocable consent is for a term of ten years from the Date of Approval by the Mayor to June 30, 2019 and provides, among other terms and conditions, for compensation payable to the City according to the following schedule:

From the date of approval to June 30, 2009 - \$3,522/annum For the period July 1, 2009 to June 30, 2010 - \$3,628 For the period July 1, 2010 to June 30, 2011 - \$3,734 For the period July 1, 2011 to June 30, 2012 - \$3,840For the period July 1, 2012 to June 30, 2013 - \$3,946 For the period July 1, 2013 to June 30, 2014 - \$4,052 For the period July 1, 2014 to June 30, 2015 - \$4,158 For the period July 1, 2015 to June 30, 2016 - \$4,264 For the period July 1, 2016 to June 30, 2017 - \$4,370 For the period July 1, 2017 to June 30, 2018 - \$4,476 For the period July 1, 2018 to June 30, 2019 - \$4,582

the maintenance of a security deposit in the sum of \$10,000, and the filing of an insurance policy in the minimum amount of \$250,000/\$1,000,000 for bodily injury and property damage for each occurrence in the aggregate amount of

#3 In the matter of a proposed revocable consent authorizing Stella D'Oro Biscuit Company, Inc. to continue to maintain and use a pipe under and across West 237th Street, east of Broadway, in the Borough of the Bronx. The proposed revocable consent is for a term from July 1, 2009 to June 30, 2019 and provides, among other terms and conditions, for compensation payable to the City according to the following

For the period July 1, 2009 to June 30, 2010 - \$1,885For the period July 1, 2010 to June 30, 2011 - \$1,940 For the period July 1, 2011 to June 30, 2012 - \$1,995 For the period July 1, 2012 to June 30, 2013 - \$2,050 For the period July 1, 2013 to June 30, 2014 - \$2,105 For the period July 1, 2014 to June 30, 2015 - \$2,160 For the period July 1, 2015 to June 30, 2016 - \$2,215 For the period July 1, 2016 to June 30, 2017 - \$2,270 For the period July 1,2017 to June 30,2018For the period July 1, 2018 to June 30, 2019 - \$2,380

the maintenance of a security deposit in the sum of \$4,000, and the filing of an insurance policy in the minimum amount of \$250,000/ \$1,000,000 for bodily injury and property damage for each occurrence in the aggregate amount of

#4 In the matter of a proposed revocable consent authorizing Brian R. Zipp to continue to maintain and use a fenced-in area on the north sidewalk of East 92nd Street, between Park Avenue and Lexington Avenue, in the Borough of Manhattan. The proposed revocable consent is for a term of ten years from July 1, 2008 to June 30, 2018 and provides, among other terms and conditions, for compensation payable to the City according to the following schedule:

For the period from July 1, 2008 to June 30, 2018 - 100/annumthe maintenance of a security deposit in the sum of \$2,000, and the filing of an insurance policy in the minimum amount of \$250,000/ \$1,000,000 for bodily injury and property damage for each occurrence in the aggregate amount of \$100,000.

#5 In the matter of a proposed revocable consent authorizing El Dorado LP to maintain and use an accessibility ramp, together with steps, on the south sidewalk of Pacific Street, west of Ralph Avenue, in the Borough of Brooklyn. The proposed revocable consent is for a term of ten years from the Date of Approval by the Mayor to June 30, 2019 and provides, among other terms and conditions, for compensation payable to the City according to the following schedule:

From the Approval Date to June 30, 2019 - \$25/annum

the maintenance of a security deposit in the sum of \$5,000, and the filing of an insurance policy in the minimum amount of \$500,000/\$2,000,000 for bodily injury and property damage for each occurrence in the aggregate amount of \$200,000.

#6 In the matter of a proposed revocable consent authorizing The Cooper Union for the Advancement of Science and Art to continue to maintain and use a conduit under and across Third Avenue at East 7th Street, in the Borough of Manhattan. The proposed revocable consent is for a term from July 1, 2009 to June 30, 2019 and provides, among other terms and conditions, for compensation payable to the City according to the following schedule:

```
For the period July 1, 2009 to June 30, 2010 - \$4,058
For the period July 1, 2010 to June 30, 2011 - $4,181
For the period July 1, 2011 to June 30, 2012 - $4,303
For the period July 1, 2012 to June 30, 2013 - $4,425
For the period July 1, 2013 to June 30, 2014 - $4,547
For the period July 1, 2014 to June 30, 2015 - $4,669
For the period July 1, 2015 to June 30, 2016 - $4,791
For the period July 1, 2016 to June 30, 2017 - $4,913
For the period July 1, 2017 to June 30, 2018 - $5,035
For the period July 1, 2018 to June 30, 2019 - $5,157
```

the maintenance of a security deposit in the sum of \$5,200, and the filing of an insurance policy in the minimum amount of 250,000/1,000,000 for bodily injury and property damage for each occurrence in the aggregate amount of

#7 In the matter of a proposed revocable consent authorizing Trinity Episcopal Schools Corporation to continue to maintain and use a planted area, together with surrounding fence, on the north sidewalk of West 91st Street, west of Columbus Avenue, in the Borough of Manhattan. The proposed revocable consent is for a term from July 1, 2009 to June 30, 2019 and provides, among other terms and conditions, for compensation payable to the City according to the following schedule:

For the period from July 1, 2009 to June 30, 2019 - \$824/annum the maintenance of a security deposit in the sum of \$7,000, and the filing of an insurance policy in the minimum amount of \$250,000/ \$1,000,000 for bodily injury and property damage for each occurrence in the aggregate amount of \$100,000.

#8 In the matter of a proposed revocable consent authorizing Growth Through Art and Museum Experience, Inc. (The Children's Museum of Manhattan) to continue to maintain and use a ramp, stair and banner post on the south sidewalk of West 83rd Street, between Amsterdam Avenue and Broadway, in the Borough of Manhattan. The proposed revocable consent is for a term of ten years from July 1, 2009 to June 30, 2019 and provides, among other terms and conditions, for compensation payable to the City according to the following schedule:

For the period from July 1, 2009 to June 30, 2019- \$175/annum the maintenance of a security deposit in the sum of \$5,000, and the filing of an insurance policy in the minimum amount of \$500,000/ \$2,000,000 for bodily injury and property damage for each occurrence in the aggregate amount of

#9 In the matter of a proposed revocable consent authorizing Kostas Alexiou to maintain and use retaining walls and planted-in areas on the south sidewalk of 28th Avenue and on the west sidewalk of 215th Street, at 28-08 215th Street in the Borough of Queens. The proposed revocable consent is for a term from the Date of Approval by the Mayor to June 30, 2019 and provides, among other terms and conditions, for compensation payable to the City according to the following

From the Approval Date to June 30, 2019 - \$100/annum

the maintenance of a security deposit in the sum of \$2,000, and the filing of an insurance policy in the minimum amount of \$250,000/\$1,000,000 for bodily injury and property damage for each occurrence in the aggregate amount of \$100,000.

#10 In the matter of a proposed revocable consent authorizing Visiting Nurse Association of Staten Island Inc. to continue to maintain and use a pipe under and across Lake Avenue, north of Forest Avenue, in the Borough of Staten Island. The proposed revocable consent is for a term from July 1, 2009 to June 30, 2019 and provides, among other terms and conditions, for compensation payable to the City according to the following schedule:

```
For the period July 1, 2009 to June 30, 2010 - \$1,885
For the period July 1, 2010 to June 30, 2011 - $1,940
For the period July 1, 2011 to June 30, 2012 - $1,995
For the period July 1, 2012 to June 30, 2013 - $2,050
For the period July 1, 2013 to June 30, 2014 - $2,105
For the period July 1, 2014 to June 30, 2015 - $2,160
For the period July 1, 2015 to June 30, 2016 - $2,215
For the period July 1, 2016 to June 30, 2017 - $2,270
For the period July 1, 2017 to June 30, 2018 - $2,325
For the period July 1, 2018 to June 30, 2019 - $2,380
```

the maintenance of a security deposit in the sum of \$2,400, and the filing of an insurance policy in the minimum amount of \$250,000/ \$1,000,000 for bodily injury and property damage for each occurrence in the aggregate amount of

#11 In the matter of a proposed revocable consent authorizing The Brookdale Hospital Medical Center to continue to maintain and use a pipe under and across East 98th Street, between Hegeman Avenue and Strauss Street, in the Borough of Brooklyn. The proposed revocable consent is for a term from July 1, 2009 to June 30, 2019 and provides, among other terms and conditions, for compensation payable to the City according to the following schedule:

```
For the period July 1, 2009 to June 30, 2010 - $1,775
For the period July 1, 2010 to June 30, 2011 - $1,827
For the period July 1, 2011 to June 30, 2012 - $1,879
For the period July 1, 2012 to June 30, 2013 - $1,931
For the period July 1, 2013 to June 30, 2014 - $1,983
For the period July 1, 2014 to June 30, 2015 - $2,035
For the period July 1, 2015 to June 30, 2016 - $2,087
For the period July 1, 2016 to June 30, 2017 - $2,139
For the period July 1, 2017 to June 30, 2018 - $2,191
For the period July 1, 2018 to June 30, 2019 - $2,243
```

the maintenance of a security deposit in the sum of \$2,300, and the filing of an insurance policy in the minimum amount of \$250,000/\$1,000,000 for bodily injury and property damage for each occurrence in the aggregate amount of

#12 In the matter of a proposed revocable consent authorizing Carlton Mews LLC to construct, maintain and use a fenced-in area, together with stoops, on the east sidewalk of Carlton Avenue, south of Willoughby Avenue, in the Borough of Brooklyn. The proposed revocable consent is for a term of ten years from the Date of Approval by the Mayor to June 30, 2019 and provides, among other terms and conditions, for compensation payable to the City according to the following schedule:

```
From the date of the approval to June 30, 2009 - 1,500/annum
For the period July 1, 2009 to June 30, 2010 - $1,545
For the period July 1, 2010 to June 30, 2011 - $1,590
For the period July 1, 2011 to June 30, 2012 - $1,635
For the period July 1, 2012 to June 30, 2013 - $1,680
For the period July 1, 2013 to June 30, 2014 - $1,725
For the period July 1, 2014 to June 30, 2015 - $1,770
For the period July 1, 2015 to June 30, 2016 - $1,815
For the period July 1, 2016 to June 30, 2017 - $1,860
For the period July 1, 2017 to June 30, 2018 - $1,905
For the period July 1, 2018 to June 30, 2019 - $1,950
```

the maintenance of a security deposit in the sum of \$7,500, and the filing of an insurance policy in the minimum amount of \$250,000/\$1,000,000 for bodily injury and property damage for each occurrence in the aggregate amount of \$100,000.

#13 In the matter of a proposed revocable consent authorizing The Jewish Community Center in Manhattan, Inc. to maintain and use bollards on the north sidewalk of Amsterdam Avenue west of West 76th Street and on the west sidewalk of West 76th Street north of Amsterdam Avenue, in the Borough of Manhattan. The proposed revocable consent is for a term of ten years from the Date of Approval by the Mayor to June 30, 2019 and provides, among other terms and conditions, for compensation payable to the City according to the following schedule:

From the Approval Date to June 30, 2019 - N/A

the maintenance of a security deposit in the sum of \$25,000, and the filing of an insurance policy in the minimum amount of \$250,000/ \$1,000,000 for bodily injury and property damage for each occurrence in the aggregate amount of \$100,000.

f11-m4

PROPERTY DISPOSITION

CITYWIDE ADMINISTRATIVE SERVICES

DIVISION OF MUNICIPAL SUPPLY SERVICES

AUCTION

PUBLIC AUCTION SALE NUMBER 09001 - Q AND R

NOTICE IS HEREBY GIVEN of a bi-weekly public auction of City fleet vehicles consisting of cars, vans, light duty vehicles, trucks, heavy equipment and miscellaneous automotive equipment to be held on Wednesday, March 4, 2009 (SALE NUMBER 09001-R). This auction is held every other Wednesday unless otherwise notified. Viewing is on auction day only from 8:30 A.M. until 9:00 A.M. The auction begins at 9:00 A.M.

NOTE: The auction scheduled for Wednesday, February 18, 2009 (SALE NUMBER 09001-Q) has been cancelled.

LOCATION: 570 Kent Avenue, Brooklyn, NY (in the Brooklyn Navy Yard between Taylor and Clymer Streets). A listing of vehicles to be offered for sale in the next auction can be viewed on our web site, on the Friday prior to the sale date at: http://www.nyc.gov/auctions

Terms and Conditions of Sale can also be viewed at this site. For further information, please call (718) 417-2155 or (718) 625-1313.

SALE BY SEALED BID

SALE OF: TWO YEAR CITYWIDE CONTRACT TO REMOVE AND/OR RECEIPT, AS REQUIRED, AND THE COMPLETE DESTRUCTION (OR RECYCLING TO PREVENT ILLICIT USE) OF USED BULLET AND/OR STAB-SLASH RESISTANT VESTS FROM ADDIT 1 2000 TO MA PCH 21 2011 APRIL 1, 2009 TO MARCH 31, 2011.

S.P.#: 09015

DUE: March 5, 2009

Use the following address unless otherwise specified in notice, to secure, examine or submit bid/proposal documents, vendor pre-qualification and other forms; specifications/ blueprints; other information; and for opening and reading of bids at date and time specified above.

DCAS, Division of Municipal Supply Services, 18th Floor
Bid Room, Municipal Building, New York, NY 10007. For sales proposal contact Gladys Genoves-McCauley (718) 417-2156 for information.

f20-m5

POLICE

OWNERS ARE WANTED BY THE PROPERTY CLERK DIVISION OF THE NEW YORK CITY POLICE DEPARTMENT.

The following listed property is in the custody, of the **Property Clerk Division without claimants**

Recovered, lost, abandoned property, property obtained from prisoners, emotionally disturbed, intoxicated and deceased persons; and property obtained from persons incapable of caring for themselves

Motor vehicles, boats, bicycles, business machines, cameras, calculating machines, electrical and optical property, furniture, furs, handbags, hardware, jewelry, photographic equipment, radios, robes, sound systems, surgical and musical instruments, tools, wearing apparel, communications equipment, computers, and other miscellaneous articles.

INQUIRIES

Inquiries relating to such property should be made in the Borough concerned, at the following office of the Property Clerk.

FOR MOTOR VEHICLES

(All Boroughs):

* College Auto Pound, 129-01 31 Avenue, College Point, NY 11354, (718) 445-0100 Gowanus Auto Pound, 29th Street and 2nd Avenue, Brooklyn, NY 11212, (718) 832-3852

Erie Basin Auto Pound, 700 Columbia Street, Brooklyn, NY 11231, (718) 246-2029

FOR ALL OTHER PROPERTY

* Manhattan - 1 Police Plaza, New York, NY
10038, (212) 374-4925.

* Brooklyn - 84th Precinct, 301 Gold Street,

Brooklyn, NY 11201, (718) 875-6675. Bronx Property Clerk - 215 East 161 Street, Bronx, NY 10451, (718) 590-2806.

Queens Property Clerk - 47-07 Pearson Place, Long Island City, NY 11101, (718) 433-2678.

Staten Island Property Clerk - 1 Edgewater Plaza, Staten Island, NY 10301, (718) 876-8484.

AUCTION

PUBLIC AUCTION SALE NUMBER 1153

NOTICE IS HEREBY GIVEN of a ONE (1) day public auction of unclaimed salvage vehicles, motorcycles automobiles, trucks, and vans. Inspection day is March 9, 2009 from 10:00 A.M. - 2:00 P.M.

Salvage vehicles, motorcycles, automobiles, trucks, and vans will be auctioned on March 10, 2009 at approximately 9:30

Auction will be held at the Erie Basin Auto Pound, 700 Columbia Street (in Redhook area of B'klyn., 2 blocks from

For information concerning the inspection and sale of these items, call the Property Clerk Division's Auction Unit information line (646) 610-4614.

☞ f25-m10

PROCUREMENT

"The City of New York is committed to achieving excellence in the design and construction of its capital program, and building on the tradition of innovation in architecture and engineering that has contributed to the City's prestige as a global destination. The contracting opportunities for construction/construction services and construction-related services that appear in the individual agency listings below reflect that committment to excellence."

CITY UNIVERSITY

SOLICITATIONS

Goods & Services

PURCHASE AND INSTALLATION OF A CONSOLIDATED SSR-3A-PB STERILIZER (AUTOCLAVE) - Competitive Sealed Bids -PIN# 00ITB9410006 – DUE 03-17-09 AT 3:00 P.M. – No substitutes, as well as dismantle, remove and discard an existing sterilizer. A mandatory site visit is scheduled for Wednesday, March 4, 2009 at 11:00 A.M. at 300 Jay Street,

f5-m4

Room P-406, Brooklyn, NY 11201. Please confirm your attendance with Marcella Lee, Purchasing Agent at (718) 473-8960 or via email at mlee@citytech.cuny.edu. To request a copy of this bid, email your request along with documented proof that you are an authorized dealer to purchasing@citytech.cuny.edu. Include the above PIN number and "Bid Request for Sterilizer (Autoclave)" in the subject line. You may also fax your request to the number listed below. Requests must include your name, company name, address, telephone/fax numbers, and email address as well as dealership status, otherwise a bid package will not be sent. PHONE REQUESTS WILL NOT BE ACCEPTED. Bid packages must be requested no later than 5:00 P.M. on March 2, 2009. Packages will not be available after this date. All bid packages will be emailed unless requested to be mailed and requester supplies its courier's number. Bid package will then be sent overnight. The College cannot accept bids sent late, by fax or via email.

Use the following address unless otherwise specified in notice, to secure, examine or submit bid/proposal documents, vendor pre-qualification and other forms; specifications/ blueprints; other information; and for opening and reading of bids at date and time specified above. College of Technology, Purchasing Office, 25 Chapel Street,

11th Floor, Brooklyn, NY 11201.

Marcella Lee, Tel: (718) 473-8960; Fax: (718) 473-8997, mlee@citytech.cuny.edu or purchasing@citytech.cuny.edu.

CITYWIDE ADMINISTRATIVE **SERVICES**

DIVISION OF MUNICIPAL SUPPLY SERVICES

■ SOLICITATIONS

Goods

TABLES, EXAMINATION MEDICAL – Competitive Sealed Bids – PIN# 8570900693 – DUE 03-23-09 AT 10:30

- HOLOGRAPHIC LAMINATED POUCHES FOR DOT - Competitive Sealed Bids - PIN# 8570900607 - DUE 03-23-09 AT 10:30 A.M.
- KIT, FIRST AID Competitive Sealed Bids PIN# 8570900370 DUE 03-23-09 AT 10:30 A.M.
 FORKLIFTS, VARIOUS SIZES DCAS Competitive Sealed Bids PIN# 8570900667 DUE 03-12-09 AT 10:30

Use the following address unless otherwise specified in notice, to secure, examine or submit bid/proposal documents, vendor pre-qualification and other forms; specifications/ blueprints; other information; and for opening and reading of bids at date and time specified above.

Department of Citywide Administrative Services Jeanette Megna (212) 669-8610.

€ f25

AWARDS

Goods

UMLIMITED LICENSE DEPLOYMENT: VI3, VCMS M AND A - DOITT – Intergovernmental Purchase – PIN# 8570900668 – AMT: \$9,466,818.89 – TO: A S A P Software Express, 850 Asbury Dr., Buffalo Grove, IL 60089. NYS Contract #PT60291.

Suppliers wishing to be considered for a contract with the Office of General Services of New York State are advised to contact the Procurement Services Group, Corning Tower Room 3711, Empire State Plaza, Albany, NY 12242 or by phone: 518-474-6717.

■ VENDOR LISTS

Goods

ACCEPTABLE BRAND LIST – In accordance with PPB Rules, Section 2-05(c)(3), the following is a list of all food items for which an Acceptable Brands List has been

- Mix, Biscuit AB-14-1:92 Mix, Bran Muffin AB-14-2:91 Mix, Corn Muffin AB-14-5:91
- Mix, Pie Crust AB-14-9:91 Mixes, Cake AB-14-11:92A

- Mix, Egg Nog AB-14-11:92A Mix, Egg Nog AB-14-19:93 Canned Beef Stew AB-14-25:97 Canned Ham Shanks AB-14-28:91 Canned Corned Beef Hash AB-14-26:94
- 10. Canned Boned Chicken AB-14-27:91 11. Canned Corned Beef AB-14-30:91
- 12. Canned Ham, Cured AB-14-29:91
- 13. Complete Horse Feed Pellets AB-15-1:92 14. Canned Soups - AB-14-10:92D
- 15. Infant Formula, Ready to Feed AB-16-1:93
- 16. Spices AB-14-12:95 17. Soy Sauce - AB-14-03:94
- 18. Worcestershire Sauce AB-14-04:94

Application for inclusion on the above enumerated Acceptable Brand Lists for foods shall be made in writing and addressed to: Purchase Director, Food Unit, Department of Citywide Administrative Services, Division of Municipal Supply Services, 1 Centre Street, 18th Floor, New York, NY 10007. (212) 669-4207.

EQUIPMENT FOR DEPARTMENT OF SANITATION -

In accordance with PPB Rules, Section 2.05(c)(3), an acceptable brands list will be established for the following equipment for the Department of Sanitation:

- A. Collection Truck Bodies
- B. Collection Truck Cab Chassis
- C. Major Component Parts (Engine, Transmission, etc.)

Applications for consideration of equipment products for inclusion on the acceptable brands list are available from: Vendor Relations, Department of Citywide Administrative Services, Division of Municipal Supply Services, 1 Centre Street, 18th Floor, New York, NY 10007. (212) 669-8610.

OPEN SPACE FURNITURE SYSTEMS - CITYWIDE – ${\rm In}$ accordance with PPB Rules, Section 2.05(c)(3), an Acceptable Brands List, #AB-17W-1:99, has been established for open space furniture systems.

Application for consideration of product for inclusion on this acceptable brands list shall be made in writing and addressed to: Vendor Relations, Department of Citywide Administrative Services, Division of Municipal Supply Services, 1 Centre Street, 18th Floor, New York, NY 10007, (212) 669-8610.

j4-jy17

OFFICE OF EMERGENCY **MANAGEMENT**

■ INTENT TO AWARD

 $Goods \ \& \ Services$

VIRTUAL REALITY SIMULATOR - Negotiated Acquisition – PIN# 017CIMS07001 – DUE 03-12-09 AT 12:00 P.M. – The New York City Office of Emergency Management (OEM) intends to enter into a negotiated acquisition extension contract with Environmental Tectonics Corporation in order to complete the original scope of services. OEM has determined that there is a compelling need to extend a contract beyond the cumulative 12-month limit. There is no additional funding. The contract term will be from 10/1/08

Use the following address unless otherwise specified in notice, to secure, examine or submit bid/proposal documents, vendor pre-qualification and other forms; specifications/ blueprints; other information; and for opening and reading of bids at date and time specified above. Office of Emergency Management, 165 Cadman Plaza East Brooklyn, NY 11201. Erika Yan (718) 422-4845 eyan@oem.nyc.gov

f24-m2

ENVIRONMENTAL PROTECTION

BUREAU OF WASTEWATER TREATMENT

■ SOLICITATIONS

Services (Other Than Human Services)

RENTAL OF (2) 2.0 MEGA WATTS 4160 VOLT GENERATORS AT RED HOOK WPCP - Negotiated Acquisition - PIN# 826091218GEN - DUE 03-16-09 AT 4:00 P.M. – DEP intends to enter into a Negotiated Acquisition with Eaton Corporation for Project 1218-GEN: Rental of (2) 2.0 Mega Watts 4160 Volt Generators at Red Hook WPCP. A compelling reason exists to extend a contract one or more times beyond the permissible cumulative 12-month limit, and the ACCO has determined that the proposed term of the extension is the minimum time necessary to meet the need. Under DEP contract 1144-GEN Eaton Corporation was responsible for the installation and rental of the two emergency generators since 2005. The two (2) Emergency Generators are connected to the Plant's power distribution Switchgear and underground Fuel Tanks. Removal of these Emergency Generators would leave the Plant without emergency generator power for at least ten (10) months before similar equipment could be installed. This would be in violation of SPEDES permit compliance. The service provided by the existing rental of the two (2) Generators must continue without disruption. Presently, NYPA is installing two (2) permanent emergency diesel Generators and soon as this work is completed, the rental of these Generators will be terminated. Any firm which believes it can also provide the required service in the future is invited to so, indicated by letter which must be received no later than March 16, 2009 at 4:00 P.M. at: Department of Environmental Protection, Agency Chief Contracting Officer, 59-17 Junction Blvd., 17th Floor, Flushing, New York 11373, Attn: Ms. Debra Butlien, (718) 595-3423, DButlien@dep.nyc.gov.

☞ f25-m3

FINANCIAL INFORMATION SERVICES **AGENCY**

CONTRACTS UNIT

■ INTENT TO AWARD

Services (Other Than Human Services)

PERPETUAL LICENSE AND SOFTWARE MAINTENANCE AGREEMENT - Sole Source - Available only from a single source - PIN# 12710EX00001 -

DUE 03-02-09 AT 10:00 A.M. – Perpetual License and Software Maintenance Agreement with BMC Software, Inc., 2101 Citywest Boulevard, Houston, TX 77042. Software is proprietary to the vendor. Any other vendor that can provide this software maintenance is encouraged to reply to this notice on intent to award.

 $\it Use\ the\ following\ address\ unless\ otherwise\ specified\ in$ notice, to secure, examine or submit bid/proposal documents, vendor pre-qualification and other forms; specifications/ blueprints; other information; and for opening and reading of bids at date and time specified above.

Financial Information Services Agency, 450 West 33rd Street, 4th Floor, New York, NY 10001-2603.

Robert Aboulafia (212) 857-1516, raboulafia@fisa.nyc.gov

HEALTH AND HOSPITALS CORPORATION

The New York City Health and Hospitals Corporation is regularly soliciting bids for supplies and equipment at its Central Purchasing Offices, 346 Broadway, New York City, Room 516, for its Hospitals and Diagnostic and Treatment Centers. All interested parties are welcome to review the bids that are posted in Room 516 weekdays between 9:00 a.m. and 4:30 p.m. For information regarding bids and the bidding process, please call (212) 442-3863.

HOMELESS SERVICES

AWARDS

TIER II SHELTER - Competitive Sealed Proposals -Judgment required in evaluating proposals -PIN# 071-09S-03-1322 – AMT: \$8,696,156.00 – TO: Women-In-Need, 115 West 31st Street, New York, NY 10001.

- OIT CONSULTING SERVICES Competitive Sealed Bids - PIN# 071-08S-02-1227 - AMT: \$570,320.00 -TO: Enherent Corporation, 33 Wood Avenue South, Suite 400, Iselin, New Jersey 08830.
- HOMELESS PREVENTION SERVICES BP/City Council Discretionary - PIN# 071-09S-03-1352 -AMT: \$50,000.00 - TO: Community Service Society, Inc., 105 East 22nd Street, Room 409, New York, NY 10016.
- ARCHITECTURAL AND ENGINEERING **CONSULTANTS** - Competitive Sealed Proposals -Judgment required in evaluating proposals -PIN# 071-09\$-02-1331 - AMT: \$1,000,000.00 - TO: Stephen B. Jacobs, PC, 381 Park Avenue, New York, NY 10016.
- AFTER-SCHOOL PROGRAM/REC Competitive Sealed Bids - PIN# 071-09S-01-1328 - AMT: \$100,000.00 -TO: HAI (Hospital Audiences, Inc.), 548 Broadway, 3rd Floor, New York, NY 10012-3912.

OFFICE OF CONTRACTS AND PROCUREMENT

SOLICITATIONS

Human/Client Service

TRANSITIONAL RESIDENCES FOR HOMELESS/ DROP-IN CENTERS - Competitive Sealed Proposals -Judgment required in evaluating proposals PIN# 071-00S-003-262Z - DUE 06-25-10 AT 10:00 A.M. -The Department of Homeless Services is soliciting proposals from organizations interested in developing and operating transitional residences for homeless adults and families including the Neighborhood Based Cluster Residence and drop-in centers for adults. This is an open-ended solicitation; there is no due date for submission.

Use the following address unless otherwise specified in notice, to secure, examine or submit bid/proposal documents, vendor pre-qualification and other forms; specifications/ blueprints; other information; and for opening and reading of bids at date and time specified above. Department of Homeless Services, 33 Beaver Street, 13th Floor, New York, NY 10004. Marta Zmoira (212) 361-0888, mzmoira@dhs.nyc.gov

j12-24

HOUSING AUTHORITY

SOLICITATIONS

 $Goods \ \& \ Services$

STENOGRAPHIC/TRANSCRIPTION SERVICES Request for Proposals – PIN# NYCHA2 – DUE 03-20-09 AT 4:00 P.M.

Use the following address unless otherwise specified in notice, to secure, examine or submit bid/proposal documents, yendor pre-qualification and other forms; specifications/ blueprints; other information; and for opening and reading of bids at date and time specified above.

Housing Authority, 250 Broadway, 9th Floor, New York, NY 10007, David Littman (212) 776-5226, dave.littman@nycha.nyc.gov

f23-27

PARKS AND RECREATION

CAPITAL PROJECTS DIVISION

■ INTENT TO AWARD

Construction Related Services

RECONSTRUCTION OF THE MULTI-PURPOSE ATHLETIC FIELD AT ASPHALT GREEN - Sole Source -Available only from a single source - PIN# 8462008M286C01 – DUE 03-04-09 AT 4:00 P.M. – Department of Parks and Recreation, Capital Projects Division intends to enter into sole source negotiations with Asphalt Green, a not-for-profit organization, to provide construction services for the reconstruction of the multi-purpose athletic field and track at

Any firms that would like to express their interest in providing services for similar projects in the future may do so. All expressions of interest must be in writing to the address listed here and received by March 4, 2009. You may join the City Bidders list by filling out the "NYC-FMS Vendor Enrollment Application" available on-line at "NYC.gov/selltonyc" and in hard copy by calling the Vendor Enrollment Center at (212) 857-1680.

Asphalt Green, located on East 90th Street between York

Avenue and the F.D.R. Drive, Borough of Manhattan.

Use the following address unless otherwise specified in notice, to secure, examine or submit bid/proposal documents, vendor pre-qualification and other forms; specifications/ blueprints; other information; and for opening and reading of bids at date and time specified above.

Parks and Recreation, Limited Center, Room 61Flushing Meadows-Corona Park, Flushing, NY 11368. Grace Fields-Mitchell (718) 760-6687, grace.fieldsmitchell@parks.nyc.gov

Olmsted Center, Room 61, Flushing Meadows-Corona Park, Flushing, NY 11368.

SCHOOL CONSTRUCTION AUTHORITY

CONTRACT ADMINISTRATION

SOLICITATIONS

Construction / Construction Services

 $\label{eq:player} \textbf{PLAYGROUND REDEVELOPMENT} - \text{Competitive}$ Sealed Bids – PIN# SCA09-12425D-1 – DUE 03-16-09 AT 11:00 A.M. - Non-refundable bid document charge: \$100.00, certified check or money order only. Make payable to the New York City School Construction Authority. Bidders must be pre-qualified by the SCA, (718) 472-8360.

Use the following address unless otherwise specified in notice, to secure, examine or submit bid/proposal documents, vendor pre-qualification and other forms; specifications/ blueprints; other information; and for opening and reading of bids at date and time specified above.

School Construction Authority, 30-30 Thomson Avenue, Plans Room Window, Room #1046, Long Island City, NY 11101. Kevantae Idlett (718) 472-8360, kidlett@nycsca.org

f24-m2

Construction Related Services

EXTERIOR MASONRY/PARAPETS - Competitive Sealed Bids - PIN# SCA09-12138D-1 - DUE 03-10-09 AT 10:30 A.M. – PS 184 (Queens) - Exterior Masonry/Parapets. Project Range: \$2,150,000,00 - \$2,270,000,00, Non-refundable bid document charge: \$100.00, certified check or money order only. Make payable to the New York City School Construction Authority. Bidders must be pre-qualified by the SCA, (718) 752-5868.

Use the following address unless otherwise specified in notice, to secure, examine or submit bid/proposal documents, vendor pre-qualification and other forms; specifications/ blueprints; other information; and for opening and reading of bids at date and time specified above.

School Construction Authority, 30-30 Thomson Avenue, 1st Floor, Long Island City, NY 11101. Judith Walker (718) 752-5868, jwalker@nycsca.org

f19-25

Services (Other Than Human Services)

INDUSTRIAL AND ENVIRONMENTAL HYGIENE **SERVICES** – Competitive Sealed Proposals PIN# SCA09-00054R - DUE 03-06-09AT 2:00 P.M. - Forspecial investigative and emergency investigation consulting for various schools throughout New York City.

Proposal will be accepted from the following firms: Ysrael A. Seinuk, P.C.; Leadbusters, Inc. d/b/a ALC Environmental; Ensign Engineering, P.C.; Hi-Tech Systems Inc; Yu and Associates, Inc. d/b/a Yu and Associates Engineers, P.C.; Gymo Architecture Eng. and Land Surveying; O'Brien and Gere; Camp Dresser and McKee (CDM), Inc.; Henningson, Durham and Richardson PC; Dewberry-Goodkind, Inc.; Earth Tech Northeast, Inc.; Edwards and Kelcey Engineers, Inc.; AECOM USA, Inc.; FPM Engineering Group, P.C.; Fuss and O'Neill; Gannett Fleming Engineers and Architects; H2M Group; Hatch Mott MacDonald Consulting Engineers; MACTEC Engineering and Consulting; The RBA Group - New York; The Shaw Group Inc.; Tectonic Engineering and Surveying Consultant

Use the following address unless otherwise specified in notice, to secure, examine or submit bid/proposal documents, vendor pre-qualification and other forms; specifications/ blueprints; other information; and for opening and reading of bids at date and time specified above. School Construction Authority, 30-30 Thomson Avenue, 1st Floor, Long Island City, New York 11101. Nacardie Louis (718) 752-5851, nlouis@nycsca.org

f19-25

CONTRACT SECTION

■ SOLICITATIONS

Construction Related Services

EXTERIOR MASONRY AND ROOF REPLACEMENT -Competitive Sealed Bids - PIN# SCA09-12150D-1 -DUE 03-09-09 AT 11:00 A.M. - PS 119 (Bronx). Project Range: \$3,460,000.00 to \$3,643,000.00. Non-refundable bid document charge: \$100.00.

Use the following address unless otherwise specified in notice, to secure, examine or submit bid/proposal documents, vendor pre-qualification and other forms; specifications/ blueprints; other information; and for opening and reading of bids at date and time specified above.

School Construction Authority, 30-30 Thomson Avenue, First Floor, Long Island City, NY 11101. Ricardo Forde (718) 752-5288, rforde@nycsca.org

f20-26

TRANSPORTATION

BRIDGES

■ SOLICITATIONS

Construction / Construction Services

REHABILITATION OF BROOKLYN BRIDGE -Competitive Sealed Bids – PIN# 84108BKBR344 -DUE 04-21-09 AT 11:00 A.M. - Contract Documents available during the hours of 9:00 A.M. - 3:00 P.M. ONLY. Brooklyn Bridge Rehabilitation of Approach Spans and Ramps and Painting of the Entire Bridge in the Boroughs of Manhattan and Brooklyn contract No. BRC270 C/P. Together with all work incidental thereto. This Project is Federally Aided and is subject to the provision of Title 23, U.S. code, as amended, and applicable New York State Statutes. In compliance with these provisions the minimum wages to be paid laborers and mechanics are included in wage schedules that are set out in the bid proposal.

Disadvantaged Business Enterprises (DBE) will be afforded full opportunity to submit bids and the City of New York hereby notifies all bidders that it will affirmatively insure that any contract entered into pursuant to this advertisement will be awarded to the lowest responsible bidder without discrimination on the basis of race, color, sex, sexual orientation, national origin, age or place of residence. Prospective bidder's attention is also directed to the requirements of schedule "H" in the proposal concerning DBE participation in the contract. The schedule of proposed DBE participation is to be submitted by the apparent low bidder within 10 business days after the date of opening of bids.

Non-compliance with the 10 day submittal requirement, the stipulations of Schedule "H" or submittal of bids in which any of the prices for lump sum or unit items are significantly unbalanced to the potential detriment of the Department may be cause for a determination of non-responsiveness and the rejection of the bid. The award of this contract is subject to the approval of the New York State Department of Transportation and the Federal Highway Administration.

This Contract is subjected to Apprenticeship Program Requirement as described in the Solicitation Materials.

Contract Document will be available starting February 25, 2009 and ending April 2, 2009. A Pre-Bid Meeting (Optional) will be held on March 25, 2009 at 10:00 A.M. at 2 Rector Street, 8th Floor Conference Room, NY, NY. A deposit of \$100.00 in the form of a certified check or money order made payable to New York City Department of Transportation is required to obtain Contract Bid/Proposal Documents. NO CASH ACCEPTED. Refund will be made only for Contract Bid/Proposal Documents that are returned in its original condition within 10 days after bid opening. Any persons delivering bid documents must enter the building through 220 Church Street, New York, NY. Due to increased building security bidders should allow extra time and ensure that proper photo identification is available upon request. Please ensure that your company's address, telephone and fax numbers are submitted by your company (or messenger service) when picking up contract documents. For additional information please contact Walter Kulczycki P.E. at (212) 788-1928. Vendor Source ID#: 58265.

B.I.N. 2-24001-9 and 2-26786-0 NYSDOT.P.I.N. NO. X751.06 Fed. Aid Project No. L1C0/L050-X751-063

Use the following address unless otherwise specified in notice, to secure, examine or submit bid/proposal documents, vendor pre-qualification and other forms; specifications/ blueprints; other information; and for opening and reading of bids at date and time specified above.

Department of Transportation, Contract Management Unit, Office of the Agency Chief Contracting Officer, 40 Worth Street Room 824A, New York, NY 10013. Window Bid (212) 442-7565.

AGENCY RULES

BUILDINGS

■ NOTICE

NOTICE OF ADOPTION OF RULE

 $\begin{tabular}{ll} \textbf{NOTICE IS HEREBY GIVEN,} pursuant to the authority \\ \end{tabular}$ vested in the Commissioner of the Department of Buildings by Section 643 of the New York City Charter and in accordance with Section 1043 of the Charter, that the Department of Buildings hereby adopts the amendments to section 32-03 of Title 1 of the Official Compilation of the Rules of the City of New York, regarding periodic inspections of exterior walls and appurtenances.

This rule was first published on November 13, 2008 and a public hearing thereon was held on December 15, 2008.

Dated: February 17, 2009 New York. New York Commissioner

Robert D. LiMandri

Section 32-03 of Title 1 of the Rules of the City of New York is amended to read as follows:

§ 32-03 Periodic Inspection of Exterior Walls and Appurtenances of Buildings.

(a) Definitions.

Acceptable report. A technical examination report filed by a Qualified Exterior Wall Inspector that meets the requirements of the Administrative Code and this rule as <u>determined by the Department. A report shall be deemed</u> filed with the Department only when it has been submitted to, received, reviewed, and accepted by the Department.

Amended report. A technical examination report filed by a Qualified Exterior Wall Inspector who certifies that the unsafe conditions reported in the initial report have been repaired and that no unsafe conditions exist at the building.

Critical examination. [The term "critical examination" shall mean an] An examination conducted to review the exterior of a building and all parts thereof to determine whether the exterior walls (façades) and the appurtenances thereto are either safe, unsafe, or safe with a repair and maintenance program and whether, in the judgment of a [Registered Architect or Professional Engineer] Qualified Exterior Wall Inspector, they require remedial

Filing window. The two-year period during which a report for a particular building may be filed without penalty.

Qualified Exterior Wall Inspector (hereinafter "QEWI"). A qualified exterior wall inspector as defined in section 101-07 of the rules of the department.

Report filing cycle. The five-year time interval established by the Commissioner for the filing of each successive report for each successive critical examination of every building subject to the requirements of Article 302 of <u>Title 28 of the Administrative Code.</u>

Safe. [The term "safe" shall mean a] \underline{A} condition of a building wall, any appurtenances thereto or any part thereof not requiring repair or maintenance to sustain the structural integrity of the exterior of the building and that will not become unsafe during the next five years.

Safe with a repair and maintenance program (hereinafter "SWARMP"). [The term "safe with a repair and maintenance program" shall mean a] A condition of a building wall, any appurtenances thereto or any part thereof that is safe at the time of inspection, but requires repairs or maintenance during the next five years in order to prevent its deterioration [during that five year period] into an unsafe condition <u>during that five-year period</u>.

[Standard reporting period. The term "standard reporting period" shall mean the time interval established by the Commissioner of Buildings for the filing of each successive report for each successive critical examination of every building subject to the requirements of Local Law 10 for the Year 1980 as amended by Local Law 11 for the Year $\,$

Staggered inspection cycle. The separate time intervals for filing reports of critical examinations as determined by the last digit of the building's block number, beginning February 21, 2010, and continuing thereafter for each subsequent report filing cycle.

Subsequent report. A technical examination report that is filed by a QEWI after an acceptable report in order to change the status of the building for that report filing cycle to reflect changed conditions.

Unsafe condition. [The term "unsafe condition" shall mean a] \underline{A} condition of a building wall, any appurtenances thereto, or any part thereof that is [dangerous] hazardous to persons or property and requires prompt [remedial action] repair. In addition, any condition [which] that was reported as [safe with a repair and maintenance program] SWARMP in [an earlier] a previous report and [which] that is not corrected at the time of the current inspection shall be reported as an unsafe condition.

(b) Critical examinations.

(1) [Requirements] Periodic inspection requirements.[(i)] In order to maintain a building's exterior walls and appurtenances thereto in a safe condition, and in accordance with [§27-129] Article 302 of Title 28 of the Administrative Code, a critical examination of all parts of all exterior walls and any appurtenances thereto_[shall be conducted at periodic intervals, which are at least once every five years, of all existing buildings or buildings hereafter erected that are greater than six stories in height] of all existing buildings greater than six stories in height or buildings hereafter erected that are greater than six stories in height, except for those parts of any exterior wall [which] that are less than twelve inches (305 millimeters) from the exterior wall of an adjacent building, shall be conducted at periodic intervals.

[(ii) The second critical examination shall be conducted within two years after February 21, 1985 for all buildings covered by the first examination cycle. The initial critical examination for any building erected subsequent to February 21, 1982 shall be conducted in the fifth year following the erection or installation of any exterior walls and/or enclosures. Subsequent critical examinations shall be conducted within five years from the previous examination.

(iii) Regarding buildings in existence on March first, nineteen hundred ninety-eight, initial critical examinations of exterior walls or parts thereof and any appurtenances thereto which were not subject to such examinations under the provisions of paragraph (i) of subdivision (1) of section (b) of these rules in effect prior to March first, nineteen hundred ninety-eight, and which did not have a critical examination for which a report was filed prior to February twenty-first, nineteen hundred ninety-seven, shall be conducted prior to March first, two thousand.]

(2) Inspection procedures.

(i) Before any exterior wall for any building is critically examined, the [Registered Architect or Licensed Professional Engineer (hereinafter referred to as "professional")] QEWI [employed by] retained by or on behalf of the owner of the building shall carefully review the most recent report and any [previous] available previous reports. The [Buildings] Department will maintain a file of such reports submitted in conformance with [§27-129] the law in effect prior to July 1, 2008 and with Article 302 of Title 28 of the New York City Administrative Code, and furnish copies upon payment of fees set forth in [§26-214] the rules of the Department.

(ii) Such examination shall be conducted and witnessed by or under the supervision of a [professional] QEWI retained by or on behalf of the owner of the building. It shall be done to the best of his/her knowledge and belief.]

(iii) The [professional] \underline{QEWI} shall determine methods employed in the examination, but he/she need not be physically present at the location where the examination is made. Under the [professional's] QEWI's supervision, technicians, tradesmen, contractors, and engineers-in-training may be delegated selected inspection tasks. These individuals need not be in [his/her] the QEWI's

(iv) The methods used to examine the building shall permit a complete inspection of same. Except as herein required, the use of a scaffold or other observation platform is preferred, but the [professional] QEWI may use other methods of inspection as he/she deems appropriate. A physical examination from a scaffold or other observation platform is required for a representative sample of the exterior wall. The [professional] QEWI shall determine what constitutes a representative sample. The representative sample [must] shall include at least one physical examination along a path from grade to top of an exterior wall on a street front using at least one scaffold drop or other observation platform configuration, including all setbacks.

(v) The known history of the building, the nature of the materials used and the conditions observed will dictate the extent of the critical examination.

The [registered architect or licensed professional engineer] QEWI shall utilize a professional standard of care to [detect] assess the building's condition, including splitting or fracturing of terra cotta on buildings, cracking of masonry and brick work in brick faced buildings, loosening of metal anchors and supports, water entry, movement of lintel angles, [etc.,] and shall ascertain the cause of these and such other conditions detected. The [professional] QEWI shall order any special or additional inspections and/or tests that may be required to support investigations and to determine the causes of any defects.

The removal of portions of the façade in order to facilitate the performance of tests may require a permit from the Landmarks Preservation Commission.

(vi) During the course of the critical examination, photographs shall be taken and/or sketches made to properly document the location of all conditions observed that are either unsafe or [safe with a repair and maintenance program]SWARMP. (vii) Upon discovery of any unsafe condition the [professional] \underline{QEWI} shall immediately notify the [Borough Commissioner] Department and the owner of the building by letter or by fax, in a form and manner as provided by the Department.

(3) Report requirements.

(i) The [professional] QEWI shall submit to the [Commissioner] <u>Department</u> and to the [Owner] owner of the building a written report as to the result of [such] the critical examination, clearly documenting all conditions [not classified as safe] and stating that the inspection was performed and completed in accordance with the [New York City] Administrative Code and this rule. A separate report must be prepared and filed for each building, even if it shares a Block and Lot number with other structures.

(ii) Technical information in the report shall adhere to and follow the sequence and the labeling of the report requirements as listed in paragraph (iii) of this subdivision, and shall be provided on such forms and in such format as the Department shall require. Additional information may be provided. All letters (A - P) shall be listed in the report. If a requirement is not applicable, this shall be indicated on the report under the relevant letter. (iii) The report shall include[:] an executive overview that shall consist of a summary of findings and recommendations, a concise statement of the scope of the inspection and findings, the conclusions and recommendations and a determination as to whether the building is categorized as "safe," "SWARMP," or "unsafe." The report shall also include, but shall not be limited to: (A) The address, any a.k.a. addresses, Block and Lot number, the Building Identification Number ("BIN"), the landmark status of the building, the location from the nearest cross street, and [Block and Lot numbers] a copy of the Property Profile Overview from the Buildings Information System ("BIS") found on the Department's website; (B) [The landmark status of the building;

 $(\ensuremath{\mathrm{C}})\ensuremath{\mathrm{J}}$ The name, mailing address and telephone number of the owner of the building[, his agent or the person in charge, possession or control of the building], or, if the owner is not an individual, the name, mailing address, telephone number, position/title of a principal of the owner;

 (\underline{C}) [The] \underline{A} description of the building, including the number of stories, height, plan dimensions, Certificate of Occupancy number if available, usage, and age and type of exterior wall construction;

[(b)] (D) [Brief history]A detailed description of any settlements, repairs, or revisions to exterior enclosures since the previous report, if available; (E) A detailed description of the procedures used in making the critical examination;

(F) A detailed description of [the]:

[(D)

1. The extent and location of all physical examinations performed; 2. The names, addresses, telephone numbers, and license or registration numbers for riggers and other consultants 3. A location diagram of a discernable scale and with a north arrow, indicating the main entrance and nearest cross street and locations and dates of close-up inspections; and

4. Dates of the start and completion of the critical examination;

A report of all conditions observed, including[significant]: 1. Significant deterioration and any movement [observed]detected; $\underline{2}$. [as well as a] \underline{A} statement concerning the apparent water-tightness of the exterior surfaces; [, and the deleterious effect of exterior appurtenances, including exterior fixtures, flagpoles, signs, parapets, copings, guard rails, window frames (including hardware and lights), window guards, window air conditioners, flower boxes, etc.1 3. [The report shall classify]A classification of each [such] condition as safe, unsafe or [safe with a repair and maintenance program] SWARMP;

4. The deleterious effect, if any, of exterior

appurtenances, including exterior

fixtures, flagpoles, signs, parapets,

copings, guard rails, window frames (including hardware and lights), window guards, window air conditioners, flower boxes, and communications equipment. The condition of window air conditioners may not be designated as SWARMP; and 5. If the classification of the building is "safe," all conditions noted during examination that require monitoring and/or routine maintenance, including, but not limited to, minor rusting at joints and repair of flashing at cant strip.

(H) [The] An analysis of the causes of the [reported] conditions[;] reported as unsafe or SWARMP;

(I) The status of the exterior maintenance;

[(J) Comparison of observed conditions with conditions observed during previous examinations, including status of the repairs or maintenance performed with respect to the prior conditions;

(K) Recommendations for repairs or maintenance, if appropriate, including the recommended time frame for same to be performed;

(L) Date of start and completion of the critical examination; (M) The seal and signature of the professional under whose supervision the critical examination was performed shall be on the written report;

(N) If there are no unsafe conditions and no conditions that are safe with a repair and maintenance program, then the building shall be classified as safe;

(O) If there is at least one unsafe condition, then the building shall be classified as unsafe;

(P) If there is (are) a(ny) condition(s) that is (are) safe with a repair and maintenance program and there are no unsafe conditions, then the building shall be classified as safe with a repair and maintenance program;

(Q) The professional shall not file a report of the same condition that is safe with a repair and maintenance program for the same building for two consecutive filing periods. Unless the professional certifies to the correction of all conditions identified in the earlier report as requiring repair the building shall be classified as unsafe;

(R) Photographs and/or sketches documenting the location of any conditions that are either unsafe or safe with a repair and maintenance program;

(S) A statement by the professional indicating which repairs and/or maintenance require the obtaining of work permits prior to their commencement.]

(J) A comparison of currently observed conditions with conditions observed during the previous report filing cycle examinations, including the status of the repairs or maintenance performed with respect to the prior conditions. The following shall be listed in the comparison:

1. Work permit numbers relating to façade repairs, including permits for sheds;

2. Job numbers and sign-off dates for any façade related jobs; and 3. Violation numbers of any open Environmental Control Board ("ECB") façade violations;

(K) Detailed recommendations for repairs or maintenance of SWARMP items, including:

1. The recommended time frame for such repairs or maintenance to be performed, which shall indicate the date by which the work shall be performed (MM/YYYY) to prevent the conditions from becoming unsafe and not the date on which work is planned or scheduled;

2. Time frames of less than one (1) year, "ASAP," or "immediately," shall not be accepted.

(L) A list and description of the work permits required to accomplish the necessary work. If no work permits will be required, the reason shall be indicated;

1. Photographs of at least one view of the entire street front elevation for all reports regardless of the building's filing condition, and photographs and sketches documenting the location of any conditions that are either unsafe or SWARMP. Photographs shall be at least " x 5" (76mm x 127mm) in size, unle otherwise requested by the Department. 2. The page/sheet size for attachments shall not exceed 11" x 17" (280mm x 430mm).

(N) The classification of the building for the current report filing cycle, as determined by the following guidelines:

1. If there are no unsafe conditions and no conditions that are SWARMP, then the building shall be classified as safe; 2. If there is at least one unsafe condition, then the building shall be classified as unsafe.

3. If there is at least one condition that is SWARMP and there are no unsafe conditions, then the building shall be classified as SWARMP. A report may not be filed describing the same condition at the same location as SWARMP for two consecutive report filing cycles. The QEWI shall certify that all of the conditions identified in the previous report as requiring repair have been corrected or the building shall be classified as unsafe;

(O) The seal and signature of the QEWI under whose supervision the critical examination was performed.

(P) Appendices.

ground floor exit door, caulking exterior

[(4) Report filing requirements.

(i) Any building existing as of the date of the passage of Local Law 10 of 1980 shall file a report of the second examination of the building's exterior walls and appurtenances thereto no sooner than February 21, 1985 and no later than February 21, 1987, and thereafter no sooner or no later than February 21 of each fifth subsequent year.

related violations

1. BIS Property Profile Overview

2. ECB facade violation summary

3. ECB violation details for any facade-

4. BIS Document Overview for facade-

related alteration and shed applications

(ii) Any building of which the erection or installation of any exterior wall or enclosures reached a height greater than six stories or for which a Temporary Certificate of Occupancy or Certificate of Occupancy was received prior to January 1. 1983 shall be required to file a report no later than February 21, 1987, and thereafter no later than February 21 of each fifth subsequent year.

(iii) Any other building of which the erection or installation of any exterior wall or enclosures reaches a height greater than six stories shall be required to file an initial report five years from the date when such height is obtained, and thereafter a report each subsequent fifth year; however, such initial report shall be filed no later than five years from the date a Temporary Certificate of Occupancy, or Certificate of Occupancy, whichever is sooner, is received. However, if the date reached five years from such issuance falls between the standard reporting periods, the filing shall be made during the first standard reporting period following the five-year date.

(iv) Persons or entities wishing to perform the critical examinations of and the report filing for the exterior walls referenced in Section (b) (1) (iii) of these rules in conjunction with the critical examinations of, and the report filing for the exterior walls otherwise scheduled for critical examinations and report filing from February twenty-first, two thousand until February twenty-first, two thousand two may perform such combined critical examinations and file such combined reports no earlier than February twenty-first, nineteen hundred ninety-nine and no later than March first, two thousand.

(v) Each written report shall be accompanied by a signed statement by the owner of the building acknowledging receipt of a copy of it and acknowledging awareness of the required repairs and/or maintenance, if any, and the time frame for

(vi) Each written report shall be submitted in original and in microfilm form to the appropriate Borough Office of the Department of Buildings. It shall be accompanied by an Exterior Periodic Inspection Report Form in triplicate, one copy of which may be retained by the applicant.]

(4) Report filing requirements.

(i) The requirements of this rule shall apply to all buildings with exterior walls or parts thereof that are greater than six stories in height, including the basement, but not the cellar, as defined in the building code, regardless of the information in the Certificate of Occupancy. The Commissioner shall determine which additional buildings are required to file in accordance with this rule.

(ii) Buildings required to file a report shall do so once during each five-year report filing cycle established by the Department. The next complete report filing cycle, cycle seven, runs from February 21, 2010 to February 20, 2015.

(iii) An acceptable report shall be filed within the applicable two-year filing window to avoid a late filing penalty, except for cycle seven, during which the applicable filing window shall be:

(A) two years for buildings that meet the requirements of item (A) of clause (v) of this paragraph,

(B) eighteen months for buildings that meet the requirements of item (B) of clause (v) of this paragraph and (C) twelve months for buildings that meet the requirements of item (C) of clause (v) of this paragraph.

The late filing penalty shall be two hundred fifty dollars (\$250) for each month until the report is accepted by the Department.

(iv) The report shall be submitted to the Department along with a filing fee as specified in the rules of the Department

(v) Beginning with cycle seven, which runs from February 21, 2010 to February 20, 2015, an acceptable report for each building to which this rule applies is due in accordance with the following filing windows:

(A) For buildings located within a block ending with the number four (4), five (5), six (6), or nine (9), an acceptable report shall be filed within the filing window starting February 21, 2010 and ending February 21, 2012.

(B) For buildings located within a block ending with the number zero (0), seven (7), or eight (8), an acceptable report shall be filed within the filing window starting February 21, 2011 and ending August 21,

(C) For buildings located within a block ending with the number one (1), two (2), or three (3), an acceptable report shall be filed within the filing window starting February 21, 2012 and ending February 21, 2013.

(vi) For every five-year report filing cycle thereafter an acceptable report is due in accordance with the following filing windows:

(A) For buildings located within a block ending with the number four (4), five (5), six (6), or nine (9), an acceptable report

shall be filed within the two-year filing window starting February 21 of years ending in zero (0) and five (5) and ending February 21 of years ending in two (2) and seven (7).

(B) For buildings located within a block ending with the number zero (0), seven (7), or eight (8), an acceptable report shall be filed within the two-year filing window starting February 21 of years ending in one (1) and six (6) and ending February 21 of years ending in three (3) and eight (8).

(C) For buildings located within a block ending with the number one (1), two (2), or three (3), an acceptable report shall be filed within the two-year filing window starting February 21 of years ending in two (2) and seven (7) and ending February 21 of years ending in four (4) and nine (9).

(vii) Initial reports for new buildings greater than six stories in height shall be filed as follows:

(A) The report shall be filed five years from the date the first Temporary Certificate of Occupancy or Certificate of Occupancy was issued, if that five year date falls within the applicable filing window according to the last digit of the building's block number as provided in clause (v) or (vi) of this paragraph; or (B) If five years from the date the first Temporary Certificate of Occupancy or <u>Certificate of Occupancy was issued falls</u> outside the applicable filing window according to the last digit of the building's $\underline{block\ number\ as\ provided\ in\ clause\ (v)\ or}$ (vi) of this paragraph, then the initial $\underline{report\ shall\ be\ filed\ within\ the\ applicable}$ two-year filing window for the next fiveyear cycle.

(viii) If contiguous zoning lots under single ownership or management contain multiple buildings that are considered one complex where at least two buildings of more than six stories in height fall into different filing windows as described above in items (A), (B) and (C) of clauses (v) and (vi) of this paragraph, the owner or management shall choose one of the following report filing options:

(A) A report for each building to which this rule applies may be filed separately according to the filing window corresponding to the last digit of that individual building's block number; or (B) The owner may choose one of the applicable filing windows and file a report for all of the buildings within that filing window, regardless of that building's individual filing window. If an owner or management chooses this option, the owner or management shall continue to file under this same filing window for the duration of his, her or its control of the property.

(ix) A report shall be filed within sixty (60) days of the date on which the QEWI completed the critical examination.

(x) A subsequent report indicating revised conditions may be filed within a five-year report filing cycle to change a building's filing status for that cycle.

(xi) The Department retains the right to destroy any copy of reports not picked up by the owner within thirty (30) days after the date of its acceptance or rejection by the Department.

(5) Unsafe conditions.

(i) Upon [the] filing [of the professional's]a report of an unsafe condition with the Department, the [Owner]owner of the building, his or her agent, or the person in charge of the building shall immediately commence such repairs or reinforcements and any other appropriate measures such as erecting sidewalk sheds, fences, and[/or] safety netting as may be required to secure the safety of the public and to make the building's walls and[/or] appurtenances thereto conform to the provisions of the [Building] Administrative Code.

(ii) All unsafe conditions shall be corrected within thirty (30) days from the filing of the critical examination report.

[(iii) The professional shall inspect the premises and file a detailed amended report stating the condition of the building with the Borough office within two weeks after repairs to correct the unsafe condition have been completed.]

(iii) Within two weeks after repairs to correct the unsafe condition have been completed, the QEWI shall inspect the premises. The QEWI shall obtain permit sign-offs as appropriate and shall promptly file with the Department a detailed amended report stating the revised report status of the building, along with a filing fee as specified in the rules of the Department.

(iv) The Commissioner may grant an extension of time of up to ninety (90) days to complete the repairs required to remove an unsafe condition upon receipt and review of an initial extension application submitted by the [professional] QEWI, together with:

(A)[Copy] A copy of the original report for that report filing cycle [with attachments]and all required documentation submitted with such report;

(B) Notice that the premises have been

[made safe]secured for public safety by means of a shed, fence, or other appropriate measures as may be required; (C) [Copy] A copy of the contract indicating scope of work to remedy unsafe conditions;

(D)[Professional's] <u>The QEWI's</u> estimate of length of time required for repairs; (E) A statement of all applicable permit requirements;

([E]F) [Notarized] A notarized affidavit by the owner of the building that work will be completed within [stated]the time of [professional's]the QEWI's stated estimate[.]; and

(G) a fee as specified in the rules of the Department.

Financial considerations shall not be accepted as a reason for granting an extension.

(v) A further extension will be considered only upon receipt and review of a further extension application, together with notice of:(A) [Substantial completion of work but

subject to an] <u>An</u> unforeseen delay (e.g., weather, labor strike)[,] <u>affecting the substantially completed work;</u> or
(B) Unforeseen circumstances (e.g., fire, building collapse)[,]; or
(C) [Nature] <u>The nature</u> of <u>the hazard that</u> requires more than <u>ninety (90)</u> days to [remove] remedy (e.g., new wall to be

Financial considerations shall not be accepted as a reason for granting an extension.

(6) Conditions that are safe with a repair and maintenance program.

built).

(i) The owner of the building is responsible for ensuring that the conditions described in the critical examination report as [safe with a repair and maintenance program]SWARMP are repaired and all actions recommended by the [professional] QEWI are completed within the [required] time frame recommended by the QEWI, and are not left to deteriorate into unsafe conditions before the next critical examination.

(ii) [The professional shall not file a] A report [of] may not be filed describing the same condition [that is safe with a repair and maintenance program] as SWARMP for the same building for two consecutive report filing [periods.]cycles.

(iii) [A certification must be made by the professional attesting to] The QEWI shall certify the correction of [all conditions identified in the earlier report]each condition reported as requiring repair[. (iv) The professional shall] in the previous report filing cycle, or report conditions that were [previously]reported as [safe with a repair and maintenance program]SWARMP in the previous report filing cycle as unsafe if not corrected at the time of the current inspection.

(c) Penalty waivers; eligibility and evidentiary requirements. Owners may request a waiver of penalties assessed for violation of Article 302 of Title 28 of the Administrative Code, the 1968 New York City Building Code and/or rules enforced by the Department. Requests shall be made in writing and shall meet eligibility and evidentiary requirements as follows:

(1) Owner status.

(i) New owner requesting a waiver due to change in ownership shall submit proof of a recorded deed evidencing transfer of ownership to the current owner after penalties were incurred, as well as any other documentation requested by the Department, and only in one of the following circumstances:

(A) the new owner has obtained full tax exemption status from the New York City Department of Finance; or
(B) the new owner took title of the property as part of an economic development program sponsored by a government agency.

(ii) A new owner of a government-owned property requesting a waiver due to change in ownership shall submit official documentation from the government entity affirming that the premises was entirely owned by the government entity during the period for which a waiver is requested.

(2) Building status. An owner requesting a waiver because the building was demolished shall submit city or departmental records evidencing the demolition of the building prior to the filing deadline.

STATEMENT OF BASIS AND PURPOSE

The foregoing rule amendments are promulgated pursuant to the authority of the Commissioner of Buildings under Sections 643 and 1043(a) of the New York City Charter and section 28-302.2 of the New York City Administrative Code.

On August 2, 2007, Mayor Bloomberg signed Local Law 38, which required the Commissioner of Buildings to promulgate rules to establish staggered inspection cycles for buildings covered by the façade inspection requirements. This rule creates such staggered inspection cycles, which will spread out over several years the performance of required inspections and the filing of approximately 12,500 inspection reports with the Department. Prior to this change the Department was receiving half of the required inspection reports during the last few weeks of the filing cycle, which was administratively burdensome. In addition, the change in filing cycles will lessen the pressure on those contractors and riggers who perform inspections and repairs to perform them all in the same time frame. Staggering the inspection cycles also reduces the chance that less experienced people will be performing this work because more experienced ones are

already working for others. This will increase public safety.

The amendments also enhance and reorganize the reporting requirements, making it easier for the Department to review the reports and for Department inspectors to perform follow-up inspections, thus further ensuring public safety.

Among the additions are:

- A prohibition on window air conditioners being listed as "safe with repair and maintenance program." This is due to the proliferation of window air conditioners that appear to be unstable. Air conditioners will now only be able to be reported as "safe" or "unsafe."
- A time frame for repairs performed pursuant to a "safe with repair and maintenance program" assessment, which will make it easier for the Department to follow up and for the owner to know when the repairs will be completed.
- A definition of "acceptable report" to clarify that merely filing a report is insufficient to satisfy the requirements of the administrative code. The report must contain the required information in order to be accepted or it will not be considered to be properly filed.
- For repairs to unsafe conditions requiring a permit from the Department, Department signoff must be obtained in order to show the work was completed. This will enable the Department to ensure unsafe conditions are actually repaired promptly.
- A clarification that this section applies to basements but not cellars (incorporating a Departmental policy and procedure notice).
- Information on the riggers performing the inspections is required. This will enable the Department to verify that the close-up inspection was actually performed and will indicate by whom it was performed, thus facilitating any necessary follow-up investigations.
- Provisions for waiver of penalties for failure to file an inspection report were added for new owners or buildings that were demolished.

● f25

HEALTH AND MENTAL HYGIENE

NOTICE

The following resolution was adopted by the Board of Health on April 18, 2000. This resolution was utilized by the Department of Health and Mental Hygiene every year since 2000. The Department suspends its use on October 31st of each year because the threat of mosquito breeding during cold weather subsides. From March 15, 2009 through October 31, 2009, the Resolution will again be in full force and effect. The Department intends to again fully exercise the authority granted by the Board of Health Resolution, including the immediate abatement of standing water conditions, to prevent the breeding and proliferation of mosquitoes during the 2009 mosquito season. Therefore, in order to ensure proper public notification, the Department of Health and Mental Hygiene is republishing the Resolution in accordance with \$17-148 of the Administrative Code of the City of New York.

Resolution of the Board of Health of the Department of Health and Mental Hygiene of the City of New York

At a meeting of the Board of Health of the Department of Health and Mental Hygiene held April 18, 2000, the following resolution was adopted:

Whereas, the Board of Health has taken and filed among its records reports that in areas throughout the City of New York there are sunken lots, property below grade, or other places which are insufficiently drained and where water may accumulate and stagnant water may collect; and

Whereas, upon these and other properties, there are household and other items including, but not limited to, tires, flower pots, household or other containers such as, trash, garbage and recycling containers without drainage holes, roof gutters clogged with leaves or other debris, swimming and wading pools, bird baths, swimming pool covers, outdoor plumbing fixtures and hose bibs dripping water to the ground and other materials, appurtenances and fixtures which allow the accumulation of water; and

Whereas, such accumulations of water create conditions conducive to insect life in general, and to the breeding and nurturing of mosquitoes in particular; and

Whereas, certain mosquitoes have been found to harbor viral diseases, including West Nile Virus/encephalitis, which are transmissible to and may be fatal to humans; and

Whereas, mosquitoes breed rapidly, and the potential presence of West Nile Virus is immediately dangerous to life and health; and

Whereas, the Board of Health regards the aforesaid reports as sufficient proof to authorize the declaration that any accumulations of water in which mosquitoes may breed are in a condition and in effect immediately dangerous to human life and health and constitute a public nuisance; and

Whereas, immediate abatement of such nuisances is necessary to prevent the breeding and proliferation of infectious mosquitoes: and

Whereas, personal service or service pursuant to subdivisions (a) or (b) of §17-148 of the Administrative Code of the City of New York of orders requiring the abatement of such

nuisances and conditions in effect dangerous to life and health upon each of the persons who, pursuant to the provisions of Title 17 of the Administrative Code of the City of New York, has a duty or liability to abate such nuisances and conditions, would result in a delay prejudicial to the public health, welfare, and safety; now, therefore, be it

Resolved, that the Board of Health hereby declares that such places having an accumulation of water capable of breeding mosquitoes are in a condition and in effect immediately dangerous to life and health and constitute a public nuisance; and be it further

Resolved, that the Board of Health hereby declares that such nuisances are widespread throughout the City; and be it further

Resolved, that all persons who, pursuant to the provisions of Title 17 of the Administrative Code of the City of New York and such other chapters, titles, sections, laws or rules as are applicable thereto, have the duty or liability to abate such nuisances and conditions in effect dangerous to life and health, are hereby ordered to forthwith abate such nuisances and conditions in effect dangerous to life and health by eliminating such accumulations of water and the conditions conducive to further accumulation, or by otherwise eliminating the capacity of accumulated water to support mosquito breeding; and be it further

Resolved, that in the event that such persons or any of them shall fail to comply with this order within five days after service thereof pursuant to §17-148 of the Administrative Code of the City of New York, the Department of Health and Mental Hygiene is hereby authorized and directed to take all necessary steps to forthwith secure the abatement of said nuisances and conditions in effect dangerous to life and health.

Resolved further, that this resolution shall take effect immediately.

(As adopted by the Board of Health on April 18, 2000)

A TRUE COPY Rena S. Bryant Secretary to the Board of Health

f24-26

SPECIAL MATERIALS

HOUSING PRESERVATION & DEVELOPMENT

■ NOTICE

THE CITY OF NEW YORK DEPARTMENT OF HOUSING PRESERVATION AND DEVELOPMENT OFFICE OF PRESERVATION SERVICES CERTIFICATION OF NO HARASSMENT UNIT

REQUEST FOR COMMENT ON APPLICATION FOR CERTIFICATION OF NO HARASSMENT PURSUANT TO LOCAL LAW 19 OF 1983

DATE OF NOTICE: February 24, 2009

TO: OCCUPANTS, FORMER OCCUPANTS AND OTHER INTERESTED PARTIES OF

Address

Application # Inquiry Per

201 West 87th Street, Manhattan $\,$ 6/09 January 30, 2006 to Present 517 West 158th Street, Manhattan $\,$ 12/09 February 5, 2006 to Present

The Department of Housing Preservation and Development has received an application for a certification that during the inquiry period noted for the premises above, that <u>no</u> harassment has occurred at such premises in the form of threats, use of physical force, deprivation of essential services such as heat, water, gas or electric, or by any other conduct intended to cause persons to vacate the premises or waive rights related to their occupancy. Upon the issuance of a Certification, an owner can legally convert the premises to non-single room occupancy use.

Comments as to whether harassment has occurred at the premises should be submitted to the Anti-Harassment Unit, 100 Gold Street, 3rd Floor, New York, NY 10038, by letter postmarked not later than 30 days from the date of this notice or by an in-person statement made within the same period. To schedule an appointment for an in-person statement call (212) 863-8272.

YOUNG

f24-m3

52304

MIRANDA

THE CITY OF NEW YORK DEPARTMENT OF HOUSING PRESERVATION AND DEVELOPMENT OFFICE OF PRESERVATION SERVICES CERTIFICATION OF NO HARASSMENT UNIT

REQUEST FOR COMMENT ON APPLICATION FOR CERTIFICATION OF NO HARASSMENT PURSUANT TO THE SPECIAL CLINTON DISTRICT PROVISIONS OF THE ZONING RESOLUTION

DATE OF NOTICE: February 24, 2009

TO: OCCUPANTS, FORMER OCCUPANTS AND OTHER INTERESTED PARTIES OF

Address Application # Inquiry Period

573 9th Avenue, Manhattan 5/09 September 5, 1973 to Present

Prior to the issuance of a permit by the Department of Buildings for the alteration or demolition of residential buildings in certain areas of the **Special Clinton District**, the Department of Housing Preservation and Development is required to certify that: 1) prior to evicting or otherwise terminating the occupancy of any tenant preparatory to alteration or demolition, the owner shall have notified HPD of the owner's intention to alter or demolish the building and 2) the eviction and relocation practices followed by the owner of the building satisfy all applicable legal requirements and

that no harassment has occurred.

The owner of the building located at the above-referenced address seeks the issuance of an HPD Certification. The owner has represented and certified to HPD of the owner's intention to alter or demolish the building and that the eviction and relocation practices followed by the owner satisfy all applicable legal requirements and that no harassment has occurred. For your information HPD considers harassment to include, but not be limited to, the threatened or actual use of physical force, deprivation of essential services such as heat, water, gas or electric, or any other conduct intended to cause persons to vacate the premises or waive rights related to their occupancy.

HPD requests that if you have any comments or evidence of unlawful eviction and relocation practices or harassment occurring at the above referenced premises that you notify the Anti-Harassment Unit, 3rd Floor, 100 Gold Street, New York, NY 10038, by letter postmarked not later than 30 days from the date of this notice or by an in-person statement made within the same period. To schedule an appointment for an in-person statement call (212) 863-8272.

APPOINTED

f24-m3

01/25/09

CHANGES IN PERSONNEL

WONDRA

WRIGHT

XHEMALALLARI

DIANE

NATALIE

LILLIAN

52316

10104

13632

10251

HRA/DEPT OF SOCIAL SERVICES FOR PERIOD ENDING 02/06/09

| | | | TITLE | | | | |
|----------------|----------|----|-------|---------------|-----------|----------|----------|
| NAME | | | NUM | SALARY | ACTION | PROV | EFF DATE |
| PATEL | KALPANA | A | 10104 | \$33840.0000 | INCREASE | NO | 01/18/09 |
| PEREZ | ENRIQUE | | 56056 | \$29155.0000 | DECEASED | YES | 07/24/08 |
| PEREZ | TANYA | M | 52304 | \$32338.0000 | APPOINTED | NO | 01/04/09 |
| PHAM | ANH | | 10104 | \$29426.0000 | APPOINTED | NO | 01/20/09 |
| PHILGENCE | ESLANE | P | 52311 | \$45950.0000 | RETIRED | NO | 01/20/09 |
| PHILLIP-JOSEPH | MIRIAM | С | 10104 | \$32623.0000 | APPOINTED | NO | 01/20/09 |
| PITIGALA | WIMAL | | 52316 | \$54500.0000 | INCREASE | NO | 01/25/09 |
| PIZARRO | ABIGAIL | | 52316 | \$46500.0000 | INCREASE | YES | 01/25/09 |
| RAMOS-TRINIDAD | AMERFI | М | 10104 | \$33840.0000 | RESIGNED | YES | 01/12/09 |
| RASHID | HALIMAH | J | 10104 | \$29426.0000 | APPOINTED | NO | 01/20/09 |
| RAWLERSON | SHANNA | | 10104 | \$29426.0000 | APPOINTED | NO | 01/20/09 |
| REYES | JULIA | | 10104 | \$29426.0000 | APPOINTED | NO | 01/20/09 |
| RHUMA | CHENER | | 10104 | \$28368.0000 | APPOINTED | NO | 01/20/09 |
| RICHARDSON | SEHEDAH | | 10104 | \$29426.0000 | APPOINTED | NO | 01/21/09 |
| RIVERA | VICTORIA | | 52304 | \$32338.0000 | APPOINTED | NO | 01/25/09 |
| RODRIGUEZ | AJA | | 10104 | \$29426.0000 | APPOINTED | NO | 01/20/09 |
| ROSARIO | LUZ | N | 5231C | \$46575.0000 | DECEASED | YES | 03/19/08 |
| ROSSIS | TATYANA | | 10104 | \$32623.0000 | APPOINTED | NO | 01/25/09 |
| SAINTE | RAFAELLE | E | 10104 | \$32623.0000 | APPOINTED | NO | 01/25/09 |
| SALAZAR | MARIE | | 52304 | \$39178.0000 | INCREASE | NO | 01/25/09 |
| SALEK | PETER | v | 31113 | \$45791.0000 | DECEASED | NO | 01/19/09 |
| SAMUELS | DANIELLE | | 10104 | \$32623.0000 | APPOINTED | NO | 01/18/09 |
| SANCHEZ | SARA | I | 10104 | \$29426.0000 | APPOINTED | NO | 01/20/09 |
| SANTOS | MARIA | | 52316 | \$46500.0000 | INCREASE | YES | 01/25/09 |
| SANTOS | MARIA | | 10104 | \$32623.0000 | APPOINTED | NO | 01/25/09 |
| SAWYER | DONALD | | 10124 | \$47563.0000 | INCREASE | NO | 01/18/09 |
| SEPULVEDA | CRISTINA | | 10104 | \$32623.0000 | APPOINTED | NO | 01/20/09 |
| SEYMOUR | ANDREA | | 52304 | \$39984.0000 | INCREASE | NO | 01/25/09 |
| SHOBANDE | OLUWAKEM | F | 52304 | \$32338.0000 | APPOINTED | NO | 01/25/09 |
| SHUMAKOVICH | TATSIANA | - | 10104 | \$29426.0000 | APPOINTED | NO | 01/20/09 |
| SIEMER | RICHARD | G | 95819 | \$155000.0000 | INCREASE | YES | 01/18/09 |
| SILVERA | MAURICE | м | 91644 | \$363.9200 | APPOINTED | YES | 01/20/09 |
| SILVERSTEIN | JONATHAN | | 10104 | \$32623.0000 | APPOINTED | NO | 11/30/08 |
| SIMMONS | SHAQUANA | | 10104 | \$29426.0000 | APPOINTED | NO | 01/20/09 |
| SINGLETON | FRANCES | ~ | 10104 | \$32988.0000 | RETIRED | NO | 01/02/09 |
| STAGGERS | DANINE | М | 10104 | \$28368.0000 | APPOINTED | NO | 01/25/09 |
| STANBACK | JENNIFER | | 10104 | \$29426.0000 | APPOINTED | NO | 01/20/09 |
| STEPANENKO | ZLATA | - | 52316 | \$46500.0000 | INCREASE | YES | 01/25/09 |
| STEPHENS | MARILYN | A | 10104 | \$35915.0000 | APPOINTED | NO | 01/20/09 |
| STOKES | CYNTHIA | | 10104 | \$29426.0000 | APPOINTED | NO | 01/20/09 |
| STONE | MARILYNN | | 10124 | \$42510.0000 | INCREASE | YES | 01/25/09 |
| STUBBS | EBONY | s | 10104 | \$29426.0000 | APPOINTED | NO | 01/20/09 |
| SUDDERTH | KIM | - | 10104 | \$32623.0000 | APPOINTED | NO | 01/04/09 |
| SUNMONU | OMOLOLA | F | 52304 | \$32338.0000 | APPOINTED | NO | 01/25/09 |
| SUTTON | MARY | D | 10104 | \$33501.0000 | INCREASE | NO | 01/18/09 |
| TICE | CAROLYN | s | 10104 | \$29426.0000 | APPOINTED | NO | 01/20/09 |
| TILLMAN | KIWANDA | S | 10104 | \$29426.0000 | APPOINTED | NO | 01/20/09 |
| TOBIAS | SIMONE | ~ | 10124 | \$47563.0000 | INCREASE | YES | 01/25/09 |
| TOTTEN | TONI | N | 10104 | \$29426.0000 | APPOINTED | NO | 01/20/09 |
| UMEH | CHINELO | A | 52304 | \$32338.0000 | APPOINTED | NO | 01/25/09 |
| VANTERPOOL | LAURENCE | | 10104 | \$32623.0000 | APPOINTED | NO | 01/20/09 |
| VARGAS | EVELYN | | 10104 | \$28368.0000 | APPOINTED | NO | 01/25/09 |
| VICTOR | CAROL | | 10104 | \$32623.0000 | APPOINTED | NO | 01/25/09 |
| VIGLIS | SPIREDOU | | 30087 | \$71205.0000 | INCREASE | YES | 01/23/09 |
| WALTON | DANIELLE | | 10104 | \$32623.0000 | APPOINTED | NO | 01/18/09 |
| WARE | KIM | D | 10104 | \$32623.0000 | INCREASE | NO | 01/20/09 |
| WELLS | PATRICIA | 24 | 10104 | \$29426.0000 | APPOINTED | NO | 01/10/09 |
| WHEELINGS | | А | 10104 | \$47563.0000 | | NO | 01/20/09 |
| WILLIAMS | JOHN | c | 10124 | | INCREASE | NO NO | 01/25/09 |
| | KENESHA | С | | \$29426.0000 | APPOINTED | | |
| WIN | TUN TUN | | 13632 | \$73467.0000 | INCREASE | YES | 01/25/09 |

\$46500.0000

\$32623.0000

\$70200.0000

\$32789.0000

INCREASE

APPOINTED

APPOINTED

RETIRED

YES

NO

YES

01/25/09

01/25/09

01/25/09

01/24/09

| YUSUFF | SAHEED | 10104 | \$32623.0000 | APPOINTED | NO | 01/25/09 |
|------------|------------|----------|-------------------|-----------|------|----------|
| ZHU | CARRIE | 10104 | \$29426.0000 | APPOINTED | NO | 01/20/09 |
| | | | | | | |
| | | DEPT. OF | F HOMELESS SERVIO | ES | | |
| | | FOR PERI | OD ENDING 02/06/ | 09 | | |
| | | | | | | |
| | | TITLE | | | | |
| NAME | | NUM | SALARY | ACTION | PROV | EFF DATE |
| AJASIN | MOSES O | 10056 | \$95000.0000 | INCREASE | YES | 01/18/09 |
| CHARLES | TIFFANY | 31105 | \$37189.0000 | APPOINTED | NO | 12/15/08 |
| EDDIE | DAVID | 70815 | \$43540.0000 | APPOINTED | NO | 02/03/08 |
| IDIOKITAS | MICHAEL M | 12627 | \$63301.0000 | RESIGNED | YES | 01/04/09 |
| LEOCADI | DOROTHY | 10124 | \$52617.0000 | INCREASE | NO | 01/18/09 |
| MCCARTHY | ARTHUR | 10124 | \$42634.0000 | RETIRED | NO | 01/25/09 |
| NASHAK | GEORGE | 10056 | \$155000.0000 | INCREASE | YES | 01/18/09 |
| PERRY | SHARBAR | 70810 | \$40704.0000 | RESIGNED | NO | 01/06/09 |
| SCHRETZMAN | MARYANNE K | 10026 | \$144488.0000 | RESIGNED | YES | 01/18/09 |
| YEAW | JENNIFER | 10026 | \$73500.0000 | APPOINTED | YES | 01/25/09 |
| | | | | | | |

\$32338.0000

● f25

LATE NOTICE

FINANCIAL INFORMATION SERVICES AGENCY

CONTRACTS UNIT

■ SOLICITATIONS

 $Services\ (Other\ Than\ Human\ Services)$

MULTIPLATFORM INFORMATION TECHNOLOGY ("I.T.") HARDWARE MAINTENANCE SERVICES – Request for Proposals – PIN# 12709EX00051 – DUE 03-25-09 AT 11:00 A.M. – FISA is seeking interested qualified information Technology Hardware Maintenance firms to provide hardware maintenance in a multivendor multiplatform environment. We are seeking providers of maintenance services who offer substantial savings without diminishing the quality of service or the high availability of our equipment.

The Attachment H that you will be downloading is in pdf format. To obtain Attachment H in Excel format, so that the worksheet can be electronically populated by proposers, please send an email to: RFP2009@fisa.nyc.gov with the subject line stating "Request for Attachment H - Inventory and Price Worksheets in Excel format."

Any Proposer who learns of this RFP other than through a direct e-mail from FISA is urged to send an email to rfp2009@fisa.nyc.gov to enroll in the distribution list for amendments to this proposal. The subject line of the email note should state: "RFP Distribution List Enrollment." The body of the message should include the following:

- The email ID that Amendments to the RFP should be sent to;
- The complete company name and address; and
- Contact name at the company, with telephone number.

Failure to enroll could result in a submission of an incomplete proposal. Vendors who do not enroll in FISA's distribution list should take care to check The City Record On-Line ("CROL") for updates to the RFP.

A pre-proposal conference is scheduled for 03/12/2009 at 11:00 A.M. Attendance is limited to two attendees per firm. Proposers who wish to attend are strongly urged to make reservations via email note to rfp2009@fisa.nyc.gov by 03/06/2009 at 4:00 P.M. "Pre-Proposal Conference" should appear in the subject line of the email, and that note should include the company name and the names of the attendees. Due to increased building security attendees should allow at least 30 minutes for check-in and have proper photo identification.

Use the following address unless otherwise specified in notice, to secure, examine or submit bid/proposal documents, vendor pre-qualification and other forms; specifications/blueprints; other information; and for opening and reading of bids at date and time specified above. Financial Information Services Agency, 450 West 33rd Street, 4th Floor, New York, NY 10001-2603. Robert Aboulafia (212) 857-1516, rfp2009@fisa.nyc.gov

READER'S GUIDE

The City Record (CR) is, published each business day and includes notices of proposed New York City procurement actions, contract awards, and other procurement-related information. Solicitation notices for most procurements valued at or above \$100,000 for information technology and for construction and construction related services, above \$50,000 for other services, and above \$25,000 for other goods are published for at least one day. Other types of procurements, such as sole source, require notice in the City Record for five consecutive days. Unless otherwise specified, the agencies and offices listed are open for business Mondays thru Fridays from 9:00 A.M. to 5:00 P.M. except legal holidays.

NOTICE TO ALL NEW YORK CITY CONTRACTORS

The New York State Constitution ensures that all laborers. workers or mechanics employed by a contractor or subcontractor doing public work are to be paid the same wage rate that prevails in the trade where the public work is being done. Additionally, New York State Labor Law §§ 220 and 230 provide that a contractor or subcontractor doing public work in construction or building service must pay its employees no less than the prevailing wage. Section 6-109 (the Living Wage Law) of the New York City Administrative Code also provides for a "living wage", as well as prevailing wage, to be paid to workers employed by City contractors in certain occupations. The Comptroller of the City of New York is mandated to enforce prevailing wage. Contact the NYC Comptrollers Office at www.comptroller.nyc.gov, click on Labor Law Schedules to view rates.

New York City's "Burma Law" (Local Law No. 33 of 1997) No Longer to be Enforced. In light of the United States Supreme Court's decision in **Crosby v. National Foreign Trade Council**, 530 U.S. 363 (2000), the City has determined that New York City's Local Law No. 33 of 1997 (codified in Administrative Code Section 6-115 and Charter Section 1524), which restricts City business with banks and companies doing business in Burma, is unconstitutional. This is to advise, therefore, that the language relating to Burma contained in existing New York City contracts may not be enforced

CONSTRUCTION/CONSTRUCTION SERVICES OR CONSTRUCTION RELATED SERVICES

The City of New York is committed to achieving excellence in the design and construction of its capital program, and building on the tradition of innovation in architecture and engineering that has contributed to the City's prestige as a global destination.

VENDOR ENROLLMENT APPLICATION

New York City procures approximately \$7 billion worth of goods, services, construction and construction-related services every year. The NYC Procurement Policy Board Rules require that agencies primarily solicit from established mailing lists called bidder/proposer lists. To register for these lists--free of charge-, prospective suppliers should fill out and submit the NYC-FMS Vendor Enrollment application.

- Online at http://nyc.gov/selltonyc
- To request a hardcopy application, call the Vendor Enrollment Center at (212) 857-1680.

Attention Existing Suppliers:

Even if you already do business with NYC agencies, be sure to fill out an application. We are switching over to citywide, centralized Bidders Lists instead of the agency-specific lists previously used to issue notices about upcoming contract opportunities. To continue receiving notices of New York City contract opportunities, you must fill out and submit a NYC-FMS Vendor Enrollment application.

If you are uncertain whether you have already submitted an application, call us at (212) 857-1680.

SELLING TO GOVERNMENT TRAINING WORKSHOP

New and experienced vendors are encouraged to register for a free training course on how to do business with New York City. "Selling to Government" workshops are conducted by the Department of Small Business Services, 110 William Street, New York, NY 10038. Morning and afternoon sessions are convened on the first Tuesday of each month. For more information, and to register, call (212) 618-8845.

PRE-QUALIFIED LIST

New York City procurement policy permits agencies to develop and solicit from pre-qualified lists of vendors, under prescribed circumstance. When it is decided by an agency to develop a pre-qualified list, criteria for pre-qualification must be clearly explained in the solicitation and notice of the opportunity to pre-qualify for that solicitation must be published in at least five issues of the $\it CR$.

Information and qualification questionnaires for inclusion on such list may be obtained directly from the Agency Chief Contracting Officer at each agency, (see Vendor Information Manual). A completed qualification Questionnaire may be submitted to the Chief Contracting Officer at any time, unless otherwise indicated and action (approval or denial) shall be taken by the agency within 90 days from the date of submission. Any denial or revocation of pre-qualified status can be appealed to the Office of Administrative Trials and Hearings, (OATH), Section 3-11 of the Procurement Policy Board Rules describes the criteria for the general use of pre-qualified lists.

NON-MAYORAL ENTITIES

The following agencies are not subject to Procurement Policy Board rules and do not follow all of the above procedures: City University, Department of Education, Metropolitan Transportation Authority, Health & Hospitals Corporation, Housing Authority. Suppliers interested in applying for inclusion on bidders list should contact these entities directly (see Vendor Information Manual) at the addresses given.

PUBLIC ACCESS CENTER

The Public Access Center is available to suppliers and the public as a central source for supplier-related information through on-line computer access. The Center is located at 253 Broadway, 9th floor, in lower Manhattan, and is open Monday through Friday from 10:00 A.M to 3:00 P.M. For information, contact the Mayor's Office of Contract Services at (212) 788-0010.

ATTENTION: NEW YORK CITY MINORITY AND WOMEN OWNED BUSINESS ENTERPRISES

Join the growing number of Minority and Women Owned Business Enterprises (M/WBEs) that are competing for New York City's business. In order to become certified for the program, your company must substantiate that it: (1) is at least fifty-one percent (51%) owned, operated and controlled by a minority or woman and (2) is either located in New York City or has a significant tie to New York City's business community. To obtain a copy of the certification application and to learn more about the program, contact the New York City Department of Small Business Services, 110 William Street, 2nd Floor, New York, New York 10038 (212) 513-6311.

PROMPT PAYMENT

It is the policy of the City of New York to pay its bills promptly. The Procurement Policy Board Rules generally require that the City pay its bills within 30 days after the receipt of a proper invoice. The City now pays interest on all late invoices. The grace period that formerly existed was eliminated on July 1, 2000. However, there are certain types of payments that are not eligible for interest. These are listed in Section 4-06 of the Procurement Policy Board Rules. The Comptroller and OMB determine the interest rate on late payments twice a year, in January and in July.

PROCUREMENT POLICY BOARD RULES

The Rules may also be accessed on the City Website, http://nyc.gov/selltonyc

COMMON ABBREVIATIONS USED IN THE CR

The CR contains many abbreviations. Listed below are simple explanations of some of the most common ones appearing in the CR:

| 11 0 | |
|---|-----|
| AB Acceptable Brands List | |
| ACAccelerated Procurement | |
| AMTAmount of Contract | |
| BLBidders List | |
| CSBCompetitive Sealed Bidding | |
| (including multi-step) | |
| CB/PQCB from Pre-qualified Vendor List | |
| CPCompetitive Sealed Proposal | |
| (including multi-step) | |
| CP/PQCP from Pre-qualified Vendor List | |
| CRThe City Record newspaper | |
| DADate bid/proposal documents availab | ole |
| DUEBid/Proposal due date; bid opening d | ate |
| EMEmergency Procurement | |
| IGIntergovernmental Purchasing | |
| LBELocally Based Business Enterprise | |
| | |

M/WBEMinority/Women's Business Enterprise
NA..........Negotiated Acquisition
NOTICE....Date Intent to Negotiate Notice was published
in CR
OLB.......Award to Other Than Lowest Responsible &

Responsive Bidder/Proposer
PIN......Procurement Identification Number

PPB......Procurement Policy Board
PQ.....Pre-qualified Vendors List

RS.....Source required by state/federal law or grant SCE....Service Contract Short-Term Extension DP....Demonstration Project

SS.....Sole Source Procurement

 ${\bf ST/FED.....Subject\ to\ State\ \&/or\ Federal\ requirements}$

KEY TO METHODS OF SOURCE SELECTION

The Procurement Policy Board (PPB) of the City of New York has by rule defined the appropriate methods of source selection for City procurement and reasons justifying their use. The CR procurement notices of many agencies include an abbreviated reference to the source selection method utilized. The following is a list of those methods and the abbreviations used:

${\bf CSB}.....{\bf Competitive~Sealed~Bidding}$

(including multi-step)

Special Case Solicitations/Summary of Circumstances:

CPCompetitive Sealed Proposal (including multi-step)

CP/1Specifications not sufficiently definite
CP/2Judgement required in best interest of City
CP/3Testing required to evaluate
CB/PQ/4

$\label{eq:cppq} \text{CP/PQ/4} \dots \text{CB or CP from Pre-qualified Vendor List/}$

Advance qualification screening needed
DP......Demonstration Project

SS.....Sole Source Procurement/only one source
RS....Procurement from a Required Source/ST/FED
NA.....Negotiated Acquisition

For ongoing construction project only: NA/8.......Compelling programmatic needs

NA/9........New contractor needed for changed/additional work

NA/10......Change in scope, essential to solicit one or limited number of contractors

NA/11.....Immediate successor contractor required due to termination/default

For Legal services only:

NA/12......Specialized legal devices needed; CP not advantageous

WASolicitation Based on Waiver/Summary of
Circumstances (Client Services/BSB or CP
only)

WA1Prevent loss of sudden outside funding

WA2Existing contractor unavailable/immediate need WA3Unsuccessful efforts to contract/need continues

IG.....Intergovernmental Purchasing (award only)

IG/F.....Federal

IG/S.....State

IG/OOther

EMEmergency Procurement (award only) An unforeseen danger to:

EM/A....Life

EM/B.....Safety

EM/C.....Property

EM/D.....A necessary service

ACAccelerated Procurement/markets with significant short-term price fluctuations

SCE.....Service Contract Extension/insufficient time;

necessary service; fair price

Award to Other Than Lowest Responsible & Responsive

Bidder or Proposer/Reason (award only)

OLB/a.....anti-apartheid preference

OLB/b.....local vendor preference

OLB/c.....recycled preference OLB/d.....other: (specify)

HOW TO READ CR PROCUREMENT NOTICES

Procurement Notices in the CR are arranged by alphabetically listed Agencies, and within Agency, by Division if any. The notices for each Agency (or Division) are further divided into three subsections: Solicitations, Awards; and Lists & Miscellaneous notices. Each of these subsections separately lists notices pertaining to Goods, Services, or Construction.

Notices of Public Hearings on Contract Awards appear at the end of the Procurement Section. At the end of each Agency (or Division) listing is a paragraph giving the specific address to contact to secure, examine and/or to submit bid or proposal documents, forms, plans, specifications, and other information, as well as where bids will be publicly opened and read. This address should be used for the purpose specified UNLESS a different one is given in the individual notice. In that event, the directions in the individual notice should be followed. The following is a SAMPLE notice and an explanation of the notice format used by the CR.

SAMPLE NOTICE:

POLICE

DEPARTMENT OF YOUTH SERVICES

■ SOLICITATIONS

Services (Other Than Human Services)

 ${\bf BUS~SERVICES~FOR~CITY~YOUTH~PROGRAM}-Competitive~Sealed~Bids\\-PIN\#~056020000293-DUE~04-21-03~AT~11:00~A.M.$

Use the following address unless otherwise specified in notice, to secure, examine or submit bid/proposal documents, vendor pre-qualification and other forms; specifications/blueprints; other information; and for opening and reading of bids at date and time specified above.

NYPD, Contract Administration Unit, 51 Chambers Street, Room 310, New

York, NY 10007. Manuel Cruz (646) 610-5225.

☞ m27-30

ITEM EXPLA

POLICE DEPARTMENT
DEPARTMENT OF

DEPARTMENT OF YOUTH SERVICES

SOLICITATIONS

Services (Other Than

Human Services)

BUS SERVICES FOR CITY YOUTH PROGRAM CSB PIN # 056020000293 DUE 04-21-03 AT 11:00 am

Use the following address unless otherwise specified in notice, to secure, examine-submit bid/proposal documents; etc.

EXPLANATION

Name of contracting division

Type of Procurement action

Category of procurement

Short Title

Method of source selection Procurement identification number Bid submission due 4-21-03 by 11:00 am; bid opening date/time is the same.

Paragraph at the end of Agency Division listing giving contact information, or submit bid/information or and Agency Contact address

NYPD, Contract Administration Unit 51 Chambers Street, Room 310 New York, NY 10007. Manuel Cruz (646) 610-5225.

Indicates New Ad

Date that notice appears in City Record

NUMBERED NOTES

m27-30

Numbered Notes are Footnotes. If a Numbered Note is referenced in a notice, the note so referenced must be read as part of the notice. **1.** All bid deposits must be by company certified check or money order made payable to Agency or Company.