

Environmental Protection

Official Journal of The City of New York

THE CITY RECORD

3311

Printed on paper containing 40% post-consumer material

VOLUME CXXXV NUMBER 198

FRIDAY, OCTOBER 10, 2008

PRICE \$4.00

TABLE OF CONTENTS
PUBLIC HEARINGS & MEETINGS
Bronx Borough President
Manhattan Borough President
City Council
Citywide Administrative Services
Community Boards
Consumer Affairs
Landmarks Preservation Commission3306
Loft Board
Board of Standards and Appeals $\ldots 3307$
Taxi and Limousine Commission
Transportation

Supreme Court	
New York County	
See Court Notice Maps	
PROPERTY DISPOSITION	
Citywide Administrative Services3308	
Division of Municipal Supply Services 3308	
Police	
Auction	
PROCUREMENT	
Citywide Administrative Services3309	
Division of Municipal Supply Services 3309	
Vendor Lists	
Design and Construction	
Contract Section	
Education	
Division of Contracts and Purchasing 3309	

	School Construction Authority
Health and Hospitals Corporation3309	Contract Administration
<i>Purchasing</i>	Triborough Bridge and Tunnel
Health and Mental Hygiene	Authority
Agency Chief Contracting Officer3310	AGENCY RULES
Homeless Services	Environmental Protection
Office of Contracts and Procurement3310	SPECIAL MATERIALS
Housing Authority	Citywide Administrative Services3313
Human Resources Administration	City Planning Commission
	Homeless Services
Bureau of Contracts and Services3310	Housing Preservation and Development 3314
Information Technology and	Changes in Personnel
Telecommunications	READERS GUIDE
Executive Division	LATE NOTICES
Juvenile Justice	Community Boards
Parks and Recreation	Landmarks Preservation Commission3317
Revenue and Concessions	Parks and Recreation

THE CITY RECORD

MICHAEL R. BLOOMBERG, Mayor

MARTHA K. HIRST, Commissioner, Department of Citywide Administrative Services. ELI BLACHMAN, Editor of The City Record.

Published Monday through Friday, except legal holidays by the Department of Citywide Administrative Services of the City of New York under Authority of Section 1066 of the New York City Charter.

COURT NOTICE

Periodicals Postage Paid at New York, N.Y. Subscription-\$500 a year; daily, \$4.00 a copy (\$5.00 by mail) POSTMASTER: Send address changes to THE CITY RECORD, 1 Centre Street, Room 2208, New York, N.Y. 10007 - 1602

Editorial Office 1 Centre Street, Room 2208 New York N.Y. 10007-1602 Telephone (212) 669-8252

Subscription Changes/Information The City of New York Home Page provides Internet access via the WORLD WIDE WEB to solicitations and awards 1 Centre Street, Room 2208 New York N.Y. 10007-1602 Telephone (212) 669-8252 http://www.nyc.gov/cityrecord

PUBLIC HEARINGS AND MEETINGS

See Also: Procurement; Agency Rules

BRONX BOROUGH PRESIDENT

PUBLIC HEARINGS

A public hearing is being called by the President of the Borough of The Bronx, Honorable Adolfo Carrión, Jr. on Thursday, October 16, 2008 at 10:00 A.M. in the offices of the Borough President, 198 East 161st Street (one block east of the Grand Concourse) 2nd Floor, The Bronx, New York 10451, on the following items:

CD 1 in The Bronx and CD 11 in Manhattan-ULURP APPLICATION NO: C 080533 PCY: IN THE MATTER OF an application submitted by the Department of Transportation, Department of Parks and Recreation and the Department of Citywide Administrative Services pursuant to Section 197-c of the New York City Charter for site selection and acquisition of easements (Block 2543, p/o Lot 2) for use as a pedestrian and bicycle pathway.

CD 2 - ULURP APPLICATION NO: C 070443 MMX: IN THE MATTER OF an application submitted by the New York City Economic Development Corporation and the Department of Small Business Services, pursuant to Sections 197-c and 199 of the New York City Charter and Section 5-430 et seq. of the New York City Administrative Code, for an

The adjustment of grades necessitated thereby; and • Any acquisition or disposition of real properties related thereto,

Community District 11, Borough of The Bronx, in accordance with Map No. 13122 dated August 11, 2008, and signed by the Borough President.

CD 11 ULURP APPLICATION NO: C 090070 PCX: IN THE MATTER OF an application submitted by the NYPD, NYFD, DOITT, AND DCAS, pursuant to Section 197-c of the New York City Charter, for the site selection and acquisition of property located at 1200 Waters Place (Block 4226, Lots 75, and p/o Lots 40 and 55) for use as a public safety answering center.

ANYONE WISHING TO SPEAK MAY REGISTER AT THE HEARING. PLEASE DIRECT ANY QUESTIONS CONCERNING THIS MATTER TO THE BOROUGH PRESIDENT'S OFFICE, (718) 590-6124.

o8-15

MANHATTAN BOROUGH PRESIDENT MEETING

PUBLIC NOTICE IS HEREBY GIVEN THAT THE MANHATTAN BOROUGH BOARD MEETING is scheduled for October 16, 2008 from 8:30 A.M. to 10:00 A.M., at the Harlem State Office Building located at 163 West 125th Street, 2nd Floor, Art Gallery.

PLEASE NOTE: Individuals requesting sign-language interpreters or other reasonable accommodations for disabilities should contact the Office of the Manhattan Borough President, located at 1 Centre Street, 19th Floor South, New York, NY 10007 at (212) 669-8300. NO LATER THAN THREE (3) BUSINESS DAYS PRIOR TO THE PUBLIC HEARING/MEETING. **o6-15**

TRIBECA NORTH TEXT AMENDMENT

.3309 School Construction Authority

MANHATTAN CB - 1 N 080297 ZRM Application submitted by the Office of the Borough President and Community Board 1, Manhattan pursuant to Section 201 of the New York City Charter, for an amendment of the Zoning Resolution of the City of New York, concerning Section 111-104 (Special provisions for Areas A1, A2, A3, A4, and B2) relating to the Special Tribeca Mixed Use District in Community District 1 in the Borough of Manhattan.

Matter in <u>underline</u> is new, to be added;

- Matter in strikeout is old, to be deleted; ^{*} indicates where unchanged text appears in the
 - Zoning Resolution

ARTICLE IX: SPECIAL PURPOSE DISTRICTS

Area A4

d)

۰

.

•

.

.

•

•

•

Except as set forth herein, the bulk regulations of the underlying district shall apply.

In C6-2A and C6-3A Districts, the height (1)and setback# regulations as set forth in Table A of Section 35-24, shall be modified, as follows: in C6-3A Districts to permit a maximum building height of 160 feet within 100 feet of a #wide st

District	Minimum Base Height	Minimum Base Height	Minimum Building
	(in ft.)	(in ft.)	Height (in ft.)
C6-2A	60	70	110
C6-3A	69	70	140

In a C6-3A District, a penthouse portion of a #building#, not exceeding ten feet in height, may be constructed above the maximum building height, provided that such penthouse portion is set back at least 25 feet from any #narrow street#.

However, the provisions of this paragraph, (d)(1), shall not apply to any #building# located in Historic Districts designated by the Landmarks Preservation Commission.

* * *

HUNTER'S POINT SOUTH

QUEENS CB - 2 C 080276 MMQ Application submitted by the New York City Economic Development Corporation and the Department of Parks and Recreation, pursuant to Sections 197-c and 199 of the New York City Charter and Section 5-430 et seq. of the New York

amendment of the City Map involving:

- The establishment of Food Center Drive and Hunts Point Landing east of Halleck Street;
- The elimination, discontinuance and closing of Hunts Point Avenue between Halleck Street and the U.S. Bulkhead Line, Farragut Street between Hunts Point Avenue and the U.S. Bulkhead Line, Viele Avenue between Halleck Street and Hunts Point Avenue, and a portion of Ryawa Avenue between Halleck Street and Hunts Point Avenue:
- The widening of Halleck Street between Hunts Point Avenue and Viele Avenue:
- The modification and delineation of sewer corridors necessitated thereby;
- The adjustment of grades necessitated thereby; and
- Any acquisition or disposition of real property related thereto,

In accordance with Map Number 13120 dated June 29, 2008, and signed by the Borough President.

CD 11 ULURP APPLICATION NO: C 080197 MMX:

IN THE MATTER OF an application submitted by the New York City Police Department, Fire Department, Department of Information, Technology and Telecommunications, Department of Design and Construction, and Department of Citywide Administrative Services, pursuant to Sections 197-c and 199 of the New York City Charter, for an amendment to the City Map involving:

The establishment of Marconi Street north of Waters Place;

CITY COUNCIL

PUBLIC HEARINGS

NOTICE IS HEREBY GIVEN THAT the Council has scheduled the following public hearings on the matters indicated below:

The Subcommittee on Zoning and Franchises will hold a public hearing on the following matters in the Council Committee Room, City Hall, New York City, New York 10007, commencing at 9:30 A.M. on Thursday, October 16, 2008:

WEST 22ND STREET GARAGE

MANHATTAN CB - 4

C 070261 ZSM Application submitted by AG West 22nd Street Realty, LLC pursuant to Sections 197-c and 201 of the New York City Charter for the grant of a special permit pursuant to Sections 13-562 and 74-52 of the Zoning Resolution to allow an attended public parking garage with a maximum capacity of 137 spaces on portions of the first floor, cellar and sub-cellar of a proposed mixed use building on property located at 133-145 West 22nd Street (Block 798, Lots 19, 21, 23, 24 and 25) in a C6-3A District.

City Administrative Code, for an amendment to the City Map involving:

- a change in the street system;
- the establishment of park and park additions;
- the delineation of permanent sewer corridors; within an area generally bounded by 50th Avenue, 2nd Street, and the U.S. Pierhead Line at Newtown Creek and the East River;
- the elimination of portions of 48th Avenue between Vernon Boulevard and 21st Street;
- the elimination of a park between Vernon Boulevard and 11th Street,
- the elimination, discontinuance and closing of a portion of Vernon Boulevard:
- the establishment of a Public Place between 50th and 51st Avenues:
- the adjustment of grades necessitated thereby; and
- any acquisition or disposition of real properties related thereto,

in accordance with Map No. 5003 dated April 1, 2008, and signed by the Borough President.

HUNTER'S POINT SOUTH

QUEENS CB - 2

C 080362 ZMQ

Application submitted by the New York City Economic Development Corporation and the Department of Housing Preservation and Development pursuant to Sections 197-c

and 201 of the New York City Charter for an amendment of the Zoning Map, Section No. 8d: $% \left({{{\rm{C}}} \right)_{\rm{T}}} \right)$

- 1. changing from an M1-4 District to an R7-3 District property bounded by 54th Avenue, a line 530 feet easterly of 2nd Street, the U.S. Pierhead and Bulkhead Line, and 2nd Street and its southerly centerline prolongation;
- 2. changing from an M3-1 District to an R10 District property bounded by the southerly street line of 50th Avenue and its westerly prolongation, 2nd Street and its southerly centerline prolongation, the U.S. Pierhead and Bulkhead Line, and the U.S. Pierhead Line;
- 3. establishing within a proposed R7-3 District a C2-5 District bounded by 54th Avenue, a line 75 feet easterly of 2nd Street and its southerly centerline prolongation, a line 695 feet southerly of 54th Avenue, and 2nd Street and its southerly centerline prolongation;
- 4. establishing within a proposed R10 District a C2-5 District bounded by:
 - a. the southerly street line of 50th Avenue and its westerly prolongation, a line 5 feet easterly of Center Boulevard, 51st Avenue, and Center Boulevard;
 - b. the southerly street line of 50th Avenue, 2nd Street, 51st Avenue, and a line 75 feet westerly of 2nd Street;
 - c. a line 105 feet northerly of Borden Avenue, 2nd Street, a line 144 feet southerly of Borden Avenue, a line 75 feet westerly of 2nd Street, a line 75 feet southerly of Borden Avenue, Center Boulevard, Borden Avenue, a line 105 feet westerly of 2nd Street, a line 75 feet northerly of Borden Avenue, and a line 75 feet westerly of 2nd Street;
 - d. a line 118 feet northerly of 54th Avenue, 2nd Street, 55th Avenue, and a line 75 feet westerly of 2nd Street;
 - e. 54th Avenue, a line 75 feet easterly of Center Boulevard, 55th Avenue, and Center Boulevard;
 - f. the southerly boundary line of a park and its easterly prolongation, 2nd Street, 56th Avenue, and a line 75 feet westerly of 2nd Street; and
 - g. the southerly boundary line of a park and its westerly prolongation, a line 75 feet southeasterly of Center Boulevard, 57th Avenue, and Center Boulevard; and
- 5. establishing a Special Hunter's Point South District ("SHP") bounded by the southerly street line of 50th Avenue and its westerly prolongation, 2nd Street, 54th Avenue; a line 530 feet easterly of 2nd Street, the U.S. Pierhead and Bulkhead Line, and the U.S. Pierhead Line;

as shown on a diagram (for illustrative purposes only), dated April 21, 2008, and which includes CEQR Designation E-213.

HUNTER'S POINT SOUTH

N 080363 ZRQ

Application submitted by the New York City Economic Development Corporation pursuant to Section 201 of the New York City Charter for an amendment of the Zoning Resolution of the City of New York, concerning the addition of Article XII, Chapter 5 (Special Southern Hunters Point District) to establish a special district and modify related regulations in Community District 2.

Matter in <u>underline</u> is new, to be added; Matter in strikeout is old, to be deleted; Matter within # # is defined in Section 12-10;

* * * indicates where unchanged text appears in the

purpose district designated by the letters "SHP" in which special regulations set forth in Article XII, Chapter 5, apply. The Special Southern Hunters Point District appears on the #zoning maps# superimposed on other districts and its regulations supersede, supplement and modify those of the districts upon which it is imposed.

* * *

* *

Chapter 3

Comprehensive Off-Street Parking Regulations in Community Districts 1, 2, 3, 4, 5, 6, 7 and 8 in the Borough of Manhattan and a Portion of Community Districts 1 and 2 in the Borough of Queens

Applicability

13-01

In Manhattan Community Districts 1, 2, 3, 4, 5, 6, 7 and 8, and the portion of Queens Community Districts 1 and 2 bounded by Queens Plaza North, 21st Street, 41st Avenue, 29th Street, 40th Road, Northern Boulevard, 43rd Street, Skillman Avenue, 39th Street, 48th Avenue, 30th Street, 49th Avenue, Dutch Kills Canal, Newtown Creek, Second Street, the East River, the westerly prolongation of 50th Avenue, Center Boulevard, 49th Avenue, Fifth Street, Anable Basin, and the East River ("Long Island City subject area"), #accessory# off-street parking spaces, #public parking lots# and #public parking garages# shall be used or #developed# in accordance with the provisions of this Chapter, except as otherwise provided in Section 13-011 (Exceptions). In the event of a conflict between the provisions of this Chapter and those contained in special purpose district regulations or Sections 26-05 26-15 (Curb Cuts) or 37-30 (STREETSCAPE), the more restrictive provisions shall apply. For the purpose herein, the more restrictive provisions shall be considered those which permit the:

* * *

Sidewalk Cafe Regulations

14-44

Chapter 4

Special Zoning Districts Where Certain Sidewalk Cafes Are Permitted

* * *

#Enclosed# or #unenclosed sidewalk cafes# shall be permitted, as indicated, in the following special zoning districts, where allowed by the underlying zoning. #Small sidewalk cafes#, however, may be located on #streets# or portions of #streets# within special zoning districts pursuant to the provisions of Section 14-43 (Locations Where Only Small Sidewalk Cafes Are Permitted).

	*	*	*	
Queens	#Enclos	sed Sid	lewalk	#Unenclosed Sidewalk
	Cafe#			Cafe#
Downtown Jamaica Dis	trict	No		Yes
Southern Hunters Point	t District	<u>No</u>		Yes
	*	*	*	

ARTICLE VI SPECIAL REGULATIONS APPLICABLE TO CERTAIN AREAS

* * * CHAPTER 2

SPECIAL REGULATIONS APPLYING IN THE WATERFRONT AREA

62-80 WATERFRONT ACCESS PLANS

* * *

62-85 Borough of Queens

The following Waterfront Access Plans are hereby established within the Borough of Queens. All applicable provisions of Article VI, Chapter 2, remain in effect within the areas delineated by such plans, except as expressly set forth otherwise in the plans:

- Q-1: Northern Hunters Point, as set forth in Section 62-851
- Q-2: Downtown Flushing, as set forth in Section 62-852.

introducing new affordable housing;

- (d) to achieve a harmonious visual and functional relationship with the adjacent neighborhood;
- (e) to create a lively and attractive built environment that will provide daily amenities and services for the use and enjoyment of area residents, workers and visitors;
 - to take maximum advantage of the beauty of the East River waterfront and provide an open space network comprised of public parks, public open space and public access areas;
- (g) to provide flexibility of architectural design within limits established to assure adequate access of light and air to the street, and thus to encourage more attractive and economic building forms; and
- (h) to promote the most desirable use of land and building development in accordance with the district plan for Southern Hunters Point and thus conserve the value of land and buildings and thereby protect the City's tax revenues.

125-01 General Provisions

(f)

In harmony with the general purpose and intent of this Resolution and the general purposes of the #Special Southern Hunters Point District#, the regulations of the #Special Southern Hunters Point District# shall apply to all #developments#, #enlargements#, alterations and changes of #use# within the #Special Southern Hunters Point District#, except as otherwise provided in this Chapter. The regulations of all other Chapters of this Resolution are applicable, except as superseded, supplemented or modified by the provisions of this Chapter. In the event of a conflict between the provisions of this Chapter and other regulations of this Resolution, the provisions of this Chapter shall control.

125-02 District Plan and Maps

The regulations of this Chapter are designed to implement the #Special Southern Hunters Point District# Plan.

The District Plan includes the following nine maps:

- Map 1 Special Southern Hunters Point District Plan, Subdistricts and Parcels
- Map 2 Special Ground Floor Use Regulations
- Map 3 Street Wall Location
- Map 4 Minimum Base Heights of 40 feet
- Map 5 Maximum Base Heights other than 70 feet
- Map 6 Tower Areas
- Map 7 Mandatory Sidewalk Widenings and Publicly Accessible Open Area
- Map 8 Publicly Accessible Private Street and Open Area in Newtown Creek Subdistrict
- Map 9 Newtown Creek Waterfront Access Plan
- Map 10 Permitted Curb Cut Locations

125-03 Subdistricts

In order to carry out the purposes and provisions of this Chapter, the #Special Southern Hunters Point District# is divided into two subdistricts: the East River Subdistrict and the Newtown Creek Subdistrict. The East River Subdistrict is further subdivided into parcels A through G. The location and boundaries of the subdistricts and parcels are shown on Map 1 (Special Southern Hunters Point District Plan, Subdistricts and Parcels) in Appendix A.

125-04

Applicability of District Regulations

125-041

Modification of use and bulk regulations for zoning lots bounding parks

Where the #lot line# of a #zoning lot# coincides with the boundary of a #public park#, such #lot line# shall be considered to be a #street line# for the purposes of applying all #use# and #bulk# regulations of this Resolution.

Zoning Resolution

* * :

ARTICLE 1 GENERAL PROVISIONS

QUEENS CB - 2

* * *

Chapter 1 Title, Establishment of Controls and Interpretation of Regulations

* * *

11-12 Establishment of Districts

* * * Establishment of the Special Southern Hunters Point District

In order to carry out the purposes of this Resolution, as set forth in Article XII, Chapter 5, the #Special Southern Hunters Point District# is hereby established.

12-10 Definitions

* *

Special Southern Hunters Point District

The "Special Southern Hunters Point District" is a special

Q-3: Newtown Creek, in the #Special Southern Hunters Point District#, as set forth in Section 125-45 (Newtown Creek Waterfront Access Plan)

ARTICLE XII SPECIAL PURPOSE DISTRICTS

* * *

(All text is new; it is not underlined)

Chapter 5 Special Southern Hunters Point District 125-00 GENERAL PURPOSES

The "Special Southern Hunters Point District" established in this Resolution is designed to promote and protect public health, safety and general welfare. These general goals include, among others, the following specific purposes:

- (a) to encourage well-designed new development that complements the built character of the Hunters Point neighborhood;
- (b) to maintain and reestablish physical and visual public access to and along the waterfront;
- (c) to broaden the regional choice of residences by

and a debon differ a bound of the stop of difference

125-042 Modification of Article VI, Chapter 2

The provisions of Sections 62-41 (Requirements for Waterfront Public Access) and 62-60 (DESIGN STANDARDS FOR THE WATERFRONT AREA) are modified as set forth in Section 125-45 (Newtown Creek Waterfront Access Plan).

125-10 USE REGULATIONS

125-11 Ground Floor Use Along Designated Streets

Map 2 (Special Ground Floor Use Regulations) in Appendix A of this Chapter specifies locations where the special ground floor #use# regulations of this Section apply. Such regulations shall apply along the entire #street# frontage of the #building#, as indicated on Map 2.

#Uses# located on the ground floor level or within five feet of #curb level#, and within 30 feet of the #street wall# shall be limited to #commercial# or #community facility uses# permitted by the underlying district. A building's #street# frontage shall be allocated exclusively to such #uses#, except for lobby space. In no event shall the length of #street# frontage occupied by lobby space exceed, in total, 40 feet or 25 percent of the building's total #street# frontage, whichever is less, except that the length of lobby frontage need not be less than 20 feet.

125-12 Transparency Requirements

The ground floor #street wall# bounding any #community facility use# other than a #school# shall be glazed with transparent materials which may include show windows, glazed transoms or glazed portions of doors. Such glazed area shall occupy at least 50 percent of the area of each such ground floor #street wall# measured to a height of 10 feet above the level of the adjoining sidewalk or public access area, and the maximum sill height of all show windows shall be two feet six inches above the adjoining sidewalk or public access area.

The ground floor #street wall# bounding any #commercial use# shall be glazed with transparent materials which may include show windows, glazed transoms or glazed portions of doors. Such glazed area shall occupy at least 70 percent of the area of each such ground floor #street wall# measured to a height of 10 feet above the level of the adjoining sidewalk or public access area. Not less than 50 percent of such area shall be glazed with transparent materials and up to 20 percent of such area may be glazed with translucent materials. Furthermore, the maximum sill level of all show windows shall be two feet six inches above the adjoining sidewalk or public access area.

125-13

Location of Uses in Mixed Buildings

The provisions of Section 32-422 (Location of floors occupied by non-residential uses) are modified to permit #residential uses# on the same #story# as a non-#residential use# provided no access exists between such #uses# at any level containing #residences# and provided any non-#residential uses# are not located directly over any #residential uses#. However, such non-#residential uses# may be located over a #residential use# by authorization of the City Planning Commission upon a finding that sufficient separation of #residential uses# from non-#residential uses# exists within the #building#.

125-14 Security Gates

All security gates that are swung, drawn or lowered to secure commercial or community facility premises shall, when closed, permit visibility of at least 75 percent of the area covered by such gate when viewed from the #street# or any publicly accessible area, except that this provision shall not apply to entrances or exits to parking garages.

25-20 FLOOR AREA REGULATIONS

125-21

East River Subdistrict

In the East River Subdistrict, the maximum #residential floor area ratio# shall be as set forth in the table below, and no #floor area# bonuses shall apply.

Parcel	Maximum Floor Area
Parcel A	12.0
Parcel B	10.0
Parcel C	10.5
Parcel D	12.0
Parcel E	12.0
Parcel F	10.0
Parcel G	12.0

125 - 22

Newtown Creek Subdistrict

In the Newtown Creek Subdistrict, the maximum #floor area ratio# shall be 2.75, and may be increased only as set forth in this Section.

 (a) Floor area bonus for public amenities For #developments# located within the Newtown Creek Subdistrict that provide a publicly accessible private street and open area, the #floor area ratio# may be increased from 2.75 to a maximum permitted #floor area ratio# of 3.75, provided that the Chair of the City Planning Commission has pursuant to the provisions relating to #Inclusionary Housing designated areas# in Section 23-90 (INCLUSIONARY HOUSING), except that:

- the height and setback regulations of paragraph (b) of Section 23-942 shall not apply. In lieu thereof, the special height and setback regulations of Section 125-30 (HEIGHT AND SETBACK REGULATIONS), inclusive, of this Chapter shall apply, and
- (ii) The provisions of paragraph (a)(2) of Section 23-952 (Substantial rehabilitation and off-site new construction options) shall be modified to require that in the event the #lower income housing# is not located within the same Community District as the #compensated development#, it is located within a one-half mile radius of the #compensated development# in an adjacent Community District in the Borough of Queens.

125-30 HEIGHT AND SETBACK REGULATIONS

The underlying height and setback regulations shall not apply, except as set forth in this Section. In lieu thereof, the height and setback regulations of this Section,125-30, inclusive, shall apply. All heights shall be measured from the #base plane#.

125-31 Rooftop Regulations

(a) Permitted obstructions

The provisions of Section 33-42 (Permitted Obstructions) shall apply to all #buildings# within the #Special Southern Hunters Point District#, except that elevator or stair bulkheads, roof water tanks, cooling towers or other mechanical equipment (including enclosures), may penetrate a maximum height limit provided that either

- the product, in square feet, of the #aggregate width of street walls# of such obstructions facing each #street# frontage, times their average height, in feet, shall not exceed a figure equal to eight times the width, in feet, of the #street wall# of the #building# facing such frontage or,
- (2) the #lot coverage# of all such obstructions does not exceed 20 percent of the #lot coverage# of the #building#, and the height of all such obstructions does not exceed 40 feet. In addition, dormers may penetrate a maximum base height in accordance with the provisions of paragraph (c) of Section 23-621 (Permitted obstructions in certain districts).
- (b) Screening requirements for mechanical equipment

For all #developments# and #enlargements#, all mechanical equipment located on any roof of a #building or other structure# shall be fully enclosed, except that openings in such enclosure shall be permitted only to the extent necessary for ventilation and exhaust.

125-32 Balconies

Balconies shall not be permitted below a height of 70 feet. Above a height of 70 feet, balconies are permitted provided that at least 50 percent of the perimeter of the balcony is The maximum height of a #street wall# before setback shall be 70 feet, except in the locations specified on Map 5 (Maximum Base Heights other than 70 feet).

(d) Recesses

(c)

Recesses, not to exceed three feet in depth, shall be permitted on the ground floor where required to provide access to the #building#, and recesses, not to exceed five feet in depth, shall be permitted on the ground floor where required to provide access to utilities. Above the height of the second #story# or 30 feet above adjoining grade, whichever is greater, up to 30 percent of the #aggregate width of street walls# may be recessed beyond the #street line#.

Required setbacks and maximum building heights

Setbacks are required for all portions of #buildings# that exceed the applicable maximum base height, except #schools#. All required setbacks shall be provided at a height not lower than the applicable minimum base height. A setback with a depth of at least 10 feet shall be provided from any #street wall# fronting on a #wide street#, and a setback with a depth of at least 15 feet shall be provided from any #street wall# fronting on a #narrow street#, except that the depth of such setbacks may include the depth of any permitted recesses in the #street wall#. For the purposes of this paragraph, (c), the following shall be considered #wide streets#:

- (1) Second Street between 54th Avenue and Borden Avenue;
- (2) 55th Avenue between Center Boulevard and Second Street, and
- (3) Center Boulevard between 50th Avenue and 57th Avenue

Above the applicable maximum base height, the maximum building height shall be 125 feet, except where towers are permitted pursuant to Section 125-34.

125-34 Towers

Any portion of a #building# that exceeds a height of 125 feet shall comply with the following provisions:

- Tower location and maximum tower height (a) All towers shall be located entirely within a Tower Area as designated on Map 6 (Tower Areas). The maximum height of such towers shall be as indicated for the specified location on Map 6. For #buildings# higher than 165 feet, the #stories# entirely within 40 feet of the highest roof level of the #building# shall have a #lot coverage# of at least 50 percent of the #story# immediately below such #stories#, and a maximum #lot coverage# of 80 percent of the #story# immediately below such #stories#. Such reduced #lot coverage# shall be achieved by one or more setbacks on each face of the tower, where at least one setback on each tower face has a depth of at least four feet, and a width that, individually or in the aggregate, is equal to at least 10 percent of the width of such respective tower face. For the purposes of this paragraph, each tower shall have four tower faces, with each face being the side of a rectangle within which the outermost walls of the highest #story# not subject to the reduced #lot coverage# provisions have been inscribed. The required setbacks shall be measured from the outermost walls of the #building# facing each tower face. Required setback areas may overlap
 - Orientation and maximum tower size

The outermost walls of each #story# located entirely above a height of 125 feet shall be inscribed within a rectangle. The maximum length of any side of such rectangle that is parallel or within 45 degrees of being parallel to Second Street or Center Boulevard, whichever is closest, shall be 95 feet. The maximum length of any other side of such rectangle shall be 170 feet. Each #story# of a tower located entirely above a height of 125 feet shall not exceed a gross area of 11,000 square feet.

certified that such publicly accessible private street and open area comply with the design standards of Section 125-44 (Private Street Requirements in Newtown Creek Subdistrict) and Section 125-45 (Publicly Accessible Open Area in Newtown Creek Subdistrict).

- (b) Floor area increase for Inclusionary Housing
 - Within the #Special Southern Hunters Point District#, the Newtown Creek Subdistrict shall be an #Inclusionary Housing designated area#, pursuant to Section 12-10 (DEFINITIONS), for the purpose of making the Inclusionary Housing Program regulations of Section 23-90, inclusive, and this Section, applicable within the Special District.
 - (2) In the Newtown Creek Subdistrict, for #developments# that provide a publicly accessible private street and open area that comply with the provisions of paragraph (a) of this Section, the #floor area ratio# for any #zoning lot# with #buildings# containing #residences# may be increased from 3.75 to a maximum #floor area ratio# of 5.0 through the provision of #lower income housing#,

bounded by building walls, exclusive of parapet walls.

125-33 Required Street Walls

(a) Street wall location

All #street walls# of #buildings# shall be located on #street lines# of #zoning lots# as shown on Map 3 (Street Wall Location). For the purposes of applying the height and setback regulations of this Section, wherever a #building# fronts upon any #public park#, or any sidewalk widening, publicly accessible open area or private street #developed# in accordance with the design requirements of Sections 125-41 through 125-46, inclusive, the boundary of such #public park#, sidewalk widening, publicly accessible open area or private street shall be considered to be a #wide street line#

(b) Minimum base heights

All #street walls# shall extend up to at least a minimum base height of 50 feet or the height of the #building#, whichever is less, except that a minimum base height of 40 feet shall be permitted in the locations specified on Map 4 (Minimum Base Heights of 40 feet).

Maximum base heights

(c)

However, on Parcel G in the East River Subdistrict, the maximum length of the side of such rectangle that is parallel or within 45 degrees of being parallel to Second Street shall not exceed 170 feet.

Tower and base integration

Notwithstanding the setback provisions of paragraph (c) of Section 125-33, up to 50 percent of the #street wall# width of a tower may rise sheer from grade without setback.

125 - 35

(c)

(b)

Authorization for Height and Setback Modifications

Within the #Special Southern Hunters Point District#, for any #development# or #enlargement#, the City Planning Commission may modify the regulations set forth in Section 125-30, inclusive, provided the Commission finds that such modifications:

 (a) will result in a better distribution of #bulk# on the #zoning lot# and will not adversely affect access to light and air for surrounding public access areas, #streets# and properties;

- 3296
- (b) are consistent with the goals of the Special District to provide flexibility of architectural design and encourage more attractive building forms; and
- (c) will result in a #development# or #enlargement# that enhances the streetscape and is compatible with #development# in the surrounding area.

The Commission may prescribe additional conditions and safeguards to minimize adverse effects of the #development# or #enlargement# on the character of the surrounding area.

125-40 DISTRICT PLAN ELEMENTS

125-41 Sidewalk Widenings

Map 7 (Mandatory Sidewalk Widenings and Publicly Accessible Open Area) shows locations of mandatory sidewalk widenings in the East River Subdistrict. The depth of such sidewalk widenings shall be as indicated on Map 7 and shall be measured perpendicular to the #street line# unless otherwise indicated. All sidewalk widenings shall be improved to Department of Transportation standards for sidewalks, shall be at the same level as the adjoining public sidewalk, and shall be accessible to the public at all times.

125-42

Publicly Accessible Open Area Requirements on Parcels B, D, E and F

Map 7 (Mandatory Sidewalk Widenings and Publicly Accessible Open Areas) shows locations where open areas are permitted or required on Parcels B, D, E and F in the East River Subdistrict. Where any such area is provided, it shall be publicly accessible and comply with the standards of Section 37-741 (Seating), Section 37-743 (Lighting and electrical power), Section 37-744 (Litter receptacles), Section 37-745 (Bicycle parking), Section 37-746 (Drinking fountains), Section 37-747 (Public space signage), Section 37-76 (Mandatory Allocation of Frontages for Permitted Uses), and Section 37-77 (Maintenance).

In addition the provisions of Section 37-742 (Planting and trees) shall apply to such open areas, and shall be modified to require that:

- (a) at least 30 percent of each open area be comprised of planting beds;
- (b) at least two four-inch caliper trees or three ornamental trees be provided within such open areas on Parcels D and F, and
- (c) No trees shall be required within the open areas on Parcels B and E.

125-43

Publicly Accessible Open Area Requirements on Parcel G

A publicly accessible private open area shall be provided within the area of Parcel G in the East River Subdistrict shown on Map 7 (Mandatory Sidewalk Widenings and Publicly Accessible Open Area). No excavation or building permit shall be issued for any #development# on such parcel until the Chairperson of the City Planning Commission certifies to the Department of Buildings that a site plan for such open area has been submitted that is consistent with the Department of Parks and Recreation design standards used for the development of the adjacent #public park#. A certification under this paragraph shall be granted on condition that an acceptable restrictive declaration is executed and filed, binding the owners, successors and assigns to develop such publicly accessible private open area in accordance with the approved site plan and to maintain such open area in accordance with maintenance standards acceptable to the Department of Parks and Recreation

In the event that Parcel G is not owned by the City, then, prior to design and development of the publicly accessible open area, the owner of Parcel G may make a request directed to the Office of the Mayor to transfer to the City its fee simple absolute interest, free and clear of any encumbrances in the such open area. The City may accept the transfer request, provided that development of the open area is made in accordance with guidelines established by the Chairperson of the City Planning Commission and the Commissioner of the Department of Parks and Recreation, and transfer is made pursuant to such instruments as are necessary for implementation. In the event of a transfer, the #bulk# and parking computations for the #zoning lot# shall include the transferred property and such transfer shall not be deemed a #non-compliance#. this calculation shall be considered to be one tree. Such trees shall be planted at approximately equal intervals along the entire length of the curb of the private street,

125-45

Publicly Accessible Open Area in Newtown Creek Subdistrict

Where a publicly accessible private open area is provided pursuant to paragraph (a) of Section 125-22, such open area shall be located as shown on Map 8 (Publicly Accessible Private Street and Open Area in Newtown Creek Subdistrict). No excavation or building permit shall be issued for any #development# on such parcel until the Chairperson of the City Planning Commission certifies to the Department of Buildings that a site plan for such open area has been submitted that is either:

- (a) consistent with the Department of Parks and Recreation design standards for the #public park# located on 55th Avenue between Center Boulevard and Second Street, or
- (b) in the event that design standards have not been developed for the #public park# located on 55th Avenue between Center Boulevard and Second Street, acceptable to the Chairperson of the City Planning Commission and the Department of Parks and Recreation.

A certification under this paragraph shall be granted on condition that an acceptable restrictive declaration is executed and filed, binding the owners, successors and assigns to develop such publicly accessible private open area in accordance with the approved site plan and to maintain such open area in accordance with maintenance standards acceptable to the Department of Parks and Recreation. Such approved plan shall allow for pedestrian access from 55th Avenue to the residential entrance of a #building# bounding the publicly accessible private open area. The paved width of such access shall not exceed 13 feet, and its location shall be within the area shown on Map 8.

125-46 Newtown Creek Waterfront Access Plan

Map 9 shows the boundaries of the area comprising the Newtown Creek Waterfront Access Plan and the location of certain features mandated or permitted by the Plan. The plan area consists of Block 11, Lot 1, as established on (effective date of amendment).

(a) Modification of #use# requirements

All Use Group 6 and 9 #uses# listed in Section 62-212 (Waterfront-enhancing uses) shall be a permitted #use# in #Residence Districts# within the Newtown Creek Waterfront Access Plan, provided that:

- (1) such #use# is limited to not more than 10,000 square feet of #floor area# per establishment;
- (2) the total amount of #floor area# used for such #uses# does not exceed two percent of the total amount of #floor area# permitted on the #zoning lot#; and
- (3) such #uses# are located below the level of the first #story# ceiling of a #building#.

Additionally, docks for water taxis and docks or mooring facilities for non-commercial pleasure boats (Use Group 6) shall be a permitted #use# within the Newtown Creek Waterfront Access Plan.

(b) Modifications of design standards

The provisions of Sections 62-41 (Requirements for Waterfront Public Access) and 62-60 (DESIGN STANDARDS FOR THE WATERFRONT AREA) are modified at the following designated locations which are shown on Map 7: implementation of all required publicly accessible areas upon certification to the Commissioner of Buildings that a plan has been submitted that provides for an amount of public access area proportionate to the amount of #floor area# being #developed# in each phase. For any #development# located within 100 feet of a #shoreline#, the initial phase shall provide, at a minimum, the required #shore public walkway# and any adjacent #supplemental public access areas# located between such #development# and such #shore public walkway#. For any #development# that fronts upon 54th Avenue, the initial phase shall provide, at a minimum, the required publicly accessible private street.

125-50 PARKING REGULATIONS

The regulations governing permitted and required #accessory# off-street parking spaces of Article I, Chapter 3 (Comprehensive Off-Street Parking Regulations in Community Districts 1, 2, 3, 4, 5, 6, 7 and 8 in the Borough of Manhattan and a Portion of Community Districts 1 and 2 in the Borough of Queens) and Article II, Chapter 5; Article III, Chapter 6; and Article IV, Chapter 4 (Accessory Off-Street Parking and Loading Regulations) shall apply except as set forth in this Section.

General Regulations
For the purposes of Section 125-50 (PARKING

REGULATIONS), inclusive, the #floor area# of a #building# shall not include floor space used for #accessory# off-street parking spaces provided in any #story# located not more than 33 feet above #curb level#.

No <code>#public</code> parking garages<code>#</code> or <code>#public</code> parking lots<code>#</code> shall be permitted.

125-52

125 - 51

Location of off-street parking spaces

(a) Enclosure of spaces

All off-street parking spaces shall be located within facilities that, except for entrances and exits, are entirely below the level of any #street# or publicly accessible open area upon which such facility or portion thereof fronts, or shall be located, at every level above-grade, behind commercial, community facility or #residential floor area# so that no portion of such parking facility is visible from adjoining #streets# or publicly accessible open areas. Such #floor area# shall have a minimum depth of 30 feet.

(b) Rooftop landscaping

Any roof area of a parking garage not otherwise covered by a #building# and larger than 400 square feet shall be landscaped. Up to five percent of such roof area may be used for mechanical equipment, provided that such mechanical equipment is screened from view by a fence which is at least 75 percent opaque or by at least three feet of dense planting. Up to 25 percent of such roof area may be accessible solely from an adjacent #dwelling unit# and the remaining roof area shall be accessible for the recreational use of the occupants of the building in which it is located. Hard surfaced areas shall not cover more than 50 percent of such roof area. #Schools# shall be exempt from the provisions of this paragraph, (b).

125-53

Maximum Size of Permitted Accessory Group Parking Facilities

In the East River Subdistrict, Section 13-134 (Multiple use development) shall apply except that the maximum number of spaces within an #accessory# parking facility for a multiple #use development# shall be 780. Section13-141 (Location of accessory off-street parking spaces) shall not apply.

In the Newtown Creek Subdistrict, Section 13-134 shall apply except that the maximum number of spaces within an #accessory# parking facility for a multiple #use development# shall not exceed 40 percent of the number of #dwelling units# within the #development#.

125-44 Private Street Requirements in Newtown Creek Subdistrict

In the Newtown Creek Subdistrict, where a private street is provided pursuant to paragraph (a) of Section 125-22, such private street shall be constructed to minimum Department of Transportation standards for public #streets#, including lighting, curbs and curb drops. Such private street shall consist of a paved road bed with a minimum width of 34 feet from curb to curb with 13-foot wide sidewalks on each side along its entire length. Such private street shall be located as shown on Map 8 (Publicly Accessible Private Street and Open Area in Newtown Creek Subdistrict). One tree shall be planted for every 25 feet of curb length of the private street. Fractions equal to or greater than one-half resulting from (1) #Shore public walkway#

The requirements for Prototype I described in paragraph (b)(1) of Section 62-831 (Waterfront Access Plan BK-1: Greenpoint-Williamsburg) shall apply to all new #development#.

(2) #Upland connection#

A single #upland connection# shall be provided through Block 11, Lot 1 abutting the prolongation of 5th Street and extending from the shore public walkway northerly to 54th Avenue.

(3) #Supplemental public access area#

#Supplemental public access areas# shall be provided pursuant to Section 62-415, paragraph (a), and shall be located as indicated on Map 9.

125-47

Phased Implementation of Publicly Accessible Areas

In the Newtown Creek Subdistrict, the Chairperson of the City Planning Commission shall allow for the phased

125-54 Off-site Facilities in the East River Subdistrict

In the East River Subdistrict, all #accessory# off-street parking spaces may be provided within parking facilities on #zoning lots# other than the same #zoning lot# as the #uses# to which they are #accessory#, provided such parking facilities are located within the #Special Southern Hunters Point District#, and the number of parking spaces within such facility shall not exceed the combined maximum number of spaces permitted on each off-site #zoning lot# using such facility, less the number of any spaces provided on such #zoning lots#.

125-55 Location of curb cuts

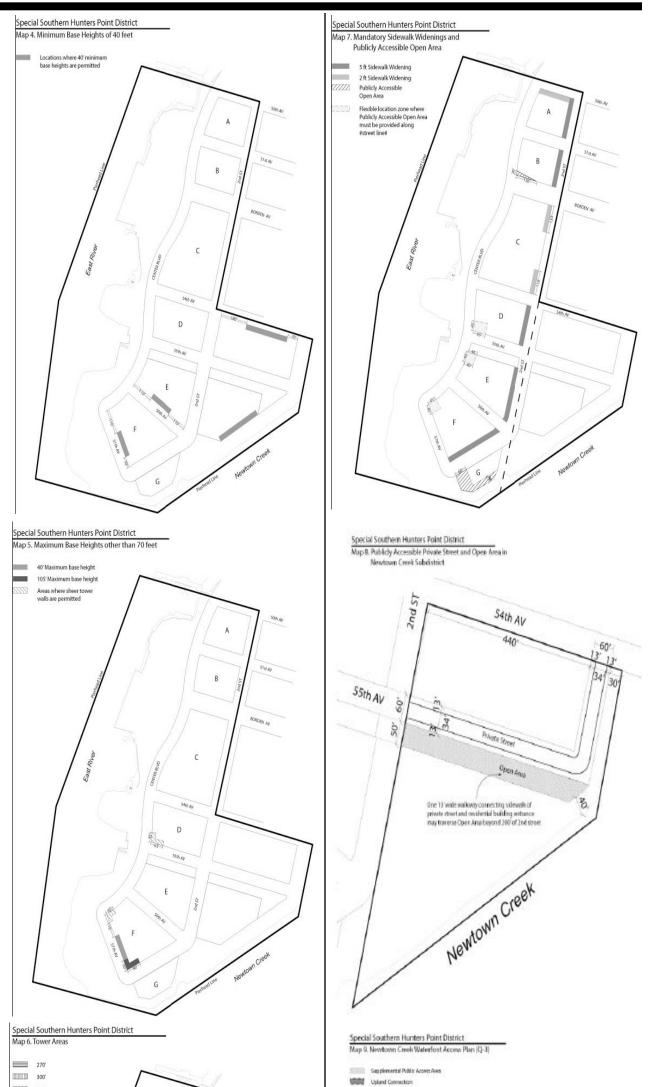
Curb cuts are permitted only in the locations indicated on Map 10 (Permitted Curb Cut Locations) in Appendix A. The aggregate width of all curb cuts provided for any #development# shall not exceed 50 feet.

125-56 Accessory Indoor Bicycle Parking

Within the #Special Southern Hunters Point District#, a designated area for #accessory# bicycle parking shall be

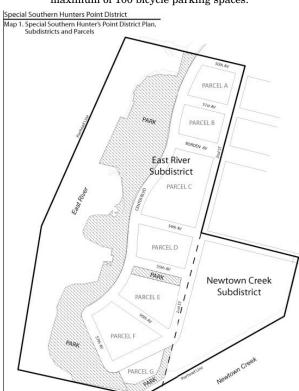
FRIDAY, OCTOBER 10, 2008

THE CITY RECORD



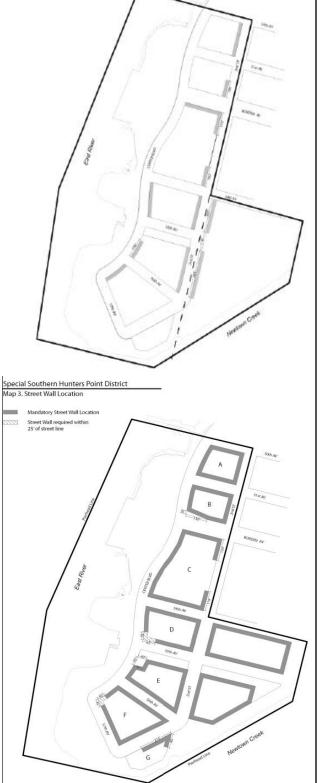
provided for all # developments # or # enlargements #. Such designated area shall be enclosed, accessible and secure, and excluded from the definition of #floor area#. #Accessory# facilities, such as lockers, showers and circulation space shall also be excluded from the definition of #floor area#.

- For #residential buildings# with ten or more #dwelling units#, one bicycle parking space shall be provided for every two #dwelling units#, up to a (a) maximum of 200 bicycle parking spaces.
- For #developments# or #enlargements# with at least 10,000 square feet of Use Group 6B office #use#, one (b) bicycle parking space shall be provided for every 5,000 square feet of such office #use#, up to a maximum of 200 bicycle parking spaces.
- For #developments# or #enlargements# with at least 10,000 square feet of Use Group 6A or 6C retail (c) #use#, one bicycle parking space shall be provided for every 5,000 square feet of such #use#, up to a maximum of 100 bicycle parking spaces.



Special Southern Hunters Point District Map 2. Special Ground Floor Use Regulations

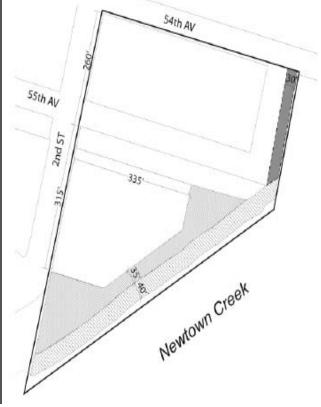
Non-residential use required on ground floo



350

KXXXX 400'





Shole Public Naikway

Special Southern Hunters Point District Map 10. Permitted Curb Cut Locations

HUNTER'S POINT SOUTH

QUEENS CB - 2 C 080364 PQQ Application submitted by the Department of Housing Preservation and Development, pursuant to Section 197-c of the New York City Charter for the acquisition of property located at 2nd Street (Block 1, Lots 1 and 10; Block 5, Lot 1; Block 6, Lots 1, 2, and 14); the bed of 54th Avenue between 2nd Street and the East River; and the bed of 55th Avenue between 2nd Street and the East River.

HUNTER'S POINT SOUTH

C 080365 HAQ QUEENS CB - 2 Application submitted by the Department of Housing Preservation and Development (HPD):

- 1) pursuant to Article 16 of the General Municipal Law of New York State for:
 - the designation of property located at 2nd a) Street (Block 1, Lots1 and 10), 54-02 2nd Street (Block 5, Lot 1), 51-24, 51-20, and 52-50 2nd Street (Block 6, Lots 1, 2, and 14), and de-mapped portions of 54th and 55th Avenues, as an Urban Development Action Area; and
 - b) an Urban Development Action Area Project for such area; and
- 2)pursuant to Section 197-c of the New York City Charter for the disposition of such property to a developer selected by HPD

to facilitate development of Hunter's Point South, a mixeduse development.

Code of the City of New York, concerning the petition of Delano Café Corp., b/b/a Delano Café · Lounge, for a revocable consent to establish, maintain and operate an unenclosed sidewalk café located at 29-02A Francis Lewis Boulevard.

CHERRY CAFÉ & RESTAURANT

QUEENS CB-1

20095043 TCQ Application pursuant to Section 20-226 of the Administrative Code of the City of New York, concerning the petition of Cherry Café & Restaurant, Inc., for a revocable consent to establish, maintain and operate an unenclosed sidewalk café located at 34-02 Broadway.

09-16

NOTICE IS HEREBY GIVEN THAT the Council has scheduled the following public hearings on the matters indicated below:

The Subcommittee on Planning, Dispositions and Concessions will hold a public hearing on the following matters in the Council Chambers, City Hall, New York City, New York 10007, commencing at 9:30 A.M. on Friday, October 17, 2008:

WILLETS POINT DEVELOPMENT PLAN

QUEENS CB - 7 C 080221 MMQ Application submitted by the New York City Economic Development Corporation, pursuant to Sections 197-c and 199 of the New York City Charter, and Section 5-430 et seq., of the New York City Administrative Code, for an amendment to the City Map involving:

- the elimination, discontinuance and closing of . streets within an area bounded by 126th Street, Northern Boulevard, Van Wyck Expressway Extension and Roosevelt Avenue;
- the adjustment of grades necessitated thereby; and any acquisition or disposition of real properties . related thereto,

in accordance with Maps No. 5000, 5001 and 5002, all dated March 25, 2008, and signed by the Borough President.

WILLETS POINT DEVELOPMENT PLAN

QUEENS CB - 7 C 080381 ZMQ Application submitted by the Economic Development Corporation and the Department of Housing Preservation and Development pursuant to Sections 197-c and 201 of the New York City Charter for an amendment of the Zoning Map, Section Nos. 10a and 10b:

- changing from an R3-2 District to a C4-4 District 1. property bounded by Northern Boulevard, the westerly line of a westerly service entrance of Van Wyck Expressway Extension, the southeasterly street line of a service entrance, the southeasterly street line of Willets Point Boulevard, the northeasterly centerline prolongation of 34th Avenue, Willets Point Boulevard, and a southerly service exit of Northern Boulevard;
- 2. changing from an M3-1 District to a C4-4 District property bounded by Northern Boulevard, a southerly service exit of Northern Boulevard, Willets Point Boulevard, the northeasterly centerline prolongation of 34th Avenue, the southeasterly street line of Willets Point Boulevard, the southeasterly street line of a service entrance, the westerly boundary line of a park, a line 1280 feet northwesterly of Roosevelt Avenue, a line 540 feet northwesterly of a U.S. Pierhead and Bulkhead Line, Roosevelt Avenue, and 126th Street; and
 - establishing a Special Willets Point District ("WP") bounded by Northern Boulevard, a westerly service entrance of Van Wyck Expressway Extension, the westerly boundary line of a park, a line 1280 feet northwesterly of Roosevelt Avenue, a line 540 feet northwesterly of a U.S. Pierhead and Bulkhead Line, Roosevelt Avenue, and 126th Street;

Community District 7, Borough of Queens as shown on a diagram (for illustrative purposes only), dated April 21, 2008, and which includes CEQR designation E-214.

In order to carry out the special purposes of this Resolution as set forth in Article IX, Chapter 8, the #Special West Chelsea District# is hereby established.

Establishment of the Special Willets Point District

 $\underline{In \ order \ to \ carry \ out \ the \ special \ purposes \ of \ this \ Resolution}$ as set forth in Article XII, Chapter 4, the #Special Willets Point District# is hereby established.

DEFINITIONS

Special West Chelsea District

Special Willets Point District

The "Special Willets Point District" is a Special Purpose District designated by the letters "WP" in which special regulations set forth in Article XII, Chapter 4, apply. The #Special Willets Point District# appears on the #zoning maps# superimposed on other districts and its regulations supplement or supersede those of the districts on which it is superimposed.

Story

12 - 10

14-44 **Special Zoning Districts Where Certain Sidewalk Cafes are Permitted**

#Enclosed# or #unenclosed sidewalk cafes# shall be permitted, as indicated, in the following special zoning districts, where allowed by the underlying zoning. #Small sidewalk cafes#, however, may be located on #streets# or portions of #streets# within special zoning districts pursuant to the provisions of Section 14-43 (Locations Where Only Small Sidewalk Cafes Are Permitted).

* Queens	* * #Enclosed	#Unenclosed
	Sidewalk	Sidewalk
	Cafe#	Cafe#
Downtown Jamaica District	No	Yes
Special Willets Point District	No	Yes

All text is new; it is not underlined

Article XII - Special Purpose Districts Chapter 4 **Special Willets Point District**

124-00 GENERAL PURPOSES

The "Special Willets Point District" established in this Resolution is designed to promote and protect public health, safety and general welfare. These general goals include, among others, the following specific purposes:

- to transform Willets Point into a diverse and (a) sustainable community that enhances connections to its surroundings through a unique combination of uses;
- to create a retail and entertainment destination (b) that catalyzes future growth and strengthens Flushing's role as a nexus of economic, social and cultural activity;
- to encourage a mix of uses that complement (c) sporting venues within Flushing Meadows - Corona Park;
- to maximize utilization of mass transit, reducing (d) the automobile dependency of the redevelopment;
- to create a livable community combining housing, (e) retail and other uses throughout the district;
- (f) to create a walkable, urban streetscape environment with publicly accessible open spaces;

The Subcommittee on Landmarks, Public Siting and Maritime Uses will hold a public hearing on the following matter in the Council Committee Room, City Hall, New York City, New York 10007, commencing at 11:00 A.M. on Thursday, October 16, 2008:

KINGS COUNTY "T" BUILDING

BROOKLYN CB - 9

20095124 HHK

Application submitted by the New York City Health and Hospitals Corporation pursuant to Section 7385(6) of its Enabling Act, respecting the leasing of approximately 14,000 square feet of space on the 5th floor of the "T Building" located on the campus of Kings County Hospital Center located at 451 Clarkson Avenue.

o9-16

NOTICE IS HEREBY GIVEN THAT the Council has scheduled the following public hearing on the matters indicated below:

The Subcommittee on Zoning and Franchises will hold a public hearing on the following matters in the Council Committee Room, City Hall, New York City, New York 10007, commencing at 9:30 A.M. on Thursday, October 16, 2008:

DELANO CAFÉ · LOUNGE

QUEENS CB-7 2009 _TCQ Application pursuant to Section 20-226 of the Administrative

WILLETS POINT DEVELOPMENT PLAN

QUEENS CB - 7

3.

N 080382 ZRQ

Application submitted by the New York City Economic Development Corporation and the Department of Housing Preservation and Development pursuant to Section 201 of the New York City Charter for amendments of the Zoning Resolution of the City of New York, concerning the addition of Article XII, Chapter 4 (Special Willets Point District), and modifications of related sections, establishing a special district in Community District 7,

Matter <u>underlined</u> is new, to be added;

Matter within # # is defined in Section 12-10; Matter in strikeout is old, to be deleted:

* indicates where unchanged text appears in the Zoning Resolution

* *

11 - 12

Establishment of Districts

In order to carry out the purposes and provisions of this Resolution, the following districts are hereby established:

* *

Establishment of the Special West Chelsea District

- (\mathbf{g}) to encourage the pedestrian orientation of ground floor uses;
 - to build upon the diversity of Queens as well as the proximity of regional transportation facilities, including the Van Wyck and Whitestone expressways, LaGuardia and JFK Airports and the Long Island Railroad;
 - to provide flexibility of architectural design within limits established to assure adequate access of light and air to the street, and thus to encourage more attractive and economic building forms; and
 - to promote the most desirable use of land and building development in accordance with the District Plan and Urban Renewal Plan for Willets Point and thus improve the value of land and buildings and thereby improve the City's tax revenues.

124-01

(h)

(i)

(j)

General Provisions

The provisions of this Chapter shall apply to all #developments#, #enlargements#, #extensions#, alterations and changes of #use# within the #Special Willets Point District#. The regulations of all other Chapters of this Resolution are applicable, except as superseded, supplemented or modified by the provisions of this Chapter.

In the event of a conflict between the provisions of this Chapter and other regulations of this Resolution, the provisions of this Chapter shall control.

124-02 Definitions

Connector street

A "connector street" shall be a way intended for general public use located and designed in accordance with requirements set forth in Section 124-31 (Standards for Streets and Blocks), inclusive.

Eastern perimeter street

The "eastern perimeter street" shall be a way intended for general public use located and designed in accordance with requirements set forth in Section 124-31 (Standards for Streets and Blocks), inclusive.

Primary retail street

The "primary retail street" shall be a way intended for general public use located and designed in accordance with requirements set forth in Section 124-31 (Standards for Streets and Blocks), inclusive.

Residential street

A "residential street" shall be a way intended for general public use located and designed in accordance with requirements set forth in Section 124-31 (Standards for Streets and Blocks), inclusive.

Retail street

A "retail street" shall be a way intended for general public use located and designed in accordance with requirements set forth in Section 124-31 (Standards for Streets and Blocks), inclusive.

Service street

A "service street" shall be a way intended for general public use located and designed in accordance with requirements set forth in Section 124-31 (Standards for Streets and Blocks), inclusive.

124-021 Modification of "Street"

For the purposes of establishing #blocks# and applying the #use#, #signage#, #street# tree, height and setback, #court#, publicly accessible open space regulations and curb cut regulations of this Chapter, #connector streets#, the #eastern perimeter street#, the #primary retail street#, #residential streets#, #retail streets# and #service streets# shall be considered #streets#, and their boundaries shall be treated as #street lines#.

124-03 District Plan and Maps

District Maps are located within Appendix A of this Chapter and are hereby incorporated and made part of this Resolution. They are incorporated for the purpose of specifying locations where special regulations and requirements set forth in the text of this Chapter apply.

The District Plan includes the following five maps:

- Map 1 District Plan
- Map 2 Mandatory Intersections
- Map 3 Location Requirements
- Map 4 Height Limits
- Map 5 Locations of Tower Walls without Setbacks

124-04 Applicability of District Regulations

124-041 Applicability of Chapter 1 of Article I

Within the #Special Willets Point District#, Section 11-15 (Environmental Requirements) shall apply, except that prior to issuing a building permit for any #development#, or for an #enlargement#, #extension# or a change of #use#, on a tax lot or #zoning lot# that has an (E) designation(s) for hazardous material contamination, noise or air quality, the Department of Buildings shall be furnished with a report from the Department of Environmental Protection of the City of New York stating: Planning Commission, pursuant to Section 124-16 (Authorization for Electrical Utility Substations)

124-043 Applicability of Chapter 4 of Article VII

The following special permit by the City Planning Commission shall not be applicable:

Section 74-61 (Public Transit, Railroad or Electric Utility Substations) shall not apply to electrical utility substations. In lieu thereof, such #uses# shall be allowed within the #Special Willets Point District# upon authorization of the City Planning Commission, pursuant to Section 124-16 (Authorization for Electrical Utility Substations)

124-05 Certification f

Certification for Large Developments

The requirements of this Section shall apply to #zoning lots# of at least 200,000 square feet of #lot area#, containing #developments# or #enlargements# resulting in at least 100,000 square feet of #floor area# on such #zoning lots#.

No building permit shall be issued until the Chairperson of the City Planning Commission certifies to the Department of Buildings that such #developments# or #enlargements# comply with the provisions of this Section.

A set of drawings of sufficient scope and detail shall be submitted showing that:

- (a) all #streets# and private streets within or abutting the proposed #development# or #enlargement# comply with the provisions of Section 124-31 (Standards for Streets and Blocks), inclusive;
- (b) all #streets# and private streets within or abutting the proposed #development# or #enlargement# are constructed to grades acceptable to the Commissioner of Buildings and the Commissioner of Transportation;
- (c) all publicly accessible open areas within or abutting the proposed #development# or #enlargement# comply with the provisions of Section 124-40 (PUBLICLY ACCESSIBLE OPEN SPACE REQUIREMENTS), inclusive; and
- (d) for any portion of the #Special Willets Point District# not within the proposed #development# or #enlargement# and for which a certification pursuant to this Section has not been obtained, plans shall be submitted showing that the #development# or #enlargement# that is the subject of this certification will not preclude such portions of the #Special Willets Point District# from complying with the provisions of Section 124-31 and 124-40 under future certifications pursuant to this Section.

The Chairperson may allow for phased #development# upon certification to the Commissioner of Buildings that a plan has been submitted that provides for the completion of any private streets and publicly accessible open spaces that are integral to the #development# of a #building# or #buildings# within each phase.

The Chairperson shall modify the provisions of Section 124-31 (Standards for Streets and Blocks), inclusive, to the minimum extent necessary in the event that the Fire Department determines in writing that such modifications are required under law or regulation governing adequate fire access.

All required private streets and publicly accessible open areas, once certified in accordance with the provisions of this Section, shall be duly recorded in the form of a signed declaration of restrictions, including a maintenance and operation agreement, indexed against the property, binding the owners, successors and assigns to provide such private streets and publicly accessible open areas and public access thereto in accordance with the plans certified by the Chairperson of the City Planning Commission. Such declaration or maintenance and operation agreement shall require that a bond be posted that would ensure that the private streets and public access areas are maintained in accordance with the declaration or maintenance and operation agreement and are closed only at authorized times. The filing of such declaration in the Borough Office of the Register of the City of New York shall be a precondition for the issuance of a building permit.

use# provided no access exists between such #uses# at any level containing #residences# and provided any non-#residential uses# are not located directly over any #residential uses#. However, such non-#residential uses# may be located over a #residential use# by authorization of the City Planning Commission upon a finding that sufficient separation of #residential uses# from non-#residential uses# exists within the #building#.

124-112

Residential entrances on residential streets

Each ground floor #dwelling unit# on a #residential street# shall be directly accessible from such #residential street#. No more than one entrance to a #residential street# shall be required for any one ground floor #dwelling unit#.

124-12

Regulation of Commercial Uses in Area B

- (a) Within Area B, #commercial# and special permit #uses# shall be limited to those #uses# permitted in a C1-4 District and physical culture or health establishments pursuant to Section 73-36, provided that #commercial uses# shall be located no more than 100 feet from a #connector street#, 34th Avenue, Willets Point Boulevard or Area A.
- (b) Within Area B, #uses# permitted in the underlying district shall be permitted within an area east and south of Willets Point Boulevard and contiguous with Area A, provided that such area shall be limited to 115,000 square feet in land area.

124-13 Uses Permitted As-of-Right

The following special permits shall not apply. In lieu thereof, such uses shall be permitted as-of-right as described below:

Section 74-41 (Arenas, Auditoriums, Stadiums or Trade Expositions) shall not apply for trade expositions with a capacity in excess of 2,500 persons provided that the facility has a #floor area# of no more than 400,000 square feet.

(Section 73-482 (In Commercial or Manufacturing Districts) shall not apply for group parking facilities exceeding 225 spaces, provided such facilities comply with the regulations set forth in Section 124-50 (OFF-STREET PARKING REGULATIONS), inclusive.

In #buildings# with frontage on 126^{th} Street, the following special permits shall not apply. In lieu thereof, such uses shall be permitted as-of-right:

Section 73-244 (In C2, C3, C4*, C6-4**, M1-5A, M1-5B, M1-5M and M1-6M Districts and the Special Tribeca Mixed Use District) shall not apply for eating and drinking establishments with a capacity of more than 200 persons, which shall be permitted as-of-right within 100 feet of a #Residence District# boundary.

Section 73-36 (Physical Culture or Health Establishments)

Section 74-46 (Indoor Interactive Entertainment Facilities)

Sections 73-35 (Amusement Arcades) and 74-47 (Amusement Arcades)

124-14 Retail Continuity

(b)

The following regulations shall apply within Area A to all portions of #buildings# with frontage on 126th Street, the #primary retail street#, the #retail streets#, #connector streets#, and, in the event that a utility easement is retained on the #block# bounded by Roosevelt Avenue and 126th Street, along the frontage of the publicly accessible open space required by paragraph (d) of Section 124-42.

(a) Ground floor #uses#

#Uses# located on the ground floor level or within five feet of #base flood elevation# shall be limited to #commercial uses# permitted by the underlying district, but not including #uses# listed in Use Groups 6B, 6E, 8C, 8D, 9B, 10B or 12D. A building's frontage shall be allocated exclusively to such #uses#, except for lobby space or entryways, parking where permitted pursuant to Section 124-50, inclusive, and vehicular access where permitted pursuant to Section 124-53 (Curb Cut restrictions). Such #uses# shall have a minimum depth of 50 feet measured from any #street wall# facing 126th Street, the #primary retail street# or #connector streets#.

- (a) in the case of an (E) designation for hazardous material contamination, that environmental requirements related to the (E) designation have been met for that lot; or
- (b) in the case of an (E) designation for noise or air quality, that the plans and drawings for such #development# or #enlargement# will result in compliance with the environmental requirements related to the (E) designation.

124-042 Applicability of Chapter 3 of Article VII

The following special permit by the Board of Standards and Appeals shall not be applicable:

Section 73-16 (Public Transit, Railroad or Electric Utility Substations) shall not apply to electrical utility substations. In lieu thereof, such #uses# shall be allowed within the #Special Willets Point District# upon authorization of the City In addition, the private streets and publicly accessible open areas integral to the #development# or #enlargement# of a #building# or #buildings# shall be recorded on the certificate of occupancy for such #building# or #buildings# by the Department of Buildings and shall be a condition of issuance of such certificate of occupancy.

124-10 SPECIAL USE REGULATIONS

The #use# regulations of the underlying district are modified as set forth in this Section, inclusive.

124-11 Regulation of Residential Uses

124-111 Location of residential use within buildings

The provisions of Section 32-422 (Location of floors occupied by non-residential uses) shall be modified to permit #residential uses# on the same #story# as a non-#residential In no event shall the length of such frontage occupied by lobby space or entryways exceed, in total, 40 feet or 25 percent of the building's frontage, whichever is less, except that the width of a lobby need not be less than 20 feet.

Maximum length of establishments facing 126th Street and the #primary retail street#

The length of ground floor frontage occupied by any establishment shall not exceed 110 feet along 126th Street and 65 feet along the #primary retail street#. Such maximum lengths shall apply within 50 feet of any #street wall# facing 126th Street and the #primary retail street#. However, the provisions of this paragraph, (b), shall not apply within 300 feet of Northern Boulevard. (c) Access

> Access to each ground floor establishment shall be provided directly from a #street#.

(d) Transparency

For any new #development# or #enlargement#, each ground floor #street wall# shall be glazed with materials which may include show windows, glazed transoms or glazed portions of doors. Such glazed area shall occupy at least 70 percent of the area of each such ground floor #street wall#, measured to a height of 10 feet above the level of the adjoining sidewalk or public access area. Not less than 50 percent of such glazed area shall be glazed with transparent materials and up to 20 percent of such area may be glazed with translucent materials.

However, in locations where such ground floor #street wall# above the level of the adjoining sidewalk or public access area is below #base flood elevation#, the required glazed area shall occupy an area measured from #base flood elevation# to a height 10 feet above #base flood elevation#.

124-15

Modification of Sign Regulations

The height of all #signs# shall be measured from #base flood elevation#. The underlying #sign# regulations shall apply, except as set forth in this Section.

- Within Area A, the #sign# regulations of a C4 (a) District shall apply, except for #street walls# facing Roosevelt Avenue, Northern Boulevard and 126th Street.
- Within Area B, the #sign# regulations of a C1 (b) District shall apply, except that within the area described in paragraph (b) of Section 124-12, the sign regulations of a C4 district shall apply.
- Within Area A, for #street walls# facing Roosevelt (c) Avenue or Northern Boulevard, the #sign# regulations of a C4 District shall apply, except that #signs# shall be limited to 85 feet in height.
- For #street walls# facing 126th Street to a height of (d) 35 feet, the #sign# regulations of a C4 District shall apply, provided that the maximum projection of any #sign# from the exterior wall of a #building# shall be four feet, and the transparency requirements of paragraph (d) of Section 124-14 are met
- For #street walls# facing 126th Street above 35 feet (e)in height, the #sign# regulations of a C4 District shall apply except that all permitted #signs#, including #illuminated signs# and #flashing signs#, shall be permitted without limitation on #surface area#, provided that:
 - (1) no such #signs# are higher than 85 feet;
 - (2)the maximum projection of any #sign# from the exterior wall of a #building# shall be four feet, except that projections not exceeding six feet are permitted, provided that such projections beyond four feet shall comprise not more than 20 percent of the #surface area# of all such #signs# on the establishment; and
 - no #sign# attached to a #building or other (3)structure# shall extend above any parapet wall or roof of such #building or other structure#
- (f) Within 150 feet of the neighborhood park required pursuant to Section 124-40 paragraph (a), #flashing signs# whose message is visible from such park shall not be permitted.
- The provisions of Section 32-67 (Special Provisions (g) Applying Along District Boundaries) shall not apply in the #Special Willets Point District#.

124-17 **Special Permit for Cogeneration Power Plant**

The Board of Standards and Appeals may permit a combined heat and power cogeneration plant not to exceed 100,000 square feet in #floor area#, provided that:

- (a) the power plant is designed to maximize both electric and thermal cogeneration system efficiency to the greatest extent feasible;
- (b) a detailed energy analysis is submitted to the Board demonstrating that the system as designed will operate with maximum efficiency and perform more effectively than a traditional, powerpurchased-from-grid, system; and
- the power plant is designed primarily to serve the (c) #Special Willets Point District#.

In addition, the Board shall refer such application to the Department of Environmental Protection for a report to ensure that the power plant is designed to maximize cogeneration efficiency to the greatest extent feasible and that the system as designed will operate with maximum efficiency and perform more effectively than a traditional, power-purchased-from-grid system.

The Board may prescribe appropriate conditions or safeguards to minimize adverse effects on the character of the surrounding area including safety devices, emissions limits, and the concealment of such use with building enclosures, landscaping, buffer zones or other methods.

124-18 **Special Permit for Wastewater Treatment Plant**

The Board of Standards and Appeals may permit an enclosed membrane bio-reactor wastewater treatment plant not to exceed 100,000 square feet in #floor area# on a site not to exceed 40,000 square feet in area, provided that the following findings are made:

- (a) that in all cases the proposed plant promotes and protects the public health, safety and general welfare;
- (b) the proposed plant will be adequate for anticipated #development# in the area to be served;
- the proposed plant is designed primarily to serve (c) the #Special Willets Point District#;
- the site for such #use# is so located as to minimize (d) the adverse effects on the integrity of existing and future development, and to minimize the interruption of the continuity of retail frontage;
- (e) the architectural and landscaping treatment of such #use# will blend harmoniously with the rest of the area; and
- (f) that such #use# will conform to the performance standards applicable to M1 Districts.

In addition, the Board shall refer such application to the Department of Health and the Department of Environmental Protection for a report to ensure that the site-specific design of the enclosed, membrane bio-reactor waste water treatment plant meets all city and state health and effluent standards.

The Board may prescribe appropriate conditions or safeguards to minimize adverse effects on the character of the surrounding area including requirements for soundproofing, safety devices, and the concealment of such #use# with building enclosures, landscaping, buffer zones or other methods.

124-19

Location and Other Requirements for Specific Uses 124-191

Convention center

A trade exposition center, hereinafter referred to as a convention center, is permitted in the #Special Willets Point District# only in accordance with this Section and shall be located on a #connector street#. A convention center may only be located in the area as depicted on Map 3 (Location Requirements), being entirely within 650 feet of Northern Boulevard.

Roosevelt Avenue and 126th Street.

124-193

Location of office uses in towers

Use Group 6B office #uses# located on any #story# entirely above 120 feet in height shall be located entirely within 600 feet of the intersection of Roosevelt Avenue and 126th Street.

124-20 **BULK REGULATIONS**

In the #Special Willets Point District#, bulk regulations shall be as set forth in this Section, inclusive.

124-21 **Floor Area Regulations**

#Zoning lots# containing less than 200,000 square feet of #lot area# shall not exceed a #floor area ratio# of 2.0.

#Zoning lots# containing at least 200,000 square feet of #lot area# shall have a maximum #floor area ratio# as follows:

- Within Area A: (a)
 - (1)#Zoning lots# of at least 28 acres of #lot area# shall have a maximum #commercial floor area ratio# of 2.0 and a maximum total #floor area ratio# of 4.6.
 - (2)For #zoning lots# less than 28 acres:
 - (i) North of the centerline of 34th Avenue, now or formerly, the maximum #commercial floor area ratio# shall be 2.0 and the maximum total #floor area ratio# shall be 3.4.
 - South of the centerline of 34th (ii) Avenue, now or formerly, the maximum #commercial floor area ratio
shall be 2.0 and the maximum total #floor area ratio# shall be 5.0.

Within Area B:

(b)

- (1)#Zoning lots# of at least 33 acres of #lot area# shall have a maximum #commercial floor area ratio# of 2.0 and a maximum total #floor area ratio# of 2.25.
- (2)For #zoning lots# less than 33 acres:
 - (i) North of the centerline of 34th Avenue, now or formerly, the #floor area ratio# shall not exceed 2.0.
 - (ii) South of the centerline of 34th Avenue, now or formerly, and north and west of the centerline of Willets Point Boulevard, now or formerly, the maximum #commercial floor area ratio# shall be 2.0 and the maximum total #floor area ratio# shall be 3.0.
 - (iii) South and east of the centerline of Willets Point Boulevard, now or formerly, the maximum #commercial floor area ratio# shall be 2.0 and the maximum total #floor area ratio# shall be 4.0.

124-22 **Height and Setback Regulations**

The height and setback regulations of this Section shall apply throughout the #Special Willets Point District#, except that #developments# or #enlargements# that result in less than 100,000 square feet of #floor area# on #zoning lots# of less than 200,000 square feet shall be limited to the height and setback regulations of an R6B District. The height of all #buildings or other structures# shall be measured from the level of the adjoining sidewalk or other publicly accessible open area. For the purposes of this Section, 34th Avenue and Willets Point Boulevard shall be considered to be #connector streets#, 127th Street shall be considered to be a #residential street#, and public access areas provided pursuant to paragraph (d) of Section 124-42 (Types and Standards of Publicly Accessible Open Space) shall be considered a #connector street#.

Authorization for Electrical Utility Substations

The City Planning Commission may authorize electrical utility substations in the #Special Willets Point District# in order to serve the needs of the Special District, and the regulations thereof shall be modified as necessary to accommodate the operational needs of the substation, upon authorization of the City Planning Commission, provided the Commission finds that:

- (a) the architectural and landscaping treatment of such #use# will blend harmoniously with the abutting area to the extent reasonably permitted by the operational needs of the substation; and
- (b) if the site proposed for such #use# is within Area A, that there are difficulties in locating such #use# within Area B.

The City Planning Commission may, consistent with costeffective operations and capital planning, and the operational needs of the substation, prescribe appropriate conditions and safeguards on matters necessary to effectuate the provisions of paragraph (a) of this Section which are not regulated by other applicable codes, laws, rules or regulations. The applicant shall provide the Department of City Planning with a general description of such codes, laws, rules or regulations and a certification that the proposed substation shall comply therewith.

Furthermore, a convention center may not be located within 200 feet of 126th Street, and any portion of a convention center located between 200 feet and 450 feet of 126th Street shall be limited to no more than 50,000 square feet of #floor area#.

Section 124-14 (Retail Continuity) shall not be applicable to a convention center. In lieu thereof, the transparency requirements of this Section shall apply to the #street wall# of the convention center facing a #connector street#. Such #street wall# shall be glazed with materials which may include show windows, glazed transoms or glazed portions of doors. Such glazed area shall occupy at least 50 percent of the area of such #street wall#, measured to a height of 15 feet above the level of the adjoining sidewalk or public access area. Not less than 40 percent of such area shall be glazed with transparent materials.

The main entrance(s) of such convention center shall be on a #connector street#.

124-192 Location of theaters

Theaters comprising over 10,000 square feet in #floor area# shall be located entirely within 600 feet of the intersection of

Street Wall Location and Base Heights (a)

(1)

(2)

Except along 126th Street, Northern Boulevard and #residential streets#, at least 70 percent of the #aggregate width of street walls# shall be located within eight feet of the #street line# or public access area and shall extend without setback to at least a minimum base height of 60 feet or the height of the building, whichever is less, The maximum height of a #building or other structure# before setback shall be 85 feet. However, the minimum base height of a convention center shall be 40 feet or the height of the #building#, whichever is less.

Along 126th Street, at least 80 percent of

the #aggregate width of street walls# shall be located within 60 feet of the #street line# of 126th Street and shall extend to at least a minimum base height of 60 feet, or the height of the #building#, whichever is less. The maximum height of a #building or other structure# before setback shall be 85 feet. However, for #buildings# directly opposite Citifield Stadium, a setback lower than 60 feet shall be permitted provided that:

- for #buildings# greater than 85 feet in height, an additional setback is provided between a height of 60 and 85 feet; and
- (ii) eating and drinking establishments with outdoor seating on terraces overlooking 126th Street are provided on the second #story#. Such terraces shall be located on the roof level above the ground floor level of the #building#, at a height not lower than 20 feet or higher than 30 feet above the level of the sidewalk fronting the 126th #street wall# of the #building#, and shall have a minimum depth of 15 feet.
- (3)Along #residential streets#, at least 70 percent of the #aggregate width of street walls# shall be located within eight feet of the #street line# or public access area and shall extend without setback to at least a minimum base height of 40 feet or the height of the building, whichever is less. The maximum height of a #building or other structure# before setback shall be 85 feet. Where #street walls# facing #residential streets# contain ground floor #dwelling units#, such #street walls# shall be set back at least four feet from the #street line#. The #building# may project into the required setback area provided that:
 - (i) any such projection does not exceed 20 feet in width;
 - (ii) any such projection does not exceed 25 feet in height;
 - (iii) the aggregate width of all such projections at the level of any #story# shall not exceed 50 percent of the width of the #street wall# of the #building#; and
 - (iv) all such projections are at least 10 feet apart.
- (4) Along Northern Boulvard, no portion of a #street wall# shall be located closer to Northern Boulevard than eight feet. At least 70 percent of the #aggregate width of street walls# shall be located between eight and 15 feet of the Northern Boulevard #street line# and shall extend without setback to at least a minimum base height of 60 feet or the height of the #building#, whichever is less, The maximum height of a #building or other structure# before setback shall be 85 feet.
- (5) Wherever an open area is provided between the #street wall# of a #building# and the #streetline#, such area shall be planted, except at entrances to and exits from the #building#, and except where non-#residential uses# are provided at the ground floor level of the #building#.

Required setbacks and maximum building height

located entirely above a height of 120 feet shall not exceed a gross area of 11,000 square feet.

(2) Maximum tower length

The maximum length of any #residential story# located entirely above a height of 120 feet shall not exceed 170 feet. Such length shall be measured by inscribing within a rectangle the outermost walls of the tower at the level of each #story# entirely above a height of 120 feet. No side of such rectangle shall exceed a length of 170 feet.

(3) Orientation

The length of any #residential story# located entirely above a height of 120 feet shall be at least 1.5 times its width and oriented so that the long side of such tower faces within 25 degrees of geographical south. Such length shall be measured by inscribing within a rectangle the outermost walls of the tower at the level of each #story# entirely above a height of 120 feet. The orientation provisions of this paragraph, (3), need not apply if at least 75 percent of all towers in the #Special Willets Point District# for which building permits have been issued comply with such provisions.

(4) Tower top articulation

For towers containing #residences#, the highest three #stories#, or as many #stories# as are located entirely above a height of 120 feet, whichever is less, shall have a #lot coverage# of at least 50 percent of the #story# immediately below such #stories#, and a maximum #lot coverage# of 80 percent of the #story# immediately below such #stories#. Such reduced #lot coverage# shall be achieved by one or more setbacks on each face of the tower, where at least one setback on each tower face has a depth of at least four feet, and a width that, individually or in the aggregate, is equal to at least 10 percent of the width of such respective tower face. For the purposes of this paragraph, each tower shall have four tower faces, with each face being the side of a rectangle within which the outermost walls of the highest #story# not subject to the reduced #lot coverage# provisions have been inscribed. The required setbacks shall be measured from the outermost walls of the #building# facing each tower face. Required setback areas may overlap.

(5) Distance between towers

The minimum distance between all towers shall be 60 feet.

(6) Tower walls without setbacks

To permit a #building# to rise from grade to a tower portion without setback, the setback provisions of paragraph (b) of this Section shall not apply to any portion of a #building# located within the tower wall location areas shown on Map 5, provided that this exception from paragraph (b) of this Section shall not apply to more than one tower for each #block#.

(d) Maximum total height

The maximum height of any #building or other structure# shall be as depicted on Map 4 (Height Limits). The height limits established in Map 4 include reference points for two airport referenced imaginary surfaces, as defined in Section 61-30, that are continuous planes, and one area with a maximum height limitation of 232 feet above mean sea level. The coordinates of the points are as follows:

73°50'42.9"W	40°45'38.1"N
73°50'36.8"W	$40^\circ45'45.6"\mathrm{N}$
73°50'26.6"W	40°45'39.3"N
73°50'33.6"W	40°45'30.7"N
	73°50'36.8"W 73°50'26.6"W

The height limits hereby established supersede the height limits described in Article VI, Chapter 1 (SPECIAL REGULATIONS APPLYING AROUND MAJOR AIRPORTS). Application may be made to the Board of Standards and Appeals pursuant to Section 73-66 (Height Regulations around Airports) for a permit to construct a #building or other structure# in excess of what is permitted pursuant to this paragraph, (d), provided that such application is also referred to the Port Authority of New York and New Jersey. be limited to 675 feet;

(c)

(d)

where a #block# bounds the intersection of 126th Street and Roosevelt Avenue, such length shall be limited to 575 feet; and

#blocks# or portions of #blocks# east of a line 600 feet east of and parallel to126th Street and west of a line 1,350 feet east of and parallel to 126th Street shall have a maximum distance between intersections on a #connector street# of 218 feet, except where a #block# includes a convention center or the minimum two-acre park required pursuant to Section 124-40 (PUBLICLY ACCESSIBLE OPEN SPACE REQUIREMENTS). Where public pedestrian access between a #connector street# and another #street# on the same #block# is located no less than 218 feet from both intersections on a #connector street# through provision of open space pursuant to Section 124-40, inclusive, such #block# or a portion of a #block# east of a line 600 feet east of and parallel to126th Street and west of a line 1,350 feet east of and parallel to 126th Street may have a maximum distance between intersections on a #connector street# that does not exceed 400 feet, provided that there is only one such #block# in the Special District.

124-312 New streets

The provisions of this Section shall apply to all private streets constructed after (effective date of amendment):

(a) #Primary retail street#

One #primary retail street# shall be provided parallel to, or generally parallel to, 126th Street, and comply with the following requirements:

- (1) The western boundary of such #street# shall be not less than 220 feet and not more than 320 feet from 126th Street.
- (2) Such #street# shall intersect two #retail streets# and two #connector streets#.
- (3) The width of such #street# shall be a minimum of 70 feet and a maximum of 80 feet, comprised of:
 - (i) two 15 foot wide sidewalks, one adjacent to each curb;
 - two nine foot wide strips, one adjacent to each sidewalk that can be used as either parking lanes or pedestrian amenity areas that may include landscaping, seating and walkways;
 - (iii) two travel lanes in the center of the #street# totaling 22 feet in width; and
 - (iv) one optional eight to 10 foot wide landscaped median located on the centerline of the #street# between the two travel lanes provided that the #street# width shall not exceed 72 feet without such median.
- #Connector streets#

(3)

(ii)

(b)

Two #connector streets# shall be provided as follows:

- (1) One #connector street# shall intersect 126th Street opposite 34th Avenue within the area shown on Map 2.
- (2) One #connector street# shall intersect 126th Street opposite the south side of Citifield Stadium within the area shown on Map 2.

Except as provided in paragraph (c)(6) of this Section, setbacks are required for all portions of #buildings# that exceed a height of 85 feet. Such setbacks shall be provided at a height not lower than 60 feet. The depth of the required setback shall be at least 10 feet measured from any required #street wall# fronting on a #wide street#, and at least 15 feet from any required #street wall# fronting on a #narrow street#. Where portions of #buildings# that exceed a height of 85 feet are not located above a required #street wall#, such portions shall be set back at least ten feet from a #wide street line# and at least 15 feet from a #narrow street line#. However, dormers may penetrate a height of 85 feet in accordance with the provisions of paragraph (c) of Section 23-621 (Permitted obstructions in certain districts). Within the area shown on Map 4 as limited to 232 feet above mean sea level, no portion of a #building# shall exceed a height of 120 feet except in accordance with the tower provisions of paragraph (c) of this Section.

(c) Towers

Within the area shown on Map 4 as limited to 232 feet above mean sea level, any #story# of a #building# located above a height of 120 feet shall comply with the provisions of this paragraph, (c). Such portions of a #building# are hereinafter referred to as "towers."

(1) Maximum tower size

Each #residential story# of a tower

124-30 MANDATORY IMPROVEMENTS

124-31 Standards for Streets and Blocks

#Developments# or #enlargements# that result in a total of at least 100,000 square feet of #floor area# on #zoning lots# of at least 200,000 square feet, shall front upon #streets# that comply with the requirements of this Section, inclusive.

124-311 Maximum length of blocks

The maximum length of a #block# shall be 450 feet, except that:

- (a) where a #block# includes a convention center, such length shall be unlimited;
- (b) where a #block# bounds the intersection of 126th Street and Northern Boulevard, such length shall

- Both #connector streets# shall intersect with the #primary retail street# and with each other at a point east of the #primary retail street#.
- (4) The width of each #connector street# shall be at least 75 feet and no more than 86 feet, comprised of:
 - (i) two 15 foot wide sidewalks, one adjacent to each curb;
 - two nine foot wide strips, one adjacent to each sidewalk that can be used as either parking lanes or pedestrian amenity areas that may include landscaping, seating and walkways; and
 - (iii) at least two travel lanes and not more than three travel lanes totaling at least 22 feet and not more than 33 feet in width, and one bike lane at least five feet wide.
- (5)

Where a convention center fronts upon a #connector street#, the requirements set

forth in this paragraph, (b), shall be modified to eliminate the nine foot wide strip and, in lieu thereof, require a 12 foot wide drop off lane that, in the aggregate, shall not exceed 300 feet.

(c) #Retail streets#

A minimum of two and maximum of three #retail streets# shall be provided as follows:

- (1)One #retail street# shall intersect 126th Street opposite the entrance to Citifield stadium, within the area shown on Map 2;
- (2)One #retail street# shall intersect 126th Street opposite the north side of Citifield Stadium within the area shown on Map 2;
- Two #retail streets# shall intersect with (3)the **#primary** retail street**#**;
- (4)The width of each #retail street# shall be no more than 68 feet wide, comprised of:
 - two 13 foot wide sidewalks, one (i) adjacent to each curb;
 - two ten foot wide strips, one (ii) adjacent to each sidewalk that can be used as pedestrian amenity areas that may include landscaping, seating and walkways; and
 - (iii) two travel lanes totaling at least 22 feet in width.

#Eastern perimeter street# (d)

> One #eastern perimeter street# shall be provided as follows:

- The eastern boundary of such #street# (1)shall be within 20 feet of the eastern boundary of the #Special Willets Point District#, extending between Roosevelt Avenue and a #connector street#;
- The width of such #street# shall be at (2)least 62 feet and no more than 75 feet, comprised of:
 - (i)a 13 foot wide sidewalk along (i) its western boundary and a sidewalk at least five feet wide along its eastern boundary;
 - (ii) two eight foot wide strips, one adjacent to each sidewalk that can be used as either a parking lane or as pedestrian amenity areas that may include landscaping, seating and walkways; and
 - (iii) at least two and no more than three travel lanes totaling at least 20 feet and not more than 33 feet in width.

(e) #Residential street#

(f)

follows:

All #streets#, other than those listed in paragraphs (a) through (d) of this Section, that have one or more ground floor #dwelling units# fronting on the #street# shall be considered #residential streets#, except where such #street# is designated a #service street# pursuant to paragraph (f) of this Section. #Residential streets# shall be provided as follows:

- A #residential street# shall be a minimum (1) of 62 feet wide and a maximum of 64 feet wide, comprised of:
 - two 13 foot wide sidewalks, one (i) adjacent to each curb;

intersection of 126th Street and Roosevelt Avenue

- A #service street# shall be a minimum of 62 feet wide and a maximum of 64 feet wide, comprised of:
 - (i) Two 13 foot wide sidewalks, one adjacent to each curb;
 - (ii) two eight foot wide strips, one adjacent to each sidewalk that can be used as either a parking lane or as pedestrian amenity areas that may include landscaping, seating and walkways; and
 - two travel lanes totaling (iii)between 20 and 22 feet in width.

124-32 **Street Tree Planting**

(2)

All new #developments# or #enlargements# shall provide and maintain trees of not less than three-inch caliper at the time of planting in the sidewalk adjacent to the #building# on the side of the sidewalk closest to the travel lane. All such trees shall be provided for the entire length of the frontage of the #building#, for every 25 feet of such frontage, except where curb cuts or utilities make such planting infeasible. Species shall be selected, installed and maintained in accordance with specifications established by the Department of Parks and Recreation. However, street trees need not be provided where such trees may interfere with truck movements in the loading area for a convention center.

124-33

Mandatory Sidewalk Widening

In the event that 34th Avenue remains a mapped street, all #developments# or #enlargements# on 34th Avenue shall provide a sidewalk widening of no less than 13 feet in width. No obstructions shall be permitted from the lowest level to the sky except for those permitted pursuant to Section 37-53, paragraph(f)(3). When one end of the sidewalk widening abuts an existing building, the special design treatment specified in Section 37-53, paragraph (f)(5) shall be required.

124-34

Roof Design Requirements

Any roof of a facility containing off-street parking spaces, not otherwise covered by a #building#, which is larger than 400 square feet shall be landscaped. Up to five percent of such roof area may be used for mechanical equipment, provided that such mechanical equipment is fully enclosed, except that openings in such enclosure shall be permitted only to the extent necessary for ventilation and exhaust, and that it is screened from view by a fence which is at least 75 percent opaque or by at least three feet of dense planting. Up to $25\,$ percent of such roof area may be accessible solely from an adjacent #dwelling unit# and the remaining roof area shall be accessible for the recreational use of the occupants of the building in which it is located. Hard surfaced areas shall not cover more than 50 percent of such roof area.

124-40 PUBLICLY ACCESSIBLE OPEN SPACE REQUIREMENTS

Publicly accessible open spaces shall be provided as specified in this Section, inclusive. In the event of a conflict between the provisions of this Section, inclusive, and any underlying regulation, the provisions of this Section shall govern.

124-41

Amount of Publicly Accessible Open Space

Publicly accessible open space within the #Special Willets Point District# shall total not less than eight acres. Such required amounts shall be open to the sky and shall not include any sidewalks required pursuant to this Section or sidewalk widenings pursuant to Section 124-33.

For #developments# or #enlargements# that result in a total of at least 100,000 square feet of #floor area# on #zoning lots# of at least 200,000 square feet, the following amount of ded for each

of Parks and Recreation is provided within such park.

126th Street

The provisions of this paragraph, (b), shall apply along the western boundary of #blocks# bounding 126th Street:

- A sidewalk with a minimum width of 15 (1) feet shall be located adjacent to the curb, and have an elevation not higher than one foot above the level of the road bed.
- A pedestrian amenity area at least 20 feet (2)wide and no more than 35 feet wide shall be located between such sidewalk and the #street wall# of any #building# fronting upon 126th Street. Pedestrian circulation space at least five feet wide shall be provided within such area within 1.5 feet of the #ground floor elevation# of such #street walls# to allow pedestrian movement in a direction parallel with the #street# and connecting with sidewalks of #streets# intersecting 126th Street;
- On each such #block# there shall be a (3)minimum of two ramps connecting the sidewalk along 126th Street and the pedestrian circulation space. In addition, stairways shall be provided linking the sidewalk and pedestrian circulation space so that each establishment on the #block# with entrances facing 126th Street is readily accessible by such stairs or ramps; and
- (4)All publicly accessible open spaces shall comply with the provisions of Sections 37-725 (Steps), 37-726 (Permitted obstructions), 37-728 (Standards of accessibility for persons with disabilities), 37-73 (Kiosks and Open Air Cafes) and 37-74 (Amenities) except for the following modifications
 - Section 37-73, paragraph (b) (i) shall be modified to permit open air cafes to be at a different elevation from adjoining public access areas and from adjoining sidewalks.
 - (ii) Section 37-73, paragraphs (c)(4) and (d) shall not apply to the certification of open air cafes in the Special District, and the filing of plans for open air cafes in the Borough Office of the City Register shall not be required.
 - (iii) For publicly accessible open space on the western boundary of #blocks# facing Citifield Stadium, Section 37-73, paragraph (b) shall be modified to limit the aggregate area of open air cafes to no more than 50 percent of the public access area, and to allow open air cafes to occupy up to 75 percent of #street# frontage.
 - (iv) In Section 37-741, the requirement for a minimum of one linear foot of required seating for every two linear feet of #street# frontage within 15 feet of the #street line# shall not apply.
 - For public access areas on the (v) western boundary of #blocks# facing Citifield Stadium, Section 37-741 shall be modified so that seating for open air cafes may count toward the seating requirement, in the category of

			publicly accessible open space shall be provided for each
	(ii)	two eight foot wide strips, one	1,000 square feet of #floor area#:
		adjacent to each sidewalk that	
		can be used as either a parking	Within Area A:30 square feet
		lane or as pedestrian amenity	Within Area B:50 square feet.
		areas that may include	
		landscaping, seating and	Such publicly accessible open space may be transferred from
		walkways; and	the #zoning lot# containing the #development# or
	(iii)	two travel lanes totaling	#enlargement# to any other #zoning lot# in the #Special Willets Point District# provided that such publicly accessible
		between 20 and 22 feet in width.	open space meets the requirements of Section 124-42, inclusive.
(f)	#Service street#		124-42
All nev	wly constructed #stre	ets#, other than those listed in	Types and Standards of Publicly Accessible Open
paragr	aphs (a) through (e)	of this Section, shall be improved	Space

The following types and standards of publicly accessible open space shall apply:

Park (a)

At least one park not less than two acres in area shall be provided. Such park shall be bounded on all sides by #streets# or a #school#, and at least one of the #streets# bounding the park shall be a #connector street#. No portion of such park shall be closer than 200 feet from the boundaries of the #Special Willets Point District#. Up to five percent of the area of such outdoor park may be covered by a #building or other structure#. A minimum of fifty percent of such park shall be planted, except that the planted area may be reduced to forty percent if a playground acceptable to the Department

movable seating, provided that 25 percent of the linear seating capacity is provided through other seating types.

- (vi) For publicly accessible open space not on the western boundary of #blocks# facing Citifield Stadium, Section 37-742 shall be modified to require planters, planting beds and accessible lawns at a rate of $200\,$ square feet for every 1,000 square feet of publicly accessible open space.
- Section 37-747 (Public space (vii) signage) shall not apply; in lieu thereof, $paragraph\left(i\right)$ (Hours of Access) of this Section shall apply.
- (c) **Roosevelt** Avenue

Along the south side of #blocks# bounding Roosevelt Avenue, the following provisions shall apply:

> (1)A bike lane with a minimum width of five feet shall be located no more than 16 feet from the curb line:

(1) A #service street# may only be located as one of the #streets# bounding:

as a #service street#. A minimum of 50 percent of the #uses#

flood elevation# fronting a #service street# shall contain non-

located on the ground floor level or within five feet of #base

#residential uses#. #Service streets# shall be provided as

- (i) a #block# that bounds the intersection of 126th Street and Northern Boulevard; and
- (ii) a #block# that bounds the

- (2) A pedestrian amenity area at least 20 feet in width and not more than 45 feet in width shall be provided between the bike lane and the #street wall# of a #building#; and
- (3) Within the pedestrian amenity area, there shall be a sidewalk with a minimum width of 13 feet, generally parallel to Roosevelt Avenue, linking the sidewalk along 126th Street to either a sidewalk along the #eastern perimeter street#, if built, or the sidewalk leading to the Roosevelt Avenue Bridge.
- (4) A minimum of 50 percent of the pedestrian amenity area shall be planted.
- (d) #Block# at Roosevelt Avenue and 126th Street

In the event that a utility easement is retained on the #block# bounded by Roosevelt Avenue and 126th Street, the following improvements shall be provided:

- (1) An entry plaza of at least 7,000 square feet shall be provided adjacent to the intersection of 126th Street and Roosevelt Avenue, as follows:
 - (i) the plaza shall include no less than 60 feet and no more than 80 feet of frontage along 126th Street;
 - (ii) each #use# or establishment with frontage on the plaza shall include at least one entrance to such plaza;
 - at least two amenities shall be provided from among those listed in Section 37-748, except that a kiosk that provides information instead of food service shall also be permitted; and
 - (iv) the area of such plaza does not overlap with the requirements of paragraph (c) of this Section for Roosevelt Avenue.
- (2) A central plaza of at least 20,000 square feet shall be provided as follows:
 - (i) the plaza shall have at least 100 feet of frontage on a #connector street#;
 - (ii) the prolongation of the centerline of the #primary retail street# shall intersect with such plaza; and
 - (iii) such plaza shall meet the pedestrian amenity standards of paragraph (b)(4) of this Section for 126th Street.
 - (iv) a minimum of 15 percent of such plaza shall be planted.
- (3) A pedestrian corridor area shall be provided linking the entry plaza required pursuant to paragraph (d)(1) of this Section and the central plaza required pursuant to paragraph (d)(2) of this Section, as follows:
 - (i) such corridor shall be at least 60 feet in width and include, within such width, a 40 foot utility easement;
 - (ii) such corridor shall be at least 150 feet in length;
 - (iii) each #use# or establishment

movements in the loading area for a convention center located on any such #block#; and

- (3) A minimum of 70 percent of such open area shall be planted.
- (f) #Eastern perimeter street#

Along the #eastern perimeter street# between the required sidewalk and the eastern boundary of the #Special Willets Point District#, an open area with a minimum depth of eight feet and a maximum depth of 15 feet shall be provided. At least 70 percent of such open area shall be planted.

Convention center

(g)

If a convention center is provided, a pedestrian amenity area shall be required between the #street line# and the #street wall# of the convention center. The pedestrian amenity area shall have a depth of at least 10 feet and not more than 22 feet and shall meet the standards of paragraph (b)(4) of this Section for 126th Street.

(h) Standards for additional areas

If the amount of public access areas required pursuant to paragraphs (a) through (g) of this Section does not total eight acres, the difference shall be provided in the form of one or more public access areas located not closer than 100 feet to the boundary of the #Special Willets Point District#.

(i) Hours of Access

All publicly accessible open space shall be accessible to the public from sunrise to one hour after sunset. Entry plaques for public access areas over one-half acre in size shall be provided as described in paragraph (a) of Section 37-751, except that the number of such plaques shall be provided so that one such plaque is located at each point of entry to such publicly accessible open space, and lettering at least one inch in height shall be provided stating the words, "Open to the public:" followed by hours permitted pursuant to this paragraph (i).

(j) Active Recreation

A minimum of one-half acre of public access area shall be designed for active recreational use. This area may be located anywhere within the eight acres of publicly accessible open space required within the #Special Willets Point District#. Such area may include rooftop areas, provided that adequate public access is provided to the general public and that, regardless of the size of such rooftop area, entry plaques are provided for each point of entry pursuant to paragraph (i) of this Section. Access to such areas shall comply with the Americans with Disabilities Act of 1990.

124-50 OFF-STREET PARKING REGULATIONS

Off-street parking shall be provided for all required parking spaces and loading as specified by the underlying district, except as modified by the special regulations of this Section, inclusive.

124-51 Use and Location of Parking Facilities

The provisions of this Section shall apply to all off-street parking spaces within the #Special Willets Point District#.

Floor space used for parking shall be exempt from the definition of #floor area#.

Parking facilities with over 225 parking spaces shall provide adequate reservoir space at the vehicular entrances to accommodate either ten automobiles or five percent of the total parking spaces provided in such facility, whichever amount is greater, but in no event shall such reservoir space be required for more than 50 automobiles.

(a) All off-street parking spaces shall be located within facilities that, except for entrances and exits, meet the following standards:

the exterior building wall between the bottom of the floor of each parking deck and no less than three feet above such deck and a total of at least 50 percent of such #street wall# with adjacent parking spaces consists of opaque materials. A parking structure so screened shall be permitted only in the following locations:

(i)

(ii)

Except within #blocks# that bound the intersection of 126th Street and Northern Boulevard or 126th Street and Roosevelt Avenue, a parking facility may be located adjacent to a #street wall# facing 126th Street above a height of 35 feet and limited to a height of 85 feet, provided that no less than 60 percent and no more than 70 percent of the surface area of the portion of such #street wall# with adjacent parking spaces consists of one or more of the following: #signs#, graphic or sculptural art, or living plant material. At least 25 feet of #commercial#, #community facility# or #residential floor area# shall separate such parking spaces from any other adjacent #street#;

- A parking facility may be located adjacent to a #street wall# limited to a height of 85 feet on a #block# that bounds the intersection of 126th Street and Northern Boulevard provided that such #street wall# is on Northern Boulevard and is more than 100 feet from 126th Street, and provided that no less than 60 percent and no more than 70 percent of the surface area of the portion of such #street wall# with adjacent parking spaces consists of one or more of the following: #signs#, graphic or sculptural art, or living plant material. At least 25 feet of #commercial#, #community facility# or #residential floor area# shall separate such parking spaces from adjacent #residential#, #connector#, or #primary retail streets#;
- (iii) A parking facility not on a #block# that bounds the intersection of 126th Street and Northern Boulevard may be located adjacent to a #street wall# limited to a height of 40 feet facing Northern Boulevard, provided that such #street wall# with adjacent parking spaces is on Northern Boulevard and is more than 100 feet from 126th Street. At least 25 feet of #commercial#, #community facility# or #residential floor area# shall separate such parking spaces from any other adjacent #street#;
- (iv) A parking facility may be located adjacent to a #street wall# on a #block# that bounds the intersection of 126th Street and Roosevelt Avenue, provided that such #street wall# with adjacent parking spaces is more than 100 feet from 126th Street, Roosevelt Avenue and at least 25 feet from any #connector street#:

- with frontage on such corridor shall include at least one entrance to such corridor; and
- (iv) each side of such corridor area shall be planted with street trees of not less than three-inch caliper at the time of planting for the entire length of such corridor, at a rate of one tree for every 25 feet of the length of each side of such corridor.

(e) Northern Boulevard Along the north side of #blocks# bounding Northern Boulevard, the following provisions shall apply:

- A sidewalk with a minimum width of 13 feet shall be located adjacent to the curb and have an elevation not higher than one foot above the road bed of Northern Boulevard;
- (2) An open area at least eight feet wide and no more than 15 feet wide shall be located between the sidewalk and the #street wall# of a #building#, except that such area need not be provided where such areas may interfere with truck

- (1) are located entirely below the level of any #street# or publicly accessible open area upon which such facility, or portion thereof, fronts; or
- (2) are located in a #cellar# no more than four feet above grade within Area B, provided that the #street wall# is set back at least four feet from the #street line# except for projections permitted pursuant to Section 124-22, paragraph (a)(3) and planted areas are provided pursuant to Section 124-22, paragraph (a)(5) and further provided that 50 percent of such #street wall# with adjacent parking spaces consists of opaque materials; or
- (3) are located, at every level above-grade, behind #commercial#, #community facility# or #residential floor area# at least 25 feet from any #street wall# or public access area; or
- (4) are located above-grade and adjacent to a #street wall# or public access area, provided that any non-horizontal parking deck structures are not visible from the exterior of the #building# in elevation view and opaque materials are located in

(v)

(vi)

- A parking facility may be located adjacent to a #street wall# limited to a height of 40 feet facing the eastern boundary of the #Special Willets Point District[#], within 200 feet of such eastern boundary, so that such parking facility is not visible from a #connector street#. At least 25 feet of #commercial#, #community facility# or #residential floor area# shall separate such parking spaces from adjacent #residential# and #connector streets#.
- A parking facility may be located adjacent to a #street wall# where such #street wall# is on a #service street#, provided that at least 25 feet of #commercial#, #community facility# or #residential floor area# shall separate such parking spaces from adjacent #residential#, #connector#, #retail# or #primary retail streets#;

- (b) All parking facilities with parking spaces adjacent to an exterior building wall that is not a #street wall# shall provide screening of such exterior wall so that any non-horizontal parking deck structures are not visible from the exterior of the #building# in elevation view and opaque materials are located in the exterior building wall between the bottom of the floor of each parking deck and no less than three feet above such deck and a total of at least 50 percent of such exterior building wall with adjacent parking spaces consists of opaque materials.
- (c) All parking facilities shall not be open to the sky, and all parking facilities shall have a roof that meets the design requirements of Section 124-34.
- (d) All #accessory# off-street parking spaces may be made available for public use. However, any such space shall be made available to the occupant of a #residence# to which it is #accessory# within 30 days after written request therefore is made to the landlord. Furthermore, if #accessory# and public parking spaces are provided on the same #block#, all such spaces shall be located within the same parking facility.
- (e) A maximum of five percent of required #accessory residential# off-street parking spaces may be made available as car share spaces. Fractions equal to or greater than one-half resulting from this calculation shall be considered to be one space. These spaces shall be #used# by motor vehicles that are provided by a certified car share operator, in accordance with the provisions of this paragraph, for rental on an hourly basis. Car share spaces shall be located at unstaffed, self-service locations (except if located within a facility that includes attended parking spaces), and the certified car share operator shall not, with the exception of leased parking spaces, maintain a place of business on the #zoning lot#, have any employees located there, or erect any #sign# on any portion thereof, except that one #sign# with an area not exceeding one square foot shall be permitted. Car share spaces shall be for vehicles that are generally be available for pick-up 24 hours per day. Car share spaces in accordance with the provisions of this paragraph, (e), shall not be considered #commercial uses# and shall be exempt from the definition of #floor area#. The provisions of Section 36-46 (Restrictions on Use of Accessory Off-Street Parking Spaces) shall not apply to such car share spaces. The Buildings Commissioner shall permit car share spaces only if the Chair of the City Planning Commission, in consultation with the Commissioner of Transportation, has certified that:
 - (1) the proposed car share operator is engaged in the business of providing car share services to the general public;
 - (2) the owner of the #accessory# off-street parking facility has signed an agreement with such car share operator limiting any car share spaces to permitted car sharing #use#; and
 - (3) the number of proposed car share spaces is in compliance with this paragraph (e).
 - All #accessory# off-street parking spaces may be provided within parking facilities in #buildings# other than the same #building# as the #uses# to which they are #accessory#, provided that:
 - (1) the off-street parking space within such facility is counted only once in meeting the parking requirements for a specific #building#; and
 - (2) such parking facilities are located within the #Special Willets Point District#; or
 - (3) such parking facilities are located within distances specified by Sections 36-421 (Maximum distance from zoning lot) and 36-43 (Off-site spaces for Commercial or

#floor area#. For a convention center, the maximum aggregate width of curb cuts on any frontage shall be limited to 100 feet, except that curb cuts shall be unlimited when located directly adjacent to the loading area of the convention center. All curb cuts shall be achieved with minimal reduction to the grade of the sidewalk over which they pass.

124-54 Indoor Bicycle Parking

Within the #Special Willets Point District#, a designated area for #accessory# bicycle parking shall be provided for all #developments# or #enlargements#. Such designated area shall be enclosed, accessible and secure, and excluded from the definition of #floor area#. #Accessory# facilities, such as lockers, showers and circulation space shall also be excluded from the definition of #floor area#.

- (a) For #residential buildings# with ten or more #dwelling units#, one bicycle parking space shall be provided for every two #dwelling units#, up to a maximum of 200 bicycle parking spaces.
- (b) For #developments# or #enlargements# with at least 10,000 square feet of Use Group 6B office #use#, one bicycle parking space shall be provided for every 5,000 square feet of such office #use#, up to a maximum of 200 bicycle parking spaces.
- (c) For #developments# or #enlargements# with at least 10,000 square feet of Use Group 6A or 6C retail #use#, one bicycle parking space shall be provided for every 10,000 square feet of such #use#, up to a maximum of 100 bicycle parking spaces.

124-60 SPECIAL PERMIT TO MODIFY USE OR BULK REGULATIONS

For any #development#, #enlargement#, alteration or change of #use# within the #Special Willets Point District#, the City Planning Commission may permit modification of the #use# or #bulk# regulations, except #floor area ratio# provisions, provided the Commission shall find that such:

- (a) modification will aid in achieving the general purposes and intent of the Special District;
- (b) #use# modification will encourage a lively pedestrian environment along the street, or is necessary for, and the only practicable way to achieve the programmatic requirements of the #development#;
- (c) #bulk# modifications will enhance the distribution of #bulk# within the Special District;
- (d) #bulk# modifications will permit adequate access of light and air to surrounding streets; and
- (e) #development# or #enlargement# will relate harmoniously to the character of the surrounding area.

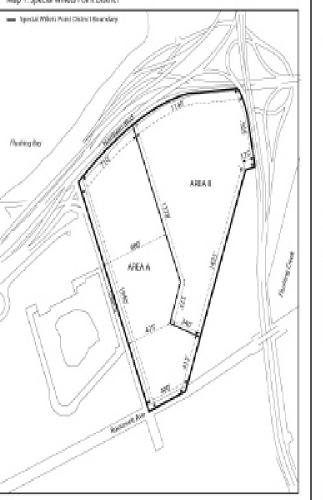
The Commission may prescribe appropriate conditions and safeguards to minimize adverse effects on the character of the surrounding area.

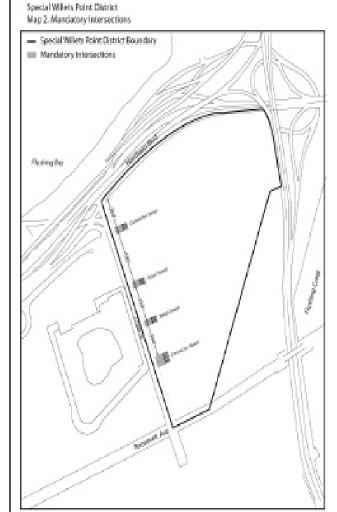
Appendix A Special Willets Point District

- Map 1 -Special Willets Point DistrictMap 2 -Mandatory Intersections
- Map 3 Location Requirements for Convention Center, Cinema and Office Tower
- Map 4 -Height LimitsMap 5 -Locations of Tower Walls without Setbacks

* * *

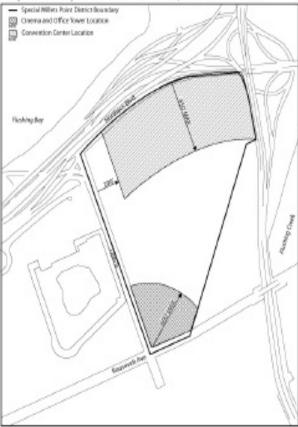
Special Willets Point District Map 1. Special Willets Point District



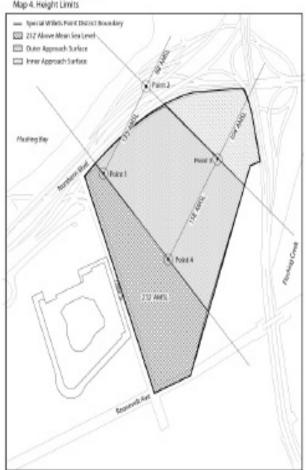


Special Willets Point District

Map 3. Location Requirements for Convention Center, Cinema and Office Tower



Special Wilets Point District Map 4. Height Limits



Community Facility Uses), as applicable.

124-52 Loading Restrictions

(f)

Loading areas shall not be permitted within 75 feet of 126th Street or within 50 feet of the #primary retail street#. Loading areas for a convention center #use# shall not be permitted within 100 feet of a #connector street#.

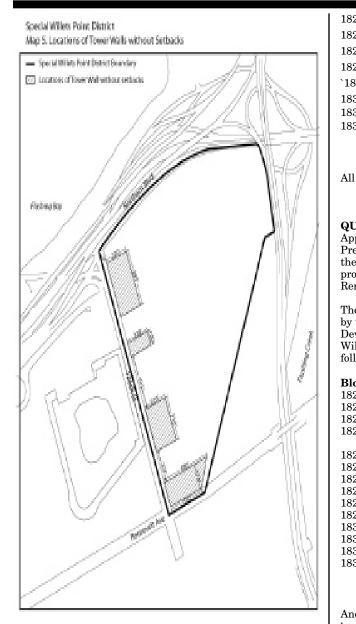
124-53 Curb Cut Restrictions

No driveway curb cuts for parking facilities or loading berths shall be permitted along 126th Street, the #primary retail street#, the #connector streets#, across from public open space of two or more acres, and within 50 feet of the intersection of any #streets#, , except for a convention center or a #transient hotel# with a minimum of 50,000 square feet of #floor area#, and except that the City Planning Commission may authorize curb cuts, provided the Commission finds that such curb cuts are needed, do not unduly inhibit surface traffic or pedestrian flow and do not impair the essential character of the surrounding area.

Where permitted, the maximum aggregate width of curb cuts on any frontage shall be limited to 24 feet for #residential streets# and 60 feet for all other #streets#, except that the maximum shall be 100 feet for #blocks# that bound the intersection of 126th Street and Northern Boulevard or 126th Street and Roosevelt Avenue and for #blocks# that contain a #transient hotel# with a minimum of 50,000 square feet of



🖝 o10



WILLETS POINT DEVELOPMENT PLAN

QUEENS CB - 7

N 080383 HGQ

Designation of the Willets Point Urban Renewal Area, as an area appropriate for urban renewal, pursuant to Section 504 of Article 15 of the General Municipal (Urban Renewal) Law of New York State, located in Community District 7 in the Borough of Queens and described as follows:

Blocks Land Use Lots 1820Commercial 1, 6, 9, 18, 34, 108 1821 Commercial 1, 6, 16, 25, 27 1822 Commercial 1, 5, 7, 17, 21, 23, 28, 33, 55, 58 1823Commercial 1, 3, 5, 7, 12, 14, 19, 20, 21, 23, 26, 28, 33, 40, 44, 47, 52, 55, 58, 59,601824 Commercial 1, 12, 19, 21, 26, 28, 33, 38, 40, 45.53 Commercial 1825 1, 19, 21, 25, 28, 30, 37, 46, 48, 53, 55, 58 1826 Commercial 1, 5, 14, 18, 20, 31, 35 1827 Commercial 1 1, 4, 8, 11, 13, 17, 21, 23, 29, 34, 1828Commercial 37.39 Commercial 1829 19, 21, 40, 71 Commercial 1, 9, 10, 21 1830 1831 Commercial 1, 10, 35 1832 Commercial 1, 101833Commercial 1 (p/o), 103, 111, 117, 120, 141,

26	1, 5, 14, 18, 20, 31, 35		
27	1		
28	1, 4, 8, 11, 13, 17, 21, 23, 29, 34, 37, 39		
29	19, 21, 40, 71		
330	1, 9, 10, 21		
31	1, 10, 35		
32	1, 10		
33	1 (partial), 103, 111, 117, 120, 141, 143, 151, 155,		
	158, 165, 166, 168, 170, 172, 177, 179, 180, 186,		
	188, 192, 197, 199, 201, 203, 212, 215, 230, 300, 425		
mapped and/or built streets within the project boundary			
Willets Point Development Plan			
UEENS CB - 7 C 080385 HDQ plication submitted by the Department of Housing eservation and Development, pursuant to Section 197-c of			

Ap suant to Section 197-c of Pres the New York City Charter, for the disposition of city-owned property comprising the sites within the Willets Point Urban Renewal Area.

The properties are to be disposed to a developer to be selected by the Department of Housing Preservation and Development for redevelopment in accordance with the Willets Point Urban Renewal Plan and consist of the following:

Blocks Lots 1820 $1,\,6,\,9,\,18,\,34,\,108$ 18211, 6, 16, 25, 271822 $1,\,5,\,7,\,17,\,21,\,23,\,28,\,33,\,55,\,58$ 1823 $1,\,3,\,5,\,7,\,12,\,14,\,19,\,20,\,21,\,23,\,26,\,28,\,33,\,40,\,44,$ 47, 52, 55, 58, 59, 60 1824 $1,\,12,\,19,\,21,\,26,\,28,\,33,\,38,\,40,\,45,\,53$ 1825 1, 19, 21, 25, 28, 30, 37, 46, 48, 53, 55, 58 1826 1, 5, 14, 18, 20, 31, 35 1827 1828 $1,\,4,\,8,\,11,\,13,\,17,\,21,\,23,\,29,\,34,\,37,\,39$ 1829 19, 21, 40, 71 1830 1, 9, 10, 21 18311, 10, 35 1, 10 18321833 1 (p/o), 103, 111, 117, 120, 141, 143, 151, 155, 158, 165, 166, 168, 170, 172, 177, 179, 180, 186, 188, 192, 197, 199, 201, 203, 212, 215, 230, 300, 425

And all mapped and/or built streets within the project boundary, Borough of Queens, Community District 7

320 STERLING STREET

Application submitted by the New York City Department of Housing Preservation and Development for Council approval, pursuant to Section 577 of the Private Housing Finance Law, for a modification to a previously approved Urban Development Action Area Project and related tax exemption located at 320 Sterling Street, Council District no. 40, Borough of Brooklyn.

CITYWIDE ADMINISTRATIVE SERVICES

DIVISION OF REAL ESTATE SERVICES PUBLIC HEARINGS

NOTICE IS HEREBY GIVEN THAT A REAL PROPERTY ACQUISITIONS AND DISPOSITIONS PUBLIC HEARING, in accordance with Section 824 of the New York City Charter, will be held at 10:00 a.m. on October 29, 2008 in the second floor conference room, 22 Reade Street, in Manhattan.

IN THE MATTER OF a proposed lease for The City of New York, as Tenant, of approximately 19,861 rentable square feet of space on part of the sixth floor at 33-00 Northern Boulevard (Block 214 and Lot 210) in the Borough of Queens for the Office of Court Administration to use as an office and for records storage or for such other use as the Commissioner of the Department of Citywide Administrative Services may determine.

The proposed lease shall be for a period of fifteen (15) years

10007, (212) 788-7490, no later than FIVE (5) BUSINESS DAYS PRIOR TO THE PUBLIC HEARING.

TDD users should call VERIZON relay services.

COMMUNITY BOARDS

PUBLIC HEARINGS

PUBLIC NOTICE IS HEREBY GIVEN THAT the following matters have been scheduled for public hearing by **Community Boards:**

BOROUGH OF BROOKLYN

COMMUNITY BOARD NO. 18 - Wednesday, October 15, 2008, 8:00 P.M., Kings Plaza Community Room, Flatbush Avenue and Avenue V, Brooklyn, NY

Continued Public Hearing on an application by Mercy Home for Children, 243 Prospect Park West, under the auspices of the New York State Office of Mental Retardation and Developmental Disabilities (OMRDD), to establish a community residence at 1641 East 53rd Street, a detached two-family brick frame 1 3/4 story cape style house.

The Capital and Expense Budget Submissions for Fiscal Year 2010, community residents are invited to submit budget requests at this time for consideration by the Board for inclusion in the Board's Budget submissions for FY' 10. **o9-15**

BOROUGH OF BROOKLYN

Community Board #18 - Public Hearing on Capital and Expense Budget for FY 2010 will take place on Wednesday, October 15, 2008 at 8:00 P.M. at King's Plaza Community Room, Flatbush Avenue and Avenue V, Brooklyn.

BOROUGH OF BRONX

Community Board #3 - Public Hearing on Capital and Expense Budget for FY 2010 will take place on Tuesday, October 14, 2008 at 6:00 P.M. at the Office of Bronx Community Board #3, 1426 Boston Road (E170 Street and Prospect Avenue).

o8-14

BOROUGH OF BRONX

Community Board #9 - Public Hearing on Capital and Expense Budget for FY 2010 will take place on Thursday October 16, 2008 at 7:00 P.M. at Community Board 9, 1967 Turnbull Avenue, Suite 7, Bronx, NY 10473.

09-16

BOROUGH OF BROOKLYN

COMMUNITY BOARD #10 - Public Hearing on Capital and Expense Budget for FY 2010 will take place on Monday, October 20, 2008 at 7:15 P.M. at Knight of Columbus, 1305 86th Street, Brooklyn.

COMMUNITY BOARD #16 - Public Hearing on Capital and Expense Budget for FY 2010 will take place on Tuesday, October 28, 2008 at 7:00 P.M. at 444 Thomas S. Boyland Street, Brooklyn.

BOROUGH OF MANHATTAN

COMMUNITY BOARD #6 - Public Hearing on Capital and Expense Budget for FY 2010 will take place on Wednesday, October 15, 2008 at 7:00 P.M. at NYU Medical Center, 550 First Avenue, Classroom B.

06-10

CONSUMER AFFAIRS

PUBLIC HEARINGS

NOTICE IS HEREBY GIVEN, PURSUANT TO LAW, that the New York City Department of Consumer Affairs will hold a Public Hearing on Wednesday, October 15, 2008, at 2:00 P.M., at 66 John Street, 11th floor, in the Borough of Manhattan, on the following petitions for sidewalk café

143, 151, 155, 158, 165, 166,	145, 151, 155, 156, 165, 166, Commencing upon Substantial Completion of alterations and		revocable consent:		
168, 170, 172, 177, 179, 180,	improvements at an annual rental of \$430,122.00 (\$21.66 per square foot) for the first five (5) years, \$469,224.00 (\$23.63	1)	117 Avenue Of The Americas Food Corp.		
186, 188, 192, 197, 199, 201,	per square foot) for the next (5) years and \$539,607.60		117 Avenue Of The Americas, in the Borough of		
203, 212, 215, 230, 300, 425	(\$27.17 per square foot) for the last five (5) years, payable in equal monthly installments at the end of each month.		Manhattan (To establish, maintain, and operate an unenclosed sidewalk café for a term of two years.)		
All mapped and/or built streets within the project boundary	The Landlord will provide the Tenant with twelve (12)				
Willets Point Development QUEENS CB - 7 C 080384 HUQ	parking spots; three (3) spots will be charged at a rate of \$150.00 per month per spot and nine (9) spots will be charged at a rate of \$250.00 per spot per month, for a total of \$2,700.00 per month.	2)	151 Mulberry Street Corp. 151 Mulberry Street, in the Borough of Manhattan (To continue, maintain, and operate an unenclosed		
Application submitted by the Department of Housing	\$2,100.00 per month.		sidewalk café for a term of two years.)		
Preservation and Development, pursuant to Section 505 of Article 15 of the General Municipal (Urban Renewal) Law of New York State and Section 197-c of the New York City Charter, for the Willets Point Urban Renewal Plan for the Willets Point Urban Renewal Area. The following properties are proposed for acquisition:	The Tenant shall have the right to renew the lease for a period of five (5) years at 100% of fair market value, payable in equal monthly installments at the end of each month. The Tenant shall have the right to cancel the Lease one time only on the seventh (7th), tenth (10th) and thirteenth (13th) year anniversary of the Lease Commencement Date on nine (9) months prior written notice. Should the Tenant terminate the lease, then the Tenant shall pay \$160,000.00 to the Landlord.	3) 4)	 205 East 75th Street LLC 205 East 75th Street, in the Borough of Manhattan (To establish, maintain, and operate an unenclosed sidewalk café for a term of two years.) 23rd 9th Restaurant Corp. 368 West 23rd Street, in the Borough of Manhattan (To continue, maintain, and operate an enclosed 		
Blocks Lots			sidewalk café for a term of two years.)		
1820 1, 6, 9, 18, 34, 108	Further information, including public inspection of the	5)	54th Street Bakery, LLC		
1821 1, 6, 16, 25, 27	proposed lease may be obtained at One Centre Street, Room 2000 North, New York, N.Y. 10007. To schedule an		839 Seventh Avenue, in the Borough of Manhattan (To continue, maintain, and operate an unenclosed		
$1822 \qquad 1,5,7,17,21,23,28,33,55,58$	inspection, please contact Chris Fleming at (212) 669-7497.		sidewalk café for a term of two years.)		
1823 1, 3, 5, 7, 12, 14, 19, 20, 21, 23, 26, 28, 33, 40, 44, 47, 52, 55, 58, 59, 60	Individuals requesting Sign Language Interpreters should	6)	Arriba Arriba Mexican Restaurant Inc.		
1824 1, 12, 19, 21, 26, 28, 33, 38, 40, 45, 53	contact the Mayor's Office of Contract Services, Public Hearings Unit, 253 Broadway, Room 915, New York, N.Y.		762 Ninth Avenue, in the Borough of Manhattan (To continue, maintain, and operate an unenclosed		
1825 1, 19, 21, 25, 28, 30, 37, 46, 48, 53, 55, 58			sidewalk café for a term of two years.)		

- Better Living LLC
 103 Second Avenue, in the Borough of Manhattan (To continue, maintain, and operate an unenclosed sidewalk café for a term of two years.)
- Emera Group Inc.
 610 Tenth Avenue, in the Borough of Manhattan (To establish, maintain, and operate an unenclosed sidewalk café for a term of two years.)
- 9) FMT LLC 8915 Fifth Avenue, in the Borough of Brooklyn (To continue, maintain, and operate an unenclosed sidewalk café for a term of two years.)
- 10) Lexington Avenue BBQ, LLC 181 Lexington Avenue, in the Borough of Manhattan (To establish, maintain, and operate an unenclosed sidewalk café for a term of two years.)
- 11) M & M 28th Restaurant LLC 382 8th Avenue, in the Borough of Manhattan (To establish, maintain, and operate an unenclosed sidewalk café for a term of two years.)
- 12) Mezcals 86 Rest. Corp. 1474 86th Street, in the Borough of Brooklyn (To continue, maintain, and operate an unenclosed sidewalk café for a term of two years.)
- 13) N.N.M. Rest. Corp. 200 East 60 Street, in the Borough of Manhattan (To continue, maintain, and operate an enclosed sidewalk café for a term of two years.)
- 14) Passione Ristorante LLC 1590 Lexington Avenue, in the Borough of Manhattan (To establish, maintain, and operate an unenclosed sidewalk café for a term of two years.)
- 15) Rosa Mexicano USQ, LLC 9 East 18 Street, in the Borough of Manhattan (To establish, maintain, and operate an unenclosed sidewalk café for a term of two years.)
- 16) Rosso Enterprises Corp. 21-23 Peck Slip, in the Borough of Manhattan (To continue, maintain, and operate an unenclosed sidewalk café for a term of two years.)
- 17) SPN, Inc. 2 East 3rd Street, in the Borough of Manhattan (To establish, maintain, and operate an enclosed sidewalk café for a term of two years.)
- 18) West End Kids, Corp.
 438-444 Hudson Street, in the Borough of Manhattan (To continue, maintain, and operate an unenclosed sidewalk café for a term of two years.)

Individuals requesting Sign Language Interpreters should contact the Department of Consumer Affairs, Legal Division, 42 Broadway, 9th Floor, New York, NY 10004, (212) 487-4379, no later than five (5) business days before the hearing.

🖝 o10

LANDMARKS PRESERVATION COMMISSION

PUBLIC HEARINGS

NOTICE IS HEREBY GIVEN THAT PURSUANT to the provisions of 3020 of the New York City Charter and Chapter 3 of Title 24 of the Administrative Code of the City of New York (Sections 25-303 and 25-313) that on Tuesday, October 28, 2008 at 11:00 AM, at the Landmarks Preservation Commission will conduct a public hearing in the Public Meeting Room of the Landmarks Preservation Commission, located at The Municipal Building, 1 Centre Street, 9th Floor North, City of New York with respect to the following proposed Landmarks, Landmark Sites, and Historic District. Any person requiring reasonable accommodation in order to participate in the hearing should call or write the Landmarks Preservation Commission, [Municipal Building, Centre Street, 9th Floor North, New York, NY 10007-(212) 669-7700] no later than five (5) business days before the hearing. There will also be a public meeting on that day.

144 West 14th Street (aka 138-146 West 14th Street), Manhattan. *Landmark Site:* Borough of Manhattan Tax Map Block 609, Lots 1101 and 1102

BOROUGH OF THE BRONX

PUBLIC HEARING ITEM NO. 4

LP-2311 <u>MUSEUM BUILDING, FOUNTAIN OF</u> <u>LIFE AND TULIP TREE ALLEE, NEW</u> <u>YORK BOTANICAL GARDEN, Bounded</u> by Bronx River, Bronx River Parkway and Bronx and Pelham Parkway), Bronx Parkway, Bronx. *Landmark Site*: Borough of The Bronx Tax Map Block 3272, Lot 1 in part.

BOROUGH OF BROOKLYN

PUBLIC HEARING ITEM NO. 5

LP-2314

<u>PROPOSED PROSPECT HEIGHTS HISTORIC DISTRICT,</u> Borough of Brooklyn.

Boundary Description The proposed Prospect Heights Historic District consists of the properties bounded by a line beginning at the southwest corner of Underhill Avenue and Prospect Place, extending southerly along the western curbline of Underhill Avenue to a point in said curbline formed by its intersection with a line extending westerly from the northern property line of 349-351 Park Place, aka 147-151 Underhill Avenue (Block 1160, Lot 1), easterly across Underhill Avenue and along said property line, northerly along the western property line of 369 Park Place, easterly along the northern Property lines of 369 to 411 Park Place and a portion of the northern property line of 413 Park Place, easterly along the angled northern property lines of 413 to 421 Park Place, southerly along the eastern property line of 421 Park Place across Park Place to its southern curbline, easterly along said curbline to a point formed by its intersection with a line extending northerly from the eastern property line of 426 Park Place, southerly along said property line, easterly along the northern property lines of 423 to 429 Sterling Place, southerly along a portion of the eastern property line of 429 Sterling Place, easterly along the northern property line of 431 Sterling Place, southerly along the eastern property line of 431 Sterling Place, across Sterling Place to its southern curbline, easterly along said curbline to a point formed by its intersection with a line extending northerly from the eastern property line of 446 Sterling Place, southerly along said property line, westerly along the southern property lines of 446 to 364 Sterling Place, northerly along a portion of the western property line of 364 Sterling Place, westerly along the southern property line of 346 Sterling Place, aka 185 Underhill Avenue and across Underhill Avenue to its western curbline, southerly along said curbline to the northwest corner of Underhill Avenue and St. John's Place, westerly along the northern curbline of St. John's Place to a point formed by its intersection with a line extending southerly from the western property line of 323 St. John's Place, aka 200 Underhill Avenue, northerly along the angled property lines of 323 St. John's Place, aka 200 Underhill Avenue, and 198 to 188 Underhill Avenue, easterly along a portion of the northern property line of 188 Underhill Avenue, northerly along the western property lines of 186 Underhill Avenue (aka 186A Underhill Avenue) to 176 Underhill Avenue, aka 340-344 Sterling Place, and across Sterling Place to its northern curbline, westerly along said curbline to a point formed by its intersection with a line extending northerly across Sterling Place from a portion of the eastern property line of 288 Sterling Place, aka 29 Butler Place, southerly across Sterling Place and said property line, following its eastward angle to the northern curbline of Butler Place, westerly along said curbline to a point formed by its intersection with a line extending southerly from a portion of the western property line of 286 Sterling Place, aka 27 Butler Place, northerly along said property line, westerly along the angled southern property lines of 284 and 282 Sterling Place, continuing westerly along the southern property lines of 280 to 276 Sterling Place, southerly along a portion of the eastern property line of 274 Sterling Place, westerly along the southern property line of 274 Sterling Place, northerly along a portion of the western property line of 274 Sterling Place, westerly along the southern property line of 272 Sterling Place and the angled southern property lines of 270 and 268 Sterling Place, northerly along the western property line of 268 Sterling Place and across Sterling Place to its northern curbline, westerly along said curbline to the northeast corner of Sterling Place and Vanderbilt Avenue, northerly along the eastern curbline of Vanderbilt Avenue and across Park Place to a point in said curbline formed by its intersection with a line extending eastward from the southern property line of 630A Vanderbilt Avenue, westerly across Vanderbilt Avenue and along said property line, southerly along a portion of the eastern property line of 210A-220 Prospect Place and the eastern property line of 233-235 Park Place, across Park Place and continuing southerly along the eastern property line of 248 Park Place, westerly along the southern property line of 248 Park Place, southerly along a portion of the eastern property line of 226-246 Park Place, westerly along the southern property line of 226-246 Park Place, southerly along the eastern property line of 213 Sterling Place to the northern curbline of Sterling Place, westerly along said curbline, northerly along the eastern curbline of Flatbush Avenue, easterly along the northern property line of 375 Flatbush Avenue, easterly along the northern property lines of 375 Flatbush Avenue and 183 to 187 Sterling Place, northerly along portions of the western property lines of 189-191 Sterling Place and 200 Park Place, westerly along a portion of the southern property line of 200 Park Place and the southern property lines of 196 to 188 Park Place and the angled southern property lines of 186 to 180 Park Place, northerly along the western property line of 180 Park Place and across Park Place to its northern curbline, westerly along said curbline, northerly along the eastern curbline of Carlton Avenue to a point in said curbline formed by its intersection

with a line extending easterly from the southern property line of 632A Carlton Avenue, westerly across Carlton Avenue and along said property line to a point formed by its intersection with a line extending southerly from the western property line of 632 Carlton Avenue, northerly along said line and the western property line of 632 Carlton Avenue, easterly along a portion of the northern property line of 632Carlton Avenue, northerly along the western property lines of 628-630 and 626 Carlton Avenue, westerly along the angled southern property lines of 140 and 138 Prospect Place, northerly along a portion of the western property line of 138 Prospect Place, westerly along the southern property line of 321 Flarbush Avenue to the eastern curbline of Flatbush Avenue, northerly along the eastern curbline of Flatbush Avenue to the northern curbline of Prospect Place, westerly along said curbline to a point formed by its intersection with a line extending southward from the western property line of 115 Prospect Place, northerly along said property line and the angled western property lines of $112 \mbox{ to } 102 \mbox{ St.}$ Mark's Avenue, westerly along the southern property line of 285 Flatbush Avenue to the eastern curbline of Flatbush Avenue, northerly along said curbline to the northern curbline of St. Mark's Avenue, westerly along the northern curbline of Saint Mark's Avenue to a point formed by its intersection with a line extending southward from the western property line of 75 St. Mark's Avenue, northerly along said property line, easterly along the northern property line of 75 St. Mark's Avenue, northerly along a portion of the western property line of 77 St. Mark's Avenue, easterly along the northern property lines of 77 to 107 St. Mark's Avenue and a portion of the northern property line of 109 St. Mark's Avenue, northerly along the western property line of Block 1143, Lot 140 (an interior lot), westerly along a portion of the southern property line of 538 Bergen Street and the southern property lines of 536 and 534 Bergen Street, northerly along the western property line of 534 Bergen Street and across Bergen Street to the northern curbline of Bergen Street, westerly along said curbline to a point formed by its intersection with a line extending southward from the western property line of 531 Bergen Street, northerly along said property line, easterly along the northern property lines of 531 to 535 Bergen Street and a portion of the northern property line of 537 Bergen Street, northerly along the western property line of 546 Dean Street to the southern curbline of Dean Street, easterly along the southern curbline of Dean Street to a point formed by its intersection with a line extending southerly from the western property line of 536 Carlton Avenue, aka 561-565 Dean Street, northerly across Dean Street and along the western property lines of 536 to 522 Carlton Avenue, easterly along a portion of the northern property line of 522 Carlton Avenue, northerly along the western property lines of 520 to 516 Carlton Avenue, aka 734-738 Pacific Street, to the southern curbline of Pacific Street, easterly along said curbline to the southwest corner of Pacific Street and Carlton Avenue, southerly along the western curbline of Carlton Avenue and across Dean Street to the southwest corner of Dean Street and Carlton Avenue, easterly across Carlton Avenue and along the southern curbline of Dean Street to a point formed by its intersection with a line extending northerly from the eastern property line of 555 Carlton Avenue, aka 574 Dean Street, southerly along the eastern property lines of 555 to 565A Carlton Avenue and a portion of the eastern property line of 567 Carlton Avenue, easterly along the northern property lines of 573 to 585 Bergen Street, southerly along the eastern property line of 585 Bergen Street and across Bergen Street to the southern curbline of Bergen Street, easterly along said curbline to a point formed by its intersection with a line extending southward and across Bergen Street from the western property line of 570 Vanderbilt Avenue, aka 635 Bergen Street, northerly across Bergen Street and along the western property lines of 570 to 566 Vanderbilt Avenue and a portion of the western property line of 564 Vanderbilt Avenue, westerly along a portion of the southern property line of 564 Vanderbilt Avenue, northerly along portions of the western property lines of 564 and 560 Vanderbilt Avenue, easterly along a portion of the northern property line of 560 Vanderbilt Avenue, northerly along a portion of the western property line of 560 Vanderbilt Avenue and the western property lines of 558 to 552 Vanderbilt Avenue, aka 662 Dean Street to the southern curbline of Dean Street, easterly along said curbline and across Vanderbilt Avenue to the southeast corner of Vanderbilt Avenue and Dean Street, northerly across Dean Street and along the eastern curbline of Vanderbilt Avenue to the southeast corner of Vanderbilt Avenue and Pacific Street, easterly along the southern curbline of Pacific Street to a

ITEMS TO BE HEARD

BOROUGH OF MANHATTAN

Public hearing Item No.1

LP-2313 <u>CONSOLIDATED EDISON COMPANY</u> <u>BUILDING</u>, 4 Irving Place (2-12 Irving Place, 121-147 East 14th Street, 120-140 East 15th Street), Manhattan. *Landmark Site:* Borough of Manhattan Tax Map Block 870, Lot 24 in part consisting of the land on which the described building is situated.

PUBLIC HEARING ITEM NO. 2

LP-2312 ST. NICHOLAS OF MYRA ORTHODOX CHURCH, 288 East 10th Street (aka 155-157 Avenue A), Manhattan. Landmark Site: Borough of Manhattan Tax Map Block 437, Lot 25

PUBLIC HEARING ITEM NO. 3

LP-2315 <u>144 WEST 14TH STREET BUILDING</u>,

northward from the eastern property line of 565 Vand Avenue, aka 820-826 Pacific Street, southerly along the eastern property lines of 565 to 583 Vanderbilt Avenue and across Dean Street to its southern curbline, easterly along said curbline to a point formed by its intersection with a line extending northward from the eastern property line of 680 Dean Street, southerly along the eastern property line of 680 Dean Street and the angled eastern property line of 589 Vanderbilt Avenue, easterly along a portion of the northern property line of 591 Vanderbilt Avenue, southerly along the eastern property line of 591 Vanderbilt Avenue and a portion of the eastern property line of 593 Vanderbilt Avenue, easterly along a portion of the northern property line of 593 Vanderbilt Avenue, southerly along a portion of the eastern property line of 593 Vanderbilt Avenue and the eastern property lines of 5931/2 to 601 Vanderbilt Avenue, aka 651 Bergen Street, continuing southerly across Bergen Street to its southern curbline, westerly along said curbline to a point formed by its intersection with a line extending northerly from the eastern property line of 603 Vanderbilt Avenue, aka 640 Bergen Street, southerly along the eastern property lines of 603 to 623 Vanderbilt Avenue to the northern curbline of St. Mark's Avenue, westerly along said curbline to a point formed by its intersection with a line extending northerly and across St. Mark's Avenue from the eastern property line of 625 Vanderbilt Avenue, aka 236 St. Mark's Avenue, southerly across St. Mark's Avenue and along the eastern property lines of 625 to 633 Vanderbilt Avenue and a portion of the eastern property line of 635 Vanderbilt Avenue, easterly along the northern property lines of 239 to 277

point formed by its intersection with a line extending

FRIDAY, OCTOBER 10, 2008

Prospect Place, northerly along a portion of the western property line of 281 Prospect Place, easterly along a portion of the northern property line of 281 Prospect Place, southerly along a portion of the eastern property line of 281 Prospect Place, easterly along a portion of the northern property line of 281 Prospect Place and the northern property lines of 287 and 289 Prospect Place, southerly along the angled portion of the eastern property lines of 289 and 291 Prospect Place, easterly along the angled northern property lines of 293 to 297 Prospect Place, southerly along a portion of the eastern property line of 297 Prospect Place, easterly along the northern property lines of 299 to 307 Prospect Place, southerly along a portion of the eastern property line of 307 Prospect Place, easterly along the northern property line of 309 Prospect Place, southerly along the eastern property line of 309 Prospect Place and across Prospect Place to its southern curbline, and easterly along said curbline to the point of the beginning.

NOTICE IS HEREBY GIVEN that pursuant to the provisions of Title 25, chapter 3 of the Administrative Code of the City of New York (Sections 25-307, 25-308, 25,309, 25-313, 25-318, 25-320) (formerly Chapter 8-A, Sections 207-6.0, 207-7.0, 207-12.0, 207-17.0, and 207-19.0), on Tuesday, October 21, 2008 at 9:30 A.M. in the morning of that day, a public hearing will be held in the Conference Room at 1 Centre Street, 9th Floor, Borough of Manhattan with respect to the following properties and then followed by a public meeting. Any person requiring reasonable accommodation in order to participate in the hearing or attend the meeting should call or write the Landmarks Commission no later than five (5) business days before the hearing or meeting.

CERTIFICATE OF APPROPRIATENESS

BOROUGH OF QUEENS 09-1478 - Block 1460. lot 14-35-18 87th Street - Jackson Heights Historic District One of a pair of neo-Tudor style rowhouses designed by C. F. and D. E. McAvoy and built in 1926. Application is to replace roofing.

CERTIFICATE OF APPROPRIATENESS

BOROUGH OF STATEN ISLAND 08-2102 - Block 15, lot 141-112 Carroll Place - St. George/New Brighton Historic District A neo-Colonial style garage and chauffeur's quarters designed by T. Hutchison and built in 1924. Application is to construct an addition. Zoned R3A.

CERTIFICATE OF APPROPRIATENESS

BOROUGH OF BROOKLYN 08-6946 - Block 215, lot 13-58 Hicks Street - Brooklyn Heights Historic District An early 19th century frame residence and rear building, altered in the 1950's. Application is to alter the facades and construct an addition. Zoned R6.

CERTIFICATE OF APPROPRIATENESS

BOROUGH OF BROOKLYN 09-1782 - Block 325, lot 1-239-245 Degraw Street - Cobble Hill Historic District A neo-Grec style store and residence built circa 1880. Application is to replace storefront infill and windows.

CERTIFICATE OF APPROPRIATENESS

BOROUGH OF BROOKLYN 09-3663 - Block 326, lot 24-15 Tompkins Place - Cobble Hill Historic District A Greek Revival style rowhouse built in the 1840s. Application is to construct a rear yard addition. Zoned R6.

CERTIFICATE OF APPROPRIATENESS

BOROUGH OF BROOKLYN 09-0110 Block 1319, lot 39-194 and 198 Sterling Street - Prospect Lefferts Gardens Historic District

A neo-Renaissance style rowhouse designed by William Debus and built in 1910. Application is to legalize the installation of ironwork without Landmarks Preservation Commission permits.

CERTIFICATE OF APPROPRIATENESS

BOROUGH OF BROOKLYN 08-5453 - Block 5181, lot 77-455 East 17th Street - Ditmas Park Historic Disctrict A Colonial Revival style free-standing house designed by A.White Pierce and built in 1902. Application is to legalize façade alterations performed without Landmarks Preservation Commission permits.

BINDING REPORT

BOROUGH OF MANHATTAN 09-3798 - Block 73, lot 10 and 11-89 and 95 South Street - South Street Seaport Historic District

A commercial building designed by George M. McCabe and built in 1929. Application is to construct a rooftop addition, and replace windows and storefront infill. Zoned C2-6.

CERTIFICATE OF APPROPRIATENESS

BOROUGH OF MANHATTAN 09-2161 - Block 529, lot 1-644 Broadway - NoHo Historic District A Queen Anne/Romanesque Revival style bank and loft building designed by Stephen D. Hatch and built in 1889-91. Application is to install windows.

CERTIFICATE OF APPROPRIATENESS

BOROUGH OF MANHATTAN 09-2492 - Block 530, lot 31-53 Great Jones Street - NoHo Historic District Extension A garage building built in circa 1882 and converted to a storage building by Harry Kirshbaum in 1928. Application is to install storefront infill and an exhaust duct.

CERTIFICATE OF APPROPRIATENESS

BOROUGH OF MANHATTAN 08-7198 - Block 641, lot 43-84 Jane Street - Greenwich Village Historic District A Greek Revival style rowhouse built in 1858. Application is to construct rear yard and rooftop additions. Zoned R-6.

CERTIFICATE OF APPROPRIATENESS

BOROUGH OF MANHATTAN 09-3052 - Block 822, lot 30-5 West 20th Street - Ladies' Mile Historic District An Italianate style dwelling built in 1852 and altered in 1904 to accommodate storefronts at the first and second stories. Application is to replace windows.

CERTIFICATE OF APPROPRIATENESS

BOROUGH OF MANHATTAN 09-3680 - Block 846, lot 56-866 Broadway - Ladies' Miles Historic District A Greek Revival style rowhouse built in 1847-48, and altered at the ground floor for commercial use in the 1850s. Application is to replace the storefront infill and alter the stair bulkhead.

CERTIFICATE OF APPROPRIATENESS

BOROUGH OF MANHATTAN 06-4323 - Block 1251, lot 7501-190 Riverside Drive - Riverside-West End Historic District An Beaux-Arts style apartment building designed by Townsend, Steinle & Haskell and built in 1909-10. Application is to construct a rooftop addition. Zoned R10A.

CERTIFICATE OF APPROPRIATENESS

BOROUGH OF MANHATTAN 09-1519 - Block 1237, lot 61-610 West End Avenue - Riverside- West End Historic District A neo-Renaissance style apartment building designed by George & Edward Blum and built in 1910. Application is to install a sidewalk canopy and alter the front courtyard.

CERTIFICATE OF APPROPRIATENESS

BOROUGH OF MANHATTAN 09-3066 - Block 1170, lot 1-390 West End Avenue - Apthorp Apartments B Individual Landmark

An Italian Renaissance style apartment building designed by Clinton and Russell and built in 1906-08. Application is to install rooftop mechanical units and an acoustical screen.

CERTIFICATE OF APPROPRIATENESS

BOROUGH OF MANHATTAN 09-1612 - Block 1249, lot 40-312 West 88th Street - Upper West Side/Central Park West Historic District

A Flemish Revival style rowhouse designed by Joseph H. Taft and built in 1885-90. Application is to construct a rear yard addition. Zoned R8.

CERTIFICATE OF APPROPRIATENESS

BOROUGH OF MANHATTAN 08-8589 - Block 1129, lot 64-66 West 77th Street – Upper West Side/Central Park West Historic District

A Renaissance Revival style flats building designed by Thom and Wilson and built in 1894-95. Application is to install a sidewalk canopy.

CERTIFICATE OF APPROPRIATENESS

BOROUGH OF MANHATTAN 09-3811 - Block 1212, lot 27-117 West 81st Street – Upper West Side/Central Park West Historic District

A Northern Renaissance Revival style rowhouse designed by Henry L. Harris and built in 1884-1885. Application is to alter the existing rooftop addition. Zoned R-8B.

CERTIFICATE OF APPROPRIATENESS

BOROUGH OF MANHATTAN 09-3778 - Block 1376, lot -60, 63-12-14 East 62nd Street - Upper East Side Historic District Two houses built in 1879-80 and redesigned in the neo-French Classic style by Harry Allan Jacobs in 1915-16. Application is to construct rooftop additions. Zoned C5-1 and R8B/LH-1.

A Neo-Federal style residence built in 1913-1914 and designed by Arthur C. Jackson. Application is to install a stretch banner.

CERTIFICATE OF APPROPRIATENESS

BOROUGH OF MANHATTAN 090937 - Block 1386, lot 62-12-14 East 72nd Street - Upper East Side Historic District A modern style apartment building designed by James E. Ware, originally built in 1890, altered in 1966; and a neo-Renaissance style residence designed by Rose and Store and built in 1892-94. Application is to the demolish 12 East 72nd Street and the rear façade of 14 East 72nd Street, construct a new building and a new rear façade at 14 East 72nd Street; and install a new entrance with marquee. Zoned R10/Pl.

07-21

LOFT BOARD

PUBLIC MEETING

NOTICE IS HEREBY GIVEN PURSUANT TO ARTICLE 7 OF THE PUBLIC OFFICERS LAW that the New York City Loft Board will have its monthly Board meeting on Thursday, October 16, 2008. The meeting will be held at 2:00 P.M. at Spector Hall, 22 Reade Street, 1st Floor. The proposed agenda will include cases and general business.

The general public is invited to attend and observe the proceedings.

o8-10

BOARD OF STANDARDS AND APPEALS

PUBLIC HEARINGS

OCTOBER 28, 2008, 10:00 A.M.

NOTICE IS HEREBY GIVEN of a public hearing, Tuesday morning, October 28, 2008, 10:00 A.M., at 40 Rector Street, 6th Floor, New York, N.Y. 10006, on the following matters:

SPECIAL ORDER CALENDAR

739-76-BZ

APPLICANT - Joseph P. Morsellino, Esq., for Cord Meyer Development Company, owner; Peter Pan Games of Bayside, lessee

SUBJECT - Application September 16, 2008 - Extension of Term & Extension Time to obtain a Certificate of Occupancy for a (UG15) Amusement Arcade (Peter Pan Games), in a C4-1 zoning district which will expire on April 10, 2009. PREMISES AFFECTED - 12-95 26th Avenue, 26th Avenue and Bell Boulevard, Block 5900, Lot 2, Borough of Queens. COMMUNITY BOARD #7Q

117-97-BZ

APPLICANT - Vito J. Fossella, P.E. (LPEC), for Gosehine Garcia, owner.

SUBJECT - Application August 28, 2008 - Extension of Term of a previously granted Variance $(\$72\mathchar`2\mathchar~2\mathchar`2\mathchar`2\mathchar`2\mathchar`2\mathchar`2\mathchar`2\mathchar`2\mathchar`2\mathchar`2\mathchar`2\mathchar~2\math$ operation of a legal non-conforming (UG6) eating and

drinking establishment (Basille's) in an R3-2 zoning district which expired on September 15, 2008.

PREMISES AFFECTED - 1112 Forest Avenue, south side of Forest Avenue, 25' west of the intersection of Forest Avenue and Greenleaf Place, Block 352, Lot 47, Borough of Staten Island.

COMMUNITY BOARD #1SI

197-00-BZ

APPLICANT - Rothkrug, Rothkrug & Spector LLP, for SLG Graybar Sublease LLC, owner; Equinox 44th Street, Incorporated, lessee.

SUBJECT - Application August 8, 2008 - Application to amend a special permit previously granted by the Board of Standards and Appeals to permit, in a C5-3 (MiD) zoning district, a 1,010 sq. ft. extension of an existing physical culture establishment ("Equinox Fitness") within an existing commercial building.

PREMISES AFFECTED - 420 Lexington Avenue, west side of Lexington Avenue, 208'4" north of East 42nd Street, Block 1280, Lot 60, Borough of Manhattan.

COMMUNITY BOARD #5N

A modern pier and retail structure built circa 1980;..... Application is to demolish the Pier 17, reconstruct the pier and relocate the Tin Building and construct seven new buildings and pavilion structures. Zoned C-2-8.

CERTIFICATE OF APPROPRIATENESS BOROUGH OF MANHATTAN 08-7350 - Block 231, lot 4-307 Canal Street, aka 49 Howard Street - SoHo-Cast Iron Historic District

An Italianate style store building built in 1856 and 1862. Application is to replace ground floor infill.

CERTIFICATE OF APPROPRIATENESS

BOROUGH OF MANHATTAN 09-2272 - Block 609. lot 62/63-133 and 135 West 13th Street - Greenwich Village Historic District

Two Greek-Revival style rowhouses built in 1845. Application is to alter the facades and areaways.

CERTIFICATE OF APPROPRIATENESS

BOROUGH OF MANHATTAN 09-2534 - Block 610, lot 16-115-125 7th Avenue South – Greenwich Village Historic District

A building designed by the Liebman Melting Partnership and built in 1990-1994. Application is to alter the façade and construct a rooftop addition. Zoned CA-5.

CERTIFICATE OF APPROPRIATENESS BOROUGH OF MANHATTAN 09-3702 - Block 611, lot 34-131 7th Avenue South - Greenwich Village Historic District

MODIFICATION OF USE AND BULK BOROUGH OF MANHATTAN 09-5779 - Block 1376, lot 60, 61. 62. and 63-

12-18 East 62nd Street - Upper East Side Historic District Three houses built in 1879-80 and redesigned in the neo-French Classic style by Harry Allan Jacobs in 1915-16; and a house built in 1879-80 and redesigned in the neo-Renaissance style by Harry Pelton in 1903. Application is to request that the Landmarks Preservation Commission issue a report to the City Planning Commission relating to an application for a special permit pursuant to Section 74-711. Zoned C5-1 and R8B/LH-1.

CERTIFICATE OF APPROPRIATENESS

BOROUGH OF MANHATTAN 09-3813 - Block 1389, lot 29-45 East 74th Street - Upper East Side Historic District A rowhouse built in 1879, and altered in 1957 by Sidney and Gerald M. Daub. Application is to construct a stoop, alter the facade and construct a rear yard and roof top addition. Zoned R8B

CERTIFICATE OF APPROPRIATENESS BOROUGH OF MANHATTAN 09-1020 - Block 1393, lot 25-45 East 78th Street - Upper East Side Historic District

APPEALS CALENDAR

149-08-A

APPLICANT - Jack Lester, for Neighbors, et al, owner. SUBJECT - Application May 29, 2008 - Appeal seeking to revoke permits and approvals for a 30 story mixed use building that allow violations of the zoning regulations on open space, parking, curb cuts and proper use group classification. R7-2/C1-5 zoning district. PREMISES AFFECTED - 808 Columbus Avenue, 97th and 100th Street and Columbus Avenue, Block 1852, Lots 5, 15, 20, 23, 25, 31, Borough of Manhattan. **COMMUNITY BOARD #7M**

OCTOBER 28, 2008, 1:30 P.M.

NOTICE IS HEREBY GIVEN of a public hearing, Tuesday afternoon, October 28, 2008, at 1:30 P.M., at 40 Rector Street, 6th Floor, New York, N.Y. 10006, on the following matters:

203-07-BZ

APPLICANT - Sheldon Lobel, P.C., for Gastar, Inc., owner. SUBJECT - Application August 17, 2007 - Variance (§72-21) to allow a new thirteen (13) story mixed-use building containing twenty (20) dwelling units, ground floor retail and third and forth floor community facility (medical) uses; contrary to bulk and parking regulations (§ 35-311 & § 36-21). R6/C2-2 district.

PREMISES AFFECTED - 137-35 Elder Avenue (aka 43-49 Main Street) located at the northwest corner of Main Street and Elder Avenue, Block 5140, Lot 40, Borough of Queens. **COMMUNITY BOARD #7Q**

134-08-BZ

APPLICANT - Eric Palatnik, P.C., for Asher Goldstein, owner.

SUBJECT - Application April 30, 2008 - Variance (§72-21) to construct a third floor to an existing two story, two family semi-detached residence partially located in an R-5 and M1-1 zoning district.

PREMISES AFFECTED - 34 Lawrence Avenue, Lawrence Avenue, 80' west of McDonald Avenue, Block 5441, Lot 17, Borough of Brooklyn.

COMMUNITY BOARD #12BK

170-08-BZ

APPLICANT - Kramer Levin Naftalis & Frankel LLP, for Cornell University, owner.

SUBJECT - Application June 25, 2008 - Variance (§72-21) to permit the construction of a research building (Weill Cornell Medical College) with sixteen occupied stories and two mechanical floors. The proposal is contrary to ZR Sections 24-11 (Floor area and lot coverage), 24-36 (Rear yard), 24-522 ((Height and setback), and 24-552 (Rear yard setback). R8 district.

PREMISES AFFECTED - 411-431 East 69th Street, block bounded by East 69th and East 70th Streets and York and First Avenues, Block 1464, Lots 8, 14, 15, 16 p/o 21, Borough of Manhattan.

COMMUNITY BOARD #8M

195-08-BZ

APPLICANT - Sheldon Lobel, P.C., for Aron Bistritzky, owner.

SUBJECT - Application July 16, 2008 - Special Permit (§73-622) for the enlargement of an existing single family residence. This application seeks to vary open space and floor area (§23-141); less than the required rear yard (§23-47) and less than the required side yard (§23-461) in an R-2 zoning district.

PREMISES AFFECTED - 1350 East 27th Street, west side of East 27th Street, between Avenue N and Avenue M, Block 7662, Lot 72, Borough of Brooklyn. COMMUNITY BOARD #14BK

196-08-BZ

 $\ensuremath{\operatorname{APPLICANT}}$ - DID Architects, for 53-10 Associates, LLC, owner.

SUBJECT - Application July 21, 2008 - Special Permit (§§11-411 & 73-03) the reinstatement of a Board of Standards and Appeals variance, originally granted under calendar number 346-47-BZ, to permit the continued operation of a public parking garage. The lot is located in a C6-2 zoning district within the Clinton Special District Area A Preservation area.

PREMISES AFFECTED - 792 Tenth Avenue, a/k/a 455 West 53rd Street, north east corner of Tenth Avenue and West 53rd Street, Block 1063, Lot 1, Borough of Manhattan. COMMUNITY BOARD #4M

Jeff Mulligan, Executive Director

o9-10

TAXI AND LIMOUSINE COMMISSION

MEETING

Notice of Cancellation of Commission Meeting

PUBLIC NOTICE IS HEREBY GIVEN THAT THE NEW YORK CITY TAXI AND LIMOUSINE COMMISSION Commission Meeting scheduled for Wednesday, October 15th, 2008 at 9:30 A.M., at the offices of the New York City Taxi and Limousine Commission, located at 40 Rector Street, 5th Floor, New York, New York is cancelled.

🖝 o10

TRANSPORTATION

PUBLIC HEARINGS

NOTICE IS HEREBY GIVEN, pursuant to law, that the following proposed revocable consents, have been scheduled for a public hearing by the New York City Department of Transportation. The hearing will be held at 40 Worth Street, Room 814 commencing at 2:00 P.M. on Wednesday, October 22, 2008. Interested Parties can obtain copies of proposed agreements or request sign-language interpreters (with at least seven days prior notice) at 40 Worth Street, 9th Floor South, New York, NY 10013, or by calling (212) 442-8040. of \$250,000/\$1,000,000 for bodily injury and property damage for each occurrence in the aggregate amount of \$100,000. **#2** In the matter of a proposed revocable consent authorizing The Trustees of Columbia University in the City of New York to maintain and use two conduits under and across Fort Washington Avenue, south of West 168th Street, in the Borough of Manhattan. The proposed revocable consent is for a term of ten years from July 1, 2008 to June 30, 2018 and provides, among other terms and conditions, for compensation payable to the City according to the following schedule:

For the period July 1, 2008 to June 30, 2009 - \$3,873For the period July 1, 2009 to June 30, 2010 - \$3,986For the period July 1, 2010 to June 30, 2011 - \$4,099For the period July 1, 2011 to June 30, 2012 - \$4,212For the period July 1, 2012 to June 30, 2013 - \$4,325For the period July 1, 2013 to June 30, 2014 - \$4,438For the period July 1, 2014 to June 30, 2015 - \$4,551For the period July 1, 2015 to June 30, 2016 - \$4,664For the period July 1, 2016 to June 30, 2017 - \$4,777For the period July 1, 2017 to June 30, 2018 - \$4,890

the maintenance of a security deposit in the sum of \$1,100, and the filing of an insurance policy in the minimum amount of \$250,000/\$1,000,000 for bodily injury and property damage for each occurrence in the aggregate amount of \$100,000.

#3 In the matter of a proposed revocable consent authorizing The Trustees of Columbia University in the City of New York to maintain and use pipes and conduits under and across Broadway, north of West 116th Street, and under and across West 116th Street, east of Claremont Avenue, in the Borough of Manhattan. The proposed revocable consent is for a term of ten years from July 1, 2008 to June 30, 2018 and provides, among other terms and conditions, for compensation payable to the City according to the following schedule:

For the period July 1, 2008 to June 30, 2009 - \$24,247 For the period July 1, 2009 to June 30, 2010 - \$24,953 For the period July 1, 2010 to June 30, 2011 - \$25,659 For the period July 1, 2011 to June 30, 2012 - \$26,365 For the period July 1, 2012 to June 30, 2013 - \$27,071 For the period July 1, 2013 to June 30, 2014 - \$27,777 For the period July 1, 2014 to June 30, 2015 - \$28,483 For the period July 1, 2015 to June 30, 2016 - \$29,189 For the period July 1, 2016 to June 30, 2017 - \$29,895 For the period July 1, 2017 to June 30, 2018 - \$30,601

the maintenance of a security deposit in the sum of \$7,000, and the filing of an insurance policy in the minimum amount of \$250,000/\$1,000,000 for bodily injury and property damage for each occurrence in the aggregate amount of \$100,000.

#4 In the matter of a proposed revocable consent authorizing The Trustees of Columbia University in the City of New York to maintain and use conduits under, across and along West 113th Street, West 114th Street, West 115th Street, Claremont Avenue, West 120th Street and Amsterdam Avenue, in the Borough of Manhattan. The proposed revocable consent is for a term of ten years from July 1, 2008 to June 30, 2018 and provides, among other terms and conditions, for compensation payable to the City according to the following schedule:

For the period July 1, 2008 to June 30, 2009 - \$84,657For the period July 1, 2009 to June 30, 2010 - \$87,123For the period July 1, 2010 to June 30, 2011 - \$89,589For the period July 1, 2011 to June 30, 2012 - \$92,055For the period July 1, 2012 to June 30, 2013 - \$94,521For the period July 1, 2013 to June 30, 2014 - \$96,987For the period July 1, 2014 to June 30, 2015 - \$99,459For the period July 1, 2015 to June 30, 2016 - \$101,919For the period July 1, 2016 to June 30, 2017 - \$104,385For the period July 1, 2017 to June 30, 2018 - \$106,851

the maintenance of a security deposit in the sum of \$24,700, and the filing of an insurance policy in the minimum amount of \$250,000/\$1,000,000 for bodily injury and property damage for each occurrence in the aggregate amount of \$100,000.

#5 In the matter of a proposed revocable consent authorizing New York Recycling Ventures, Inc. to construct, maintain and use fenced-in planted areas on the sidewalks of East Bay Avenue, Whittier Street, Viele Avenue and Longfellow Avenue, in the Borough of the Bronx. The proposed revocable consent is for a term of ten years from the Date of Approval by the Mayor to June 30, 2019 and provides, among other terms and conditions, for compensation payable to the City according to the following schedule:

Petitioner,

To Acquire By Exercise of its Powers of Eminent Domain Title to Certain Real Property Interests for a Civic and Land Use Improvement Project Herein Known as

THE WORLD TRADE CENTER MEMORIAL AND CULTURAL PROGRAM.

PLEASE TAKE NOTICE, that by Order of the Supreme Court of the State of New York, County of New York, IAS Part 55 (Hon. Justice Jane S. Solomon J.S.C.), duly entered in the office of the Clerk of the County of New York on September 12, 2008, the application of the Lower Manhattan Development Corporation ("LMDC") to acquire (a) certain surface rights in fee to certain parcels of land along Vesey, Church, Fulton, Dey, Cortlandt, Liberty, Greenwich, West Broadway and Washington Streets, (b) certain subsurface rights in fee to certain parcels of land within the beds of Greenwich and Church Streets, and (c) permanent, perpetual subsurface easements below portions of Vesey, Church and Liberty Streets, as part of the World Trade Center Memorial and Cultural Program, was granted and LMDC was thereby authorized to file an acquisition map with the Office of the Clerk of the County of New York and the Office of the City Register, Borough of Manhattan. Said map, showing the property interests acquired by LMDC, was filed with the Office of the Clerk and with the Office of the City Register on September 24, 2008. The property interests vested in LMDC on September 24, 2008.

The surface and subsurface rights in fee and the permanent, perpetual subsurface easements acquired by LMDC in this acquisition are generally located within the area bounded by West, Liberty, Church and Vesey Streets, Manhattan Tax Block 58, Lot 1, sometimes known as the World Trade Center Site (the "WTC Site"), and the areas directly adjacent thereto, all in the Borough of Manhattan, City, County and State of New York.

The surface and subsurface rights acquired by LMDC in fee were acquired for the purpose of reintroduction and realignment of certain streets, pedestrian walkways, rights of way and/or improvements within the WTC Site and adjacent areas. The permanent, perpetual subsurface easements were taken for the purpose of installing tie-backs or rock anchors for the new slurry walls that are to be constructed as part of the World Trade Center Memorial and Cultural Program.

PLEASE TAKE FURTHER NOTICE that if you intend to file a written claim or notice of appearance pursuant to § 503 of the New York State Eminent Domain Procedure Law, such claim must be filed with the Clerk of the Supreme Court of the State of New York, County of New York, with copies served upon Petitioner's counsel, Carter Ledyard & Milburn LLP, 2 Wall Street, New York, New York 10005, on or before November 12, 2008.

Dated: September 24, 2008 New York, New York

CARTER LEDYARD & MILBURN LLP

By: _____ Joseph M. Ryan, Esq. 2 Wall Street New York, New York 10005 (212) 732-3200

Attorneys for Petitioner, Lower Manhattan Development Corporation

SEE MAPS ON BACK PAGES

s29-o10

PROPERTY DISPOSITION

CITYWIDE ADMINISTRATIVE

#1 In the matter of a proposed revocable consent authorizing The Trustees of Columbia University in the City of New York to maintain and use pipes and conduits under, across and along Amsterdam Avenue, south of West 118th Street, in the Borough of Manhattan. The proposed revocable consent is for a term of ten years from July 1, 2008 to June 30, 2018 and provides, among other terms and conditions, for compensation payable to the City according to the following schedule:

For the period July 1, 2008 to June 30, 2009 - \$24,963 For the period July 1, 2009 to June 30, 2010 - \$25,690 For the period July 1, 2010 to June 30, 2011 - \$26,417 For the period July 1, 2011 to June 30, 2012 - \$27,144 For the period July 1, 2012 to June 30, 2013 - \$27,871 For the period July 1, 2013 to June 30, 2014 - \$28,598 For the period July 1, 2014 to June 30, 2015 - \$29,325 For the period July 1, 2015 to June 30, 2016 - \$30,052 For the period July 1, 2016 to June 30, 2017 - \$30,779 For the period July 1, 2017 to June 30, 2018 - \$31,506

the maintenance of a security deposit in the sum of \$7,200, and the filing of an insurance policy in the minimum amount

From the Approval Date to June 30, 2019 - \$173/per annum.

the maintenance of a security deposit in the sum of \$3,000, and the filing of an insurance policy in the minimum amount of \$250,000/\$1,000,000 for bodily injury and property damage for each occurrence in the aggregate amount of \$100,000.

o1-22

COURT NOTICE

SUPREME COURT

NOTICE

COUNTY OF NEW YORK NOTICE OF ACQUISITION Index No. 401866/2008

In the Matter of the Application of LOWER MANHATTAN DEVELOPMENT CORPORATION,

SERVICES

DIVISION OF MUNICIPAL SUPPLY SERVICES

AUCTION

PUBLIC AUCTION SALE NUMBER 09001-I

NOTICE IS HEREBY GIVEN of a bi-weekly public auction of City fleet vehicles consisting of cars, vans, light duty vehicles, trucks, heavy equipment and miscellaneous automotive equipment to be held on Wednesday, October 29, 2008 (SALE NUMBER 09001-I). This auction is held every other Wednesday unless otherwise notified. Viewing is on auction day only from 8:30 A.M. until 9:00 A.M. The auction begins at 9:00 A.M.

NOTE: LOCATION: 570 Kent Avenue, Brooklyn, NY (in the Brooklyn Navy Yard between Taylor and Clymer Streets).

A listing of vehicles to be offered for sale in the next auction can be viewed on our Website, on the Friday prior to the sale date at: http://www.nyc.gov/auctions Terms and Conditions of Sale can also be viewed at this site.

For further information, please call $\left(718\right)$ 417-2155 or $\left(718\right)$ 625-1313.

o7-29

PUBLIC AUCTION SALE NUMBER 09001-H

NOTICE IS HEREBY GIVEN of a bi-weekly public auction of City fleet vehicles consisting of cars, vans, light duty vehicles, trucks, heavy equipment and miscellaneous automotive equipment to be held on Wednesday, October 15, 2008

FRIDAY, OCTOBER 10, 2008

(Sale Number 09001-H). This auction is held every other Wednesday unless otherwise notified. Viewing is on auction day only from 8:30 A.M. until 9:00 A.M. The auction begins at 9:00 A.M

NOTE: LOCATION: 570 Kent Avenue, Brooklyn, NY (in the Brooklyn Navy Yard between Taylor and Clymer Streets).

A listing of vehicles to be offered for sale in the next auction can be viewed on our web site, on the Friday prior to the sale date at: http://www.nyc.gov/auctions Terms and Conditions of Sale can also be viewed at this site.

For further information, please call (718) 417-2155 or (718) 625-1313.

o1-15

POLICE

OWNERS ARE WANTED BY THE PROPERTY CLERK DIVISION OF THE NEW YORK CITY POLICE DEPARTMENT.

The following listed property is in the custody, of the **Property Clerk Division without claimants.**

Recovered, lost, abandoned property, property obtained from prisoners, emotionally disturbed, intoxicated and deceased persons; and property obtained from persons incapable of caring for themselves

Motor vehicles, boats, bicycles, business machines, cameras, calculating machines, electrical and optical property, furniture, furs, handbags, hardware, jewelry, photographic equipment, radios, robes, sound systems, surgical and musical instruments, tools, wearing apparel, communications equipment, computers, and other miscellaneous articles.

INQUIRIES

Inquiries relating to such property should be made in the Borough concerned, at the following office of the **Property Clerk.**

FOR MOTOR VEHICLES

(All Boroughs):

- College Auto Pound, 129-01 31 Avenue,
- College Point, NY 11354, (718) 445-0100 Gowanus Auto Pound, 29th Street and 2nd
- Avenue, Brooklyn, NY 11212, (718) 832-3852 Erie Basin Auto Pound, 700 Columbia Street.
- Brooklyn, NY 11231, (718) 246-2029

FOR ALL OTHER PROPERTY

- Manhattan 1 Police Plaza, New York, NY 10038, (212) 374-4925.
- Brooklyn 84th Precinct, 301 Gold Street, Brooklyn, NY 11201, (718) 875-6675. Bronx Property Clerk - 215 East 161 Street,

- Bronx, NY 10451, (718) 590-2806. Queens Property Clerk 47-07 Pearson Place, Long Island City, NY 11101, (718) 433-2678. Staten Island Property Clerk 1 Edgewater Plaza, Staten Island, NY 10301, (718) 876-8484.

j1-d31

AUCTION

PUBLIC AUCTION SALE NUMBER 1143

NOTICE IS HEREBY GIVEN of a ONE (1) day public auction of unclaimed salvage vehicles, motorcycles, automobiles, trucks, and vans. Inspection day is October 20, 2008 from 10:00 A.M. - 2:00 P.M. Salvage vehicles, motorcycles, automobiles, trucks, and vans will be auctioned on October 21, 2008 at approximately 9:30 A.M.

Auction will be held at the Erie Basin Auto Pound, 700 Columbia Street (in Redhook area of B'klyn., 2 blocks from Halleck St.)

For information concerning the inspection and sale of these items, call the Property Clerk Division's Auction Unit information line (646) 610-4614. 08-21

PROCUREMENT

MISCELLANEOUS SOFTWARE CATALOG Intergovernmental Purchase – PIN# 857900239 – AMT: \$285,426.60 – TO: Software House International Inc., 5 West Bank Street, Cold Springs, NY 10516. NYS Contract #PT 60652.

Suppliers wishing to be considered for a contract with the Office of General Services of New York State are advised to contact the Procurement Services Group, Corning Tower Room 3711, Empire State Plaza, Albany, NY 12242 or by phone: 518-474-6717.

VENDOR LISTS

Goods

ACCEPTABLE BRAND LIST – In accordance with PPB Rules, Section 2-05(c)(3), the following is a list of all food items for which an Acceptable Brands List has been established.

- Mix, Biscuit AB-14-1:92 1.
- Mix, Biscut AB-14-1.92 Mix, Bran Muffin AB-14-2:91 Mix, Corn Muffin AB-14-5:91 Mixes, Cake AB-14-11:92A $\mathbf{2}$.
- 3.
- 4.
- 5.
- 6. 7. 8.
- Mix, Egg Nog AB-14-19:93 Canned Beef Stew AB-14-25:97 Canned Ham Shanks AB-14-28:91
- Canned Corned Beef Hash AB-14-26:94 9.
- 10. Canned Boned Chicken AB-14-27:91
- 11. Canned Corned Beef AB-14-30:91
- 12. Canned Ham, Cured AB-14-29:91
- 13. Complete Horse Feed Pellets AB-15-1:92
- 14. Canned Soups AB-14-10:92D
- 15. Infant Formula, Ready to Feed AB-16-1:93
- 16. Spices AB-14-12:95 17. Soy Sauce AB-14-03:94
- 18. Worcestershire Sauce AB-14-04:94

Application for inclusion on the above enumerated Acceptable Brand Lists for foods shall be made in writing and addressed to: Purchase Director, Food Unit, Department of Citywide Administrative Services, Division of Municipal Supply Services, 1 Centre Street, 18th Floor, New York, NY 10007. (212) 669-4207.

j4-jy17

EQUIPMENT FOR DEPARTMENT OF SANITATION -In accordance with PPB Rules, Section 2.05(c)(3), an

- acceptable brands list will be established for the following
- equipment for the Department of Sanitation:
- A. Collection Truck Bodies B. Collection Truck Cab Chassis
- C. Major Component Parts (Engine, Transmission, etc.)

Applications for consideration of equipment products for inclusion on the acceptable brands list are available from: Vendor Relations, Department of Citywide Administrative Services, Division of Municipal Supply Services, 1 Centre Street, 18th Floor, New York, NY 10007. (212) 669-8562.

j4-jy17

OPEN SPACE FURNITURE SYSTEMS - CITYWIDE - In accordance with PPB Rules, Section 2.05(c)(3), an Acceptable Brands List, #AB-17W-1:99, has been established for open space furniture systems.

Application for consideration of product for inclusion on this acceptable brands list shall be made in writing and addressed to: Vendor Relations, Department of Citywide Administrative Services, Division of Municipal Supply Services, 1 Centre Street, 18th Floor, New York, NY 10007, (212) 669-8562.

j4-jy17

DESIGN & CONSTRUCTION

CONTRACT SECTION SOLICITATIONS

Construction / Construction Services QUEENS MUSEUM OF ART EXPANSION - Competitive Sealed Bids – DUE 12-04-08 AT 2:00 P.M. – PIN# 8502009PV0001C - G.C. PIN# 8502009PV0002C - ELECTRICAL PIN# 8502009PV0003C - HVAC Project No: PV291-QMX-R. Contract documents will not be sold after Monday, October 27, 2008. There will be a mandatory pre-bid conference on Tuesday, October 28 at 10:00 A.M. at the Queens Museum of Art, 52-01 Grand Central Parkway, Flushing Meadows, Queens, NY 11368. Bid documents are available at: http://www.nyc.gov/ddc. Special Experience Requirements apply to all trades. This bid solicitation includes M/WBE participation goals for subcontracted work. For the M/WBE goals, please visit our website at www.ddc.nyc.gov/buildnyc. See "Bid Opportunities." For more information about M/WBE certification, please call 311 or go to www.nyc.gov/getcertified. Apprenticeship requirements apply to this contract. Vendor Source ID#: 55903.

Special Experience Requirements. Bid documents are

available at: http://www.nyc.gov/ddc This bid solicitation includes M/WBE participation goals for subcontracted work. For the M/WBE goals, please visit our

website at www.ddc.nyc.gov/buildnyc See "Bid Opportunities." For more information about M/WBE certification, please call 311 or go to www.nyc.gov/getcertified. Apprenticeship requirements apply

to this contract.

Use the following address unless otherwise specified in notice, to secure, examine or submit bid/proposal documents, yendor pre-qualification and other forms; specifications/ blueprints, other information; and for opening and reading of bids at date and time specified above. Bid documents deposit - \$35.00 per set. Company check or money order. No cash accepted. Late bids will not be accepted. Department of Design and Construction

30-30 Thomson Avenue, 1st Floor, Long Island City, NY 11101. Ben Perrone (718) 391-2614.

• o10

EDUCATION

DIVISION OF CONTRACTS AND PURCHASING SOLICITATIONS

Services

RIM BLACKBERRY SERVER T SUPPORT RENEWAL – CSB – PIN# Z0907040 – DUE 10-27-08 AT 5:00 P.M. – The New York City Department of Education (NYCDOE) is seeking bids from both qualified distributors and manufacturers experienced in providing RIM Blackberry Server T Support Renewal to the New York City Public Schools. OMA Z0907 can be downloaded from https://wandormeated.pupenet.edu. If you have publiced https://vendorportal.nycenet.edu. If you have problems downloading the OMA, please email vendorhotline@schools.nyc.gov If you have a question specific to the OMA, please send an email to krobbin@schools.nyc.gov. Be sure to identify the OMA

number and title, your company's name, contact, address, telephone, fax, email, and Tax ID in your correspondence.

Use the following address unless otherwise specified in notice, to secure, examine or submit bid/proposal documents, vendor pre-qualification and other forms; specifications/ blueprints; other information; and for opening and reading of

bids at date and time specified above. NYCDOE, Division of Contracts and Purchasing, Room 1201 65 Court Street, Brooklyn, NY 11201, (718) 935-2300 http://schools.nyc.gov/dcp

🖝 o10

ENVIRONMENTAL PROTECTION

INTENT TO AWARD

Goods & Services

DAKOTA SOFTWARE – Sole Source – Available only from a single source - PIN# 82609EHSCC009 – DUE 10-29-08 AT 11:00 A.M. – DEP/PMO intends to enter into sole source negotiations with Dakota for the purchase of their Dakota Software Compliance Library. Any firm believe it can provide the required software application is invited to indicate via e-mail or letter.

• BULK IMPORT SYSTEM (BIS) SOFTWARE

APPLICATION – Sole Source – Available only from a single source - PIN# 8269030834 – DUE 10-29-08 AT 11:00 A.M. -DEP/PMO intends to enter into sole source negotiations with ISDi International, Inc. for the purchase and customization of the Bulk Import System (BIS) software application. Any firm believe it can provide the required software application is invited to indicate via e-mail or letter.

• JEPRS SOFTWARE APPLICATION – Sole Source – Available only from a single source - PIN# 8269300031 – DUE 10-29-08 AT 11:00 A.M. - DEP/PMO intends to enter into sole source negotiations with Infusion Development, Inc. for the purchase and customization of JEPRS software application. Any firm believe it can provide the required software application is invited to indicate via e-mail or letter.

Use the following address unless otherwise specified in notice, to secure, examine or submit bid/proposal documents, vendor pre-qualification and other forms; specifications/ blueprints; other information; and for opening and reading of bids at date and time specified above. Department of Environmental Protection 59-17 Junction Blvd., 17th Floor, Flushing, NY 11373.

Ira Elmore (718) 595-3259, Irae@dep.nyc.gov

"The City of New York is committed to achieving excellence in the design and construction of its capital program, and building on the tradition of innovation in architecture and engineering that has contributed to the City's prestige as a global destination. The contracting opportunities for construction/construction services and construction-related services that appear in the individual agency listings below reflect that committment to excellence."

CITYWIDE ADMINISTRATIVE SERVICES

DIVISION OF MUNICIPAL SUPPLY SERVICES

AWARDS

Goods

OCE VARIOUS MACHINES PAYMENT FOR BOE -

Intergovernmental Purchase – PIN# 857900216 – AMT: \$158,280.00 – TO: OCE North America Inc., 441 Lexington Avenue, New York, NY 10017. Health and Hospital Corporation Contract #4-09-004.

Suppliers wishing to be considered for a contract with the Health and Hospitals Corporation are advised to contact the Health and Hospitals Corporation, 346 Broadway, Room 516, New York, NY 10013 or by phone: 212-442-3853.

Use the following address unless otherwise specified in notice, to secure, examine or submit bid/proposal documents, vendor pre-qualification and other forms; specifications/ blueprints; other information; and for opening and reading of bids at date and time specified above. Bid documents deposit. \$35.00 per set. Company check or money order. No cash accepted. Late bids will not be accepted. Department of Design and Construction 30-30 Thomson Avenue, 1st Floor, Long Island City, NY 11101. Ben Perrone (718) 391-2614.

🖝 o10

WEEKSVILLE HERITAGE CENTER, BROOKLYN -Competitive Sealed Bids - PIN# 8502009PV0004C -DUE 12-02-08 AT 2:00 P.M. -Project No: PV520-WKS-R - G.C.ONLY. Vendor Source ID#: 55855. Contract documents will not be sold after Tuesday, October 28, 2008. There will be a mandatory pre-bid conference on Wednesday, October 29, 2008 at 10:00 A.M. at 1698 Bergen Street, Brooklyn, NY 11213. NOTE: This address is for the existing facility.

HEALTH AND HOSPITALS CORPORATION

The New York City Health and Hospitals Corporation is regularly soliciting bids for supplies and equipment at its Central Purchasing Offices, 346 Broadway, New York City, Room 516, for its Hospitals and Diagnostic and Treatment Centers. All interested parties are welcome to review the bids that are posted in Room 516 weekdays between 9:00 a.m. and 4:30 p.m. For information regarding bids and the bidding process, please call (212) 442-3863.

j1-d31

o8-15

SOLICITATIONS

Goods

VNUS RFG PLUS RADIO FREQUENCY GENERATOR -CSB - PIN# 11109000059 - DUE 10-20-08 AT 3:00 P.M.

Use the following address unless otherwise specified in notice, to secure, examine or submit bid/proposal documents, vendor pre-qualification and other forms; specifications/ blueprints; other information; and for opening and reading of bids at date and time specified above. Bellevue Hospital Center, Purchasing Department

462 First Avenue, Room 12E32, New York, NY 10016. Matthew Gaumer, Procurement Analyst, (212) 562-2887. Human / Client Service

SAFE HAVEN OPEN-ENDED RFP – Competitive Sealed

Proposals – Judgment required in evaluating proposals -PIN# 071-08S-04-1164 – DUE 08-27-10 – The Department of Homeless Services has issued an Open Ended Request for

Proposals (PIN 071-08S-04-1164) as of August 27, 2007 seeking appropriately qualified vendors to develop and operate a stand-alone Safe Haven for chronic street homeless

There is no due date for proposals under this RFP. Proposals will be reviewed by the Department as they are received and contracts will be awarded on an on-going basis until the

vendor pre-qualification and other forms; specifications/ blueprints; other information; and for opening and reading of

Department of Homeless Services, 33 Beaver Street 13th Floor, New York, NY 10004. Suellen Schulman (212) 361-8400, sschulma@dhs.nyc.gov

single adults and/or adult couples without minor children.

Use the following address unless otherwise specified in notice, to secure, examine or submit bid/proposal documents,

OFFICE OF CONTRACTS AND PROCUREMENT

HOMELESS SERVICES

Department's needs are met.

bids at date and time specified above.

SOLICITATIONS

BREAST TISSUE EXPANDERS - Competitive Sealed Bids – PIN# 231-09-079 – DUE 10-22-08 AT 10:00 A.M. – Bid document fee \$25.00 per set (check or money order) non-refundable, made payable to NYCHHC for hard copy. Copy of bid can also be obtained by emailing akihiko.hirao@woodhullhc.nychhc.org

Use the following address unless otherwise specified in notice, to secure, examine or submit bid/proposal documents, vendor pre-qualification and other forms; specifications/ blueprints; other information; and for opening and reading of bids at date and time specified above.

Cumberland Diagnostic and Treatment Center

100 North Portland Avenue, Rm. C-32, Brooklyn, NY 11205. Akihiko Hirao (718) 260-7684, akihiko.hirao@woodhullhc.nychhc.org

🖝 o10

MB600 ELEVATING GROSSING WORKSTATION - CSB – PIN# 11109054 – DUE 10-24-08 AT 2:30 P.M. – Same as or equal to Mopec.

Use the following address unless otherwise specified in notice, to secure, examine or submit bid/proposal documents, vendor pre-qualification and other forms; specifications/ blueprints; other information; and for opening and reading of bids at date and time specified above. Bellevue Hospital Center, Purchasing Department 462 First Avenue, Room 12E31, New York, NY 10016. Roberta Mazyck, Procurement Analyst, (212) 562-3928.

🖝 o10

ULTRASOUND TRANSDUCER - Competitive Sealed Bids – PIN# 22209050 – DUE 10-23-08 AT 3:00 P.M.

Use the following address unless otherwise specified in notice, to secure, examine or submit bid/proposal documents, vendor pre-qualification and other forms; specifications/ blueprints; other information; and for opening and reading of bids at date and time specified above. Lincoln Hospital Center, 234 East 149th Street, Bronx New York 10451. Sonia Barnes, Procurement Analyst II, (718) 579-5035

Goods & Services

CARPET INSTALLATION - MLK 6101 - Competitive Sealed Bids - PIN# 11209025 - DUE 10-24-08 AT 3:00 P.M. -A pre-bid conference will be held on 10/16/2008 at 10:00 A.M. at Harlem Hospital Center, 506 Lenox Avenue, New York, NY 10037, in the Martin Luther King Bldg., 6th Floor.

Use the following address unless otherwise specified in notice, to secure, examine or submit bid/proposal documents, vendor pre-qualification and other forms; specifications/ blueprints; other information; and for opening and reading of bids at date and time specified above. Generations+/Northern Manhattan Health Network for Harlem Hospital Center, c/o Lincoln Hospital Center 234 East 149th Street, Bronx, NY 10451. Junior Cooper (718) 579-5096.

🖝 o10

Services **EMERGENCY GENERATOR LOAD BANK TEST** – CSB– PIN# 11109000057 – DUE 10-28-08 AT 3:00 P.M

Use the following address unless otherwise specified in notice, to secure, examine or submit bid/proposal documents, vendor pre-qualification and other forms; specifications/ blueprints; other information; and for opening and reading of bids at date and time specified above. Bellevue Hospital Center, Purchasing Department 462 First Avenue, Room 12E32, New York, NY 10016. Matthew Gaumer, Procurement Analyst, (212) 562-2887.

	🖝 o10
PURCHASING	
SOLICITATIONS	
Goods	

MATS AND DUST MOPS PROGRAM - 1 CSB -PIN# 331-09-021 - DUE 10-28-08 AT 11:00 A.M.

Use the following address unless otherwise specified in notice, to secure, examine or submit bid/proposal documents, vendor pre-qualification and other forms; specifications/ blueprints; other information; and for opening and reading of bids at date and time specified above. Coney Island Hospital, 2601 Ocean Parkway, Room 1N45 Brooklyn, NY 11235.

CORRECTION: TRANSITIONAL RESIDENCES FOR HOMELESS/DROP-IN CENTERS - Competitive Sealed Proposals – Judgment required in evaluating proposals -PIN# 071-00S-003-262Z – DUE 01-02-09 AT 2:00 P.M. – CORRECTION: The Department of Homeless Services is soliciting proposals from organizations interested in developing and operating transitional residences for homeless adults and families including the Neighborhood Based Cluster Residence and drop-in centers for adults. This is an open-ended solicitation; there is no due date for submission.

Request for proposals is also available on-line at www.nyc.gov/cityrecord $% \mathcal{A}(\mathcal{A})$

Use the following address unless otherwise specified in notice, to secure, examine or submit bid/proposal documents, vendor pre-qualification and other forms; specifications/ blueprints; other information; and for opening and reading of bids at date and time specified above Department of Homeless Services, 33 Beaver Street 13th Floor, New York, NY 10004. Marta Zmoira (212) 361-0888, mzoita@dhs.nyc.gov

f29-d31

a27-f12

HOUSING AUTHORITY

SOLICITATIONS

Goods & Services

SEWER RODDING - Competitive Sealed Bids PIN# 8015630 - DUE 11-03-08 AT 10:10 A.M. - At various developments, The Bronx.

• OIL SPILL CLEAN-UP AND HAZARDOUS WASTE **DISPOSAL** – Competitive Sealed Bids – PIN# 8012930 – DUE 11-03-08 AT 10:20 A.M. - At various developments in all

 five (5) boroughs.
 ASBESTOS REMOVAL, REINSULATION AND **RELATED WORK** – Competitive Sealed Bids – PIN# 8013043 – DUE 11-03-08 AT 10:30 A.M. - At various

developments in all five (5) boroughs. • **REMOVAL AND INSTALLATION OF RANGES** – Competitive Sealed Bids – PIN# 8013403 – DUE 11-03-08 AT 10:00 A.M. - At various developments, Manhattan.

There is a non-refundable fee of \$25.00 payable by certified check or postal money order for each set of contract documents.

Use the following address unless otherwise specified in notice, to secure, examine or submit bid/proposal documents, yendor pre-qualification and other forms; specifications/ blueprints; other information; and for opening and reading of bids at date and time specified above. Housing Authority, 23-02 49th Avenue, 4th Floor Bid Room, Long Island City, NY 11101. Joseph Schmidt (718) 707-8921.

🖝 o10

 $Construction\,/\,Construction\,\,Services$

GAS PIPING REPLACEMENT – Competitive Sealed Bids – PIN# PL7021736 – DUE 10-28-08 AT 10:30 A.M.

• ROOF REPLACEMENT AND ASBESTOS ABATEMENT - Competitive Sealed Bids -RF7006100 - DUE 10-28-08 AT 10:00

Use the following address unless otherwise specified in notice, to secure, examine or submit bid/proposal documents, vendor pre-qualification and other forms; specifications/ blueprints; other information; and for opening and reading of bids at date and time specified above. Human Resources Administration, 2 Washington Street 22nd Floor, New York, NY 10004. Geraldine King (212) 480-6825, kingg@hra.nyc.gov 🖝 o10

INFORMATION TECHNOLOGY AND TELECOMMUNICATIONS

■ INTENT TO AWARD

Services (Other Than Human Services)

INTERNET ACCESS THROUGH SERVICE

PROVIDERS – Other – PIN# 85809NA0002 – DUE 10-14-08 AT 3:00 P.M. – DoITT intends to enter into negotiations with US LEC Communications, Inc. DBA PAETEC Business Services to continue to provide internet service connectivity to the City of New York. Any firm which believes it can provide the required service in the future is invited to indicate via email to acco@doitt.nyc.gov by October 14th, 2008, 3:00 P.M.

Procurement Method: Negotiated Acquisition Extension.

Use the following address unless otherwise specified in notice, to secure, examine or submit bid/proposal documents, vendor pre-qualification and other forms; specifications/ blueprints; other information; and for opening and reading of bids at date and time specified above. Department of Information Technology and Telecommunications, 75 Park Place, 9th Floor, New York, NY 10007. Margaret Budzinska (212) 788-6510,

o6-10

EXECUTIVE DIVISION SOLICITATIONS

mbudzinksa@doitt.nyc.gov

Goods & Services

UNINTERRUPTABLE POWER SUPPLIES – Competitive Sealed Bids - PIN# 85808CSB0046 - DUE 11-07-08 AT 3:00 P.M. – Labor and material to maintain uninterruptable power supplies at 2 Lafayette and 59 Maiden Lane. • CLEANING SERVICES FOR WIRE CENTERS –

Competitive Sealed Bids – PIN# 85808CSB0041 – DUE 11-06-08 AT 3:00 P.M. - Cleaning services for

DoITT/Citynet Wire Center concentration sites located within the five boroughs.

Use the following address unless otherwise specified in notice, to secure, examine or submit bid/proposal documents, vendor pre-qualification and other forms; specifications/ blueprints; other information; and for opening and reading of bids at date and time specified above. Department of Information Technology and Telecommunications, 75 Park Place, 9th Floor, New York, NY

10007. Anne Cody (212) 403-8345, acody@doitt.nyc.gov

🖝 o10

JUVENILE JUSTICE

SOLICITATIONS

Human / Client Service

CORRECTION: PROVISION OF NON-SECURE DETENTION CENTERS - Negotiated Acquisition -Judgment required in evaluating proposals -PIN# 13007DJJ001 - DUE 11-14-08 AT 3:00 P.M. -CORRECTION: The NYC Department of Juvenile Justice (DJJ) is seeking one or more appropriately qualified vendors to provide non-secure detention services for youth. Services shall include, but not be limited to, custody, basic youth care, food, clothing, shelter, education, health care, recreation, court related services, social work and case management services, social skills instruction, group sessions and monitoring and supervision of these services. In addition, the contract will require that a defibrillator shall be located in each program facility and that all staff requiring CPR training shall be certified in use of said defibrillator.

Each program facility will provide at least 10 and no more than 12 beds in accordance with the applicable regulations promulgated by the New York State Office of Children and Family Services (NYS OCFS), 9 N.Y.C.R.R. Section 180 et seq. The Department is seeking to provide services at facilities that will be operational at any time from January 1, 2007 to December 31, 2010. A vendor may submit an offer for more than one Facility Option. Current Agency vendors operating non-secure group homes that have contracts expiring in calendar year 2006 are urged to respond to this solicitation.

o10

LAUNDRY CART COVERS FOR LINEN DEPARTMENT - 1 CSB – PIN# 331-09-020 – DUE 10-27-08 AT 11:00 A.M.

Use the following address unless otherwise specified in notice, to secure, examine or submit bid/proposal documents, vendor pre-qualification and other forms; specifications/ blueprints; other information; and for opening and reading of bids at date and time specified above. Coney Island Hospital, 2601 Ocean Parkway, Room 1N45 Brooklyn, NY 11235.

🖝 o10

HEALTH AND MENTAL HYGIENE

AGENCY CHIEF CONTRACTING OFFICER

AWARDS

Services (Other Than Human Services)

COLLECTION OF OUTSTANDING FINES – Negotiated Acquisition – Available only from a single source -PIN# 08FB174600R0X00 – AMT: \$487,500.00 – TO: NCO Financial Systems, Inc., 507 Prudential Road, Horsham, PA 19044

• CENTRAL HARLEM HEALTHY LIFESTYLE PROJECT – Small Purchase – PIN# 08MS185301R0X00 – AMT: \$100,000.00 – TO: New York City Mission Society, 105 East 22nd Street, 6th Floor, New York, NY 10010.

🖝 o10

Bid documents are available for a \$25.00 fee in the form of a money order or certified check made payable to NYCHA.

Use the following address unless otherwise specified in notice, to secure, examine or submit bid/proposal documents, vendor pre-qualification and other forms; specifications/ blueprints; other information; and for opening and reading of bids at date and time specified above. Housing Authority, 90 Church Street, 11th Floor. Gloria Guillo, MPA, CPPO, (212) 306-3121, gloria.guillo@nycha.nyc.gov **o6-10**

HUMAN RESOURCES ADMINISTRATION

BUREAU OF CONTRACTS AND SERVICES

SOLICITATIONS

Services (Other Than Human Services)

HEAVY-DUTY RESIDENTIAL CLEANING SERVICES -Competitive Sealed Bids – PIN# 069-09-310-0014 – DUE 11-05-08 AT 3:00 P.M. – On an "as needed" basis for HRA clients at locations throughout the five boroughs of New York City. A mandatory pre-bid conference will be held on Monday, October 20, 2008 at 10:00 A.M. at 2 Washington Street, New York, NY 10004. In the Conference Room on the 22nd Floor. HRA strongly encourages M/WBE participation. Vendor Source ID#: 55827.

All program facilities shall be appropriately equipped to provide services for male or female youth as required by the Department, and be located in one of the five boroughs. The term of the contracts awarded from this solicitation will be for three years and will include an additional three-year option to renew. The anticipated maximum average annual funding available for each contract will be \$1,067,000, excluding start-up costs. Proposed start-up costs will be considered in addition to the proposed annual line item budget. Greater consideration will be given to applicants offering more competitive prices.

If your organization is interested in being considered for award of the subject contract, please hand deliver a written expression of interest addressed to my attention at 110 William Street, 13th Floor, New York, NY 10038. The expression of interest should specifically address the following:

1. Indicate each program facility for which the vendor is submitting

2. Describe each proposed facility, its location, and proposed date of operation.

3. Attach appropriate documentation demonstrating the current use of each proposed facility and the vendor's site control of the facility for a period of at least 3 years.

4. For each proposed facility,

a) Indicate the number of beds to be provided and demonstrate that the facility has the capacity to provide the indicated number of beds.

b) Demonstrate that the facility will be appropriately equipped to provide services for male or female youth.

5. Demonstrate the vendor's organizational capability to: a) Provide the indicated number of beds at each proposed facility. (If the vendor is a current provider, also demonstrate the capability to provide the indicated number of beds in addition to those already provided.) b) Ensure that each proposed facility will be fully operational by required date in accordance with the applicable regulations promulgated by the New York State Office of Children and Family Services (NYS OCFS), 9 N.Y.C.R.R. Section 180 et seq.

6. Demonstrate the quantity and quality of the vendor's successful relevant experience.

7. Attach for each proposed facility three-year annual line item operating budget. Include staffing details. Proposed start up costs should be included in addition to the proposed three-year annual line item operating budget.

All expressions of interest received in the manner set forth will be reviewed to determine if they are responsive to the material requirements of this solicitation. Expressions of interest determined to be non-responsive will not be further considered. Expressions of interest determined to be responsive will be considered in terms of the following factors:

- Appropriateness of each proposed facility.
- Demonstrated site control of each proposed facility.
- Demonstrated level of organizational capability to provide the proposed number of beds and to ensure that each proposed facility if fully operational by the applicable requisite date.
- Demonstrated quantity and quality of successful relevant experience.
- Annual budget amount and cost effectiveness of the budget.

The Department will enter into negotiations with the vendor(s) determined to be the best qualified at the time of evaluation, based on consideration of the above-cited factors. A contract will be awarded to the responsible vendor(s) whose offer(s) is/are determined to be the most advantageous to the City, taking into consideration the price and the other factors set forth in this solicitation. In the case that a vendor is eligible for award of more than one program facility, the Department reserves the right, based upon the vendor's demonstrated organizational capability and the best interest of the City, respectively, to determine how many and for which program facility(ies) the vendor will be awarded a contract.

Use the following address unless otherwise specified in notice, to secure, examine or submit bid/proposal documents, vendor pre-qualification and other forms; specifications/ blueprints; other information; and for opening and reading of bids at date and time specified above. Department of Juvenile Justice, 110 William Street 13th Floor, New York, NY 10038. Chuma Uwechia (212) 442-7716, cuwechia@djj.nyc.gov

n20-13

PARKS AND RECREATION

REVENUE AND CONCESSIONS

SOLICITATIONS

Services (Other Than Human Services)

OPERATION OF A CAFE – Competitive Sealed Proposals – Judgment required in evaluating proposals -PIN# M70-79-R – DUE 11-21-08 AT 3:00 P.M. – At the Rotunda, located at 79th Street in Riverside Park, Manhattan.

Hard copies of the RFP can be obtained, at no cost, commencing on Monday, October 6, 2008 through Friday, November 21, 2008, between the hours of 9:00 A.M. and 5:00 P.M., excluding weekends and holidays, at the Revenue Division of the New York City Department of Parks and Recreation, which is located at 830 Fifth Avenue, Room 403, New York, NY 10065. Use the following address unless otherwise specified in notice, to secure, examine or submit bid/proposal documents, vendor pre-qualification and other forms; specifications/ blueprints; other information; and for opening and reading of bids at date and time specified above. School Construction Authority, 30-30 Thomson Avenue, 1st Floor, Long Island City, New York 11101. Ms. K. Idlett (718) 472-8360, kidlett@nycsca.org **07-14**

Construction / Construction Services

SCIENCE LAB UPGRADES – Competitive Sealed Bids – PIN# SCA09-11556D-2 – DUE 10-27-08 AT 10:00 A.M. – IS 61 (Brooklyn). Project Range: \$1,070,000.00 to \$1,124,000.00. Non-refundable bid document charge: \$100.00, certified check or money order only. Make payable to the New York City School Construction Authority. Bidders must be pre-qualified by the SCA.

Use the following address unless otherwise specified in notice, to secure, examine or submit bid/proposal documents, vendor pre-qualification and other forms; specifications/ blueprints; other information; and for opening and reading of bids at date and time specified above. School Construction Authority, Plans Room Window Room #1046, 30-30 Thomson Avenue, 1st Floor Long Island City, New York 11101, (718) 752-5852.

o7-14

SCIENCE LAB – Competitive Sealed Bids – PIN# SCA09-004431-1 – DUE 10-23-08 AT 11:00 A.M. – Eastside HS (Manhattan). Project Range: \$1,330,000.00 to \$1,395,000.00. Non-refundable bid document charge: \$100.00, certified check or money order only. Make payable to the New York City School Construction Authority. Bidders must be pre-qualified by the SCA.

Use the following address unless otherwise specified in notice, to secure, examine or submit bid/proposal documents, vendor pre-qualification and other forms; specifications/ blueprints; other information; and for opening and reading of bids at date and time specified above. School Construction Authority, Plans Room Window Room #1046, 30-30 Thomson Avenue, 1st Floor Long Island City, New York 11101, (718) 752-5849.

o7-14

TRIBOROUGH BRIDGE & TUNNEL AUTHORITY

■ SOLICITATIONS

Goods

ALPHA 70K TRUCK MOUNTED ATTENUATOR – Competitive Sealed Bids – PIN# OP140300000 – DUE 10-28-08 AT 3:00 P.M.

Use the following address unless otherwise specified in notice, to secure, examine or submit bid/proposal documents, vendor pre-qualification and other forms; specifications/ blueprints; other information; and for opening and reading of bids at date and time specified above. Triborough Bridge and Tunnel Authority, 2 Broadway, Bid Suite, New York, NY 10004, Bid Administration, (646) 252-7094, vprocure@mtabt.org All bids must be delivered to the 2 Broadway, Bid Suite, located at the 3 Stone Street entrance. Please allow extra time for delivery.

🖝 o10

AGENCY RULES

ENVIRONMENTAL CONTROL BOARD

NOTICE

Notice of Adoption of Rule

NOTICE IS HEREBY GIVEN PURSUANT TO THE

<u>showing authorized</u> <u>vending areas</u>

Section 3. The Food Vendor Administrative Code Penalty Schedule found in Section 31-107 of Subchapter G of Chapter 31 of Title 15 of the Rules of the City of New York is amended to add one new charge, immediately after the entry in that Penalty Schedule for Admin. Code 17-315(k), (l), "Vending at time/place prohibited," as follows:

SECTION/RULE 24 RCNY 6-01(m)	DESCRIPTION Green Cart umbrella not opened while ven	PENALTY MOS ding	DEFAULT MOS
<u>24 RCNY 6-01(m)</u>	<u>Green Cart umbrella</u> not safely secured or in good condition or r	<u>MOS</u> epair	MOS

Section 4. The Food Vendor Administrative Code Penalty Schedule found in Section 31-107 of Subchapter G of Chapter 31 of Title 15 of the Rules of the City of New York, the sentence in the fourth headnote of the Penalty Schedule that currently reads "All citations are to the NYC Administrative Code," is amended to read as follows: New matter is underlined.

All citations are to the NYC Administrative Code and to the Rules of the City of New York (RCNY).

Section 5. The Health Code and Miscellaneous Food Vendor Violations Penalty Schedule found in Section 31-110 of Subchapter G of Chapter 31 of Title 15 of the Rules of the City of New York is amended to add six new charges, immediately after the entry in that Penalty Schedule for NYC Health Code 81.37(a), "Wiping cloth used on food contact surfaces not stored in sanitizing solution," as follows:

New matter is <u>underlined</u>.

SECTION/RULE	DESCRIPTION	PENALTY	DEFAULT
NYC Health	Food containing	<u>200</u>	<u>400</u>
Code 81.08(a)	<u>artificial trans fat</u>		
	is stored/distributed/		
	held for service/used		
	in preparation of men	<u>u</u>	
	item or served		
NYC Health	Original nutritional	<u>200</u>	<u>400</u>
Code 81.08(c)	fact labels and/or		
	ingredient labeling or		
	acceptable manufactu	rers'	
	documentation not		
	maintained on site		
NYC Health	Calorie content not	<u>200</u>	<u>400</u>
Code 81.50(c)	posted for each menu		
	item served in portion	<u>s,</u>	
	size and content of wh	<u>lich</u>	
	are standardized		
NYC Health	Caloric content range	<u>200</u>	<u>400</u>
Code 81.50(c)	not posted on menus		
	and/or menu boards fo	<u>or</u>	
	each flavor/variety/siz	<u>e</u>	
	<u>of each menu item</u>		
	offered for sale		
NYC Health	Calorie content or	<u>200</u>	<u>400</u>
Code 81.50(c)	range not posted for		
	menu item offered		
	as combination meal		
NYC Health	Posted caloric content	<u>200</u>	<u>400</u>
Code 81.50(c)	<u>deficient in that size</u>		
	and/or font for posted		
	calories not as promin	ent	
	<u>as name of the menu</u>		
	<u>item or price</u>		

Statement of Basis and Purpose of Final Rule

The Environmental Control Board (ECB) had a Public Hearing on August 25, 2008 on proposed revisions of its Food Vendor Administrative Code Penalty Schedule and Health Code and Miscellaneous Food Vendor Code Violation Penalty Schedule. Neither written material nor testimony was presented at the Public Hearing on the proposed rule revisions to the ECB's Penalty Schedules as set forth above.

The Board has added four new charges to the Food Vendor Administrative Code Penalty Schedule, Section 31-107 of Subchapter G of Chapter 31 of Title 15 of the Rules of the City of New York. Two of these new charges are for violations of Section 6-01(m) of Title 24 of the Rules of the City of New York. The addition of these new charges will enable the enforcement of a new Department of Health and Mental Hygiene (DOHMH) Rule, Section 6-01(m) of Title 24 of the Rules of the City of New York, which implements the requirements of the recently enacted "Green Carts" law, Local Law No. 9 of 2008. That law authorizes DOHMH to issue fresh fruits and vegetables ("Green Carts") permits, and also requires that the Green Carts have a distinctive and easily recognizable appearance in accordance with rules to be established by the commissioner. Accordingly, the new DOHMH Rule requires that all Green Carts have a distinctive umbrella, and that the umbrella be safely secured and maintained in good condition.

TELECOMMUNICATION DEVICE FOR THE DEAF (TDD) 212-504-4115

Use the following address unless otherwise specified in notice, to secure, examine or submit bid/proposal documents, vendor pre-qualification and other forms; specifications/ blueprints; other information; and for opening and reading of bids at date and time specified above. Parks and Recreation, The Arsenal-Central Park 830 Fifth Avenue, Room 407, New York, NY 10021. Gabrielle Ohayon (212) 360-1397, gabrielle.ohayon@parks.nyc.gov

o6-20

SCHOOL CONSTRUCTION AUTHORITY

CONTRACT ADMINISTRATION

SOLICITATIONS

Services

JANITORIAL AND MAINTENANCE BUILDING

SERVICES – Competitive Sealed Bids – PIN# SCA-0901P – DUE 10-29-08 AT 10:00 A.M. – SCA Headquarters at 30-30 Thomson Avenue, L.I.C., NY 11101 and The Office of The Inspector General, 188 W. 230th Street, Bronx, NY 10463.

AUTHORITY VESTED in the Environmental Control Board (ECB) by Section 1404(c)(3) of the New York City Charter, and in accordance with Section 1043(b) of the Charter, that the Environmental Control hereby promulgates the following rule. The rule was published in The City Record on July 25, 2008 and a Public Hearing was held on August 25, 2008.

Section 1. The Food Vendor Administrative Code Penalty Schedule found in Section 31-107 of Subchapter G of Chapter 31 of Title 15 of the Rules of the City of New York is amended to add one new charge, immediately after the entry in that Penalty Schedule for Admin. Code 17-307(b), "Unpermitted Mobile Food Unit," as follows:

New matter is <u>underlined</u>.

SECTION/RULE	DESCRIPTION	PENALTY	DEFAULT
Admin. Code	Vending food other	<u>1,000</u>	<u>1,000</u>
17-307(b)(1)	than fresh fruits and		
	vegetables		

Section 2. The Food Vendor Administrative Code Penalty Schedule found in Section 31-107 of Subchapter G of Chapter 31 of Title 15 of the Rules of the City of New York is amended to add one new charge, immediately after the entry in that Penalty Schedule for Admin. Code 17-311, "Fail to display license and/or plate," as follows:

SECTION/RULE	DESCRIPTION	PENALTY	DEFAULT
Admin. Code	Green Cart Vendor	MOS	MOS
<u>17-311(d)</u>	failed to carry map		

The third charge that the Board has added to the Food Vendor Administrative Code Penalty Schedule is for a violation of Section 17-307(b)(1), which was added to the NYC Administrative Code by Local Law 9 of 2008, and which provides that no food vendor issued a fresh fruits and vegetables permit shall vend any food other than fresh fruits and vegetables from the cart or vehicle for which the permit was issued. The fourth charge is for a violation of Section 17-311(d), also added to the NYC Administrative Code by Local Law 9 of 2008, which provides that vendors who are issued fresh fruits and vegetables permits must carry a map designating those areas of the city in which they are authorized to vend.

The Board has added six new charges to the Health Code and Miscellaneous Food Vendor Violations Penalty Schedule found in Section 31-110 of Subchapter G of Chapter 31 of Title 15 of the Rules of the City of New York. Two of these new charges are for violations of Section 81.08 of the NYC Health Code, which applies to all food service establishments (FSEs) including mobile food units. Beginning July 1, 2008, FSEs may not store, serve, sell, or use any food or food item in the preparation of a menu item if it contains partially hydrogenated vegetable oil, shortening or margarine that has $0.5~{\rm grams}$ or more of trans fat per serving. One of the two added new charges is for storing, distributing or holding for service or using in preparation of a menu item, or serving a food containing artificial trans fat in violation of this Section 81.08(a). The other added charge is for failing to maintain on site the original nutrition fact label and/or ingredient label or acceptable manufacturers' documentation in violation of Section 81.08(c).

The other four charges that the Board has added to the Health Code and Miscellaneous Food Vendor Violations Penalty Schedule found in Section 31-110 of Subchapter G of Chapter 31 of Title 15 of the Rules of the City of New York are for violations of 81.50(c) of the NYC Health Code. Section 81.50(c) requires that a FSE, including a mobile food vending unit, that is one of a group of fifteen or more FSEs doing business nationally, offering for sale substantially the same menu items, in servings that are standardized for portion size and content, that are operating under common ownership or control, or as franchised outlets of parent business, or doing business under the same name, post calorie information for menu items on menus and menu boards. These four added charges implement the provisions of Section 81.50(c).

The Board also has added text to the sentence in the headnote at the beginning of the Health Code and Miscellaneous Food Vendor Violations Penalty Schedule to indicate that there now is a citation within that Penalty Schedule to the Rules of the City of New York (RCNY).

> • o10 Notice of Adoption of Rule

NOTICE IS HEREBY GIVEN PURSUANT TO THE AUTHORITY VESTED in the Environmental Control Board (ECB) by Section 1404(c)(3) of the New York City Charter, and in accordance with Section 1043(b) of the Charter, that the Environmental Control Board hereby promulgates the following rule. The rule was published in The City Record on July 25, 2008, and a Public Hearing was held on August 25, 2008.

Section 1. The Public Health Law Penalty Schedule found in Section 31-117 of Subchapter G of Chapter 31 of Title 15 of the Rules of the City of New York is amended to increase the penalty for the charge of NYS Public Health Law Section 1310, "Failure to remove canine waste," from \$100 to \$250, to read as follows:

New matter is <u>underlined</u>. Deleted matter is in [brackets].

SECTION	DESCRIPTION	PENALTY	DEFAULT
NYS Public Health Law 1310	Failure to remove canine waste	[100] <u>250</u>	[100] <u>250</u>

Statement of Basis and Purpose of Final Rule

The Environmental Control Board (ECB) had a Public Hearing on August 25, 2008 on proposed revisions of its Public Health Law Penalty Schedule. Neither written material nor testimony was presented at the Public Hearing on the proposed rule revisions to the ECB's Penalty Schedules as set forth above.

The Board has revised the Public Health Law Penalty Schedule found in Section 31-117 of Subchapter G of Chapter 31 of Title 15 of the Rules of the City of New York to increase the penalty for the charge of NYC Public Health Law Section 1310 (the "Pooper Scooper" law), "Failure to remove canine waste," from a penalty of \$100 to a penalty of \$250. Charter, and in accordance with Section 1043(b) of the Charter, that the Environmental Control Board hereby promulgates the following rule. The rule was published in The City Record on July 25, 2008, and a Public Hearing was held on August 25, 2008.

Section 1. The Sanitation Penalty Schedule found in Section 31-122 of Subchapter G of Chapter 31 of Title 15 of the Rules of the City of New York is amended, immediately following the entry in that penalty schedule for Administrative Code Section 16-118(7)(b)(1), "Unauthorized disturbance or removal of recyclable materials (no motor vehicle used)," and immediately before the entry in that Penalty Schedule for Administrative Code Section §16-118(7)(b)(1), "Unauthorized Removal of Recyclable Materials from residential premises or vacant lots using a motor vehicle (Operator) to read as follows:

New matter is <u>underlined</u>.

Deleted matter is :	in [brackets].		
SECTION/RULE	DESCRIPTION	PENALTY	DEFAULT
§16-118(7)[(b)(1)](f)(1)(i)***	Unauthorized Removal of	1 st Violation: 2,000	1 st Violation: 2,000
	Recyclable Materials from residential premises or vacant	2 nd Violation: 5,000	2 nd Violation: 5,000
	lots using a motor		

Section 2. The Sanitation Penalty Schedule found in Section 31-122 of Subchapter G of Chapter 31 of Title 15 of the Rules of the City of New York is amended, immediately following the entry in that penalty schedule for Administrative Code Section §16-118(7)(b)(3), "Unauthorized Disturbance or Removal of solid waste," and immediately before the entry in that Penalty Schedule for Administrative Code Section §16-118(7)(c), "Unauthorized Removal of recyclable materials from commercial premises by using a motor vehicle. (Operator)," to read as follows:

New matter is <u>underlined</u>.

Deleted matter is	in [brackets].		
§16-118(7)[(c)](f)(1)(i)***	Unauthorized	1 [#] Violation: 2,000	1 ^{et} Violation: 2,000
:	Removal of recyclable materials from commercial premises by using a motor vehicle.	2 nd Violation: 5,000	2 nd Violation: 5,000
	(Owner)	1	· · · ·

Section 3. The Sanitation Penalty Schedule found in Section 31-122 of Subchapter G of Chapter 31 of Title 15 of the Rules of the City of New York is amended to change the text at the beginning of that penalty schedule to add a new paragraph following the two paragraphs that currently read:

" *** For sections 10-119 and 10-120 and 16-308(g) and 16-308(h) and 16-404 and 16-405(a) and 16-405(b), and 16-118(7)(b)(2), and 16-118(7)(d), a repeat violation is a violation by the same respondent of the same section of law as the previous violation with a date of occurrence within twelve months of the date of occurrence of the previous violation.

Any person who violates Section 16-118(7)(b)(1) and/or Section 16-118(7)(c) while using or operating a motor vehicle, or owning said motor vehicle, is considered a repeat violator where the same respondent has violated *either* Section 16-118(7)(b)(1) or Section 16-118(7)(c) while using or operating a motor vehicle, or owning said motor vehicle, where the present violation has a date of occurrence within twelve months of the date of occurrence of the previous violation."

with the new paragraph to read as follows:

New matter is <u>underlined</u>.

Any person who violates Section 16-118(7)(f)(1)(i) by virtue of owning a motor vehicle that was used in violation of subparagraph one of paragraph b or paragraph c of Section 16-118(7) is considered a repeat violator where the same respondent has violated Section 16-118(7)(f)(1)(i) by virtue of owning a motor vehicle that was used in violation of subparagraph one of paragraph b or paragraph c of Section 16-118(7) where the present violation has a date of occurrence within twelve months of the date of occurrence of the previous violation. prefaced with three asterisks (***) to reflect the fact that for Section 16-118(7)(f)(1)(i), any person who violates Section 16-118(7)(f)(1)(i) by virtue of owning a motor vehicle that was used in violation of subparagraph one of paragraph b or paragraph c of Section 16-118(7) is considered a repeat violator where the same respondent has violated Section 16-118(7)(f)(1)(i) by virtue of owning a motor vehicle that was used in violation of subparagraph one of paragraph b or paragraph of Section 16-118(7) where the present violation has a date of occurrence within twelve months of the date of occurrence of the previous violation. This revision to the note in the Sanitation Penalty Schedule gives effect to the statutory language of Section 16-118(7)(f)(1)(i), which sets forth these repeat-violator provisions.

Notice of Adoption of Rule

NOTICE IS HEREBY GIVEN PURSUANT TO THE AUTHORITY VESTED in the Environmental Control Board by section 1404(c)(3) of the New York City Charter, and in accordance with section 1043(b) of the Charter, that the Environmental Control Board hereby promulgates the following rule. The rule was published in The City Record on July 25, 2008, and a Public Hearing was held on August 25, 2008.

Section 1. The Sanitation Penalty Schedule found in Section 31-122 of Subchapter G of Chapter 31 of Title 15 of the Rules of the City of New York is amended to add the following material immediately following the entry in that Penalty Schedule for Section 16-405(b), "Failure to Comply with Rechargeable Battery Recycling Program Requirements (Battery Manufacturer)" to read as follows:

New matter is <u>underlined</u>.

11010 1110000	i is <u>unacrimea</u> .		
Section/Rule	Description	Penalty	Default
§16-422	Failure of manufacturer to	\$2,000 per piece	\$2,000 per piece
	accept covered electronic	of covered	of covered
	equipment or orphan waste	electronic	electronic
	pursuant to manufacturer's	equipment or	equipment or
	electronic waste management	orphan waste.	orphan waste.
-	plan.		
<u>§16-</u>	Failure of a manufacturer to	\$1,000 per day	\$60,000
423******	submit initial electronic waste		
	management plan to D\$NY.		
<u>§16-</u>	Failure of manufacturer to	\$1,000 per day	<u>\$60,000</u>
423*****	submit a valid electronic waste		
	management plan to DSNY	Ì	
	after it has been disapproved by		
	DSNY more than two times.		
<u>§16-426(a)</u>	Improper disposal by person of	<u>\$100</u>	<u>\$100</u>
	electronic equipment as solid		3
	waste.		
<u></u>			
<u>§16-426(b)</u>	Improper disposal by	<u>\$1,000</u>	\$1,000
	manufacturer of electronic		
	equipment as solid waste.		
		L	L
<u> §16-</u>	Failure of manufacturer to	\$1,000 per day	<u>\$60,000</u>
428(a)******	submit annual report by July 1st		
	of each calendar year.		
§16-428(a)	Submission of annual report by	<u>\$10,000</u>	<u>\$10,000</u>
	manufacturer that contains false		
	or misleading information.		

Section 2. The Sanitation Penalty Schedule found in Section 31-122 of Subchapter G of Chapter 31 of Title 15 of the Rules of the City of New York is amended to add a new headnote within that Penalty Schedule after the headnote that currently reads "******For these medical-waste related sections, a repeat violation is a violation by the same respondent occurring within 18 months of the date of occurrence of the previous violation," to read as follows:

New matter is <u>underlined</u>.

*******Per day penalties will begin to accrue from the date of the occurrence as set forth on the Notice of Violation. Such per day penalty will continue to accrue until the Respondent either can prove a date specific that the violation has been corrected or until the first scheduled hearing date, which will be set for sixty days from the date of occurrence. For each notice of violation issued, the per day penalty imposed shall not exceed sixty days."

Section 3. The Sanitation Penalty Schedule found in Section 31-122 of Subchapter G of Chapter 31 of Title 15 of the Rules of the City of New York is amended to revise the headnote within that Penalty Schedule that currently reads "With the exception of section 10-119 (posting on a tree), and section 16-119, pursuant to §31-81(b) a late admit fee of \$30.00 will be added to all the below listed penalties for a failure to submit a payment by mail, as per §31-32, within 30 days of the mailing date of the default order issued against respondent" to read as follows:

This is to take into account the new penalty amount for canine waste violations that is authorized by recent legislation that amended Section 1310 of the New York State Public Health Law. Governor David Paterson signed that legislation on July 7, 2008 as Chapter 153 of the Laws of 2008. That law becomes effective ninety (90) days after it was signed by the Governor.

Under the old law, persons who failed to remove canine waste were subject to a fine of one hundred dollars. The new law raises the maximum penalty associated with canine waste from the previous maximum of one hundred dollars to a new maximum of two hundred fifty dollars. In order to implement the statutory intent of this new legislation, the Board has increased the penalty for the charge of failing remove canine waste from the current one hundred dollar penalty to two hundred fifty dollars.

The Board has amended the Public Health Law Penalty Schedule to ensure that this penalty increase becomes effective as of the effective date of the law.

🖝 o10

Notice of Adoption of Rule

NOTICE IS HEREBY GIVEN PURSUANT TO THE AUTHORITY VESTED in the Environmental Control Board (ECB) by Section 1404(c)(3) of the New York City

Statement of Basis and Purpose of Final Rule

The Environmental Control Board (ECB) had a Public Hearing on August 25, 2008, on proposed revisions to its Sanitation Penalty Schedule. Neither written material nor testimony was presented at the Public Hearing on the proposed rule revisions to the ECB's Penalty Schedules as set forth above.

The Board has revised the charge codes associated with two charges in the Sanitation Penalty Schedule found in Section 31-122 of Subchapter G of Chapter 31 of Title 15 of the Rules of the City of New York. Those two charge codes pertain to the theft of recyclables and solid waste. Specifically, for the charge description that currently reads "Unauthorized Removal of Recyclable Materials from residential premises or vacant lots using a motor vehicle (Owner)," the charging section has been changed from Section 16-118(7)(b)(1) to Section 16-118(7)(f)(1)(i). Also, for the charge description that currently reads, "Unauthorized Removal of recyclable materials from commercial premises by using a motor vehicle. (Owner)," the charging section has been changed from Section 16-118(7)(c) to Section 16-118(7)(f)(1)(i). This is because Section 16-118(7)(f)(1)(i) better corresponds to these substantive charges. The penalties associated with these violations remain unchanged.

The Board has also revised the note in the Sanitation Penalty Schedule found in Section 31-122 of Subchapter G of Chapter 31 of Title 15 of the Rules of the City of New York that is

New matter is underlined.

With the exception of section 10-119 (posting on a tree), and section 16-119, and section 16-422, section 16-423, section 16-426(a), section 16-426(b), and section 16-428(a), pursuant to \$31-81(b) a late admit fee of \$30.00 will be added to all the below listed penalties for a failure to submit a payment by mail, as per \$31-32, within 30 days of the mailing date of the default order issued against respondent.

Statement of Basis and Purpose of Final Rule

The Environmental Control Board (ECB) had a Public Hearing on August 25, 2008 on proposed revisions of its Sanitation Penalty Schedule found in Section 31-122 of Subchapter G of Title 31 of the Rules of the City of New York. Neither written material nor testimony was presented at the Public Hearing on the proposed rule revisions to the ECB's Penalty Schedule as set forth above.

The Board has added seven new charges to the Department of Sanitation's Penalty Schedule pursuant to the enactment of Local Law 13 of 2008. Local Law 13 amends the Administrative Code of the City of New York in relation to the collection for recycling, reuse and safe handling of electronic equipment in the City of New York. The intention is to establish a system to provide for the collection, handling, recycling or reuse of electronic equipment in the City. Specifically, the Local Law creates a new Chapter 4-A within Title 16 of the Administrative Code of the City of New York

FRIDAY, OCTOBER 10, 2008

THE CITY RECORD

manufacturer's electronic waste management plan), and for

16-426(b)(improper disposal by manufacturer of electronic

equipment as solid waste), and for 16-428(a)("failure of

calendar year " & " submission of annual report by

the effective date is July 1, 2009; and for Section

16-426(a)("improper disposal by person of electronic

manufacturer to submit annual report by July 1st of each

manufacturer that contains false or misleading information")

equipment as solid waste") the effective date is July 1, 2010.

Three of the charges (both Section 16-423 charges, and also

one of the Section 428(a) charges, regarding the failure of a

manufacturer to submit an annual report by July 1 of each calendar year) have per-day penalties of \$1000 per day.

These per day penalties are mandated by Section 16-427(d),

established by Local Law 13 of 2008. This per-day penalty

will run from the date of occurrence for a maximum of 60

Specifically, such per day penalty will continue to accrue

violation has been corrected or for sixty days, whichever

until the Respondent either can prove a date specific that the

days, the anticipated first scheduled ECB hearing date.

that requires manufacturers of certain electronic equipment such as computers, monitors and televisions - to collect their products offered for return by any person in the City, and to ensure that the equipment is properly disposed of in accordance with existing laws and EPA guidelines. Also, manufacturers are required to submit an electronic waste management plan to the New York City Department of Sanitation ("DSNY"), describing in detail how they would implement the requirements of the law. This law also makes it unlawful for manufacturers and others to dispose of electronic waste in the City's solid waste stream. As a result, the Board is adding these new charges to the Penalty Schedule.

The effective dates of the various Sections of Law set forth in these new charges vary, and are set forth in Local Law 13. Specifically, for Section 16-423 ("failure of a manufacturer to submit initial electronic waste management plan to DSNY" & "failure of manufacturer to submit a valid electronic waste management plan to DSNY after it has been disapproved by DSNY more than two times") the effective date is September 1, 2008; for Section 16-422(failure of manufacturer to accept covered electronic equipment or orphan waste pursuant to

SPECIAL MATERIALS

CITYWIDE ADMINISTRATIVE SERVICES

DIVISION OF MUNICIPAL SUPPLY SERVICES

NOTICE

OFFICIAL FUEL PRICE SCHEDULE NO. 6129 FUEL OIL AND KEROSENE

comes first.

CONTRACT NO.	ITEM NO.	FUEL/OIL TYPE		VENDOR	CHANGE	PRICE EFF. 10/6/2008
2887105	2.0	#1DULS	MANH	SPRAGUE ENERGY CORP	9700 CAT	3.3905 GAL.
2887105	2.0 3.0	#1DULS #1DULS	BRONX	SPRAGUE ENERGY CORP		3.3905 GAL.
2887105	3.0 4.0	#1DULS #1DULS	BROOKLYN	SPRAGUE ENERGY CORP		3.4255 GAL.
	$\frac{4.0}{5.0}$	#1DULS #1DULS	QUEENS	SPRAGUE ENERGY CORP		3.4255 GAL. 3.4255 GAL.
2887105						
2887105	6.0	#1DULS	S.I.	SPRAGUE ENERGY CORP		3.4905 GAL.
2887105	7.0	#1DULS	P/U	SPRAGUE ENERGY CORP		3.3023 GAL.
2887086	3.0	#1DULSB20	CITY WIDE BY TW	SPRAGUE ENERGY CORP		3.2697 GAL.
2887086	7.0	#1DULSB20	P/U	SPRAGUE ENERGY CORP		3.2000 GAL.
2887086	1.0	#1DULSB5	CITY WIDE BY TW	SPRAGUE ENERGY CORP		3.2988 GAL.
2887086	5.0	#1DULSB5	P/U	SPRAGUE ENERGY CORP		3.2168 GAL.
2887052	1.0	#2	MANH	RAPID PETROLEUM	2377 GAL.	
2887052	4.0	#2	BRONX	RAPID PETROLEUM	2377 GAL.	2.8251 GAL.
2887052	7.0	#2	BROOKLYN	RAPID PETROLEUM	2377 GAL.	2.8147 GAL.
2887052	13.0	#2	S.I.	RAPID PETROLEUM	2377 GAL.	2.8582 GAL.
2887053	10.0	#2	QUEENS	METRO FUEL OIL CORP.		2.8480 GAL.
2887169	1.0	#2B5	CITY WIDE BY TW	METRO FUEL OIL CORP.		3.2136 GAL.
2887105	8.0	#2DHS	BARGE M.T.F. 111	SPRAGUE ENERGY CORP		3.1008 GAL.
2887106	9.0	#2DHS	BARGE WI	METRO FUEL OIL CORP.		3.0122 GAL.
2887106	11.0	#2DLS		METRO FUEL OIL CORP.		2.9897 GAL.
2887301	1.0	#2DLS		METRO FUEL OIL CORP.		3.2204 GAL.
2887301	3.0	#2DLS	P/U	METRO FUEL OIL CORP.		3.0832 GAL.
2887302	4.0	#2DLS		SPRAGUE ENERGY CORP.		3.2049 GAL.
2887105	1.0	#2DULS	CITY WIDE BY TW	SPRAGUE ENERGY CORP		3.0975 GAL.
2887105	1.1	#2DULS	P/U	SPRAGUE ENERGY CORP.		3.0625 GAL.
2887301	2.0	#2DULS		METRO FUEL OIL CORP.		3.1772 GAL.
2887086	4.0	#2DULSB20		SPRAGUE ENERGY CORP		3.1240 GAL.
2887087	8.0	#2DULSB20	P/U	METRO FUEL OIL CORP.		3.4748 GAL.
2887086	2.0	#2DULSB5		SPRAGUE ENERGY CORP		3.1284 GAL.
2887105	10.0	#2DULSB5		SPRAGUE ENERGY CORP		3.6637 GAL.
2887159	6.0	#2DULSB5	P/U	METRO FUEL OIL CORP.		3.1761 GAL.
2887274	7.0	#2DULSDISP	DISPENSED	SPRAGUE ENERGY CORP.		3.4244 GAL.
2887052	2.0	#4	MANH	RAPID PETROLEUM	2374 GAL.	2.4557 GAL.
2887052	5.0	#4	BRONX	RAPID PETROLEUM	2374 GAL.	2.4591 GAL.
2887052	8.0	#4	BROOKLYN	RAPID PETROLEUM	2374 GAL.	2.4699 GAL.
2887052	14.0	#4	S.I.	RAPID PETROLEUM	2374 GAL.	2.5029 GAL.
2887053	11.0	#4	QUEENS	METRO FUEL OIL CORP.	2374 GAL.	2.4747 GAL.
2887052	3.0	#6	MANH	RAPID PETROLEUM	2371 GAL.	2.2250 GAL.
2887052	6.0	#6	BRONX	RAPID PETROLEUM	2371 GAL.	2.2250 GAL.
2887052	9.0	#6	BROOKLYN	RAPID PETROLEUM	2371 GAL.	2.2400 GAL.
2887052	15.0	#6	S.I.	RAPID PETROLEUM	2371 GAL.	
2887054	12.0	#6	QUEENS	CASTLE OIL CORPORATION	2371 GAL.	2.2441 GAL.
2787347	1.0	JETA	FLOYD BENNETT	SPRAGUE ENERGY CORP	2700 GAL.	3.7699 GAL.

OFFICIAL FUEL PRICE SCHEDULE NO. 6130 FUEL OIL, PRIME AND START

CONTRACT NO.	ITEM NO.	FUEL/0 TYPE	DIL	VENDOR	CHANGE	PRICE EFF. 10/6/2008
2787117	1.0	#2	MANH	PACIFIC ENERGY	2377 GAL.	2.9046 GAL.
2787117	79.0	#2	BRONX	PACIFIC ENERGY	2377 GAL.	2.9046 GAL.
2787117	157.0	#2	QNS., BROOKLYN & S.I.	PACIFIC ENERGY	2377 GAL.	2.9036 GAL.
2787118	235.0	#4	CITY WIDE BY TW	EAST COAST PETROLEUM	2374 GAL.	2.6478 GAL.
2787118	236.0	#6	CITY WIDE BY TW	EAST COAST PETROLEUM	2371 GAL.	2.4700 GAL.

CITY PLANNING COMMISSION

NOTICE

NEGATIVE DECLARATION

Project Identification	Lead Agency
CEQR No. 09DCP014Q	City Planning Commission
ULURP No. 090112 ZMQ	22 Reade Street
SEQRA Classification: Type I	New York, NY 10007
	Contact: Robert Dobruskin

Name, Description, and Location of Proposal:

North Corona II Rezoning

The New York City Department of City Planning proposes an amendment to the zoning map to change all, or portions, of approximately 97 blocks in North Corona, Queens, Community District 3, from existing R5, R6 and R6B districts to R5, R5A and R6A districts. The area to be rezoned is generally bounded on the east by a staggered line through 88th eastward through 89th, 90th and 91st streets to Junction Boulevard on the east; on the north by Northern and Astoria boulevards; on the west by 112th Street, 112th Place and 114th Street; and on the south by Roosevelt Avenue.

The specific zoning changes are as follows:

1. R5 to R5A:

• All or portions of thirteen blocks south of Northern Boulevard, between Junction Boulevard and 102nd Street, and north of 35th Avenue.

2. R6B to R5A:

- Portions of four blocks south of 35th Avenue, between 90th and 92nd streets and north of Roosevelt Avenue.
- Portions of four blocks south of 35th Avenue, between Junction Boulevard and 100th Street and north of 37th Avenue.
- Portions of four blocks south of 37th Avenue, between 97th Street and 100th Street and north of Roosevelt Avenue.
- All or portions of four blocks south of 37th Road, between 104th Street and 108th Street and north of Roosevelt Avenue.
- Portions of eight blocks south of 37th Avenue, between 108th Street and 114th Street and north of Roosevelt Avenue.

3. R6B to R5:

- Portion of one block south of 35th Avenue between 90th and 91st streets, and north of 37th Avenue.
- Portions of five blocks south of 34th Avenue, between 91st Street and 93rd Street and north of 37th Avenue.
- Portions of eight blocks south of 37th Avenue, between 89th Street and Junction Boulevard and north of Roosevelt Avenue.
- All or portions of sixteen blocks south of 34th Avenue, between 99th Street and 112th Street and north of 37th Road.
- Portions of five blocks south of 37th Avenue, between 99th Street and 103rd Street and north of Roosevelt Avenue.
- Portions of four blocks south of 38th Avenue, between 108th street and 112th Street and north of Roosevelt Avenue.

4. R6 to R6A:

.

- Portions of thirty-four blocks lots facing Northern Boulevard, between 95th Street and 112th Place.
- Portions of four blocks south of Astoria Boulevard, between 108th Street and 112th Place and north of Northern Boulevard.

The proposed rezoning actions are intended to preserve the character of the area defined by lower density one- and twofamily homes, and ensure that future residential development reflects the existing context and building patterns.

Statement of No Significant Effect:

The Environmental Assessment and Review Division of the Department of City Planning, on behalf of the City Planning Commission, has completed its technical review of the Environmental Assessment Statement, dated September 22, 2008, prepared in connection with the ULURP Application (ULURP No.: 090112 ZMQ). The City Planning Commission has determined that the proposed action will have no significant effect on the quality of the environment.

OFFICIAL FUEL PRICE SCHEDULE NO. 6131 FUEL OIL AND REPAIRS

CONTRACT NO.	ITEM NO.	FUEL/(TYPE	DIL	VENDOR	CHANGE	PRICE EFF. 10/6/2008
2787112	1.0	#2	MANH	SJ FUEL CO. INC.	2377 GAL.	2.7826 GAL.
2787113	79.0	#2	BRONX	PACIFIC ENERGY	2377 GAL.	2.7272 GAL.
2787114	157.0	#2	QNS., BROOKLYN & S.I.	NU WAY FUEL OIL	2377 GAL.	2.8982 GAL.
2787115	234.0	#4	CITY WIDE BY TW	EAST COAST PETROLEUM	2374 GAL.	2.6038 GAL.

OFFICIAL FUEL PRICE SCHEDULE NO. 6132 GASOLINE

CONTRACT NO.	ITEM NO.	FUEL/(TYPE	DIL	VENDOR	CHANGE	PRICE EFF. 10/6/2008
2687312	1.0	E70	CITY WIDE BY TW	SPRAGUE ENERGY CORE	P1983 GAL.	2.6095 GAL.
2787192	7.0	PREM	CITY WIDE BY TW	METRO TERMINALS	3482 GAL.	2.8514 GAL.
2887274	6.0	PREM	CITY WIDE BY VEHICLE	SPRAGUE ENERGY CORE	P3482 GAL.	3.0849 GAL.
2787192	1.0	U.L.	CITY WIDE BY TW	METRO TERMINALS	2841 GAL.	2.4691 GAL.
2887274	1.0	U.L.	MANH P/U BY VEHICLE	SPRAGUE ENERGY CORF	P2841 GAL.	2.8402 GAL.
2887274	2.0	U.L.	BX P/U BY VEHICLE	SPRAGUE ENERGY CORF	P2841 GAL.	2.7402 GAL.
2887274	3.0	U.L.	BR P/U BY VEHICLE	SPRAGUE ENERGY CORE	P2841 GAL.	2.7402 GAL.
2887274	4.0	U.L.	QNS P/U BY VEHICLE	SPRAGUE ENERGY CORF	P2841 GAL.	2.7402 GAL.
2887274	5.0	U.L.	S.I. P/U BY VEHICLE	SPRAGUE ENERGY CORF	P2841 GAL.	2.7402 GAL.

Supporting Statement:

The above determination is based on an environmental assessment which finds that no significant adverse effects on the environment which would require an Environmental Impact Statement are foreseeable.

This Negative Declaration has been prepared in accordance with Article 8 of the Environmental Conservation Law 6NYCRR part 617.

Should you have any questions pertaining to this Negative Declaration, you may contact Sharon Pope at (212) 720-3201.

🖝 o10

HOMELESS SERVICES

NOTICE

NOTICE OF CONCEPT PAPER

Tenancy Preservation Legal Services (TPLS)

The Department of Homeless Services ("DHS") intends in the near future to issue a Request for Proposals ("RFP") seeking

🖝 o10

qualified legal services providers to assist in fulfilling its mission to prevent homelessness and shelter entry. Recently, the number of homeless families and individuals seeking emergency shelter has increased city-wide. Many of these households were formerly housed and for a variety of reasons, were subsequently evicted from their homes. Many eviction cases are lost because tenants do not have and/or do not seek legal representation, do not know their rights and responsibilities, miss court and/or administrative hearings, or do not respond effectively to landlord-tenant disputes.

DHS intends to work collaboratively with service providers to enhance the delivery of anti-eviction legal services and other services with the aim of preserving the tenancy of families most at risk of entering the shelter system. In advance of the issuance of the Request for Proposals, DHS is releasing a "Concept Paper" presenting the agency's proposed approach and requesting comments and feedback to enhance the program services. The concept paper will be posted beginning October 6th, 2008 on the DHS's website, www.nyc.gov/dhs. Comments on this concept paper are invited and will be accepted until close of business, Wednesday October 22nd, 2008. Please limit your comments to no more than (5) five pages. Comments may be submitted by regular mail or by email and must be directed to the contact person:

Kayona Wall

Senior Contract Officer/Competitive Sealed Proposals Department of Homeless Services 33 Beaver Street; 13th Floor New York, NY 10004 Telephone #: 212-361-8439 E-Mail: <u>Kwall@dhs.nyc.gov</u>

On the outside of the envelope or subject line of the email, please write the following: "<u>Tenancy Preservation Legal</u> <u>Services/Response to Concept Paper</u>." of-10

NOTICE OF CONCEPT PAPER

The Department of Homeless Services ("DHS") intends in the near future to issue a Request for Proposals seeking qualified vendors to operate up to five day-only Drop-In Centers that provide housing placement services connected to off-site respite beds to single homeless adults living on the streets of New York City. In advance of the issuance of the Drop-In Centers RFP, DHS is releasing a "concept paper" presenting the agency's proposed approach and requesting comments and feedback on this important program. The concept paper will be posted on the agency's website, www.nyc.gov/dhs, beginning 10/20/08 and public comment is invited. Please go to the DHS website for additional information.

o8-15

NOTICE OF CONCEPT PAPER

The Department of Homeless Services ("DHS") intends in the near future to issue a Request for Proposals seeking qualified vendors to operate an updated approach to the network of overnight beds linked to the Drop-In Centers located throughout the 5 boroughs. This network of overnight beds is called the Respite Bed Program; part of the larger continuum of the Emergency Shelter Network Program. In advance of the issuance of the Respite Bed Program RFP, DHS is releasing a "concept paper" presenting the agency's proposed approach and requesting comments and feedback on this important program. The concept paper will be posted on the agency's website, www.nyc.gov/dhs, beginning 10/20/08 and public comment is invited. Please go to the DHS website for additional information.

08-15

HOUSING PRESERVATION & DEVELOPMENT

NOTICE

OFFICE OF PRESERVATION SERVICES CERTIFICATION OF NO HARASSMENT UNIT

REQUEST FOR COMMENT ON APPLICATION FOR CERTIFICATION OF NO HARASSMENT PURSUANT TO LOCAL LAW 19 OF 1983

DATE OF NOTICE: October 8, 2008

TO: OCCUPANTS, FORMER OCCUPANTS AND OTHER INTERESTED PARTIES OF

Address	Application #	Inquiry Period
3035 Brighton 1st Street, Brookl 63 South Portland Avenue, Broo 207 Madison Street, Brooklyn		September 1, 2005 to Present September 9, 2005 to Present September 11, 2005 to Present
137 West 122nd Street, Manhatt 30 West 46th Street, Manhattan 125 Chambers Street, Manhatta	83/08	September 12, 2005 to Present September 15, 2005 to Present September 23, 2005 to Present

The Department of Housing Preservation and Development has received an application for a certification that during the inquiry period noted for the premises above, that <u>no</u> harassment has occurred at such premises in the form of threats, use of physical force, deprivation of essential services such as heat, water, gas or electric, or by any other conduct intended to cause persons to vacate the premises or waive rights related to their occupancy. Upon the issuance of a Certification, an owner can legally convert the premises to non-single room occupancy use.

Comments as to whether harassment has occurred at the premises should be submitted to the Anti-Harassment Unit, 100 Gold Street, 3rd Floor, New York, NY 10038, by letter postmarked not later than 30 days from the date of this notice or by an in-person statement made within the same period. To schedule an appointment for an in-person statement call (212) 863-8272.

o8-15

OFFICE OF PRESERVATION SERVICES CERTIFICATION OF NO HARASSMENT UNIT

REQUEST FOR COMMENT ON APPLICATION FOR CERTIFICATION OF NO HARASSMENT PURSUANT TO THE SPECIAL CLINTON DISTRICT PROVISIONS OF THE ZONING RESOLUTION

DATE OF NOTICE: October 8, 2008

TO: OCCUPANTS, FORMER OCCUPANTS AND OTHER INTERESTED PARTIES OF

Address	Application #	Inquiry Period
Auuress	Application #	inquiry remou

765 8th Avenue, Manhattan 80/08 September 5, 1973 to Present

Prior to the issuance of a permit by the Department of Buildings for the alteration or demolition of residential buildings in certain areas of the **Special Clinton District**, the Department of Housing Preservation and Development is required to certify that: 1) prior to evicting or otherwise terminating the occupancy of any tenant preparatory to alteration or demolition, the owner shall have notified HPD of the owner's intention to alter or demolish the building and 2) the eviction and relocation practices followed by the owner of the building satisfy all applicable legal requirements and that no harassment has occurred.

The owner of the building located at the above-referenced address seeks the issuance of an HPD Certification. The owner has represented and certified to HPD of the owner's intention to alter or demolish the building and that the eviction and relocation practices followed by the owner satisfy all applicable legal requirements and that no harassment has occurred. For your information HPD considers harassment to include, but not be limited to, the threatened or actual use of physical force, deprivation of essential services such as heat, water, gas or electric, or any other conduct intended to cause persons to vacate the premises or waive rights related to their occupancy.

HPD requests that if you have any comments or evidence of unlawful eviction and relocation practices or harassment occurring at the above referenced premises that you notify the Anti-Harassment Unit, 3rd Floor, 100 Gold Street, New York, NY 10038, by letter postmarked not later than 30 days from the date of this notice or by an in-person statement made within the same period. To schedule an appointment for an in-person statement call (212) 863-8272. 08-15

PUBLIC SERVICE CORPS

										RIOD ENDING 09/1			
CHANGES	IN PERS	ONNI	EL				N73 167		TITLE		AGETON		
							NAME ARRINGTON	JERMAINE W	<u>NUM</u> 10209	<u>SALARY</u> \$8.5000	<u>ACTION</u> APPOINTED	<u>PROV</u> YES	<u>EFF DATE</u> 08/27/08
							BRETON	HECTOR	10209	\$9.0000	APPOINTED	YES	08/27/08
			NT OF JUVENILE J				CAMPOS	NANCY B		\$8.5000	APPOINTED	YES	08/27/08
		FOR PE	RIOD ENDING 09/1	9/08			CRUZ	JOHNATHA	10209	\$8.5000	APPOINTED	YES	08/27/08
		TITLE					ESTROFF	BASHA S		\$12.0000	RESIGNED	YES	09/02/08
IAME		NUM	SALARY	ACTION	PROV	EFF DATE	ETIENNE	WOODLEY	10209	\$8.0000	APPOINTED	YES	09/03/08
CARMONA	JESUS R		\$31030.0000	DISMISSED	YES	07/23/08	HARVEY	ERIKA D		\$10.0000	APPOINTED	YES	09/04/08
OSTER	SHAUNAY L		\$37189.0000	APPOINTED	YES	08/24/08	HILL HUANG	ANTHONY B LIYU	10209 10209	\$8.5000 \$8.5000	APPOINTED APPOINTED	YES YES	08/27/08 08/27/08
KENNEDY		52295	\$32338.0000	RESIGNED	YES	09/08/08	KHAN		10209	\$8.5000	APPOINTED	YES	08/27/08
LEWIS	DUANE H STACY R	90210 52295	\$32265.0000	DISMISSED	YES	08/28/08	LAVERPOOL	ANGELICA N		\$9.0000	APPOINTED	YES	08/27/08
OFTIN COMPKINS	LAKERA	12627	\$32338.0000 \$64000.0000	RESIGNED RESIGNED	YES YES	05/12/08 08/29/08	LISKOV	ALAN H		\$12.0000	APPOINTED	YES	08/23/08
TOMPKINS	LAKERA	60910	\$40725.0000	RESIGNED	NO	08/29/08	LIU	XIANGLIN	10209	\$8.5000	APPOINTED	YES	08/27/08
VEATHERS	RICHARD	52450	\$33309.0000	RESIGNED	NO	09/06/08	LOWE	GASHA N		\$8.5000	APPOINTED	YES	08/27/08
			•				MARBELL	ERNEST	10209	\$12.8600	APPOINTED	YES	08/24/08
			AYROLL ADMINISTR				MCCLELLAN	LUCY S GENERA C		\$12.0000	APPOINTED	YES	09/02/08
		FOR PE	RIOD ENDING 09/1	9/08			NELSON NGUYEN	GENERA C DIEP	10209 10209	\$8.5000 \$17.5000	APPOINTED RESIGNED	YES YES	08/27/08 09/07/08
							ORTIZ	JISSELL T		\$9.0000	APPOINTED	YES	08/24/08
		TITLE					PEREZ GORDEN	EDITH N		\$8.5000	APPOINTED	YES	08/27/08
IAME		NUM	SALARY	ACTION	PROV	EFF DATE	RAMOS	JENNY C		\$8.5000	APPOINTED	YES	09/02/08
STIENNE	WOODLEY	10209	\$9.0000	RESIGNED	YES	09/03/08	TEITEL	RACHAEL L		\$12.8600	RESIGNED	YES	09/02/08
GONZALES GORELIK		10001 12627	\$96571.0000	INCREASE PROMOTED	YES NO	09/07/08	VOID	SKAKEENA D		\$8.5000	APPOINTED	YES	08/27/08
	ROZALIYA NATASHA T		\$65083.0000		NO YES	09/07/08							
LAMONTAGNE			\$16.8800	RESIGNED		08/29/08				OF LABOR RELATION			
AWSON	KENIESHA S		\$47563.0000	APPOINTED	YES	09/07/08			FOR PER	RIOD ENDING 09/1	9/08		
AVOVA	OKSANA	12627	\$65083.0000	PROMOTED	NO	09/07/08							
ARIA-THOMAS	ORQUIDEA	10209	\$10.2600	RESIGNED	YES	08/04/08	NAME		TITLE NUM	CATADY	ACTION	PROV	EFF DATE
SULLIVAN	MALIK K	10209	\$9.0000	RESIGNED	YES	08/27/08	MARTINEZ JR	SANTIAGO	06408	<u>SALARY</u> \$46134.0000	RESIGNED	YES	09/10/08
							SHAO	KIM HO	12627	\$63301.0000	PROMOTED	NO	08/06/08
			NDENT BUDGET OFF							<i>40000</i>			,
		FOR PE	RIOD ENDING 09/1	9/08				1		COUTH & COMM DEV RIOD ENDING 09/1			
		TITLE							FOR PER	CIOD ENDING 09/1	9/08		
NAME		NUM	SALARY	ACTION	PROV	EFF DATE			TITLE				
CHAMPENY	ANA B	10026	\$70000.0000	INCREASE	YES	08/17/08	NAME		NUM	SALARY	ACTION	PROV	EFF DATE
JACOBS	MICHAEL P	10026	\$96571.0000	INCREASE	YES	08/17/08	CALVIN	SUSAN	40561	\$32370.0000	APPOINTED	YES	09/07/08
LOPATTO	PAUL J	10026	\$93307.0000	INCREASE	YES	08/17/08	CODNER	ANTONETT	40561	\$32370.0000	APPOINTED	YES	09/07/08
IASON	JOSHUA W	10026	\$70000.0000	INCREASE	YES	08/17/08	DANNENFELSER	NATIKA W		\$46923.0000	RESIGNED	YES	09/12/08
							GIAMPETRUZZI	NICHOLAS G		\$60000.0000	RESIGNED	YES	07/22/08
			SERVICE COMMISS				GILMORE	ANTHONY J		\$32370.0000	INCREASE	YES	09/07/08
		FOR PE	RIOD ENDING 09/1	9/08			GRANT	COLETTE M		\$53961.0000	APPOINTED	NO	03/18/07
		TITLE					MONTERO	CARMEN J		\$53962.0000	INCREASE	YES	07/13/08
IAME		NUM	SALARY	ACTION	PROV	EFF DATE	MONTERO	CARMEN J		\$37225.0000	APPOINTED	NO	07/13/08
11010		nom	DIMINI	nerron	1101		SALVAYON	JOSEPH	10095	\$85000.0000	APPOINTED	YES	09/02/08
RICHARDS-NYARKO	JOAN E	10124	\$53000.0000	APPOINTED	YES	09/01/08	VENSON	KIANDRA	40561	\$32370.0000	APPOINTED	YES	09/07/08
ICHARDS-NYARKO			\$43055.0000	APPOINTED	YES	09/01/08				COLLECTIVE BAR	TNTN		
		LANDMAR	KS PRESERVATION	COMM				·		RIOD ENDING 09/1			
			RIOD ENDING 09/1						TITLE				
		TITLE					NAME		NUM	SALARY	ACTION	PROV	EFF DATE
IAME		NUM	SALARY	ACTION	PROV	EFF DATE	PERNA	MICHAEL	13327	\$80069.0000	RESIGNED	YES	04/29/08
	AMANDA S	10234	\$9.5000	DECTONED	VEC	09/02/08			BRONX	COMMUNITY BOARD	#6		
MARQUIT RODRIGUEZ	AMANDA S BOLIVAR A		\$9.5000	RESIGNED RESIGNED	YES YES	09/02/08				RIOD ENDING 09/1			
RULE	CHRISTIN E		\$27.4600	RESIGNED	YES	09/02/08					•		
		,,	42702000	1120201120		00,02,00			TITLE				
		TAXI &	LIMOUSINE COMMIS	SION			NAME		NUM	SALARY	ACTION	PROV	EFF DATE
			RIOD ENDING 09/1				GALARZA	IVINE	56086	\$100056.0000	INCREASE	YES	07/01/08
		TITLE								COMMUNITY BOARD			
IAME		NUM	SALARY	ACTION	PROV	EFF DATE			FOR PER	RIOD ENDING 09/1	9/08		
	DEDNADET												
DAIGNEAULT DAIGNEAULT	BERNADET BERNADET	10124 35116	\$42510.0000 \$36334.0000	RETIRED RETIRED	YES NO	09/04/08 09/04/08			TITLE				
RUNFELD							NAME		NUM	SALARY	ACTION	PROV	EFF DATE
	JEFFREY S		\$119833.0000	APPOINTED	YES	09/07/08	TIRADO	FERNANDO P	56086	\$84000.0000	INCREASE	YES	07/01/08
OHNSON	KENDRIA A		\$46322.0000	APPOINTED	YES	09/07/08							
AVANAGH	THOMAS J		\$50211.0000	RETIRED	NO	09/12/08				COMMUNITY BOARD			
EPI	MARKO	10234	\$11.4300	RESIGNED	YES	08/23/08			FOR PER	RIOD ENDING 09/1	9/08		
MISLA	MANUEL	35116	\$36247.0000	RESIGNED	YES	08/01/07			MTMT P				
STREETER	PHYLLIS	10251	\$42419.0000	RETIRED	NO	09/11/08	NAME		TITLE	GAT.APV	ACTION	DROW	שהעט ממא
WHALEN	WING MAN	10124	\$53000.0000	APPOINTED	YES	09/07/08	BARAYEVA	IRINA	<u>NUM</u> 56056	<u>SALARY</u> \$29454.0000	ACTION INCREASE	<u>PROV</u> YES	<u>EFF DATE</u> 07/01/08
ZONO	ABIBATA	10250	\$12.5800	APPOINTED	YES	09/08/08	JANAI BVA	INIMA	20020	923434.0000	INCIGADE	140	07701700

3314

WILLIAM

CHARMAIN YUDERKA

JACQUELI M DERRICK C

ROBERT KATHRYNN L

GHADA

HARON

ALICIA

FELIX LUIS

JULIO

ZAIDA

SHARRON STUART

THERESA

LAURA JEANINE NADINE

CONSTANC

JUAN JOHANNA

NADINE

CARLOS KERISHA

MALICK

JACQUELI SA-RAWLA SA-RAWLA

JONATHAN CAROLE

ZIZI

CHRISTIA J KATHY E

FRANK PANAYIOT C

JOSEPH

SETH

MARISEL

<u>NAME</u> ADDIS AHMED

AL-EON

ALTAGRACIA ANDIMA

ARAMBOLES BENNETT

BRALOVE

CASTILLO

CATANO CORTORREAL

DEJESUS DI TOMMASO

GONZALES GREAVES GREENZANG

HAMMONDS

JACKSON

JOHNSON

MARTINELLI MELETIES

LAVI

MODEST

POSNER

RIVERA RUSSELL

SAMATEH

SINARE

SMITH STOUTE

STOUTE

WEBER

ZAVIN

SANTIAGO SAVAGE

PAGAN PINZLER

KAPLAN KELLEY-WILLIAMS

FLORES

THE CITY RECORD

EFF DATE 08/17/08 09/03/08

08/17/08 09/07/08 08/19/08

08/31/08 08/31/08 08/21/08

09/07/08 08/27/08 08/31/08

08/17/08 08/31/08

08/31/08

09/07/08 08/27/08 09/02/08

09/07/08 09/07/08

08/17/08

08/17/08 08/31/08 08/17/08

08/17/08 08/16/08 08/27/08

09/02/08 08/17/08 08/31/08

08/27/08 09/02/08 08/27/08

09/02/08 08/17/08 08/31/08

08/31/08 08/31/08 08/17/08 08/24/08 08/27/08 08/26/08

PETERSON

ROZENBOYM

SCHUSTAL

RUBINSCHNEIDER

THOMPSON ELLIS TORNABENE

PIERRE RABINOWITZ

ROHR

SMITH

TROY VIVOLO

WITHERS

<u>NAME</u> ADAMS ADAMS

ALKHANDAK ALKHANDAK

ALVAREZ ANDERSON ANDRIA

ANGELORO ANTOINE

ARDEBILI

BARKIN BEKRALAS BELCASTRO

BABSKY BADALAMENTI BALDIA

BELLUSCIO BHERWANI BILSKY-BIENIEK

BLUMENTHAL BOAKYE BREDIN, JR

BREIT BULLARD

WOODROFFE

						3315
ISAAC	D	04096	\$53300.0000	APPOINTED	YES	09/04/08
DIMITRI		10102	\$9.3500	APPOINTED	YES	08/24/08
STANLEY		04024	\$52301.0000	APPOINTED	YES	09/02/08
JACLYN	А	10101	\$7.1500	APPOINTED	YES	09/07/08
ANNA		04096	\$45765.0000	APPOINTED	YES	08/31/08
AMY	Е	10102	\$18.0000	APPOINTED	YES	09/04/08
BEVERLY		10102	\$9.3500	APPOINTED	YES	08/24/08
CHERYL	J	04008	\$56024.0000	APPOINTED	YES	08/31/08
INGRID		04096	\$45765.0000	APPOINTED	YES	09/02/08
ANN	М	10102	\$18.0000	APPOINTED	YES	08/24/08
DAVID	М	04090	\$53583.0000	APPOINTED	YES	09/02/08
JOHN		04096	\$48184.0000	APPOINTED	YES	09/05/08
DONOVAN	м	04601	\$23.1700	APPOINTED	YES	06/14/08
STELLA	F	04075	\$56713.0000	APPOINTED	YES	09/02/08
	C	OMMUNIT	Y COLLEGE (MANHAT	TAN)		
	Ŭ		RIOD ENDING 09/19			
			· · · · · ·			
		TITLE				
		NUM	SALARY	ACTION	PROV	EFF DATE
MARINA		04293	\$80.7567	DECREASE	YES	08/17/08
YELIZAVE		04294	\$39.3200	APPOINTED	YES	08/17/08
MOSTAQUE		04294	\$149.8683	INCREASE	YES	08/17/08
OMAR	D	04875	\$39591.0000	INCREASE	NO	07/22/08
OMAR	D	04875	\$39591.0000	APPOINTED	NO	07/22/08
MARIA	т	04294	\$68.4600	APPOINTED	YES	08/17/08
EMILY	в	04605	\$44.4700	DECREASE	YES	08/17/08
MATTHEW	L	04293	\$110.9167	APPOINTED	YES	08/17/08
ALBERT		04294	\$30.5100	APPOINTED	YES	08/17/08
ANNE	М	10102	\$9.8500	APPOINTED	YES	08/19/08
MAHMOUD	ĸ	04606	\$53.0600	INCREASE	YES	08/17/08
ANDREA	S	04294	\$88.0200	APPOINTED	YES	09/17/08
ANTHONY	N	04294	\$138.3400	INCREASE	YES	08/17/08
CATALINA		04294	\$71.9553	DECREASE	YES	08/17/08
DORIS		04294	\$20.5380	APPOINTED	YES	08/17/08
RACHID		04294	\$132.2100	INCREASE	YES	08/17/08
PHILIP	A	04605	\$45.8750	INCREASE	YES	08/17/08
STEVEN	J	04688	\$43.0600	APPOINTED	YES	07/08/08
BHISHAM	ĸ	04294	\$68.4600	DECREASE	YES	08/17/08
CAROL	A	04294	\$92.2267	INCREASE	YES	08/17/08
ROBERT	г	04294	\$169.3067	INCREASE	YES	08/17/08
ANDY	_	04294	\$97.8000	APPOINTED	YES	08/17/08
JOHN	F	04294	\$97.8000	INCREASE	YES	08/17/08
ANN		04294	\$67.1560	APPOINTED	YES	08/17/08
HOWARD	_	04294	\$30.5100	DECREASE	YES	08/17/08
ROBERT	P	04294	\$68.4600	APPOINTED	YES	08/17/08
MARY	C	04293	\$87.2900	APPOINTED	YES	08/17/08
AUDREY	P	04008	\$71732.0000	RETIRED	YES	08/31/08

COMMUNITY COLLEGE (QUEENSBORO) FOR PERIOD ENDING 09/19/08

COMMUNITY COLLEGE (BRONX)

TITLE

<u>NUM</u> 04294

10102

04292 10102

04685

10102 04008

04608

10102

10102

10102

04294
04008

10102

10102

04293 04601

10102

10102

04293

04294 04008

04294

04294 04108

04601

04802 04294

04320

04292 10102

04601

10102 04294

10102

10102 04294

04688

04688

10102

в

s

C

А

A M

L

A J

FOR PERIOD ENDING 09/19/08

<u>SALARY</u> \$45.6400 \$10.0000

\$22.3253 \$10.0000

\$55.0600

\$35.2100 \$10.0000 \$10.0000

\$10.4000 \$10.0000 \$66.5500 \$25.0600

\$12.5000 \$10.0000

\$62.1133

\$23.1700

\$71.7600 \$9.8500 \$23.1700

\$10.0000 \$9.1280 \$12.5000

\$12.5000 \$18.2560 \$35.2100

\$35.2100 \$15.0000

\$62.1133 \$63.8960 \$52144.0000 \$39.5049 \$37.9680 \$71716.0000

\$30503.0000 \$36.5120 \$125000.0000

\$9.8600 \$47995.0000

\$9.8500 \$36.5120 \$61563.0000

ACTION APPOINTED APPOINTED

DECREASE

DECREASE APPOINTED APPOINTED APPOINTED APPOINTED

APPOINTED

APPOINTED APPOINTED APPOINTED

APPOINTED INCREASE

APPOINTED

APPOINTED APPOINTED APPOINTED APPOINTED APPOINTED APPOINTED

APPOINTED

APPOINTED INCREASE APPOINTED

APPOINTED TRANSFER

APPOINTED

RESIGNED APPOINTED INCREASE

APPOINTED APPOINTED

APPOINTED APPOINTED APPOINTED APPOINTED APPOINTED APPOINTED APPOINTED

APPOINTED

APPOINTED APPOINTED

<u>PROV</u> YES

YES

YES

YES

YES YES

YES

YES YES YES

YES YES

YES

YES

YES

YES YES

YES

YES

YES

YES YES

YES

NO YES

YES

YES YES

YES

YES

YES

YES

YES

YES

YES

		CIMOLL	20102			120	00,20,00	BUNKIN	ROBERT P	04294 04293	\$68.4600	APPOINTED	YES	08/17/08 08/17/08
				COLLEGE (QUEENSE IOD ENDING 09/19/				BUSBEE BYNOE	MARY C AUDREY P	04008	\$87.2900 \$71732.0000	APPOINTED RETIRED	YES	08/31/08
			TITLE					BYNOE CALLIRGOS	AUDREY P MIGUEL	04607 04688	\$34.1700 \$35.2100	RETIRED APPOINTED	YES YES	08/31/08 08/25/08
	NAME		NUM	SALARY	ACTION	PROV	EFF DATE	CARROLL	WILLIAM	04294	\$68.4600	APPOINTED	YES	08/17/08
	ATKINSON BAE	WILLIAM A BYUNG	04294 10102	\$65.2000 \$10.6800	APPOINTED APPOINTED	YES YES	08/31/08 08/28/08	CASALLAS CHAN	ANGELA C JOSEPH	10102 04293	\$9.8500 \$107.9850	APPOINTED INCREASE	YES YES	08/27/08 08/17/08
1	BAIG	SAMI	04601	\$23.1700	APPOINTED	YES	08/27/08	CHARNICK	SUZANNE G	04293	\$110.9167	INCREASE	YES	08/17/08
	BALLERINI BASUIONI	JEFFREY A AHMED E		\$11.7100 \$103.0160	APPOINTED APPOINTED	YES YES	08/29/08 08/31/08	CHEN CHEN	LAN LING	10102 04607	\$10.1700 \$33.2750	APPOINTED INCREASE	YES YES	08/27/08 08/17/08
1	BEHARRY	SAVITRI	04802	\$30503.0000	RESIGNED	NO	09/06/08	CLARK	NICOLE	04008	\$61563.0000	APPOINTED	YES	08/31/08
	BELOFF BILAL	JARED W JAMAL A		\$84.7600 \$10.5700	APPOINTED APPOINTED	YES YES	08/31/08 09/02/08	COLMANT-DONABED COOPERMAN	TANIA RONALD A	04687 04293	\$39.9300 \$83.9853	APPOINTED DECREASE	YES YES	08/27/08 08/17/08
1	BLACK	MARIANNA	04294	\$58.6800	APPOINTED	YES	08/27/08	COOPERMAN	RONALD A	04688	\$39.9300	APPOINTED	YES	08/25/08
	BOGGS BOLSAKOV	STEPANIE J ISABEL	04294 10102	\$58.6800 \$10.0000	APPOINTED APPOINTED	YES YES	08/27/08 09/08/08	COUSINS CREACO	OLIVIA H ANTHONY J		\$43.0450 \$55.4583	INCREASE INCREASE	YES YES	08/17/08 08/17/08
1	BOYD	JULIE	04294	\$58.6800	APPOINTED	YES	08/27/08	CYRIL	CHRISOPH R	10102	\$10.0000	APPOINTED	YES	08/25/08
	CHEN CIPRIANI	CHIAN LI LATCHMI	04294 10102	\$58.6800 \$10.6800	APPOINTED APPOINTED	YES YES	08/27/08 08/25/08	DALTON DAWES	TIMOTHY K DALE	04294 04294	\$29.3400 \$78.2400	APPOINTED APPOINTED	YES YES	08/17/08 08/17/08
	COOK	BONNIE	04294	\$58.6800	APPOINTED	YES	08/27/08	DELGADO	MIRIAM	04075	\$58787.0000	TERMINATED	YES	08/31/08
	DEANGELO DEETZ	MARIANNE AARON M	10102 1 04058	\$10.0000 \$44264.0000	APPOINTED APPOINTED	YES YES	08/27/08 08/31/08	DENEGRE DERIMA	PETER JOSEPH R	04090 04294	\$53583.0000 \$46.1133	TERMINATED DECREASE	YES YES	08/31/08 08/17/08
	DENOBREGA	AMANDA A		\$10.6800	APPOINTED	YES	08/29/08	DEWPRASHAD	BRAHMADE	04606	\$47.8400	INCREASE	YES	08/17/08
	DEONANDAN	CHRISTIN PATRICIA B	04689 04294	\$41.5000	APPOINTED APPOINTED	YES YES	07/01/08	DIAMOND	CAROL	04294 04108	\$19.5600 \$102235.0000	DECREASE RETIRED	YES YES	08/17/08
	DROZDA DUKES	JOAN I		\$58.6800 \$36.6100	APPOINTED	YES	08/27/08 09/19/07	DOVIAK DOVIAK	RONALD RONALD	04108	\$102235.0000 \$55.0600	RETIRED	YES	08/31/08 08/31/08
	EDWARDS	NEIL	04294	\$58.6800	APPOINTED	YES	08/27/08	DUBEI	DANIEL	04090	\$48604.0000	TERMINATED	YES	08/31/08
	FAULKNER FEINMAN	WILLIAM V LINDSAY J		\$32.5360 \$10.5700	APPOINTED APPOINTED	YES YES	08/31/08 09/03/08	ELLIS ETHAN	HOWARD DANNA	04294 04294	\$39.1200 \$33.2750	INCREASE INCREASE	YES YES	08/17/08 08/17/08
1	FLOYD	JO-ANN	04294	\$58.6800	APPOINTED	YES	08/27/08	EVANS	JOEL	04688	\$35.2100	APPOINTED	YES	08/25/08
	GARRICK GMUCA	FANA ANGELA	10102 10102	\$10.5700 \$10.5700	APPOINTED APPOINTED	YES YES	08/25/08 09/06/08	FAMILTON FOSTER	JOHANNES JEAN A	04294 04294	\$132.2100 \$29.3400	INCREASE DECREASE	YES YES	08/17/08 08/17/08
	GOLDBERG	JOAN C	04294	\$84.7600	APPOINTED	YES	08/31/08	GARCES KILEY	ANA M	04294	\$88.0200	INCREASE	YES	08/17/08
	GUTMANN HELWIG	DAVID ALISON R	04294 04294	\$40.9160 \$58.6800	APPOINTED APPOINTED	YES YES	08/31/08 08/27/08	GEBREMARIAM GHARTEY	WOLDEYES CHRISTIA A	04294 04294	\$39.1200 \$149.8683	DECREASE INCREASE	YES YES	08/17/08 08/17/08
	HERRERA	JOHNNY I		\$28.6880	APPOINTED	YES	08/31/08	GOMEZ, JR.	ENRIQUE	10102	\$9.8500	APPOINTED	YES	08/25/08
	HO	TITCHA K		\$58.6800	APPOINTED	YES	08/27/08	GRANT	WILBERT F		\$138.3400	INCREASE	YES	08/17/08
	KALAFATIS KARAYIANNIS	PETER GEORGE	04294 04601	\$58.6800 \$23.1700	APPOINTED APPOINTED	YES YES	08/27/08 08/27/08	GREEN GREENWOOD	ADEROZAI R DEBRA	04090	\$37051.0000 \$93.9300	TERMINATED APPOINTED	YES YES	08/31/08 08/25/08
	KASHDAN	RICHARD	04294	\$37.8160	APPOINTED	YES	08/31/08	GREGORY	LAWRENCE	04294	\$97.8000	INCREASE	YES	08/17/08
	KAUKIAINEN-RUSS KIM	MARIANNE M JEE SOO	04294 10102	\$28.6880 \$10.6800	APPOINTED APPOINTED	YES YES	08/31/08 08/29/08	GRIES GUZMAN	PHILIP R ANAHU	04294 04294	\$78.2400 \$132.2100	INCREASE INCREASE	YES YES	08/17/08 08/17/08
1	KOLDRAS	PETER	04294	\$84.7600	APPOINTED	YES	08/31/08	HANSEN	HARDAYE	04090	\$40851.0000	TERMINATED	YES	08/31/08
	KWON LASSEGUE	JOO HYUN ANN-KATH	04294 10102	\$58.6800 \$10.0000	APPOINTED APPOINTED	YES YES	08/27/08 09/08/08	HARRIS HAVILAND	JENNIFER M SARAH	10102 04293	\$9.8500 \$66.5500	APPOINTED APPOINTED	YES YES	08/25/08 08/31/08
	LEE	SIMON M	04294	\$58.6800	APPOINTED	YES	08/27/08	HAWK	MARY N	04294	\$125.1840	APPOINTED	YES	08/31/08
		LAN SHIA SHARON L	04294	\$58.6800 \$58.6800	APPOINTED	YES YES	08/27/08 08/27/08	HENAO HENAO	EDA B EDA B		\$39.7950 \$47.7500	DECREASE	YES	08/17/08
	LINTZ MAMMANO	JOSEPH D		\$36.5120	APPOINTED APPOINTED	YES	08/21/08	HENDRICKSON	ROBIN C		\$19.5600	APPOINTED DECREASE	YES YES	08/25/08 08/17/08
	MARONEY	AUDREY J		\$54794.0000	APPOINTED	YES	08/31/08	HOLDER	ALLYSON T		\$9.9600	APPOINTED	YES	08/27/08
	MATLHAKO MAURER	MAMAMELE D SUSAN A		\$58.6800 \$58.6800	APPOINTED APPOINTED	YES YES	08/27/08 08/27/08	HOLLAND HUANG	ROCHELLE LAURA	04008 04294	\$67092.0000 \$97.8000	TERMINATED APPOINTED	YES YES	08/31/08 08/17/08
1	MCDONALD	MARGARET A	04294	\$58.6800	APPOINTED	YES	08/27/08	HUTCHISON	WILL C	04294	\$105.8167	DECREASE	YES	09/14/08
	MULQUEEN NEWCOMB	KERRI A SHERRI L		\$58.6800 \$130000.0000	APPOINTED APPOINTED	YES YES	08/27/08 09/08/08	HUTCHISON JACKSON	WILL C EDWARD	04090 04293	\$40851.0000 \$77.6417	TERMINATED APPOINTED	YES YES	08/31/08 08/17/08
	NUGENT	SYLVESTE A	04294	\$58.6800	APPOINTED	YES	08/27/08	JEROME	CARLOS	04293	\$44.3667	APPOINTED	YES	08/17/08
	O'CONNELL O'LEARY	SEAN F PATRICIA C		\$58.6800 \$58.6800	APPOINTED APPOINTED	YES YES	08/27/08 08/27/08	JOHNSON JOHNSON	JOHN SHAVONNE R	04688 04294	\$35.2100 \$29.3400	APPOINTED APPOINTED	YES YES	08/25/08 08/17/08
	OPURUM	CLIFFORD N		\$58.6800	APPOINTED	YES	08/27/08	JOHNSON	YOLANDA M		\$9.8500	APPOINTED	YES	08/27/08
	PALMIERI	PATRICIA A		\$58.6800	APPOINTED	YES	08/27/08	JONES		10102	\$10.1700	APPOINTED	YES	08/27/08
	PARRIS PATELSON	DORA O MICHAEL A		\$58.6800 \$11.1600	APPOINTED APPOINTED	YES YES	08/27/08 09/15/08	JUMARALLI KAMIS	ZULAIKA JACK A	04294 04294	\$68.4600 \$39.1200	APPOINTED APPOINTED	YES YES	08/17/08 08/17/08
2	PEPICELLI	JUSTINE M	04294	\$58.6800	APPOINTED	YES	08/27/08	KENNEDY	ANN MARI	04294	\$143.6933	INCREASE	YES	08/17/08
	PRESANT REDDING	JENNIFER H GARY R		\$58.6800 \$58.6800	APPOINTED APPOINTED	YES YES	08/27/08 08/27/08	KHIRODHAR KOHN	MAHARISH SAMUEL	04058 04293	\$43189.0000 \$33.2750	RESIGNED DECREASE	YES YES	09/14/08 08/17/08
1	RHO	YISUN	04294	\$63.4900	APPOINTED	YES	08/27/08	KYLE	JENNIFER A	04008	\$67092.0000	RESIGNED	YES	08/31/08
	ROSALES ROSALES	ROSA P ROSA P		\$23.1700 \$11.7100	APPOINTED APPOINTED	YES YES	08/27/08 09/02/08	LAMARRE LANDESMAN	RIRATOU PETER	04294 04293	\$97.8000 \$77.6417	INCREASE APPOINTED	YES YES	08/17/08 08/17/08
	SALDARRIAGA	YADY A		\$23.1700	APPOINTED	YES	08/27/08	LANG	JONATHAN	04295	\$77.6300	INCREASE	YES	08/17/08
	SCHEINER	LAUREN R		\$10.5700	APPOINTED	YES	08/20/08	LANGENSTEIN	MICHAEL W		\$61563.0000	TERMINATED	YES	08/31/08
	SHEKOYAN SINGH	VAZGEN BHUMAWAT	04294 10102	\$58.6800 \$10.6800	APPOINTED APPOINTED	YES YES	08/27/08 08/28/08	LAWLER LAZARUS	KERIANN E DAVID S		\$22.5500 \$97.8000	APPOINTED APPOINTED	YES YES	08/27/08 08/17/08
;	SIU	SAU CHU	04802	\$26993.0000	INCREASE	NO	09/06/08	LEVY	KARL E	04294	\$68.4600	APPOINTED	YES	08/17/08
	TAHIR THOMPSON	JASIA TARA A	04294 04294	\$46.9440 \$58.6800	APPOINTED APPOINTED	YES YES	08/31/08 08/27/08	LI LIN	LAWRENCE ZHAO	04294 04294	\$149.8683 \$97.8000	INCREASE DECREASE	YES YES	08/17/08 09/14/08
	ISCHAMPEL	NICOLE E	04294	\$58.6800	APPOINTED	YES	08/27/08	LJUJIC	ZELJKA	04294	\$97.8000	INCREASE	YES	08/17/08
	UDDIN VON UHL	JASIM M ELISABET S		\$46.9440 \$58.6800	APPOINTED APPOINTED	YES YES	08/31/08 08/27/08	LONDON LONDON	MONICA MONICA	04294 04294	\$88.0200 \$88.0200	DECREASE APPOINTED	YES YES	09/14/08 08/27/08
	VOYIATZGLOU	JOHN	04601	\$23.1700	APPOINTED	YES	08/27/08	MACARTNEY	KATHLEEN W	04294	\$19.5600	APPOINTED	YES	08/17/08
		PHYLLIS LYNN S	04294 04294	\$84.7600 \$36.5120	APPOINTED APPOINTED	YES YES	08/31/08 08/31/08	MAHARJAN MAHARJAN	SANTOSH SHIVA	10102 10102	\$9.9600 \$9.8500	APPOINTED APPOINTED	YES YES	09/02/08 08/27/08
1	WILLIAMS	DARRYL A	04601	\$23.1700	APPOINTED	YES	08/27/08	MAKDISI	MICHAEL	04293	\$162.1100	INCREASE	YES	08/17/08
	WONG KU	THOMAS TIANCHUN	04294 04294	\$58.6800 \$27.3840	APPOINTED APPOINTED	YES YES	08/27/08 08/31/08	MANDZIUK MARTINEZ	MALGORZA HECTOR Y	04293 10102	\$55.4583 \$10.9200	APPOINTED APPOINTED	YES YES	08/17/08 08/27/08
	ΧŪ	TIANCHUN	04058	\$42111.0000	APPOINTED	YES	08/31/08	MAYER	LEONARD	04293	\$44.3667	APPOINTED	YES	08/17/08
			COMMINIT	COLLEGE (VINCER				MCCAMMON	ANNE O		\$64933.0000	RETIRED	YES	08/31/08 08/17/08
				COLLEGE (KINGSBC LOD ENDING 09/19/				MCGUIRE MENDEZ	DORI A ABIGAIL	04294 04294	\$78.2400 \$88.0200	APPOINTED APPOINTED	YES YES	08/17/08
								MILAN	MARIA I		\$35.2100	APPOINTED	YES	08/25/08
1	NAME		TITLE NUM	SALARY	ACTION	PROV	EFF DATE	MILLER MILLER	HARRY S MICAH I		\$46.1133 \$17128.0000	DECREASE TERMINATED	YES YES	08/17/08 08/31/08
1	ARNOW	JACK	04008	\$71732.0000	RETIRED	YES	09/01/08	MORALES	MARLON	04294	\$29.3400	APPOINTED	YES	08/17/08
	BERCOVITCH BONN	BARBARA ANAMARIE	10102 04626	\$12.9700 \$36.0000	RESIGNED APPOINTED	YES YES	09/06/08 09/14/08	MORAN MORRIS	PAUL ROBERT H	04294 04688	\$39.1200 \$35.2100	INCREASE APPOINTED	YES YES	08/17/08 07/08/08
1	BUENO	PATRICIO E	04096	\$48184.0000	APPOINTED	YES	09/07/08	MUHAMMAD	ATIF	04294	\$68.4600	APPOINTED	YES	08/17/08
	CORVINO	FRANK A		\$48184.0000	APPOINTED	YES	09/05/08	MULCAHY	DONAL E		\$53583.0000	RESIGNED	YES	08/31/08
1	DUNPHY FRUSCIONE	KATHERIN E RICHARD P	04008	\$9.3500 \$67092.0000	APPOINTED APPOINTED	YES YES	08/27/08 08/31/08	MUN NAGARSHETH-BALA		04601 04294	\$23.1700 \$88.0200	APPOINTED APPOINTED	YES YES	08/27/08 08/17/08
	GOMARIZ	CARLOS A	04096	\$48184.0000	APPOINTED	YES	09/07/08	NAGRA	KANU A	04008	\$56024.0000	APPOINTED	YES	08/31/08
	GREFF JR HASSAN	STANLEY J SHARIF M	10102	\$57500.0000 \$10.6800	APPOINTED APPOINTED	YES YES	08/31/08 08/28/08	NEHME NERIO	SAMIR RONALD	04294 04293	\$29.3400 \$33.2750	APPOINTED APPOINTED	YES YES	08/17/08 08/17/08
1	HORTON	WINIFRED A	10102	\$9.3500	APPOINTED	YES	09/02/08	NICOLAS	PAUL H	04294	\$101.7000	INCREASE	YES	08/17/08
	JIM JIM	WINNIE WINNIE	10102 04802	\$10.7700 \$26501.0000	RESIGNED RESIGNED	YES NO	02/11/07 02/11/07	NIKONOV NORASTEH	ANDREI V PAYMAN	04293 04294	\$99.8250 \$97.8000	INCREASE APPOINTED	YES YES	08/17/08 08/17/08
1	KATZ	BRIAN P	04096	\$45765.0000	APPOINTED	YES	09/02/08	NWANDU	ANTOINET C	04294	\$78.2400	APPOINTED	YES	08/17/08
	KELLER KOCHETKOVA	JEROME KATERYNA	12202 10102	\$51730.0000 \$10.6800	DECEASED APPOINTED	NO YES	09/03/08 08/28/08	OKOBI OUTLAND	PATRICK I WYNNA	04293 10102	\$110.9167 \$9.8500	APPOINTED APPOINTED	YES YES	08/17/08 08/27/08
1	KOKOTAS	IRENE	04096	\$48184.0000	APPOINTED	YES	09/05/08	PANNIZZO	FRANK	04293	\$77.6417	APPOINTED	YES	08/17/08
1	KREUTER	CONRAD M	04096	\$49890.0000	APPOINTED	YES	09/07/08	PASSANTINO	NANCY J	04294	\$149.8683	INCREASE	YES	08/17/08
	LEWIS MAIDA	KAREN J MICHAEL J		\$9.3500 \$7.1500	APPOINTED APPOINTED	YES YES	09/05/08 09/07/08	PAVLYUK PEREZ	IRYNA JUAN C	04294 10102	\$29.3400 \$10.9600	DECREASE APPOINTED	YES YES	08/17/08 08/17/08
1	MARTINEZ	ARELIS	10102	\$9.3500	APPOINTED	YES	09/05/08	PEREZ	MELODY E	10102	\$9.8500	APPOINTED	YES	08/25/08
	NASTI PADUANO	MARGOT M JOAN B		\$45765.0000 \$51596.0000	APPOINTED APPOINTED	YES YES	09/05/08 09/04/08	PERRY PEZON	GREGORY ANTOINE	04294 04293	\$111.8700 \$34.6100	INCREASE INCREASE	YES YES	08/17/08 08/17/08
											,			

POLOKOVA	EVITA	04294	\$68.4600	APPOINTED	YES	08/17/08	I SPATAFORA	NICHOLAS T	04294	\$61.0200	APPOINTED	YES	09/08/08
PONDER, JR RECONDO	ALVIN F JUAN	04294 04083	\$95.2350 \$17128.0000	INCREASE TERMINATED	YES YES	08/17/08 08/31/08	SPENCER THOMSEN	ROCHELLE N MELINDA R	04090 04625	\$50266.0000 \$33.8100	APPOINTED APPOINTED	YES YES	08/31/08 09/03/08
RECORD REED	AIMEE J ROSEMARI	04294 04294	\$74.0717 \$149.8600	INCREASE APPOINTED	YES YES	08/17/08 08/17/08	TITUS TREECE	MAXINE CORBETT S	04090 04294	\$48184.0000 \$58.6800	APPOINTED APPOINTED	YES YES	08/31/08 09/08/08
REYNAROWYCH RHOEHEIT RINGEL	ZENON NFN HERBERT	04293 04008 04108	\$155.9783 \$41904.0000 \$102235.0000	INCREASE TERMINATED RETIRED	YES YES YES	08/17/08 08/31/08 08/31/08	WON YEE	DONG WOO APRIL L	04008 04075	\$56024.0000 \$77249.0000	APPOINTED RESIGNED	YES YES	08/31/08 09/01/08
ROLDAN ROMAN	ASTRID	04294 04294	\$39.1200 \$149.8683	APPOINTED	YES	08/17/08 08/17/08				COLLEGE HIGH SCH IOD ENDING 09/19			
ROMERO ROSEN	IRMA PETER	04294 04294	\$88.0200 \$149.8683	APPOINTED INCREASE	YES YES	08/17/08 08/17/08			TITLE				
RUBIN SACKEYFIO	SAMUEL	04605	\$45.8750 \$132.2100	INCREASE INCREASE	YES YES	08/17/08 08/17/08	ADAMS	HOWARD B	<u>NUM</u> 04692	<u>SALARY</u> \$80.6000	ACTION APPOINTED	PROV YES	EFF DATE 08/18/08
SAHA SAHA SANDE	BABUL K SUBAS K MELISSA	04294 04294 04294	\$97.8000 \$88.0200 \$29.3400	APPOINTED APPOINTED APPOINTED	YES YES YES	08/17/08 08/17/08 08/17/08	GIBBONS LAU MC WILLIAMS	JUDITH MIRANDA REBECCA J	04139 04135 04139	\$36.4000 \$19209.0000 \$71.3500	APPOINTED APPOINTED APPOINTED	YES YES YES	09/01/08 08/31/08 08/31/08
SARAVANAMUTHU SCHUTZMAN	KARUNEND V ESTELLE	04294 04293	\$30.5100 \$124.7000	DECREASE	YES YES	08/17/08 08/17/08	MCRAE MILEY	ROBERT R SANDRA		\$100.7500 \$100.7500	APPOINTED	YES	09/01/08 09/01/08
SCOTT SEATON	BARRINGT MARLON A	04294 04294	\$154.7467 \$68.4600	INCREASE APPOINTED	YES YES	08/17/08 08/17/08	MORONEY NAZAROV	MARY B YEVGENIY	04692	\$154.9700 \$100.7500	APPOINTED APPOINTED	YES YES	04/08/08 09/01/08
SEHMAN SHAHEEN	STEVEN S STEPHEN	04294 04294	\$39.1200 \$39.1200	APPOINTED APPOINTED	YES YES	08/17/08 08/17/08	NEALY OH	CHRISTIN M HYONAH	10102	\$154.9700 \$16.5000	APPOINTED APPOINTED	YES YES	06/13/08 09/02/08
SHENG SHKRAB	YIMENG ALEKSAND	04294 04293	\$29.3400 \$115.3667	APPOINTED INCREASE	YES YES	08/17/08 08/17/08	PINIEWSKI POTTER SABIN	JUNE M WILLIAM N ROBERT W	04692	\$125.9400 \$141.5900 \$109.2000	APPOINTED APPOINTED APPOINTED	YES YES YES	09/01/08 09/02/08 09/01/08
SIKRI SIMONS	SHIV BRIAN M	04294	\$78.2400 \$68.4600	APPOINTED APPOINTED	YES	08/17/08 08/17/08	SAMUEL SANTAMARIA	JESSY A PATRICIO A	04139	\$109.2000 \$109.7500	APPOINTED	YES	08/31/08 08/18/08
SLUGOCKI SMITH	LILLIAN	04294 04293	\$68.4600 \$9.9830	APPOINTED	YES	08/17/08 08/31/08	SCHIAPPA SCHIAPPA	JOSEPH A JOSEPH A	04139 04692	\$106.0600 \$109.9100	APPOINTED APPOINTED	YES YES	08/31/08 09/01/08
SMOKE SOLAZZO	GARY MARGARDE A	04294 04293	\$29.3400 \$70.9867	APPOINTED	YES	08/17/08 08/17/08	SOLORZANO VALINOTTI	ZULMA JOHN	04139 04692	\$97.5800 \$36.6400	APPOINTED APPOINTED	YES	09/01/08 09/01/08
SPERRY	EDMUND	04294	\$97.8000	APPOINTED	YES	08/17/08	VITELLI WEINSTEIN	LAISHONA M NICOLE	04139 04135	\$119.5600 \$55438.0000	APPOINTED APPOINTED	YES YES	08/31/08 09/01/08
STEINHAUS TANG	MAXINE XIAO YAN	04294 04294	\$80.6900 \$68.4600	APPOINTED APPOINTED	YES YES	08/17/08 08/17/08				COMMUNITY BOARD			
TANIGUCHI TAUSCH	YUKIKO JEREMY	10102 04294	\$9.9600 \$88.0200	APPOINTED APPOINTED	YES YES	08/27/08 08/17/08			TITLE		,,,,,,,,,,,,,,,,,,,,,,,,,,,,,,,,,,,,,,,		
TELPHA THELUSMA	CAROL FRANTZ	04090 04294	\$37051.0000 \$39.1200	TERMINATED DECREASE	YES YES	08/31/08 08/17/08	NAME CAMPBELL	WALTER H	<u>NUM</u> 56086	<u>SALARY</u> \$90430.0000	ACTION INCREASE	<u>PROV</u> YES	<u>EFF DATE</u> 07/01/08
TORRES TSANG	RACHEL JOHN	04293 04688	\$77.6417 \$22.5000	INCREASE APPOINTED	YES YES	08/17/08 08/13/08				COMMUNITY BOARD			
UEHLEIN VILLACIS	JOHN OLGA M	04294 04294	\$39.1200 \$39.1200	APPOINTED APPOINTED	YES YES	08/17/08 08/17/08				IOD ENDING 09/19	0/08		
VILLALBA WADAS	CARLOS G LINDA R	10102 04090	\$9.9600 \$48604.0000	APPOINTED INCREASE	YES YES	08/27/08 08/31/08	NAME CASSINO	PAULINE C	TITLE <u>NUM</u> 56056	<u>SALARY</u> \$13.8800	ACTION APPOINTED	<u>PROV</u> YES	<u>EFF DATE</u> 09/02/08
WALLIS WALTERS	ALAN GEORGE K	04008 04294	\$67092.0000 \$211.6334	TERMINATED APPOINTED	YES YES	08/31/08 08/31/08				T OF EDUCATION A		120	03702700
WANG WANG	FEI SI YA	04008 04601	\$58787.0000 \$23.1700	APPOINTED APPOINTED	YES YES	08/31/08 08/27/08			FOR PER	IOD ENDING 09/19			
WHITE WILKINS	NASEEF	04294 10102	\$143.6933 \$9.9600	INCREASE APPOINTED	YES YES	08/17/08 08/27/08	NAME		TITLE <u>NUM</u>	SALARY	ACTION	PROV	EFF DATE
WILLIAMS WILLIAMS	NERISSA PHILIP O	10102 04083	\$10.1700 \$17128.0000	APPOINTED TERMINATED	YES YES	08/27/08 08/31/08	ABDUL MAJID ABREU	KHADIJA A LAKESH	56058	\$39000.0000 \$49000.0000	APPOINTED APPOINTED	YES YES	08/24/08 08/31/08
WINTER WRIGHT	JEAN F MELISSA C		\$41904.0000 \$10.1700	TERMINATED	YES	08/31/08 08/27/08	ANDERSON ANDERSON HALL ANDINO	GRACE ELELA M CHRISTIN	06745 50910 56057	\$53745.0000 \$53031.0000 \$38260.0000	APPOINTED APPOINTED APPOINTED	YES YES YES	07/01/08 08/28/08 08/15/08
YANAGISAWA	CHIAKI CHIAKI	04008	\$69139.0000	APPOINTED APPOINTED APPOINTED	YES	08/31/08	ANTEROLA ARRINGTON	MANOLITA M YVETTE		\$53031.0000 \$35513.0000	APPOINTED	YES	08/28/08 08/27/08
YANAGISAWA YANG	SHAO SHA	10102	\$26.6200 \$9.9600	APPOINTED	YES	08/31/08 09/02/08	ARROYO	EMILY	5450E 56057	\$33323.0000 \$39000.0000	RESIGNED	YES	08/24/08 08/24/08
YARBOROUGH YOUSHA	DOUGLAS C MEYER	04294 04090	\$19.5600 \$40851.0000	APPOINTED TERMINATED	YES YES	08/31/08 08/31/08	AZEEZ BARNES	SAKINAT DEBRA	50910 56057	\$53031.0000 \$42812.0000	APPOINTED RESIGNED	YES YES	08/28/08 08/08/08
YU ZAITSEV	DONG MEI IGOR	04294 04607	\$87.3680 \$34.6100	APPOINTED INCREASE	YES YES	08/17/08 08/17/08	BENIQUEZ BETANCES	LAURA LIBERTAD	56056 56057	\$25288.0000 \$34275.0000	RESIGNED APPOINTED	YES YES	08/28/08 08/28/08
ZUBAIR	MUHAMMAD	10102	\$9.8500	APPOINTED	YES	08/16/08	BILLER BLACKETT BLACKETT	ALLISON S MARGARET MARGARET	B0087 10065 54485	\$85000.0000 \$114476.0000	APPOINTED RESIGNED RESIGNED	YES YES NO	09/02/08 08/27/08 08/27/08
			TY COLLEGE (HOST RIOD ENDING 09/19				BOCCIO BOGULAVSKY		10031 06217	\$40686.0000 \$105131.0000 \$60731.0000	INCREASE	YES YES	08/22/08 08/22/08 08/31/08
		TITLE					BONANNI BROWN	PAULA AJA C	50910	\$53031.0000 \$34275.0000	APPOINTED	YES	08/29/08 08/24/08
NAME BARR	JAMES H	<u>NUM</u> 04293	<u>SALARY</u> \$66.5500	ACTION APPOINTED	<u>PROV</u> YES	<u>EFF DATE</u> 08/27/08	BROWN BROWN	KARAN L THOMASIN		\$53031.0000 \$41331.0000	APPOINTED RESIGNED	YES	08/28/08 08/28/08
CACERES-ORTEGA DORCELY	NATHALY E REGINALD	10102 10102	\$9.8500 \$15.0000	APPOINTED APPOINTED	YES YES	09/08/08 09/02/08	BULLOCK BULTRON-LEWIS	MARSHA TRACEY	56057 56057	\$34275.0000 \$39000.0000	RETIRED APPOINTED	YES YES	08/30/08 08/28/08
GARCIA IALONGO	EDDY ERNEST	04294	\$97.8000 \$51926.0000	APPOINTED	YES	08/27/08 08/31/08	BURICH CAIATI		54503 3114A	\$23717.0000 \$52500.0000	APPOINTED APPOINTED	YES YES	09/02/08 09/07/08
KOUYATE LAVERY		04689	\$35.2100 \$31.9100	APPOINTED	YES	09/01/08 08/31/08	CALDERONE CAMILUS CAMPBELL THOMAS	SALVATOR J MARIE	10252	\$133606.0000 \$37489.0000 \$53031.0000	INCREASE RESIGNED APPOINTED	YES NO YES	08/22/08 08/28/08 08/28/08
MATTHEWS	KIRAN	04294 04294 04294	\$68.4600 \$31.9100	APPOINTED	YES	08/17/08	CHERISME CHEVRESTT	THAMARA VERONICA	12634 31143	\$60386.0000 \$56928.0000	RESIGNED	YES	08/02/08 08/31/08
MCBREEN MORGAN	JEFFREY W	04294	\$92.6300	APPOINTED APPOINTED	YES	08/31/08 09/14/08	CIANI CLASSON	GIOIA BRIANNA L	06217	\$60731.0000 \$34075.0000	RESIGNED	YES	08/28/08 09/07/08
MUJICA NORAT	PEDRO L MANUEL E		\$44.0100 \$97.8000	APPOINTED APPOINTED	YES YES	08/17/08 08/17/08	COCKFIELD COLASUONNO	CORETTA P VICTORIA	06745	\$27349.0000 \$69760.0000	RESIGNED APPOINTED	YES YES	09/03/08 08/10/08
OLAVARRIA OLAVARRIA	MARGOT MARGOT	04008 04293	\$49792.0000 \$66.5500	APPOINTED APPOINTED	YES YES	08/31/08 08/27/08	COOPER CORPORAN	TIFFANY K HAROLD N	56058	\$56094.0000 \$42065.0000	APPOINTED APPOINTED	YES	08/28/08 08/24/08
PEREZ POLAYES	MARIA E JONATHAN J	04601 04294	\$23.1700 \$37.7200	APPOINTED APPOINTED	YES YES	09/01/08 09/14/08	CYDULKIN DAHUNSI	MAYA LASISI L MARIE	06219 50910 54503	\$62155.0000 \$53031.0000	INCREASE APPOINTED APPOINTED	YES YES YES	08/28/08 08/28/08 08/10/08
PORTO PRINCE	DORIS J TANVIR A		\$74.0800 \$66.5500	APPOINTED APPOINTED	YES YES	08/31/08 08/27/08	DEGRAFF DELAROSAGONZALE DEMPSEY		56057	\$27669.0000 \$39125.0000 \$42065.0000	RESIGNED APPOINTED	YES	08/10/08 08/28/08 09/05/08
ROBERTSON RODRIGUEZ-DIAZ	CLARENCE H SANDRA M		\$105.9900 \$33.2800	APPOINTED APPOINTED	YES YES	08/31/08 08/17/08	DENINNO DI PAOLO	CHRISTOP PATTI	54483 56057	\$34075.0000 \$40690.0000	APPOINTED	YES YES	09/07/08 08/28/08
ROOST SANTIAGO	ALISA WANDA	04293 04294	\$66.5500 \$58.6800	APPOINTED APPOINTED	YES YES	08/17/08 08/27/08	DIAZ DISTEFANO	BRENDA VINCENZA	56058 10250	\$48375.0000 \$31210.0000	INCREASE INCREASE	YES YES	08/24/08 09/07/08
SOTO STEIN	HECTOR W MADELEIN M	04293 04294	\$33.2800 \$31.9100	APPOINTED APPOINTED	YES YES	08/27/08 08/31/08	DURYEA EDWARDS	DORIAN TONIZA N		\$53031.0000 \$42510.0000	APPOINTED INCREASE	YES NO	08/28/08 02/08/08
STEINMAYER WELT CUNNINGHAM	KAREN 4 ALICE	04008 04293	\$43981.0000 \$66.5500	APPOINTED APPOINTED	YES YES	08/31/08 08/27/08	EMANUEL ESTEVEZ FELIX	KEISHA XIOMARA	54503 56057 56057	\$23717.0000 \$39000.0000 \$34275.0000	APPOINTED APPOINTED	YES YES YES	07/13/08 08/24/08
WISE	JANET	04294	\$14.6700	APPOINTED	YES	08/17/08	FERNANDEZ FERNANDEZ	MIGUEL CARLOS LORI A	56057	\$29804.0000 \$50.0500	APPOINTED APPOINTED APPOINTED	YES	08/24/08 07/20/08 08/28/08
	c		COLLEGE (LAGUAN RIOD ENDING 09/19				FIGAREAU FITZGERALD	PIERRE P JAIME	54483 06219	\$34075.0000 \$50.9500	APPOINTED	YES	09/07/08 08/28/08
		TITLE	(IOD ENDING 05/12	,,,,,,,,,,,,,,,,,,,,,,,,,,,,,,,,,,,,,,,			FOWLKES FUCHS	CYNTHIA DINA	10062 56073	\$122452.0000 \$47531.0000	RESIGNED RESIGNED	YES YES	07/01/08 08/28/08
NAME AGABTAN	NANCY	NUM	SALARY	ACTION	PROV VES	<u>EFF DATE</u>	GARCIA GARCIA	AMPARO DANIEL DANIEL	56057 56073	\$40690.0000 \$48249.0000 \$26.0200	RESIGNED RESIGNED	YES YES	06/30/08 08/28/08 08/27/08
AGABIAN ALBINO BAILEY	NANCY M RAMON A		\$58.6800 \$47995.0000 \$9.3500	APPOINTED APPOINTED	YES YES VEC	09/08/08 08/31/08	GARCIA GENDLER GIAIMO	DANIEL MELISSA A CARL	56073 56058 10026	\$26.0200 \$50000.0000 \$105272.0000	RESIGNED APPOINTED INCREASE	YES YES YES	08/27/08 08/24/08 08/21/08
BAILEY BIMBI BROWN	KADMAEL E DAVID S	04008	\$9.3500 \$58787.0000 \$67082.0000	APPOINTED APPOINTED	YES YES	08/11/08 08/31/08	GIAIMO GRULLON HALLEX	HUASCAR E WINFRED		\$105272.0000 \$25288.0000 \$43440.0000	APPOINTED RESIGNED	YES YES YES	08/21/08 08/12/08 09/02/08
BROWN BROWN	MICHELLE D VICTORIA	04008	\$67092.0000 \$55003.0000	APPOINTED RESIGNED	YES YES	08/31/08 09/01/08	HELLER PATNOI HERNANDEZ	BARI S JOSE	06217 56058	\$50.9500 \$42065.0000	RESIGNED RESIGNED	YES YES	08/28/08 08/27/08
CAROSONE CHEBANOV	MICHAEL J DMITRIY	04294	\$58.6800 \$58787.0000	APPOINTED APPOINTED	YES YES	09/08/08 08/31/08	HILL HOXIE	JENEAN P ANNE-MAR	10031	\$60731.0000 \$80749.0000	APPOINTED RESIGNED	YES YES	08/28/08 08/31/08
CODY CONNELLY	MATTHEW J KELLY C	04090	\$33.8100 \$53583.0000	APPOINTED APPOINTED	YES YES	09/03/08 08/31/08	HUDSON HUGHES	SANYA ANNA DOCHELLE	56057 10252	\$34275.0000 \$40647.0000	APPOINTED RETIRED	YES NO	08/01/08 08/24/08
CONSTANTIN DOBBS	REGINA M JENNIFER S	04090	\$48184.0000 \$51926.0000	APPOINTED RESIGNED	YES YES	08/31/08 08/31/08	HUGHES HUNTWORK IRIZARRY	ROCHELLE JEREMY JANET	40493 13615 56057	\$42509.0000 \$37371.0000 \$42812.0000	INCREASE RESIGNED RESIGNED	YES YES YES	07/01/08 08/28/08 08/28/08
FLYNN FOSTER	STEPHANI J CHRISTOP I	04294	\$61.0200 \$61.0200	APPOINTED APPOINTED	YES YES	09/08/08 09/08/08	ISLAM ISLAM ITKIN	MOHAMMED N LORETTA		\$36748.0000 \$55725.0000	APPOINTED RESIGNED	YES YES	08/28/08 08/28/08 09/03/08
GALLO-SILVER GILBERTO	LES LINDA M		\$74483.0000 \$84902.0000	APPOINTED RETIRED	YES YES	08/31/08 09/01/08	JAMES JIMENEZ	NOEL ALFONSIN	56073 56058	\$47531.0000 \$42065.0000	RESIGNED APPOINTED	YES YES	08/28/08 08/28/08
HEARST JULIEN	ELLIOT L TERENCE		\$58.6800 \$64933.0000	APPOINTED RETIRED	YES YES	09/08/08 09/01/08	JONES BAKER KATZ	DORIS M RACHEL L	10251 06216	\$41699.0000 \$56094.0000	RETIRED APPOINTED	NO YES	08/01/08 08/28/08
KADIK KARL	ABDELHAM STEVEN R	04008	\$56024.0000 \$58.6800	APPOINTED APPOINTED	YES	08/31/08 09/08/08	KELLY KING LANDRON	EDWARD R EMILY ANA	13615 56057 56057	\$51362.0000 \$42812.0000 \$40690.0000	APPOINTED RESIGNED RESIGNED	YES YES YES	08/24/08 08/28/08 08/28/08
KOTHARI LEAHY	MANGALA R EVELYN	04802	\$58787.0000 \$30543.0000	APPOINTED INCREASE	YES NO	08/31/08 10/31/06	LASTER LAVEIST	PERCY MILTON	90733 90648	\$225.0400 \$30228.0000	RETIRED	NO YES	09/06/08 09/03/08
LEE LEOPANDO LEDNED	PEI-WEN IRWIN R	04024 04090	\$58787.0000 \$53583.0000	RESIGNED APPOINTED	YES YES	09/01/08 08/31/08	LEGRAND LINDSAY SIRVIO	KEORA LIANA	06217 56057	\$61441.0000 \$34275.0000	RESIGNED	YES	08/28/08 08/28/08
LERNER LEVINE LEWIS	KEVIN M PAULA ANNA LIS	04096 04294 04075	\$55003.0000 \$58.6800 \$77249.0000	RESIGNED APPOINTED RESIGNED	YES YES VFS	09/01/08 09/02/08 09/07/08	LIONI LOGAN	MARIE LISA	10250 10252	\$31182.0000 \$49254.0000	RETIRED RESIGNED	YES NO	08/31/08 09/01/08
LEWIS LUPEKE MAO	ANNA LIS KIRA SANDY H	04075 04008 04017	\$77249.0000 \$67092.0000 \$32197.0000	RESIGNED APPOINTED APPOINTED	YES YES YES	09/07/08 08/31/08 09/08/08	LOPEZ LOTIA	YADIRA SAHR	56057 06216	\$37000.0000 \$56094.0000	APPOINTED RESIGNED	YES YES	08/28/08 08/28/08
MAO MCCORMACK MENDEZ	GEORGE H ELIZABET		\$32197.0000 \$61563.0000 \$9.3500	APPOINTED INCREASE APPOINTED	YES YES YES	09/08/08 09/01/08 09/02/08	LUBRANO-LOBIANC MALONE	MARIA	54483 56056	\$34075.0000 \$25288.0000	APPOINTED	YES	09/07/08 07/27/08
MILLMAN MOORE	MARTIN ARTHUR	04008 04980	\$71732.0000 \$51244.0000	RETIRED RETIRED	YES NO	09/01/08 09/08/08	MASTROPIETRO	SILVIA	56073 06216	\$48249.0000 \$56094.0000	RESIGNED	YES	09/02/08 08/28/08
MOORE MOSS	KRISTOPH C TINAMARI	04008 04294	\$47995.0000 \$58.6800	APPOINTED APPOINTED	YES YES	08/31/08 09/08/08	MC GUIRE MCGREGOR	KIERAN	10031 50910	\$145000.0000 \$50.5900	RESIGNED	YES YES	08/31/08 07/02/08
NOBEL NUTAKOR	MEHDI A J J	04008	\$39962.0000 \$56024.0000	APPOINTED APPOINTED	YES YES	08/31/08 08/31/08	MCMILLIAN	SHERMELL	54503	\$27669.0000	APPOINTED APPOINTED RESIGNED	YES	08/17/08
O'DONNELL OLIVER DARRY	LISA C AKILAH DYLAN	04294	\$67092.0000 \$58.6800 \$58.6800	APPOINTED APPOINTED APPOINTED	YES YES VFS	08/31/08 09/08/08 09/08/08	MCSORLEY MELENDEZ MILERSON	SUSAN JOSEPHIN KENNETH	56057 56057 56057	\$39125.0000 \$39125.0000 \$36516.0000	RESIGNED RESIGNED	YES YES VFS	08/28/08 08/28/08 08/24/08
PARRY PHILLIPS PROTEASA	DYLAN ANDRE GHEORGHE	04294 10102 04008	\$58.6800 \$10.0000 \$58787.0000	APPOINTED APPOINTED APPOINTED	YES YES YES	09/08/08 09/02/08 08/31/08	MILERSON MILLER MONTESINO	KENNETH DANIEL AGUSTINA	56057 40503 56057	\$36516.0000 \$73534.0000 \$29804.0000	APPOINTED INCREASE APPOINTED	YES YES YES	08/24/08 08/01/08 07/01/08
RAMIREZ ROSENBERG	KIMBERLY A IRA S	04090	\$53583.0000 \$53583.0000 \$61.0200	APPOINTED APPOINTED APPOINTED	YES YES YES	08/31/08 09/08/08			55057	T=2002.0000		- 00	• o10
							I						

LATE NOTICES

COMMUNITY BOARDS

PUBLIC HEARINGS

PUBLIC NOTICE IS HEREBY GIVEN THAT the following matters have been scheduled for public hearing by Community Boards:

BOROUGH OF BROOKLYN

COMMUNITY BOARD NO. 11 - Thursday, October 16, 2008, 7:30 P.M., 1740 84th Street, Brooklyn, NY

The applicant seeks a recommendation for the renewal of a revocable consent to operate an unenclosed sidewalk cafe consisting of 7 tables and 17 seats abutting the existing restaurant at the above address.

Public Hearing on the Capital and Expense Budget recommendations for FY' 2010. 🖝 o10-16

LANDMARKS PRESERVATION COMMISSION

PUBLIC MEETINGS

NOTICE IS HEREBY GIVEN THAT PURSUANT to the provisions of Title 25, Chapter 3 of the Administrative Code of the City of New York that on Tuesday, October 14, 2008, there will be a Public Meeting of the Landmarks Preservation Commission in the Public Hearing Chamber at 1 Centre Street, 9th Floor North, Borough of Manhattan, City of New York. For information about the Public Meeting agenda, please contact the Public Information Officer at 212-669-7817.

> Kate Daly **Executive Director**

PARKS AND RECREATION

CONTRACT ADMINISTRATION SOLICITATIONS

Construction / Construction Services CONSTRUCTION OF A GOLF COURSE AT FERRY **POINT PARK** – Request for Qualifications

PIN# 8462008XC092C10 – DUE 01-05-09 AT 4:00 P.M. – The New York City Department of Parks and Recreation is establishing a list of Prequalified Contractors for the construction of a state-of-the-art public 18 hole golf course in Ferry Point Park, Bronx, NY. The prequalification process is designed to ensure that bids are solicited from only those firms that have demonstrated a high degree of competence and possess the requisite prior experience in the relevant areas of work. Bids will be solicited only from this prequalified list.

The prequalification application package can be obtained by contacting Juan Alban, Department of Parks and Recreation, Room 60, Olmsted Center, Flushing Meadows-Corona Park, Flushing, NY 11368, (718) 760-6855 or from the Agency website at www.nyc.govpark.org/ferrypointrfq. A pre-qualification conference will be held on November 20, 2008. The deadline for submission of applications is January 5.2009.

Use the following address unless otherwise specified in notice, to secure, examine or submit bid/proposal documents, vendor pre-qualification and other forms; specifications/ blueprints; other information; and for opening and reading of bids at date and time specified above.

Parks and Recreation, Olmsted Center, Room 64 Flushing Meadows Corona Park, Flushing, NY 11368. Juan Alban (718) 760-6771, juan.alban@parks.nyc.gov Olmsted Center, Room 60, Flushing Meadows Corona Park, Flushing, NY 11368.

🖝 o10-17

COURT NOTICE MAPS FOR THE WORLD TRADE CENTER MEMORIAL AND CULTURAL PROGRAM



1. An extension of the room of the second room of the second room of the second room of the second second room of the second second room of the second se

The second of the second of the law



1 Statements / Anti-and and another services

-		20,000	-	-0.05			*1+6
1		111	(第)		新設設施	Contract Lance of Statistic for the Statistics	CONTRACTOR CONTRACTOR OF A SAME AREAS
1		1.1	1		22312		CONTRACTOR OF THE OWNER
41		111			2222	COLORED AND A REPORT OF STATE AND A	
1	Ŧ		<u>~</u>		におおいた	COLUMN LADAR O' IS INCOME THE OWNER WATER OF THE OWNER.	- STATION AND CONTRACTOR
		1.1	문	-	1000 m		
		117	會:	-	#######	AD OTHER TRANSPORTS IN AT LONG MANY	ADD TO THE OWNER WITH THE PACE
1		111	8	1.	10000		- 1997年の日本の日本の日本の日本の日本の日本の日本の日本の日本の日本の日本の日本の日本の
-	-		墨		おの間間		
1		1	껲	25	STATISTICS.	The second se	COLORE I STORAGE AND IN THE DOCK
4		- 1	흥미	22	1020	and the second s	
	1	1.1		125	1100		199
21		1	盡	10.00	-	10 m	100100

EGEND	
APART PARCEL	۲
BLOW SUPPLICE	0400
BOVE SUPPACE	
BLOW SUPPACE EXCEPTION	
COURSETION LINE AND SPECIOL	

O THE PERMITER CONTANT











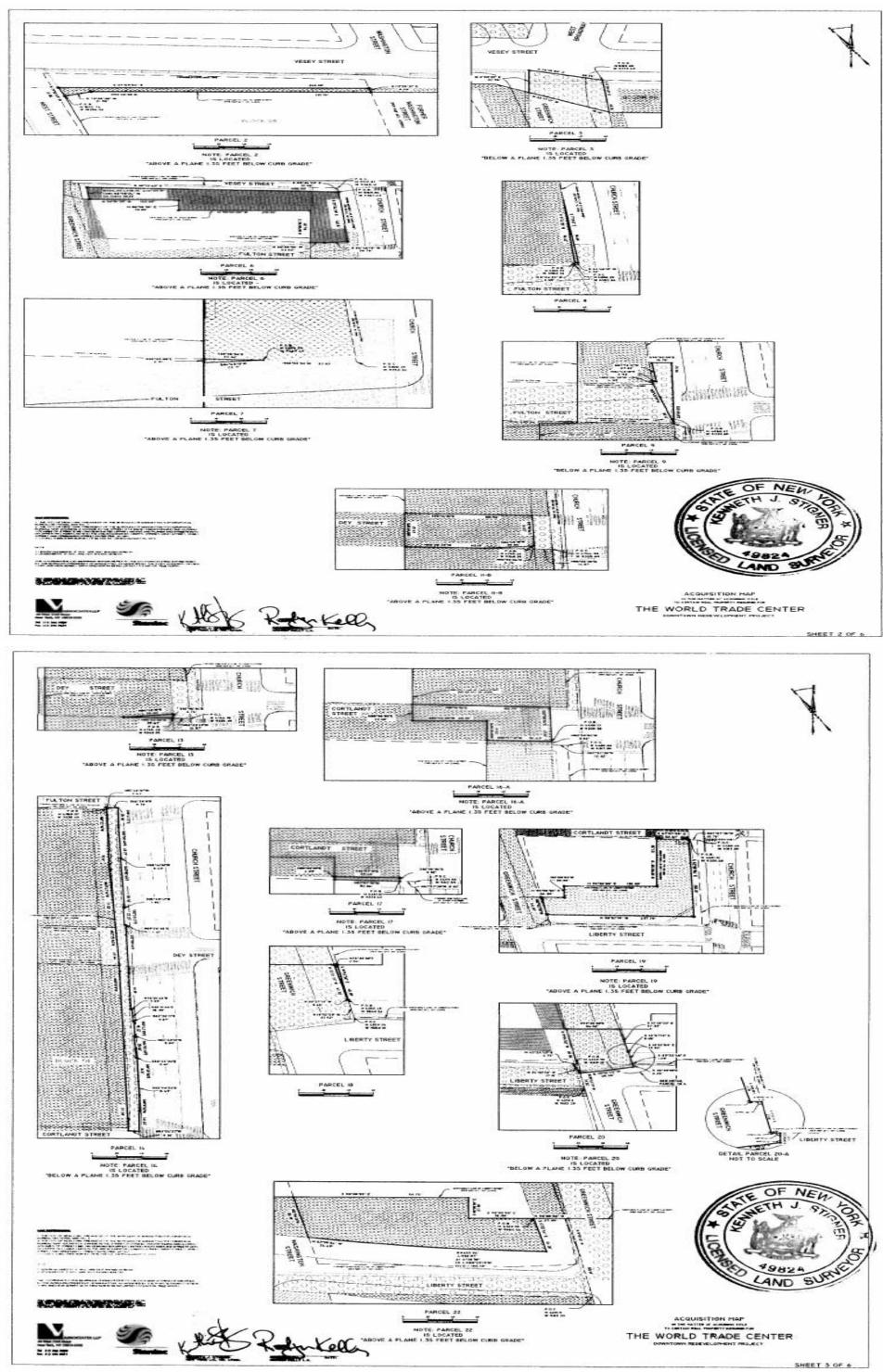
ACOUNSITION MAP MEN, MOTORY MO THE - BAS

THE WORLD TRADE CENTER

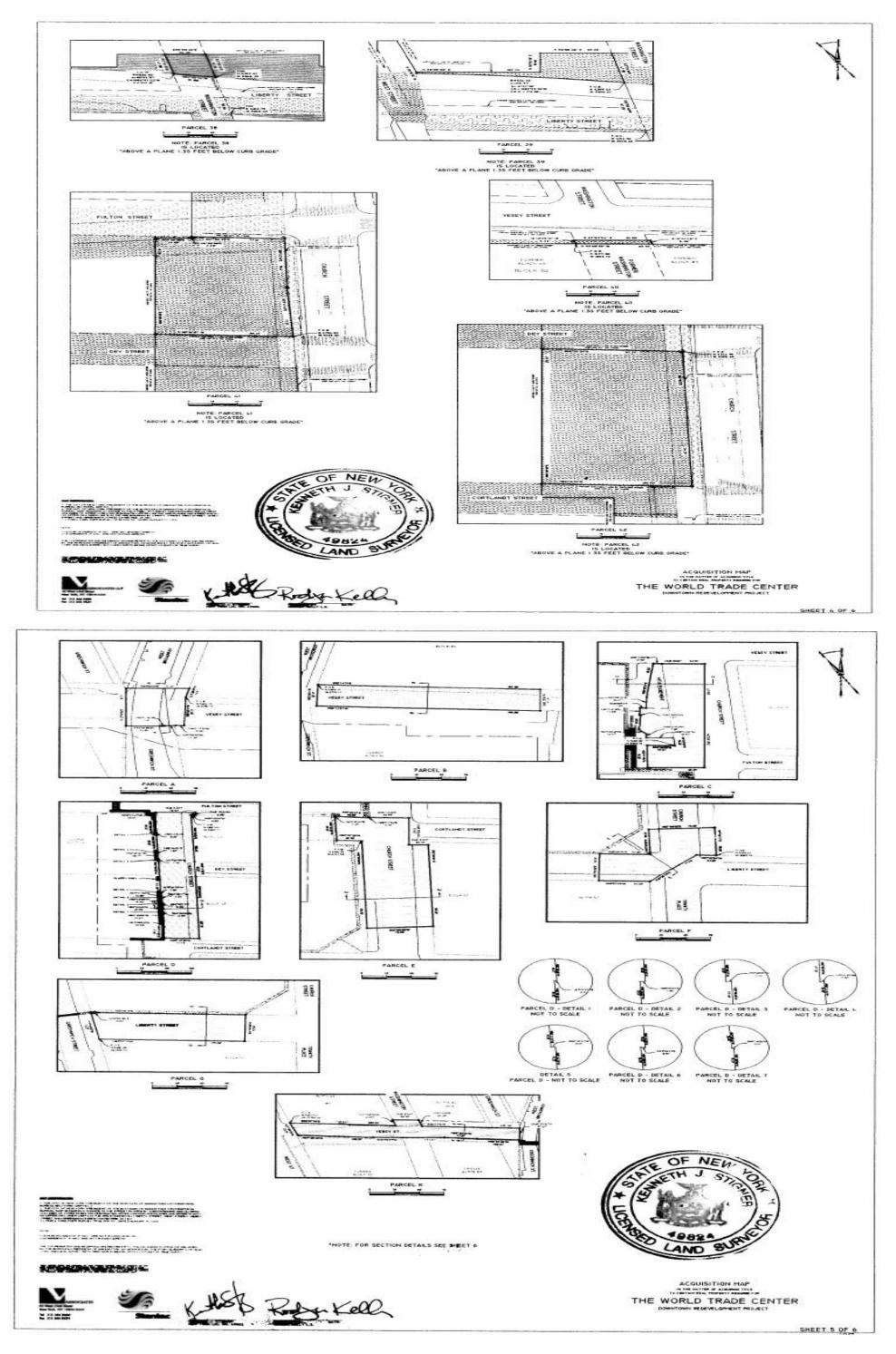
SHEET I OF 6

DOWNTOWN REDEVELOPHENT PROJECT

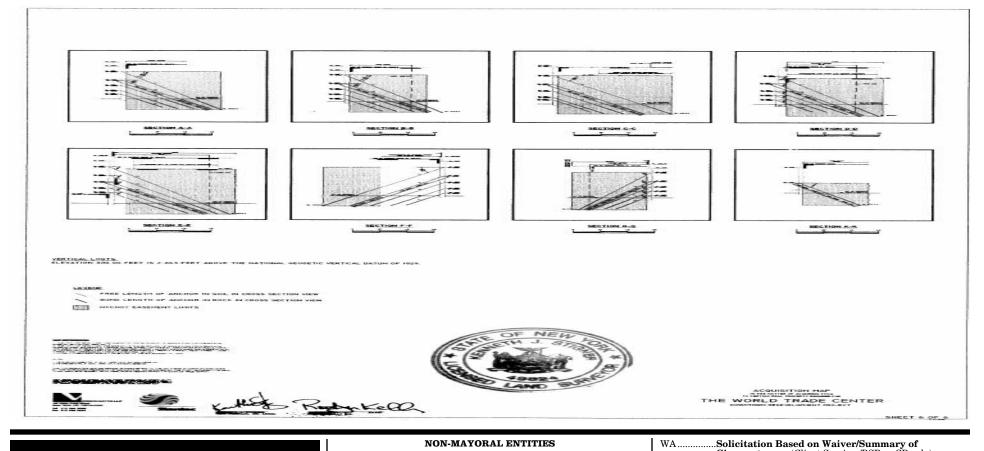
COURT NOTICE MAPS FOR THE WORLD TRADE CENTER MEMORIAL AND CULTURAL PROGRAM



COURT NOTICE MAPS FOR THE WORLD TRADE CENTER MEMORIAL AND CULTURAL PROGRAM



COURT NOTICE MAPS FOR THE WORLD TRADE CENTER MEMORIAL AND CULTURAL PROGRAM



READER'S GUIDE

The City Record (CR) is, published each business day and includes notices of proposed New York City procurement actions, contract awards, and other procurement-related information. Solicitation notices for most procurements valued at or above \$100,000 for information technology and for construction and construction related services, above \$50,000 for other services, and above \$25,000 for other goods are published for at least one day. Other types of procurements, such as sole source, require notice in the City Record for five consecutive days. Unless otherwise specified, the agencies and offices listed are open for business Mondays thru Fridays from 9:00 A.M. to 5:00 P.M. except legal holidays.

NOTICE TO ALL NEW YORK CITY CONTRACTORS

The New York State Constitution ensures that all laborers, workers or mechanics employed by a contractor or subcontractor doing public work are to be paid the same wage rate that prevails in the trade where the public work is being done. Additionally, New York State Labor Law §§ 220 and 230 provide that a contractor or subcontractor doing public work in construction or building service must pay its employees no less than the prevailing wage. Section 6-109 (the Living Wage Law) of the New York City Administrative Code also provides for a "living wage", as well as prevailing wage, to be paid to workers employed by City contractors in certain occupations. The Comptroller of the City of New York is mandated to enforce prevailing wage. Contact the NYC Comptrollers Office at www.comptroller.nyc.gov, click on Labor Law Schedules to view rates. on Labor Law Schedules to view rates.

New York City's "Burma Law" (Local Law No. 33 of 1997) No Longer to be Enforced. In light of the United States Supreme Court's decision in <u>Crosby v. National Foreign Trade Council</u>, 530 U.S. 363 (2000), the City has determined that New York City's Local Law No. 33 of 1997 (codified in Administrative Code Section 6-115 and Charter Section 1524), which restricts City business with banks and companies doing business in Burma, is unconstitutional. This is to advise, therefore, that the language relating to Burma contained in existing New York City contracts may not be enforced.

CONSTRUCTION/CONSTRUCTION SERVICES OR CONSTRUCTION RELATED SERVICES

The City of New York is committed to achieving excellence in the design and construction of its capital program, and building on the tradition of innovation in architecture and engineering that has contributed to the City's prestige as a global destination.

VENDOR ENROLLMENT APPLICATION

New York City procures approximately \$7 billion worth of goods, services, construction and construction-related services every year. The NYC Procurement Policy Board Rules require that agencies primarily solicit from established mailing lists called bidder/proposer lists. To register for these lists--free of charge-, prospective suppliers should fill out and submit the NYC-FMS Vendor Enrollment application.

• Online at NYC.gov/selltonyc

NON-MAYORAL ENTITIES

The following agencies are not subject to Procurement Policy Board rules and do not follow all of the above procedures: City University, Department of Education, Metropolitan Transportation Authority, Health & Hospitals Corporation, Housing Authority. Suppliers interested in applying for inclusion on bidders list should contact these entities directly (see Vendor Information Manual) at the addresses given.

PUBLIC ACCESS CENTER

The Public Access Center is available to suppliers and the public as a central source for supplier-related information through on-line computer access. The Center is located at 253 Broadway, 9th floor, in lower Manhattan, and is open Monday through Friday from 10:00 A.M to 3:00 P.M. For information, contact the Mayor's Office of Contract Services at (212) 788-0010.

ATTENTION: NEW YORK CITY MINORITY AND WOMEN **OWNED BUSINESS ENTERPRISES**

OWNED BUSINESS ENTERPRISES Join the growing number of Minority and Women Owned Business Enterprises (M/WBEs) that are competing for New York City's business. In order to become certified for the program, your company must substantiate that it: (1) is at least fifty-one percent (51%) owned, operated and controlled by a minority or woman and (2) is either located in New York City or has a significant tie to New York City's business community. To obtain a copy of the certification application and to learn more about the program, contact the New York City Department of Small Business Services, 110 William Street, 2nd Floor, New York, New York 10038 (212) 513-6311.

PROMPT PAYMENT

It is the policy of the City of New York to pay its bills promptly. The Procurement Policy Board Rules generally require that the City pay its bills within 30 days after the receipt of a proper invoice. The City now pays interest on all late invoices. The grace period that formerly existed was eliminated on July 1, 2000. However, there are certain types of payments that are not eligible for interest. These are listed in Section 4-06 of the Procurement Policy Board Rules. The Comptroller and OMB determine the interest rate on late nayments twice a year in and OMB determine the interest rate on late payments twice a year, in January and in July

PROCUREMENT POLICY BOARD RULES

The Rules may also be accessed on the City Website, http://NYC.GOV.Selltonyc

COMMON ABBREVIATIONS USED IN THE CR

explanations of some of the most common ones appearing in the CR: AB...... Acceptable Brands List The CR contains many abbreviations. Listed below are simple

- Acceptable Brands List Accelerated Procurement
- AC AMT. Amount of Contract
- Bidders List Competitive Sealed Bidding BL... CSB.
- (including multi-step) .CB from Pre-qualified Vendor List .Competitive Sealed Proposal CB/PQ. CP
- ...Competitive Seated Proposal (including multi-step) ...CP from Pre-qualified Vendor List ...The City Record newspaper ...Date bid/proposal documents available ...Bid/Proposal due date; bid opening date ...Emergency Procurement ...Intergovernmental Purchasing Looput Record Purchasing CP/PQ.
- CR.
- DA
- DUE EM ..
- IG.
- ...Locally Based Business Enterprise ...Minority/Women's Business Enterprise LBE
- M/WBE ..
- OLB ..

IG/S .State IG/O Other EM. Emergency Procurement (award only) An unforeseen

Circumstances (Client Services/BSB or CP only)

Prevent loss of sudden outside funding Existing contractor unavailable/immediate need .Unsuccessful efforts to contract/need continues .Intergovernmental Purchasing (award only) Federal

- danger to: EM/A Life
- EM/B. .Safety

WA

WA1 WA1. WA2. WA3.

IG IG/F

- EM/C .Property
- A necessary service EM/D
- .Accelerated Procurement/markets with significant AC. short-term price fluctuations
- SCE Service Contract Extension/insufficient time;
 - necessary service; fair price Award to Other Than Lowest Responsible & Responsive Bidder or Proposer/Reason (award only)
- OLB/a
- OLB/a OLB/b OLB/c.
-anti-apartheid preferencelocal vendor preferencerecycled preferenceother: (specify) OLB/d

HOW TO READ CR PROCUREMENT NOTICES

Procurement Notices in the CR are arranged by alphabetically listed Agencies, and within Agency, by Division if any. The notices for each Agency (or Division) are further divided into three subsections: Solicitations, Awards; and Lists & Miscellaneous notices. Each of these subsections separately lists notices pertaining to Goods, Services, or Construction Construction

Notices of Public Hearings on Contract Awards appear at the end of the Procurement Section. At the end of each Agency (or Division) listing is a paragraph giving the specific address to contact to secure, examine and/or to submit bid or proposal documents, forms, plans, specifications, and other information, as well as where bids will be publicly opened and read. This address should be used for the purpose specified UNLESS a different one is given in the individual notice. In that event, the directions in the individual notice should be followed. The following is a SAMPLE notice and an explanation of the notice format used by the CR.

SAMPLE NOTICE:

POLICE

DEPARTMENT OF YOUTH SERVICES SOLICITATIONS

Services (Other Than Human Services) BUS SERVICES FOR CITY YOUTH PROGRAM - Competitive Sealed Bids – PIN# 056020000293 – DUE 04-21-03 AT 11:00 A.M.

Use the following address unless otherwise specified in notice, to secure, examine or submit bid/proposal documents, vendor pre qualification and other forms; specifications/blueprints; other information; and for opening and reading of bids at date and time

specified above. NYPD. Contract Administration Unit. 51 Chambers Street. Room 310. w York, NY 10007. Manuel ruz (646) 610-52

- To request a hardcopy application, call the Vendor
 - Enrollment Center at (212) 857-1680.

Attention Existing Suppliers: Even if you already do business with NYC agencies, be sure to fill out an application. We are switching over to citywide, centralized Bidders Lists instead of the agency-specific lists previously used to issue notices about upcoming contract opportunities. To continue receiving notices of New York City contract opportunities, you must fill out and submit a NYC-FMS Vendor Enrollment application. If you are uncertain whether you have already submitted an application, call us at (212) 857-1680.

SELLING TO GOVERNMENT TRAINING WORKSHOP

New and experienced vendors are encouraged to register for a free training course on how to do business with New York City. "Selling to Government" workshops are conducted by the Department of Small Business Services, 110 William Street, New York, NY 10038. Morning and afternoon sessions are convened on the first Tuesday of each month. For more information, and to register, call (212) 618-8845.

PRE-QUALIFIED LIST

New York City procurement policy permits agencies to develop and solicit from pre-qualified lists of vendors, under prescribed circumstance. When it is decided by an agency to develop a prequalified list, criteria for pre-qualification must be clearly explained in the solicitation and notice of the opportunity to pre-qualify for that solicitation must be published in at least five issues of the CR.

Information and qualification questionnaires for inclusion on such list may be obtained directly from the Agency Chief Contracting Officer at each agency, (see Vendor Information Manual). A completed qualification Questionnaire may be submitted to the Chief Contracting Officer at any time, unless otherwise indicated and action (approval or denial) shall be taken by the agency within 90 days from the date of submission. Any denial or revocation of pre-qualified status can be appealed to the Office of Administrative Trials and Hearings, (OATH), Section 3-11 of the Procurement Policy Board Rules describes the criteria for the general use of pre-qualified lists.

Bidder/Proposer PINProcurement Identification Number	Ne
PPBProcurement Policy Board	
PQPre-qualified Vendors List	Іп
RSSource required by state/federal law or grant	***
SCEService Contract Short-Term Extension	PO
DPDemonstration Project	110
SSSole Source Procurement	DE
ST/FEDSubject to State &/or Federal requirements	
KEY TO METHODS OF SOURCE SELECTION	i s
The Procurement Policy Board (PPB) of the City of New York has by	Ser
rule defined the appropriate methods of source selection for City	Hu
procurement and reasons justifying their use. The CR procurement	
notices of many agencies include an abbreviated reference to the source selection method utilized. The following is a list of those methods and	BU
the abbreviations used:	CI
CSBCompetitive Sealed Bidding	CS PII
(including multi-step)	
Special Case Solicitations / Summary of Circumstances:	
CPCompetitive Sealed Proposal	
(including multi-step)	Us
CP/1Specifications not sufficiently definite	un
CP/2Judgement required in best interest of City	in
CP/3Testing required to evaluate CB/PQ/4	or
CP/PQ/4CB or CP from Pre-qualified Vendor List/ Advance	doc
qualification screening needed	
DPDemonstration Project	
SSSole Source Procurement/only one source	
RSProcurement from a Required Source/ST/FED	
NANegotiated Acquisition	•
For ongoing construction project only: NA/8Compelling programmatic needs	
NA/8	m2
NA/10Change in scope, essential to solicit one or limited number	
of contractors	NU
NA/11Immediate successor contractor required due to	Nu
termination/default	in
For Legal services only:	A11

NA/12.....Specialized legal devices needed; CP not advantageous

m27-30

EM	EXPLANATION
LICE DEPARTMENT	Name of contracting agency
PARTMENT OF	Name of contracting division
UTH SERVICES SOLICITATIONS	Type of Procurement action
rvices (Other Than man Services)	Category of procurement
IS SERVICES FOR	Short Title
ΓΥ YOUTH PROGRAM B # 056020000293 JE 04-21-03 AT 11:00 am	Method of source selection Procurement identification number Bid submission due 4-21-03 by 11:00 am; bid opening date/time is the same.
e the following address less otherwise specified notice, to secure, examine submit bid/proposal ;uments; etc.	Paragraph at the end of Agency Division listing giving contact information or submit bid/information and Agency Contact address
uments, etc.	NYPD, Contract Administration Unit 51 Chambers Street, Room 310 New York, NY 10007. Manuel Cruz (646) 610-5225.
	Indicates New Ad
7-30	Date that notice appears in City Record
	es. If a Numbered Note is referenced d must be read as part of the notice. 1.

Ιu renced otice. 1. Il bid deposits must be by company certified check or money order made payable to Agency or Company.