

# **FHE CITY RECORD**

# **Official Journal of The City of New York**

THE CITY RECORD

Printed on paper containing 40% post-consumer material

#### **VOLUME CXXXV NUMBER 141**

#### **TUESDAY, JULY 22, 2008**

#### **PRICE \$4.00**

	Citywide Administrative Services2398	Division of Municipal Supply Services 2398	Human Resources Administration2399
TABLE OF CONTENTSPUBLIC HEARINGS & MEETINGS	Division of Municipal Supply Services 2398	<i>Vendor List</i>	Information Technology and Telecomm. 2399
Queens Borough President	Police	Environmental Protection	Juvenile Justice
City Council2389	Auction2398	Fire	Parks and Recreation
City Planning Commission	PROCUREMENT	Health and Hospitals Corporation2399	Revenue and Concessions
Landmarks Preservation Commission2396	Administration for Children's Services .2398	Health and Mental Hygiene	School Construction Authority
Transportation	<i>Procurement</i>	Agency Chief Contracting Officer2399	Transportation
PROPERTY DISPOSITION	Buildings2398	Homeless Services	SPECIAL MATERIALS
	Citywide Administrative Services2398	Housing Authority	Changes In Personnel
	1		

#### THE CITY RECORD

#### MICHAEL R. BLOOMBERG, Mayor

MARTHA K. HIRST, Commissioner, Department of Citywide Administrative Services. ELI BLACHMAN, Editor of The City Record.

Published Monday through Friday, except legal holidays by the Department of Citywide Administrative Services of the City of New York under Authority of Section 1066 of the New York City Charter.

Subscription-\$500 a year; daily, \$4.00 a copy (\$5.00 by mail) Periodicals Postage Paid at New York, N.Y. POSTMASTER: Send address changes to THE CITY RECORD, 1 Centre Street, Room 2208, New York, N.Y. 10007 - 1602

2.

4.

5.

**Editorial Office** 1 Centre Street, Room 2208 New York N.Y. 10007-1602 Telephone (212) 669-8252

Subscription Changes/Information 1 Centre Street, Room 2208 New York N.Y. 10007-1602 Telephone (212) 669-8252

The City of New York Home Page provides Internet access via the WORLD WIDE WEB to solicitations and awards http://www.nyc.gov/cityrecord

**PUBLIC HEARINGS AND** MEETINGS

See Also: Procurement; Agency Rules

#### **QUEENS BOROUGH PRESIDENT**

#### PUBLIC HEARINGS

NOTICE IS HEREBY GIVEN that a Public Hearing will be held by the Borough President of Queens, Helen Marshall, on Thursday, July 24, 2008 at 10:30 A.M., in the Borough Presidents Conference Room located at 120-55 Queens Boulevard, Kew Gardens, New York 11424, on the following

NOTE: Individuals requesting Sign Language Interpreters should contact the Borough President's Office, (718) 286-2860, TDD users should call (718) 286-2656, no later than FIVE BUSINESS DAYS PRIOR TO THE PUBLIC HEARING.

CD03 - BSA #164-99 BZ - IN THE MATTER of an application submitted by Gerald J. Caliendo, RA, AIA, on behalf of Ivan Douque, pursuant to Sections 11-411& 73-244 of the NYC Zoning Resolution, to re-open, extend term and amend previously approved plan of a special permit allowing an existing entertainment and dancing establishment (U.G.12) in a C2-3/R6 district located at 79-03 Roosevelt Avenue, Block 1290, Lot 46, Zoning Map 19d, Jackson Heights, Borough of Queens

CD 02 - ULURP #080362 ZMQ - IN THE MATTER of an application submitted by the NYC Economic Development Corporation and the Department of Housing Preservation and Development, pursuant to Sections 197-c and 201 of the NYC Charter for an amendment of the Zoning Map Section No. 8d:

- changing from an M1-4 District to an R7-3 District 1. property bounded by 54th Avenue, a line 530 feet easterly of 2nd Street, the U.S. Pierhead and Bulkhead Line, and 2nd Street and its southerly centerline prolongation;
  - changing from an M3-1 District to an R10 District property bounded by the southerly street line of 50th Avenue and its westerly prolongation, 2nd Street and its southerly centerline prolongation, the U.S. Pierhead and Bulkhead Line, and the U.S. Pierhead Line;
- 3. establishing within a proposed R7-3 District a C2-5 District bounded by 54th Avenue, a line 75 feet easterly of 2nd Street and its southerly centerline prolongation, a line 695 feet southerly of 54th Avenue, and 2nd Street and its southerly centerline prolongation;
  - establishing within a R10 District a C2-5 District bounded by:
    - a. the southerly street line of 50th Avenue sand its westerly prolongation, a line 75 feet easterly of Center Boulevard\*, 51st Avenue\*, and Center Boulevard\*;
    - b. the southerly street line of 50th Avenue, 2nd Street, 51st Avenue\*, and a line 75 feet westerly of 2nd Street;
    - a line 105 feet northerly of Borden Avenue\*, 2nd

(Related Applications: 080276 MMQ, 080363 ZRQ, 080364 PCQ, 080365 HAQ)

CD 02 - ULURP #080364 PCQ - IN THE MATTER of an application submitted by the Department of Housing Preservation and Development, pursuant to Section 197-c of the NYC Charter for the acquisition of property located at 2nd Street (Block 1, Lots 1 and 10; Block 5, Lot 1; Block 6, Lots 1,2 and 14) the bed of 54th Avenue between 2nd Street and the East River; and the bed of 55th Avenue between 2nd Street and the East River, Zoning Map No. 8d, Hunters Point, Borough of Queens.

(Related Applications: 080276 MMQ, 080362 ZMQ, 080363 ZRQ, 080365 HAQ)

CD 02 - ULURP #080365 HAQ - IN THE MATTER of an application submitted by the Department of Housing Preservation and Development (HPD):

- 1) pursuant to Article 16 of the General Municipal Law of New York State for:
  - a) the designation of property located at 2nd Street (Block 1, Lot 1), 2nd Street (Block 1, Lot 10), 54-02 2nd Street (Block 5, Lot 1), 51-20 & 24, and 52-50 2nd Street (Block 6, Lots 1, 2 and 14) and de-mapped portions of 54th & 55th Avenues, as an Urban Development Action Area: and
  - b) an Urban Development Action Area Project for such area: and
- pursuant to Section 197-c of the NYC Charter for 2) the disposition of such property to a developer selected by HPD;

to facilitate development of Hunters Point South, a mixeduse development, Zoning Map 8d, Hunters Point, Borough of Queens.

(Related Applications: 080276 MMQ, 080362 ZMQ, 080363 ZRQ, 080364 PCQ)

jy18-24

#### **CITY COUNCIL**

PUBLIC HEARINGS

CD 02 - ULURP #080276 MMQ - IN THE MATTER of an application submitted by the NYC Economic Development Corporation and the NYC Department of Parks and Recreation, pursuant to Sections 197-c and 199 of the NYC Charter and Section 5-430 et. Seq. of the NYC Administrative Code for an amendment to the City map involving:

- A change in the street system;
- the establishment of a park and park additions; and
- the delineation of permanent sewer corridors within an area bounded by 50th Avenue, 2nd Street, the U.S. Pierhead Line at Newtown Creek and the East River;
- the elimination of portions of 48th Avenue between Vernon boulevard and 21st Street;
- the elimination, discontinuance and closing of a portion of Vernon Boulevard and the establishment of a Public Place between 50th and 51st Avenues;
- the adjustment of grades necessitated thereby, and
- any acquisition or disposition of real properties related thereto,

Zoning Map 8d, Hunters Point, Borough of Queens.

(Related Applications: 080362 ZMQ, 080363 ZRQ, 080364 PCQ, 080365 HAQ)

- Street, 51st Avenue\*, and a line 75 feet westerly of 2nd Street;
- d. a line 118 feet northerly of 54th Avenue\*, and Center Boulevard\*;
- e. 54th Avenue\*, a line 75 feet easterly of Center Boulevard\*, 55th Avenue\*, and Center Boulevard\*;
- f. the southerly boundary line of a park\* and its easterly prolongation, 2nd Street, 56th Avenue\*, and a line 75 feet westerly of 2nd Street; and
- g. the southerly boundary line of a park\* and its westerly prolongation, a line 75 feet southeasterly of Center Boulevard\*, 57th Avenue\*, and Center Boulevard\*; and
- establishing a Special Hunters Point South District ("SHP") bounded by the southerly street line of 50th Avenue and its westerly prolongation, 2nd Street, 54th Avenue; a line 530 feet easterly of 2nd Street, the U.S. Pierhead and Bulkhead Line, and the U.S. Pierhead Line;

Hunters Point, Community District 2, Borough of Queens.

\*Note: Several streets are proposed to be demapped and new streets and parks are proposed to be established under a concurrent application C 080276 MMQ for a change in the City Map.

#### THE COMMITTEE ON RULES, PRIVILEGES AND **ELECTIONS WILL HOLD A HEARING ON** WEDNESDAY, JULY 23, 2008, AT 10:30 A.M. IN THE COUNCIL CHAMBERS, CITY HALL, NEW YORK, NEW YORK 10007 ON THE FOLLOWING MATTER:

#### **Advice and Consent**

M-1079, Communication from the Queens Borough President submitting the name of Irwin G. Cantor for re-appointment as a member of the New York City Planning Commission ("CPC") pursuant to §§ 31 and 192(a) of the New York City Charter. Should Mr. Cantor receive the advice and consent of the Council, he will serve the remainder of a fiveyear term that expires on June 30, 2013.

#### AND SUCH OTHER BUSINESS AS MAY BE NECESSARY

A Calendar of speakers will be established in advance. Persons interested in being heard should write to the Honorable Christine C. Quinn, Speaker of the City Council, City Hall, New York, New York 10007, setting forth their name, representation and viewpoints.

> Hector L. Diaz City Clerk, Clerk of the Council

#### **CITY PLANNING COMMISSION**

PUBLIC HEARINGS

NOTICE IS HEREBY GIVEN THAT RESOLUTIONS Have been adopted by the City Planning Commission scheduling public hearings on the following matters to be held at Spector Hall, 22 Reade Street New York, New York, on Wednesday, July 23, 2008, commencing at 10:00 A.M.

> BOROUGH OF BROOKLYN No. 1 FULTON STREET BID

N 080456 BDK **CD 2** IN THE MATTER OF an application submitted by the Department of Small Business Services on behalf of the Fulton Street Business Improvement District pursuant to Section 25-405 of the Administrative Code of the City of New York, as amended, concerning the formation of the Fulton Street Business Improvement District.

#### **BOROUGH OF MANHATTAN** Nos. 2, 3 & 4 EAST 125TH STREET DEVELOPMENT No. 2

C 080331 HAM

CD 11 IN THE MATTER OF an application submitted by the Department of Housing Preservation and Development (HPD):

- pursuant to Article 16 of the General Municipal 1. Law of New York State for:
  - a) the designation of property located at 2293 Third Avenue (Block 1789, Lot 46); East 125th Street to East 126th Street, from 2nd Avenue to 3rd Avenue (Block 1790, Lots 1, 3, 5, 6, 8, 12, 13, 20, 24, 25, 26-31, 40, 41, 44-46, 49, and 101); 2321 3rd Avenue (Block 1791, Lot 1); 2469 2nd Avenue (Block 1791, Lot 25); and 230 East 127th Street (Block 1791, Lot 34), Sites 13A, 12, 8A, and 9 of the Harlem-East Harlem Urban Renewal Area, as an Urban Development Action Area; and
  - b) an Urban Development Action Area Project for such area; and
- 2)pursuant to Section 197-c of the New York City Charter for the disposition of such property to a developer selected by HPD;

to facilitate development of a mixed use project, tentatively known as the East 125th Street Development, with residential, retail and publicly accessible open space.

**CD 11** 

No. 3

IN THE MATTER OF an application submitted by the Department of Housing Preservation and Development (HPD) pursuant to Section 505 of Article 15 of the General Municipal (Urban Renewal) Law of New York State and Section 197-c of the New York City Charter for the 15th amendment to the Harlem East Harlem Urban Renewal Plan for the Harlem East Harlem Urban Renewal Area, Community District 11, Borough of Manhattan.

The proposed Plan changes the designated land uses of Sites 8A, 9, 12, and 13A; removes a density restriction; updates the timetable for the implementation of the plan; extends the expiration date; and adds Block 1790, Lots 8 and 46, and Block 1791, Lots 25 and 34 as properties to be acquired. These changes will facilitate the development of the East 125th Street Development Project.

#### No. 4

#### C 080333 ZMM

C 080332 HUM

**CD 11 IN THE MATTER** an application submitted by the Department of Housing Presevation and Development pursuant to Sections 197-c and 201 of the New York City Charter for an amendment of the Zoning Map, Section Nos. 6a & 6b:

1. changing from an R7-2 District to a C6-3 District property bounded by East 127th Street, a line 250 feet westerly of Second Avenue, a line midway between East 126th Street and East 127th Street, Second Avenue, East 126th Street, and Third

#### NOTICE

On Wednesday, July 23, 2008, at 10:00 A.M., in Spector Hall, at the Department of City Planning, 22 Reade Street, in Lower Manhattan, a public hearing is being held by the Office of the Deputy Mayor for Economic Development and Rebuilding in conjunction with the above ULURP hearing to receive comments related to a Draft Environmental Impact Statement (DEIS) concerning modifications and amendments to the Harlem-East Harlem Urban Renewal Plan, including a UDAAP and land disposition; amendments to the zoning map to change C4-4, R7-2, M1-2 to C6-3 districts; and a certification regarding a transit easement volume; to facilitate the development of a hotel, affordable housing and parking within the area generally bounded by East 125th Street, 2nd Avenue, East 127th Street, and 3rd Avenue.

This hearing is being held pursuant to the State **Environmental Quality Review Act (SEQRA) and City** Environmental Quality Review (CEQR), CEQR No. 07DME025M.

#### No. 5 **DELURY SQUARE PARK**

C 080336 MMM **CD** 1 IN THE MATTER OF an application, submitted by the Department of Parks and Recreation, pursuant to Sections 197-c and 199 of the New York City Charter and Section 5-430 et. seq. of the New York City Administrative Code, for an amendment to the City Map involving:

- the elimination, discontinuance and closing of a portion of Fulton Street, and John DeLury Sr. Plaza;
- the establishment of DeLury Square Park; •
- the adjustment of grades necessitated thereby; and .
- any acquisition or disposition of real properties related thereto,

in accordance with Map No. 30224 dated May 1, 2008, and signed by the Borough President.

#### **BOROUGH OF QUEENS** Nos. 6 & 7 **BUDGET RENT-A-CAR**

No. 6

CD 3 C 060466 MMQ IN THE MATTER OF an application, pursuant to Sections 197-c and 199 of the New York City Charter and Section 5-430 et. seq. of the New York City Administrative Code by GTJ Co., Inc., for an amendment to the City Map involving

- the elimination, discontinuance and closing of 88th . Street between 23rd Avenue and 24th Avenue and portions of 24th Avenue between 88th Street and 90th Place;
- the delineation of a Permanent Sewer Easement; •
- . the adjustment of grades necessitated thereby; and
- any acquisition or disposition of real properties related thereto,

in accordance with Map No. 4994 dated May 2, 2007, and signed by the Borough President.

#### No. 7

CD 3 C 060467 ZMQ IN THE MATTER OF an application submitted by GTJ Co., Inc. pursuant to Sections 197-c and 201 of the New York City Charter for an amendment of the Zoning Map, Section No. 9c:

- 1. changing from an R3-2 District to a C4-1 District property bounded by a line 320 feet northerly of the former centerline of 24th Avenue\*, 89th Street, the centerline of former 24th Avenue\*, and a line 140 feet westerly of 89th Street; and
- changing from a C4-2 District to a C4-1 District 2. property bounded by a line 320 feet northerly of the former centerline of 24th Avenue\*, a line 140 feet westerly of 89th Street, the centerline of former 24th Avenue\*, and a line 100 feet easterly of the former 88th Street\*.

as shown on a diagram (for illustrative purposes) dated March 24, 2008.

\* Note: 24th Avenue and 88th Street are proposed to be demapped under a concurrent related application C 060466 MMQ for a change in the City Map.

110. 9

northeasterly of Parsons Boulevard, Beech Avenue, a line 460 feet southwesterly of 147th Street, the southeasterly street line of Ash Avenue, 147th Street, a line 125 feet southeasterly of Sanford Avenue, 149th Street, Beech Avenue, a line midway between 149th Street and 149th Place, a line 125 feet southeasterly of Sanford Avenue, a line 115 feet southwesterly of Murray Street, Sanford Avenue, a line midway between 155th Street and 156th Street, Beech Avenue, 156th Street, 45th Avenue, a line perpendicular to the southeasterly street line of 45th Avenue distance 150 feet northeasterly (as measured along the street line) from the point of intersection of the southeasterly street line of 45th Avenue and the northeasterly street line of Parsons Boulevard, Parsons Boulevard, a line midway between 45th Avenue and Georgia Road, a line 320 feet northeasterly of Burling Street, 45th Avenue, Parsons Boulevard, Delaware Avenue, Burling Street, a line 380 feet southeasterly of Cherry Avenue, a line midway between Smart Street and Bowne Street, Cherry Avenue, and Bowne Street;

changing from an R3-2 District to an R4 District property bounded by Franklin Avenue, Parsons Boulevard, a line 125 feet northwesterly of Beech Avenue, a line 460 feet southwesterly of 147th Street, Beech Avenue, a line 100 feet northeasterly of Parsons Boulevard, a line midway between Cherry Avenue and Delaware Avenue, Parsons Boulevard, Beech Avenue, and a line 80 feet southwesterly of Parsons Boulevard;

5.

6.

7.

8.

9.

12.

changing from an R3-2 District to an R4A District property bounded by Sanford Avenue,156th Street, Beech Avenue, and a line midway between 155th Street and 156th Street;

changing from an R3-2 District to an R4-1 District property bounded by:

- Sanford Avenue, a line 115 feet a. southwesterly of Murray Street, a line 125 feet southeasterly of Sanford Avenue, a line midway between 149th Street and 149th Place, Beech Avenue, 149th Street, a line 125 feet southeasterly of Sanford Avenue, and 147th Street; and
- b. Cherry Avenue, a line midway between Smart Street and Bowne Street, a line 380 feet southeasterly of Cherry Avenue, Burling Street, 45th Avenue, and Robinson Street;
- changing from an R3-2 District to an R6A District property bounded by Ash Avenue, 147th Street, the southeasterly street line of Ash Avenue, a line 460 feet southwesterly of 147th Street, a line 125 feet northwesterly of Beech Avenue, and Parsons Boulevard;
- changing from an R6 District to an R6A District property bounded by Sanford Avenue, 147th Street, Ash Avenue, Parsons Boulevard, a line midway between Sanford Avenue and Franklin Avenue, and Bowne Street;
- changing from an R6 District to an R7-1 District 10. property bounded by Elder Avenue, Kissena Boulevard, 45th Avenue, and Colden Street;
- 11. changing from an R7-1 District to an R7B District property bounded by Franklin Avenue, Bowne Street, Cherry Avenue, Robinson Street, a line 250 feet southeasterly of Cherry Avenue, a line 100 feet southwesterly of Union Street, a line 100 feet southeasterly of Cherry Avenue, and a line 150 feet northeasterly of Kissena Boulevard;
  - establishing within a proposed R3X District a C1-3 District bounded by:
    - Franklin Avenue, a line 100 feet a. northeasterly of Bowne Street, Ash Avenue, and Bowne Street; and
    - b. Elm Avenue, a line 150 feet northeasterly of 147th Street, 45th Avenue, a line 100 feet northeasterly of Parsons Boulevard, a line midway between 45th Avenue and Hawthorn Avenue, Parsons Boulevard, a

2.	property 125th St and East Third Av King Jr. Avenue, Street/D	g from a C4-4 to District to a C6-3 District bounded by a line midway between East reet/Dr. Martin Luther King Jr. Boulevard t 126th Street, a line 100 feet easterly of venue, East 125th Street/Dr. Martin Luther Boulevard, a line 130 feet easterly of Third a line 75 feet southerly of East 125th r. Martin Luther King Jr. Boulevard, and venue; and	Departn 201 of th	WALDHEIM REZONING C 080457 ZMQ MATTER OF an application submitted by the eent of City Planning pursuant to Sections 197-c and the New York City Charter for an amendment of the Map, Section Nos. 10b, 10c and 10d: eliminating from within an existing R3-2 District a C1-2 District bounded by Franklin Avenue, a line 150 feet northeasterly of Bowne Street, Ash Avenue, and Bowne Street;	<ul> <li>13. establishing within a proposed R4-1 District a C1-3 District bounded by a line 100 feet northwesterly of 45th Avenue, a line midway between Smart Street and Bowne Street, 45th Avenue, and a line midway between Bowne Street and Robinson Street; and</li> </ul>	
3.	changing	g from an M1-2 District to a C6-3 District bounded by: East 127th Street, Second Avenue, a line midway between East 126th Street and East 127th Street, and a line 250 feet westerly of Second Avenue; and	2. 3.	eliminating from within an existing R3-2 District a C2-2 District bounded by a line 150 feet northwesterly of 45th Avenue, a line midway between Smart Street and Bowne Street, 45th Avenue, and a line midway between Bowne Street and Robinson Street; eliminating from within an existing R7-1 District a	<ul> <li>establishing within a proposed R7B District a C1-3 District bounded by Franklin Avenue, Bowne Street, Ash Avenue, and a line 100 feet southwesterly of Bowne Street;</li> <li>as shown on a diagram (for illustrative purposes only) dated June 2, 2008, and subject to the conditions of CEQR Declaration E-220.</li> </ul>	
as show March 2		East 126th Street, Second Avenue, East 125th Street/Dr. Martin Luther King Jr. Boulevard, a line 100 feet easterly of Third Avenue, a line midway between East 125th Street/Dr. Martin Luther King Jr. Boulevard and East 126th Street, and Third Avenue; and gram (for illustrative purposes only) dated	4.	C1-2 District bounded by Franklin Avenue, Bowne Street, Ash Avenue, and a line 150 feet southwesterly of Bowne Street; changing from an R3-2 District to an R3X District property bounded by a line midway between Sanford Avenue and Franklin Avenue, Parsons Boulevard, Franklin Avenue, a line 80 feet southwesterly of Parsons Boulevard, Beech Avenue, Parsons Boulevard, a line midway between Cherry Avenue and Delaware Avenue, a line 100 feet	Nos. 9 & 10 DUTCH KILLS REZONING No. 9 CD 1 N 080428 ZRG IN THE MATTER OF an application submitted by the Department of City Planning, pursuant to Section 201 of the New York City Charter, for amendments to the Zoning Resolution of the City of New York, concerning Article XI, Chapter 7, (Special Long Island City Mixed Use District), relating to the addition of the Dutch Kills Subdistrict and expansion of the Special Long Island City Mixed Use	-,

District, in Community District 1, Borough of Queens. Matter in <u>underline</u> is new, to be added; Matter in <del>strikeout</del> is to be deleted; Matter with # # is defined in Section 12-10;

\* \*indicates where unchanged text appears in the Zoning Resolution

12-10 DEFINITIONS Special Little Italy District (2/3/77)

\* \* \*

#### Special Long Island City Mixed Use District (7/26/01)

The "Special Long Island City Mixed Use District" is a Special Purpose District designated with the letters "LIC" in which regulations set forth in Article XI, Chapter 7, apply. There are three four special subdistricts within the #Special Long Island City Mixed Use District#: the Hunters Point Subdistrict, the Court Square Subdistrict, and the Queens Plaza Subdistrict and the Dutch Kills Subdistrict. The #Special Long Island City Mixed Use District# and its regulations supplement, modify and supersede those of the districts on which it is superimposed.

Special Lower Manhattan District (8/27/98)

\* \* \* \* \* \* <del>7/26/01</del>

Article XI - Special Purpose Districts

Chapter 7 Special Long Island City Mixed Use District 7/26/01

117-00 GENERAL PURPOSES

The "Special Long Island City Mixed Use District" established in this Resolution is designed to promote and protect the public health, safety and general welfare of the Long Island City community. These general goals include, among others, the following specific purposes, to:

- to support the continuing growth of a mixed residential, commercial and industrial neighborhoods by permitting expansion and new development of residential, commercial, community facility and light manufacturing uses where adequate environmental standards are assured;
- (b) to encourage the development of moderate to high density commercial uses within a compact transitoriented area;
- (c) to strengthen traditional retail streets in Hunters Point by allowing the development of new residential and retail uses;
- (d) encourage the development of affordable housing;
- $(\mathbf{d} \cdot \underline{\mathbf{e}})$  to promote the opportunity for people to work in the vicinity of their residences;

(e-f) to retain jobs within New York City;

- (£ g) to provide an opportunity for the improvement of Long Island City; and
- $(\underline{g}, \underline{h})$  to promote the most desirable use of land and thus conserve the value of land and buildings and thereby protect City tax revenues.

#### <del>7/26/01</del>

117-01

Definitions

Definitions specifically applicable to this Chapter are set forth in this Section. Other defined terms are set forth in Section 12-10 (DEFINITIONS).

Mixed use, building or development

For the purposes of this Chapter, a "mixed use building" or a "mixed use development" shall be any #building# or #development# used partly for #residential use# and partly for #community facility#, #commercial# or #manufacturing use#.

#### Special Long Island City Mixed Use District (repeated from Section 12 10)

(DAMAGE OR DESTRUCTION IN NON-COMPLYING BUILDINGS), when a #building# that existed on October 25, 1995, within the Hunters Point or Court Square Subdistricts, is damaged or demolished by any means, it may be reconstructed to its #bulk# prior to such damage or destruction or to the #bulk# permitted by this Chapter, whichever is greater.

- (b) For #developments# or #enlargements# containing both #residential# and non-#residential uses#, or for changes in #use# that would result in a #building# occupied by #residential# and non-#residential uses#, the #residential use# shall be located on a #story# <u>or #stories#</u> above the highest #story# occupied, in whole or in part, by a non-#residential use#. Non-#residential uses# may, however, be located on the same #story#, or on a #story# higher than that occupied by #residential uses#, provided that the non-#residential uses#:
  - (1) are located in a portion of the #mixed use building# that has separate direct access to the #street# with no access to the #residential# portion of the #building# at any #story#; and
  - (2) are not located directly over any portion of the #building# containing #dwelling units#.
- (c) Regulations relating to #accessory# parking facilities, #public parking lots# and #public parking garages# within the #Special Long Island City
   Mixed Use District# Hunters Point Subdistrict, the Court Square Subdistrict and the Queens Plaza Subdistrict\_are set forth in Article I, Chapter 3 (Comprehensive Off-Street Parking Regulations in Community Districts 1, 2, 3, 4, 5, 6, 7 and 8 in the Borough of Manhattan and in Portions of Community Districts 1 and 2 in the Borough of Queens).
- (d) In the granting of special permits or authorizations within the #Special Long Island City Mixed Use District#, the City Planning Commission may prescribe additional appropriate conditions and safeguards to minimize adverse effects on the character of the surrounding uses.
- (e) Where references are made to #block# numbers within this Chapter, such numbers are to be found on the maps appended to this Chapter.
- (f) In areas within the #Special Long Island City Mixed Use District# that are not within a Subdistrict, the regulations of the underlying zoning district shall apply.

#### <del>7/26/01</del>

117-03 District Plan and Maps

The regulations of this Chapter implement the #Special Long Island City Mixed Use District# Plan.

The District Plan includes the following maps in Appendices A, B and C:

- Appendix A Map of the #Special Long Island City Mixed Use District# and Subdistricts
- Appendix B Court Square Subdistrict Plan Map and Description of Improvements
- Appendix C Queens Plaza Subdistrict Plan Maps:
  - Map 1 Designated Districts within the Queens Plaza Subdistrict

Map 2 - Ground Floor Use and Frontage

Map 3 - Sidewalk Widening, Street Wall Location and Ground Floor Use<u>.</u>

The maps are hereby incorporated and made part of this Resolution for the purpose of specifying locations where the special regulations and requirements set forth in the text of Appendix C of this Chapter. Special regulations set forth in Sections 117-50 through 117-57, inclusive, shall apply to the Queens Plaza Subdistrict <del>and shall supplement or supersede</del> the provisions of Sections 117-00 through 117-03, inclusive.

<u>Sections 117-60 through 117-64, inclusive, shall apply to the Dutch Kills Subdistrict.</u>

<u>117-05</u>

Applicability of Article I, Chapter 1

Within the #Special Long Island City Mixed Use District#, Section 11-15 (Environmental Requirements) shall apply, except that prior to issuing a building permit for any #development#, or for an #enlargement#, #extension# or a change of #use#, on a lot that has an (E) designation for potential hazardous material contamination, or noise or air quality impacts, the Department of Buildings shall be furnished with a report from the Department of Environmental Protection of the City of New York stating:

- (a) in the case of an (E) designation for potential hazardous material contamination, that environmental requirements related to the (E) designation have been met for that lot; or
- (b) in the case of an (E) designation for noise or air quality impacts, that the plans and drawings for such #development# or #enlargement# will result in compliance with the environmental requirements related to the (E) designation.

\* \* \* <u>117-60</u> <u>DUTCH KILLS SUBDISTRICT</u>

In the #Special Long Island City Mixed Use District#, the special regulations of Sections 117-60 through 117-64, inclusive, shall apply within the Dutch Kills Subdistrict.

<u>117-61</u> <u>General Provisions</u>

In specified areas of the Dutch Kills Subdistrict of the #Special Long Island City Mixed Use District#, an M1 District is paired with a #Residence District#. For the purposes of Section 117-60, inclusive, regulating the Dutch Kills Subdistrict, such #Residence# and M1 Districts are referred to as the "designated districts." The designated districts within the Dutch Kills Subdistrict are indicated on the #zoning map# and are as follows:

<u>M1-2/R5B</u>
<u>M1-2/R5D</u>
<u>M1-2/R6A</u>
<u>M1-3/R7X</u>

The special provisions of Article XII, Chapter 3, of the #Special Mixed Use District# shall apply to the designated districts within the Dutch Kills Subdistrict except where modified by the provisions of the Subdistrict , and shall supplement or supersede the provisions of the underlying designated #Residence# or M1 District, as applicable.

<u>117-62</u> Special Use Regulations

In the Dutch Kills Subdistrict, the provisions of Section 42-12 (Use Groups 3A, 6A, 6B, 6D, 6F, 7B, 7C, 7D, 7E, 8, 9B, 9C, 10A, 10B, 10C, 11, 12A, 12C, 12D, 12E, 13, 14 and 16) shall be modified to permit food stores, including supermarkets, grocery stores or delicatessen stores, without limitation as to #floor area# per establishment.

<u>117-63</u> Special Bulk Regulations in the Designated Districts

Maximum #floor area ratio#, #lot coverage# and #street wall# provisions in the designated districts are modified as set forth in Sections 117-631 through 117-633, inclusive.

#### <u>117-631</u>

(c)

(2)

Floor area ratio and lot coverage modifications

(a) In the Dutch Kills Subdistrict, the #floor area# of a #building# shall not include floor space used for #accessory# off-street parking spaces provided in any #story# located not more than 33 feet above #curb level#, in any #building#, except where such

The "Special Long Island City Mixed Use District" is a Special Purpose District designated with the letters "LIC" in which regulations set forth in Article XI, Chapter 7, apply. There are three special subdistricts within the #Special Long Island City Mixed Use District#: the Hunters Point Subdistrict, the Court Square Subdistrict, and the Queens Plaza Subdistrict. The #Special Long Island City Mixed Use District# and its regulations supplement, modify and supersede those of the districts on which it is superimposed.

#### 7/26/01

117-02 General Provisions

In harmony with the general purposes and content of this Resolution and the general purposes of the #Special Long Island City Mixed Use District#, the regulations of the #Special Long Island City Mixed Use District# shall apply to all #developments#, #enlargements#, alterations and changes of #use# within the #Special Long Island City Mixed Use District#, except as otherwise provided in this Chapter. The regulations of all other Chapters of this Resolution are applicable except as modified, supplemented or superseded by the provisions of this Chapter. In the event of a conflict between the provisions of this Chapter and other regulations of this Resolution, the provisions of this Chapter shall control.

(a) Notwithstanding the provisions of Section 54-40

this Chapter apply.

#### <del>8/12/04</del>

117-04 Subdistricts

In order to carry out the purposes and provisions of this Chapter, three four subdistricts are established within the #Special Long Island City Mixed Use District#. In each of these subdistricts certain special regulations apply that do not apply <u>elsewhere</u> within the remainder of the #Special Long Island City Mixed Use District# and supplement or supersede the provisions of Sections 117-00 through 117-03, inclusive. The Special District and Subdistricts are shown in Appendix A of this Chapter.

Special regulations set forth in Sections 117-10 through 117-30, inclusive, shall apply to the Hunters Point Subdistrict and shall supplement or supersede the provisions of Sections 117-00 through 117-08, inclusive.

The Court Square Subdistrict Plan Map is shown in Appendix B of this Chapter. Special regulations set forth in Sections 117-40 through 117-45, inclusive, shall apply to the Court Square Subdistrict and shall supplement or supersede the provisions of Sections 117 00 through 117 03, inclusive.

The Queens Plaza Subdistrict Plan Maps are included in

#### floor space used for #accessory parking# is contained within a #public parking garage#.

#### (b) M1-2/R5B Designated District

The maximum #floor area ratio# for #residential use# shall be 1.65. The maximum #lot coverage# for a #residential building# shall be 60 percent on an #interior lot# or #through lot# and 80 percent on a #corner lot#.

#### M1-3/R7X Designated District

(1) Inclusionary Housing Program

Where the designated district is M1-3/R7X within the Dutch Kills Subdistrict, such district shall be an #Inclusionary Housing designated area# pursuant to Section 12-10 (Definitions), for the purpose of making the Inclusionary Housing Program regulations of Section 23-90 (Inclusionary Housing Program), inclusive, applicable as modified within the Special District.

<u>Maximum floor area ratio</u> <u>Within such #Inclusionary Housing</u> <u>designated area#, the maximum #floor</u> <u>area ratio# for any #building# containing</u> <u>a #residential use# shall not exceed the</u>

#### THE CITY RECORD

base #floor area ratio# of 3.75, except that such base #floor area ratio# may be increased to the maximum #floor area ratio# of 5.0 as set forth in Section 23-942 through the provision of #lower income housing#, pursuant to the provisions relating to #Inclusionary Housing designated areas# in Section 23-90 (INCLUSIONARY HOUSING).

117-632 Street wall location

In the Dutch Kills Subdistrict, the #street wall# of any #residential# or #mixed use development# or #enlargement# shall be located no closer to nor further from the #street line# than the #street wall# of an adjacent existing #building#. For all #zoning lots#, the #street wall# of a #building# need not be located further from the #street line# than 15 feet.

117-633

Maximum street wall height

In M1-2/R5B designated districts, for #residential buildings#, the maximum height of a #street wall# above the #base plane# shall be 33 feet or three #stories#, whichever is less.

#### 117-634

Maximum building height for mixed use buildings in designated R5 Districts

The provisions regarding the maximum height of #mixed use buildings# within 25 feet of a #street line#, as set forth in Section 123-661 (Mixed use buildings in Special Mixed Use Districts with R3, R4 or R5 District designations), shall be modified in the Dutch Kills Subdistrict, where the designated Residence District is an R5 District, as follows:

- In designated R5B Districts, no #building or other (a) structure# shall exceed a height of 33 feet within 25 feet of a #street line#;
- <u>(b)</u> In designated R5D Districts, no #building or other structure# shall exceed a height of 40 feet within 25 feet of a #street line#.

117-64

Special Parking Regulations

The provisions of Section 123-70 (Parking and Loading) and the underlying #accessory# off-street parking and loading regulations for the designated districts, are modified as follows:

- <u>(a)</u> Commercial and community facility uses
  - (1) The #accessory# off- street parking and loading requirements of a C8-2 District, as set forth in Article III, Chapter 6, shall apply to all #commercial# and #community facility uses#, except that this modification shall not apply to #uses# listed in Use Group 5. The #accessory# off- street parking and loading requirements applicable to the designated M1 District set forth in Article IV, Chapter 4, and Section 123-70 shall apply to Use Group 5.
  - (2)For Use Group 5 #uses#, the provisions of Section 44-23 (Waiver of Requirements for Spaces Below Minimum Number) shall be modified as follows: the maximum number of #accessory# offstreet parking spaces for which requirements are waived shall be 5spaces.
- (b) Residential uses

(3)

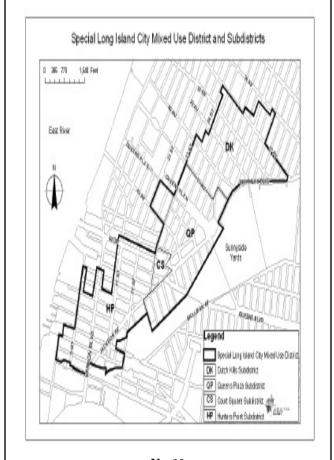
The provisions of Section 25-241 (Reduced (1)requirements) shall not apply in the designated M1-3/R7X District.

25-633 (Prohibition of curb cuts in certain districts) shall not apply.

#### APPENDIX A

**CD** 1

Special Long Island City Mixed Use District and Subdistricts (Proposed Text Map)



#### No. 10 C 080429 ZMQ

IN THE MATTER OF an application submitted by the Department of City Planning pursuant to Sections 197-c and 201 of the New York City Charter for an amendment of the Zoning Map, Section Nos. 9b:

- changing from an M1-3D District to an M1-2 1. District property bounded by a line 100 feet southwesterly of 37th Avenue, a line 100 feet southeasterly of 24th Street, a line 100 feet southwesterly of 39th Avenue, 24th Street, a line 100 feet northeasterly of 40th Avenue, 23rd Street, 39th Avenue, and 24th Street;
- 2. changing from an M1-1 District to an M1-2/R5B District property bounded by 36th Avenue, 33rd Street, a line 200 feet southwesterly of 36th Avenue, a line midway between 32nd Street and 33rd Street, a line 150 feet northeasterly of 37th Avenue, and a line midway between 31st Street and 32nd Street;
- 3. changing from an M1-1 District to an M1-2/R6A District property bounded by a line 100 feet southwesterly of 36th Avenue, a line midway between 31st Street and 32nd Street, a line 150 feet northeasterly of 37th Avenue, a line midway between 32nd Street and 33rd Street, a line 200 feet southwesterly of 36th Avenue, 33rd Street, 37 Avenue, 29th Street, a line 460 feet southwesterly of 36th Avenue, and a line midway between 30th Street and 31st Street;
- changing from an M1-3D District to an M1-2/R5B 4. District property bounded by:
  - a line 100 feet southwesterly of 37th a. Avenue, 29th Street, a line 100 feet northeasterly of 38th Avenue, and a line 100 feet northwesterly of 27th Street;
  - a line 100 feet southwesterly of 38th b. Avenue, a line midway between 29th Street and 30th Street, a line 100 feet northeasterly of 39th Avenue, and a line midway between Crescent Street and 27th Street;

c.

5.

a line 100 feet southwesterly of 37th Avenue, a line 100 feet northwesterly of 27th Street, a line 100 feet northeasterly of 38th Avenue, and a line 100 feet southeasterly of 24th Street; and

a.

b.

6.

7.

8.

1.

2.

by a line 100 feet southwesterly of  $38 \mathrm{th}$ Avenue, a line midway between Crescent Street and 27th Street, a line 100 feet northeasterly of 39th Avenue, a line midway between 29th Street and 30th Street, a line 100 feet southwesterly of 38th Avenue, a line midway between 30th Street and 31st Street, 39th Avenue, a line midway between 29th Street and 30th Street and its southwesterly prolongation, 40th Road, 29th Street, a line 100 feet southwesterly of 40th Avenue, a line midway between Crescent Street and 27th Street, a line 100 feet northeasterly of 41st Avenue, a line midway between Crescent Street and 24th Street, a line 100 feet southwesterly of 40th Avenue, 23rd Street, a line 100 feet northeasterly of 40th Avenue, and a line 100 feet southeasterly of 24th Street; and excluding the area bounded by a line 100 feet southwesterly of 39th Avenue, a line 100 feet northwesterly of 29th Street, a line 100 feet northeasterly of 40th Avenue, and a line midway between 27th Street and Crescent Street;

changing from an M1-3D District to an M1-2/R6A District property bounded by:

- 37th Avenue, 34th Street, a line 100 feet a. southwesterly of 38th Avenue, a line midway between 31st Street and 32nd Street, 39th Avenue, a line midway between 30th Street and 31st Street, a line 100 feet southwesterly of 38th Avenue, a line 100 feet southeasterly of 24th Street, a line 100 feet northeasterly of 38th Avenue, 29th Street, a line 100 feet southwesterly of 37th Avenue, and 24th Street; and
- b. a line 100 feet northeasterly of 41st Avenue, 29th Street, 41st Avenue, and 23rd Street:
- changing from an M1-3D District to an M1-3/R7X District property bounded by 37th Avenue, the northerly centerline prolongation of Standard Lane, Northern Boulevard, 40th Road, a line midway between 29th Street and 30th Street and its southwesterly prolongation, 39th Avenue, a line midway between 31st Street and 32nd Street, a line 100 feet southwesterly of 38th Avenue, and 34th Street; and
- establishing a Special Long Island City District (LIC) bounded by 36th Avenue, 33rd Street, 37th Avenue, the northerly centerline prolongation of Standard Lane, Northern Boulevard, 40th Road, 29th Street, 41st Avenue, 23rd Street, a line 100 feet northeasterly of 40th Avenue, 24th Street, a line 100 feet southwesterly of 39th Avenue, a line  $100 \; {\rm feet} \; {\rm southeasterly} \; {\rm of} \; 24 {\rm th} \; {\rm Street}, \; {\rm a} \; {\rm line} \; 100 \; {\rm feet}$ southwesterly of 37th Avenue, 24th Street, 37th Avenue, 29th Street, a line 460 feet southwesterly of 36th Avenue, a line midway between 30th Street and 31st Street, a line 100 feet southwesterly of 36th Avenue, and a line midway between 32nd Street and 33rd Street;

as shown on a diagram (for illustrative purposes only) dated May 19, 2008, and subject to the conditions of CEQR Declaration E-218.

#### NOTICE

On Wednesday, July 23, 2008, at 10:00 A.M., in Spector Hall, at the Department of City Planning, 22 Reade Street, in Lower Manhattan, a public hearing is being held by the City Planning Commission in conjunction with the above ULURP hearing to receive comments related to a Draft Environmental Impact Statement (DEIS) concerning zoning map amendments affecting all or portions of 40 blocks in Dutch Kills neighborhood of Queens Community District 1. The proposed zoning map amendments would create the Dutch Kills Subdistrict within the Special Long Island **City Mixed-Use District and establish Inclusionary** Housing provisions for an area along Northern Boulevard proposed for an M1-3/R7X District:

- In the applicable designated #Residence (2)Districts#, the provisions of Section 25-26 (Waiver of Requirements for Small Number of Spaces) are modified as follows:
  - i) in the designated M1-2/R6A and M1-3/R7X Districts, the provisions of Section 25-26 shall only apply to #zoning lots# existing both on (date of amendment adoption) and on the date of application for a building permit.
  - for all new #residential ii) developments# or #enlargements# in the designated M1-3/R7X District, the maximum number of #accessory# off-street parking spaces for which requirements are waived shall be five spaces.
  - Where the designated district is a M1-2/R5B District, the provisions of Section

- a line 100 feet southwesterly of 39th Avenue, a line midway between 24th Street and Crescent Street, a line 100 feet northeasterly of 40th Avenue, and 24th Street:
- d. a line 100 feet southwesterly of 39th Avenue, a line 100 feet northwesterly of 29th Street, a line 100 feet northeasterly of 40th Avenue, and a line midway between 27th Street and Crescent Street;
- a line 100 feet southwesterly of 40th e. Avenue, a line midway between 24th Street and Crescent Street, a line 100 fee northeasterly of 41st Avenue, and 23rd Street; and
- f. a line 100 feet southwesterly of 40th Avenue, 29th Street, a line 100 feet northeasterly of 41st Avenue, and a line midway between 27th Street and Crescent Street:
- changing from an M1-3D District to an M1-2/R5D District property bounded by:

This hearing is being held pursuant to the State Environmental Quality Review Act (SEQRA) and City Environmental Quality Review (CEQR), CEQR No. 08DCP021Q.

# No. 11 LAURELTON REZONING C 080462 ZMQ

CD 13 **IN THE MATTER OF** an application submitted by the Department of City Planning pursuant to Sections 197-c and 201 of the New York City charter for an amendment of the Zoning Map, Section Nos. 19a, 19b and 19c:

eliminating from an existing R3-2 District a C1-2 District bounded by 225th Street, a line 150 feet northeasterly of Merrick Boulevard, a northwesterly service road of Laurelton Parkway, and a line 150 feet southwesterly of Merrick Boulevard:

eliminating from an existing R3-2 District a C2-2 District bounded by:

a line 100 feet northeasterly of 141st a. Avenue, 225th Street, 141st Road, 224th Street, Prospect Court, a line 150 feet northwesterly of 224th Street, 141st Avenue, and 224th Street; and

- 143rd Road, a line 150 feet southeasterly b. of Springfield Boulevard, 144th Avenue, North Conduit Avenue, and Springfield Boulevard:
- changing from an R3-2 District to an R2 District 3. property bounded by:
  - a line 75 feet northeasterly of 133rd a. Avenue, a line midway between 225th Street and 226th Street, 133rd Avenue, and 224th Street:
  - b. a line 150 feet northeasterly of Merrick Boulevard, a line midway between Francis Lewis Boulevard and 231st Street, a line 100 feet northeasterly of Merrick Boulevard, 229th Street, a line 95 feet northeasterly of Merrick Boulevard, 228th Street, a line 100 feet northeasterly of Merrick Boulevard, and 225th Street;

8.

9.

- a line 100 feet southwesterly of 135th c. Avenue, 224th Street, 137th Avenue, 224th Street, a line 100 feet northeasterly of 141st Avenue, 225th Street, a line 80 feet northeasterly of 141st Avenue, 224th Street, Carson Street, a line midway between 222nd Street and 223rd Street, 139th Avenue, 222nd Street, a line 100 feet northeasterly of 139th Avenue, a line midway between 222nd Street and 223rd Street, 138th Avenue, the southwesterly prolongation of the southeasterly street line of 223rd Street, 137th Avenue, and 223rd Street:
- a line 100 feet northeasterly of 137th d. Avenue, 226th Street, 137th Avenue, and 225th Street: and
- 141st Avenue, 226th Street, Mentone e. Avenue, and 225th Street;
- changing from a C8-1 District to an R2 District 4. property bounded by a line 150 feet northeasterly of Merrick Boulevard, 225th Street, a line 100 feet northeasterly of Merrick Boulevard, and a line midway between 222nd Street and 223rd Street;
- 5. changing from an R2 District to an R2A District property bounded by:
  - 121st Street, Laurelton Parkway, 131st a. Avenue and its southeasterly centerline prolongation, 232nd Street, a line 140 feet southwesterly of 131st Avenue, a line 90 feet southeasterly of 233rd Street, 133rd Avenue, a line 50 feet southeasterly of 234th Street, a line 150 feet northeasterly of Merrick Boulevard, 234th Street, the northwesterly prolongation of the southwesterly street line of 133rd Road, a line 80 feet southeasterly of 233rd Street, a line 150 feet northeasterly of Merrick Boulevard, a line midway between Francis Lewis Boulevard and 231st Street, 133rd Avenue, a line midway between Francis Lewis Boulevard and 230th Street, a line 330 feet northeasterly of 133rd Avenue, a line midway between 229th Street and 230th Street, 130th Avenue, 224th Street, 131st Avenue, 223rd Street, a line 100 feet southwesterly of 131st Avenue, a line midway between 222nd Street and 223rd Street, a line 100 feet northeasterly of 133rd Avenue, 223rd Street, a line 100 feet southwesterly of 133rd Avenue, a line midway between 222nd Street and 223rd Street, a line 150 feet northeasterly of Merrick Boulevard, 220th Street, 133rd Avenue, a line midway between 220th Street and 221st Street, a line 100 feet southwesterly of 131st Avenue, 220th Street, 131st Avenue, Springfield Boulevard, a northeasterly boundary line of Montefiore Cemetery, the southwesterly prolongation of a line midway between 227th Street and 228th Street, and Francis Lewis Boulevard; and
    - 137th Avenue, Francis Lewis Boulevard, 230th Place, a line 100 feet northeasterly of 141st Avenue, a line midway between 229th Street and 230th Street, a line 100 feet southwesterly of 139th Avenue, 228th Street, a line 100 feet northeasterly of 139th Avenue, a line midway between 228th Street and 229th Street, a line 100 feet southwesterly of 138th Avenue, 229th Street, 138th Avenue, 227th Street, a line 100 feet northeasterly of 138th Avenue, and a line midway between 225th Street and 226th Street;

prolongation of the southeasterly street line of 223rd Street, 138th Avenue, a line midway between 222nd Street and 223rd Street, a line 100 feet northeasterly of 139th Avenue, 222nd Street, 139th Avenue, a line midway between 222nd Street and 223rd Street, Carson Street, a line 100 feet northwesterly of 222nd Street, 138th Avenue, a line 100 feet southeasterly of 220th Place, 137th Road, and 220th Place:

a.

b.

13.

14.

15.

16.

- changing from a C8-1 District to an R2A District 7. property bounded by a line 150 feet northeasterly of Merrick Boulevard, a line midway between 222nd Street and 223rd Street, a line 100 feet northeasterly of Merrick Boulevard, and 220th Street:
  - changing from an R3-2 District to an R3-1 District property bounded by:
    - a line 100 feet southwesterly of Merrick a. Boulevard, 229th Street, a line 95 feet southwesterly of Merrick Boulevard, 230th Street, 135th Avenue, and a line midway between 228th Street and 229th Street; and
    - b. 135th Avenue, a line midway between 228th Street and 229th Street, a line 100 feet southwesterly of 135th Avenue, a line midway between 227th Street and 228th Street, a line 120 feet southwesterly of 135th Avenue, and a line midway between 226th Street and 227th Street;
  - changing from an R2 District to an R3-2 District property bounded by:
    - 131st Avenue and its southeasterly a. centerline prolongation, Laurelton Parkway, Merrick Boulevard, a northwesterly service road of Laurelton Parkway, a line 150 feet northeasterly of Merrick Boulevard, a line 50 feet southeasterly of 234th Street, 133rd Avenue, a line 90 feet southeasterly of 233rd Street, a line 140 feet southwesterly of 131st Avenue, and 232nd Street; and
    - the northwesterly prolongation of the b. southwesterly street line of 133rd Road, 234th Street, and a line 150 feet northeasterly of Merrick Boulevard;
- changing from an R3-2 District to an R3A District 10. property bounded by:
  - Springfield Boulevard, 135th Avenue, a a. line 100 feet southeasterly of Springfield Boulevard, a line midway between 134th Road and 135th Avenue, a line 200 feet southeasterly of Springfield Boulevard, 134th Road, 217th Street, a line 175 feet southwesterly of Merrick Boulevard, a line 100 feet northwesterly of 218th Street, a line 150 feet southwesterly of Merrick Boulevard, 222nd Street, 134th Road, 223rd Street, a line 150 feet southwesterly of Merrick Boulevard, 225th Street, a line 100 feet southwesterly of Merrick Boulevard, 227th Street, a line 95 feet northeasterly of 135th Avenue, a line 80 feet southeasterly of 225th Street, a line 100 feet northeasterly of 135th Avenue, 225th Street, a line 75 feet northeasterly of 135th Avenue, 224th Street, a line 100 feet northeasterly of 135th Avenue, the northeasterly centerline prolongation of 223rd Street, 135th Avenue, 218th Street, 137th Avenue, 219th Street, 137th Road, 218th Street, 138th Avenue, and Carson Street: and
    - a line 100 feet southwesterly of Merrick Boulevard, a line 100 feet southeasterly of 234th Street, a line 100 feet northeasterly of 134th Road and its southeasterly prolongation, Laurelton Parkway and its southwesterly centerline prolongation (at North Conduit Avenue), South Conduit Avenue, the southwesterly centerline

b.

11.

- 135 Avenue, 222nd Street, 136th Avenue. a line midway between 221st Street and 222nd Street, a line 100 feet northeasterly of 137th Avenue, 221st Street, 137th Avenue, 220th Place, 137th Road, a line 100 feet southeasterly of 220th Place, 138th Avenue, a line 100 feet northwesterly of 222nd Street, Carson Street, a line 125 feet southeasterly of 219th Street, a line 145 feet southwesterly of 139th Avenue and its southeasterly prolongation, a line 240 feet southeasterly of 219th Street, 140th Avenue and its southeasterly centerline prolongation, a line 110 feet southeasterly of 219th Street. 141st Avenue, a line 300 feet southeasterly of 222nd Street, a line midway between 141st Avenue and 141st Road, a line 175 feet northwesterly of 224th Street, 141st Road, a line 100 feet northwesterly of 224th Street, Prospect Court and its southeasterly centerline prolongation, a line 210 feet southeasterly of 225th Street. North Conduit Avenue, 225th Street, South Conduit Avenue, Springfield Boulevard, a line 120 feet northwesterly of 142nd Road, a line 255 feet northwesterly of 221st Street, Edgewood Avenue, the northeasterly prolongation of a line 80 feet northwesterly of 221st Street, the southwesterly boundary line of the Long Island Rail Road (Montauk Division) rightof-way, a line 140 feet northwesterly of 222nd Street, 141st Road, a line 100 feet northwesterly of 219th Street, a line 150 feet easterly of Springfield Boulevard. a line 100 feet northeasterly of 138th Road, Carson Street, 138th Avenue, 218th Street, 137th Road, 219th Street, 137th Avenue, and 218th Street; and
- a line 100 feet southwesterly of Merrick Boulevard, a line midway between 228th Street and 229th Street, 135th Avenue, a line midway between 226th Street and 227th Street, a line 120 feet southwesterly of 135th Avenue, a line midway between 227th Street and 228th Street, a line 100 feet southwesterly of 135th Avenue, a line midway between 228th Street and 229th Street, 135th Avenue, a line midway between 229th Street and 230th Street, a line 100 feet northeasterly of 137th Avenue, 225th Street, 137th Avenue, 224th Street, a line 290 feet southwesterly of 135th Avenue, a line midway between 225th Street and 226th Street, 135th Avenue, a line 80 feet southeasterly of 225th Street, a line 95 feet northeasterly of 135th Avenue, and 227th Street:
- changing from an R2 District to an R4B District property bounded by:
  - 130th Avenue, a line midway between a. 227th Street and 228th Street. a line 225 feet southwesterly of 130th Avenue, and a line midway between 226th Street and 227th Street:
  - a line 100 feet northeasterly of 141stb. Avenue, a line midway between 227th Street and 228th Street, 141st Avenue, and 226th Street; and
  - a line 100 feet northeasterly of 141st c. Avenue, 230th Place, and 141st Avenue. and a line midway between 228th Street and 229th Street:

changing from an R3-2 District to an R4B District property bounded by:

- 130th Avenue, a line midway between a. 226th Street and 227th Street, 133rd Avenue, a line midway between 225th Street and 226th Street, a line 75 feet northeasterly of 133rd Avenue, and 224th Street: and
- b.

141st Avenue, a line 100 feet southeasterly of 228th Street, Mentone Avenue, a line perpendicular to the southwesterly street

6. changing from an R3-2 District to an R2A District property bounded by:

b.

- a line 150 feet northeasterly of Merrick a. Boulevard, a line 80 feet southeasterly of 233rd Street, a line 100 feet northeasterly of Merrick Boulevard, and a line midway between Francis Lewis Boulevard and 231st Street:
- b. a line 150 feet northeasterly of Merrick Boulevard, a line 50 feet southwesterly of 234th Street, a line 100 feet southwesterly of 133rd Road, and 234th Street;
- a line 100 feet northeasterly of 137th c. Avenue, 230th Street, 137th Avenue, and 226th Street; and
- d. 137th Avenue, the southwesterly

prolongation of 230th Place, the northeasterly boundary line of the Long Island Rail Road (Montauk Division) rightof-way, a line perpendicular to the southwesterly street line of Mentone Avenue distant 325 feet southeasterly (as measured along the street line) from the point of intersection of the southwesterly street line of Mentone Avenue and the southeasterly street line of 225th Street, Mentone Avenue, a line 100 feet southeasterly of 228th Street, 141st Avenue, 230th Place, Francis Lewis Boulevard, 137th Avenue, 230th Street, a line 100 feet northeasterly of 137th Avenue, a line midway between 229th Street and 230th Street, 135th Avenue, and 230th Street:

- changing from a C8-1 District to an R3A District property bounded by a line 100 feet northeasterly of 219th Street, a line 125 feet southwesterly of Merrick Boulevard, a line 100 feet northeasterly of 220th Street, a line 100 feet southwesterly of Merrick Boulevard, 221st Street, a line 140 feet southwesterly of Merrick Boulevard, 222nd Street, a line 100 feet southwesterly of Merrick Boulevard, 223rd Street, 134th Road, 222nd Street, and a line 150 feet southwesterly of Merrick Boulevard;
- 12.changing an R3-2 District to an R3X District property bounded by:

- line of Mentone Avenue distant 325 feet southeasterly (as measured along the street line) from the point of intersection of the southwesterly street line of Mentone Avenue and the southeasterly street line of 225th Street, a northeasterly boundary line of the Long Island Rail Road (Montauk Division) right-of-way, 225th Street, Mentone Avenue, and 226th Street;
- changing from an R2 District to an R5D District property bounded by 133rd Road, a line 100 feet southeasterly of Springfield Boulevard, a line midway between 133rd Road and Merrick Boulevard, and Springfield Boulevard;
- changing from an R3-2 District to an R5D District property bounded by a line 150 feet southwesterly of Merrick Boulevard and its northwesterly prolongation (at 217th Street), a line 100 feet northwesterly of 218th Street, a line 175 feet southwesterly of Merrick Boulevard, 217th Street, 134th Road, a line 200 feet southeasterly of Springfield Boulevard, a line midway between 134th Road and 135th Avenue, a line 100 feet southeasterly of Springfield Boulevard, 135th Avenue, and Springfield Avenue;
- 17. changing from a C8-1 District to an R5D District property bounded by a line midway between Merrick Boulevard and 133rd Road, 218th Street, 133rd Road, 220th Street, a line 100 feet northeasterly of Merrick Boulevard, 225th Street, a

line 150 feet southeasterly of Merrick Boulevard, 223rd Street, a line 100 feet southwesterly of Merrick Boulevard, 222nd Street, a line 140 feet southwesterly of Merrick Boulevard, 221st Street, a line 100 feet southwesterly of Merrick Boulevard, a line 100 feet northwesterly of Merrick Boulevard, a line 125 feet southwesterly of Merrick Boulevard, a line 100 feet northwesterly of 219th Street, a line 150 feet southwesterly of Merrick Boulevard and its northwesterly prolongation (at 217th Street), and Springfield Boulevard;

- establishing within a proposed R3X District a C1-3  $\,$ 18. District bounded by Springfield Boulevard, a line 60 feet northeasterly of 144th Avenue, a line 75 feet southeasterly of Springfield Boulevard, 144th Avenue, and North Conduit Avenue;
- establishing within an existing R3-2 District a C1-3 19. District bounded by:
  - 225th Street, a line 100 feet northeasterly a. of Merrick Boulevard, 228th Street, a line 95 feet northeasterly of Merrick Boulevard, 229th Street, a line 100 feet northeasterly of Merrick Boulevard. 234th Street, a line 100 feet southwesterly of 133rd Road (straight portion) and its southeasterly centerline prolongation, a northwesterly service road of Laurelton Parkway, a line 100 feet northeasterly of 134th Road, a line 100 feet southeasterly of 234th Street, a line 100 feet southwesterly of Merrick Boulevard, 230th Street, a line 95 feet southwesterly of Merrick Boulevard, 229th Street, and a line 100 feet southwesterly of Merrick Boulevard:
  - b.  $224 {\rm th}$  Street, a line 80 feet northeasterly of 141st Avenue, 225th Street, and 141st Avenue;
  - 224th Street, the Long Island Rail Road c.  $(Montauk\ Division)\ right-of-way,\ 225th$ Street, and 141st Road; and
  - 141st Road, 224th Street, Prospect Court, d. and a line 100 feet northwesterly of 224th Street;
- 20.establishing within a proposed R5D District a C2-3  $\,$ District bounded by Springfield Boulevard, 133rd Road, a line 100 feet southeasterly of Springfield Boulevard, a line midway between 133rd Road and Merrick Boulevard, 218th Street, a line 100 feet northeasterly of Merrick Boulevard, 225th Street, a line 100 feet southwesterly of Merrick Boulevard, 222nd Street, a line 140 feet southwesterly of Merrick Boulevard, 221st Street, a line 100 feet southwesterly of Merrick Boulevard, a line 100 feet northwesterly of 220th Street, a line 125 feet southwesterly of Merrick Boulevard, a line 100 feet northwesterly of 219th Street, a line 150 feet southwesterly of Merrick Boulevard, a line 100 feet northwesterly of 218th Street, a line 175 feet southwesterly of Merrick Boulevard, 217th Street, 134th Road, a line 200 feet southeasterly of Springfield Boulevard, a line midway between 134th Road and 135th Avenue, a line 100 feet southeasterly of Springfield Boulevard, and 135th Avenue;

as shown on a diagram (for illustrative purposes only) dated June 2, 2008 and subject to the conditions of CEQR Declaration E-219.

#### BOROUGH OF STATEN ISLAND Nos. 12 & 13 ST. GEORGE REZONING No. 12

#### N 080425 ZRR

**CD** 1 IN THE MATTER OF an application submitted by the Department of City Planning pursuant to Section 201 of the New York City Charter, for amendment of the Zoning Resolution of the City of New York relating to Article I, Chapters 1, 2, 4, 5 and Article 10, Chapter 8 to establish the Special St. George District in Staten Island, CD 1.

#### **Special St. George District**

Matter <u>underlined</u> is new, to be added; 12-10; Matter in strikeout is old, to be deleted; \* \* indicates where unchanged text appears in the Zoning Resolution

#### Special St. George District

The "Special St. George District" is a Special Purpose District designated by the letters "SG" in which special regulations set forth in Article X, Chapter 8, apply. The #Special St. George District# appears on the #zoning maps# superimposed on other districts and its regulations supplement or supersede those of the districts on which it is superimposed.

Special Stapleton Waterfront District

\* \*

#### 14-44

#### **Special Zoning Districts Where Certain Sidewalk Cafes** are Permitted

#Enclosed# or #unenclosed sidewalk cafes# shall be permitted, as indicated, in the following special zoning districts, where allowed by the underlying zoning. #Small sidewalk cafes#, however, may be located on #streets# or portions of #streets# within special zoning districts pursuant to the provisions of Section 14-43 (Locations Where Only Small Sidewalk Cafes Are Permitted).

*	*	*

Staten Island	#Enclosed Sidewalk Cafe#	#Unenclosed Sidewalk Cafe#
South Richmond Development District	Yes	Yes
St. George District	Yes	Yes
Stapleton Waterfront District	Yes	Yes

\* Chapter 5

**Residential Conversion of Existing Non-Residential Buildings** 

#### \* 15-011

Applicability within Special Districts

The provisions of this Chapter shall apply in the #Special Downtown Jamaica District# as modified by Article XI, Chapter 5 (Special Downtown Jamaica District).

The provisions of this Chapter shall apply in the #Special St. George District# as modified by Article X, Chapter 8 (Special St. George District).

#### \* ARTICLE X SPECIAL PURPOSE DISTRICTS

\* \*

All text is new; it is not underlined

#### Chapter 8 **Special St. George District**

108-00 GENERAL PURPOSES

The "Special St. George District" established in this Resolution is designed to promote and protect public health, safety and general welfare. These general goals include among others, the following specific purposes, to:

- build upon St. George's existing strengths as a civic (a) center, neighborhood and transit hub by providing rules that will bolster a thriving, pedestrian friendly business and residence district;
- (b) establish zoning regulations that facilitate continuous ground floor retail and the critical mass needed to attract and sustain a broader mix of uses:
- require a tall, slender building form that capitalizes (c) on St. George's hillside topography and maintains waterfront vistas;
- (d)

In harmony with the general purpose and intent of this Resolution and the general purposes of the #Special St. George District#, the regulations of this Chapter shall apply to all #developments#, #enlargements#, alterations and changes of #use# within the #Special St. George District#. The regulations of all other Chapters of this Resolution are applicable, except as superseded, supplemented or modified by the provisions of this Chapter. In the event of a conflict between the provisions of this Chapter and other regulations of this Resolution, the provisions of this Chapter shall control.

However, the regulations of this Chapter shall not apply to any property that is the subject of a site selection for a court house and public parking garage pursuant to application 080379 PSR. Such property shall be governed by the underlying regulations of this Resolution.

Furthermore, any property that is the subject of a site selection and acquisition for the use of a lot for open parking pursuant to application 080378 PCR may be governed by the regulations of this Chapter or the underlying regulations of this Resolution for a period of two years after (date of enactment). After (date of enactment), such property shall be subject to the regulations of this Chapter.

#### 108-03

#### **District Plan and Maps**

The regulations of this Chapter are designed to implement the #Special St. George District# Plan.

The District Plan includes the following four maps :

Map 1 Special St. George District Plan Map 2 Commercial Streets Map 3 Minimum and Maximum Base Heights Map 4 Tower Restriction Areas

The maps are located in the Appendix to this Chapter and are hereby incorporated and made a part of this Resolution. They are incorporated for the purpose of specifying locations where special regulations and requirements set forth in this Chapter apply.

#### 108-04 **Subdistricts**

In order to carry out the purposes and provisions of this Chapter, the #Special St. George District# shall include two Subdistricts: Subdistrict A (Upland) and Subdistrict B (Waterfront), as shown on Map 1 (Special St George District Plan) in the Appendix to this Chapter.

108-05 **Applicability of District Regulations** 

108-051

#### **Applicability of Article I, Chapter 1**

Within the #Special St. George District#, Section 11-15 (Environmental Requirements) shall apply, except that prior to issuing a building permit for any #development#, or for an #enlargement#, #extension# or a change of #use#, on a lot that has an (E) designation for hazardous material contamination, noise or air quality, the Department of Buildings shall be furnished with a report from the Department of Environmental Protection of the City of New York stating:

- (a) in the case of an (E) designation for hazardous material contamination, that environmental requirements related to the (E) designation have been met for that lot; or
- (b) in the case of an (E) designation for noise or air quality, that the plans and drawings for such #development# or #enlargement# will result in compliance with the environmental requirements related to the (E) designation.

#### 108-052

#### **Applicability of Article 1, Chapter 2**

The definition of "lower density growth management area" in Section 12-10 (DEFINITIONS) shall be modified to exclude all districts within the #Special St George District#.

108-053

**Applicability of Article 1, Chapter 5** 

#### 11-12 **Establishment of Districts**

In order to carry out the purposes and provisions of this Resolution, the following districts are hereby established:

Establishment of the Special South Richmond Development District

In order to carry out the special purposes of this Resolution as set forth in Article X, Chapter 7, the #Special South Richmond Development District# is hereby established.

Establishment of the Special St. George District

In order to carry out the special purposes of this Resolution as set forth in Article X, Chapter 8, the #Special St. George District# is hereby established.

#### 12-10 DEFINITIONS

\* \*

Special South Richmond Development District

- encourage the reuse and reinvestment of vacant office buildings:
- (e) accommodate an appropriate level of off-street parking while reducing its visual impact, and
  - promote the most desirable use of land and building development in accordance with the District Plan for St George and thus conserve the value of land and buildings and thereby protect the City's tax revenues.

#### 108-01 Definitions

(f)

Definitions specifically applicable to this Chapter are set forth in this Section and may modify definitions set forth in Section 12-10 (DEFINITIONS). Where matter in italics is defined both in Section 12-10 and in this Chapter, the definitions in this Chapter shall govern.

#### **Commercial Street**

A "commercial street" shall be a street, or portion thereof, where special regulations pertaining to ground floor uses on #commercial streets#, pursuant to Section 108-11, apply to #zoning lots# fronting upon such #streets#. #Commercial streets# are designated on Map 2, in the Appendix to this Chapter.

108-02 **General Provisions**  The provisions of Article 1, Chapter 5 (Residential Conversion of Existing Non-Residential Buildings), shall apply in the #Special St. George District#, except as modified in this Chapter.

#### 108-10 USE REGULATIONS

#### 108-11 **Ground Floor Uses on Commercial Streets**

Map 2 (Commercial Streets) in Appendix A of this Chapter specifies locations where the special ground floor #use# regulations of this Section apply.

#Uses# on the ground floor of a #building# shall be limited to #commercial uses#. The level of the finished floor of such ground floor shall be located not higher than two feet above nor lower than two feet below the as-built level of the adjoining #street#.

#Commercial uses# shall have a depth of at least 30 feet from the #street wall# of the #building# facing the #commercial street# and shall extend along the entire width of the #building# except for lobbies and entrances to #accessory# parking spaces, provided such lobbies and entrances do not occupy more than 25 percent of the #street wall# width of the #building#. Enclosed parking spaces, or parking spaces covered by a #building#, including such spaces #accessory# to #residences# shall be permitted to occupy the ground floor provided they are located beyond 30 feet of the #street wall# of the #building# facing the #commercial street#.

#### 108-12 Transparency Requirements

Any #street wall# of a #building# containing ground floor #commercial# or #community facility uses#, excluding #schools#, shall be glazed with transparent materials which may include show windows, glazed transoms or glazed portions of doors. Such glazed area shall occupy at least 50 percent of the area of each such ground floor #street wall# measured to a height of 10 feet above the level of the adjoining sidewalk or public access area.

#### 108-13

#### Location of Uses in Mixed Buildings

The provisions of Section 32-422 (Location of floors occupied by non-residential uses) are modified to permit #residential uses# on the same #story# as a non-#residential use# provided no access exists between such #uses# at any level containing #residences# and provided any non-#residential uses# are not located directly over any #residential uses#. However, such non-#residential uses# may be located over a #residential use# by authorization of the City Planning Commission upon a finding that sufficient separation of #residential uses# from non-#residential uses# exists within the #building#.

#### 108-14 Security Gates

Within the #Special St. George District#, all security gates that are swung, drawn or lowered to secure commercial or community facility premises shall, when closed, permit visibility of at least 75 percent of the area covered by such gate when viewed from the #street# or publicly accessible area, except that this provision shall not apply to entrances or exits to parking garages.

#### 108-20 FLOOR AREA, LOT COVERAGE AND YARD REGULATIONS

#### 108-21 Maximum Floor Area Ratio

In C4-2 Districts within Subdistrict A, the underlying #floor area ratio# and #open space# regulations shall not apply. In lieu thereof, the maximum #floor area ratio# for any #use#, separately or in combination, shall be 3.4, and no #floor area# bonuses shall apply. However, for #zoning lots# with less than 10,000 square feet of #lot area# without frontage on a #commercial street#, the maximum #floor area ratio# for any #use#, separately or in combination, shall be 2.2, and no #floor area# bonuses shall apply.

#### 108-22

#### Maximum Lot Coverage

In C4-2 Districts within Subdistrict A, the underlying #open space ratio# provisions shall not apply. In lieu thereof, the maximum permitted #lot coverage# for a #residential building# or portion thereof shall be 70 percent for an #interior# or #through lot# and 80 percent for a #corner lot#. However, no maximum #lot coverage# shall apply to any #corner lot# of 5,000 square feet or less.

#### 108-23

#### Rear Yard Equivalents

In C4-2 Districts within Subdistrict A, the #rear yard equivalent# regulations for #residential uses# on #through lots# or the #through lot# portion of a #zoning lot# are modified as set forth in this Section. Such #yards# shall be provided within 45 feet of the centerline of the #through lot# or #through lot# portion, and the level of such #yards# may be provided at any level not higher than the floor level of the lowest #story# containing #dwelling units# that face such #yards#. Furthermore, no #rear yard equivalent# regulations shall apply to any #through lot# or #through lot# portion of a #zoning lot# on which a tower is #developed# or #enlarged# pursuant to Section 108-34.

#### 108-30

#### HEIGHT AND SETBACK REGULATIONS

In C1-2 Districts mapped within R3-2 Districts, all #buildings# shall comply with the height and setback regulations of R4 Districts, except that the maximum perimeter wall height shall be 26 feet, and the #street wall# location provisions of Section 108-32 (Street Wall Location and Base Height) shall apply.

#### The underlying height and setback regulations in C4-2

#street wall# of the #building# facing such frontage; or

- (2) the #lot coverage# of all such obstructions does not exceed 20 percent of the #lot coverage# of the #building#, and the height of all such obstructions does not exceed 40 feet. In addition, dormers may penetrate a maximum base height in accordance with the provisions of paragraph (c) of Section 23-621 (Permitted obstructions in certain districts).
- (b) Screening requirements for mechanical equipment
  - For all #developments# and #enlargements#, and conversions of non-#residential buildings# to #residences#, all mechanical equipment located on any roof of a #building or other structure# shall be fully enclosed, except that openings in such enclosure shall be permitted only to the extent necessary for ventilation and exhaust.

#### 108-32 Street Wall Location and Base Height

The provisions of this Section, inclusive, shall apply to all #buildings# within Subdistrict A.

#### 108-321

Street walls along commercial streets

For #zoning lots# with #commercial street# frontage, the #street wall# of any #development# or #enlargement# shall extend along at least 70 percent of the #commercial street# frontage of the #zoning lot# and be located within eight feet of the #street line# of the #commercial street#. In C4-2 Districts within Subdistrict A, such #street walls# shall rise without setback to the minimum height specified on Map 3 (Minimum and Maximum Base Heights), or the height of the #building#, whichever is less.

#### 108-322 Street walls along non-commercial streets

For #zoning lots# without #commercial street# frontage, the #street wall# of any #development# or #enlargement# shall extend along at least 50 percent of the #street# frontage of the #zoning lot# and be located within eight feet of the #street line#. In C4-2 Districts within Subdistrict A, such #street walls# shall rise without setback to the minimum height specified on Map 3 (Minimum and Maximum Base Heights), or the height of the #building#, whichever is less.

#### 108-323 Maximum base height

The maximum height of a #building or other structure# before setback shall be as specified on Map 3 (Minimum and Maximum Base Heights). All portions of #buildings# above such maximum base height shall provide a setback at least ten feet in depth measured from any #street wall# facing a #wide street# and 15 feet in depth from any #street wall# facing a #narrow street#. In C4-2 Districts within the Subdistrict A, dormers may exceed the maximum base height in accordance with the provisions of paragraph (c) of Section 23-621 (Permitted obstructions in certain districts).

#### 108-33

Maximum building height

In C4-2 Districts within Subdistrict A, the maximum #building# height shall be 70 feet, except where towers are permitted pursuant to Section 108-34.

#### 108-34 Towers

The tower provisions of this Section shall apply to any #zoning lot# with a #lot area# of at least 10,000 square feet. Any portion of a #building developed# or #enlarged# on such #zoning lots# that exceeds a height of 70 feet shall be constructed as either a point tower or a broad tower, as follows:

(a) Point tower

Each #story# located entirely above a height of 70 feet shall not exceed a gross area of 6,800 square feet. The outermost walls of each such #story# shall be inscribed within a rectangle, and the maximum length of any side of such rectangle shall be 85 feet. The highest three #stories#, or as many #stories# as are located entirely above a height of 70 feet, whichever is less, shall have a #lot coverage# of at least 50 percent of the #story# immediately below such #stories#, and a maximum #lot coverage# of 80 percent of the #story# immediately below such stories#. the #street line# of St Marks Place may be drawn, regardless of intervening structures, properties or #streets#, shall not exceed 80 feet.

Location of all towers

(d)

(e)

(f)

(g)

Any portion of a #building# that exceeds a height of 70 feet shall be no closer to a #side lot line# than eight feet, and any #story# of a #building# that is entirely above a height of 70 feet shall be located within 25 feet of a #street line#.

Maximum tower height

The maximum height of any #building# utilizing the tower provisions of this Section shall be 200 feet.

Tower and base integration

All portions of a #building# that exceed the applicable maximum base height set forth in Section 108-323 shall be set back at least 10 feet from the #street wall# of a #building# facing a #wide street# and at least 15 feet from the #street wall# of a #building# facing a #narrow street#. However, up to 50 percent of the #street wall# of the portion of the #building# located above a height of 70 feet need not be set back from the #street wall# of the #building#, and may rise without setback from grade, provided such portion of the #building# is set back at least 10 feet from a #wide street line# and at least 15 feet from a #narrow street line#.

Tower exclusion areas

No #building# may exceed a height of 70 feet within the areas designated on Map 4 (Tower Restriction Areas), in the Appendix to this Chapter.

#### 108-40 MANDATORY IMPROVEMENTS

#### 108-41 Sidewalks

Sidewalks with a depth of at least 12 feet, measured perpendicular to the curb of a #street#, shall be provided along the entire #street# frontage of a #zoning lot#. In locations where the width of the sidewalk within the #street# is less than 12 feet, a sidewalk widening shall be provided on the #zoning lot# so that the combined width of the sidewalk within the #street# and the sidewalk widening equals 12 feet. However, existing #buildings# to remain on the #zoning lot# need not be removed in order to comply with this requirement. All sidewalk widenings shall be improved to Department of Transportation standards for sidewalks, shall be at the same level as the adjoining public sidewalks, and shall be accessible to the public at all times.

#### 108-50 PARKING REGULATIONS

In the #Special St George District#, the underlying regulations governing permitted and required #accessory# off-street parking spaces are modified as set forth in this Section.

#### 108-51 Required off-street parking and loading

In C4-2 Districts, the following special regulations shall apply:

Residential uses

a)

(b)

One off-street parking space shall be provided for each #dwelling unit# created after (effective date of amendment), including any #dwelling units# within #buildings# converted pursuant to Article 1, Chapter 5 (Residential Conversion of Existing Non-Residential Buildings). However, where the total number of required spaces is five or less, or, for conversions, where the total number of required spaces is 20 or less, no parking shall be required, except that such waiver provision shall not apply to any #zoning lot# subdivided after (effective date of amendment). The provisions of Section 73-46 (Waiver of Requirements for Conversions) shall apply to conversions where more than 20 parking spaces are required.

Commercial uses

For #commercial uses#, the off-street parking and loading requirements of a C4-3 District shall apply, except that food stores with 2,000 or more square feet of #floor area# per establishment shall require one parking space per 400 square feet of #floor area#, and, for places of assembly and hotels, the off-street parking and loading requirements of a C4-2 District shall apply.

Districts within Subdistrict A shall not apply. In lieu thereof, the height and setback regulations of this Section, inclusive, shall apply.

In Subdistrict B, the underlying height and setback regulations of Section 62-34 (Height and Setback Regulations on Waterfront Blocks) shall apply, except as modified in Section 108-31 (Rooftop Regulations).

All heights shall be measured from the #base plane#.

#### 108-31 Rooftop Regulations

The provisions of this Section shall apply to all #buildings# in C4-2 Districts within Subdistricts A and B.

#### (a) Permitted obstructions

The provisions of Section 33-42 (Permitted Obstructions) shall apply to all #buildings#, except that elevator or stair bulkheads, roof water tanks, cooling towers or other mechanical equipment (including enclosures), may penetrate a maximum height limit, provided that either:

 the product, in square feet, of the #aggregate width of street walls# of such obstructions facing each #street# frontage, times their average height, in feet, shall not exceed a figure equal to eight times the width, in feet, of the Broad tower

(b)

Each #story# located entirely above a height of 70 feet shall not exceed a gross area of 8,800 square feet. The outermost walls of each such #story# shall be inscribed within a rectangle, and the maximum length of any side of such rectangle shall be 135 feet. The upper #stories# shall provide setbacks with a minimum depth of 15 feet measured from the east facing wall of the #story# immediately below. Such setbacks shall be provided at the level of three different #stories#, or as many #stories# as are located entirely above a height of 70 feet, whichever is less. For towers with at least six #stories# located entirely above a height of 70 feet, the lowest level at which such setbacks may be provided is 100 feet, and the highest #story# shall be located entirely within the western half of the tower.

#### (c) Orientation of all towers

The maximum length of the outermost walls of any side of each #story# of a #building# facing the #shoreline# that is entirely above a height of 70 feet shall not exceed 80 feet For the purposes of this Section, the #street line# of St. Marks Place shall be considered to be a line parallel to the #shoreline#, and any side of such rectangle facing St. Marks Place from which lines perpendicular to (c) Community facility use

For ambulatory diagnostic or treatment health care facilities listed in Use Group 4, the off-street parking requirements of a C4-3 District shall apply.

#### 108-52 Special Floor Area Regulations

The #floor area# of a #building# shall not include floor space used for off-street parking spaces provided in any #story# that complies with the provisions of Section 108-54 (Location of Accessory Off-street Parking Spaces).

#### 108-53 Use of Parking Facilities

(c)

All #accessory# off-street parking spaces may be provided within parking facilities, including #public parking garages#, on #zoning lots# other than the same #zoning lot# as the #use# to which they are #accessory#, provided:

- (a) such parking facilities are located within the #Special St. George District#;
- (b) the off-street parking space within such facility is counted only once in meeting the parking requirements for a specific #zoning lot#; and
  - the number of #accessory# parking spaces within such facility shall not exceed the combined number of spaces permitted on each #zoning lot# using such

facility, less the number of spaces provided on each #zoning lot# using such facility.

#### 108-54

Location of Accessory Off-street Parking Spaces

No open parking areas shall be located between the #street wall# of a #building# and the #street line#, and no open parking area shall front upon a #commercial street#. All open parking areas, regardless of the number of parking spaces, shall comply with the perimeter screening requirements of Section 37-921.

All off-street parking spaces within structures shall be located within facilities that, except for entrances and exits, are:

- (a) entirely below the level of each #street# upon which such facility fronts; or
- (b) located, at every level above-grade, behind commercial, community facility or #residential floor area# so that no portion of such parking facility is visible from adjoining #streets#. The minimum depth of any such #floor area# shall be 30 feet, except that such depth may be reduced to 15 feet where the #street wall# containing such #floor area# fronts upon a #street# with a slope in excess of 11 percent; and
- (c) no parking shall be permitted on the roof of such facilities.

#### 108-55

#### Special Requirements for Roofs of Parking Facilities

The roof of a facility containing off-street parking spaces, not otherwise covered by a #building#, which is larger than 400 square feet shall be landscaped. No parking spaces shall be provided on the roof of such facility. Up to five percent of such roof area may be used for mechanical equipment, provided that such mechanical equipment is screened from view by a fence which is at least 75 percent opaque or by at least three feet of dense planting. No less than 75 percent of such roof area shall be accessible for the recreational use of the occupants of the building in which it is located; and no more than 25 percent may be accessible solely from an adjacent #dwelling unit#. Hard surfaced areas shall not cover more than 60 percent of such roof area.

#### 108-56

#### **Curb Cuts on Commercial Streets**

No curb cuts shall be permitted on #commercial streets# as shown on Map 2 in the Appendix to this Chapter. However, if access to a required #accessory# parking facility or loading berth is not possible because of such restriction, a curb cut may be allowed if the Chairperson off the City Planning Commission certifies to the Commissioner of Buildings that such location is the only possible location for the facility or loading berth, is not hazardous to traffic safety, is at least 50 feet from the intersection of two #street lines#, and is constructed so as to have minimal effect on the streetscape.

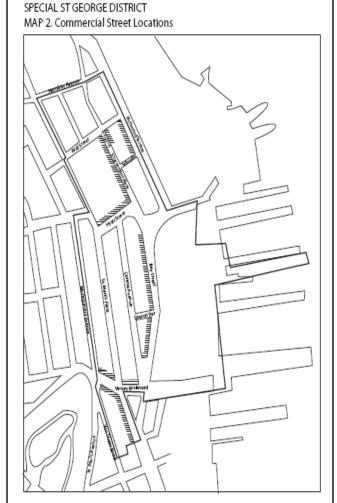
#### 108-57

#### Accessory Indoor Bicycle Parking

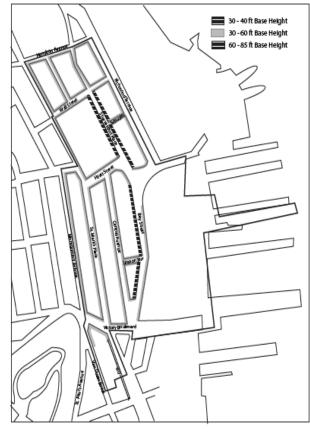
A designated area for #accessory# bicycle parking shall be provided for #developments# or #enlargements# with #residential# or #commercial uses#. Such facility shall be enclosed, accessible and secure. Floor space used for #accessory# bicycle parking located below a height of 33 feet, including #accessory# facilities, such as lockers, showers and circulation space, shall not be included in the definition of #floor area#.

- (a) For #residential developments# or #enlargements# with ten or more units per #building# or #building segment#, one bicycle parking space shall be provided for every two #dwelling units#, up to a maximum of 200 bicycle parking spaces.
- (b) For commercial office #developments# or #enlargements# with 10,000 square feet or more of office #floor area#, one bicycle parking space shall be provided for every 5,000 square feet of office space, up to a maximum of 200 bicycle parking spaces.
- (c) For commercial #developments# or enlargements# with 10,000 square feet or more of retail or service #floor area#, one bicycle parking space shall be provided for every per 10,000 square feet of retail space, up to a maximum of 100 bicycle parking spaces.

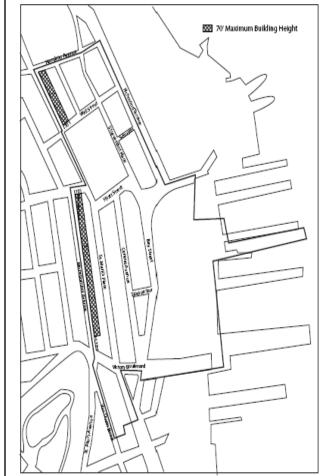
SPECIAL ST GEORGE DISTRICT MAP 1. District Plan



#### SPECIAL ST GEORGE DISTRICT MAP 3. Minimum and Maximum Base Height







CD 1 IN THE	No. 13 C 080426 ZMR MATTER OF an application submitted by the
Departn 201 of th	hent of City Planning pursuant to Sections 197-c and he New York City Charter for an amendment of the Map, Section No. 21c
1.	eliminating from an existing R3-2 District a C1-2 District bounded by Victory Boulevard, Bay Street (westerly portion), a line 600 feet northwesterly of Hannah Street, and Van Duzer Street;
2.	changing from an R3-2 District to a C4-2 District property bounded by Victory Boulevard, Bay Street (westerly portion), a line 600 feet northwesterly of Hannah Street, and Van Duzer Street; and
3.	establishing a Special St. George District bounded by:
	the property line of the US Government Lighthouse Department,
	the US Bulkhead line of the Upper Bay, a line forming an angle of 104 degrees with the
	second-named course distant 225 feet northerly (as
	measured along the second-named course) of the
	first-named course,
	a line perpendicular to the third-named course
	distant 326 feet westerly (as measured along the third-named course) of the second- named course,
	the northerly street line of Borough Place and its
	westerly prolongation,
	Richmond Terrace and its southeasterly centerline
	prolongation,
	Hamilton Avenue, St. Marks Place,
	Fort Place,
	Montgomery Avenue,
	the northerly centerline prolongation of St. Pauls
	Avenue,
	Van Duzer Street, a line 150 feet northwesterly of Hannah Street,
	a line midway between Van Duzer Street and Bay
	Street,
	the southwesterly centerline prolongation of
	Minthorne Street,
	Bay Street (westerly portion), Victory Boulevard,
	Bay Street (easterly portion),
	the southerly street line of Victory Boulevard and
	its westerly and easterly prolongations,
	the northerly prolongation of a line 135 feet
	easterly of Murray Hulbert Avenue,
	the easterly prolongation of a line 921 feet
	northerly of the southerly street line of Victory
	Boulevard, a US Pierhead Line, and
	$(1, \dots, n, n)$

2

3

as shown on a diagram (for illustrative purposes only) dated May 19, 2008, and subject to the conditions of CEQR Declaration E-217.

the property line of the US Government Lighthouse

YVETTE V. GRUEL, Calendar Officer City Planning Commission 22 Reade Street, Room 2E New York, New York 10007 Telephone (212) 720-3370

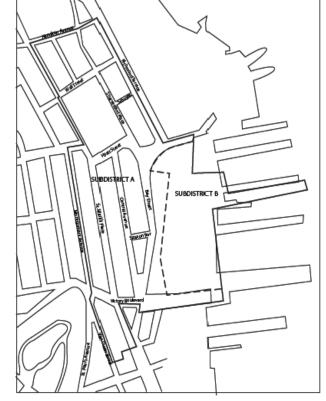
Department;

jy7-23

#### LANDMARKS PRESERVATION COMMISSION

PUBLIC HEARINGS

NOTICE IS HEREBY GIVEN that pursuant to the provisions of Title 25, chapter 3 of the Administrative Code of the City of New York (Sections 25-307, 25-308, 25,309, 25-313, 25-318, 25-320) (formerly Chapter 8-A, Sections 207-6.0, 207-7.0, 207-12.0, 207-17.0, and 207-19.0), on Tuesday **July 22, 2008** at 9:30 A.M. in the morning of that day, a public hearing will be held in the Conference Room at 1 Centre Street, 9th Floor, Borough of Manhattan with respect to the following properties and then followed by a public meeting. Any person requiring reasonable accommodation in order to participate in the hearing or attend the meeting should call or write the Landmarks Commission no later than five (5) business days before the hearing or meeting.



CERTIFICATE OF APPROPRIATENESS BOROUGH OF BROOKLYN 08-8420 - Block 1917, lot 28-132 Willoughby Avenue - Clinton Hill Historic District A French Second Empire style rowhouse built c. 1871. Application is replace a window.

#### CERTIFICATE OF APPROPRIATENESS BOROUGH OF BROOKLYN 08-8744 - Block 286, lot 31/32-138-138A Court Street - Cobble Hill Historic District A pair of flats buildings built in 1915-17. Application is to replace storefront infill.

#### CERTIFICATE OF APPROPRIATENESS

BOROUGH OF BROOKLYN 09-1047 - Block 1067, lot 50-799 Carroll Street - Park Slope Historic District A rowhouse built in 1889 and redesigned in the neo-Federal style by George Chappell in 1918. Application is to replace the cornice and alter windows.

#### ADVISORY REPORT

BOROUGH OF MANHATTAN 09-1281 - Block Various, lot Various-

West Broadway between Chambers Street and Franklin Street - Tribeca South Historic District and Tribeca West Historic District

A commercial thoroughfare first laid out in the late 18th Century. Application is to install flood mitigation measures.

CERTIFICATE OF APPROPRIATENESS BOROUGH OF MANHATTAN 08-3075 - Block 190, lot 750335 North Moore Street - Tribeca West Historic District A Romanesque Revival style cold storage warehouse designed by Thomas R. Jackson and built in 1891. Application is to alter windows in the penthouse addition.

#### CERTIFICATE OF APPROPRIATENESS

BOROUGH OF MANHATTAN 08-7529 - Block 230, lot 27-93 Grand Street - SoHo Cast Iron Historic District A store building designed by J. B. Snook and built in 1869. Application is to alter the storefront.

#### CERTIFICATE OF APPROPRIATENESS

BOROUGH OF MANHATTAN 08-6504 - Block 475, lot 7502-35 Wooster Street - SoHo-Cast Iron Historic District A French Renaissance style store and loft building designed by S. Curtiss Jr. and built in 1866. Application is to legalize the replacement of an access lift without Landmarks Preservation Commission permit.

#### CERTIFICATE OF APPROPRIATENESS

BOROUGH OF MANHATTAN 09-0214 - Block 587, lot 10-26 Commerce Street - Greenwich Village Historic District A Federal style rowhouse built in 1821. Application is to alter the roof and enlarge a rear extension. Zoned C2-6.

#### CERTIFICATE OF APPROPRIATENESS

BOROUGH OF MANHATTAN 08-7986 - Block 641, lot 58-335 West 12th Street, aka 802-810 Greenwich Street -Greenwich Village Historic District

A one-story garage building, built in 1944. Application is to demolish the building and construct a four-story building. Zoned R6.

#### CERTIFICATE OF APPROPRIATENESS

BOROUGH OF MANHATTAN 08-8470 - Block 608, lot 18-142 West 13th Street - Greenwich Village Historic District A rowhouse built in 1842 and altered in 1938. Application is to remove the front stairs, replace windows, and alter the rear facade.

#### CERTIFICATE OF APPROPRIATENESS

BOROUGH OF MANHATTAN 09-1039 - Block 645, lot 25-837 Washington Street, aka 426-432 West 13th Street -Gansevoort Market Historic District A Moderne style market building designed by David M. Oltarch and built in 1938. Application is to alter the facades

# and construct a four-story rooftop addition. Zoned M1-5 .

CERTIFICATE OF APPROPRIATENESS BOROUGH OF MANHATTAN 09-0802 - Block 738, lot 1-44-54 9th Avenue, aka 357 West 14th Street - Gansevoort

Market Historic District A row of Greek Revival style rowhouses built circa 1845-1846 altered to accommodate stores at the ground floor. Application is to replace storefront infill and install signage and lighting.

#### CERTIFICATE OF APPROPRIATENESS

BOROUGH OF MANHATTAN 08-6069 - Block 846, lot 14-17 East 17th Street - Ladies' Mile Historic District An early 20th century commercial style store and loft building designed by George and Edward Blum and built in 1911-1912. Application is to legalize stair and elevator bulkheads built in noncompliance with Landmarks Preservation Commission permits. Zoned M1-5M.

#### CERTIFICATE OF APPROPRIATENESS

BOROUGH OF MANHATTAN 08-8395 - Block 822, lot 19-19-25 West 20th Street - Ladies' Mile Historic District A 20th Century Utilitarian style parking garage designed by Matthew Del Guardio and built in 1926-27, and a paking lot. Application is to construct a new 16-story building on the empty lot, construct a three-story addition on the garage and install signage. Zoned C6-4A/R10A.

#### CERTIFICATE OF APPROPRIATENESS

BOROUGH OF MANHATTAN 08-3557 - Block 720, lot 35-425 West 22nd Street - Chelsea Historic District Extension An Anglo-Italianate style residence designed by Morgan Pindar and built in 1855. Application is to alter the front facade and construct a rear yard addition. Zoned R7B.

#### CERTIFICATE OF APPROPRIATENESS

BOROUGH OF MANHATTAN 08-7304 - Block 850, lot 4-361 West 22nd Street - Chelsea Historic District An Italianate style rowhouse built in 1872. Application is to construct a rooftop addition.

#### CERTIFICATE OF APPROPRIATENESS

BOROUGH OF MANHATTAN 08-7360 - Block 1406, lot 30-177 East 71st Street - Upper East Side Historic District A neo-Federal style residence designed by S. E. Gage and built in 1909-10. Application is to construct a rooftop addition and a rear yard addition. Zoned R8B, LH-1A.

#### CERTIFICATE OF APPROPRIATENESS

BOROUGH OF MANHATTAN 09-0250 - Block 1408, lot 16-133-137 East 73rd Street aka 1024-1030 Lexington Avenue -Upper East Side Historic District A neo-Georgian style residence designed by William H. Birkmire and constructed in 1899-1900 and a neo-Italian Renaissance style building designed by Charles Stegmayer and constructed in 1898-1899. Application is to construct a rooftop addition, alter the rear yard facade, alter the stoop, and establish a storefront master plan.

#### CERTIFICATE OF APPROPRIATENESS

BOROUGH OF MANHATTAN 09-0826 - Block 1391, lot 49-64 East 77th Street - Upper East Side Historic District A rowhouse built in 1877, and altered in the neo-Colonial style in 1925 by Treanor & Fatio. Application is to modify a door opening to accommodate a window.

#### CERTIFICATE OF APPROPRIATENESS

BOROUGH OF MANHATTAN 08-1195 - Block 1393, lot 33-878-888 Park Avenue, aka 61-71 East 78th Street - Upper East Side Historic District

A neo-Tudor style apartment building designed by Schwartz & Gross and built in 1926-1927. Application is to legalize the installation of through-the-wall air conditioners without Landmarks Preservation Commission permits.

#### CERTIFICATE OF APPROPRIATENESS

BOROUGH OF MANHATTAN 08-8148 - Block 1496, lot 71-1035 Fifth Avenue - Metropolitan Museum Historic District A neo-Classical style apartment building designed by J. E. R. Carpenter and built in 1925. Application is to replace windows.

#### CERTIFICATE OF APPROPRIATENESS

BOROUGH OF MANHATTAN 09-0150 - Block 1142, lot 39-116 West 71st Street - Upper West Side / Central Park West Historic District

A Renaissance Revival style rowhouse designed by Thom & Wilson and built in 1883-84. Application is to construct a rear yard addition and a rooftop stair bulkhead, and to excavate the rear yard. Zoned R5-B.

#### CERTIFICATE OF APPROPRIATENESS

BOROUGH OF MANHATTAN 09-0104 - Block 1212, lot 27-117 West 81st Street - Upper West Side/Central Park West Historic District

A Northern Renaissance Revival style rowhouse designed by Henry L. Harris and built in 1884-1885. Application is to alter the rear facade and construct a rooftop addition. Zoned R-8B.

#### CERTIFICATE OF APPROPRIATENESS

BOROUGH OF MANHATTAN 08-4655 - Block 1250, lot 7502-334 West 89th Street - Riverside-West End Historic District A Renaissance Revival style rowhouse designed by Ralph S. Townsend and built in 1893-94. Application is to replace the areaway fence and install a trash enclosure.

#### CERTIFICATE OF APPROPRIATENESS

BOROUGH OF MANHATTAN 08-8519 - Block 1251, lot 117-303 West 90th Street - Riverside-West End Historic District A limestone rowhouse designed by Alexander M. Welch, and built in 1896-97. Application is to construct rear and rooftop additions. Zoned R10A.

#### CERTIFICATE OF APPROPRIATENESS

BOROUGH OF MANHATTAN 08-8805 - Block 2082, lot 28-1818 Amsterdam Avenue - Joseph Loth and Company Silk Ribbon Mill - Individual Landmark

A Rundbogenstil style mill building designed by Hugo Kafka and built in 1885, with a neo-Classical front entrance portico designed by Buchman and Fox and built in 1905. Application is to alter the front entrance; install railings on the roof, and HVAC equipment on the roof. the maintenance of a security deposit in the sum of \$23,200, and the filing of an insurance policy in the minimum amount of \$1,250,000/\$5,000,000 for bodily injury and property damage for each occurrence in the aggregate amount of \$1,000,000.

**#2** In the matter of a proposed revocable consent authorizing Brooklyn Historic Railway Association to maintain and use a railroad tunnel, together with two public entrances, a manhole and ventilators, in Atlantic Avenue from east of Columbia Street, west of Boerum Place, in the Borough of Brooklyn. The proposed revocable consent is for a term of ten years from July 1, 2008 to June 30, 2018 and provides, among other terms and conditions, for compensation payable to the City according to the following schedule:

For the period from July 1, 2008 to June 30, 2018 -  $250/\rm{per}$  annum.

the maintenance of a security deposit in the sum of \$2,000, and the filing of an insurance policy in the minimum amount of \$1,250,000/\$5,000,000 for bodily injury and property damage for each occurrence in the aggregate amount of \$1,000,000.

**#3** In the matter of a proposed revocable consent authorizing Manhattan College to construct, maintain and use a pedestrian bridge over and across Manhattan College Parkway, southwest of West 242nd Street, in the Borough of the Bronx. The proposed revocable consent is for a term of ten years from the Date of Approval by the Mayor to June 30, 2019 and provides, among other terms and conditions, for compensation payable to the City according to the following schedule:

From the date of approval to June 30, 2009 - \$5,640/annum For the period July 1, 2009 to June 30, 2010 - \$5,801 For the period July 1, 2010 to June 30, 2011 - \$5,962 For the period July 1, 2011 to June 30, 2012 - \$6,123 For the period July 1, 2012 to June 30, 2013 - \$6,284 For the period July 1, 2013 to June 30, 2014 - \$6,445 For the period July 1, 2014 to June 30, 2015 - \$6,606 For the period July 1, 2015 to June 30, 2016 - \$6,767 For the period July 1, 2016 to June 30, 2017 - \$6,928 For the period July 1, 2017 to June 30, 2018 - \$7,089 For the period July 1, 2018 to June 30, 2019 - \$7,250

the maintenance of a security deposit in the sum of \$45,000, and the filing of an insurance policy in the minimum amount of \$1,250,000/\$5,000,000 for bodily injury and property damage for each occurrence in the aggregate amount of \$1,000,000.

**#4** In the matter of a proposed revocable consent authorizing The New York and Presbyterian Hospitals, Inc. to construct, maintain and use nine pedestrian information sign posts and two campus directory signs along the sidewalks of 165th Street, between Riverside Drive and Broadway, in the Borough of Manhattan. The proposed revocable consent is for a term of ten years from the Date of Approval by the Mayor to June 30, 2019 and provides, among other terms and conditions, for compensation payable to the City according to the following schedule:

From the date of approval to June 30, 2009 - \$4,125/annum For the period July 1, 2009 to June 30, 2010 - \$4,297 For the period July 1, 2010 to June 30, 2011 - \$4,383 For the period July 1, 2011 to June 30, 2012 - \$4,469 For the period July 1, 2012 to June 30, 2013 - \$4,555 For the period July 1, 2013 to June 30, 2014 - \$4,641 For the period July 1, 2014 to June 30, 2015 - \$4,727 For the period July 1, 2015 to June 30, 2016 - \$4,813 For the period July 1, 2016 to June 30, 2017 - \$4,899 For the period July 1, 2017 to June 30, 2018 - \$4,985 For the period July 1, 2018 to June 30, 2019 - \$5,071

CERTIFICATE OF APPROPRIATENESS BOROUGH OF MANHATTAN 08-8466 - Block 824, lot 46-12 West 23rd Street - Ladies' Mile Historic District A converted dwelling built in 1859 and altered in the Second Empire Commercial style in 1874 by Griffith Thomas. Application is to install storefront infill and signage.

#### CERTIFICATE OF APPROPRIATENESS BOROUGH OF MANHATTAN 09-0627 - Block 850, lot 14-155 Fifth Avenue - Scribner Building, Individual Landmark-Ladies' Mile Historic District

A Beaux-Arts style store and office building designed by Ernest Flagg and built in 1893-94. Application is to install storefront infill.

CERTIFICATE OF APPROPRIATENESS BOROUGH OF MANHATTAN 08-8327 - Block 1300, lot 1-230 Park Avenue - Former New York Central/now the Helmsley Building - Individual Landmark and Interior Landmark

A Beaux-Arts style office building built in 1927-29 designed by Warren & Wetmore. Application is to install a door and desks.

#### CERTIFICATE OF APPROPRIATENESS

BOROUGH OF MANHATTAN 08-5825 - Block 1399, lot 66-114 East 65th Street - Upper East Side Historic District A Beaux-Arts style residence designed by Buchman & Deisler and built in 1899-1900. Application is to enclose a rear terrace. Zoned R8B.

#### TRANSPORTATION

#### ■ PUBLIC HEARINGS

NOTICE IS HEREBY GIVEN, pursuant to law, that the following proposed revocable consents, have been scheduled for a public hearing by the New York City Department of Transportation. The hearing will be held at 40 Worth Street, Room 814 commencing at 2:00 P.M. on Wednesday, July 30, 2008. Interested Parties can obtain copies of proposed agreements or request sign-language interpreters (with at least seven days prior notice) at 40 Worth Street, 9th Floor South, New York, NY 10013, or by calling (212) 442-8040.

**#1** In the matter of a proposed revocable consent authorizing Watchtower Bible and Tract Society of New York, Inc. to maintain and use a bridge over and across Columbia Heights, south of Doughty Street, in the Borough of Brooklyn. The proposed revocable consent is for a term of ten years from July 1, 2008 to June 30, 2018 and provides, among other terms and conditions, for compensation payable to the City according to the following schedule:

For the period July 1, 2008 to June 30, 2009 - \$18,540For the period July 1, 2009 to June 30, 2010 - \$19,054For the period July 1, 2010 to June 30, 2011 - \$19,568For the period July 1, 2011 to June 30, 2012 - \$20,082For the period July 1, 2012 to June 30, 2013 - \$20,596 the maintenance of a security deposit in the sum of \$5,100, and the filing of an insurance policy in the minimum amount of \$250,000/\$1,000,000 for bodily injury and property damage for each occurrence in the aggregate amount of \$100,000.

**#5** In the matter of a proposed revocable consent authorizing The Trustee of Columbia University in the City of New York to construct, maintain and use four pedestrian information sign posts along the west sidewalk of Fort Washington Avenue, between Haven Avenue and 169th Street, and a campus directory map on the southeast corner of intersection of St. Nicholas Avenue and West 168th Street, all in the Borough of Manhattan. The proposed revocable consent is for a term of ten years from the Date of Approval by the Mayor to June 30, 2019 and provides, among other terms and conditions, for compensation payable to the City according to the following schedule:

From the date of approval to June 30, 2009 - \$2,000/annum For the period July 1, 2009 to June 30, 2010 - \$2,043 For the period July 1, 2010 to June 30, 2011 - \$2,086 For the period July 1, 2011 to June 30, 2012 - \$2,129 For the period July 1, 2012 to June 30, 2013 - \$2,172 For the period July 1, 2013 to June 30, 2014 - \$2,215 For the period July 1, 2014 to June 30, 2015 - \$2,258 For the period July 1, 2015 to June 30, 2016 - \$2,301 For the period July 1, 2016 to June 30, 2017 - \$2,344 For the period July 1, 2017 to June 30, 2018 - \$2,387 For the period July 1, 2018 to June 30, 2019 - \$2,430

the maintenance of a security deposit in the sum of \$2,500, and the filing of an insurance policy in the minimum amount of \$250,000/\$1,000,000 for bodily injury and property damage for each occurrence in the aggregate amount of \$100,000.

#6 In the matter of a proposed revocable consent authorizing Teachers Insurance and Annuity Association of America to continue to maintain and use a conduit under and across East 46th Street, west of Third Avenue, in the Borough of Manhattan. The proposed revocable consent is for a term of ten years from July 1, 2007 to June 30, 2018 and provides, among other terms and conditions, for compensation payable to the City according to the following schedule:

For the period July 1, 2007 to June 30, 2008 - \$6,238 For the period July 1, 2008 to June 30, 2009 - \$6,416 For the period July 1, 2009 to June 30, 2010 - \$6,594 For the period July 1, 2010 to June 30, 2011 - \$6,772 For the period July 1, 2011 to June 30, 2012 - \$6,950 For the period July 1, 2012 to June 30, 2013 - \$7,128 For the period July 1, 2013 to June 30, 2014 - \$7,306 For the period July 1, 2014 to June 30, 2015 - \$7,484 For the period July 1, 2015 to June 30, 2016 - \$7,662 For the period July 1, 2016 to June 30, 2017 - \$7,840 For the period July 1, 2017 to June 30, 2018 - \$8,018

the maintenance of a security deposit in the sum of \$8,100, and the filing of an insurance policy in the minimum amount of \$250,000/\$1,000,000 for bodily injury and property damage for each occurrence in the aggregate amount of \$100,000.

#7 In the matter of a proposed revocable consent authorizing St. Vincent's Hospital and Medical Center of New York to continue to maintain and use a conduit under West 12th Street and under Seventh Avenue, in the Borough of Manhattan. The proposed revocable consent is for a term of twelve years from July 1, 2006 to June 30, 2018 and provides, among other terms and conditions, for compensation payable to the City according to the following schedule:

For the period July 1, 2006 to June 30, 2007 - \$4,728 For the period July 1, 2007 to June 30, 2008 - \$4,863 For the period July 1, 2008 to June 30, 2009 - \$5,002 For the period July 1, 2009 to June 30, 2010 - \$5,141 For the period July 1, 2010 to June 30, 2011 - \$5,280 For the period July 1, 2011 to June 30, 2012 - \$5,419 For the period July 1, 2012 to June 30, 2013 - \$5,558 For the period July 1, 2013 to June 30, 2014 - \$5,697 For the period July 1, 2014 to June 30, 2015 - \$5,836 For the period July 1, 2015 to June 30, 2016 - \$5,975 For the period July 1, 2016 to June 30, 2017 - \$6,114 For the period July 1, 2017 to June 30, 2018 - \$6,253

the maintenance of a security deposit in the sum of \$6,300, and the filing of an insurance policy in the minimum amount of \$250,000/\$1,000,000 for bodily injury and property damage for each occurrence in the aggregate amount of \$100,000.

jy9-30

# PROPERTY DISPOSITION

#### **CITYWIDE ADMINISTRATIVE** SERVICES

DIVISION OF MUNICIPAL SUPPLY SERVICES AUCTION

#### PUBLIC AUCTION SALE NUMBER 09001-B

NOTICE IS HEREBY GIVEN of a bi-weekly public auction of City fleet vehicles consisting of cars, vans, light duty vehicles, trucks, heavy equipment and miscellaneous automotive equipment to be held on Wednesday, July 23, 2008 (SALE NUMBER 09001-B). This auction is held every other Wednesday unless otherwise notified. Viewing is on auction day only from 8:30 A.M. until 9:00 A.M. The auction begins at 9:00 A.M.

vendor pre-qualification and other forms; specifications/ blueprints; other information; and for opening and reading of bids at date and time specified above. DCAS, Division of Municipal Supply Services, 18th Floor, Bid Room, Municipal Building, New York, NY 10007. For sales proposal contact Gladys Genoves-McCauley (718) 417-2156 for information.

jy18-31

#### POLICE

**OWNERS ARE WANTED BY THE PROPERTY CLERK** DIVISION OF THE NEW YORK CITY POLICE DEPARTMENT.

The following listed property is in the custody, of the Property Clerk Division without claimants.

Recovered, lost, abandoned property, property obtained from prisoners, emotionally disturbed, intoxicated and deceased persons; and property obtained from persons incapable of caring for themselves.

Motor vehicles, boats, bicycles, business machines, cameras, calculating machines, electrical and optical property, furniture, furs, handbags, hardware, jewelry, photographic equipment, radios, robes, sound systems, surgical and musical instruments, tools, wearing apparel, communications equipment, computers, and other miscellaneous articles.

#### INQUIRIES

Inquiries relating to such property should be made in the Borough concerned, at the following office of the **Property Clerk.** 

FOR MOTOR VEHICLES

(All Boroughs):

- College Auto Pound, 129-01 31 Avenue,
- College Point, NY 11354, (718) 445-0100 Gowanus Auto Pound, 29th Street and 2nd
- \* Avenue, Brooklyn, NY 11212, (718) 832-3852
- Erie Basin Auto Pound, 700 Columbia Street, Brooklyn, NY 11231, (718) 246-2029 FOR ALL OTHER PROPERTY
- Manhattan 1 Police Plaza, New York, NY 10038, (212) 374-4925.
- Brooklyn 84th Precinct, 301 Gold Street,
- Brooklyn, NY 11201, (718) 875-6675. Bronx Property Clerk - 215 East 161 Street,
- Bronx, NY 10451, (718) 590-2806. **Queens Property Clerk - 47-07 Pearson Place,** Long Island City, NY 11101, (718) 433-2678.
- Staten Island Property Clerk 1 Edgewater Plaza, Staten Island, NY 10301, (718) 876-8484.

j1-d31

**AUCTION** 

#### **PUBLIC AUCTION SALE NUMBER 1137**

NOTICE IS HEREBY GIVEN of a ONE (1) day public auction of unclaimed salvage vehicles, motorcycles, automobiles, trucks, and vans. Inspection day is July 28, 2008 from 10:00 A.M. - 2:00 P.M. Salvage vehicles, motorcycles, automobiles, trucks, and vans will be auctioned on July 29, 2008 at approximately 9:00 A.M. Auction will be held at the Erie Basin Auto Pound, 700 Columbia Street (in Redhook area of B'klyn., 2 blocks from Halleck St.)

For information concerning the inspection and sale of these items, call the Property Clerk Division's Auction Unit information line (646) 610-4614.

jy16-29

# PROCUREMENT

#### Children's Services is seeking a qualified organization to administer, 1) a procurement process for selection of technical assistance

- providers,
- 2) contract management and monitoring procedures, and 3) a financial construct associated with the provision of PFE related technical assistance to Children's Services Child Care service contractors.

Use the following address unless otherwise specified in notice, to secure, examine or submit bid/proposal documents, vendor pre-qualification and other forms; specifications/ blueprints; other information; and for opening and reading of bids at date and time specified above. Administration for Children's Services, 150 William Street, 9th Floor, NY, NY 10038. Michael Walker (212) 341-3525, michael.walker@dfa.state.ny.us

jy18-24

#### BUILDINGS

CONTRACTS UNIT

#### ■ INTENT TO AWARD

Services (Other Than Human Services)

**RELOCATION AND INDEXING OF BROOKLYN BOROUGH OFFICE RECORDS** – Negotiated Acquisition – PIN# 81009ADM0036 – DUE 07-31-08 AT 3:00 P.M. – Due to time constraints, it is in the best interest of the City and the Department to enter into negotiated acquisition.

Use the following address unless otherwise specified in notice, to secure, examine or submit bid/proposal documents, vendor pre-qualification and other forms; specifications/ blueprints; other information; and for opening and reading of bids at date and time specified above. Department of Buildings, 280 Broadway, 6th Floor, New York, NY 10007. Leesel Wong (212) 566-4183, lewong@buildings.nyc.gov

jv18-24

#### **CITYWIDE ADMINISTRATIVE** SERVICES

#### DIVISION OF MUNICIPAL SUPPLY SERVICES VENDOR LISTS

Goods

ACCEPTABLE BRAND LIST - In accordance with PPB Rules, Section 2-05(c)(3), the following is a list of all food items for which an Acceptable Brands List has been established.

- 1. Mix, Biscuit AB-14-1:92
- 2. Mix, Bran Muffin AB-14-2:91
- 3. Mix, Corn Muffin AB-14-5:91
- 4. Mix, Pie Crust AB-14-9:91
- 5. Mixes, Cake AB-14-11:92A
- 6. Mix, Egg Nog AB-14-19:93 7. Canned Beef Stew AB-14-25:97
- 8. Canned Ham Shanks AB-14-28:91
- 9. Canned Corned Beef Hash AB-14-26:94
- 10. Canned Boned Chicken AB-14-27:91
- 11. Canned Corned Beef AB-14-30:91 12. Canned Ham, Cured AB-14-29:91
- 13. Complete Horse Feed Pellets AB-15-1:92
- 14. Canned Soups AB-14-10:92D
- 15. Infant Formula, Ready to Feed AB-16-1:93 16. Spices AB-14-12:95
- 17. Soy Sauce AB-14-03:94
- 18. Worcestershire Sauce AB-14-04:94

Application for inclusion on the above enumerated Acceptable Brand Lists for foods shall be made in writing and addressed to: Purchase Director, Food Unit, Department of Citywide Administrative Services, Division of Municipal Supply Services, 1 Centre Street, 18th Floor, New York, NY 10007. (212) 669-4207.

#### j4-jy17

#### EQUIPMENT FOR DEPARTMENT OF SANITATION -

In accordance with PPB Rules, Section 2.05(c)(3), an acceptable brands list will be established for the following equipment for the Department of Sanitation:

- A. Collection Truck Bodies
- B. Collection Truck Cab Chassis

C. Major Component Parts (Engine, Transmission, etc.)

Applications for consideration of equipment products for inclusion on the acceptable brands list are available from: Department of Citywide Administra endor R lations Services, Division of Municipal Supply Services, 1 Centre Street, 18th Floor, New York, NY 10007. (212) 669-8562.

NOTE:

LOCATION: 570 Kent Avenue, Brooklyn, NY (in the Brooklyn Navy Yard between Taylor and Clymer Streets).

A listing of vehicles to be offered for sale in the next auction can be viewed on our website, on the Friday prior to the sale date at: http://www.nyc.gov/auctions

Terms and Conditions of Sale can also be viewed at this site.

For further information, please call (718) 417-2155 or (718) 625-1313.

iv16-23

#### SALE BY SEALED BID

#### SALE OF: 1 SANDBLAST CABINET AND 1 LOT OF STEAM POWERED DECK WINCHES AND GENIE INDUSTRIES PERSONAL LIFT

S.P.#: 08025

DUE: July 31, 2008

Use the following address unless otherwise specified in notice, to secure, examine or submit bid/proposal documents,

"The City of New York is committed to achieving excellence in the design and construction of its capital program, and building on the tradition of innovation in architecture and engineering that has contributed to the City's prestige as a global destination. The contracting opportunities for construction/construction services and construction-related services that appear in the individual agency listings below reflect that committment to excellence."

#### **ADMINISTRATION FOR CHILDREN'S** SERVICES

#### PROCUREMENT

SOLICITATIONS

Services (Other Than Human Services)

TECHNICAL ASSISTANCE MANAGEMENT FOR CHILD CARE CONTRACTORS - Negotiated Acquisition -Judgment required in evaluating proposals -PIN# 06809NEG0005 – DUE 08-05-08 AT 3:00 P.M. Children's Services is launching Project Full Enrollment (PFE) in the Fall of 2008. The project objectives are to achieve full enrollment in contracted child care slots and to transition contractors from budgeting and compensation based capacity, to rate-based reimbursement of only enrolled and attended child care program slots. Children's Services objective is to support Child Care service providers with technical assistance (a.k.a. TA) and training to make this transition.

j4-jy17

**OPEN SPACE FURNITURE SYSTEMS - CITYWIDE** – In accordance with PPB Rules, Section 2.05(c)(3), an Acceptable Brands List, #AB-17W-1:99, has been established for open space furniture systems.

Application for consideration of product for inclusion on this acceptable brands list shall be made in writing and addressed to: Vendor Relations, Department of Citywide Administrative Services, Division of Municipal Supply Services, 1 Centre Street, 18th Floor, New York, NY 10007, (212) 669-8562.

j4-jy17

#### **ENVIRONMENTAL PROTECTION**

SOLICITATIONS

Construction / Construction Services

**RE-BID: INSTALLATION AND REPAIR OF CHAIN** LINK FENCING AT VARIOUS LOCATIONS, CITYWIDE - Competitive Sealed Bids -PIN# 82608FMC2208 - DUE 08-05-08 AT 11:30 A.M. -RE-BID: CONTRACT FMC-2-2008(R): Document Fee \$40.00. Christian Cavender, Project Manager, (718) 595-7178. Vendor Source ID#: 52705.

Use the following address unless otherwise specified in notice, to secure, examine or submit bid/proposal documents, vendor pre-qualification and other forms; specifications/ blueprints; other information; and for opening and reading of

bids at date and time specified above. Department of Environmental Protection, 59-17 Junction Blvd., Flushing, NY 11373. Greg Hall (718) 595-3236, gregh@dep.nyc.gov

🖝 jy22

**RMP-08: PROCUREMENT OF RISK MGMT PROGRAM/PROCESS SAFETY MGMT AUDITORS** – Competitive Sealed Proposals – Judgment required in evaluating proposals - PIN# 826080EHSC01 – DUE 09-05-08 AT 4:00 P.M. – The New York City Department of Environmental Protection (DEP) operates four (4) chlorine there is the two problems of the Competing Sectors and storage facilities that are subject to Occupational Safety and Health Administration and Environmental Protection Agency regulations. DEP has conducted a number of compliance audits at its chlorine facilities since 2002. Although the regulatory mandate is that an audit be completed every three years, there have been more frequent audits and/or verification visits at RMP facilities. As part of the RMP Management Plan, DEP will engage a third-party auditor to conduct full regulatory compliance audits of the four DEP RMP-regulated facilities on an eighteenth month cycle rather than the required triennial cycle.

Services (Other Than Human Services)

A pre-proposal conference will take place at the NYCDEP, 96-05 Horace Harding Expressway, 6th Floor Conference Room, Corona, NY 11368, on August 8, 2008 at 10:00 A.M. A site visit to all four (4) Facilities will follow immediately after the pre-proposal conference.

Use the following address unless otherwise specified in notice, to secure, examine or submit bid/proposal documents, vendor pre-qualification and other forms; specifications/ blueprints; other information; and for opening and reading of bids at date and time specified above. Department of Environmental Protection, 59-17 Junction Blvd., Corona, NY 11373. Gerould McCoy (718) 595-4782,

🖝 jy22

gmccoy@dep.nyc.gov

**ROBMN-09: ROBOTIC WATER QUALITY MONITORING NETWORK** – Negotiated Acquisition – PIN# 82609ROBWQMN – DUE 07-31-08 AT 4:00 P.M. – DEP intends to develop a comprehensive network of automated water quality monitoring systems that will provide NYC DEP with near real time data that are needed to define optimal reservoir operating procedures in the presence of elevated turbidity. A secondary goal is to provide data to better calibrate and verity DEP's reservoir water quality models, and ot allow these models to be repidly set up and run. The proposed water quality monitoring network will consist of three stream monitoring stations and seven reservoir buoy monitoring stations. These will be strategically placed in the Catskill and Delaware Reservoir systems, and in Kensico Reservoir, so that turbidity increases resulting from storm events can be monitored as they occur, enter upstate reservoirs and are transported through the upstate and Kensico reservoirs. Special instrumentation near the Kensico aqueduct effluents will collect data at especially high frequency (5 min.) so that turbidity effect associated with events in the local watershed can also be detected in time to warn reservoir operators of impending problems.

There is a limited number of suppliers available and able to perform the work. In addition, there is a time sensitive situation where a supplier must be retained quickly, because a compelling need exists for services that cannot be timely met via competitive sealed proposal.

DEP will negotiate with all qualified suppliers that express interest. File attached to City Record Online details the required qualifications. Any firm which feels they meet these required qualifications may submit proof of such to the address above by the due date.

Use the following address unless otherwise specified in notice, to secure, examine or submit bid/proposal documents, vendor pre-qualification and other forms; specifications/ blueprints; other information; and for opening and reading of bids at date and time specified above. Department of Environmental Protection, 59-17 Junction Blvd., 17th Floor, Flushing, NY 11373. Bid Room (718) 595-3265.

jy16-22

#### BUREAU OF WATER SUPPLY SOLICITATIONS

Construction Related Services

CORRECTION: STORMWATER REMEDIATION AT **THE CROTON FALLS RESERVOIR, UPSTATE NEW YORK** – Competitive Sealed Bids – PIN# 82608WS00042 – DUE 08-27-08 AT 11:30 A.M. – CORRECTION: Contract CRO-490: Document Fee \$100.00. There will be a Pre-bid Conference on 8/06/08 at 10:00 A.M at 465 Columbus Avenue, Valhalla, Conference Room 2nd Floor. Project Manager Jeff Busse (914)742-2024. This contract is subject to Local Law 129 M/WBE Requirements. This contract is also subject to apprenticeship program requirements as described in the solicitation materials." Vendor ID#: 53701.

blueprints; other information; and for opening and reading of bids at date and time specified above. Fire Department, 9 MetroTech Center, Rm. 5S-12K, Brooklyn, NY 11201. Aurea Otero (718) 999-1334, oteroal@fdny.nyc.gov

jy17-23

#### **HEALTH AND HOSPITALS CORPORATION**

The New York City Health and Hospitals Corporation is regularly soliciting bids for supplies and equipment at its Central Purchasing Offices, 346 Broadway, New York City, Room 516, for its Hospitals and Diagnostic and Treatment Centers. All interested parties are welcome to review the bids that are posted in Room 516 weekdays between 9:00 a.m. and 4:30 p.m. For information regarding bids and the bidding process, please call (212) 442-3863.

j1-d31

#### SOLICITATIONS

Goods & Services

SIDE REAR DOOR WHEELCHAIR LIFT **INSTALLATION** – Competitive Sealed Bids – PIN# 000041209001 – DUE 07-31-08 AT 3:00 P.M.

Use the following address unless otherwise specified in notice, to secure, examine or submit bid/proposal documents, vendor pre-qualification and other forms; specifications/ blueprints; other information; and for opening and reading of bids at date and time specified above. Coler / Goldwater Memorial Hospital, 1 Main Street, Roosevelt Island, New York, NY 10044. Bid package, please contact: Darlene Miller at (212) 318-4260 or fax request to (212) 318-4253.

🖝 jy22

#### Services

LIEBERT UNINTERRUPTIBLE POWER SYSTEMS MAINTENANCE SERVICE CONTRACT – CSB – DUE 08-05-08 AT 1:30 P.M. – Jacobi Medical Center, Bronx, New York, Emergency repair, preventive maintenance, and routine repairs for Liebert Uninterruptible Power Sources (46) months from 9/1/08 to 6/30/12. Bid documents fee \$20.00 per set (check or money order), non-refundable.

A pre-bid meeting/site tour scheduled as follows: at 10:00 A.M. on Monday, July 28, 2008 at Jacobi Medical Center, 1400 Pelham Parkway South, Bronx, NY 10461, in Building No. 4, Nurses Residence, Room #1010.

Attendance at the pre-bid meeting is optional.

Technical questions must be submitted in writing, by mail or fax, no later than five (5) calendar days before bid opening to Mike Ball, fax (212) 442-3851, for bid results, please call after 4:00 P.M. at (212) 442-3771.

Requires trade licenses (where applicable). M/WBE Goals for this contract are waived.

Use the following address unless otherwise specified in notice, to secure, examine or submit bid/proposal documents, yendor pre-qualification and other forms; specifications/ blueprints; other information; and for opening and reading of bids at date and time specified above. Health and Hospitals Corporation, 346 Broadway, 12th Floor West, New York, NY 10013.

🖝 jy22

#### HEALTH AND MENTAL HYGIENE

### AGENCY CHIEF CONTRACTING OFFICER

SOLICITATIONS

Human / Client Service

**NEW YORK/NEW YORK III SUPPORTED HOUSING CONGREGATE** – Competitive Sealed Proposals – Judgment required in evaluating proposals - PIN# 81608PO0763 – DUE 02-13-09 AT 3:00 P.M. – The New York City Department of Health and Mental Hygiene (DOHMH) is issuing a RFP to establish 3,000 units of citywide supportive housing in newly constructed or rehabilitated single-site buildings for various homeless populations pursuant to the New York/New York III Supportive Housing agreement. The subject RFP will be open-ended and proposals will be accepted on an on-going basis. Beginning on February 16, 2007, RFPs may be picked up in person at the address below, between the hours of 10:00 A.M. and 4:00 P.M. on business days only. The RFP is also on line at: http://www.nyc.gov/html/doh/html/acco/acco-rfpseeking appropriately qualified vendors to develop and operate a stand-alone Safe Haven for chronic street homeless single adults and/or adult couples without minor children.

There is no due date for proposals under this RFP. Proposals will be reviewed by the Department as they are received and contracts will be awarded on an on-going basis until the Department's needs are met.

Use the following address unless otherwise specified in notice, to secure, examine or submit bid/proposal documents, vendor pre-qualification and other forms; specifications/ blueprints; other information; and for opening and reading of bids at date and time specified above. Department of Homeless Services, 33 Beaver Street, 13th Floor, New York, NY 10004. Suellen Schulman (212) 361-8400, sschulma@dhs.nyc.gov

a27-f12

**CORRECTION: TRANSITIONAL RESIDENCES FOR HOMELESS/DROP-IN CENTERS** – Competitive Sealed Proposals – Judgment required in evaluating proposals -PIN# 071-00S-003-262Z – DUE 01-02-09 AT 2:00 P.M. –

CORRECTION: The Department of Homeless Services is soliciting proposals from organizations interested in developing and operating transitional residences for homeless adults and families including the Neighborhood Based Cluster Residence and drop-in centers for adults. This is an open-ended solicitation; there is no due date for submission.

Request for proposals is also available on-line at www.nyc.gov/cityrecord

Use the following address unless otherwise specified in notice, to secure, examine or submit bid/proposal documents, vendor pre-qualification and other forms; specifications/ blueprints; other information; and for opening and reading of bids at date and time specified above. Department of Homeless Services, 33 Beaver Street, 13th Floor, New York, NY 10004. Marta Zmoira (212) 361-0888, mzoita@dhs.nyc.gov

f29-d31

#### HOUSING AUTHORITY

PURCHASING DIVISION

SOLICITATIONS

Goods

BEARING, SEAL AND KLOZURE GEAR - Competitive Sealed Bids – RFQ #5708 – DUE 08-06-08 AT 10:30 A.M.

Use the following address unless otherwise specified in notice, to secure, examine or submit bid/proposal documents, vendor pre-qualification and other forms; specifications/ blueprints; other information; and for opening and reading of bids at date and time specified above. Housing Authority, 23-02 49th Avenue, 5th Floor SCOD Long Island City, NY 11101. Bid documents available via

internet ONLY:

http://www.nyc.gov/html/hycha/html/business/goods\_materials.shtml Joseph Gross (718) 707-5462.

🖝 jy22

#### **HUMAN RESOURCES ADMINISTRATION**

OFFICE OF CONTRACT SERVICES SOLICITATIONS

Services (Other Than Human Services)

**ON-SITE INTERPRETATION SERVICES** – Competitive Sealed Bids – PIN# 069-09-310-0001 – DUE 08-13-08 AT 3:00 P.M. – The New York City Human Resources Administration's Office of Refugee and Immigrant Affairs (ORIA) seeks to improve access to services and benefits for limited English-speaking ability (LESA) applicants and participants

HRA's Job Centers, Food Stamp Offices, and Refugee and Immigrant Job Centers are staffed with multilingual professional workers who speak approximately 13 languages. Vendor Source ID#: 53597.

HRA strongly encourages M/WBE participation.

Use the following address unless otherwise specified in notice, to secure, examine or submit bid/proposal documents, vendor pre-qualification and other forms; specifications/ blueprints; other information; and for opening and reading of bids at date and time specified above. Human Resources Administration, 2 Washington Street, 22nd

Floor, New York, NY 10004-3409. Donna Wilson (212) 480-6551, bergr@hra.nyc.gov

Use the following address unless otherwise specified in notice, to secure, examine or submit bid/proposal documents, vendor pre-qualification and other forms; specifications/ blueprints; other information; and for opening and reading of bids at date and time specified above.

Department of Environmental Protection, 59-17 Junction Boulevard, 17th Floor, Elmhurst, New York 11373. Greg Hall (718) 595-3236, ghall@dep.nyc.gov

🖝 jy22

#### FIRE

SOLICITATIONS

Goods

2008 POLARIS RANGER 6X6 700CC E71 ENGINE - Sole Source – Available only from a single source -PIN# 057090000611 – DUE 07-29-08 AT 3:00 P.M. – The Fire Department intends to enter into sole source negotiations with RKO Enterprises for the purchase of a 2008 Polaris Ranger, 6x6 700cc E71 Engine. This vehicle will be part of our Brush Fire Unit. It will assist in putting out fires, saving lives and rescuing people. Qualified vendors wishing to express interest in this procurement, must submit such expression in writing.

Use the following address unless otherwise specified in notice, to secure, examine or submit bid/proposal documents, vendor pre-qualification and other forms; specifications/

nynycongregate-20070117-form.shtml A pre-proposal conference will be held on March 6, 2007 at 2:00 P.M. at 125 Worth Street, 2nd Floor Auditorium, New York, NY. Any questions regarding this RFP must be sent in writing in advance to Karen Mankin at the above address or fax to (212) 219-5890. All questions submitted will be answered at the Pre-Proposal conference. All proposals must be hand delivered at the Agency Chief Contracting Officer, Room 812, New York, NY 10013.

As a minimum qualification requirement for (1) the serious and persistent mentally ill populations, the proposer must be incorporated as a not-for-profit organizations, and (2) for the young adult populations, the proposer must document site control and identify the source of the capital funding and being used to construct or renovate the building.

Health and Mental Hygiene, 93 Worth Street, Room 812, New York, NY 10013. Karen Mankin (212) 219-5873, kmankin@health.nyc.gov

f16-jy30

#### HOMELESS SERVICES

OFFICE OF CONTRACTS AND PROCUREMENT

SOLICITATIONS

Human / Client Service

SAFE HAVEN OPEN-ENDED RFP – Competitive Sealed Proposals – Judgment required in evaluating proposals -PIN# 071-08S-04-1164 – DUE 08-27-10 – The Department of Homeless Services has issued an Open Ended Request for Proposals (PIN 071-08S-04-1164) as of August 27, 2007

#### **INFORMATION TECHNOLOGY AND TELECOMMUNICATIONS**

**SOLICITATIONS** 

Services (Other Than Human Services)

INTERNET ACCESS THROUGH SERVICE PROVIDERS – Negotiated Acquisition – PIN# 85809NA0002 – DUE 07-28-08 AT 3:00 P.M. – DoITT intends to enter into negotiations with US LEC Communications, Inc. DBA PAETEC Business Services to provide internet service connectivity to the City of New York. Any firm which believes it can provide the required service is invited to indicate via email to acco@doitt.nyc.gov by July 28th, 2008, 3:00 P.M.

The services cannot be timely procured through competitive sealed bidding or competitive sealed proposals.

Department of Information Technology and Telecommunications, 75 Park Place, 9th Floor, New York, NY 10007. Margaret Budzinska (212) 788-6510, acco@doitt.nyc.gov jy18-24

AWARDS

Goods & Services

CITYWIDE ADVANCED METERING **INFRASTRUCTURE PROGRAM** – Negotiated Acquisition - Judgment required in evaluating proposals -PIN# 85807NA00060 – AMT: \$68,327,500.00 – TO: Hexagram, Inc. DBA Aclara RF Systems, Inc., 23905 Mercantile Rd., Cleveland, OH 44122. 🖝 jy22

#### THE CITY RECORD

#### **JUVENILE JUSTICE**

#### SOLICITATIONS

#### Human / Client Service

CORRECTION: PROVISION OF NON-SECURE **DETENTION CENTERS** – Negotiated Acquisition – Judgment required in evaluating proposals PIN# 13007DJJ001 – DUE 11-14-08 AT 3:00 P.M. CORRECTION: The NYC Department of Juvenile Justice (DJJ) is seeking one or more appropriately qualified vendors to provide non-secure detention services for youth. Services shall include, but not be limited to, custody, basic youth care, food, clothing, shelter, education, health care, recreation, court related services, social work and case management services, social skills instruction, group sessions and monitoring and supervision of these services. In addition, the contract will require that a defibrillator shall be located in each program facility and that all staff requiring CPR training shall be certified in use of said defibrillator.

Each program facility will provide at least 10 and no more than 12 beds in accordance with the applicable regulations promulgated by the New York State Office of Children and Family Services (NYS OCFS), 9 N.Y.C.R.R. Section 180 et seq. The Department is seeking to provide services at facilities that will be operational at any time from January 1, 2007 to December 31, 2010. A vendor may submit an offer for more than one Facility Option. Current Agency vendors operating non-secure group homes that have contracts expiring in calendar year 2006 are urged to respond to this solicitation.

All program facilities shall be appropriately equipped to provide services for male or female youth as required by the Department, and be located in one of the five boroughs. The term of the contracts awarded from this solicitation will be for three years and will include an additional three-year option to renew. The anticipated maximum average annual funding available for each contract will be \$1.067.000. excluding start-up costs. Proposed start-up costs will be considered in addition to the proposed annual line item budget. Greater consideration will be given to applicants offering more competitive prices.

If your organization is interested in being considered for award of the subject contract, please hand deliver a written expression of interest addressed to my attention at 110 William Street, 13th Floor, New York, NY 10038. The expression of interest should specifically address the following:

1. Indicate each program facility for which the vendor is submitting.

2. Describe each proposed facility, its location, and proposed date of operation.

3. Attach appropriate documentation demonstrating the current use of each proposed facility and the vendor's site control of the facility for a period of at least 3 years.

4. For each proposed facility, a) Indicate the number of beds to be provided and demonstrate that the facility has the capacity to provide the indicated number of beds.

b) Demonstrate that the facility will be appropriately equipped to provide services for male or female youth.

5. Demonstrate the vendor's organizational capability to: a) Provide the indicated number of beds at each proposed facility. (If the vendor is a current provider, also demonstrate the capability to provide the indicated number of beds in addition to those already provided.) b) Ensure that each proposed facility will be fully operational by required date in accordance with the applicable regulations promulgated by the New York State Office of Children and Family Services (NYS OCFS), 9 N.Y.C.R.R. Section 180 et seq.

6. Demonstrate the quantity and quality of the vendor's successful relevant experience.

7. Attach for each proposed facility three-year annual line item operating budget. Include staffing details. Proposed start up costs should be included in addition to the proposed three-year annual line item operating budget.

All expressions of interest received in the manner set forth will be reviewed to determine if they are responsive to the material requirements of this solicitation. Expressions of

which program facility(ies) the vendor will be awarded a contract.

Use the following address unless otherwise specified in notice, to secure, examine or submit bid/proposal documents, vendor pre-qualification and other forms; specifications/ blueprints; other information; and for opening and reading of bids at date and time specified above. Department of Juvenile Justice, 110 William Street, 20th Floor, New York, NY 10038. Chuma Uwechia (212) 442-7716, cuwechia@djj.nyc.gov

n20-13

#### PARKS AND RECREATION

**REVENUE AND CONCESSIONS** SOLICITATIONS

Services (Other Than Human Services) **OPERATION AND MAINTENANCE OF A NEWSSTAND** Competitive Sealed Bids - PIN# X42-NS - DUE 08-04-08 AT 3:00 P.M. - Located at Rose Hill Park, Bronx. • OPERATION AND MAINTENANCE OF A **NEWSSTAND** – Competitive Sealed Bids – PIN# X25-NS DUE 08-04-08 AT 3:00 P.M. - Located at 177th Street and Westchester Avenue, Hugh Grant Circle, Bronx.

Use the following address unless otherwise specified in notice, to secure, examine or submit bid/proposal documents, vendor pre-qualification and other forms; specifications/ blueprints; other information; and for opening and reading of bids at date and time specified above. Parks and Recreation, The Arsenal-Central Park, 830 Fifth

Avenue, Room 407, New York, NY 10021. Alexander Han (212) 360-1397, alexander.han@parks.nyc.gov

jv10-23

#### SCHOOL CONSTRUCTION AUTHORITY

#### CONTRACT ADMINISTRATION

SOLICITATIONS

Services

BUILDING CONDITIONS ASSESSMENT SURVEY (BCAS) - Competitive Sealed Bids - PIN# SCA08-000113R -DUE 08-05-08 AT 2:00 P.M. - Proposals will be accepted from the following firms:

PB Americas, Inc.; Savin Engineers, P.C.; Architecture and Engineering Group, P.C.; Continental Advisory Services; URS Corp.; Kallen and Lemelson, LLP; STV, Inc.; SCI Engineering, P.C.; DMJM + Harris, Inc.; 3D/International, Inc.; Ysrael A. Seinuk Consulting Engineers; Massand Engineering, P.C.

Use the following address unless otherwise specified in notice, to secure, examine or submit bid/proposal documents, vendor pre-qualification and other forms; specifications/ blueprints; other information; and for opening and reading of bids at date and time specified above. School Construction Authority, 30-30 Thomson Avenue, Long Island City, New York 11101. Seema Menon, Contract Negotiator, (718) 472-8284, smenon@nycsca.org

✓ jy22-28

**REPAIR/REPLACEMENT OF DOOR CLOSERS AND RELATED DOOR HARDWARE** – Competitive Sealed Bids – PIN# SCA-0809P – DUE 08-05-08 AT 11:30 A.M.

Use the following address unless otherwise specified in notice, to secure, examine or submit bid/proposal documents, vendor pre-qualification and other forms; specifications/ blueprints; other information; and for opening and reading of bids at date and time specified above. School Construction Authority, Plans Room Window, Room #1046, 30-30 Thomson Avenue, 1st Floor, Long Island City, New York 11101. K. Idlett (718) 472-8360, kidlett@nycsca.org

jv21-25

PROFESSIONAL STAFFING FOR FACILITIES INSPECTION DIVISION – Competitive Sealed Proposals – PIN# SCA09-00001R – DUE 08-12-08 AT 2:00 P.M. – Proposals will be accepted from the following firms: Aerotek, Ben Thompson Associates, Consulting for Architects, Inc., Future Tech Consultants, HAKS Engineers, PC, Lehigh GIT, Inc., Nontco, Inc. (dba Rotator Staffing), Norfast Consulting Group.

Use the following address unless otherwise specified in notice, to secure, examine or submit bid/proposal documents, vendor pre-qualification and other forms; specifications/ blueprints; other information; and for opening and reading of bids at date and time specified above. School Construction Authority, 30-30 Thomson Avenue, Long Island City, New York 11101. Patricia Geraghty, Contract Negotiator, pgeraghty@nycsca.org

🖝 jy22-25

#### TRANSPORATION

BRIDGES SOLICITATIONS

Construction / ConstructionServices

**BID EXTENSION: REHABILITATION OF 11TH** AVENUE VIADUCT – Competitive Sealed Bids PIN# 84108MNBR241 - DUE 08-19-08 AT 11:00 A.M. BID EXTENSION: Contract Documents Available During the Hours of 9:00 AM -3:00 PM. Rehabilitation (South Section) of 11th Ave. Viaduct between West 30th and West 33rd Streets over LIRR Yard Together With All Work Incidental Thereto in Manhattan. This contract is subject to the Minority-Owned and Woman-Owned Business Enterprise (M/WBE) program created by Local Law 129 of 2005. A deposit of \$100.00 in the form of a certified check or money order made payable to New York City Department of Transportation is required to obtain Contract Bid/Proposal Documents. NO CASH ACCEPTED. Refund will be made only for Contract Bid/Proposal Documents that are returned in its original condition within 10 days after bid opening. Any persons delivering bid documents must enter the building through 220 Church Street, New York, NY. Due to increased building security bidders should allow extra time and ensure that proper photo identification is available upon request. Please ensure that your company's address, telephone and fax numbers are submitted by your company (or messenger service) when picking up contract documents. For additional information please contact Bo Kim at (212) 487-7870. Vendor Source ID #: 52846.

Use the following address unless otherwise specified in notice, to secure, examine or submit bid/proposal documents, vendor pre-qualification and other forms; specifications/ blueprints; other information; and for opening and reading of bids at date and time specified above. Department of Transportation Contract Management Unit, Office of the Agency Chief Contracting Officer, 40 Worth Street, Room 824A, New York, NY 10013. Bid Window (212) 442-7565.

🖝 jy22

# **SPECIAL MATERIALS**

#### **CHANGES IN PERSONNEL**

DEPARTMENT OF BUSINESS SERV. FOR PERIOD ENDING 06/27/08 TITLE SALARY ACTTON PROV EFF DATE

interest determined to be non-responsive will not be further considered. Expressions of interest determined to be responsive will be considered in terms of the following factors:

- Appropriateness of each proposed facility.
- Demonstrated site control of each proposed facility.

• Demonstrated level of organizational capability to provide the proposed number of beds and to ensure that each proposed facility if fully operational by the applicable requisite date.

• Demonstrated quantity and quality of successful relevant experience.

• Annual budget amount and cost effectiveness of the budget

The Department will enter into negotiations with the vendor(s) determined to be the best qualified at the time of evaluation, based on consideration of the above-cited factors. A contract will be awarded to the responsible vendor(s) whose offer(s) is/are determined to be the most advantageous to the City, taking into consideration the price and the other factors set forth in this solicitation. In the case that a vendor is eligible for award of more than one program facility, the Department reserves the right, based upon the vendor's demonstrated organizational capability and the best interest of the City, respectively, to determine how many and for

1111111		_	11011		11011011	1 100 1	DIT DITE
ALAIMO	KARA	S	10033	\$85000.0000	INCREASE	YES	04/01/08
ELISON	VICTORIA	L	10234	\$14.0000	APPOINTED	YES	06/10/08
HASLAM	JULIA	0	12158	\$78637.0000	APPOINTED	NO	06/16/08
JUILLARD	FLORENCE		10234	\$14.0000	APPOINTED	YES	06/01/08
MOHAMED	ISMAIL	Α	10026	\$93720.0000	INCREASE	YES	06/02/08
PAYAWAL	MARISCEL	Α	10232	\$12.2900	APPOINTED	YES	05/27/08

#### HOUSING PRESERVATION & DVLPMNT FOR PERTOD ENDING 06/27/08

			TITLE				
NAME			NUM	SALARY	ACTION	PROV	EFF DATE
ALSTON	SONJA		10251	\$31845.0000	RETIRED	NO	06/12/08
BIELECKI	TOMASZ	s	22122	\$47981.0000	RESIGNED	YES	06/01/08
GITTENS	DENA		56058	\$48499.0000	INCREASE	YES	09/16/07
GOLD	THERESA	м	10124	\$47563.0000	INCREASE	YES	06/08/08
HOQUE	MD	М	34202	\$51169.0000	RESIGNED	YES	06/08/08
KARAKATTU	THOMAS	G	31670	\$47408.0000	RESIGNED	YES	04/13/08
KINSEY	PATRICE	L	10124	\$42510.0000	RESIGNED	NO	06/10/08
KRONI	LIZANA	D	22507	\$62721.0000	INCREASE	YES	06/08/08
LAZARUS	LAURA	0	95532	\$148569.0000	RESIGNED	YES	05/18/08
LEE	RAKEECHA	L	10251	\$32000.0000	INCREASE	YES	06/08/08
LEICHT	HOLLY	М	95532	\$148569.0000	INCREASE	YES	05/25/08
MC PHERSON	ANNFIENA	v	31670	\$41621.0000	RESIGNED	YES	06/08/08
NATHAN	GUIRLAND		40510	\$35413.0000	APPOINTED	YES	06/08/08
PITRE	CARMEN	т	80112	\$38643.0000	RESIGNED	NO	06/04/08
POU	MAGALY		56057	\$29882.0000	APPOINTED	YES	06/15/08
QUART	DAVID	Α	95566	\$95000.0000	RESIGNED	YES	05/18/08
RHABURN	ALVIN	G	10251	\$29155.0000	RESIGNED	YES	06/04/08
RODRIGUEZ	MINERVA	м	56056	\$29155.0000	RESIGNED	YES	06/03/08
WEINBERG	ROBERT		12627	\$59105.0000	RETIRED	NO	10/01/07
WELLS	KATHERIN	J	83006	\$74536.0000	RESIGNED	YES	05/11/08

🖝 jy22