Flatbush Avenue Bus Priority

Mayor Eric Adams Commissioner Ydanis Rodriguez

Kickoff Meeting – June 30, 2022










Table of Contents

- 1. Background
- 2. Bus Priority Toolkit
- 3. Next Steps
- 4. Discussion







Background








Transit Improvement Summit

On June 16th, Mayor Eric Adams and MTA Chair and CEO Janno Lieber announced a new collaborative effort to improve transit service for New Yorkers, which will:

- 1. Complete **150 miles** of new and enhanced bus lanes and busways over the next 4 years
- 2. Launch planning and community outreach for the next round of bus priority projects, **including Flatbush** Avenue
- 3. Expand **automated enforcement and transit signal priority** at traffic signals and expand the Automated Bus Lane Enforcement (ABLE) program on MTA buses
- 4. Prioritize **bicycle**, **micromobility**, and **pedestrian access** to transit
- 5. Address **quality-of-life issues** in the subway system and expand public information systems






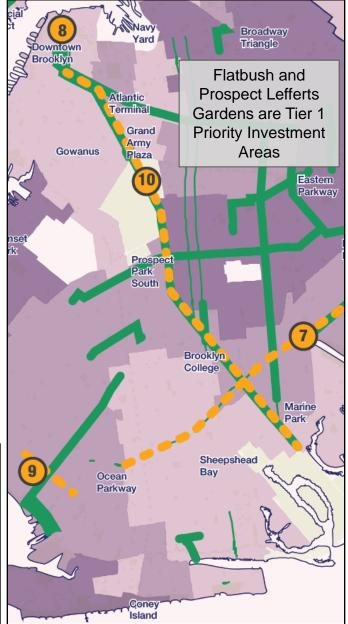


NYC Streets Plan (2021)

Transit goals of the Streets Plan:

- 1. Increase sustainable travel modes by reconfiguring streets and making more attractive choices available for New Yorkers to support the continued growth of NYC while reducing congestion and emissions
- 2. Expand access to job opportunities and encourage job creation through faster and more reliable transportation options
- 3. Allow all New Yorkers, regardless of ability, to get around the city in multiple ways without encountering barriers to travel









Why Flatbush Avenue?

- Critical cross-borough
 transportation corridor
- 118,000 average daily bus riders (2019) on 12 routes, serving neighborhoods that are Priority Investment Areas
 - B41 has 22,500 average daily riders
- Slow bus speeds
- 164 people have been killed or seriously injured on Flatbush Ave in the last 5 years. Flatbush Ave is a Vision Zero priority corridor for safety improvements







Recent Projects on Flatbush Avenue

- NYCDOT has implemented or is planning numerous safety and operational projects on Flatbush recently, including, but not limited to:
 - Congested Corridor Project (2015)
 - Flatbush Avenue and Atlantic Avenue
 Pedestrian Improvements (2018)
 - Hillel Place Plaza (2018 in temporary materials, capital buildout in 2026)
 - Protected Bike Lane along Prospect Park (2020)
 - Flatbush Ave/Utica Ave/Ave S Pedestrian Improvements (2024)
 - Flatbush Avenue Safety Improvements Livingston St to Pacific St Capital Project (2026)







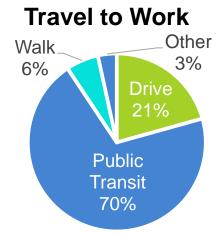


Demographics

Brooklyn CBs 2, 6, 8, 9, 14, 17, and 18

- 985,000 residents
- 59% of households have no access to a private vehicle
- 76% commute to work via public transit, walking, or biking
- 69% of residents are non-White
 - 44% Black, 12% Hispanic, 7% Asian, 7% Other

BETTERBUSES





Source: Demographics – 2020 US Census, Commute to work/vehicles available – 2015-2019 American Community Survey



Flatbush Avenue Overview

- Connects downtown Brooklyn to commercial hubs, cultural and educational institutions and medical care in three major sections:
- Tillary St to Empire Blvd
 - Access to the Manhattan Bridge, neighborhood retail and residential uses, Atlantic Terminal/Barclays Center, Brooklyn Hospital Center
- Empire Blvd to Nostrand Ave
 - Neighborhood retail and residential uses, Brooklyn College, Erasmus Hall HS, Kings County Hospital
- Nostrand Ave to Kings Plaza
 - Access to the Rockaways/Floyd Bennett Field, neighborhood retail and residential land uses, Kings Plaza Mall, Mount Sinai Brooklyn Hospital

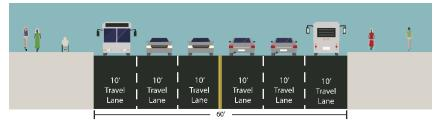




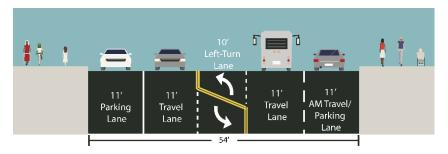


Flatbush Avenue: Multiple Roadway Cross-Sections

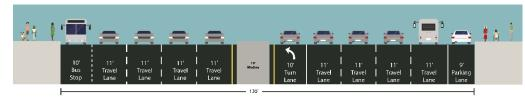
- Tillary St to Empire Blvd
 - 60' to 80' cross-section with 2-3 travel lanes in each direction with or without parking
 - Protected bike lane along
 Prospect Park
- Empire Blvd to Nostrand Ave
 - 54' to 60' cross-section with 1-2 travel lanes in each direction and parking
- Nostrand Ave to Kings Plaza
 - 64' cross-section north of Avenue
 S with 2 travel lanes and parking in each direction
 - 130' cross-section south of Avenue S with at least 3 travel lanes in each direction, parking, and medians



Nevins St to Livingston St



Caton Ave to Linden Blvd



South Approach at Avenue T





Transit

- B41 is the primary route on Flatbush Ave operating local and limited service from Kings Plaza/Bergen Beach to downtown Brooklyn
- Secondary routes include B9, B67, B103, Q35, and BM2
- Several other routes also operate on Flatbush Ave for short parts of their routes
- Buses on Flatbush Ave provide critical connections to numerous destinations within Brooklyn, as well as to the Rockaways and midtown Manhattan

11

BETTERBUSES

 Connections to B/D, N/Q/R, 2/3, 4/5, S subways; Long Island Railroad



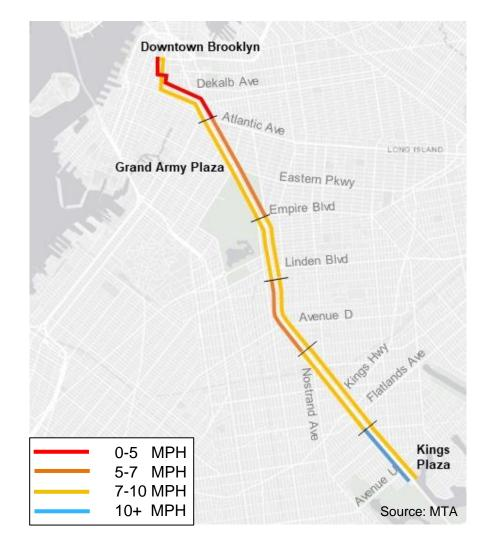
• B41 is t





B41 Limited Bus Speeds – AM Peak Period (6-10 AM)

- Buses move slowly throughout the corridor, especially northbound between Atlantic Ave and Cadman Plaza
- AM peak period trips take 5 minutes longer than overnight trips
- Traffic congestion and doubleparking cause slowdowns throughout the corridor and approaching the northbound terminal







B41 Limited Bus Speeds – PM Peak Period (3-7 PM)

- Buses move slowly throughout the corridor, especially in the southbound direction from Empire Blvd to Nostrand Ave and northbound in Downtown Brooklyn
- PM peak period trips take 9-11 minutes longer than overnight trips
- Traffic congestion and doubleparking cause slowdowns, especially in commercial areas









Safety

- Flatbush Ave is a Vision Zero priority corridor, with 10 Vision Zero priority intersections:
 - Tillary St
 - Myrtle Ave
 - Dekalb Ave
 - Fulton St
 - Lafayette Ave
 - Atlantic Ave
 - Linden Blvd
 - Church Ave
 - Nostrand Ave
 - Avenue U
 - In addition to transit improvements, DOT will study safety enhancements for all roadway users



Flatbush Ave, Tillary St to Avenue V Injury Summary, 2016-2020 (5 years)

	Total Injuries	Severe Injuries	Fatalities	KSI
Pedestrian	527	45	7	52
Bicyclists	206	14	0	14
Motor Vehicle Occupant	2,337	96	2	98
Total	3,070	155	9	164







Bus Priority and Safety Toolkit







Bus Priority Toolkit



Woodhaven Blvd, QN




161st St, BX





Hylan Blvd, SI



14th St, MN

Broadway, QN







Bus Stops Toolkit



Nostrand Ave, BK



86th St, MN



Hylan Blvd, Sl











Pedestrian Safety Toolkit



Fordham Rd, BX



Kings Hwy, BK



149th St, BX











Parking Toolkit





19

BETTERBUSES





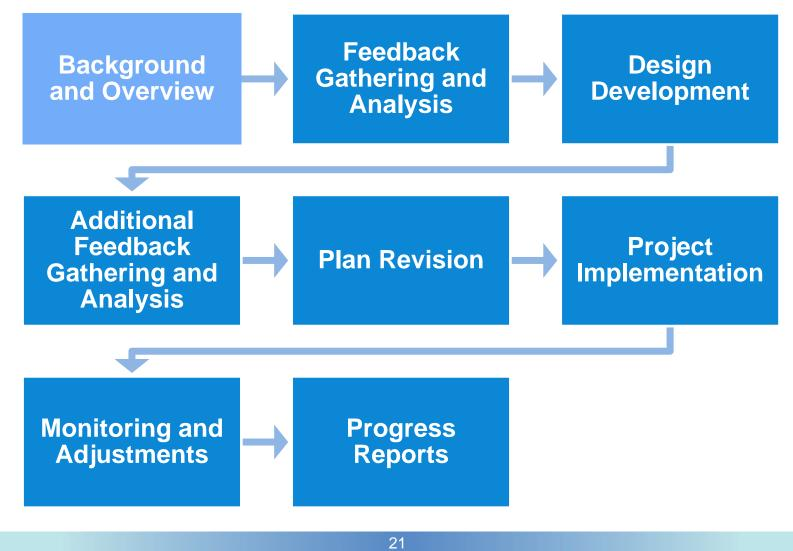
Next Steps







Project Process









Project Timeline

June 2022

Hold Kickoff Meeting

Summer/Fall 2022

- Initiate Data Collection
- Begin Outreach to Community Advisory Board/Community Boards
- Develop Conceptual Plans

2023

- Continue Outreach and Plan Development
- Estimated Implementation







Discussion





Open Discussion

- How does Flatbush Ave operate right now? What works & doesn't work?
- What issues do you see on Flatbush Ave?
 - Affecting you or your organization & its members, clients or customers
 - Affecting the people who travel on Flatbush Ave and the neighborhood as a whole
- Which DOT and MTA tools sound most useful?
- What role can DOT and MTA take to make Flatbush Ave work better?











Thank you!



