MOSHOLU PKWY AND SEDGWICK AVE

Goulden Av

Community Board 7 Transportation Committee

February 6, 2020



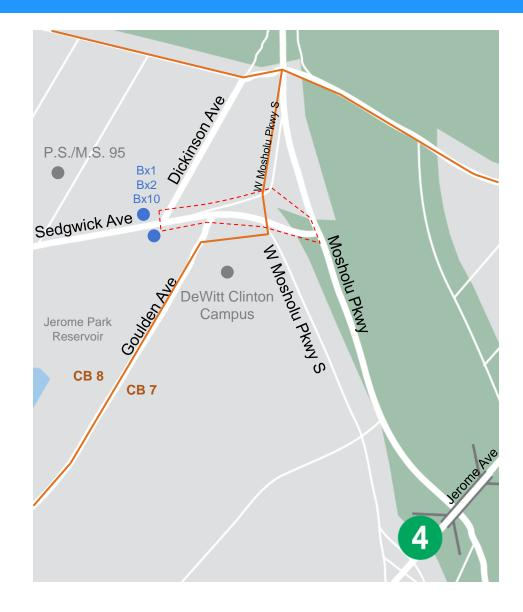


Background



BACKGROUND


- Community request for safety improvements at Sedgwick Ave and Dickinson Ave
- Walkthrough with DOT and DeWitt Clinton regarding the closed slip lane in front of the school in October 2017
- Near three high schools and one elementary school
- Nearby transit: Bx1, Bx2, Bx10



2 total pedestrian injuries on Sedgwick Ave, 1 of which was a severe injury

Sedgwick Ave – Dickinson Ave to Mosholu Pkwy, BX Injury Summary, 2013-2017 (5 years)

	Total Injuries	Severe Injuries	Fatalities	KSI
Pedestrian	2	1	0	1
Bicyclists	0	0	0	0
Motor Vehicle Occupant	40	0	0	0
Total	42	1	0	1



Existing Conditions





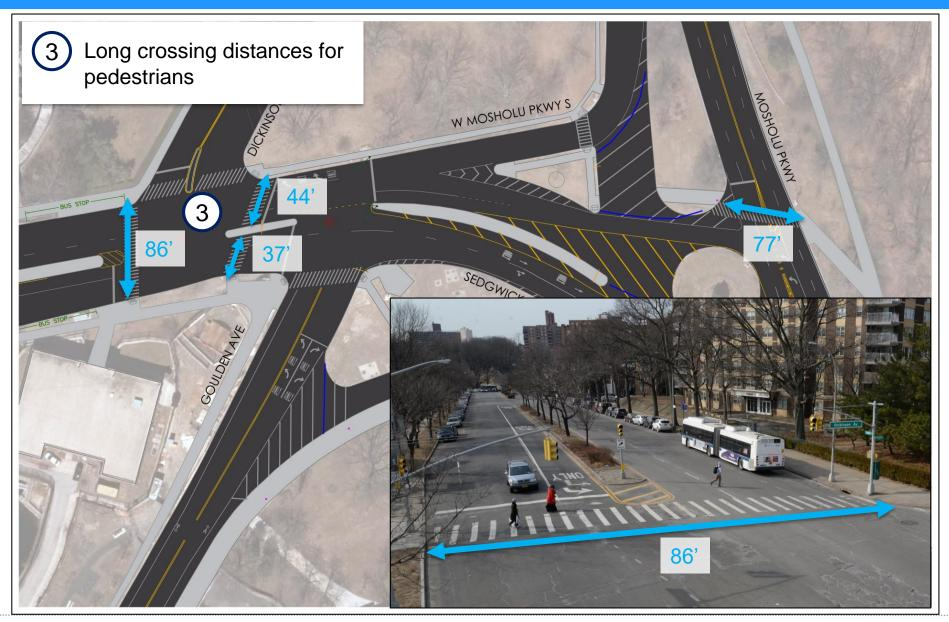


W Mosholu Pkwy S and Sedgwick Ave have separate green lights, observations show drivers and pedestrians are confused on how to proceed

2

SEDGWICK AV

DSHOLU PKNY



TOOLKIT







Crosswalks

Signal Timing Adjustments

Curb Regulations and Signage



Painted Pedestrian Space with Flexible Delineators



Stop Controls

Proposal



PROPOSED CONDITIONS



PROPOSED CONDITIONS - VEHICLES

W MOSHOLU PKWY S

NSONALS

Close W Mosholu Pkwy S slip lane and realign road as perpendicular with Sedgwick Ave

GOULDENAVE

Clarify vehicle movements and reduce wait time

MOSHOLU

W MOSHOLU PKWY S

PKW

PROPOSED CONDITIONS - PEDESTRIANS



- Relocate pedestrian crossing to stop control
- Paint median tip extensions to shorten pedestrian crossings

Mosholu Pkwy and Paul Ave

PROJECT SUMMARY

- Remove W Mosholu Pkwy S slip lane
- Install W Mosholu Pkwy S right turn only lane with stop control
- Install painted sidewalk/island extension on north curb of Sedgwick Ave
- Install two painted median tip extensions at Dickinson Ave
- Install one painted curb extension at Mosholu Pkwy
- Adjust signal timing at Sedgwick Ave and DickinsonAve/Goulden Ave



BENEFITS



- Clarifies traffic movements
- Provides safer, shorter pedestrian crossings
- Fills gap in pedestrian network

THANK YOU!

Questions?





nyc.gov/dot