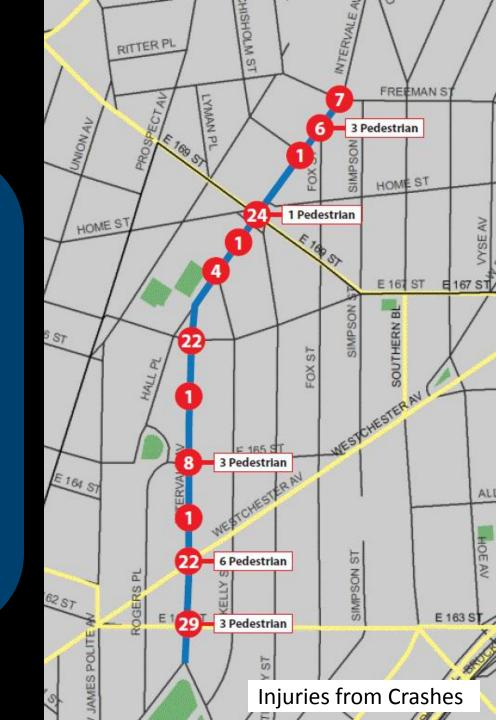



## **Project Background**

- DOT reduced one block of Intervale
   Ave (from Louis Nine Blvd to Freeman
   St) from 4 to 2 lanes
- Bronx CB 2 requested improvements at Intervale Ave and Dawson St
- Senator Ruben Diaz made a request for traffic calming for the corridor under Vision Zero
- High Crash Corridor ranking with 10.1 KSI/mile in the top third of corridors in Bronx (2009-2013)
- Located in Vision Zero Priority Area
- Average of 65% of vehicles on Intervale Ave speed

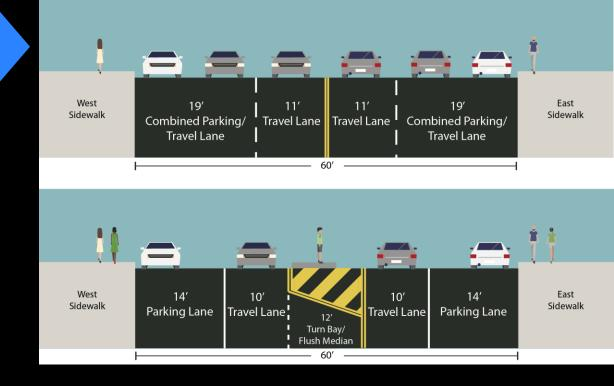


### **Existing Corridor Conditions**



2 northbound and 2 southbound lanes + low vehicular volumes (<than 200 vehicles each direction) = excess capacity

# **Corridor Proposal**



Example of Configuration: Longwood Avenue, Bronx



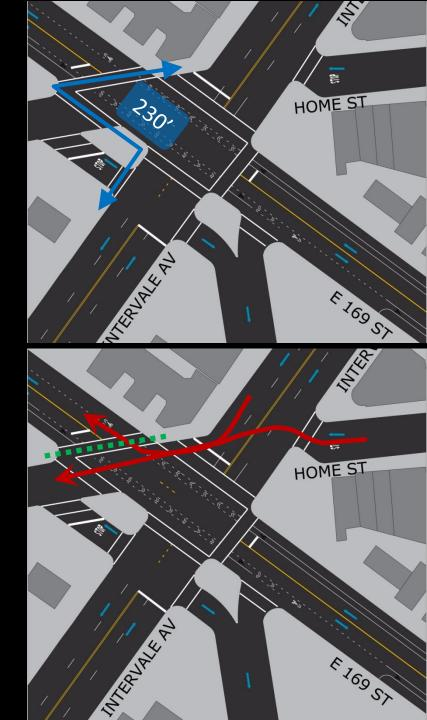


# Intervale Ave & 169th St

Crosswalk does not continue along Intervale Ave

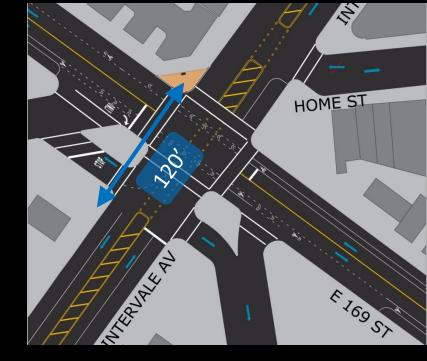
Wide, complicated intersection due to alignment with Home St

High speed turns and poor visibility to recessed crosswalk put pedestrians at risk



# Intervale Ave & 169th St

Continue crosswalk along Intervale



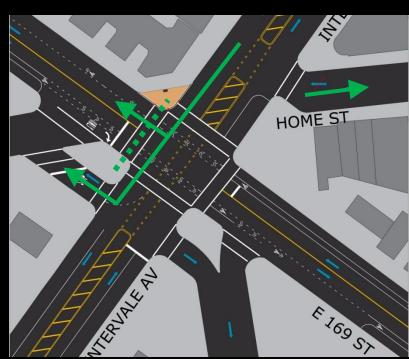
Normalize right turn and relocate turn to Home St to slip lane

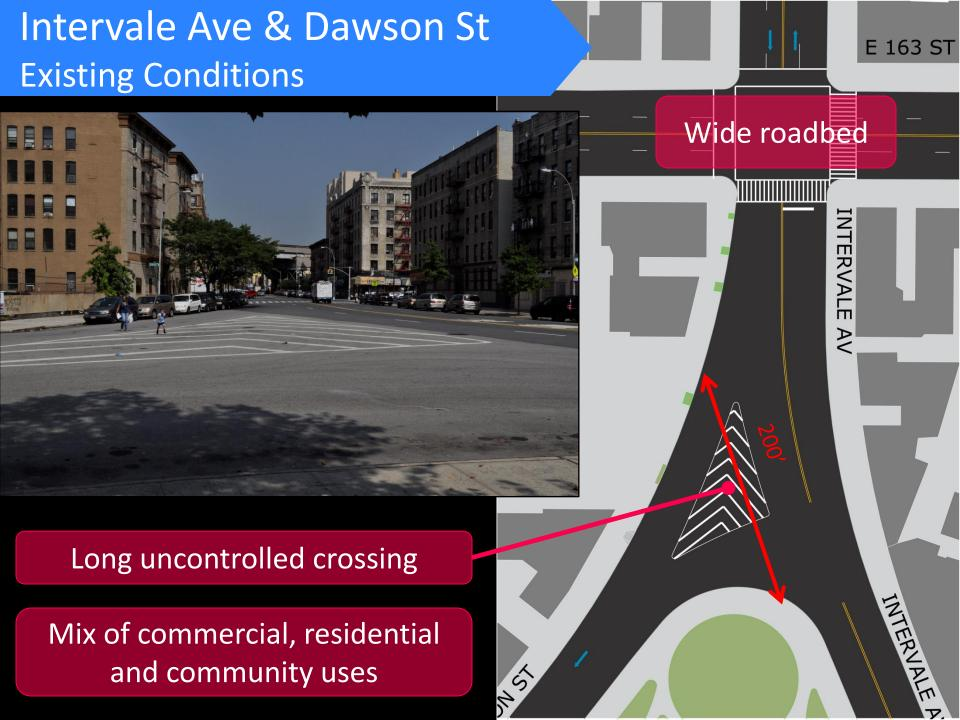
Reverse Home St to Southern Blvd

(pending CB 3 approval) to simplify

intersection and reduce

pedestrian/vehicle conflicts





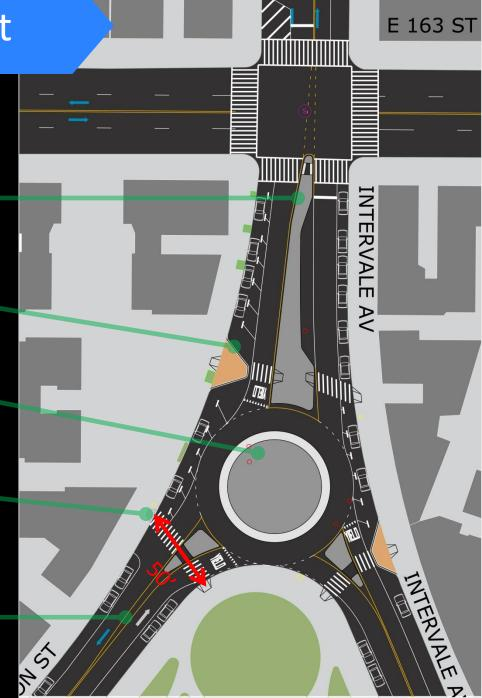
Construct median and add parking

Install curb extensions

Construct roundabout and splitter islands

Mark crosswalks

Make Dawson Street twoway from Intervale Ave to Longwood Ave



#### **Corridor Overview**

- Reduce vehicle weaving
- Clarify vehicular movements
- Reduce speeding
- Provide refuge to pedestrians
- Add crossings

