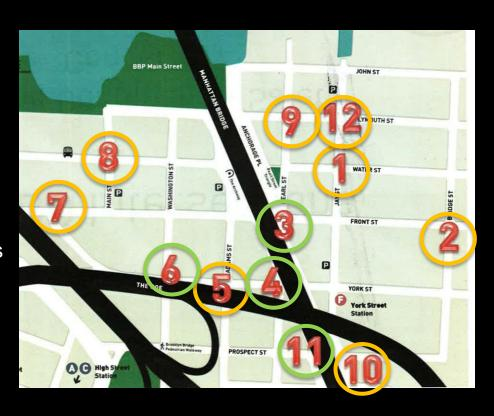



#### Project Area & Background

- DUMBO has abnormal street grid conditions due to the Manhattan Bridge and BQE structures
  - atypical pedestrian access
  - challenging sight lines
- Walkthrough with community December 2013
- Request from BID February 2014 for bicycle and pedestrian improvements at 12 locations
  - 8 addressed by other units
  - 4 became proposal
- Correspondences with CM Levin's office in May 2014
- Includes elements of Transportation Alternatives' Jay St Reimagining
- Nearby Capital Project presented July 2013



# Rapid Response Toolkit

- Pavement markings
- New signage
- Painted and/or textured surfaces
- Concrete triangle and neckdown
- Granite paver crosswalk treatment
- Signals





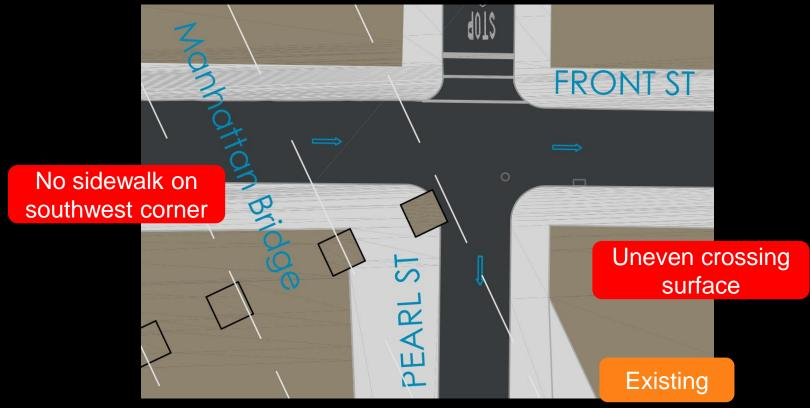













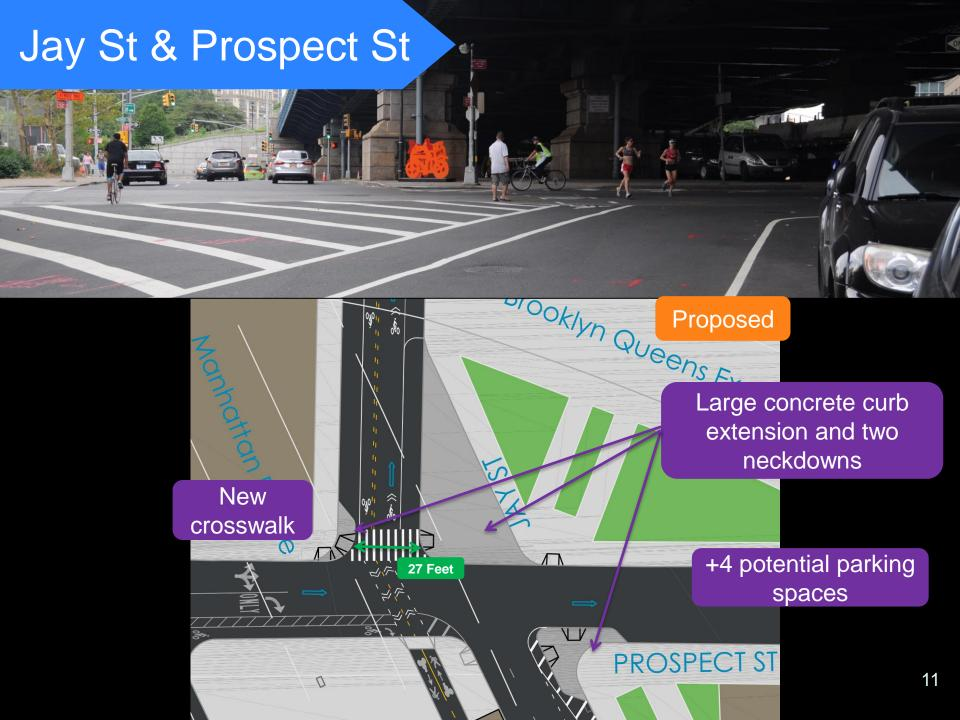




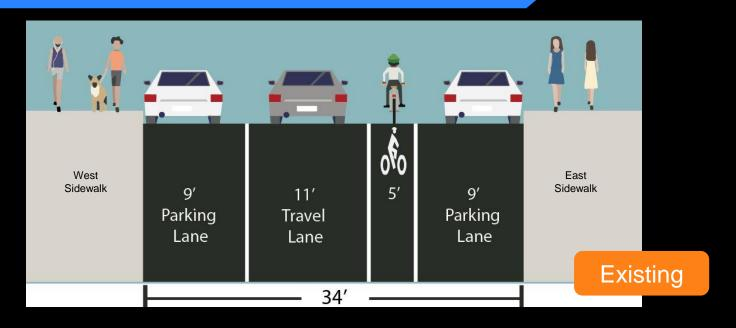


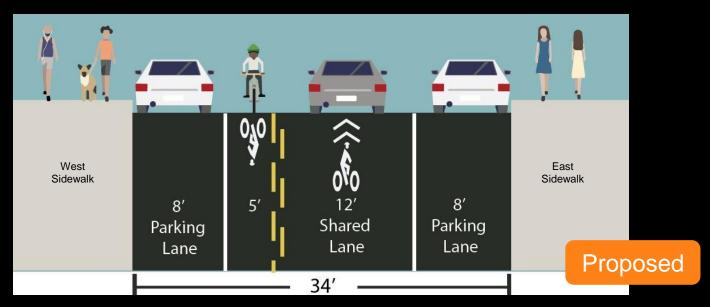




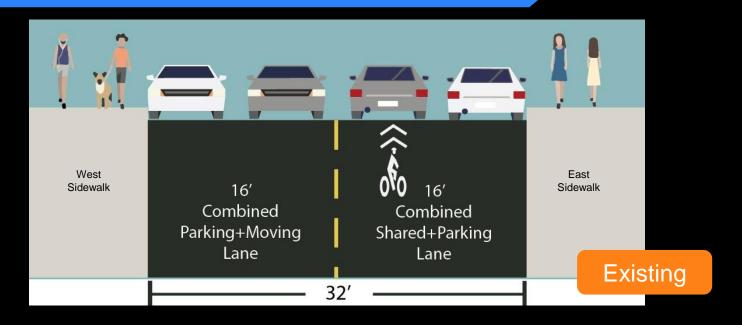


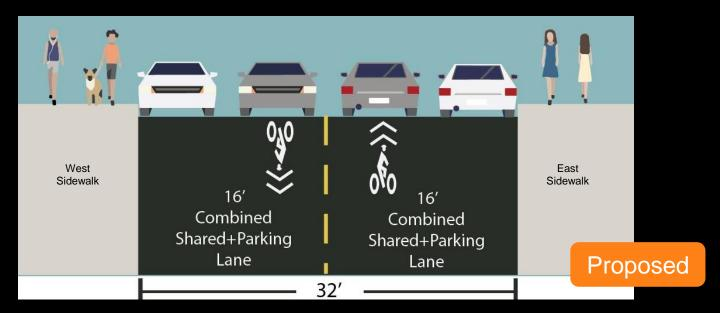
#### Jay St between Prospect and York

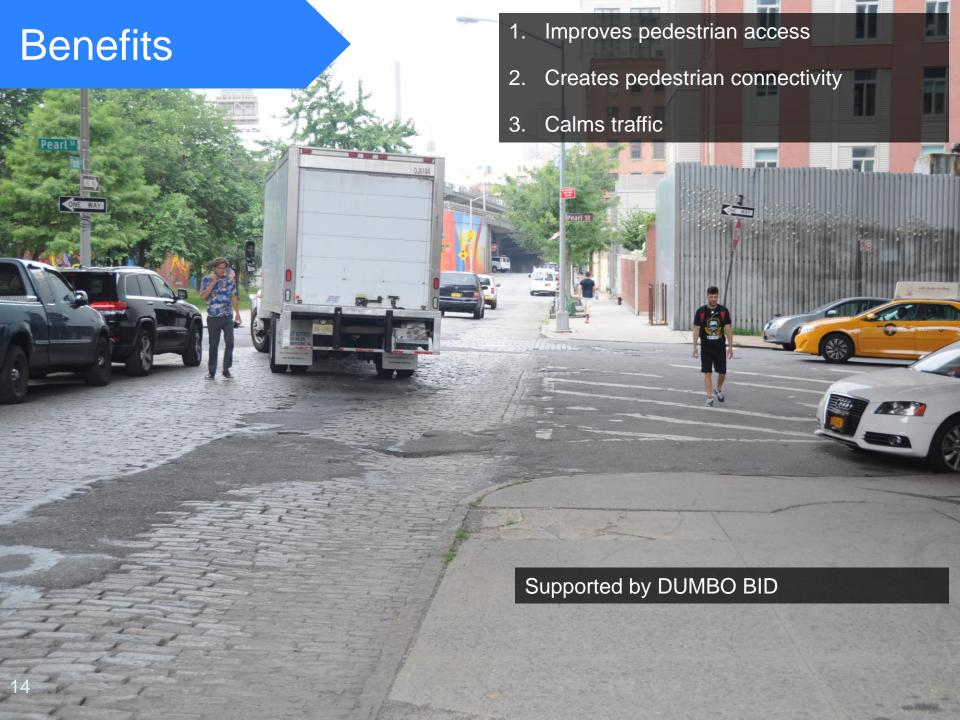




### Jay St between York and John







## Summary

- 1. York St and Washington St: build concrete sidewalk extension, mark parking lanes and bike route, and potentially add parking to the south curb.
- 2. Pearl St and Front St: build concrete neckdown and granite paver crosswalk
- 3. <u>Pearl St and York St</u>: build large concrete triangle island and painted pedestrian space, with two granite paver crosswalks
- 4. <u>Jay St and Prospect St</u>: build large curb extension on NE corner and neckdowns on NW and SE corners, mark crosswalk on the north leg. Potentially add parking along new concrete.
- 5. <u>Jay St Corridor</u>: mark contraflow bicycle lane between Prospect St and York St, mark two way shared lane between York St and John St.



