



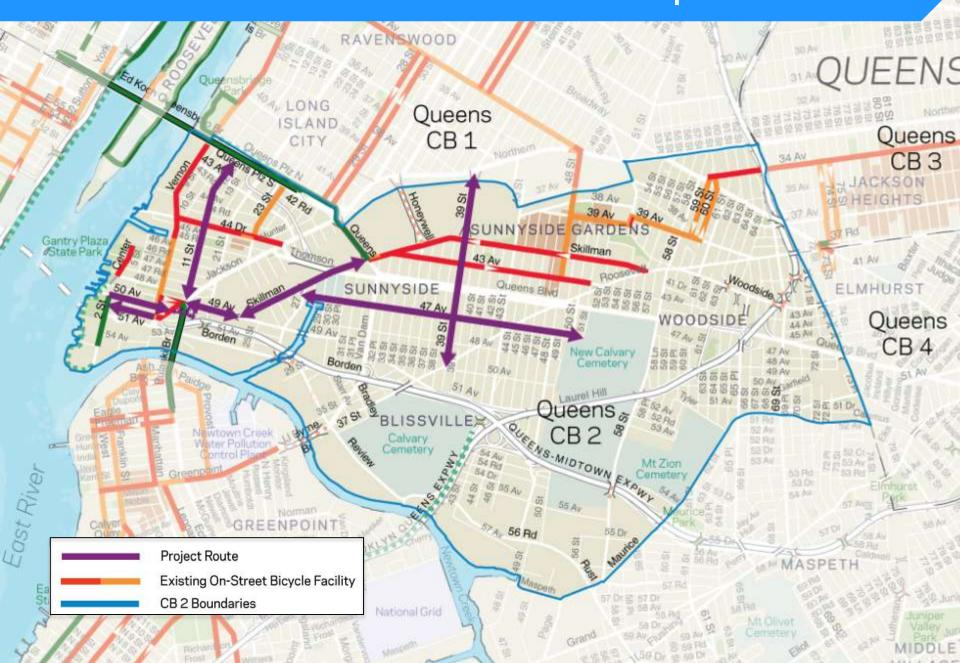
Project Background

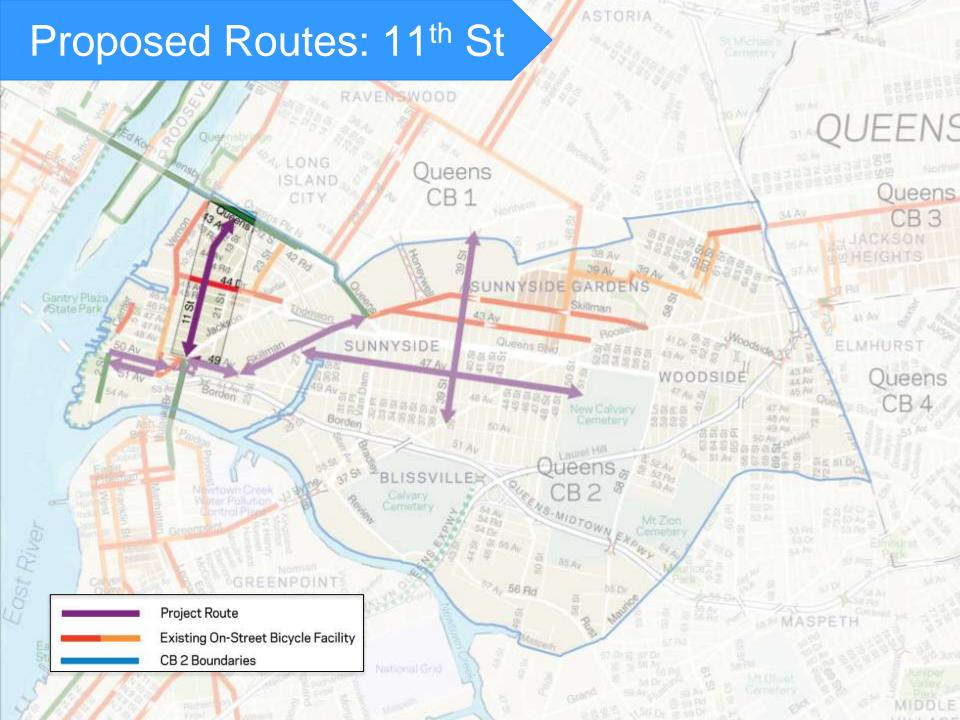
- CB2 Requested Community
 Planning Process
 - Community Route Identification
 - Bike Forum, March & July 2012
 - Evaluation of Routes
 - Development of Project
 Priorities and Phasing
 - Presentation to CB 2Transportation CommitteeJune 2013






Routes Recommended for 2014 Implementation





Existing Conditions: 11th St



Proposed Facilities: 11th St

Enhanced Shared Lane



Proposed for 11th St between 44th Dr and 49 Av

Existing Conditions: 11th St 11th St

Proposed Facilities: 11th St



Proposed for 11th St between 44 Dr and Queens Plaza South

Proposed Routes: 50th Av & 51st Av RAVENSWOOD LONG Queens ISLAND 43 Av SUNNYSIDE GREENPOINT Project Route Existing On-Street Bicycle Facility CB 2 Boundaries



Proposed Facilities: 50th Av & 51st Av





Proposed for 50th Av



Proposed Facilities: 50th Av & 51st Av

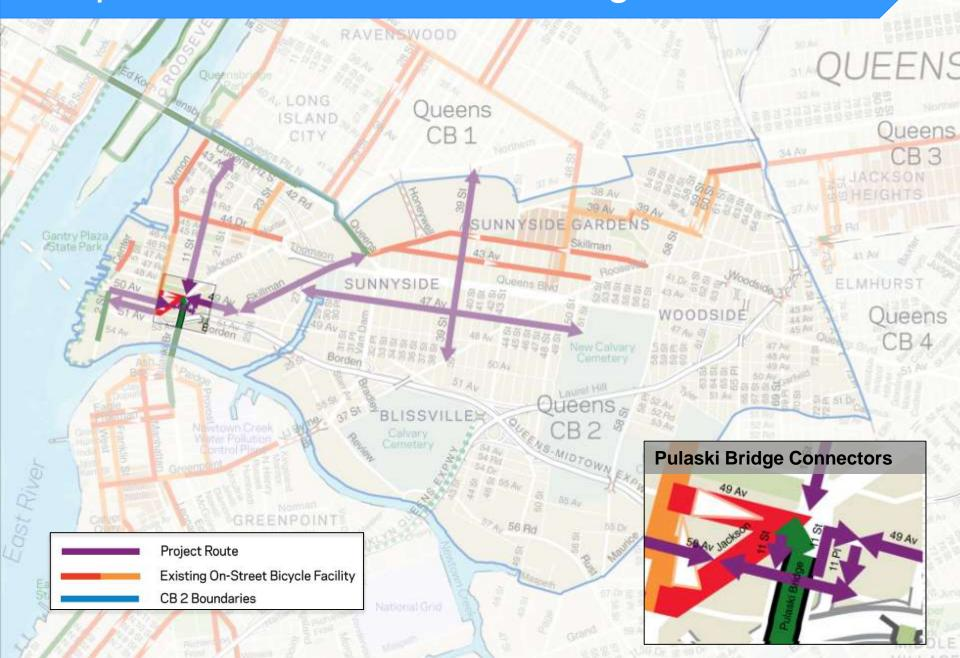
Bike Lane






Proposed for 51St Av

Proposed Routes: Pulaski Bridge Connectors



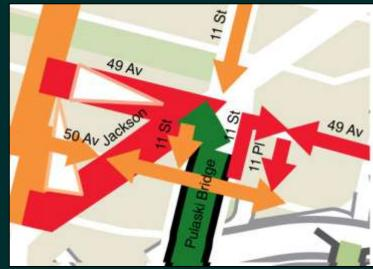
Existing Conditions: Pulaski Bridge Connectors



Proposed Facilities: Pulaski Bridge Connectors


Shared Lane





Proposed for 11th St (southbound)

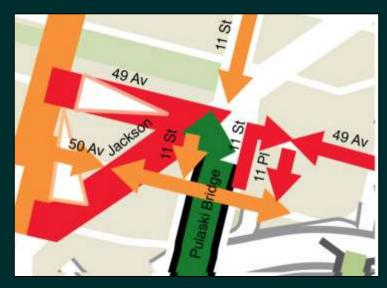
Existing Conditions: Pulaski Bridge Connectors



Proposed Facilities: Pulaski Bridge Connectors

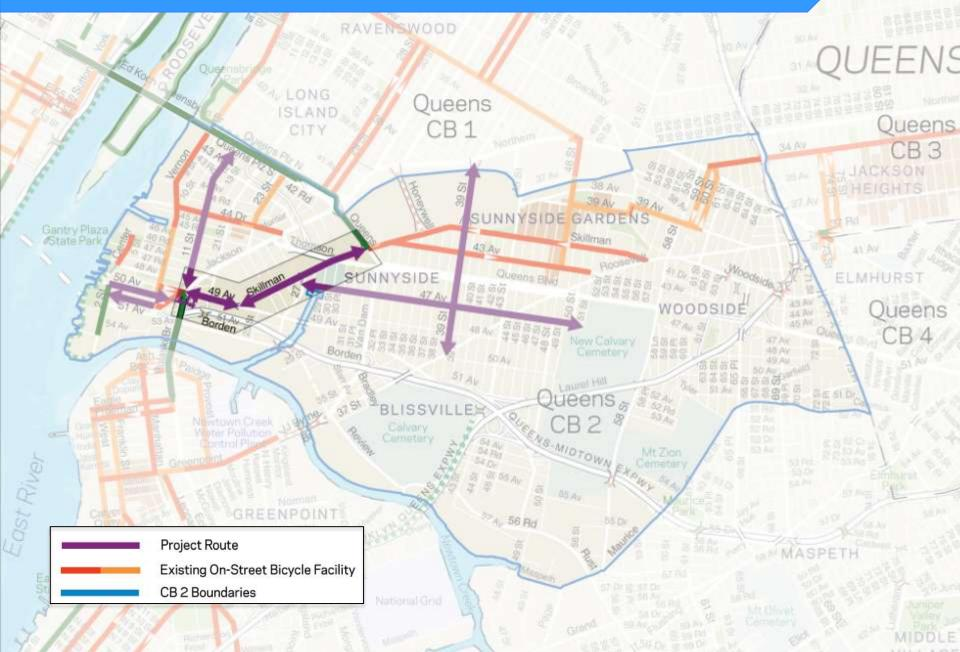
Bike Lane





Proposed for 11th St (northbound) and 11th Pl

Proposed Routes: 49th Av & Skillman Av





Proposed Facilities: 49th Av & Skillman Av

Buffered Bike Lane





Proposed for western section of 49th Av between Skillman Av and 11th PI



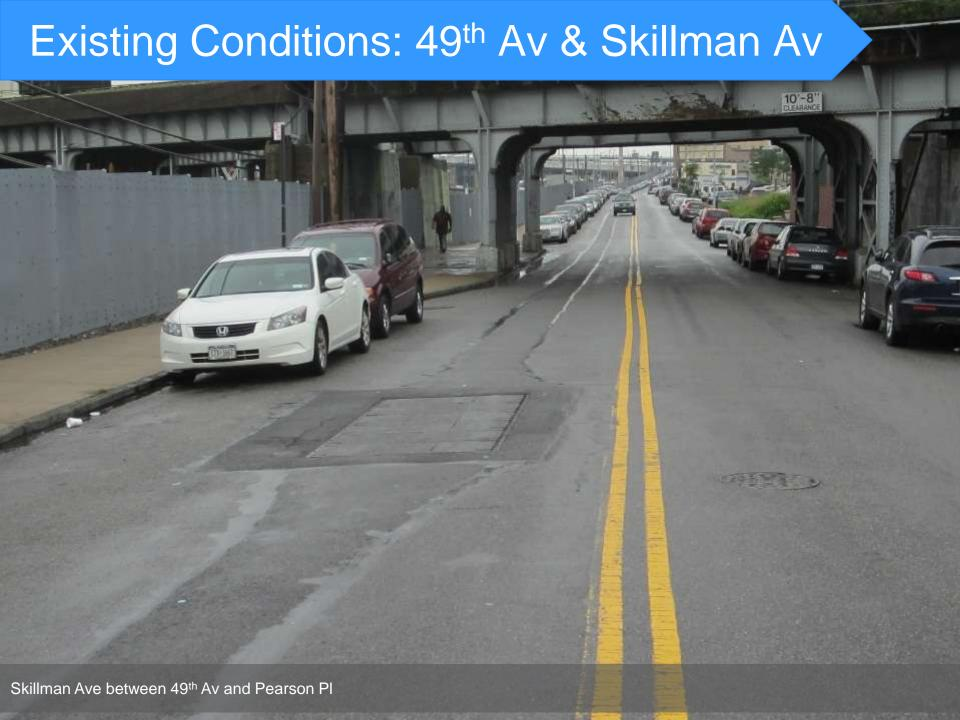
Proposed Facilities: 49th Av & Skillman Av

Bike Lane





Proposed for eastern section of 49th Av between Skillman Av and 11th Pl

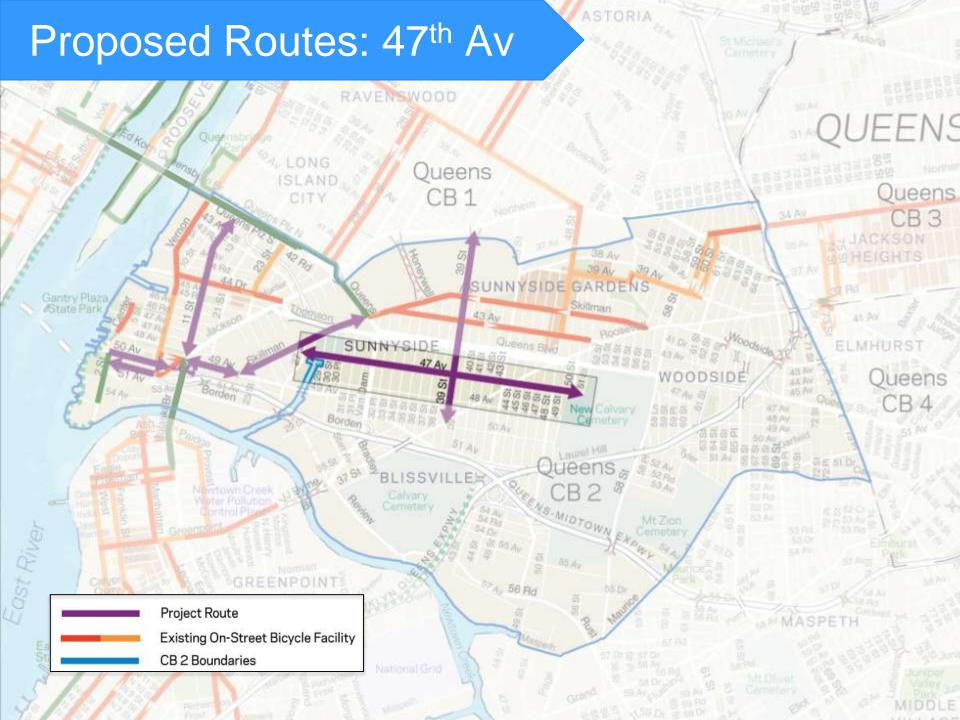


Proposed Facilities: 49th Av & Skillman Av





Proposed for Skillman Ave between Queens Blvd and 29th Av

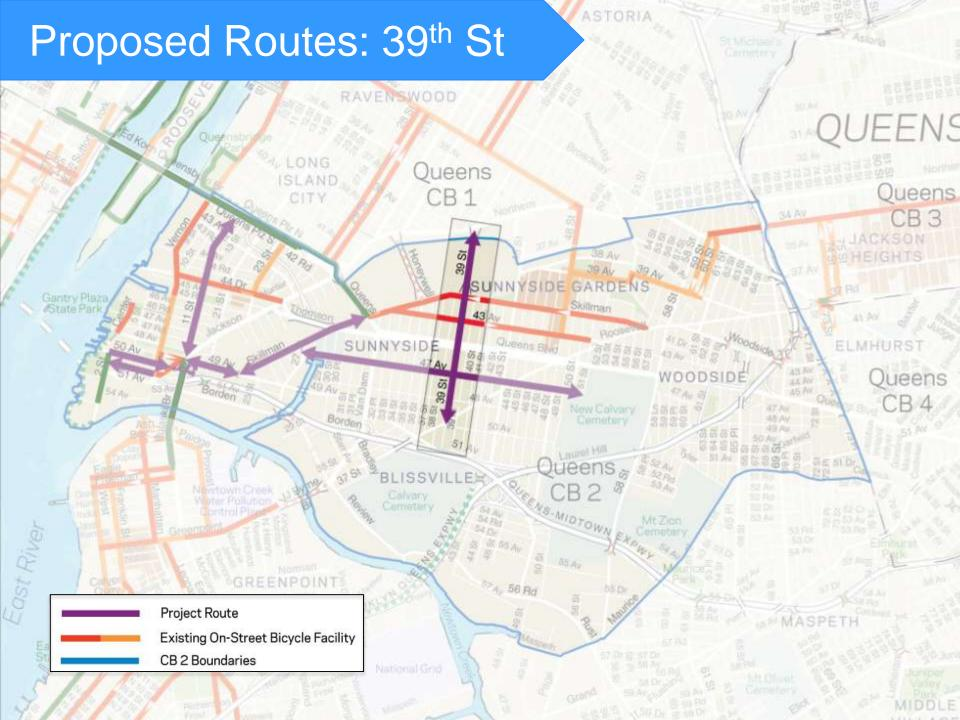


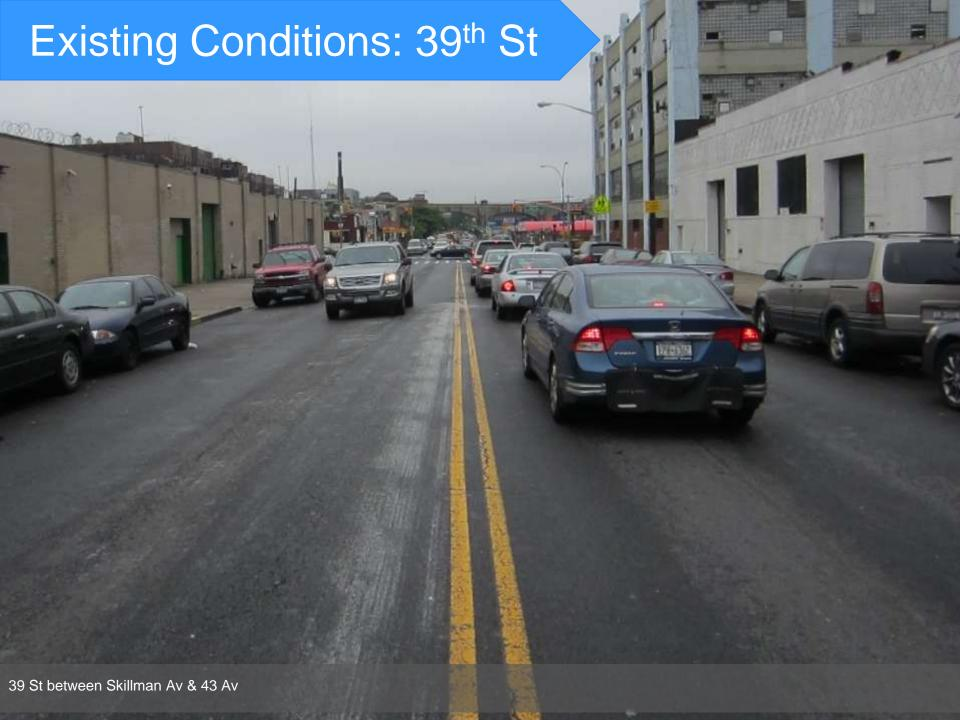


Proposed Facilities: 47th Av



Proposed for 47th Av





Proposed Facilities: 39th St





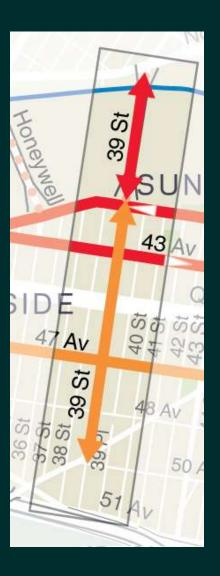
Proposed for 39 St between 50th Av and Skillman Av



Proposed Facilities: 39th St

Buffered Bike Lane



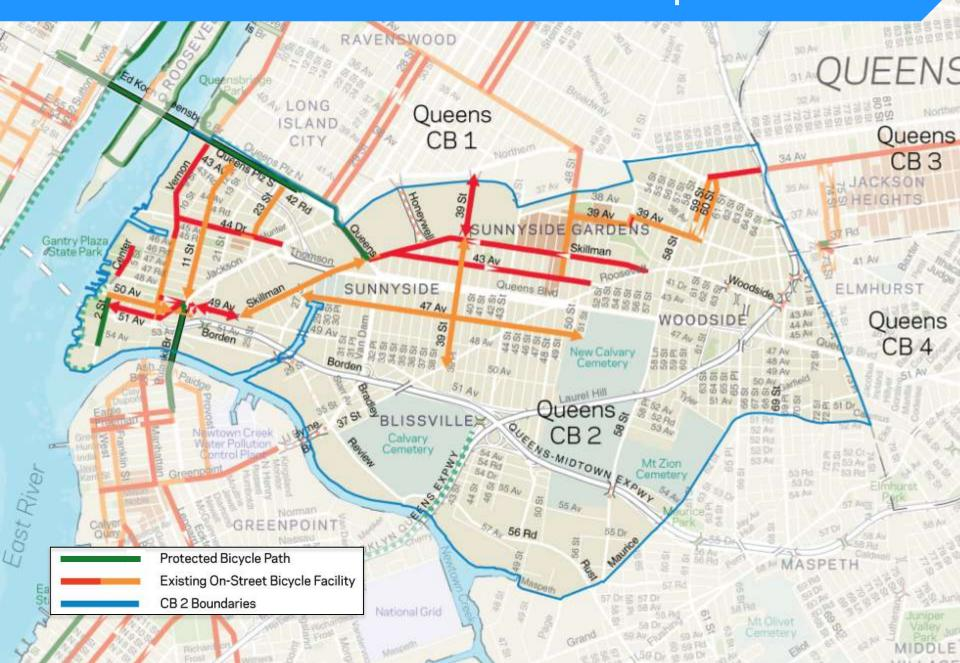


Proposed for 39 St Bridge

Summary of Plans

| Route | Street Limits | Enhanced Shared Bike Lane | Shared Bike Lane | Bike Lane | Buffered Bike Lane |
|------------------------------|---|---------------------------------|------------------------|--------------|-----------------------|
| 11 th St | 44 th Dr to 49 th Av | X | | | |
| | 44 th Dr to Queens Plaza South | | X | | |
| 50 th Av | 11 th PI to 2 nd St | | X | | |
| 51 st Av | Vernon Blvd to 2 St | | | X | |
| Pulaski Bridge Connectors | 11 th St: Jackson Av to 50 th Av | | X | | |
| | 11 th St: 49 th Av to 50 th Av | | | X | |
| | 11 th PI: 49 th Av to 50 th Av | | | X | |
| 49 th A <i>V</i> | Pulaski Bridge to 21st St | | | X | X |
| | 49 th Av Bridge | | | X | |
| Skillman Av | 49 th Av to Queens Blvd | | X | | |
| 47thAv | Skillman Av to 51 St | | X | | |
| 39 th St | 50 th Av to Skillman Av | | X | | |
| | 39 th Av Bridge | | | | X |

Routes Recommended for 2014 Implementation



Summary of Benefits

- Organizes street traffic in CB2
- Provides east-west bicycle connections to Sunnyside and the East River Ferry
- Provides north-south bicycle connections to
 Queensboro Bridge, Pulaski Bridge, and Astoria
- Two parking spaces removed on Skillman Av

Questions?

Thank You