

Commissioner Janette Sadik-Khan New York City Department of Transportation Presented June 6, 2013 to Community Board 2





Queens East River North Shore Greenway

Background

- Queens East River Greenway
- Vernon Boulevard

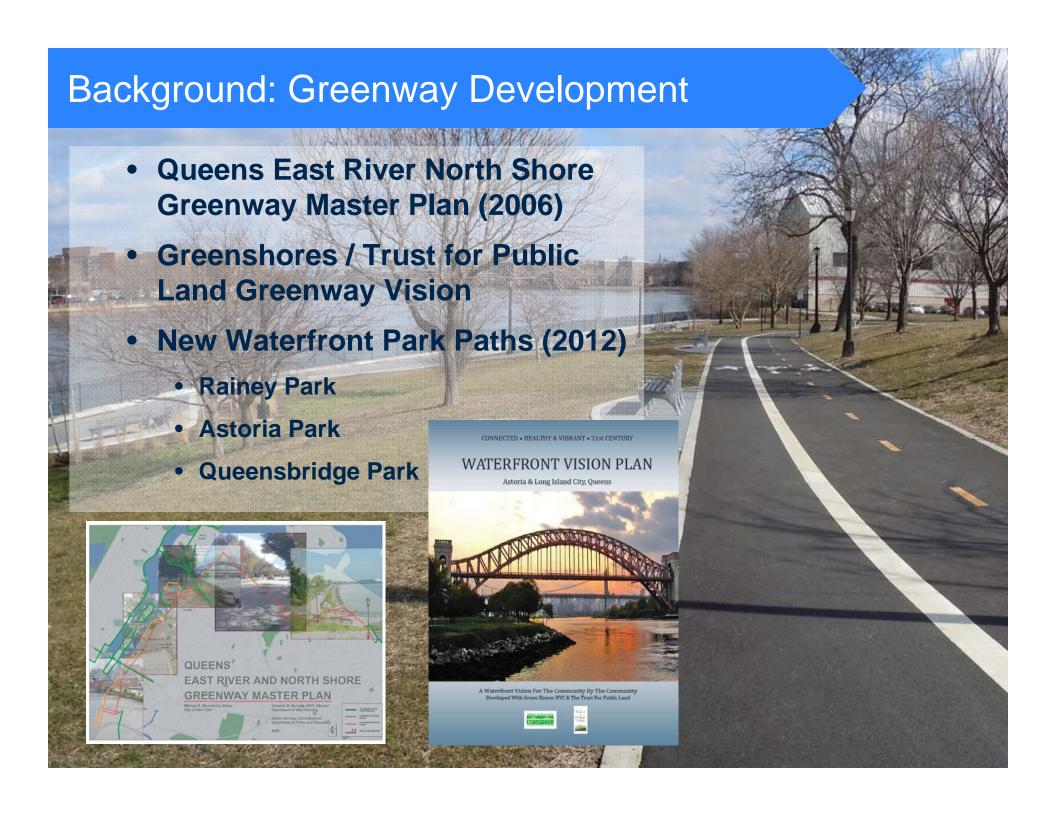
Waterfront Context

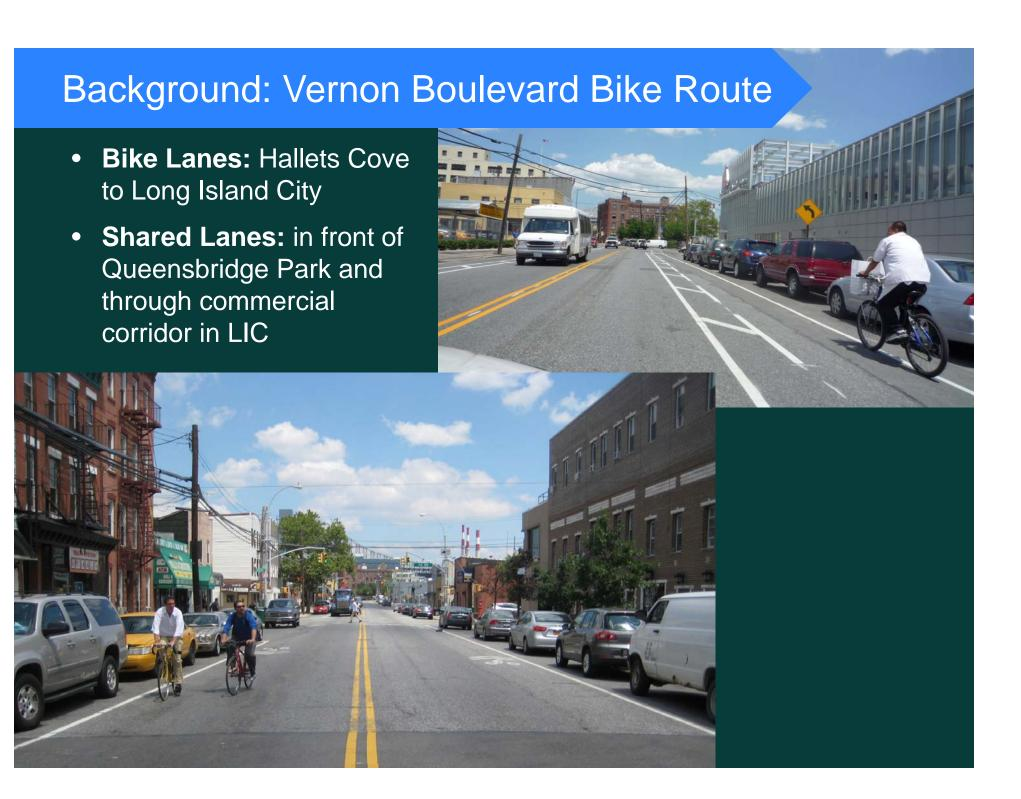
- Continuous Path Experience
- Updated Design

Proposal

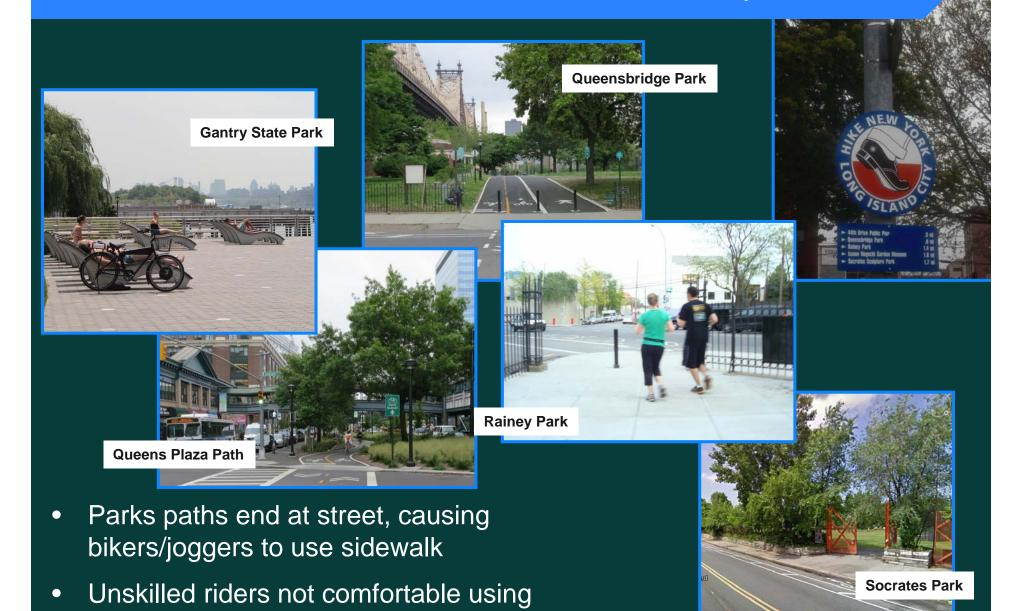
- Two-way Bike Path Hallet's Cove to Long Island City
- Connection to Hunters Point







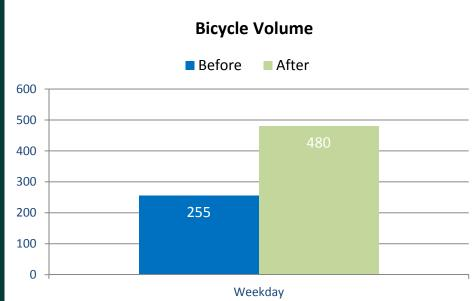
Waterfront Context: Continuous Path Experience



standard bike lanes

Waterfront Context: Updated Design

- Vernon Boulevard redesign 2008
- Updated two-way path design appropriate along waterfront:
 - Edge condition
 - Recreational use



Note: Data from the average of two single weekday counts between 7a & 7p on 7/24/2007 and 7/17/2008 compared to a single weekday count on 7/12/11.



Proposal

- Over 2 miles of separated path along the waterfront
- Continuous path linking parks
- Creating a safer bike facility for all users

Gantry

State Park

Pulaski

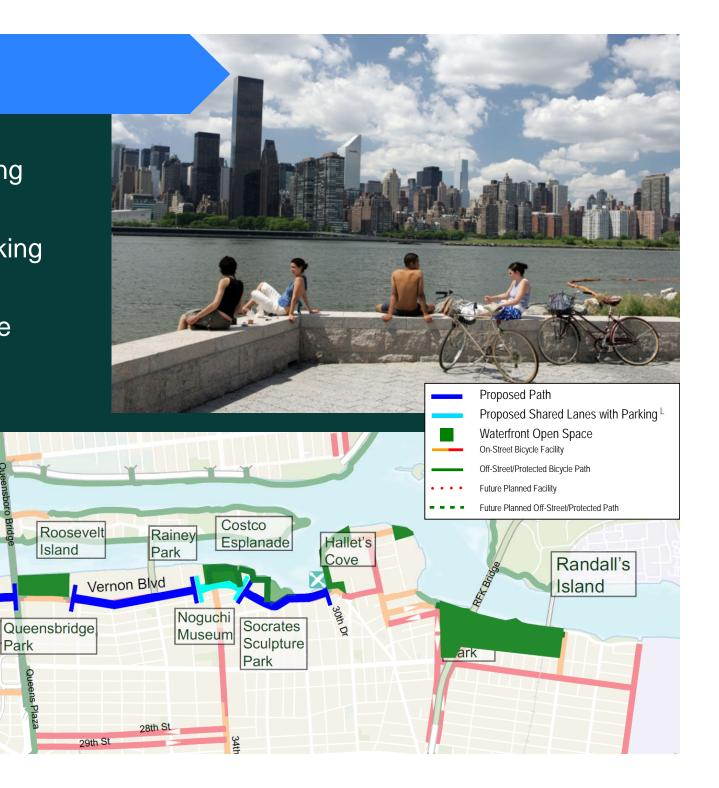
Bridge

Anabel

Park

23rd St

Basin

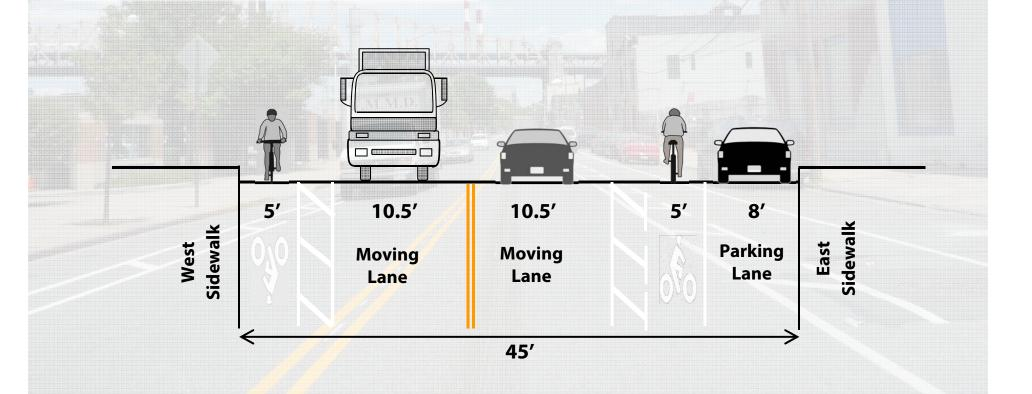


Existing Conditions – North of 45th Road

Hallet's Cove to Long Island City

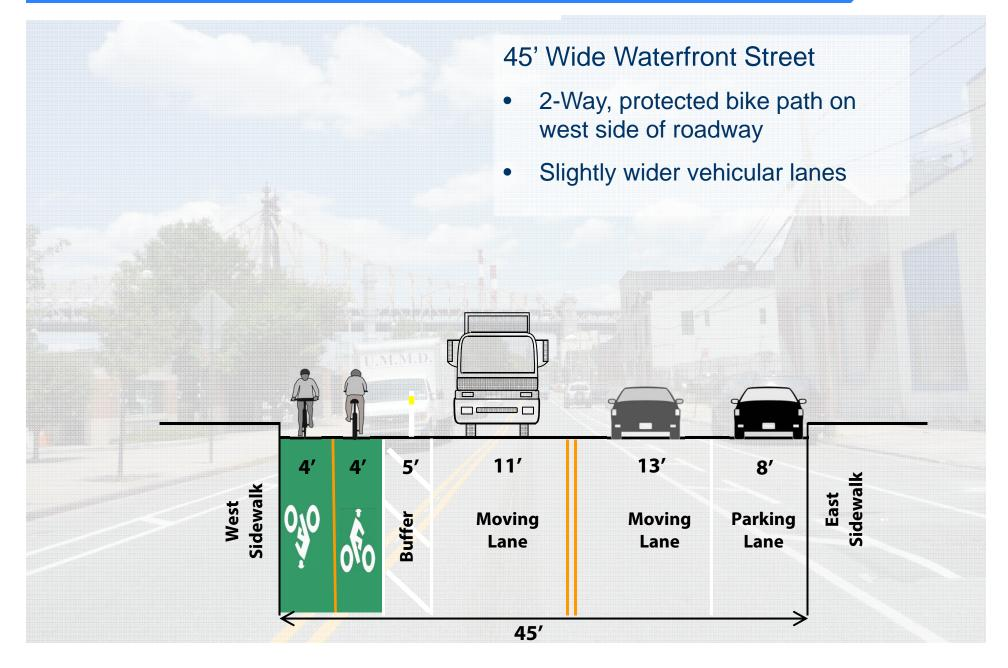
45' Wide Waterfront Street

- 10.5' NB and SB Vehicular Lanes
- NB and SB Bike Lanes
- SB Parking Lane
- Truck Route

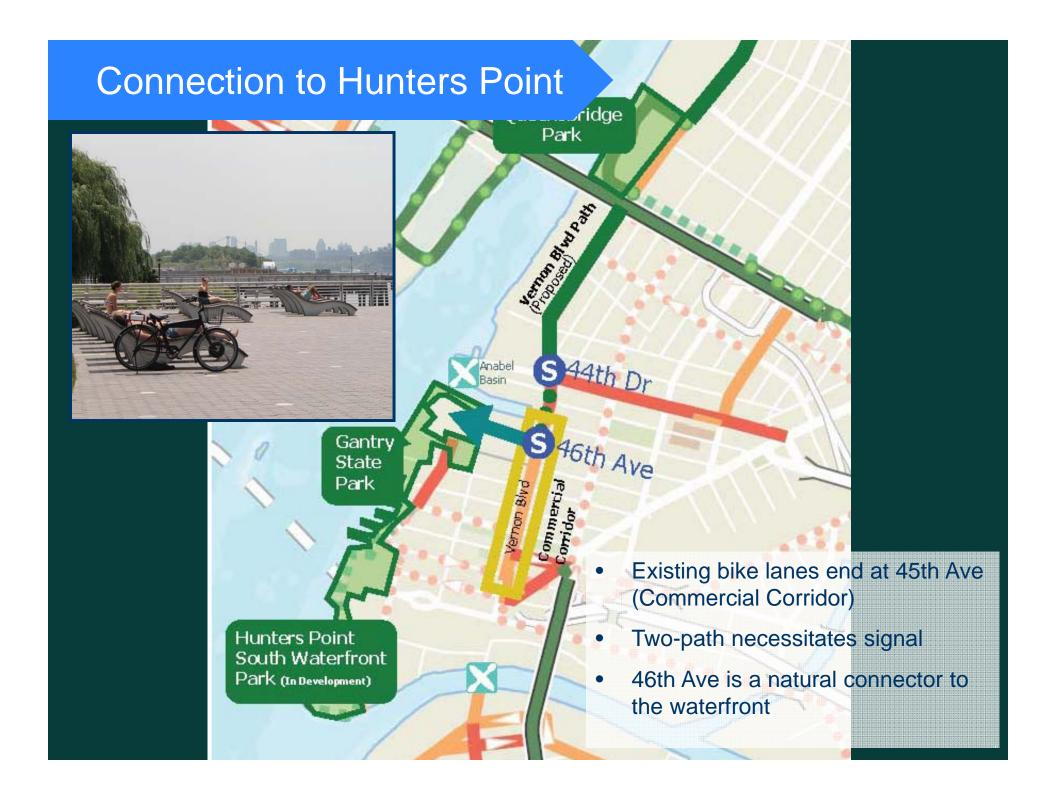


Proposed Configuration – North of 45th Road

Hallet's Cove to Long Island City (On-street)





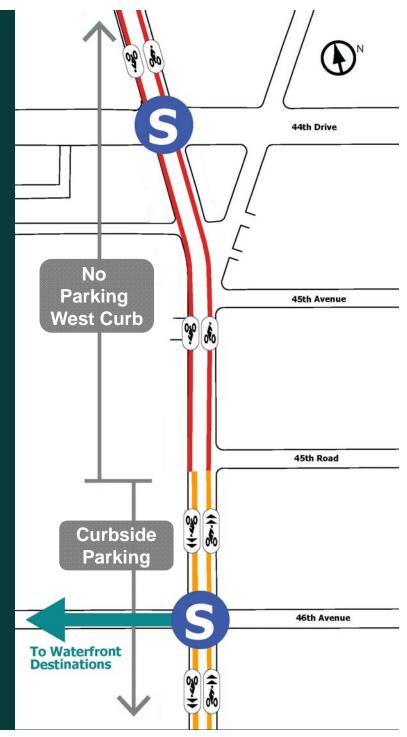


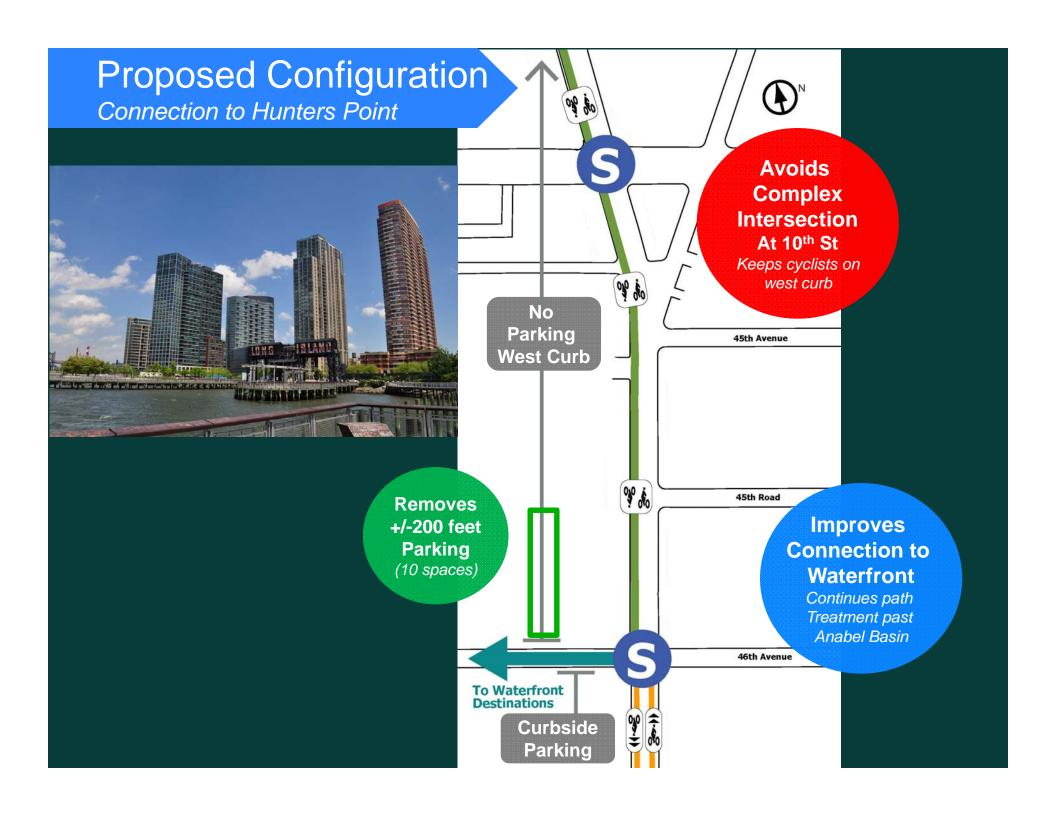
Existing Conditions

Connection to Hunters Point



 Parking on west curb begins south of 45th Road where configuration changes





Questions?

