



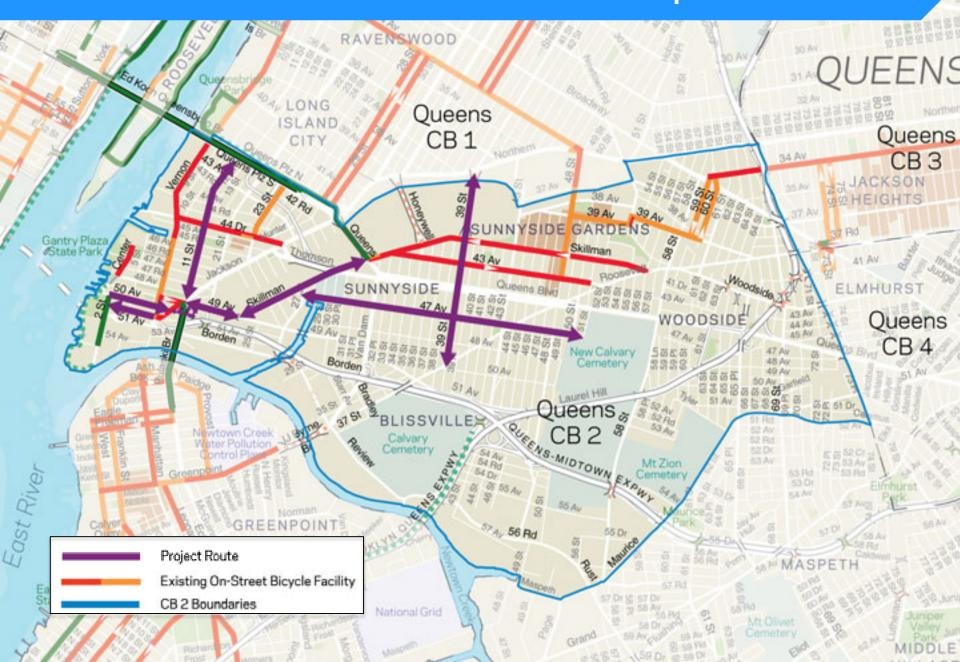
#### **Project Background**

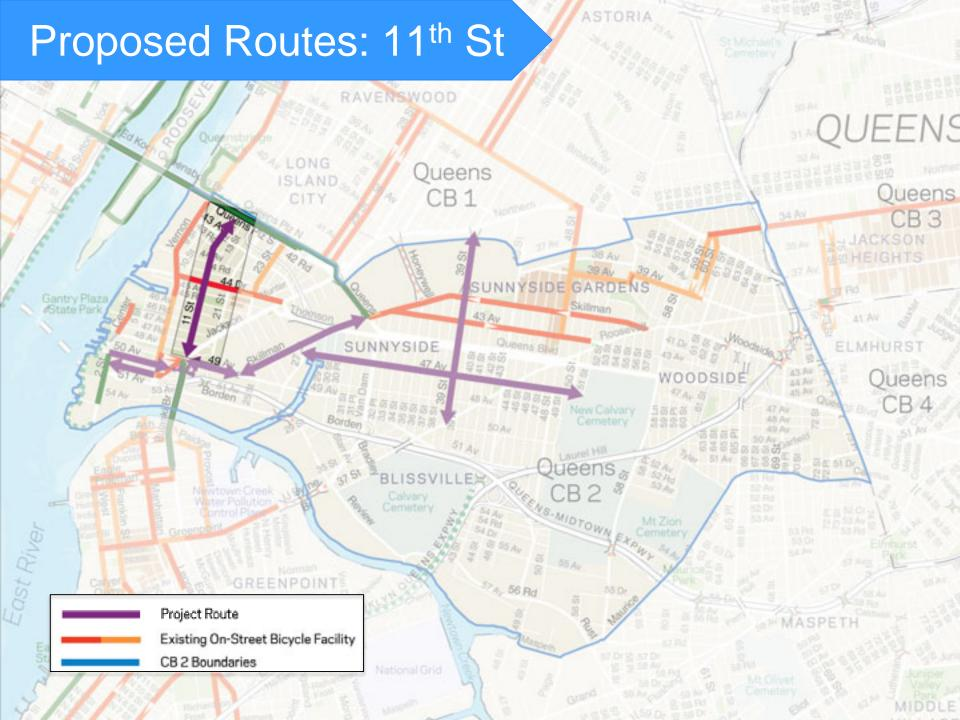
- CB2 Requested Community
  Planning Process
  - Community Route
    Identification
    - Bike Forum, March & July2012
  - Evaluation of Routes
  - Development of Project
    Priorities and Phasing
  - Community Board Input






#### Routes Recommended for 2013 Implementation





# Existing Conditions: 11th St



#### Proposed Facilities: 11th St

#### **Enhanced Shared Lane**



Proposed for 11<sup>th</sup> St between 44<sup>th</sup> Dr and 49 Av

## Existing Conditions: 11th St



### Proposed Facilities: 11th St



Proposed for 11th St between 44 Dr and Queens Plaza South

#### Proposed Routes: 50th Av & 51st Av RAVENSWOOD LONG Queens ISLAND ueens. CB 1 Gentry Plaza Skillman 43 Av SUNNYSIDE GREENPOINT Project Route Existing On-Street Bicycle Facility CB 2 Boundaries



## Proposed Facilities: 50th Av & 51st Av





Proposed for 50<sup>th</sup> Av



## Proposed Facilities: 50th Av & 51st Av

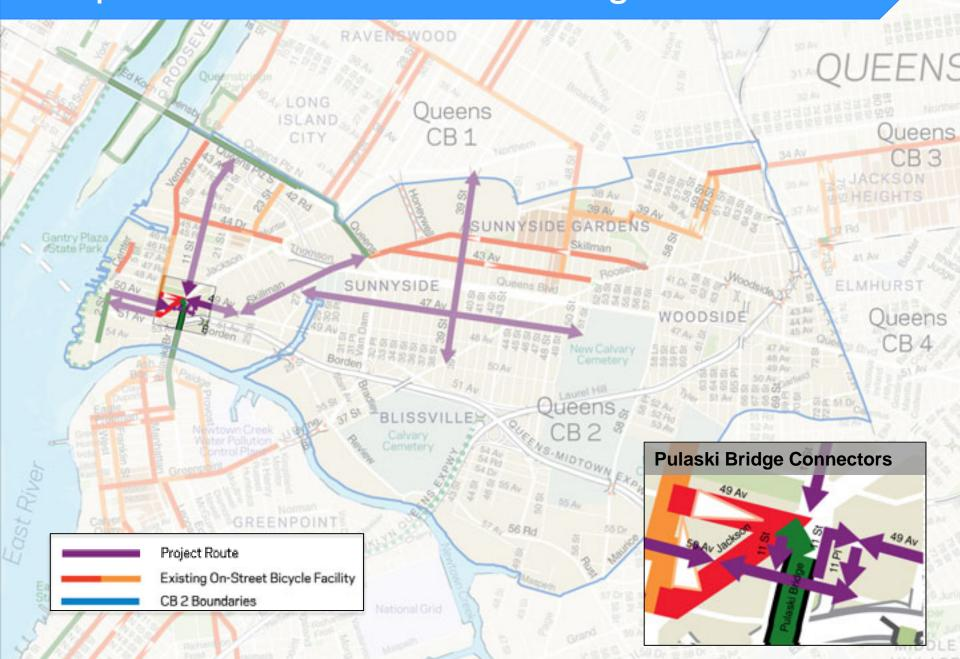
Bike Lane






Proposed for 51<sup>St</sup> Av

### Proposed Routes: Pulaski Bridge Connectors



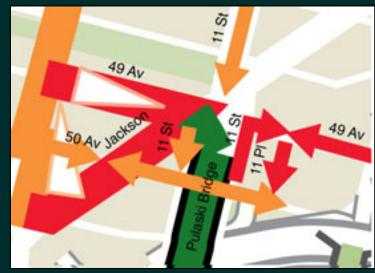
## Existing Conditions: Pulaski Bridge Connectors



#### Proposed Facilities: Pulaski Bridge Connectors


#### Shared Lane





Proposed for 11<sup>th</sup> St (southbound)

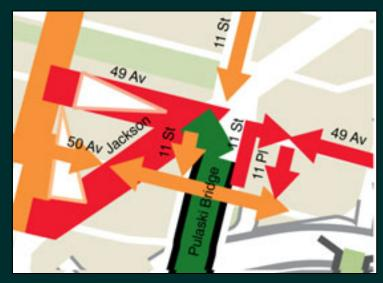
### Existing Conditions: Pulaski Bridge Connectors



#### Proposed Facilities: Pulaski Bridge Connectors

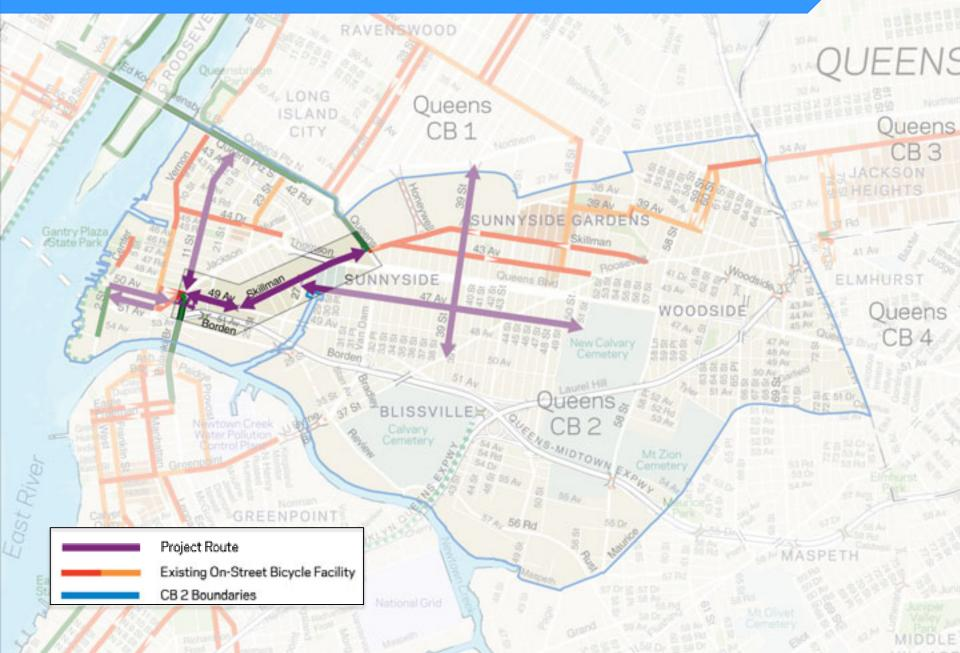
Bike Lane





Proposed for 11th St (northbound) and 11th Pl

### Proposed Routes: 49th Av & Skillman Av





### Proposed Facilities: 49th Av & Skillman Av

Buffered Bike Lane





Proposed for western section of 49th Av between Skillman Av and 11th PI



#### Proposed Facilities: 49th Av & Skillman Av

#### Bike Lane





Proposed for eastern section of 49th Av between Skillman Av and 11th Pl

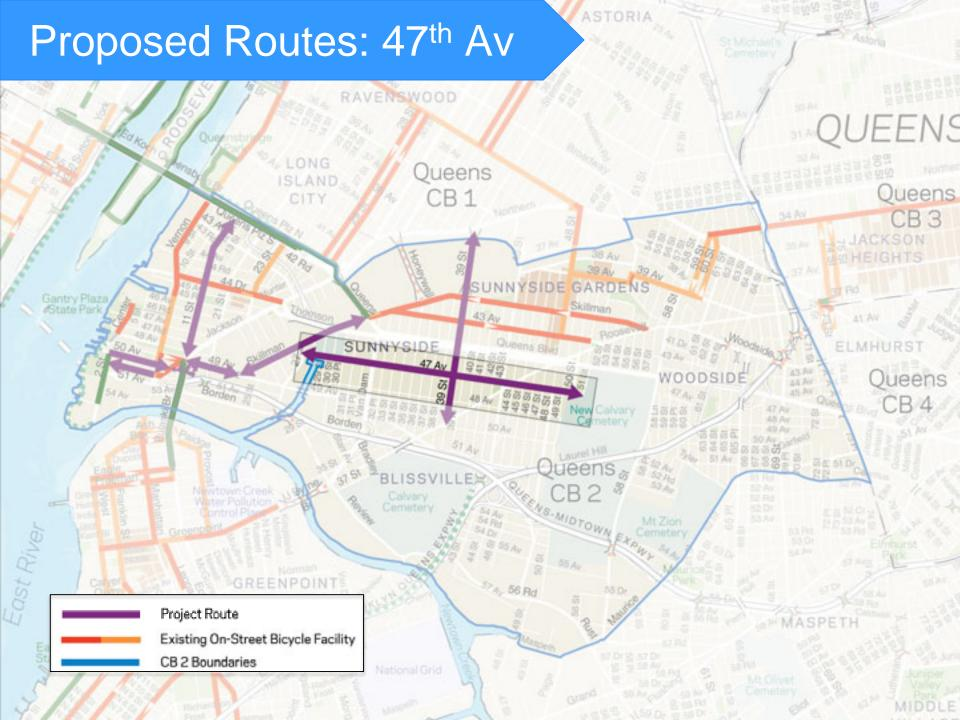


#### Proposed Facilities: 49th Av & Skillman Av





Proposed for Skillman Ave between Queens Blvd and 29<sup>th</sup> Av

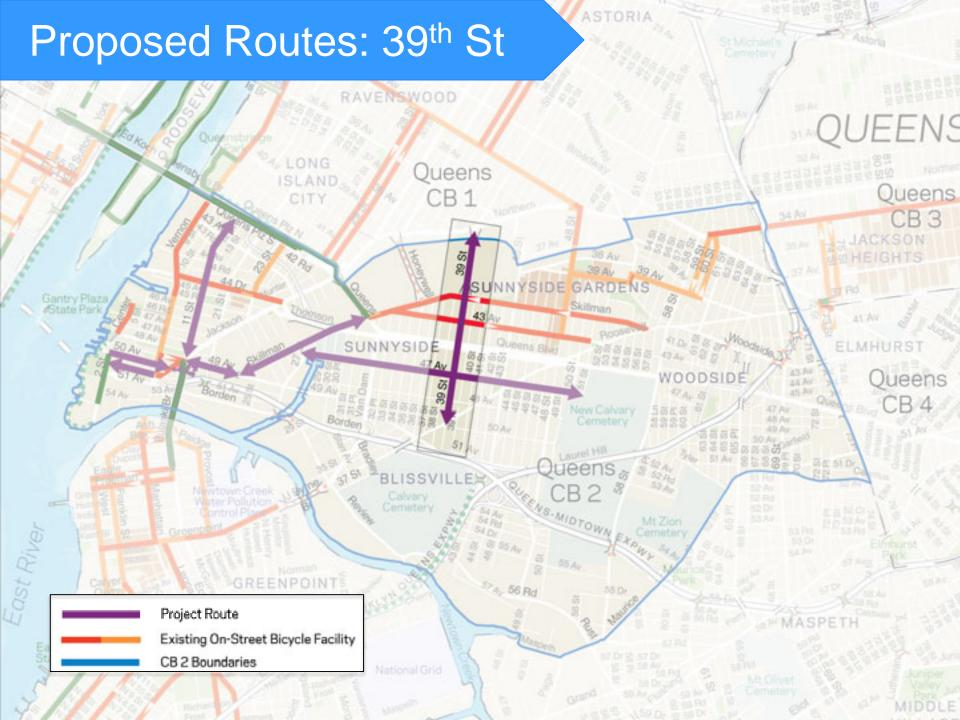


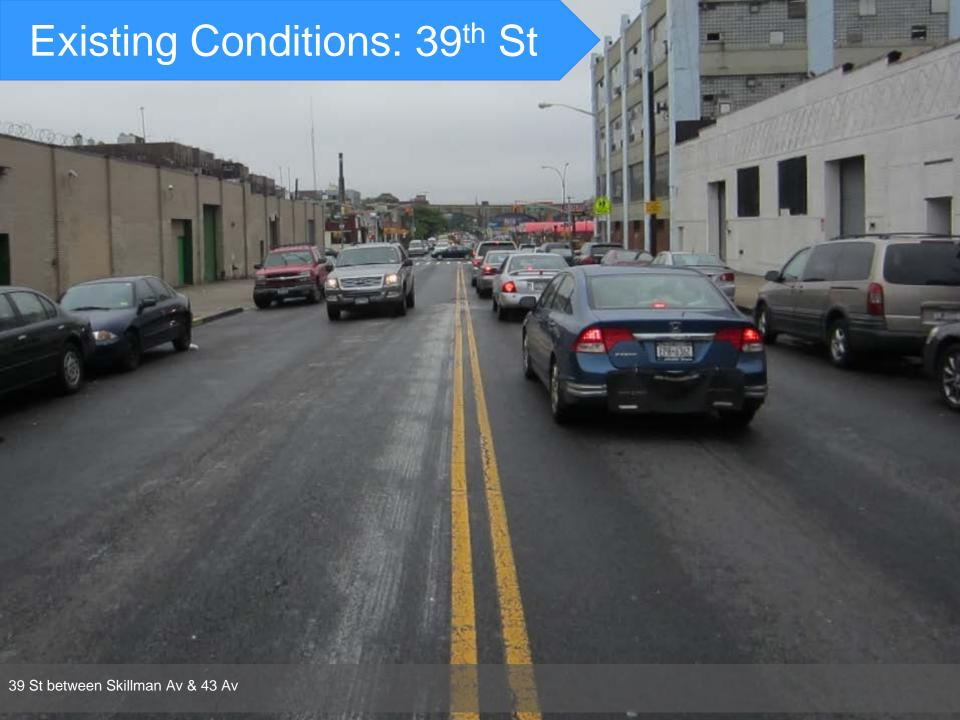


### Proposed Facilities: 47<sup>th</sup> Av



Proposed for 47<sup>th</sup> Av





# Proposed Facilities: 39th St





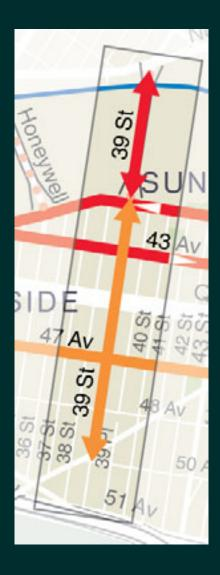
Proposed for 39 St between 50th Av and Skillman Av



# Proposed Facilities: 39th St

Buffered Bike Lane



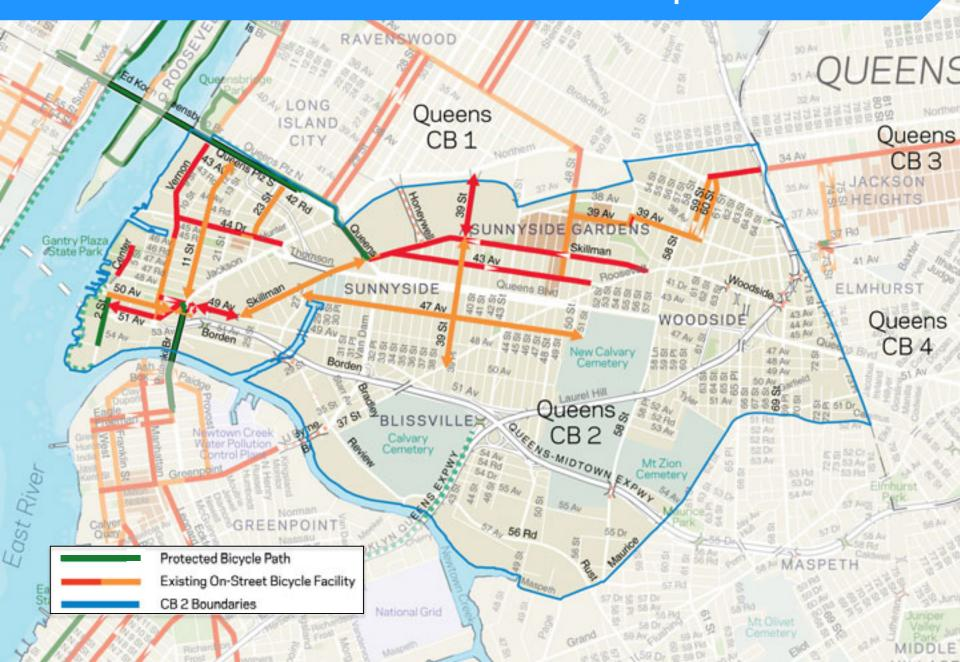


Proposed for 39 St Bridge

### Summary of Plans

Route	Street Limits	Enhanced Shared Bike Lane	Shared Bike Lane	Bike Lane	Buffered Bike Lane
11 <sup>th</sup> St	44 <sup>th</sup> Dr to 4 <sup>th</sup> 9 Av	X			
	44 <sup>th</sup> Dr to Queens Plaza South		X		
50 <sup>th</sup> Av	11 <sup>th</sup> PI to 2 <sup>nd</sup> St		X		
51 <sup>st</sup> Av	Vernon Blvd to 2 St			X	
Pulaski Bridge Connectors	11 <sup>th</sup> St: Jackson Av to 50 <sup>th</sup> Av		X		
	11 <sup>th</sup> St: 49 <sup>th</sup> Av to 50 <sup>th</sup> Av			X	
	11 <sup>th</sup> PI: 49 <sup>th</sup> Av to 50 <sup>th</sup> Av			X	
49 <sup>th</sup> A <i>V</i>	Pulaski Bridge to 21st St			X	X
	49 <sup>th</sup> Av Bridge			X	
Skillman Av	49 <sup>th</sup> Av to Queens Blvd		X		
47thAv	Skillman Av to 51 St		X		
39 <sup>th</sup> St	50 <sup>th</sup> Av to Skillman Av		X		
	39 <sup>th</sup> Av Bridge				X

#### Routes Recommended for 2013 Implementation



#### Summary of Benefits

- Organizes street traffic in CB2
- Provides east-west bicycle connections to Sunnyside and the East River Ferry
- Provides north-south bicycle connections to Queensboro Bridge, Pulaski Bridge, and Astoria
- No planned parking removal

Questions?

Thank You