East 138th Street Safety Improvements



Commissioner Janette Sadik-Khan New York City Department of Transportation Presented June 10th, 2013 to Bronx Community Board 1 Municipal Services Committee



Project Background

- Senior Safety Area
- E 138th St is a high crash corridor (top 10% of Bronx streets)
- Excessively wide lanes contribute to speeding and reckless driving



Existing Bicycle Network

- No continuous eastbound and westbound bicycle route in CB1
- New Randall's Island Connector bridge (opening late 2014)

Project Scope

- E 138th St

- Traffic calming improvements
 - Bicycle lanes
 - Painted curb extensions
- Jackson Ave &
 E 145th St
 - Bicycle route
 connector to
 Prospect Ave/
 Southern Ave
- Walnut Ave &
 E 132nd St
 - Port Morris to Randall's Island bicycle route connector



Off-Street Bicycle Path

Existing Conditions – E 138th St

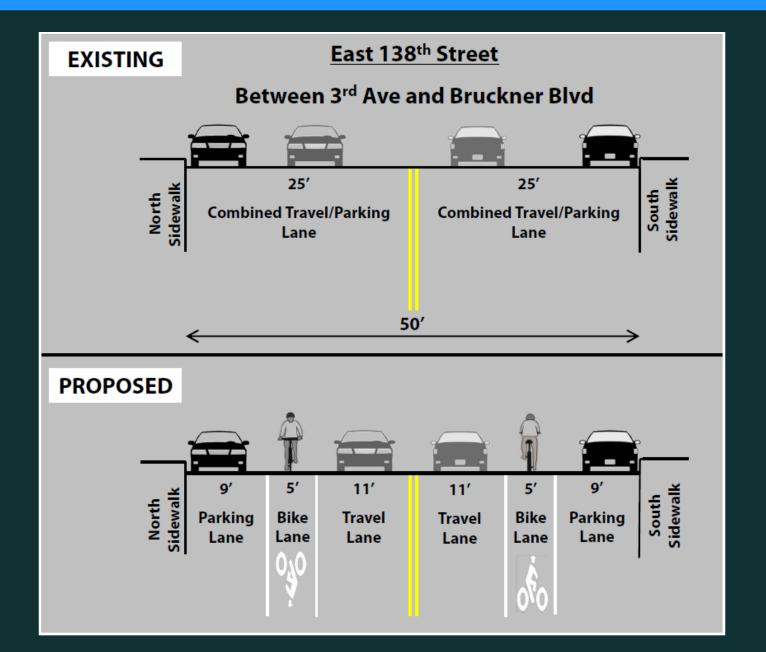
Long crossing distances

50 feet wide two-way roadway


Wide travel lanes

DELI GROCERY

Proposed Improvements – E 138th St

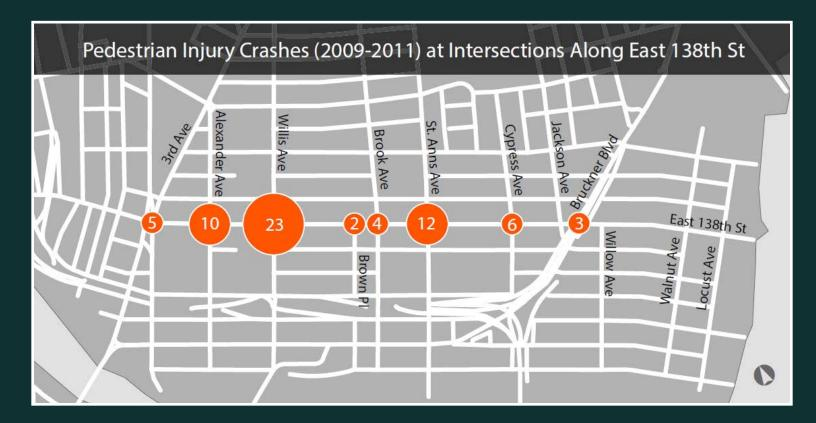


Example of Traffic Calming Design: Bike Lane



E 138th St Pedestrian Safety Issues

- Top 10% of Bronx corridors for traffic-related deaths and serious injuries
- 65 pedestrian injury crashes from 2009-2011 at E 138th St intersections east of 3rd Ave
- 9 pedestrian/motor vehicle crashes since December 2012




Proposed Improvements – E 138th St

Install painted curb extensions:

- Willis Ave
- St. Anns Ave
- Cypress Ave

Curb extension benefits:

- Shorten crossing distance
- Slow turning vehicles



Dean St, Brooklyn

Existing Conditions – Jackson Ave

36 feet wide two-way roadway

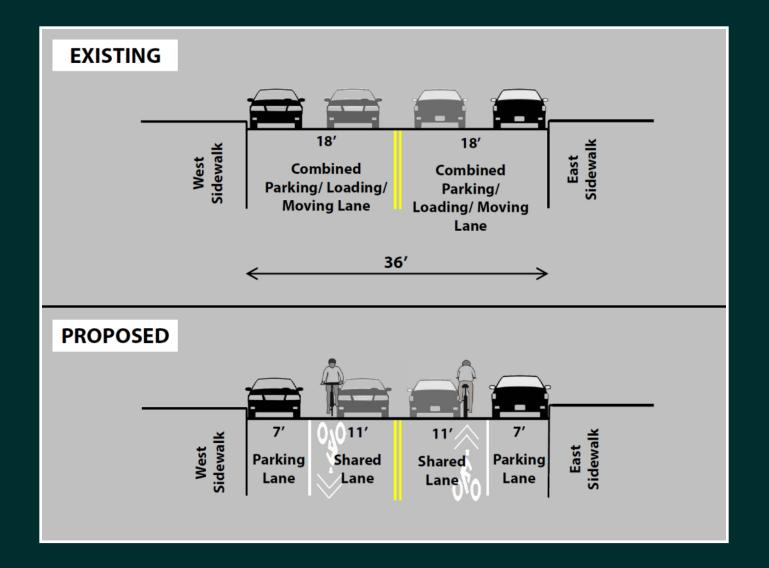
Existing Conditions – Walnut Ave

36 feet wide two-way roadway

1 in the

E 133 **

Proposed Improvements: Jackson Ave and Walnut Ave



Existing Conditions – E 132nd St

EV

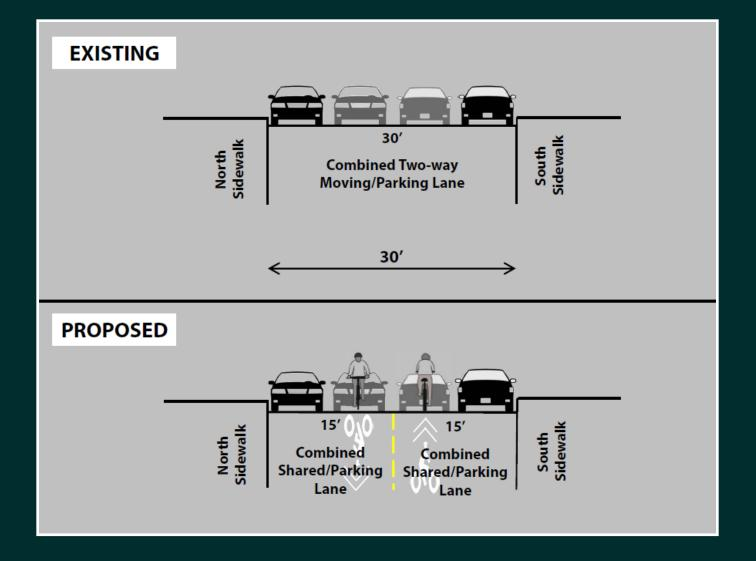
30 feet wide two-way roadway

KUT KANTY K TEPUIN KOT KU KOT KU

Existing Conditions – E 145th St

30 feet wide two-way roadway

Proposed Improvements: E 132nd St and E 145th St



Example of Traffic Calming Design: Shared Lane



Project Summary

- Organizes traffic
- Reduces reckless driving
- Reduces crossing distances on E 138th St for pedestrians
- Provides a crosstown bicycle route
- Connects community to planned Randall's Island
 Connector bridge
- No planned parking or travel lane removal
- Proposed implementation August 2013

Questions?

Thank You