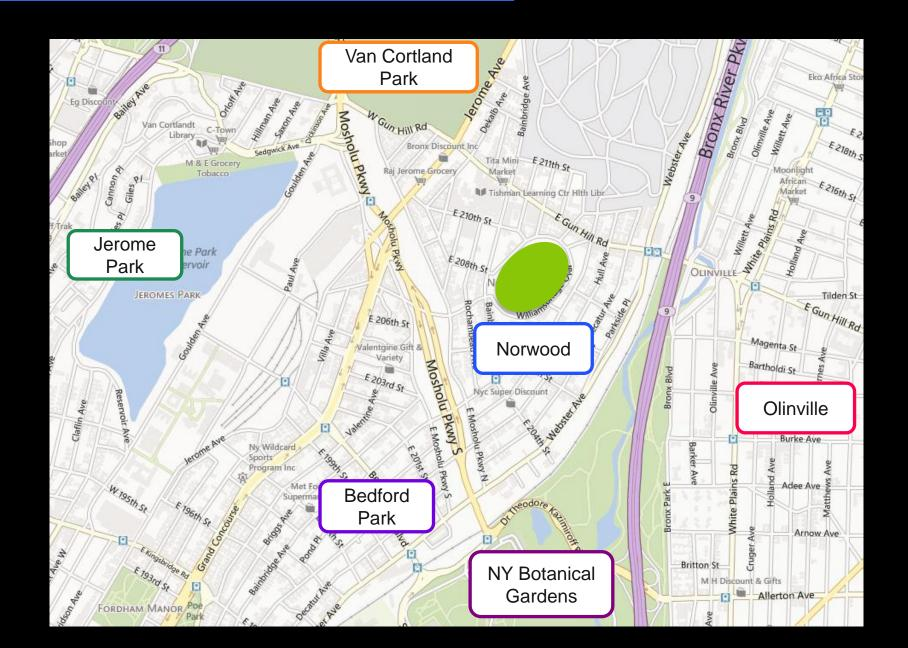


Norwood Neighborhood



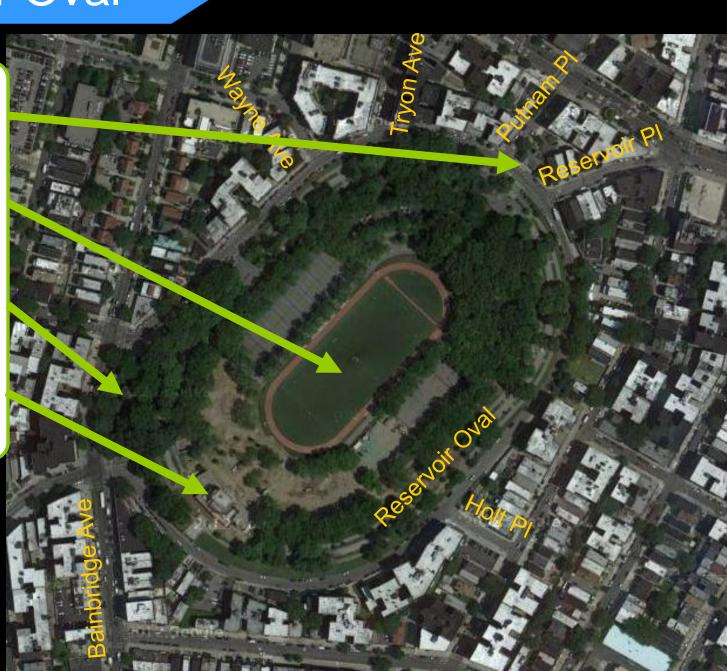
Reservoir Oval

Keeper's House

Williamsbridge Oval Park

Valentine-Varian House

Park Rec Center



Background

Community Request


- Community has requested pedestrian safety improvements and better access to the park
- Winter 2013: Workshop with community members to develop pedestrian safety improvements

Pedestrian Safety Issues

- Unprotected desire lines
- Unmarked crosswalks
- Missing sidewalks
- Missing signs



Crash History



Rapid Response Toolkit

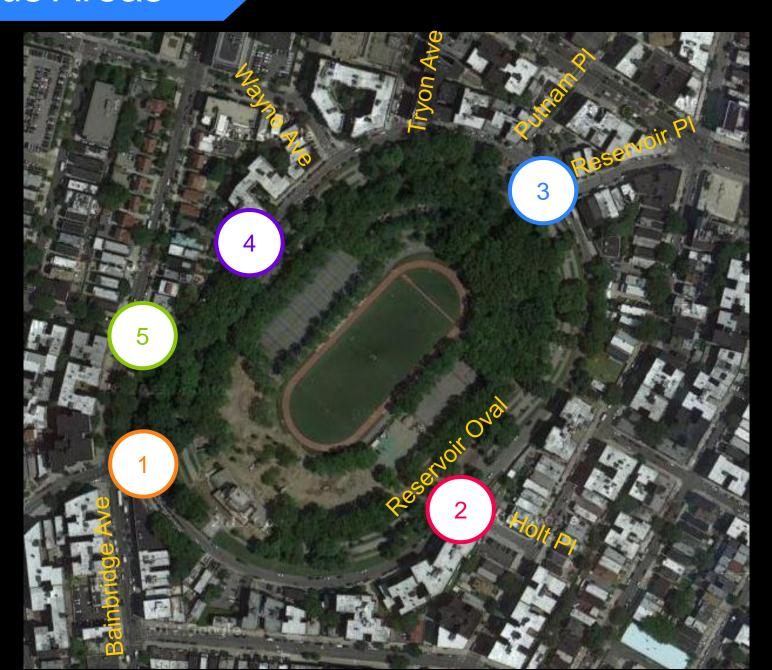
- Pavement markings
- New signage
- Painted surfaces



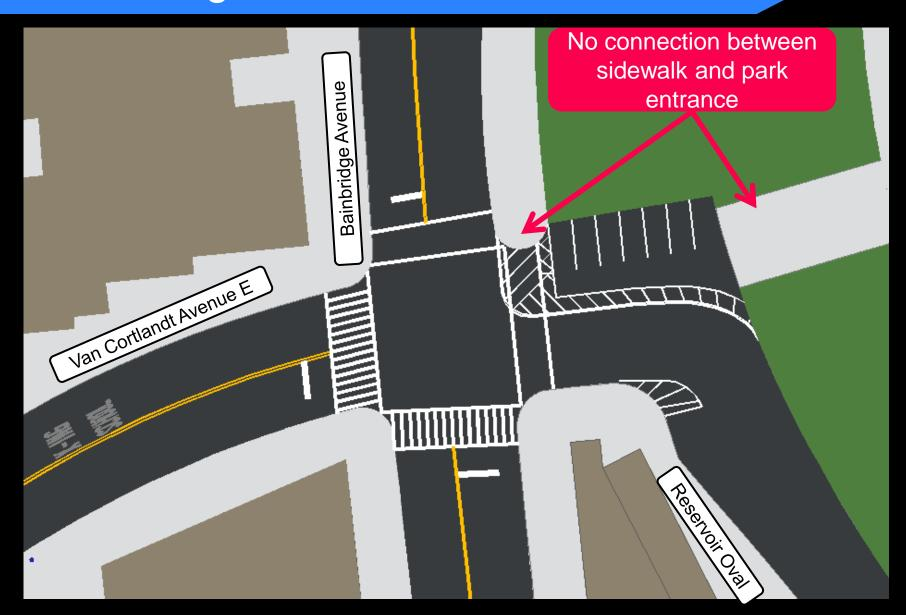




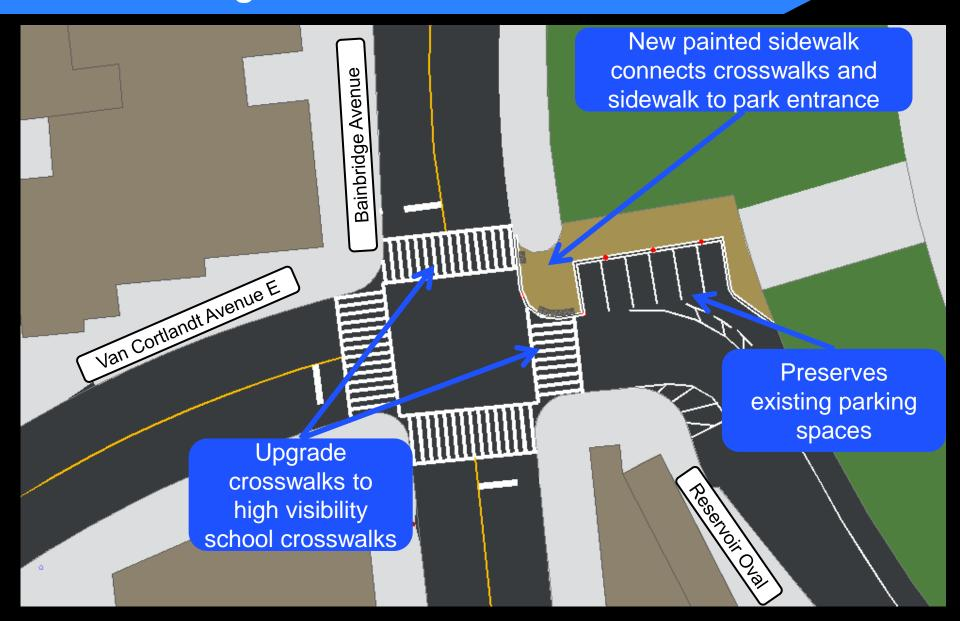
Focus Areas



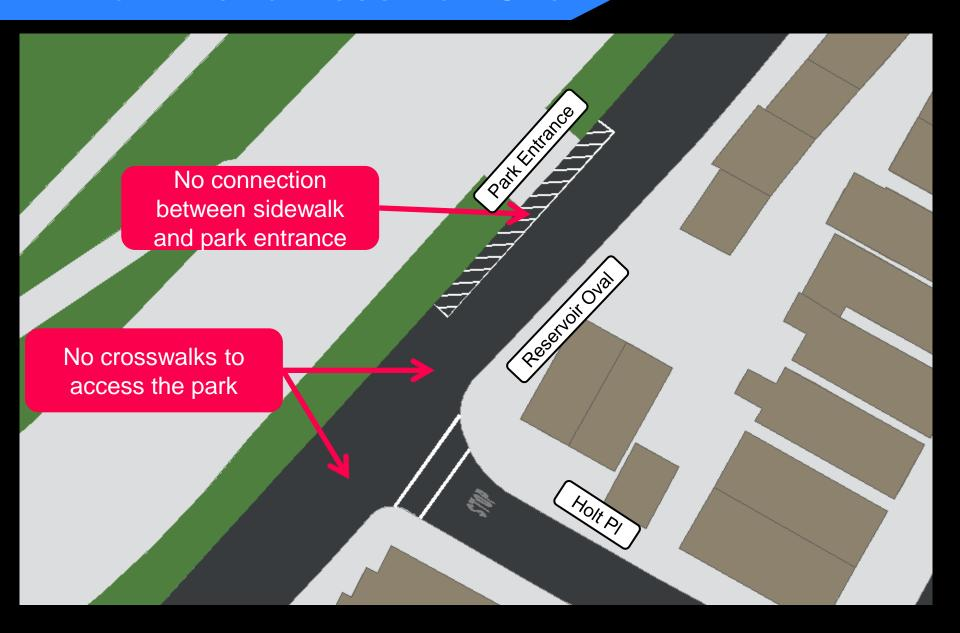
1. Bainbridge Ave and Reservoir Oval E



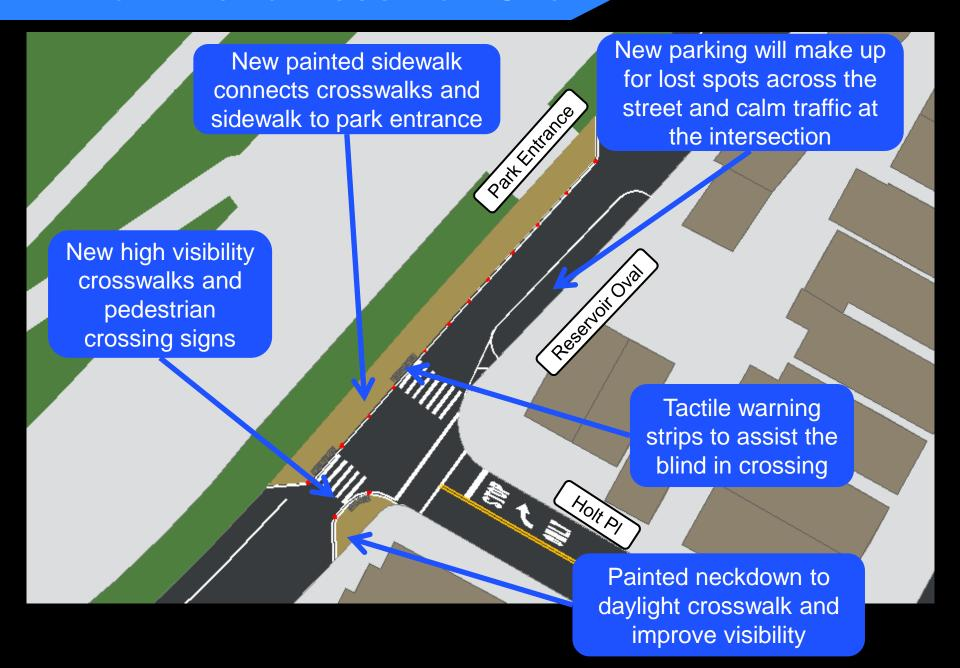
1. Bainbridge Ave and Reservoir Oval E



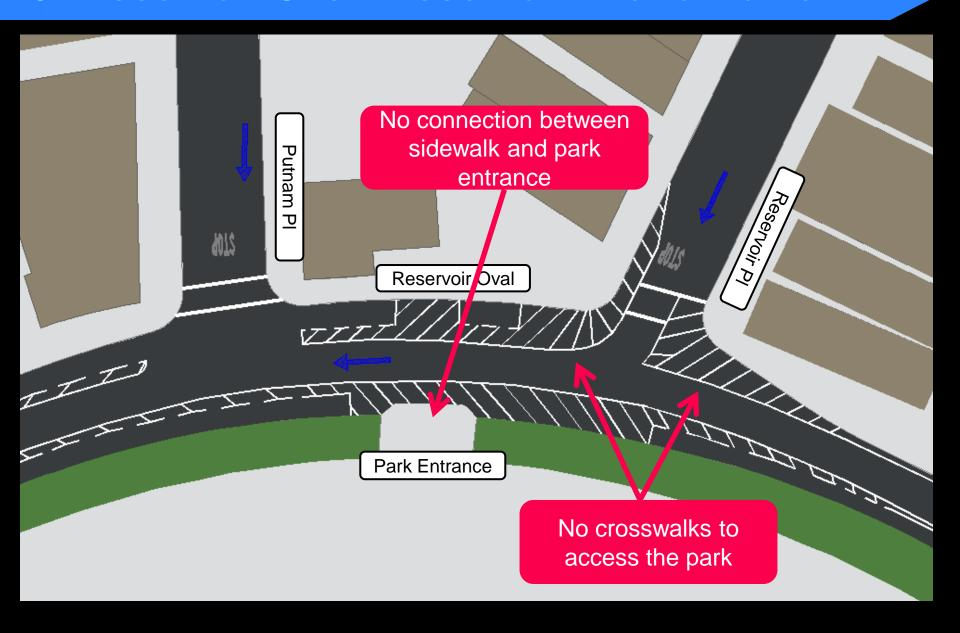
2. Holt Pl and Reservoir Oval



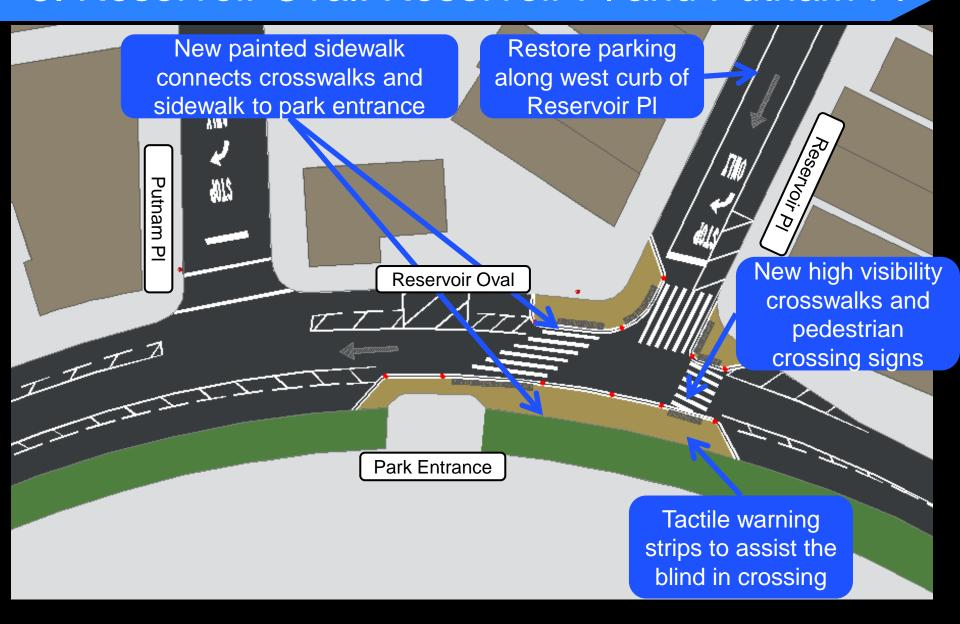
2. Holt Pl and Reservoir Oval



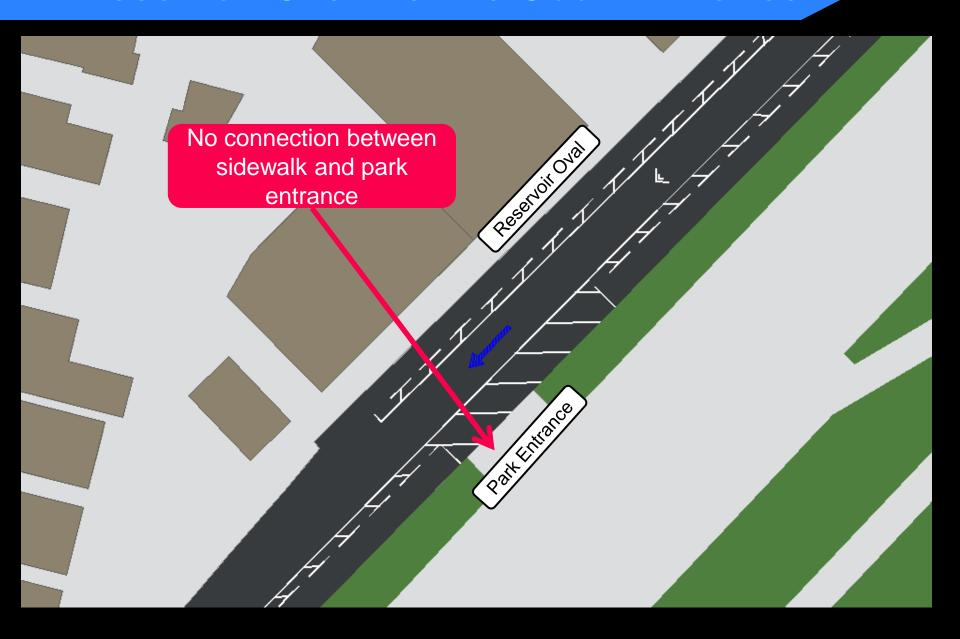
3. Reservoir Oval: Reservoir Pl and Putnam Pl



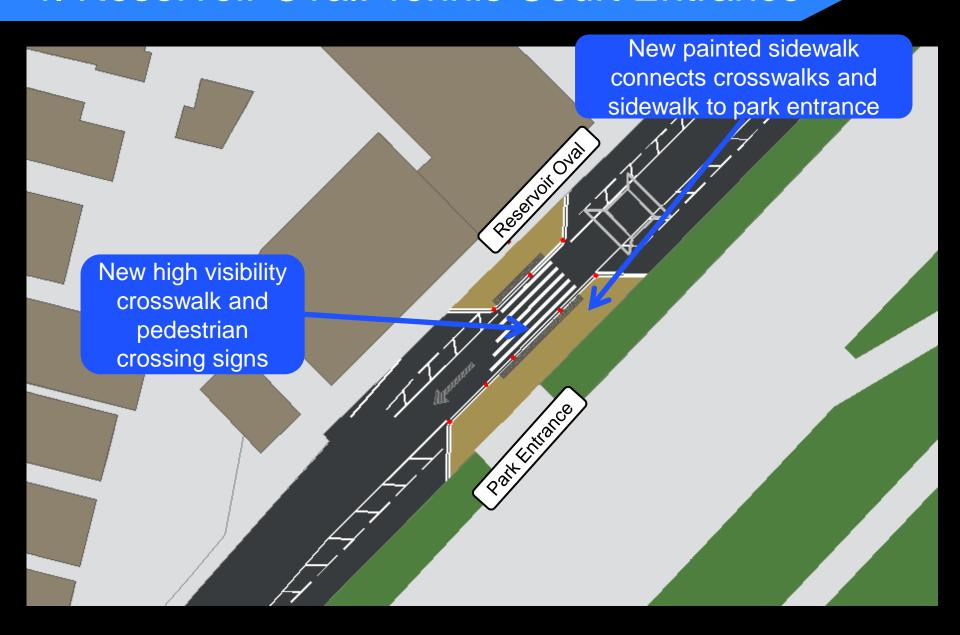
3. Reservoir Oval: Reservoir Pl and Putnam Pl



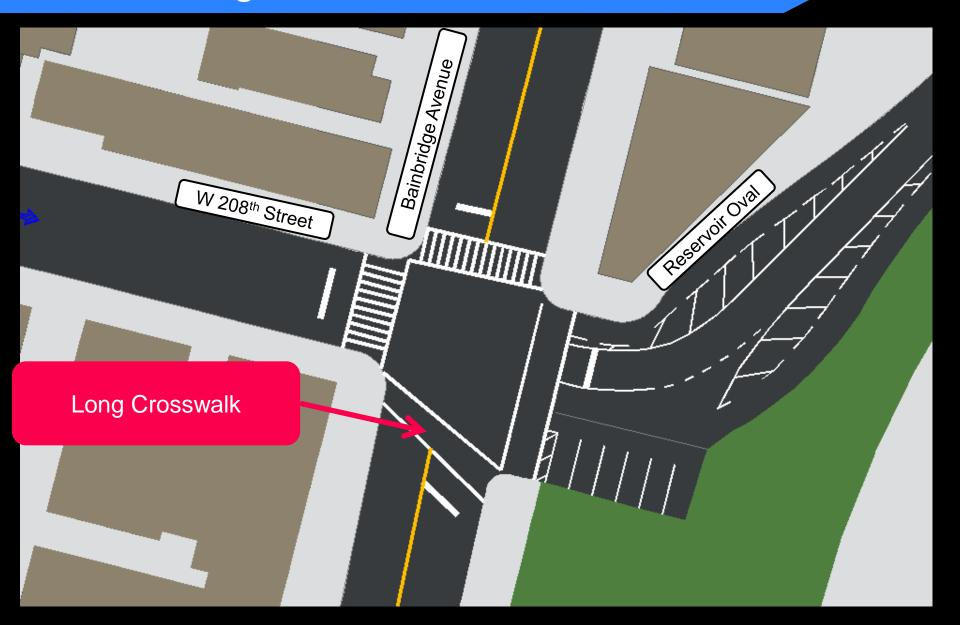
4. Reservoir Oval: Tennis Court Entrance



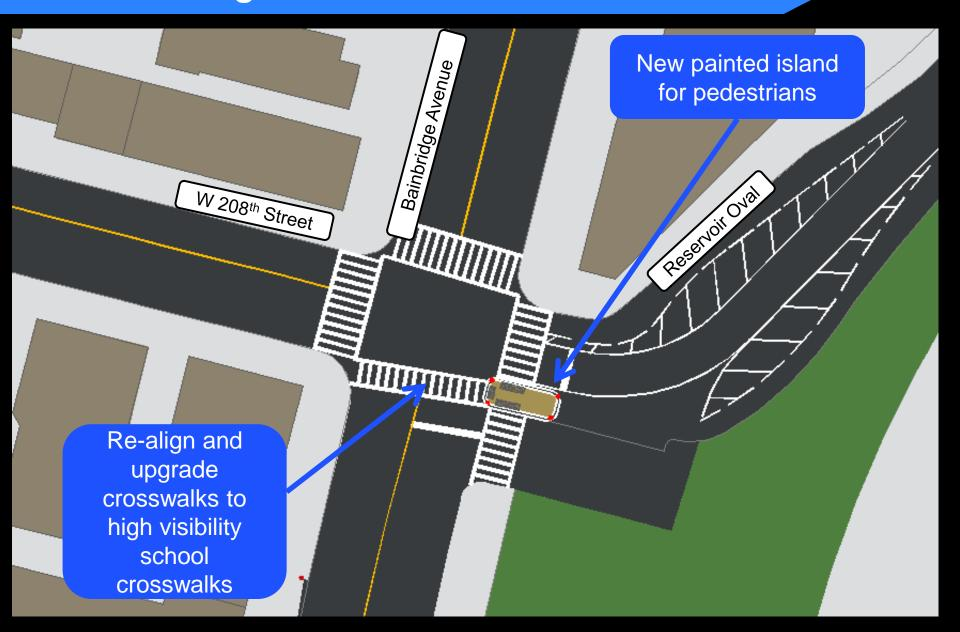
4. Reservoir Oval: Tennis Court Entrance




5. Bainbridge Ave and Reservoir Oval W




5. Bainbridge Ave and Reservoir Oval W




Reservoir Oval Sign Plan



Reservoir Speed Reduction Plan



Reservoir Oval Overview



Proposed Improvements

- Add new painted sidewalks and neckdowns at the following locations:
 - Bainbridge and Reservoir Oval E
 - Park entrance at Holt Pl and Reservoir Oval
 - Park entrance at Reservoir PI and Reservoir Oval
 - Park entrance between Wayne Ave and Bainbridge
 - Bainbridge and Reservoir Oval W
- Add yield crosswalks and signs at the following locations:
 - Park entrance at Holt Pl and Reservoir Oval
 - Park entrance at Reservoir PI and Reservoir Oval
 - Park entrance between Wayne Ave and Bainbridge
- Reduce speed limit around the circle to 20mph
- Add 9 new parking spaces to the neighborhood

Next Steps

- DOT will install new signs around Reservoir Oval and add parking along Reservoir Place this spring
- 2. Community could apply for a Neighborhood Slow Zone: http://www.nyc.gov/html/dot/html/about/slowzones.shtml applications are due May 31.
- 3. Reservoir Oval will be repaided in July with pavement markings will follow the repairing
- Painted areas will be installed as DOT's paint schedule allows

nyc.gov/dot

