

Measuring the Street:

New Metrics for 21st Century Streets



Measuring the Street:

New Metrics for 21st Century Streets

New York City's streets are constantly called on to the meet new and varied needs of a growing, dynamic, 21st Century city – and to do this in a complex environment where there is little opportunity to expand the existing footprint. How do city leaders address these challenges and measure their success? This report discusses key approaches to street design projects, and how results can be measured against goals for safety, serving all users and creating great public spaces while also maintaining the flow of traffic. Using a cross-section of recent NYCDOT street design projects, this report details the metrics NYCDOT uses to evaluate street projects, and illustrates how measuring results can show progress toward safe, sustainable, livable and economically competitive streets.

Goals

Design for **safety**

Design for all users of the street

Design great public spaces

Strategies

Designing safer streets, to provide safe and attractive options for all street users

Building great public spaces to create economic value and neighborhood vitality

Improving bus service to bring rapid transit beyond the subway

Reducing delay and speeding to allow for faster, safer travel.....

Efficiency in parking and loading

to improve access to businesses andneighborhoods

Cities need to set new goals for their streets if they are to meet the needs of a dynamic and growing city and address the problems of vehicle crashes, traffic congestion, poor-performing bus and bike networks, and environments that are inhospitable for pedestrians. New York has been able to transform our streets by blending new technologies with time-tested tools to create 21st Century Streets for all users.

The projects described in this report demonstrate this approach. The metrics shown here track the success of these projects, inform the design of future projects and are vital to building public support for world-class streets.

Metrics

-Page 4

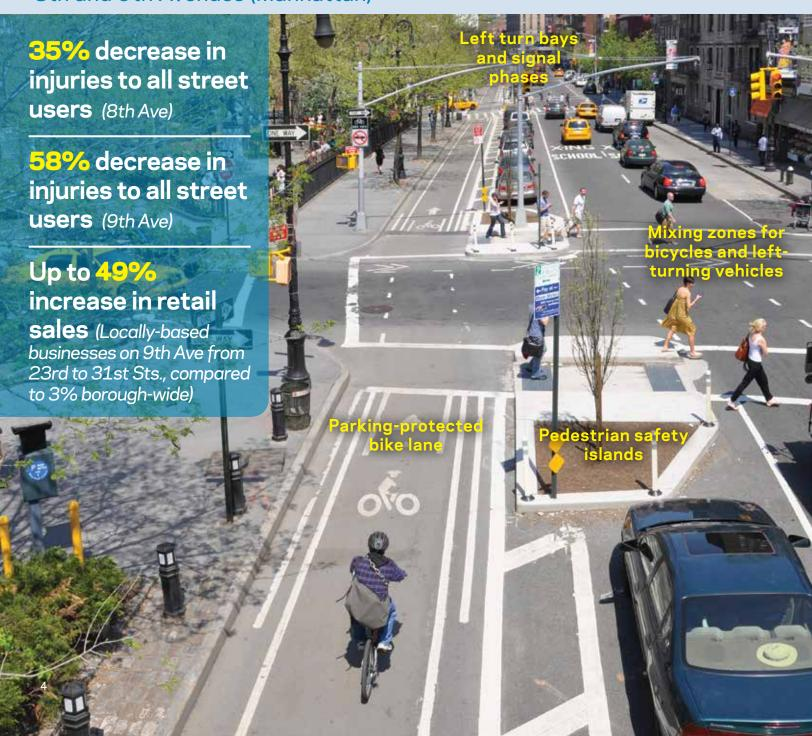
 -Page 8
 -Page 10
-Page 12

- Crashes and injuries for motorists, pedestrians, and cyclists
- Volume of vehicles, bus passengers, bicycle riders, and users of public space
- Traffic speed, aiming to move traffic not too slowly, but also not too fast
- Economic vitality, including growth in retail activity
- User satisfaction
- Environmental and public health benefits

Designing safer streets

Safe and attractive options for all users

First protected bicycle lane in the US: 8th and 9th Avenues (Manhattan)

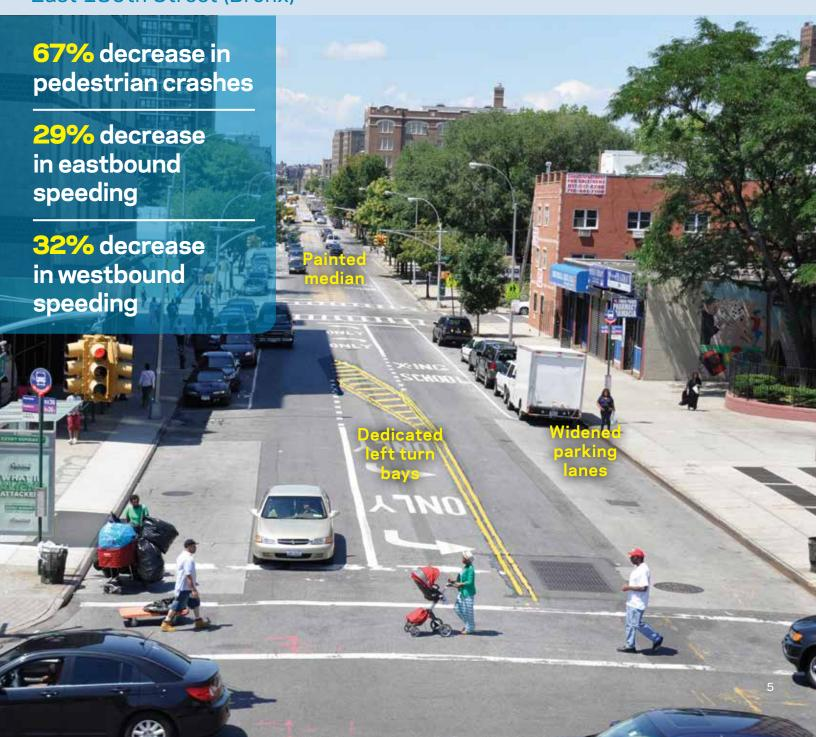


The City's streets are unique because of the mix of people using the same space. Planning for safety, which is at the heart of every DOT initiative, means helping pedestrians, motorists, bus riders, and cyclists coexist safely. Here our focus has been on organizing the different streams of traffic – by simplifying intersections; by creating dedicated lanes for turning drivers and for cyclists; and by setting aside signal time and safe space for crossing pedestrians.

KEY METRICS

- Crashes and injuries to motorists and other vehicle occupants, pedestrians, cyclists, and motorcyclists
- Vehicle speeds

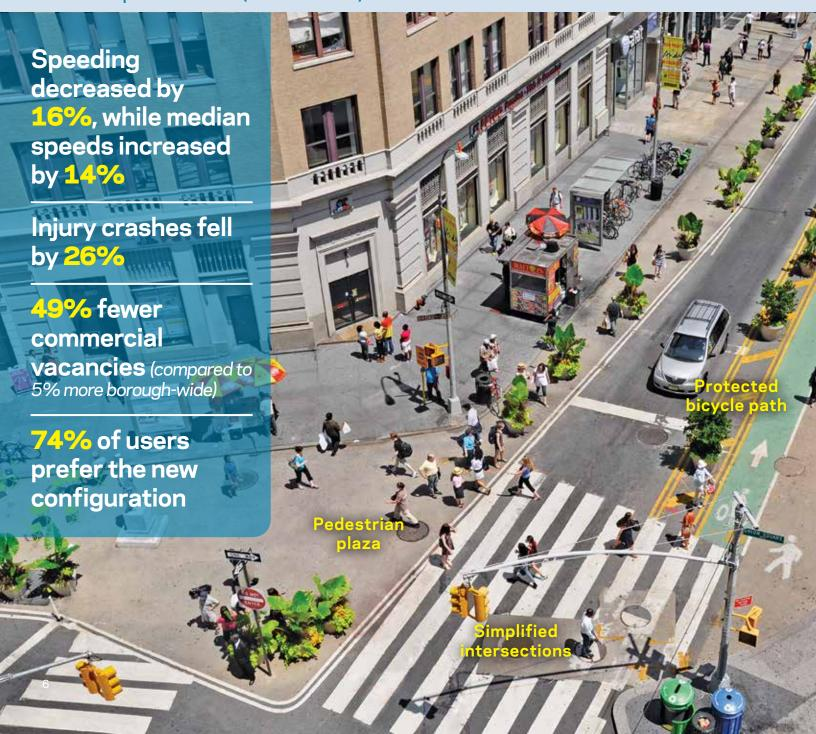
Neighborhood traffic calming: East 180th Street (Bronx)



Building great public spaces

Economic value and neighborhood vitality

Expanding an iconic space:Union Square North (Manhattan)



New York's streets serve more functions than simply moving people and goods. In such a densely populated city, the streets and sidewalks are places to congregate, relax, and enjoy being out in public. We have focused on creating great public spaces that serve individuals and groups large and small. Local organizations who maintain and program our public spaces help us ensure that these spaces will remain

functional and useful for all users.

KEY METRICS

- Economic vitality (sales tax receipts, commercial vacancies, number of visitors)
- User satisfaction, revealed through surveys
- Number of users

Transforming an underused parking area: Pearl Street (Brooklyn)



Creating a seating area out of curb lane: Pearl Street (Manhattan)



Improving bus service

Rapid transit beyond the subway



Even though most New Yorkers use mass transit every day, the city's buses are the slowest in North America. In partnership with MTA New York City Transit, DOT has introduced a new level of bus service, Select Bus Service (SBS), to some of the city's busiest corridors. SBS includes off-board fare payment, three-door boarding to reduce boarding time; red bus lanes and Transit Signal Priority (TSP) to keep buses moving; and new shelters, buses, and bus bulbs to improve the passenger experience. SBS projects also include features to enhance pedestrian, cyclist, and traffic flow and safety.

KEY METRICS

- Bus ridership
- Bus travel speeds
- Economic vitality (sales tax receipts, commercial vacancies, number of visitors)

Dedicated lanes for both buses and bikes:


First and Second Avenues (Manhattan)



Reducing delay and speeding

Faster, safer travel

Creative traffic engineering for wide streets: Hoyt Avenue at the RFK Bridge (Queens)

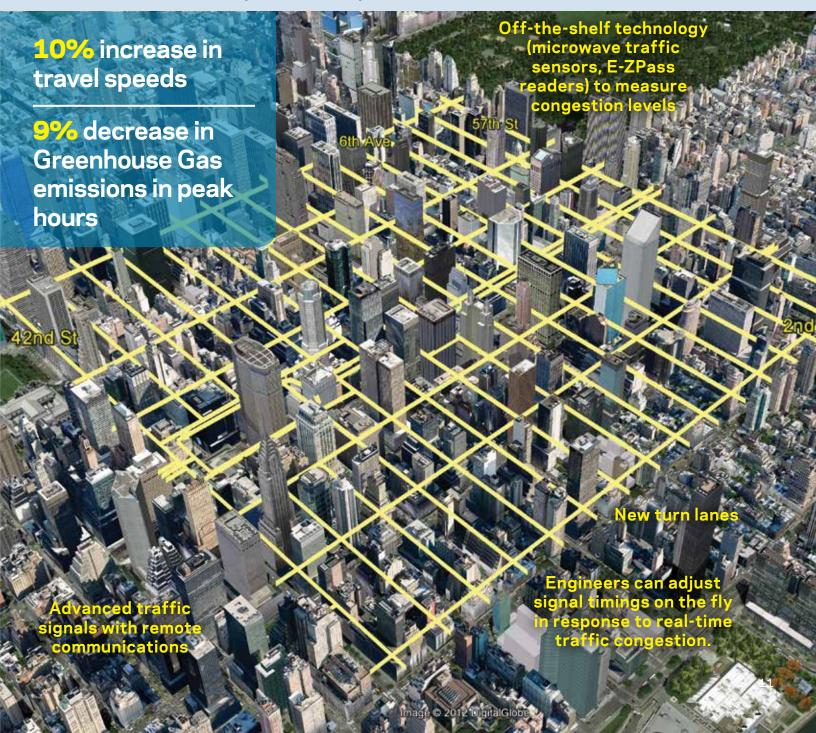


Streets that work for traffic have less congestion and more reliable travel times. Improving traffic flow need not come at the expense of safety, however. Organizing traffic, simplifying complicated intersections, and optimizing signals can reduce peak congestion, but also prevent speeding at other times. We have combined roadway markings, geometric changes, and signal timing to manage traffic safely – reducing congestion but also controlling excessive speeds.

KEY METRICS

- Travel speeds and times
- Traffic volumes
- Crashes and injuries to motorists and other vehicle occupants, pedestrians, cyclists, and motorcyclists

Using technology to manage a congested business district: 42nd to 60th Street (Manhattan)



Efficiency in parking and loading

Improving access to businesses and neighborhoods

Improving parking for local businesses: Park Slope (Brooklyn)



Curb frontage is a scarce resource in New York. At the curb, drivers need to park, buses and taxis need to drop-off and pickup passengers, truckers need to load and unload freight, all without interfering with safe pedestrian, bicycle, and traffic flow. When curbs are congested, streets become congested. When curb space is available, the street works better for all users. We have used parking regulations and pricing (through our PARK Smart and commercial paid parking programs) to reduce the amount of time vehicles park, stand, or stop at the curb, so that space turns over for new users, and double parking is minimized. Reducing parking duration by 10-20% can have the same effect as creating hundreds of new parking spaces in a neighborhood, while improving traffic flow.

KEY METRICS

- Vehicle travel speeds and volumes
- Double parking
- Parking duration
- Number of unique visitors

Reducing double parking on a busy truck route: Church Avenue (Brooklyn)



Street redesign inventory

1. DESIGNING SAFER STREETS

Key treatments

Simplified intersections
Dedicated left, right, and through lanes
Pedestrian safety islands
Protected bike lanes
Leading pedestrian intervals and split phasing

Also helpful

Turn bans
Mixing zones for bicycles and left-turning vehicles
Medians
Wide parking lanes
Speed humps and slow zones

2. BUILDING GREAT PUBLIC SPACES

Key treatments

Create new pedestrian plazas - first using temporary materials, later as capital projects Street furniture
Seasonal seating platform in curbside lane
Striping and planters
Maintenance agreements with local organizations
Programmed events

Also helpful

Simplified intersections

3. IMPROVING BUS SERVICE

Key treatments

Offset bus lanes Transit Signal Priority Bus bulbs Bus lane enforcement cameras

Also helpful

Pedestrian safety islands Turn lanes and turn bans Delivery windows

4. REDUCING DELAY AND SPEEDING

Key treatments

Adaptive signal control
Signal optimization
Dedicated left, right, and through lanes
Simplified intersections
Neighborhood Slow Zones

Also helpful

Protected bicycle lanes Pedestrian safety islands Wide parking lanes

5. EFFICIENCY IN PARKING AND LOADING

Key treatments

PARK Smart Commercial Paid Parking Delivery Windows Muni meters

Also helpful

Offset bus lanes



