





Project Area

Intersection: 7th Ave South

at Bleecker St and Barrow St



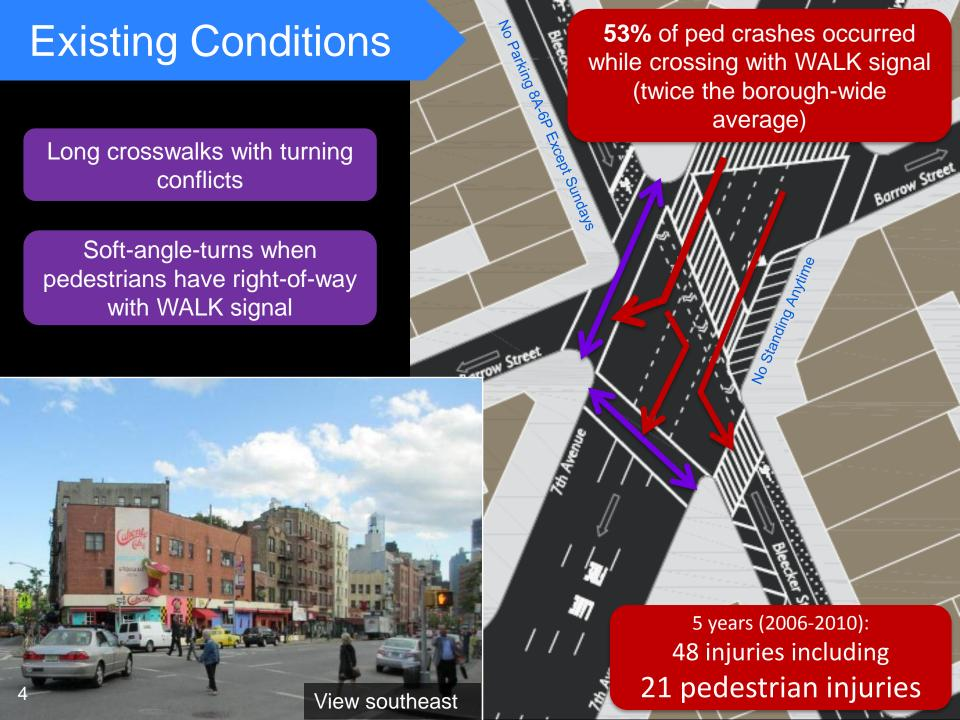
Pedestrian Generators

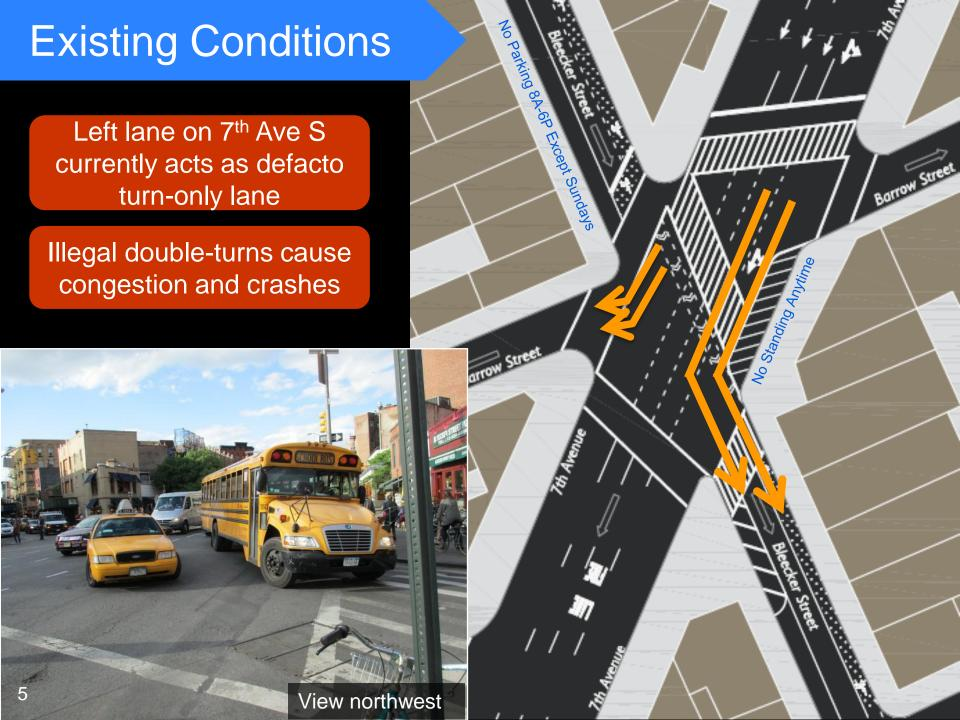
Nearby subways and M20 bus route



Retail and restaurant corridor with sidewalk seating

Tourist destination with heavy pedestrian traffic





Existing Conditions

Heavy left-turns onto Bleecker leaves underutilized road space that pedestrians occupy

Heavy vehicle volume latenight Friday + Saturday

Southeast corner

Rapid Response Toolkit

- Pavement markings
- Concrete safety islands
- New signage
- Painted and/or textured surfaces
- Flexible delineators









Rapid Response Toolkit





Sidewalk extensions with and without maintenance partners



Shortens crosswalks 27'

Adds turn-only lanes from 7th Ave S and Bleecker St

Markings and flexible delineators limit double turns and reduce turning speeds



Shortens crosswalks 27'

Adds turn-only lanes from 7th Ave S and Bleecker St

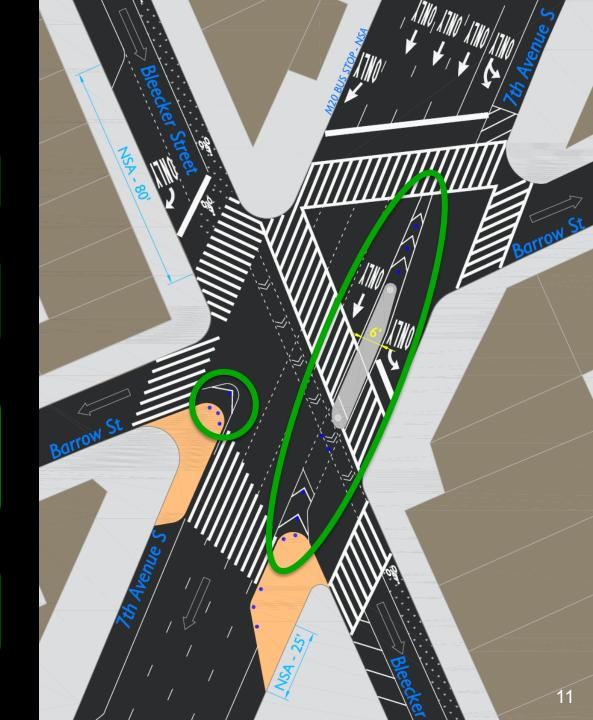
Markings and flexible delineators limit double turns and reduce turning speeds



Shortens crosswalks 27'

Adds turn-only lanes from 7th Ave S and Bleecker St

Markings and flexible delineators limit double turns and reduce turning speeds




Shortens crosswalks 27'

Adds turn-only lanes from 7th Ave S and Bleecker St

Markings and flexible delineators limit double turns and reduce turning speeds







Summary

- Install "painted"
 neckdowns and high visibility crosswalks to
 decrease crossing
 distances and reduce
 pedestrian exposure
- Separate vehicles to prevent double-turns onto Bleecker and Barrow Sts
- Add new right-turn only lane on Bleecker St and 7th Ave S in bus stop
- New sidewalk space in road bed with flexible delineators



nyc.gov/dot

