

Commissioner Janette Sadik-Khan, New York City Department of Transportation Presented by the Pedestrian Projects Group, May 2, 2012 to Community Board 1

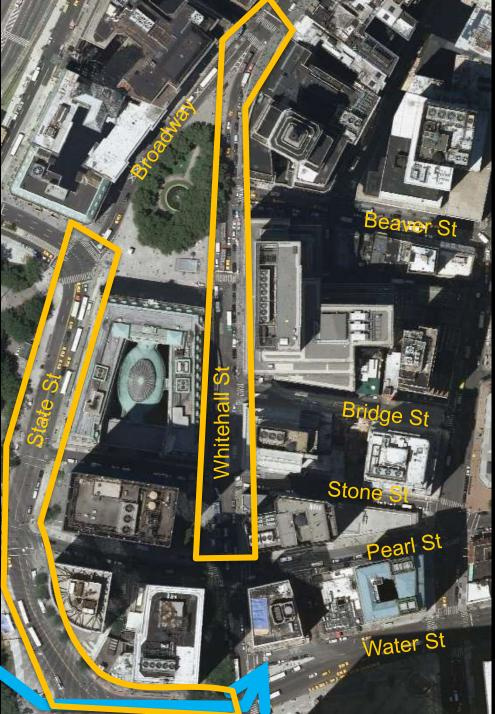


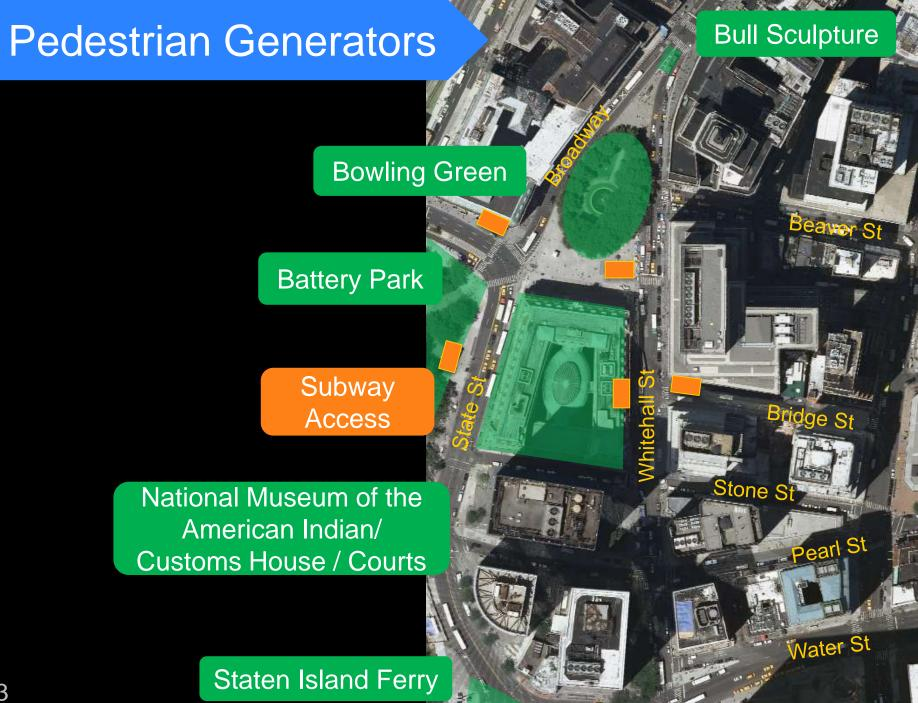
Project Area

- Whitehall Street: Charging Bull south to Pearl Street
- State Street: Broadway south to Whitehall Street




2010 Water-Whitehall Improvements





Pedestrian Issues

Lack of pedestrian access to Bull sculpture





Pedestrians walking in the street:

160 - AM peak hour

220 - PM peak hour

April 25,

2012

Pedestrian Issues



Rapid Response Toolkit

- Pavement markings
- Signal timing
- New signage
- Painted and/or textured surfaces
- Flexible delineators










Rapid Response Toolkit

Painted Sidewalk
Extension Examples

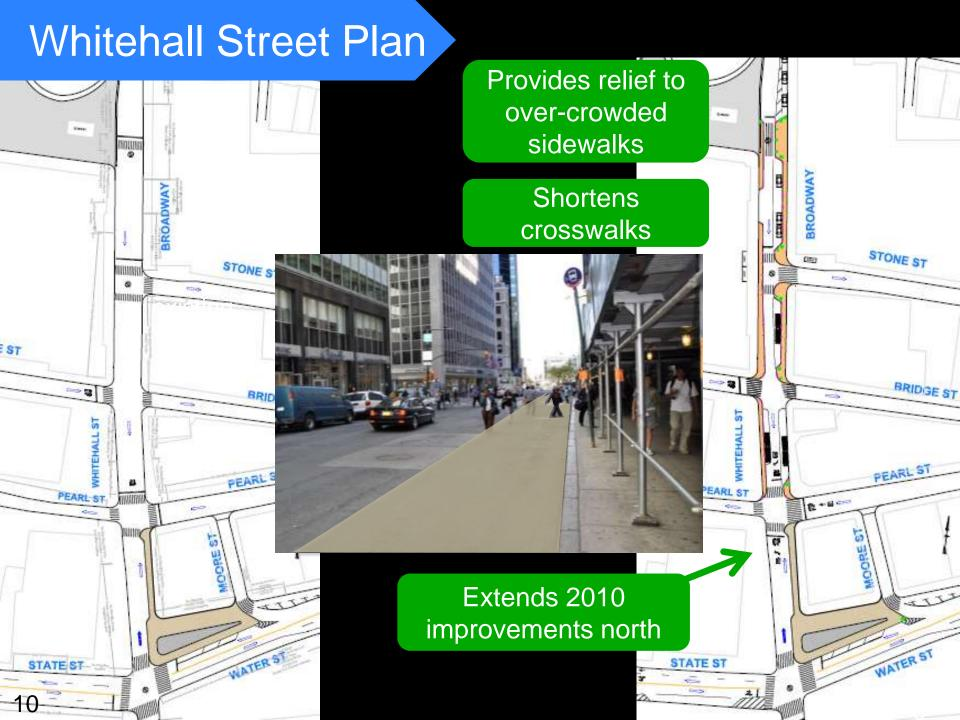


Canal Street at E. Broadway
Lower East Side

Schermerhorn Street, Brooklyn






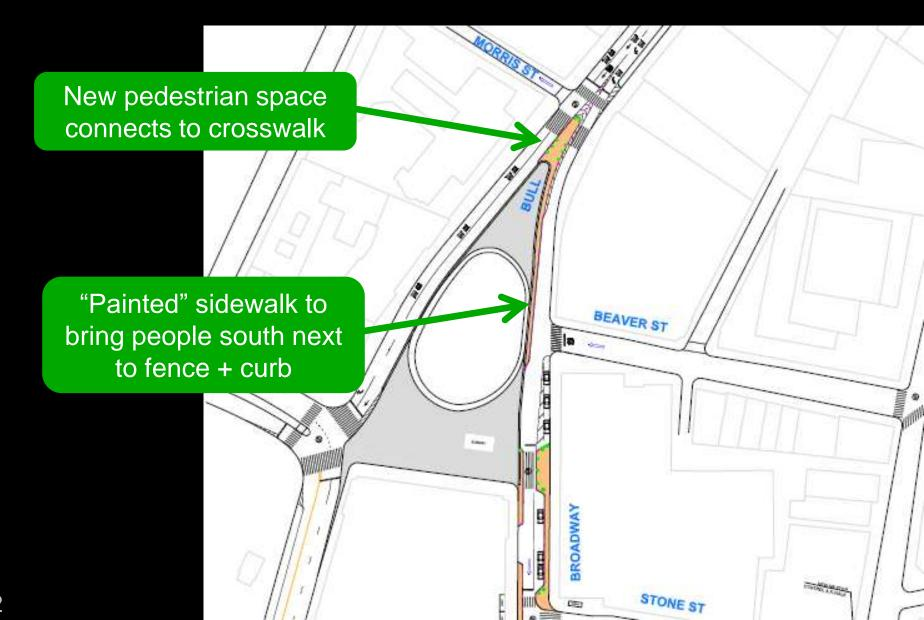



Existing + Proposed

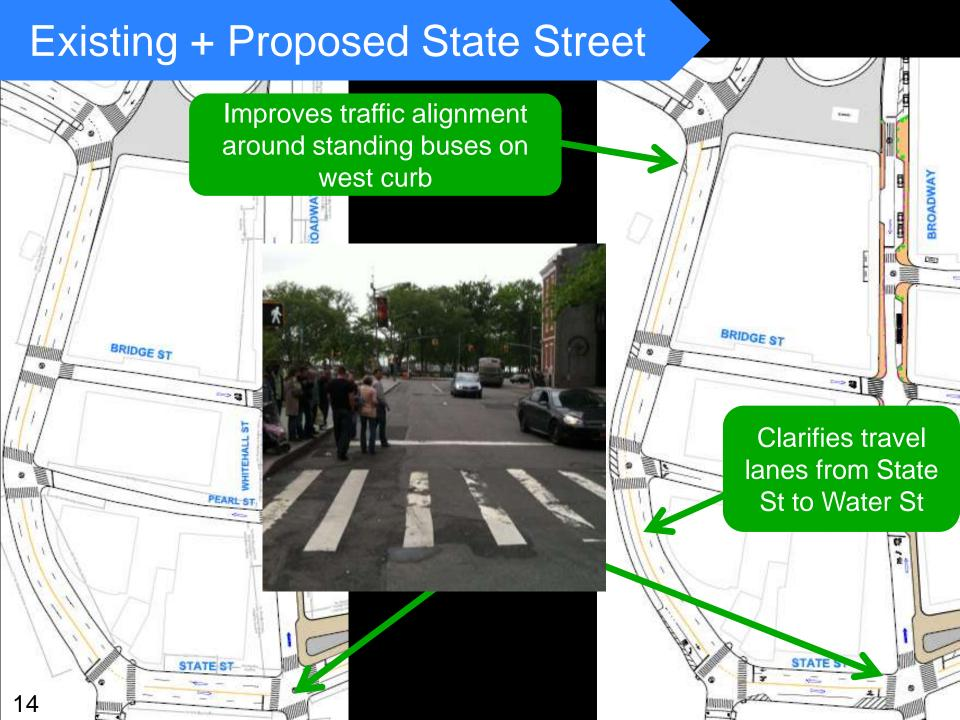




Bowling Green/Broadway Plan







Process

Reviewed by:

- MTA/NYCT
- Parks Department
- Homeland Security
- NYPD Traffic and Counterterrorism
- FDNY

Contacted adjacent property managers and owners

Maintenance Partner:

Downtown Alliance



- Outreach to Community Board 1: May
- Duration approximately 2 weeks
- Implemendation date: To be determined

Summary

- 1. Improve pedestrian environment around Charging Bull
- 2. Widen sidewalks on Whitehall St between Pearl St and Morris St with color coating
- 3. Line roadbed "sidewalk" with flexible delineators and planters
- Shorten crosswalks on Whitehall St
- 5. Restripe State St



nyc.gov/dot

