

Commissioner Janette Sadik-Khan New York City Department of Transportation April 26, 2010



]]]]]

]] ]]

HHH

]]]

## **Project Area**



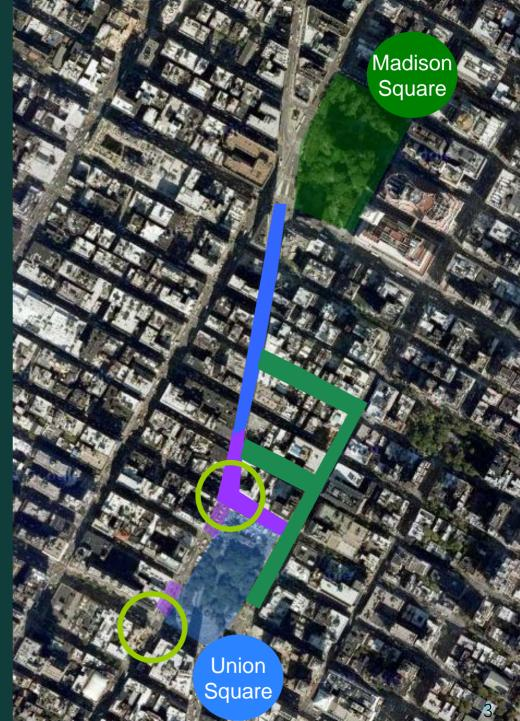
#### **Focus Areas**

1. Improve safety at E. 17<sup>th</sup> & Broadway, Union Sq. W. & 14<sup>th</sup>

2. Create new plaza space

3. Upgrade safety on Broadway, 23<sup>rd</sup> to 18<sup>th</sup> Streets

4. Rationalize traffic network



# E. 17<sup>th</sup> Street + Broadway

\$1925

Long skewed crosswalks

Unwelcoming gateway

Confusing trafficpedestrian patterns

# E. 17<sup>th</sup> Street + Broadway

#### Multi-leg confusing traffic-patterns

Greenmarket blocks south sidewalk of E. 17<sup>th</sup> Street

Skewed pedestrian walkway

Trees narrow pedestrian desire lines

Tee Zone

## **Union Square Plan**

Simplifies intersection, improves safety

Bway-17<sup>th</sup> – From 3 to 2 Phase Signal

#### Shortens crosswalks

.....

Adds bicycle connection to 14<sup>th</sup> St.

Direct Pedestrian Walkway

D

e etta e Da

E. 18th Street

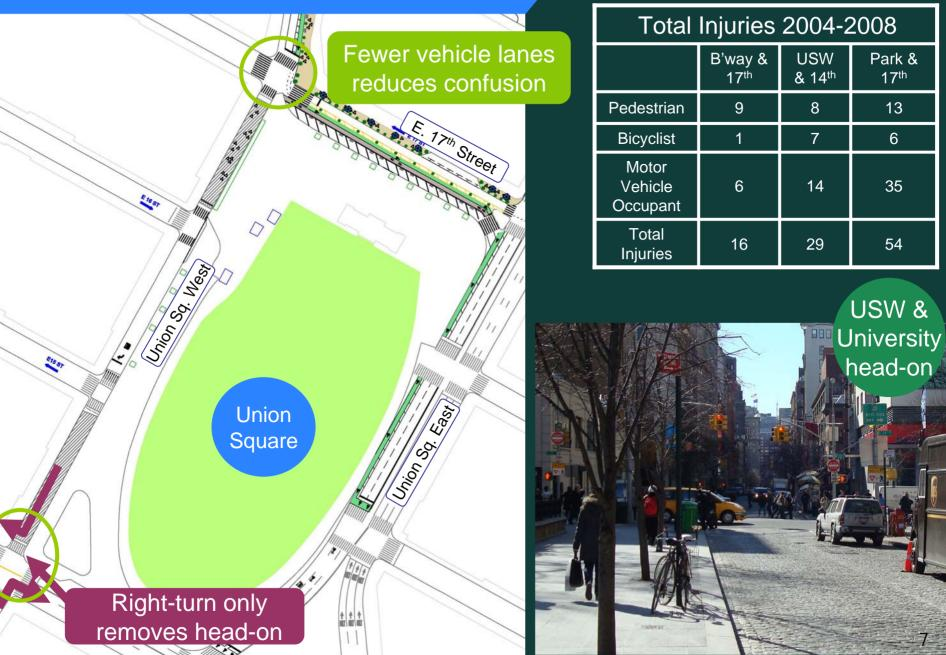
2-way to 1-way

westbound

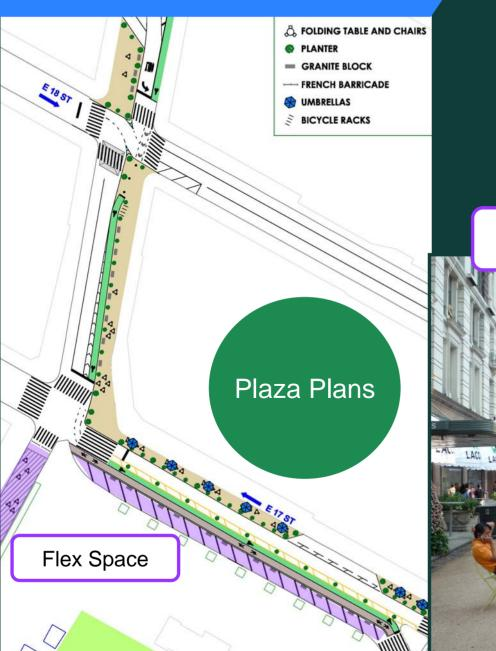
17th Street

6


### Improved Safety



# **Ribbon Plazas**









## 23<sup>rd</sup> to 18<sup>th</sup> St. Improvements



Example: Broadway & W. 29th St.

A PAR

Pedestrian refuge islands added

Vehicle lanes reduced to meet demand

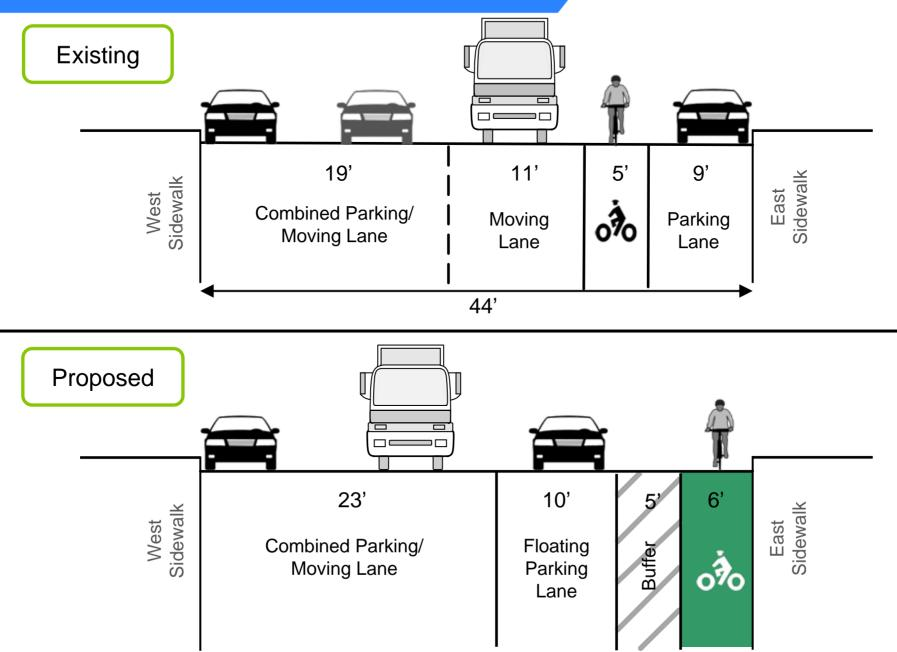
Class I protected bicycle lane installed

MTA express buses diverted off Broadway

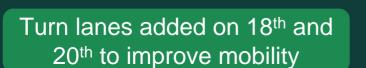
Proposed

125

# 23<sup>rd</sup> to 18<sup>th</sup> St. Improvements



#### **Projected Traffic Diversions**




Signal timing changed

Signage added to divert motorists

No left turn from S/B Park Avenue to 18<sup>th</sup> Street



# Circulation





#### Partners











# www.nyc.gov/dot

# Thank You