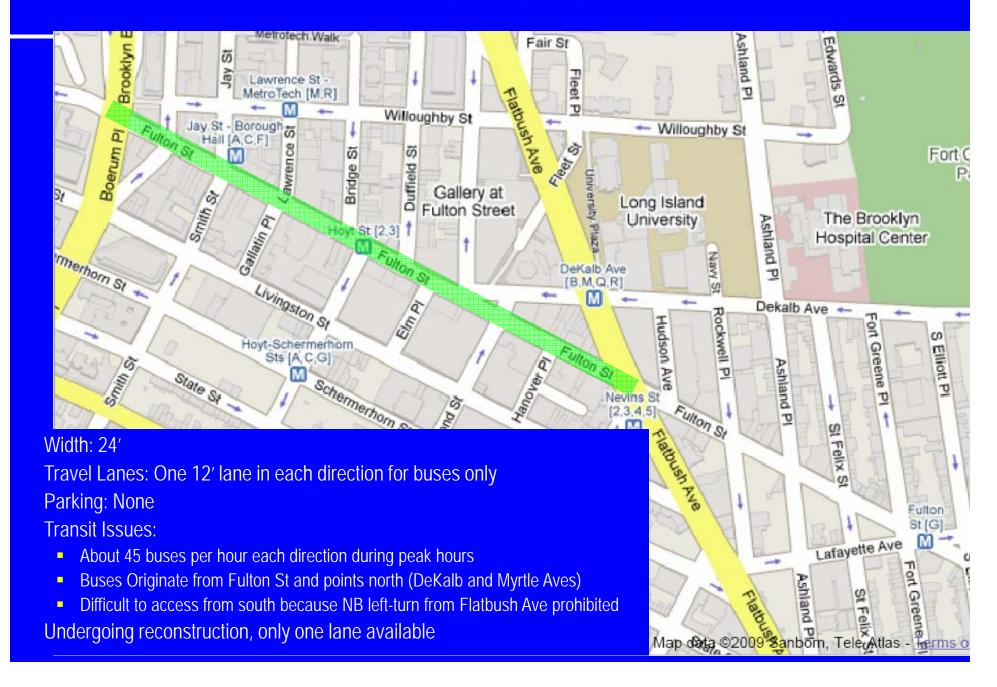
Livingston Street Bus Priority Project



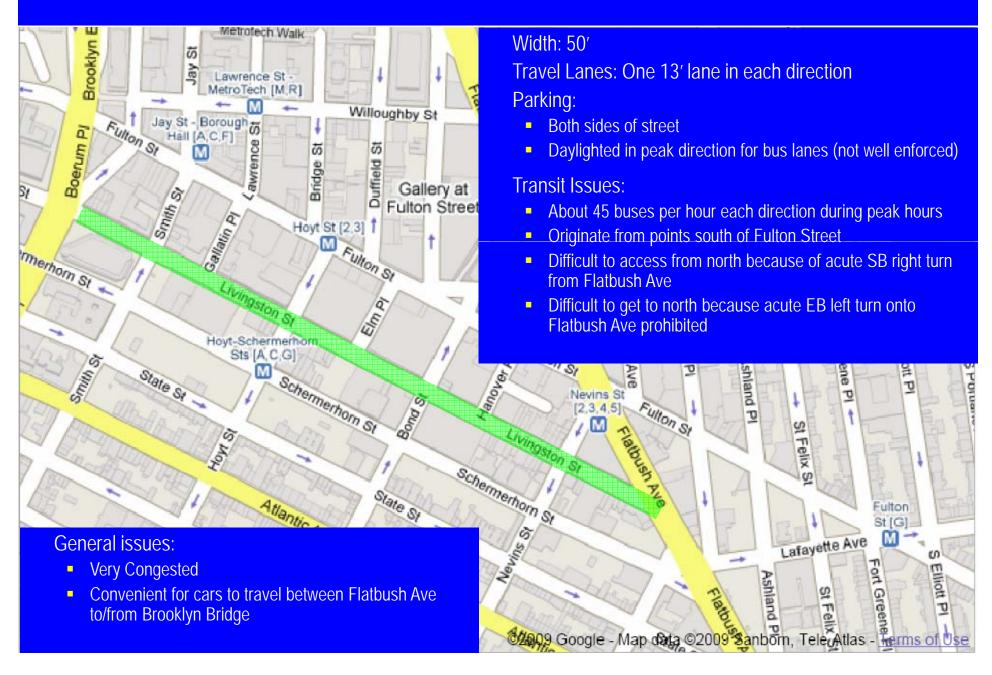
Existing Conditions



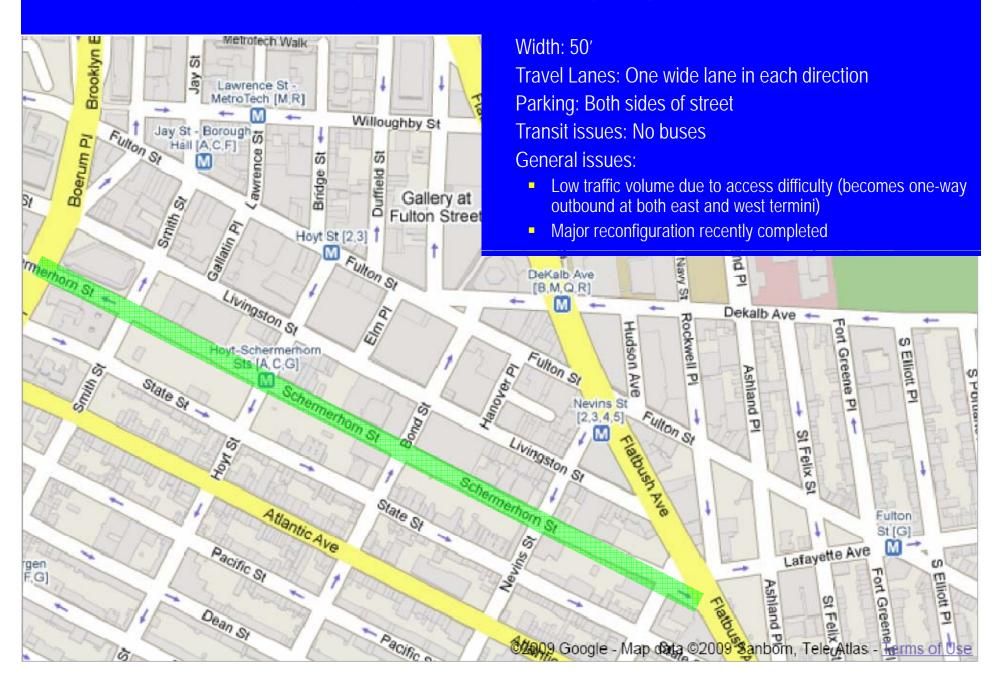
Fulton Street



Livingston Street



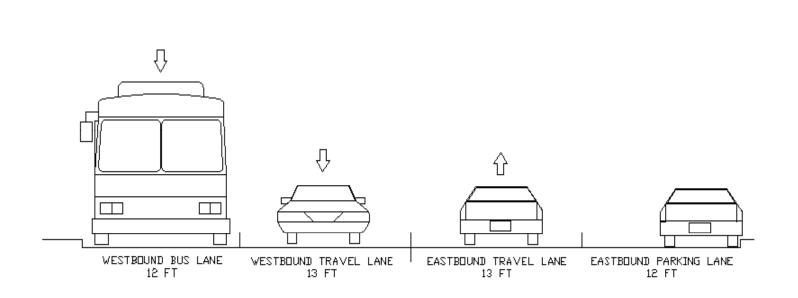
Schermerhorn Street



North-South Streets Crossing Fulton Street



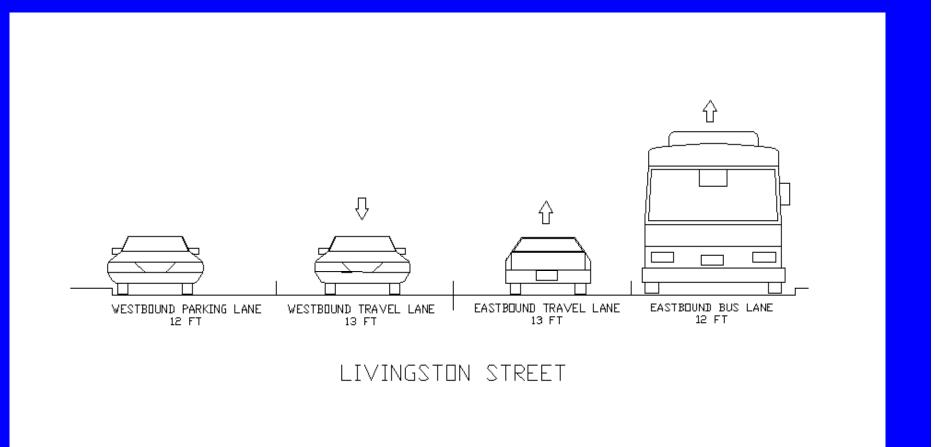
Existing Lane Arrangement on Livingston Street 7AM-10AM Weekdays





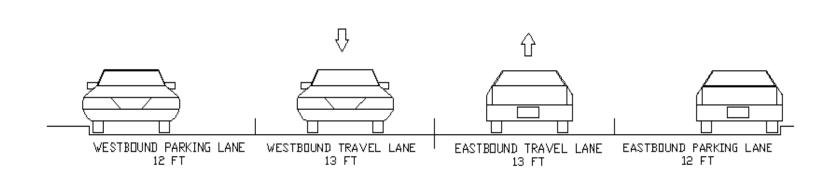


Existing Lane Arrangement on Livingston Street 4PM-7PM Weekdays





Existing Lane Arrangement on Livingston Street All Other Times



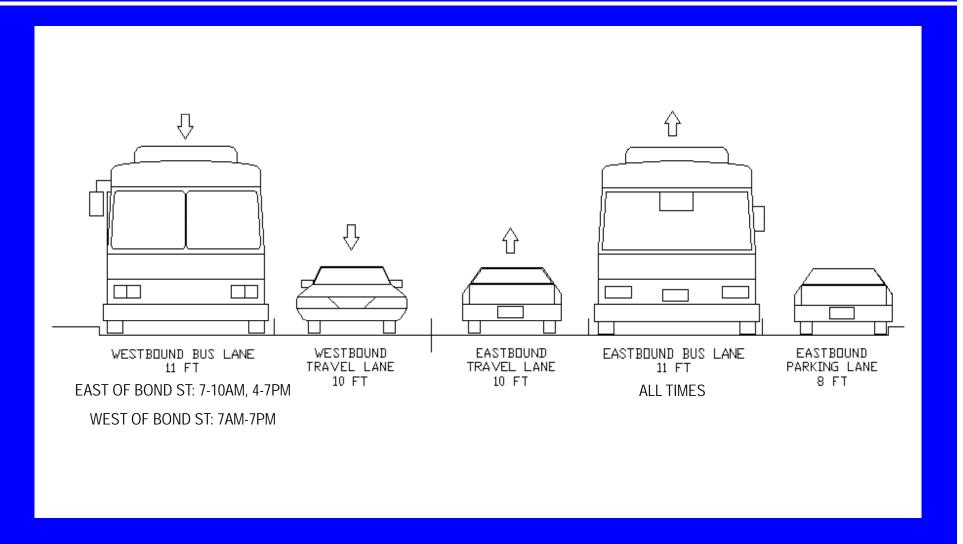
LIVINGSTON STREET



Permanent Improvements



Future Lane Arrangement on Livingston Street





Improvements for Late May/June

Bus lanes to be painted red.

Overhead gantry signs.

Optimize signal timings along Livingston Street (90 second cycles at minor cross streets).

Provide extra green time for protected southbound left-turn from Flatbush Avenue onto Lafayette Avenue.

Prohibit right turns from the Livingston Street EB Bus Lane at Flatbush Avenue for all vehicles except buses.

Provide leading interval for EB buses turning right from Livingston Street onto Flatbush Avenue.

Improvements for Late June/Early July

Bond Street Reversed to one-way southbound from Fulton Street to Schermerhorn St.



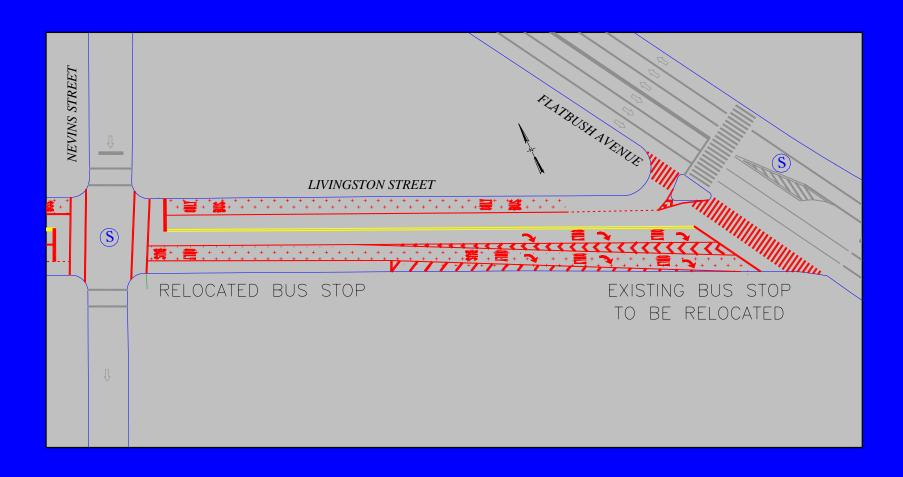
Overhead Gantry Signs





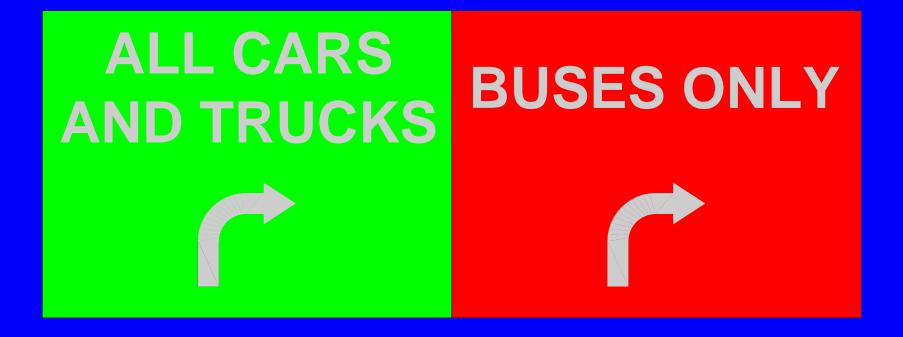


Livingston Street between Nevins Street and Flatbush Ave



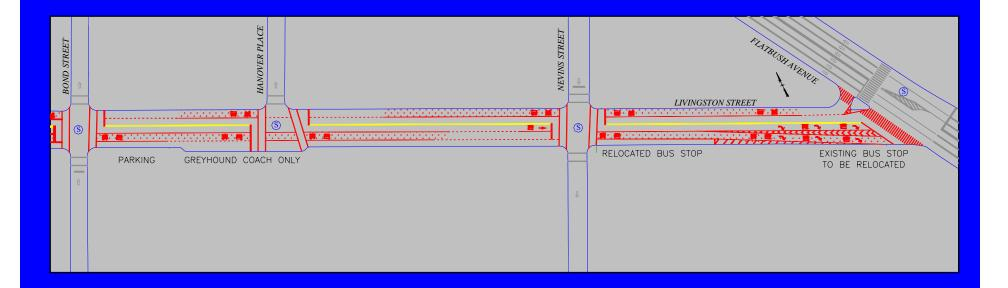


Gantry Mounted Sign on Livingston Street Approaching Flatbush Avenue





Livingston Street between Bond Street and Flatbush Ave





Future Parking on Livingston Street

Morning Rush 7-10 AM

- South side still available
- About 4 fewer parking spaces

Evening Rush 4-7 PM

- South side available instead of north side
- About 3 additional parking spaces

Midday 10AM-4PM

- South side and 2 blocks on north side east of Hanover Place available instead of both sides
- About 27 fewer parking spaces

Nights and Weekends

- Both sides still available
- About 4 fewer parking spaces



Questions and Comments

Christopher Hrones chrones@dot.nyc.gov

Greg Haas ghaas@dot.nyc.gov

