

# **Agenda**

Project Overview

Project Schedule

Design Goals

Proposed Design

CB3 Issues

Next Steps



## **About the Corridor**



8.5 miles from South Ferry to 125<sup>th</sup> Street

Currently served by M15 bus route

Over 57,000 weekday riders

Bus speeds have been declining

Ridership has been decreasing

Within a 1/4 mile:

537,000 residents

78% of households do not own a car

57% of residents commute by transit





## **SBS Features**

Features	Current M15	M15 SBS (2010)	M15 SBS (2012)
Local service	Yes	Yes	Yes
Limited service	Yes	No	No
Simpler service pattern	No	Yes	
Off-board fare collection	No	Yes	
Regular bus fare	Yes	Yes	
Improved bus lanes	No	Yes	
Bus bulbs	No	No	Yes
Transit Signal Priority	No	No	Yes (below Houston St)



## **Public Outreach**

#### **Community Advisory Committee**

Composed of:

Elected Officials Community Organizations

Community Boards Business Representatives

Major Institutions Transit Customers

Meetings in May 2009, September 2009, January 2010

#### **Community Board Meetings**

Board 1 meeting: December 2009

Meetings with Boards 3, 6, 8 and 11: February/March 2010

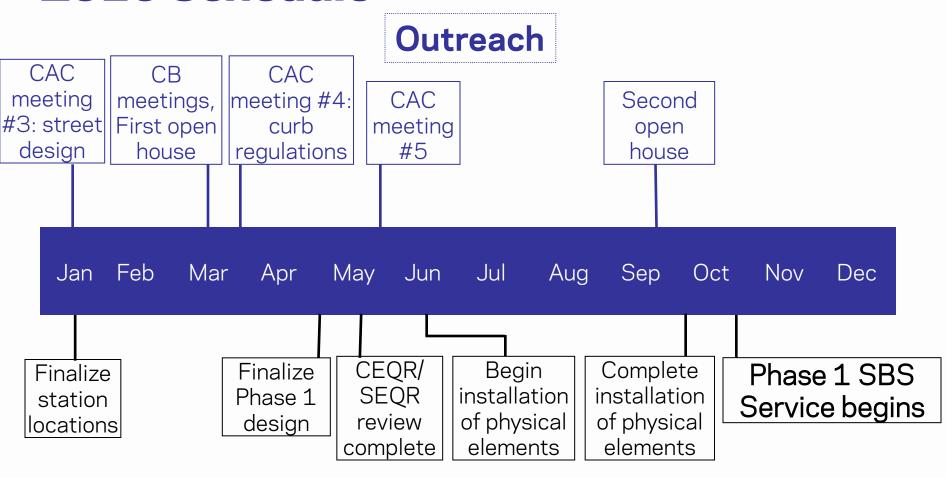
#### **Public Open Houses**

March 18 and 24, 2010





## 2010 Schedule



**Project Milestones** 

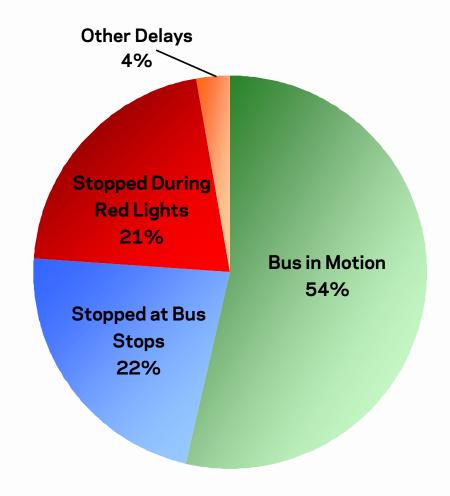




# **Design Goals**

## Improve bus service

#### Sources of delay on M15 Limited





#### Fordham Road Select Bus Service

#### Features:

Curbside Bus Lane

Off-Board Fare Collection

Transit Signal Priority

#### Results:

Travel Time: 20% reduction in running time

Ridership: 10% increase from October 2007 to October 2008

Customer Satisfaction: 98% satisfied or very satisfied





# **Design Goals**

Improve bus service

# Improve pedestrian safety

#### Pedestrian safety data, 2006-2008

	Pedestrian fatalities	Pedestrian crashes
First Avenue	7	538
Second Avenue	4	597

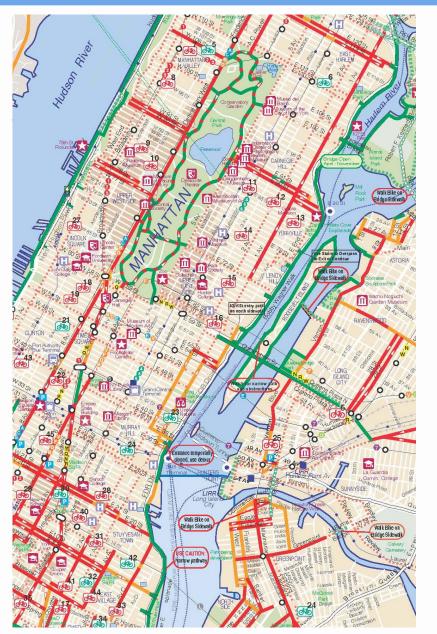


# **Design Goals**

Improve bus service

Improve pedestrian safety

# Improve bicycle access on the East Side



#### **Protected Bicycle Paths and Pedestrian Improvements**



#### Features:

Physically separated right-of-way Pedestrian refuge islands Floating Parking Trees and plantings

	Pedestrian injuries	Bike volumes
Broadway	↓40%	↑50%
Ninth Avenue	↓29%	↑37%
Grand Street	↓28%	↑29%





# **Design Goals**

Improve bus service

Improve pedestrian safety

Improve bicycle access on the East Side

Maintain traffic flow

Allow curb access for deliveries, dropoffs and short-term parking



First Avenue/Second Avenue SBS **Design A** 







# **Corridor Map**

- SBS Station
- A: Offset Bus Lane, Protected Bike Path
- B: Curb Bus Lane, Protected Bike Path
- C: Curb Bus Lane, Shared Bike Lane
- No change to street design
- Construction Zone









## **CB3 Station Locations**





#### **Oliver Street**

Northbound SBS at near side of Oliver St

Southbound SBS at near side of Oliver St



#### **Grand Street**

Northbound SBS at near side of Broome St, north of local stop

Southbound SBS at far side of Grand St, local at near side



#### **Houston Street**

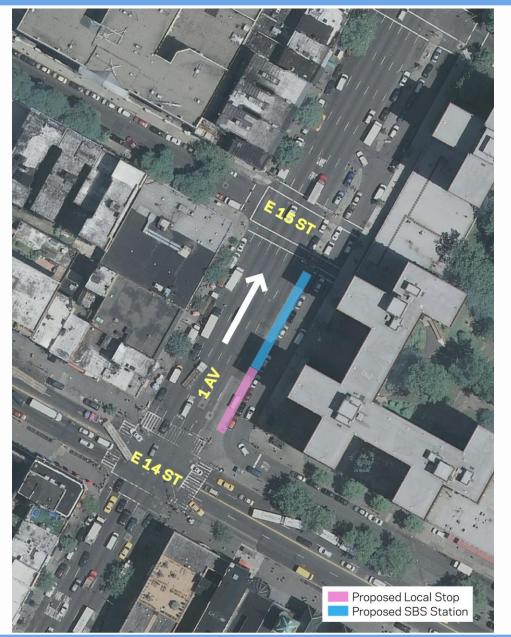
Northbound SBS at far side of 2<sup>nd</sup> St, local at far side of 1<sup>st</sup> St

Southbound SBS at far side of Houston St, south of local stop



#### 14<sup>th</sup> Street/First Avenue (Northbound)

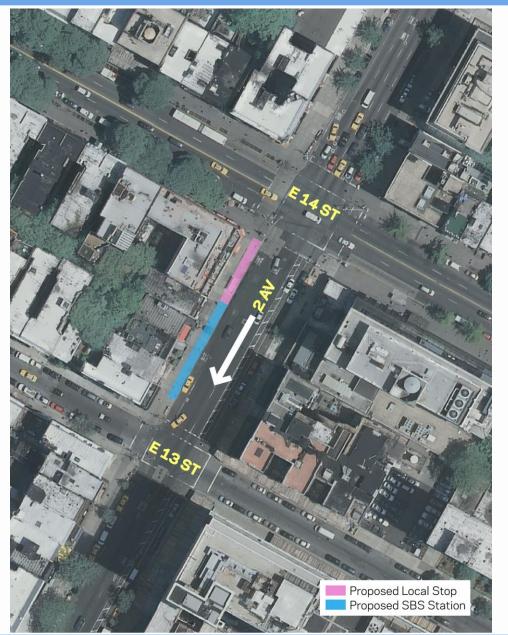
SBS at far side of 14<sup>th</sup> Street, north of local stop





#### 14<sup>th</sup> Street/Second Avenue (Southbound)

SBS at far side of 14<sup>th</sup> Street, south of local stop





## **Next Steps**

## Next meetings

Community Board Meetings - February/March 2010

Public Open Houses - March 2010

Fourth CAC meeting - April 2010





# **Questions and Comments?**



